

# WEDNESDAY, June 26, 2019

#### 9:00 AM – 10:30AM

Road Naming Committee	Room 160
-----------------------	----------

# 10:30 AM- 11:30 AM

Workforce Committee

# 11:30 AM- Noon

Audit Committee

Room 160

EIC

<u>1:15 PM – 2:00 PM</u>	WORK SESSION – FULL BOARD ATTENDANCE	<b>ROOM 150</b>
Federal Funding Update		Leigh Wing, PE –
		Manager, STIP Eastern
		Region
Prioritization 6.0 (P6.0)		Chairman Fox
NC Toll Project Policy Ame	endment	Chairman Fox
Division of Mitigation Servi	ices Biennial Budget Overview	Chairman Fox
Product Evaluation Progra	m Awareness Handout	Chairman Fox

# 2:00 PM – 2:10 PM BREAK

2:10 PM – 3:40 PM

Economic Development and Intergovernmental Relations (EDIR) Committee	Room 150
Funding Appropriations and Strategy (FAST) Committee	EIC

# 3:40 PM – 3:55 PM BREAK

### 3:55 PM – 4:55 PM

Highways Committee	Room 150
Multi-Modal Committee	EIC

# NORTH CAROLINA BOARD OF TRANSPORTATION MEETING

<u>THURSDAY, Jun</u>	<u>e 27, 2019</u>	<u>9:00AM</u>	Location: Room 150
<ul><li>Eth</li><li>App</li><li>Roa</li></ul>	l to Order ics Statement proval of June 6, 2019 Meeting N ad and Bridge Naming Honorary pretary's Remarks		Chairman Fox Chairman Fox Chairman Fox Chairman Fox Secretary Trogdon
(Item C) (Item D)	Award of Highway Constructior Award of Contracts to Private F	n Contracts from June 2019 Lettin Firms for Engineering Services	g
(Item H)	Approval of Funds for Division- and Economic Development	wide Small Construction, Statewic	le Contingency, Public Access,
(Item L)	•	Spot Safety Improvement Projects	5
Action			Chairman Fox
	o.0) Update Policy Amendment ation Services Biennial Budget		
Approval of Pro	<u>vjects</u>		
(Item G)	Additions, Abandonments, and Road System	Road Name Changes to State Se	econdary
(Item I)	Public Transportation Program		
	<ul> <li>(Item I-1A) Public Trai</li> <li>(Item I-2) Rail Program</li> <li>(Item I-4) Aviation</li> </ul>	•	
(Item K)	North Carolina Highway Trust F		
(Item M) (Item N)	Funds for Specific Federal-Aid Revisions to the 2018-2027 ST	2	
(Item O)	Municipal and Special Agreem		
(Item P) (Item R)	Municipal Street System Chang Right of Way Resolutions and (		
Committee Dee	erte		
Committee Rep			Committee Chairs
Other Business			Chairman Fox

Adjourn

Chairman Fox

### PROJECTS LIST NORTH CAROLINA BOARD OF TRANSPORTATION RALEIGH, NORTH CAROLINA

## June 26-27, 2019

Delegated A	uthoritySecretary Trogdon
(Item C)	Award of Highway Construction Contracts from June 2019 Letting
(Item D)	Award of Contracts to Private Firms for Engineering Services
(Item E)	Funds for Secondary Road Improvement Projects – Highway Fund and Highway Trust Fund <b>(No Item this Month)</b>
(Item H)	Funds for Division-wide Small Construction, Statewide Contingency, Public Access, and Economic Development
(Item L)	Funds for Specific Spot Safety Improvement Projects
Action	Chairman Fox
(Item G)	Additions, Abandonments, and Road Name Changes to State Secondary Road System
(Item I)	Public Transportation Program(Item I-1)Public Transportation (No Item this Month)(Item I-1A)Public Transportation(Item I-2)Rail Program(Item I-3)Bicycle and Pedestrian (No Item this Month)(Item I-4)Aviation
(Item K)	North Carolina Highway Trust Funds
(Item M)	Funds for Specific Federal-Aid Projects
(Item N)	Revisions to the 2018-2027 STIP
(Item O)	Municipal and Special Agreements
(Item P)	Municipal Street System Changes
(Item R)	Right of Way Resolutions and Ordinances
(Item S)	Maintenance Allocations (No Item this Month)
(Item T)	Submission of Comprehensive Transportation Plans for Mutual Adoption by the Board of Transportation (No Item this Month)
(Item V)	(No Item this Month)

# **NCDOT Board of Transportation Agenda**

# **ITEM C**

# JUNE 18, 2019

According to Executive Order No. 2 and G.S. 143B-350(g), the Board is requested to concur with staff recommendations and delegate authority to the Secretary to award the following highway construction projects. C204219 15BPR.42, 46016.3.1 STATE FUNDED BEAUFORT B-5302

PROPOSAL LENGTH 0.622 MILES

TYPE OF WORK GRADING, DRAINAGE, PAVING, AND STRUCTURES.

LOCATION BRIDGE #3 OVER NORFOLK SOUTHERN RAILROAD ON US-17 BUS AND BRIDGE #25 ON US-17 BUS OVER PAMLICO RIVER.

EST CONST PROGRESS.... FY-2020..54% OF BID FY-2021..44% OF BID FY-2022..02% OF BID

RPN 001	6 BIDDER(S)	DBE GOAL	6.00 %		
			ESTIMATE	E 6,520,189.96	
DATE AVAILABLE	OCT 15 2019				
INTER COMPLETION	AUG 01 2021 COMPLETE A PERMANENT VEGETATIO			, REFORESTATION OR	
FINAL COMPLETION	JAN 28 2022				
				\$ TOTALS	% DIFF
ZACHRY CONSTRUCTIO	N CORPORATION SAN AN	TONIO, TX		7,744,580.08	+18.8
S T WOOTEN CORPORA	TION WILSON, NC			8,093,836.87	+24.1
THALLE CONSTRUCTIO	N CO., INC. HILLSBOROUGI	H, NC		8,503,922.89	+30.4
DANE CONSTRUCTION	INC MOORESVILLE, NC			8,812,909.86	+35.2
ENGLISH CONSTRUCTION	ON CO INC LYNCHBURG, V	A		9,219,879.90	+41.4
SLOAN CONSTRUCTION	A DIVISION OF REEVES C	ONSTRUCTION	ICO DUNC	9,383,895.14	+43.9



# HIGHWAY LETTING NORTH CAROLINA DEPARTMENT OF TRANSPORTATION DIVISION OF HIGHWAYS RALEIGH N.C. JUNE 18, 2019 DIVISION 00003

C204300 15BPR.24 STATE FUNDED BRUNSWICK

PROPOSAL LENGTH 0.360 MILES

TYPE OF WORK BRIDGE PRESERVATION.

LOCATION BRIDGE #13 OVER THE INTRACOASTAL WATERWAY ON NC-904.

	EST CONST PRO			OF BID OF BID	
RPN 002	4 BIDDER(S)	DBE GOAL	0.00%		
			EST	IMATE 2,819,010.80	
DATE AVAILABLE	JUL 29 2019				
FINAL COMPLETION	AUG 01 2020				
				\$ TOTALS	% DIFF
SOUTHERN ROAD & BF	RIDGE LLC TARPON SPRIN	GS, FL		3,773,662.50	+33.9
AMERICAN CIVIL CONS	TRUCTORS WEST COAST	LLC BENICIA, C	A	3,884,000.00	+37.8
AMERICAN CONTRACT	ING & SERVICES INC JEFF	ERSONVILLE, IN	1	4,371,617.42	+55.1
LANFORD BROTHERS	CO., INC. ROANOKE, VA			4,591,867.60	+62.9



# HIGHWAY LETTING NORTH CAROLINA DEPARTMENT OF TRANSPORTATION DIVISION OF HIGHWAYS RALEIGH N.C. JUNE 18, 2019 DIVISION 00003

C204151 38365.3.1 STATE FUNDED BRUNSWICK B-4438

PROPOSAL LENGTH	0.403 MILES				
TYPE OF WORK GRA	DING, DRAINAGE, PAVING	, AND STRUCTU	IRE.		
LOCATION BRID	IGE #47 OVER BEAR PEN I	SLAND SWAMP	ON NC-211 (GREE	N SWAMP RD).	
	EST CONST PR	OGRESS FY-2	020100% OF BID		
RPN 006	6 BIDDER(S)	DBE GOAL	4.00 %		
			ESTIMATE 2,	571,390.10	
DATE AVAILABLE	JUL 29 2019				
INTER COMPLETION	MAY 15 2020 COMPLETE PERMANENT VEGETATI		,	EFORESTATION OR	
FINAL COMPLETION	NOV 11 2020				
				\$ TOTALS	% DIFF
S & C CONSTRUCTION	LLC WILMINGTON, NC			2,481,392.67	-3.5
T A LOVING COMPANY	T A LOVING COMPANY GOLDSBORO, NC 2,691,310.00 +4.7				
S T WOOTEN CORPORATION WILSON, NC 2,694,803.84 +4.8					+4.8
CIVIL WORKS CONTRACTING LLC WILMINGTON, NC 2,940,230.22 +14.3					+14.3
SLOAN CONSTRUCTION	N A DIVISION OF REEVES	CONSTRUCTION	NCO DUNC	3,115,612.90	+21.2
DANE CONSTRUCTION	INC MOORESVILLE, NC			3,347,284.23	+30.2



PAGE: 4 of 9 ITEM C

#### C204428 38400.3.3 BRZ-1433(9) FRANKLIN B-4516 PROPOSAL LENGTH 0.180 MILES TYPE OF WORK GRADING, DRAINAGE, PAVING, AND STRUCTURE. LOCATION BRIDGE #52 OVER SANDY CREEK ON SR-1433. EST CONST PROGRESS .... FY-2020..100% OF BID **RPN 007** 7 BIDDER(S) DBE GOAL 5.00 % ESTIMATE 1,494,497.42 DATE AVAILABLE JUL 29 2019 INTER COMPLETION JUN 15 2020 COMPLETE ALL WORK EXCEPT PLANTING, REFORESTATION OR PERMANENT VEGETATION ESTABLISHMENT FINAL COMPLETION DEC 12 2020 % DIFF \$ TOTALS FSC II LLC DBA FRED SMITH COMPANY RALEIGH, NC 1,356,049.55 -9.3 NATIONAL BRIDGE BUILDERS LLC KERNERSVILLE, NC -6.7 1,394,417.22 S T WOOTEN CORPORATION WILSON, NC 1,534,127.14 +2.7DANE CONSTRUCTION INC MOORESVILLE, NC 1,615,469.32 +8.1 ZACHRY CONSTRUCTION CORPORATION SAN ANTONIO, TX 1,727,370.00 +15.6 ENGLISH CONSTRUCTION CO INC LYNCHBURG, VA 1,852,371.02 +23.9 CONTI ENTERPRISES, INC EDISON, NJ 2,045,757.00 +36.9



# HIGHWAY LETTING NORTH CAROLINA DEPARTMENT OF TRANSPORTATION DIVISION OF HIGHWAYS RALEIGH N.C. JUNE 18, 2019 DIVISION 00007

\* C204466 54034.3.1 NHP-0029(065) GUILFORD

U-5754

PROPOSAL LENG	iTH	1.018	MILES					
TYPE OF WORK	GRAD	Ding, Pav	/ING, AND DRAIN	NAGE.				
LOCATION		)/US-70/U ENSBORC	•	BLVD) FROM I-4	40/I-85 BUS	S TO SOUTH C	OF FLORIDA ST IN	
			EST CONST PR	OGRESS FY-2	2020100%	OF BID		
RPN 008		1	BIDDER(S)	DBE GOAL	8.00 %			
					EST	IMATE 3,205,9	961.94	
DATE AVAILABLE		JUL 29 2	2019					
INTER COMPLETI	ON		2019 COMPLETE NENT VEGETATI			NTING, REFOI	RESTATION OR	
FINAL COMPLETI	ON	MAY 29	2020					
							\$ TOTALS	% DIFF
APAC - ATLANTIC	INC TI	HOMPSO	N ARTHUR DIVIS	ION GREENSBO	DRO, NC		6,555,737.40	+104.5



54034.3.1 NHP-0029(065) GUILFORD U-5754 RPN 009

#### GRADING, PAVING, AND DRAINAGE

DATE AVAILABLE	APR 29 2019
FINAL COMPLETION	APR 12 2020

#### ENGINEER'S ESTIMATE

\$

\$ TOTALS % DIFF

NO BIDS

#### JUNE 18, 2019 LETTING

54034.3.1 NHP-0029(065) GUILFORD U-5754 RPN 008

#### GRADING, PAVING, AND DRAINAGE

DATE AVAILABLE JUL 29 2019 FINAL COMPLETION MAY 29 2020

#### ENGINEER'S ESTIMATE \$3,205,961.94

	\$ TOTALS	% DIFF
APAC-ATLANTIC INC THOMPSON ARTHUR DIVISION GREENSBORO, NC	6,555,737.40	+104.5

# HIGHWAY LETTING NORTH CAROLINA DEPARTMENT OF TRANSPORTATION DIVISION OF HIGHWAYS RALEIGH N.C. JUNE 18, 2019 DIVISION 00012

C204342 46974.3.1 STATE FUNDED GASTON U-6038

PROPOSAL LENG	TH	MILES				
TYPE OF WORK	SIGNALS AND	ITS.				
LOCATION	US-74 (WILKIN	SON BLVD) FROM	M NC-7 (CATAW	BA ST) TO SI	R-2209 (WESLEYAN DR).	
		EST CONST PRO	OGRESS FY-2	020100% O	F BID	
RPN 009	5	BIDDER(S)	DBE GOAL	0.00%		
				ESTI	MATE 829,394.90	
DATE AVAILABLE	JUL 29 2	2019				
FINAL COMPLETI	ON MAY 01	2020				
					\$ TOTALS	% DIFF
WORLD FIBER TECHNOLOGIES LL		LC ALPHARETTA	A, GA		779,821.34	-6.0
WATSON ELECTRICAL CONSTRUCTION CO LLC WILSON, NC 870,579.00			870,579.00	+5.0		
ALS OF NORTH CAROLINA LLC SALISBURY, NC 873,477.00			+5.3			
TRAFFIC CONTROL DEVICES INC ALTAMONTE SPRINGS, FL 924,000.00			+11.4			
BROOKS BERRY	HAYNIE & ASSO	CIATES, INC. MA	BLETON, GA		1,039,286.62	+25.3



PAGE: 7 of 9 ITEM C

15,288,378.50

15,779,918.47

+25.4

+29.4

C204341 44390.3.1 STATE FUNDED MCDOWELL U-5818

PROPOSAL LENGTH0.530MILESTYPE OF WORKGRADING, DRAINAGE, PAVING, SIGNALS, RETAINING WALLS & STRS.LOCATIONSR-1001 FROM I-40 WB RAMPS TO 0.3 MILES WEST OF I-40 EB RAMPS.

EST CONST PROGRESS.... FY-2020..57% OF BID FY-2021..38% OF BID FY-2022..05% OF BID

**RPN 010** 5 BIDDER(S) 4.00 % DBE GOAL ESTIMATE 12,195,975.87 DATE AVAILABLE JUL 29 2019 INTER COMPLETION SEP 15 2021 COMPLETE ALL WORK EXCEPT PLANTING, REFORESTATION OR PERMANENT VEGETATION ESTABLISHMENT FINAL COMPLETION MAR 14 2022 \$ TOTALS % DIFF NATIONAL BRIDGE BUILDERS LLC KERNERSVILLE, NC 12,358,341.47 +1.3 NHM CONSTRUCTORS LLC ASHEVILLE, NC 14,650,031.32 +20.1 YOUNG & MCQUEEN GRADING CO INC BURNSVILLE, NC 14,726,225.54 +20.7



CROWDER CONSTRUCTION COMPANY CHARLOTTE, NC

BLYTHE DEVELOPMENT CO CHARLOTTE, NC

PAGE: 8 of 9 ITEM C

C204330 48037.3.3 BRNHS-0023(28) JACKSON B-5905

PROPOSAL LENGTH 0	0.235 MILES	
TYPE OF WORK GRADIN	NG, DRAINAGE, PAVING, SIGNALS, AND STRUCTURE.	
LOCATION BRIDGE	E #27 OVER SCOTT CREEK AND SOUTHERN RAILROAD ON US-23 BUS.	
	EST CONST PROGRESS FY-202042% OF BID FY-202134% OF BID FY-202222% OF BID FY-202302% OF BID	
RPN 003	5 BIDDER(S) DBE GOAL 4.00 %	
	ESTIMATE 10,315,676.55	
DATE AVAILABLE	JUL 29 2019	
	SEP 01 2022 COMPLETE ALL WORK EXCEPT PLANTING, REFORESTATION OR PERMANENT VEGETATION ESTABLISHMENT	
FINAL COMPLETION F	FEB 28 2023	
	\$ TOTALS % I	DIFF
WRIGHT BROTHERS CON	ISTRUCTION COMPANY INC CHARLESTON, TN 14,097,804.83 +	·36.7
ENGLISH CONSTRUCTION CO INC LYNCHBURG, VA 15,947,164.34 +54		
FLUOR ENTERPRISES, INC. GREENVILLE, SC 16,997,000.00 +64		
SUMMERS TAYLOR INC EL	ELIZABETHTON, TN 19,124,116.83 +	85.4
DANE CONSTRUCTION INC	NC MOORESVILLE, NC 21,787,974.00 +1	11.2



PAGE: 9 of 9 ITEM C

C204248 50193.3.1 STATE FUNDED CHEROKEE R-5735

PROPOSAL LENG	ЭTН	1.216	MILES					
TYPE OF WORK	GRAD	DING, DR	AINAGE, PAVING	, AND SIGNALS				
LOCATION	US-19 ST).	US-19/74/64/129 FROM END OF 4 LANE DIVIDED SECTION TO US-19 BUSINESS (HIWASSEE ST).						
			EST CONST PR	FY-2	202052% 202141% 202207%	OF BID		
RPN 004		:	2 BIDDER(S)	DBE GOAL		MATE 15,73	4,633.50	
DATE AVAILABLE		SEP 16	2019					
INTER COMPLET	ION		2021 COMPLETE			NTING, REF	ORESTATION OR	
FINAL COMPLET	ION	APR 13	2022					
							\$ TOTALS	% DIFF
WRIGHT BROTHE	ERS CO	NSTRUC	TION COMPANY	INC CHARLEST	ON, TN		22,692,801.73	+44.2
HARRISON CONS	STRUCI	TION CO	MPANY DIVISION	OF APAC-ATLA	NTIC INC A	AS	23,856,386.15	+51.6

ESTIMATE TOTAL	55,686,731.04	
LETTING TOTAL	71,840,191.57	+29.0



According to Executive Order No. 2 and G. S. 143B-350 (g) the Board is requested to concur with staff recommendations and delegate authority to the Secretary to award contracts to private firms for engineering services.

### **Professional Services Management**

#### **Chief Deputy Secretary**

#### **Transportation Planning Division**

The following are supplemental contracts to previous contracts approved by the Board with the same engineering firms. These supplemental contracts were necessary due to approved additional work that was unknown at the inception and is required of the firms to complete the project. Our staff has completed the actions in accordance with the policies and procedures adopted by the Board on May 7, 2009. This is for information only.

#### STATEWIDE

Description of work: Firm: Original Engineering Fee: Supplemental Fee: SPSF Utilization:	2018 Traffic Forecasting LSC HNTB of North Carolina PC, Raleigh, NC \$500,000.00 \$500,000.00 Clearbox Forecast Group PLLC 5% / \$25,000.00
Description of work:	2018 Traffic Forecasting LSC
Firm:	Patriot Transportation Engineering PLLC, Raleigh, NC
Original Engineering Fee:	\$500,000.00
Supplemental Fee:	\$500,000.00
SPSF Utilization:	100%
Description of work:	2018 Traffic Forecasting LSC
Firm:	WSP USA Inc, Raleigh, NC
Original Engineering Fee:	\$500,000.00
Supplemental Fee:	\$500,000.00
SPSF Utilization:	0%

# **Chief Operating Officer**

#### Office of Strategic Initiatives & Program Support

The following are supplemental contracts to previous contracts approved by the Board with the same engineering firms. These supplemental contracts were necessary due to approved additional work that was unknown at the inception and is required of the firms to complete the project. Our staff has completed the actions in accordance with the policies and procedures adopted by the Board on May 7, 2009. This is for information only.

<b>STATEWIDE</b> Description of work: Firm: Original Engineering Fee: Previous Supplemental Fee: Supplemental Fee: SPSF Utilization:	2018 Strategic General Services Consultant LSC The Boston Consulting Group Inc, Chicago, IL \$2,500,000.00 \$3,500,000.00 \$3,000,000.00 0%
Description of work: Firm: Original Engineering Fee: Previous Supplemental Fee: Supplemental Fee: SPSF Utilization: SPSF Utilization:	2018 Strategic General Services Consultant LSC HNTB of North Carolina PC, Raleigh, NC \$2,500,000.00 \$3,000,000.00 Mercator Advisors LLC 5% / \$150,000.00 The Kercher Group Inc 10% / \$300,000.00
Description of work: Firm: Original Engineering Fee: Previous Supplemental Fee: Supplemental Fee: SPSF Utilization:	2018 Strategic General Services Consultant LSC KPMG LLP, Montvale, NJ \$2,500,000.00 \$6,000,000.00 \$2,500,000.00 0%

# Chief Engineer

# **Deputy Chief Engineer**

# **Field Support**

#### Materials & Tests Unit

After careful evaluation of the workload and schedules of the work that can be accomplished by our staff, it was determined necessary to employ private firms for inspection, testing and analysis of materials and pavements on an as needed basis for various federal-aid and state funded projects to support the Materials & Tests Unit. These contracts will expire two (2) years, with one (1) possible one-year extension, after the date of execution or after the contract amount has been depleted, whichever occurs first. Our staff has completed the actions for employing private firms in accordance with the policies and procedures adopted by the Board on May 7, 2009. This is for information only.

#### STATEWIDE

Description of Work: Firm: Maximum Engineering Fee: DBE/MBE Utilization:	<ul> <li>2019 Inspection, Testing and Analysis of Materials and Pavements LSC</li> <li>A. Morton Thomas &amp; Associates Inc, Raleigh, NC</li> <li>\$1,000,000.00</li> <li>Capstone Civil Engineering, Inc.</li> <li>10% / \$100,000.00</li> </ul>
Description of Work: Firm: Maximum Engineering Fee: SPSF Utilization:	2019 Inspection, Testing and Analysis of Materials and Pavements LSC Applied Pavement Technology, Inc., Urbana, IL \$300,000.00 100%
Description of Work: Firm: Maximum Engineering Fee: SPSF Utilization:	2019 Inspection, Testing and Analysis of Materials and Pavements LSC Bureau Veritas North America Inc, Chicago, IL \$3,000,000.00 0%
Description of Work: Firm: Maximum Engineering Fee: SPSF Utilization:	2019 Inspection, Testing and Analysis of Materials and Pavements LSC Carolina Prestressed Inspection Co, Mount Pleasant, SC \$1,000,000.00 0%

Description of Work: Firm: Maximum Engineering Fee: SPSF Utilization:	2019 Inspection, Testing and Analysis of Materials and Pavements LSC DRMP Inc, Orlando, FL \$1,800,000.00 0%
Description of Work: Firm: Maximum Engineering Fee: DBE/MBE Utilization:	2019 Inspection, Testing and Analysis of Materials and Pavements LSC ECS Southeast LLP, Fayetteville, NC \$4,000,000.00 Capstone Civil Engineering, Inc. 10% / \$400,000.00
Description of Work: Firm: Maximum Engineering Fee: SPSF Utilization:	2019 Inspection, Testing and Analysis of Materials and Pavements LSC ESP Associates Inc, Charlotte, NC \$2,000,000.00 0%
Description of Work: Firm: Maximum Engineering Fee: SPSF Utilization:	2019 Inspection, Testing and Analysis of Materials and Pavements LSC Greenman-Pedersen Inc, Scranton, PA \$150,000.00 0%
Description of Work: Firm: Maximum Engineering Fee: SPSF Utilization:	2019 Inspection, Testing and Analysis of Materials and Pavements LSC HDR Engineering Inc of the Carolinas, Chicago, IL \$1,500,000.00 0%
Description of Work: Firm: Maximum Engineering Fee: DBE/WBE Utilization:	2019 Inspection, Testing and Analysis of Materials and Pavements LSC HRV Conformance Verification Associates Inc, Moon Township, PA \$1,000,000.00 100%
Description of Work: Firm: Maximum Engineering Fee: SPSF Utilization:	2019 Inspection, Testing and Analysis of Materials and Pavements LSC Imaginative Services Group LLC, Fayetteville, GA \$100,000.00 0%

Description of Work: Firm: Maximum Engineering Fee: SPSF Utilization:	2019 Inspection, Testing and Analysis of Materials and Pavements LSC Kleinfelder Inc, Los Angeles, CA \$1,000,000.00 0%
Description of Work: Firm: Maximum Engineering Fee: SPSF Utilization:	2019 Inspection, Testing and Analysis of Materials and Pavements LSC KPR Engineering, PLLC, Hubert, NC \$1,500,000.00 100%
Description of Work: Firm: Maximum Engineering Fee: SPSF Utilization:	2019 Inspection, Testing and Analysis of Materials and Pavements LSC KTA-Tator, Inc., Pittsburgh, PA \$500,000.00 0%
Description of Work: Firm: Maximum Engineering Fee: SPSF Utilization:	2019 Inspection, Testing and Analysis of Materials and Pavements LSC LDF Consultants LLC, Chesapeake, VA \$1,000,000.00 100%
Description of Work: Firm: Maximum Engineering Fee: SPSF Utilization:	2019 Inspection, Testing and Analysis of Materials and Pavements LSC Pace Engineering Services PLLC, Middlesex, NC \$1,800,000.00 0%
Description of Work: Firm: Maximum Engineering Fee: SPSF Utilization:	2019 Inspection, Testing and Analysis of Materials and Pavements LSC Pennoni Associates Inc, Philadelphia, PA \$1,000,000.00 0%
Description of Work: Firm: Maximum Engineering Fee: SPSF Utilization:	2019 Inspection, Testing and Analysis of Materials and Pavements LSC Rummel Klepper & Kahl LLP, Raleigh, NC \$6,000,000.00 0%

Description of Work: Firm: Maximum Engineering Fee: SPSF Utilization:	2019 Inspection, Testing and Analysis of Materials and Pavements LSC S&ME Inc, Raleigh, NC \$8,000,000.00 The Transtec Group Inc 2% / \$160,000.00
Description of Work: Firm: Maximum Engineering Fee: SPSF Utilization:	2019 Inspection, Testing and Analysis of Materials and Pavements LSC Sepi Engineering & Construction Inc, Raleigh, NC \$1,800,000.00 0%
Description of Work: Firm: Maximum Engineering Fee: SPSF Utilization:	2019 Inspection, Testing and Analysis of Materials and Pavements LSC Summit Design and Engineering Services PLLC, Hillsborough, NC \$5,000,000.00 0%
Description of Work: Firm: Maximum Engineering Fee: DBE/WBE/SPSF Utilization:	2019 Inspection, Testing and Analysis of Materials and Pavements LSC Terracon Consultants Inc, Raleigh, NC \$1,500,000.00 Wetherill Engineering, Inc. 5% / \$75,000.00
Description of Work: Firm: Maximum Engineering Fee: SPSF Utilization:	2019 Inspection, Testing and Analysis of Materials and Pavements LSC TRC Engineers, Inc., Pittsburgh, PA \$3,500,000.00 0%
Description of Work: Firm: Maximum Engineering Fee: DBE/MBE/SPSF Utilization:	2019 Inspection, Testing and Analysis of Materials and Pavements LSC Trimat Materials Testing Inc, Durham, NC \$150,000.00 100%
Description of Work: Firm: Maximum Engineering Fee: SPSF Utilization:	2019 Inspection, Testing and Analysis of Materials and Pavements LSC Volkert Inc, Birmingham, AL \$3,500,000.00 0%

Description of Work:

Firm:

Maximum Engineering Fee: SPSF Utilization: 2019 Inspection, Testing and Analysis of Materials and Pavements LSC Wood Environment & Infrastructure Solutions Inc, Alpharetta, GA \$500,000.00 0%

# **Highway Operations**

#### Roadside Environmental Unit – Erosion Control Engineering Section

After careful evaluation of the workload and schedules of the work that can be accomplished by our staff, it was determined necessary to employ private firms for Erosion and Sediment Control Design Statewide on an as needed basis for various federal-aid and state funded projects to support the Roadside Environmental Unit. These contracts will expire three (3) years with one (1) optional one-year extension after the date of execution or after the contract amount has been depleted, whichever occurs first. Our staff has completed the actions for employing private firms in accordance with the policies and procedures adopted by the Board on May 7, 2009. This is for information only.

### STATEWIDE

Description of Work:	2019 Erosion and Sediment Control Design Statewide LSC
Firm:	Alpha & Omega Group PC, Raleigh, NC
Maximum Engineering Fee:	\$500,000.00
SPSF Utilization:	100%
Description of Work: Firm:	2019 Erosion and Sediment Control Design Statewide LSC AECOM Technical Services of North Carolina Inc, Chicago, IL
Maximum Engineering Fee:	\$750,000.00
SPSF Utilization:	0%
Description of Work:	2019 Erosion and Sediment Control Design Statewide LSC
Firm:	Calyx Engineers and Consultants Inc, Raleigh, NC
Maximum Engineering Fee:	\$500,000.00
SPSF Utilization:	0%
Description of Work:	2019 Erosion and Sediment Control Design Statewide LSC
Firm:	Dewberry Engineers Inc, Raleigh, NC
Maximum Engineering Fee:	\$500,000.00
SPSF Utilization:	0%
Description of Work:	2019 Erosion and Sediment Control Design Statewide LSC
Firm:	EL Robinson Engineering Co, Charleston, WV
Maximum Engineering Fee:	\$500,000.00
SPSF Utilization:	0%

Description of Work:	2019 Erosion and Sediment Control Design Statewide LSC
Firm:	KCI Associates of North Carolina PA, Baltimore, MD
Maximum Engineering Fee:	\$500,000.00
SPSF Utilization:	0%
Description of Work:	2019 Erosion and Sediment Control Design Statewide LSC
Firm:	Kimley-Horn & Associates Inc, Raleigh, NC
Maximum Engineering Fee:	\$500,000.00
SPSF Utilization:	0%
Description of Work:	2019 Erosion and Sediment Control Design Statewide LSC
Firm:	LJB Inc, Miamisburg, OH
Maximum Engineering Fee:	\$500,000.00
SPSF Utilization:	0%
Description of Work:	2019 Erosion and Sediment Control Design Statewide LSC
Firm:	MA Engineering Consultants Inc, Cary, NC
Maximum Engineering Fee:	\$500,0000.00
DBE/MBE Utilization:	100%
Description of Work:	2019 Erosion and Sediment Control Design Statewide LSC
Firm:	Moffatt & Nichol Incorporated, Raleigh, NC
Maximum Engineering Fee:	\$500,000.00
SPSF Utilization:	0%
Description of Work:	2019 Erosion and Sediment Control Design Statewide LSC
Firm:	Mott MacDonald I&E LLC, Pittsburgh, PA
Maximum Engineering Fee:	\$750,000.00
SPSF Utilization:	0%
Description of Work:	2019 Erosion and Sediment Control Design Statewide LSC
Firm:	Parsons Transportation Group Inc., Raleigh, NC
Maximum Engineering Fee:	\$500,000.00
SPSF Utilization:	0%
Description of Work:	2019 Erosion and Sediment Control Design Statewide LSC
Firm:	Ramey Kemp & Associates Inc, Atlanta, GA
Maximum Engineering Fee:	\$500,000.00
SPSF Utilization:	100%
Description of Work:	2019 Erosion and Sediment Control Design Statewide LSC
Firm:	Rummel Klepper & Kahl LLP, Raleigh, NC
Maximum Engineering Fee:	\$750,000.00
SPSF Utilization:	0%

Description of Work:	2019 Erosion and Sediment Control Design Statewide LSC
Firm:	Sepi Engineering & Construction Inc, Raleigh, NC
Maximum Engineering Fee:	\$500,000.00
SPSF Utilization:	0%
Description of Work:	2019 Erosion and Sediment Control Design Statewide LSC
Firm:	STV Engineers, Inc., Charlotte, NC
Maximum Engineering Fee:	\$750,000.00
SPSF Utilization:	0%
Description of Work: Firm: Maximum Engineering Fee: SPSF Utilization:	2019 Erosion and Sediment Control Design Statewide LSC Summit Design and Engineering Services PLLC, Hillsborough, NC \$500,000.00 0%
Description of Work:	2019 Erosion and Sediment Control Design Statewide LSC
Firm:	TGS Engineers, Shelby, NC
Maximum Engineering Fee:	\$750,000.00
SPSF Utilization:	100%
Description of Work:	2019 Erosion and Sediment Control Design Statewide LSC
Firm:	VHB Engineering NC, P.C., Watertown, MA
Maximum Engineering Fee:	\$750,000.00
SPSF Utilization:	0%
Description of Work:	2019 Erosion and Sediment Control Design Statewide LSC
Firm:	Wetherill Engineering, Inc., Raleigh, NC
Maximum Engineering Fee:	\$750,000.00
DBE/WBE/SPSF Utilization:	100%
Description of Work:	2019 Erosion and Sediment Control Design Statewide LSC
Firm:	WSP USA Inc, Raleigh, NC
Maximum Engineering Fee:	\$750,000.00
SPSF Utilization:	0%

# Divisions

#### Division 1-4, and 6

The following are supplemental contracts to previous contracts approved by the Board with the same engineering firms. These supplemental contracts were necessary due to approved additional work that was unknown at the inception and is required of the firms to complete the project. Our staff has completed the actions in accordance with the policies and procedures adopted by the Board on May 7, 2009. This is for information only.

#### **DIVISIONS 1-4, and 6**

Description of work: Firm: Original Engineering Fee: Previous Supplemental Fee: Supplemental Fee: SPSF Utilization: SPSF Utilization: DBE/MBE Utilization:	2015 Eastern Region Highway Divisions (Divisions 1, 2, 3, 4, and 6) Planning and Design LSC HNTB of North Carolina PC, Raleigh, NC \$3,000,000.00 \$17,000,000.00 \$3,000,000.00 Carolina Land Acquisitions Inc 5% / \$150,000.00 Environmental Services Inc 5% / \$150,000.00 MA Engineering Consultants Inc 5% / \$150,000.00
SPSF Utilization:	MI Engineering PLLC 5% / \$150,000.00
Description of work:	2015 Eastern Region Highway Divisions (Divisions 1, 2, 3, 4, and 6) Planning and Design LSC
Firm:	Calyx Engineers and Consultants Inc, Raleigh, NC
Original Engineering Fee:	\$3,000,000.00
Previous Supplemental Fee:	\$8,000,000,00
Previous Supplemental Fee: Supplemental Fee:	\$8,000,000.00 \$1,000,000.00
Supplemental Fee:	\$1,000,000.00 Carolina Land Acquisitions Inc
Supplemental Fee: SPSF Utilization:	\$1,000,000.00 Carolina Land Acquisitions Inc 1% / \$10,000.00 Hinde Engineering Inc

#### **Division 5**

After careful evaluation of the workload and schedules of the work that can be accomplished by our staff, it was determined necessary to employ a private firm to provide Construction Engineering and Inspection services listed below for our Department to obligate available funds. Our staff was authorized to proceed with the actions required to employ private engineering firms in accordance with the policies and procedures adopted by the Board on May 7, 2009. This is for information only.

#### **DIVISION 5**

Project:	35869.3.1 (U-2719) Wake County; 35868.3.4 (U-4437) Wake County Raleigh - I-440 / US 1, South of SR 1313 (Walnut Street) to North of SR 1728 (Wade Avenue) in Raleigh. Widen from Four to Six Lanes and Improve Storage at Lake Boone Trail Interchange and Install Ramp Meters; NC 54 (Hillsborough Street) from SR 1664/SR 3074(Blue Ridge Road) in vicinity of NC railroad (CSX Corporation and Norfolk Southern) in Raleigh Construct Grade Separations and Access Road between NC 54 and SR
Scope of Work:	1664/SR 3074 Construction Engineering and Inspection Services
Estimated Construction Cost:	\$322,500,000.00; \$50,700,000.00;
Firm:	The Louis Berger Group Inc, Chicago, IL
Maximum Engineering Fee:	\$25,500,000.00
SPSF Utilization:	0%

#### **Division 10**

The following is a supplemental contract to a previous contract approved by the Board with the same engineering firm. This supplemental contract was necessary due to approved additional work that was unknown at the inception and is required of the firm to complete the project. Our staff has completed the actions in accordance with the policies and procedures adopted by the Board on May 7, 2009. This is for information only.

#### **DIVISION 10**

Description of work:

Firm: Original Engineering Fee: Supplemental Fee: DBE/WBE/SPSF Utilization: 2018 Western Divisions' Planning & Design Engineering Services Consultant (P&DSC) and General Engineering Services Consultant (GESC) LSC Kimley-Horn & Associates Inc, Raleigh, NC \$3,000,000.00 \$1,000,000.00 CH Engineering PLLC 8% / \$80,000.00

#### **Division 10**

After careful evaluation of the workload and schedules of the work that can be accomplished by our staff, it was determined necessary to employ a private firm to provide Construction Engineering and Inspection services listed below for our Department to obligate available funds. Our staff was authorized to proceed with the actions required to employ private engineering firms in accordance with the policies and procedures adopted by the Board on May 7, 2009. This is for information only.

DIVISION 10	
Project:	43609.3.2 (I-5507) Mecklenburg County;
	34331.3.25 (R-0211EC) Mecklenburg County;
	39078.3.8 (U-4714AB) Mecklenburg County
	I-485 from I-77 South of Charlotte to US 74 (Independence
	Boulevard). Add one express lane in each direction;
	I-485 (Charlotte Southern Outer Loop) at SR 3468
	(Weddington Road). Construct Interchange;
	SR 1009 (John Street - Old Monroe Road) at I-485.
	Improve Interchange.
Scope of Work:	Construction Engineering and Inspection Services
Estimated Construction Cost:	\$285,900,000.00;
	\$18,000,000.00;
	\$19,000,000.00
Firm:	Sepi Engineering & Construction Inc, Raleigh, NC
Maximum Engineering Fee:	\$14,000,000.00
DBE/WBE Utilization:	CECS, LLP
	5% / \$700,000.00

#### Division 10

After careful evaluation of the workload and schedules of the work that can be accomplished by our staff, it was determined necessary to employ a private firm to provide Construction Engineering and Inspection services listed below for our Department to obligate available funds. Our staff was authorized to proceed with the actions required to employ private engineering firms in accordance with the policies and procedures adopted by the Board on May 7, 2009. This is for information only.

#### **DIVISION 10**

34446.3.4 (R-2530B) Stanly County; 39922.3.1 (B-4974) Stanly County; 15BPR.43 Stanly County NC 24 - 27 From Bird Road in Albemarle to West of the Pee Dee River;
Replace Bridge 51 over Pee Dee River on NC 24-73-27; NC 24,27,73, EBL, over Pee Dee River - Str #830050
Construction Engineering and Inspection Services
\$60,100,000.00;
\$12,900,000.00;
\$20,154,128.00
Kisinger Campo & Associates Corp, Tampa, FL
\$6,000,000.00
D%

#### Statewide

The following are supplemental contracts to previous contracts approved by the Board with the same engineering firms. These supplemental contracts were necessary due to approved additional work that was unknown at the inception and is required of the firms to complete the project. Our staff has completed the actions in accordance with the policies and procedures adopted by the Board on May 7, 2009. This is for information only.

## STATEWIDE

Description of work: Firm: Original Engineering Fee: Previous Supplemental Fee: Supplemental Fee: SPSF Utilization:	2017 Statewide On-Call Construction Engineering & Inspection Services LSC Rummel Klepper & Kahl LLP, Raleigh, NC \$15,000,000.00 \$30,000,000.00 \$10,000,000.00 0%
Description of work:	2017 Statewide On-Call Construction Engineering & Inspection Services LSC
Firm:	Summit Design and Engineering Services PLLC, Hillsborough, NC
Original Engineering Fee: Previous Supplemental Fee:	\$15,000,000.00 \$25,000,000.00
Supplemental Fee:	\$10,000,000.00
SPSF Utilization:	0%
Description of work:	2017 Statewide On-Call Construction Engineering & Inspection Services LSC
Firm:	S&ME Inc, Raleigh, NC
Original Engineering Fee: Previous Supplemental Fee:	\$5,000,000.00 \$10,000,000.00
Supplemental Fee: DBE/WBE/SPSF Utilization:	\$10,000,000.00 Wetherill Engineering, Inc.
	10% / \$1,000,000.00

# **Technical Services**

#### **Project Management Unit**

The following is a supplemental contract to a previous contract approved by the Board with the same engineering firm. This supplemental contract was necessary due to approved additional work that was unknown at the inception and is required of the firm to complete the project. Our staff has completed the actions in accordance with the policies and procedures adopted by the Board on May 7, 2009. This is for information only.

#### **DIVISION 1**

Project:	34470.1.TA1 (R-2576) Currituck County Mid-Currituck Bridge, from Coinjock to Corolla
Scope of Work:	Project development, environmental, and engineering services
Estimated Construction Cost:	\$360,400,000.00
Firm:	WSP USA Inc, Raleigh, NC
Original Engineering Fee:	\$2,600,000.00
Previous Supplemental Fee:	\$5,602,300.00
Supplemental Fee:	\$350,000.00 and a two (2) year time extension
Supplemental Work:	Additional project development, environmental, and engineering assistance is needed during the litigation, procurement, and permitting phases of the project.
SPSF Utilization:	0%

# END of ITEM D.

#### NCDOT JULY 2019 BOARD OF TRANSPORTATION AGENDA Secondary Road Improvement Projects (Highway and Trust Funds)

#### According to G.S. 143B-350(g), the Board is requested to concur with staff recommendations and delegate authority to the Secretary to approve funds for Secondary Road Improvement projects

There will be no Secondary Road Improvement projects submitted to the Board for approval at the July 2019 Board meeting.

# Additions to the State Highway System:

Additions to the State Highway System:				
County	Pet. No.	Length Added (Miles)	Description	Date of Report
Division 2 Carteret	51874	0.48	<b>B.R. Clodfelter</b> Extend SR 1265, Utopia Drive	5/01/19
Division 3 Onslow	51875	0.02 0.03 0.10	<b>Southwest Plantation</b> Squire Court Thistle Court Pine Lakes Drive	5/15/19
Onslow	51876	0.22 0.26 0.07 0.13	<b>Southwest Plantation</b> Extend SR 2450, Southwest Plantation Drive Saw Grass Drive Southern Dunes Drive Bear Run	5/15/19
<b>Division 4</b> Johnston	51877	0.59 0.49 0.03 0.04 0.11 0.05 0.05	<b>Broadmoor West</b> Extend SR 3182, Tayside Street Dongola Street Lantana Circle Stillwood Court Vintage Court Peninsula Court Wishbone Circle	4/9/19
Johnston	51878	0.05 0.34 0.05 0.06	<b>Pecan Grove</b> Vernon Lane Kenneth Lane Borgo Court Gloria Grande Court	4/22/19
<b>Division 5</b> Franklin	51884	0.34 0.28 0.10	<b>Wynden Place</b> Carriden Drive Ballentrae Lane Inverness Court	5/26/19
Granville	51879	0.16	Landings at New Light Kelsey Way	5/3/19

# Additions to the State Highway System:

Additions to the otale highway bystem.				Date of
County	Pet. No.	Length Added (Miles)	Description	Report
Division 7				
Guilford	51880	0.79 0.11 0.07 0.45 0.09 0.06	Moss Creek Southerland Drive Chatsworth Court Bashkir Way Old Berkshire Drive Blagdon Court Clybourn Court	4/18/18
Rockingham Division 9	51881	0.20 0.15 0.06	<b>Collybrooke</b> Willowbrooke Way Tillingham Trace Collybrooke Way	1/11/19
Davie	51882	0.19 0.09	<b>McAllister Park</b> Extend SR 1915, Nellwood Court Drayton Court	5/21/19

# Abandonments from the State Highway System:

Abandonments from the State Fighway System: Date of				
County	Pet. No.	Length Abandoned (Miles)	Description	Report
<b>Division 5</b> Person	51883	0.21	Portion of SR 1370 Glennie Irvin Road, Retain 0.69 miles.	4/22/19
Summary:			oned for addition – 34 oned for abandonment - 1	
Corrections:				
County	Requeste	d Action		
Caldwell	Petition 51787 approved on February 7, 2019 incorrectly listed the addition length of Zach's Farm Road as 0.40 miles. The correct length of approval should have been 0.41 miles.			
	Rescind th	ne correction m	ade on June 2, 2019 to petition 51787.	
Onslow	Petition 51835 added 0.17 miles to SR 2279, Deep Inlet Drive on May 2, 2019. This distance should be corrected to 0.16 miles.			
Onslow			April 4,2019 incorrectly listed Olde Towne F Pointe Boulevard.	Pointe
Onslow			on October 12, 2018 incorrectly listed Olde Towne Point Boulevard.	Towne
Vance			on May 2, 2019 incorrectly listed S. Cinneb ncorrectly listed N. Cinnebar Ct. as North C	

#### NCDOT JULY 2019 BOARD OF TRANSPORTATION AGENDA Funds Request Division-wide Small Construction, Statewide Contingency, Public Access, Economic Development, High Impact/Low Cost

According to Executive Order No. 2 and G.S. 143B-350(g), the Board is requested to concur with staff recommendation and delegate authority to the Secretary to approve funds for specific Division-wide Small Construction / Statewide Contingency projects.

County	Description	Туре	Amount
Div 4 Nash	Realign skewed intersection at SR 1001 and SR 1145 to increase sight distance and remove grassed median WBS 80100	Contingency TOTAL	\$70,000.00 
Div 8 Montgomery	Grade, drain, base, and provide erosion control to upgrade to NCDOT standards the following USFS roads in Uwharrie National Forrest: USFS 576 (Moccasin Creek Rd) from SR 1153 to USFS 553 (Dutch John Road); USFS 553 (Dutch John Rd) from USFS 576 to USFS 6584 (Green Gap Rd); and USFS 6584 (Green Gap Rd) from USFS 553 to end Forest Service Property WBS 48809	Contingency TOTAL	\$100,000.00 \$100,000.00
Div 13 Buncombe	WBS 47878 was established (02/18) to add a left turn lane at the intersection of NC 191 (Brevard Rd) and NC 146 (Long Shoals Rd) Increase funds	High Impact / Low Cost TOTAL	\$307,000.00
Div 13 Buncombe	Drainage upgrades at the intersection of SR 2468 (Lake Eden Rd) and SR 2435 (Old US- 70) in Swannanoa to accommodate a 25-year storm WBS 48807	Small Construction TOTAL	\$125,747.00

## Deletion:

Div 13, Rutherford County – WBS 47872 was established (02/18) for intersection improvements to address issues at 6-point intersection at NC 120, Old Mooresboro Rd (SR 1931), Race Path Church Rd (SR 1921), Goode Rd (SR 1990) and Franklin Rd; Scope change limited to additional signage due to ROW & historical properties

## NCDOT JULY 2019 BOARD OF TRANSPORTATION AGENDA Funds Request Division-wide Small Construction, Statewide Contingency, Public Access, Economic Development, High Impact/Low Cost

Summary:	Number of Divisions Number of Projects	3 4	
	Small Construction Commitment Public Access Commitment Contingency Commitment Economic Development Commitment High Impact/Low Cost Commitment	4 TOTAL:	\$125,747.00 \$0.00 \$170,000.00 \$0.00 \$307,000.00 \$602,747.00
			Ψ <b>UU</b> 2,1 <b>4</b> 1.00

# Public Transportation Program

# Town/County Division

# **Project Description**

Estimated Cost

There will be no items presented for approval at the June 27, 2019, Board of Transportation meeting.

# **ITEM I - 1 SUMMARY – NO PROJECTS**

Estimates in thousands

#### ADDITION to the Transit 2018-2027 STIP

TP-5162 WAKE	GORALEIGH	CAPITAL OPERATING GORALEIGH ACCESS PARATRANSIT SERVICE	OPERATIONS FY 2019- FY 2019-	\$2,500 \$2,500 \$5,000	(L) (FUZ)
	FUNDING ADDED TO CAPITAL AREA MPC				

\_\_\_\_\_

#### ITEM I-1A SUMMARY

	NUMBER OF				
	PROJECTS	<b>FEDERAL</b>	<u>STATE</u>	LOCAL	TOTALS
ADDITION S	1	2500		2500	\$5,000

1 **\$5,000** 

## NCDOT July 2019 Board of Transportation Agenda

## **Rail Program**

Town/County Division	Project Description	Estimated Cost
Division 9 Davidson County 80000.3.1.18	The Rail Division requests board approval of Freight Rail & Rail Crossing Safety Improvement (FRRCSI) funds for the construction of a rail industrial access spur and switching yard that will serve Egger Wood Products LLC (Egger). Egger will be responsible for the construction of the project. The total estimated cost of the project is \$1,471,723. The total estimated cost to the Department is \$400,000. FRRCSI ID: F19301	\$400,000

## ITEM I - 2 SUMMARY - 1 PROJECT - (TOTAL STATE) \$400,000

## NCDOT July 2019 Board of Transportation Agenda

#### **Division of Bicycle and Pedestrian Transportation**

Town/County Division

**Project Description** 

Estimated Cost

There will be no items presented for approval at the June 27, 2019 Board of Transportation meeting.

## **ITEM I - 3 SUMMARY – NO PROJECTS**

Town/ County Division PROJ. CATEGORY	Project Description	Estimated Cost
Hertford Co. Div. 1 R-5811 DIVISION	WBS 46980.2.1 NC 461 from NC 45 to end of state maintenance. \$10,000.00 has previously been approved for full right of way and utilities. Additional funds are requested.	\$150,000.00
Northampton Co. Div. 1 R-2582A STATEWIDE/ DIVISION	WBS 34472.1.4 US 158 from I-95 / NC 46 in Roanoke Rapids to SR 1312 (St. John Church Road) in Northampton County. \$2,532,991.39 has previously been approved for preliminary engineering. \$2,532,991.39 of Statewide/Division Strategic Transportation Investments funds will be <b>replaced with Build NC Bonds</b> funds. Additional funds of \$1,265,679.91 of <b>Build NC Bonds</b> funds are requested. <b>This project has previously been</b> <b>identified as a Trust Fund Intrastate System project</b> .	\$1,265,679.91
Perquimans Co. Div. 1 R-5740 DIVISION	WBS 50198.1.1 SR 1329 (Woodville Road) from SR 1331 (Red Bank Road) to SR 1300 (New Hope Road). \$742,182.00 has previously been approved for preliminary engineering. \$677,525.83 of Division Strategic Transportation Investments funds will be <b>replaced</b> <b>with Build NC Bonds</b> funds.	\$0.00
Tyrrell Co. Div. 1 B-5936 STATEWIDE	WBS 46478.3.1 Bridge # 7 over Alligator River on US 64. \$18,750,000.00 has previously been approved for construction. Additional funds are needed to cover expenditures that have or will exceed the previously authorized budget.	\$650,000.00
Craven Co. Div. 2 R-4463A REGIONAL	WBS 35601.1.R2 NC 43 Connector from US 17 to south of US 70. \$825,000.00 has previously been approved for preliminary engineering. \$825,000.00 of Regional Strategic Transportation Investments funds will be <b>replaced with Build NC Bonds</b> funds. Additional funds of \$54.222.03 of <b>Build NC Bonds</b> funds are requested.	\$54,222.03

Town/ County Division PROJ. CATEGORY	Project Description	Estimated Cost
Craven Co. Div. 2 R-5777B REGIONAL	WBS 44648.1.3 US 70 at West Thurman Road / East Thurman Road. \$1,000,000.00 has previously been approved for preliminary engineering. \$56,375.80 of Regional Strategic Transportation Investments funds will be <b>replaced with Build NC Bonds</b> funds.	\$0.00
Greene Co. Div. 2 R-5812 DIVISION	WBS 46981.1.1 US 13 Bypass from NC 58 (Kingold Boulevard) to NC 91. \$500,000.00 has previously been approved for preliminary engineering. \$500,000.00 of Division Strategic Transportation Investments funds will be <b>replaced with Build NC Bonds</b> funds. Additional funds of \$280,257.20 of <b>Build NC Bonds</b> funds are requested.	\$280,257.20
Pitt Co. Div. 2 U-5917 DIVISION	WBS 44679.1.1 SR 1704 (Fourteenth Street) from Red Banks Road to SR 1708 (Firetower Road). \$1,375,000.00 has previously been approved for preliminary engineering. \$1,069,358.30 of Division Strategic Transportation Investments funds will be <b>replaced with Build</b> <b>NC Bonds</b> funds.	\$0.00
Wilmington/ New Hanover Co. Div. 3 U-4751WM STATEWIDE	WBS 40191.4.2 SR 1409 (Military Cutoff Road Extension) from SR 1409 (Military Cutoff Road) to US 17 in Wilmington. \$7,493,292.00 has previously been approved for mitigation charges for permits. Additional funds are needed to cover expenditures that have or will exceed the previously authorized budget.	\$250,000.00
Onslow Co. Div. 3 U-5735 REGIONAL	WBS 54025.3.2 US 17 (Wilmington Highway) at SR 1130 (Old Maple Hurst Road). Construct interchange. Initial funds are requested in advance of construction to address immediate pipe replacement need.	\$165,000.00

Town/ County Division PROJ. CATEGORY	Project Description	Estimated Cost
Sampson Co. Div. 3 R-2303C STATEWIDE	WBS 34416.3.S1 NC 24 from SR 1404 (Dowdy Road) to SR 1303 (Mitchell Loop Road). \$58,200,000.00 has previously been approved for construction. Additional funds are needed to cover expenditures that have or will exceed the previously authorized budget. This is a Strategic Transportation Investments Transition project.	\$625,000.00
Sampson Co. Div. 3 R-2303E STATEWIDE/ DIVISION	WBS 34416.1.S1 NC 24 from US 421 - 701 / SR 1296 (Sunset Avenue) to SR 1935 (Cecil Odie Road). \$3,137,599.00 has previously been approved for preliminary engineering. \$2,410,739.12 of Statewide/Division Strategic Transportation Investments funds will be <b>replaced with Build NC Bonds</b> funds.	\$0.00
Sampson/ Duplin Cos. Div. 3 R-2303F STATEWIDE/ DIVISION	WBS 34416.1.S2 NC 24 from SR 1935 (Cecil Odie Road) in Sampson County to I-40 in Duplin County. \$467,182.00 has previously been approved for preliminary engineering. Additional funds are requested using Division Tier funding.	\$500,000.00
Edgecombe Co. Div. 4 U-4424 DIVISION	WBS 39062.2.2 NC 111 (Wilson Street) from US 64 Alternate (Western Boulevard) to NC 122 (McNair Road). Initial funds are requested for full right of way and utilities.	\$4,004,000.00
Nash Co. Div. 4 I-6045 STATEWIDE	WBS 47994.1.1 US 64 (Future I-87) from SR 1306 (South Old Franklin Road) to I-95. \$10,000.00 has previously been approved for preliminary engineering. Additional funds are requested.	\$40,000.00

Town/ County Division PROJ. CATEGORY	Project Description	Estimated Cost
Wayne Co. Div. 4 I-6048 STATEWIDE	WBS 47997.1.1 US 117 (Future I-795) from US 70 to Duplin County line. \$10,000.00 has previously been approved for preliminary engineering. Additional funds are requested.	\$40,000.00
Wayne Co. Div. 4 U-2714 REGIONAL	WBS 38979.1.2 US 117 from US 70 Bypass to SR 1306 (Fedelon Trail) in Goldsboro. \$1,520,000.00 has previously been approved for preliminary engineering. \$1,520,000.00 of Regional Strategic Transportation Investments funds will be <b>replaced with Build</b> <b>NC Bonds</b> funds. Additional funds of \$167,841.01 of <b>Build NC</b> <b>Bonds</b> funds are requested.	\$167,841.01
Wayne Co. Div. 4 U-3609B REGIONAL	WBS 39026.1.2 US 13 (Berkeley Boulevard) from SR 1003 (New Hope Road) to SR 1572 (Saulston Road). \$2,000,000.00 has previously been approved for preliminary engineering. \$1,027,671.13 of Regional Strategic Transportation Investments funds will be <b>replaced with Build NC Bonds</b> funds.	\$0.00
Wake/ Johnston Cos. Divs. 4/5 R-2829 STATEWIDE	WBS 35517.2.1 Eastern Wake Freeway from I-40 to south of Garner to US 64/264 Knightdale Bypass. \$507,776.00 has previously been approved for appraisal and advanced acquisition of specific parcels. Additional funds are needed to cover expenditures that have or will exceed the previously authorized budget.	\$410,000.00
Durham Co. Div. 5 U-5745 REGIONAL	WBS 50166.1.1 NC 751 (Hope Valley Road) at SR 1183 (University Drive) intersection in Durham. \$400,500.00 has previously been approved for preliminary engineering. \$44,500.00 of Regional Strategic Transportation Investments funds will be <b>replaced</b> <b>with Build NC Bonds</b> funds. Additional funds of \$397,267.55 of <b>Build NC Bonds</b> funds are requested.	\$397,267.55

June 27, 2019

Town/ County Division PROJ. CATEGORY	Project Description	Estimated Cost
Granville Co. Div. 5 B-5157WM DIVISION	WBS 42332.4.1 Replace Bridge #178 over Fox Creek on SR 1304. Initial funds are required for mitigation charges for permits.	\$7,804.00
Wake Co. Div. 5 U-5302 REGIONAL	WBS 48000.1.1 US 401 from south of SR 1006 (Old Stage Road) to south of SR 2538 (Mechanical Boulevard) / Garner Station Boulevard in Garner. \$1,145,000.00 has previously been approved for preliminary engineering. \$1,010,718.57 of Regional Strategic Transportation Investments funds wills be <b>replaced with Build</b> <b>NC Bonds</b> funds.	\$0.00
Wake Co. Div. 5 U-5746 REGIONAL	WBS 54032.2.1 US 401 from Wake Technical Community College to SR 1010 (Ten-Ten Road). Initial funds are requested for full right of way and utilities.	\$3,000,000.00
Wake Co. Div. 5 U-5748 REGIONAL	WBS 50168.1.1 US 401 at SR 2044 (Ligon Mill Road) / SR 2224 (Mitchell Mill Road) intersection in Raleigh. \$1,300,000.00 has previously been approved for preliminary engineering. \$673,664.44 of Regional Strategic Transportation Investment funds will be <b>replaced with Build NC Bonds</b> funds.	\$0.00
Wake Co. Div. 5 U-5750 REGIONAL	WBS 50170.1.1 NC 54 from NC 540 to Perimeter Park Drive in Morrisville. \$1,850,000.00 has previously been approved for preliminary engineering. \$1,287,793.93 of Regional Strategic Transportation Investments funds will be <b>replaced with Build NC Bonds</b> funds.	\$0.00

Town/ County Division PROJ. CATEGORY	Project Description	Estimated Cost
Wake Co. Div. 5 U-5827 DIVISION	WBS 44400.1.1 SR 1632 (Louis Stephens Drive) from Poplar Pike Lane in Morrisville to SR 2153 (Little Drive) in Research Triangle Park. \$918,519.00 has previously been approved for preliminary engineering. \$850,470.62 of Division Strategic Transportation Investments funds will be <b>replaced with Build NC Bonds</b> funds.	\$0.00
Wake Co. Div. 5 U-6099 DIVISION	WBS 48365.3.1 SR 5220 (Jones Sausage Road) from SR 1004 (East Garner Road) to I-40 in Garner. Initial funds are requested for construction. <b>This is an Economic Development project.</b>	\$4,500,000.00
Columbus Co. Div. 6 R-5819 STATEWIDE	WBS 47091.3.2 US 74 / US 76 at SR 1740 (Old Lake Road). Initial funds are requested for work in advance of construction to install enhanced signing along US 74 and the y lines.	\$15,000.00
Guilford Co. Div. 7 R-4707 REGIONAL	WBS 36599.1.5 US 29 / SR 4771 (Reedy Fork Parkway) at US 29 / SR 4771 (Reedy Fork Parkway) interchange in Greensboro. \$3,035,000.00 has previously been approved for preliminary engineering. \$2,535,197.80 of Regional Strategic Transportation Investments funds will be <b>replaced with Build NC Bonds</b> funds.	\$0.00
Guilford Co. Div. 7 U-2412WM DIVISION	WBS 34802.4.1 SR 1486 / SR 1421 (Jamestown Parkway) from I-74 to West of SR 1480 (Vickrey Chapel Road). \$4,282,954.00 has previously been approved for mitigation charges for permits. Additional funds are needed to cover expenditures that have or will exceed the previously authorized budget.	\$150,000.00

Town/ County Division PROJ. CATEGORY	Project Description	Estimated Cost
Guilford Co. Div. 7 U-2581BA DIVISION	WBS 34840.1.4 US 70 from SR 3045 (Mount Hope Church Road) to SR 3175 (Birch Creek Road). \$1,000,000.00 has previously been approved for preliminary engineering. \$661,990.43 of Division Strategic Transportation Investments funds will be <b>replaced</b> <b>with Build NC Bonds</b> funds.	\$0.00
Guilford Co. Div. 7 U-5896 DIVISION	WBS 44674.1.2 US 29 / US 70 / Business 85 at SR 1009 (South Main Street) in High Point. \$775,000.00 has previously been approved for preliminary engineering. \$775,000.00 of Division Strategic Transportation Investments will be <b>replaced with Build NC</b> <b>Bonds</b> funds. Additional funds of \$113,132.16 of <b>Build NC</b> <b>Bonds</b> funds are requested.	\$113,132.16
Montgomery Co. Div. 8 R-2527 STATEWIDE/ REGIONAL	WBS 35572.1.1 NC 24 - 27 from NC 73 to the Troy Bypass. \$4,792.020.19 has previously been approved for preliminary engineering. \$4,792,020.19 of Statewide/Regional Strategic Transportation Investments funds will be <b>replaced with Build NC Bonds</b> funds. Additional funds of \$412,645.44 of <b>Build NC Bonds</b> funds are requested. <b>This project has previously been</b> <b>identified as a Trust</b> Fund <b>Intrastate System project</b> .	\$412,645.44
Randolph Co. Div. 8 R-2536WM STATEWIDE	WBS 34450.4.8 US 64 (Asheboro Southern Bypass) from US 64 West of Asheboro to existing US 64 East of Asheboro and Zoo Connector from East of SR 2839 (Staleys Farm Road) to existing NC 159 Zoo entrance. \$20,971,099.00 has previously been approved for mitigation charges for permits. Additional funds are needed to cover expenditures that have or will exceed the previously authorized budget.	\$575,000.00
Randolph Co. Div. 8 U-5308 DIVISION	WBS 47028.1.2 SR 1547 (Finch Farm Road) from south of SR 3106 (Kennedy Road) to I-85. \$1,800,000.00 has previously been approved for preliminary engineering. \$1,433,457.99 of Division Strategic Transportation Investments funds will be <b>replaced</b> <b>with Build NC Bonds</b> funds.	\$0.00

K-8

## NCDOT July 2019 Board of Transportation Agenda Approval of Strategic Transportation Investments Funds

Town/ County Division PROJ. CATEGORY	Project Description	Estimated Cost
Forsyth Co. Div. 9 R-2247 STATEWIDE	WBS 34409.2.1 Winston Salem Northern Beltway from I-40 to US 52. \$896,902.00 has previously been approved for right of way. Additional funds are needed to cover expenditures that have or will exceed the previously authorized budget. This project has previously been identified as a Trust Fund Urban Loop project.	\$500,000.00
Forsyth Co. Div. 9 U-2729 DIVISION	WBS 34853.1.2 SR 1672 (Hanes Mill Road) from Museum Drive to SR 4000 (University Parkway). \$1,000,000.00 has previously been approved for preliminary engineering. \$715,342.13 of Division Strategic Transportation Investments funds will be <b>replaced</b> <b>with Build NC Bonds</b> funds.	\$0.00
Cabarrus/ Mecklenburg Cos. Div. 10 U-6032 DIVISION	WBS 46965.1.1 SR 2467 (Mallard Creek Road) / SR 1445 (Derita Road) from I-485 to Concord Mills Boulevard (SR 1445). \$1,050,000.00 has previously been approved for preliminary engineering. \$1,018,365.55 of Division Strategic Transportation Investments funds will be <b>replaced with Build NC Bonds</b> funds.	\$0.00
Mecklenburg Co. Div. 10 U-4713A DIVISION	WBS 39077.1.2 SR 3440 (McKee Road Extension) from SR 3448 (Pleasant Plains Road) to SR 1009 (John Street). \$435,000.00 has previously been approved for preliminary engineering. \$435,000.00 of Division Strategic Transportation Investments funds will be <b>replaced with Build NC Bonds</b> funds. Additional funds of \$241,456.84 of Build NC Bonds funds are requested.	\$241,456.84
Mecklenburg Co. Div. 10 U-5108 <b>BONUS ALLOCATION</b>	WBS 42370.2.2 Northcross Drive Extension from end of Northcross Drive to Westmoreland Road in Cornelius. \$1,193,750.00 additional Federal-Aid funds. (See page M-10 for Federal funding). Funds are needed for full right of way and utilities.	\$261,250.00

June 27, 2019

K-9

## NCDOT July 2019 Board of Transportation Agenda Approval of Strategic Transportation Investments Funds

Town/ County Division PROJ. CATEGORY	Project Description	Estimated Cost
Stanly Co. Div. 10 R-2530B REGIONAL	WBS 34446.1.6 NC 24 - 27 from Bird Road in Albemarle to west of the Pee Dee River. \$5,224,231.37 has previously been approved for preliminary engineering. \$5,224,231.37 of Regional Strategic Transportation Investments funds will be <b>replaced with Build</b> <b>NC Bonds</b> funds. Additional funds of \$260,269.79 of <b>Build NC</b> <b>Bonds</b> funds are requested. This project has previously been identified as a Trust Fund Intrastate System project.	\$260,269.79
Union Co. Div. 10 B-5243WM DIVISION	WBS 42845.4.1 Bridge #258 over South Fork Crooked Creek on SR 1008 and the intersection of SR 1009 and SR 1371. Initial funds are requested for mitigation charges for permits.	\$176,280.00
Lincoln/ Mecklenburg Cos. Divs. 10/12 R-5721 REGIONAL	WBS 50215.1.1 NC 73 from NC 16 Business in Lincoln County to SR 5544 (West Catawba Avenue) in Mecklenburg County. \$1,415,000.00 has previously been approved for preliminary engineering. Additional funds are needed to cover expenditures that have exceeded the previously authorized budget.	\$600,000.00
Watauga Co. Div. 11 B-5118WM DIVISION	WBS 42256.4.1 Replace Bridge #55 over Lance Creek on SR 1557. Initial funds are requested for mitigation charges for permits.	\$20,280.00
Wilkes Co. Div. 11 R-5759 DIVISION	WBS 44691.1.1 NC 115 from US 421 to 2nd Street. \$1,000,00.00 has previously been approved for preliminary engineering. \$721,164.40 of Division Strategic Transportation Investments funds will be <b>replaced with Build NC Bonds</b> funds.	\$0.00

K-10

## NCDOT July 2019 Board of Transportation Agenda Approval of Strategic Transportation Investments Funds

Town/ County Division PROJ. CATEGORY	Project Description	Estimated Cost
Cleveland Co. Div. 12 R-2707WM REGIONAL	WBS 34497.4.6 US 74 Shelby Bypass from East of NC 226 to East of NC 150. \$5,478,181.00 has previously been approved for mitigation charges for permits. Additional funds are needed to cover expenditures that have or will exceed the previously authorized budget.	\$155,000.00
Gaston Co. Div. 12 U-6038 DIVISION	WBS 46974.2.2 US 74 (Wilkinson Boulevard) from NC 7 (Catawba Street) to SR 2209 (Wesleyan Drive). Initial funds are requested for utilities.	\$40,000.00
Iredell Co. Div. 12 R-5100A DIVISION	WBS 41890.1.2 SR 1109 (Williamson Road) from I-77 to SR 1100 (Brawley School Road). \$500,000.00 has previously been approved for preliminary engineering. \$216,011.20 of Division Strategic Transportation Investments funds will be <b>replaced</b> <b>with Build NC Bonds</b> funds.	\$0.00
Iredell Co. Div. 12 U-5799 REGIONAL	WBS 44371.1.1 US 21 from SR 1933 to Fort Dobbs Road. \$637,721.22 has previously been approved for preliminary engineering. \$637,721.22 of Regional Strategic Transportation Investments funds will be <b>replaced with Build NC Bonds</b> funds. Additional funds of \$ 693,808.96 of <b>Build NC Bonds</b> funds are requested.	\$693,808.96
Iredell Co. Div. 12 U-5817 BONUS ALLOCATION	WBS 44389.2.1 Extend SR 1246(Fairview Road) over I-77 to connect with SR 1206 (Alcove Road) and construct parallel north-south connector road to SR 1109 (Williamson Road). \$4,812,500.00 additional Federal-Aid funds. (See page M-13 For Federal funding.) Funds are needed for full right of way and utilities.	\$4,487,500.00

Town/ County Division PROJ. CATEGORY	Project Description	Estimated Cost
Buncombe Co. Div. 13 U-6162 DIVISION	WBS 48616.1.1 SR 1332 (North Louisiana Avenue) from US 19/23 (Patton Avenue) to SR 1338 (Emma Road). \$10,000.00 has previously been approved for preliminary engineering. Additional funds are requested.	\$540,000.00
Buncombe Co. Div. 13 U-6163 DIVISION	WBS 48618.1.1 SR 3116 (Mills Gap Road) at SR 3136 (Cane Creek Road) intersection. \$10,000.00 has previously been approved for preliminary engineering. Additional funds are requested.	\$150,000.00
Burke Co. Div. 13 U-6123 REGIONAL	WBS 48388.1.1 US 64 (Burkemont Avenue) at US 70 (West Fleming Drive). \$10,000.00 has previously been approved for preliminary engineering. Additional funds are requested.	\$210,000.00
McDowell Co. Div. 13 U-5818 DIVISION	WBS 44390.1.1 SR 1001 (Sugar Hill Road) from I-40 westbound ramps to 0.3 mile west of I-40 eastbound ramps. \$604,848.20 has previously been approved for preliminary engineering. \$604,848.20 of Division Strategic Transportation Investments funds will be <b>replaced with Build NC Bonds</b> funds. Additional funds of \$541,848.83 of <b>Build NC Bonds</b> funds are requested.	\$541,848.83
Rutherford Co. Div. 13 R-5880 REGIONAL	WBS 48385.1.1 US 221 at SR 2201 (Thunder Road)/SR 1005 (Coxe Road). \$10,000.00 has previously been approved for preliminary engineering. Additional funds are requested.	\$150,000.00

Town/ County Division PROJ. CATEGORY	Project Description	Estimated Cost
Rutherford Co. Div. 13 U-5833 DIVISION	WBS 50225.1.1 SR 2241 (Oak Street) from SR 2159 (Pine Ridge Road) to US 74. \$674,000.00 has previously been approved for preliminary engineering. Additional funds of \$718,667.60 of <b>Build NC Bonds</b> funds are requested.	\$718,667.60
Cherokee Co. Div. 14 R-5735 DIVISION	WBS 50193.1.1 US 19 / US 74 / US 64 / US 129 from the end of 4-lane divided section to US 19 Business (Hiwassee Street). \$4,178,393.00 has previously been approved for preliminary engineering. \$2,002,863.12 of Division Strategic Transportation Investments funds will be <b>replaced with Build NC Bonds</b> funds.	\$0.00
Cherokee Co. Div. 14 R-5735 DIVISION	WBS 50193.2.1 US 19 / US 74 / US 64 / US 129 from the end of 4-lane divided section to US 19 Business (Hiwassee Street). \$1,300,000.00 has previously been approved for full right of way and utilities. Additional funds are needed to cover expenditures that have or will exceed the previously authorized budget.	\$915,000.00
Clay Co. Div. 14 R-5742 DIVISION	WBS 46325.1.D1 NC 175 from Georgia State Line to US 64, upgrade roadway. \$1,948,893.00 has previously been approved for preliminary engineering. \$1,911,194.94 of Division Strategic Transportation Investments funds will be <b>replaced with Build NC Bonds</b> funds.	\$0.00
Clay Co. Div. 14 R-5742 DIVISION	WBS 46325.2.1 NC 175 from Georgia State Line to US 64, upgrade roadway. \$2,750,000.00 has previously been approved for full right of way and utilities. Additional funds are needed to cover expenditures that have or will exceed the previously authorized budget.	\$450,000.00

Town/ County Division PROJ. CATEGORY	Project Description	Estimated Cost
Haywood Co. Div. 14 U-5839 DIVISION	WBS 50230.1.1 US 276 (Russ Avenue) from US 23/74 to US 23 Business (Main Street). \$2,743,401.00 has previously been approved for preliminary engineering. \$1,909,140.12 of Division Strategic Transportation Investments funds will be <b>replaced with Build</b> <b>NC Bonds</b> funds.	\$0.00
Haywood Co. Div. 14 U-5888 DIVISION	WBS 44625.2.1 Intersection of US 23 Business (North Main Street) and Walnut Street. \$950,000.00 has previously been approved for full right of way. Additional funds are needed to cover expenditures that have or will exceed the previously authorized budget.	\$1,100,000.00
Haywood Co. Div. 14 U-5888 DIVISION	WBS 44625.1.1 Intersection of US 23 Business (North Main Street) and Walnut Street. \$461,484.00 has previously been approved for preliminary engineering. Additional funds are requested.	\$212,000.00
Henderson Co. Div. 14 I-4400C REGIONAL	WBS 34232.2.5 I-26 from US 25 Business (Exit 44) to NC 280 (Exit 40). \$2,000,000.00 has previously been approved for full right of way. Additional funds are needed to cover expenditures that have or will exceed the previously authorized budget.	\$1,640,000.00
Henderson Co. Div. 14 R-5207C DIVISION	WBS 45393.3.5 SR 1006 (Howard Gap Road) from SR 1539 (Jackson Road) to US 25 in Fletcher. \$956,348.00 has previously been approved for construction. Additional funds are needed to cover expenditures that have or will exceed the previously authorized budget.	\$350,000.00

Town/ County Division PROJ. CATEGORY	Project Description	Estimated Cost
Henderson Co. Div. 14 U-5840 DIVISION	WBS 50231.1.D1 SR 1547 (Old Airport Road) from US 25 to Mills Gap Road. \$1,182,367.95 has previously been approved for preliminary engineering. \$81,367.95 of Division Strategic Transportation Investments funds will be <b>replaced with Build NC Bonds</b> funds. Additional funds of \$1,139,367.78 of <b>Build NC Bonds</b> funds are requested.	\$1,139,367.78
Henderson Co. Div. 14 U-5840 DIVISION	WBS 50231.2.1 SR 1547 (Old Airport Road) from US 25 to Mills Gap Road. \$1,940,000.00 has previously been approved for right of way. Additional funds are requested.	\$357,000.00
Henderson Co. Div. 14 U-6124 REGIONAL	WBS 48386.1.1 NC 280 (Boylston Highway) at NC 191 (Haywood Road) to NC 191 (Old Haywood Road). \$10,000.00 has previously been approved for preliminary engineering. Additional funds are requested.	\$280,000.00
Jackson Co. Div. 14 R-5881 REGIONAL	WBS 48375.1.1 US 64 at NC 107. \$10,000.00 has previously been approved for preliminary engineering. Additional funds are requested.	\$450,000.00
Macon Co. Div. 14 R-5734A DIVISION	WBS 50192.2.1 US 23/ US 441 from US 64 to SR 1652 (Wide Horizon Drive) / SR 1152 (Belden Circle). \$1,700,000.00 has previously been approved for full right of way and utilities. Additional funds are needed to cover expenditures that have or will exceed the previously authorized budget.	\$1,120,000.00

Town/ County Division PROJ. CATEGORY	Project Description	Estimated Cost
Macon Co. Div. 14 R-5734B REGIONAL	WBS 50192.1.2 US 23 / US 441 from SR 1652 (Wide Horizon Drive) / SR 1152 (Belden Circle) to SR 1649 (Prentiss Bridge Road). \$975,000.00 has previously been approved for preliminary engineering. \$685,480.54 of Regional Strategic Transportation Investments funds will be <b>replaced with Build NC Bonds</b> funds.	\$0.00
Macon Co. Div. 14 R-5846 DIVISION	WBS 47089.1.1 NC 106 (Dillard Road) from Georgia State Line to US 64 (Main Street) in Highlands. \$1,100,000.00 has previously been approved for preliminary engineering. Additional funds are requested.	\$317,000.00
Polk Co. Div. 14 I-4729 REGIONAL/ DIVISION	WBS 34243.1.3 I-26/ US 74/ NC 108 interchange. \$2,435,000.00 has previously been approved for preliminary engineering. Additional funds are requested.	\$43,000.00
Polk Co. Div. 14 I-4729A REGIONAL	WBS 34243.3.2 I-26 / US 74 / NC 108 interchange. \$26,400,000.00 has previously been approved for construction. Additional funds are requested.	\$2,500,000.00
Swain Co. Div. 14 R-5843 DIVISION	WBS 47085.1.1 SR 1321 (Bryson Walk), SR 1336 (Depot Street) from SR 1323 (Slope Street) to SR 1336 (Deep Creek Road). Improve intersection. \$600,000.00 has previously been approved for preliminary engineering. Additional funds are needed to cover expenditures that have or will exceed the previously authorized budget.	\$125,000.00

Town/ County Division PROJ. CATEGORY	Project Description	Estimated Cost
Swain Co. Div. 14 R-5843 DIVISION	WBS 47085.2.1 SR 1321 (Bryson Walk), SR 1336 (Depot Street) from SR 1323 (Slope Street) to SR 1336 (Deep Creek Road). Improve intersection. \$100,000.00 has previously been approved for full right of way and utilities. Additional funds are needed to cover expenditures that have or will exceed the previously authorized budget.	\$585,000.00
Transylvania Co. Div. 14 R-5882 REGIONAL	WBS 48376.1.1 US 64 (South Broad Street) at US 64 Business (South Caldwell Street) / SR 1116 (North Country Club Road) intersection. \$10,000.00 has previously been approved for preliminary engineering. Additional funds are requested.	\$516,000.00
Statewide M-0392 STATEWIDE/ REGIONAL/ DIVISION	WBS 40290.1.2 Hydraulics and preliminary engineering for miscellaneous projects. \$2,229,436.00 has previously been approved for preliminary engineering. Additional funds are requested for support of 2D modeling of Lumber River and I-95 in Lumberton to support impact analysis and design requirements using 40% Statewide (\$164,000.00) / 30% Regional (\$123,000.00) / 30% Division (\$123,000.00) Tier funding.	\$410,000.00
Statewide F-5703B DIVISION	WBS 47256.3.2 Two support/anchor tugs, one support tug and three barges. \$4,200,000.00 has previously been approved for construction. Additional funds are requested.	\$4,600,000.00
Statewide M-0479 STATEWIDE/ REGIONAL/ DIVISION	WBS 46314.1.S1 Statewide project development and environmental analysis, preliminary engineering for miscellaneous projects. \$9,530,000.00 has previously been approved for preliminary engineering. Additional funds are requested for additional design work. Additional funds are requested using 40% Statewide (\$1,000,000.00) / 30% Regional (\$750,000.00) / 30% Division (\$750,000.00) Tier funding.	\$2,500,000.00

STATEWIDE STRATEGIC TRANSPORTATION INVESTMENTS	9 PROJECTS	\$3,105,000.00
REGIONAL STRATEGIC TRANSPORTATION INVESTMENTS	23 PROJECTS	\$11,239,409.34
DIVISION STRATEGIC TRANSPORTATION INVESTMENTS	39 PROJECTS	\$22,904,094.41
STATEWIDE/DIVISION TRANSPORTATION INVESTMENTS	3 PROJECTS	\$1,765,679.91
STATEWIDE/REGIONAL TRANSPORTATION INVESTMENTS	1 PROJECTS	<b>\$</b> 412,645.44
STATEWIDE/REGIONAL/DIVISION TRANSPORTATION INVESTMENTS	2 PROJECTS	<b>\$</b> 2,910,000.00
REGIONAL/DIVISION TRANSPORTATION INVESTMENTS	1 PROJECTS	<b>\$</b> 43,000.00
BONUS ALLOCATION STRATEGIC TRANSPORTATION INVESTMENTS	2 PROJECTS	\$4,748,750.00
STRATEGIC TRANSPORTATION INVESTMENTS	80 PROJECTS	\$47,128,579.10

Town/ County Division PROJ. CATEGORY	Project Description	Estimated Cost
Carteret Co. Div. 2 SS-4902DH	WBS 48742.1.2 SR 1124 (Nine Mile Road/Nine Foot Road) between NC 24 and US 70. Initial Spot Safety preliminary engineering funds are needed for warning sign revisions. File 02-18-54444P	\$5,000.00
New Bern/ Craven Co. Div. 2 SS-4902DE	WBS 48739.1.2 NC 55 (Neuse Boulevard) at SR 1309/SR 1402 (Glenburnie Road). Initial Spot Safety preliminary engineering funds are needed for traffic signal, signing, and pavement marking revisions. File 02-17-46888P	\$5,000.00
New Bern/ Craven Co. Div. 2 SS-4902DF	WBS 48740.1.2 SR 1395 (Martin Luther King Boulevard) at Degrafenreid Avenue/Jefferson Avenue; SR 1395 at SR 1215 (Simmons Street; SR 1395 at Pinetree Drive; SR 1395 at Hotel Drive; SR 1395 at US 70 Westbound Ramps; US 17 Business (Martin Luther King Boulevard) at US 70 Eastbound Ramps; US 17 Business at New Bern Mall/Walmart; US 17 Business at Lowe's Boulevard; US 17 Business at Red Robin Lane; US 17 Business at McCarthy Boulevard. Initial Spot Safety preliminary engineering funds are needed for traffic signal revisions. File 02-18-52752P	\$30,000.00
Pitt Co. Div. 2 SS-4902DG	WBS 48741.1.2 SR 1206 (Bell Arthur Road) between 0.07 mile west of SR 1208 (Kinsaul-Willoughby Road) and 0.15 mile southeast of SR 1127 (Frog Level Road). Initial Spot Safety preliminary engineering funds are needed for warning sign and pavement marking revisions, supplemental Stop sign and monolithic island construction on SR 1127, and shoulder improvements. File 02-18-53594P	\$30,000.00
Wilmington/ New Hanover Co. Div. 3 SS-4903EC	WBS 48743.1.2 US 17 Business (Market Street) and US 17 Business (3rd Street). Initial Spot Safety preliminary engineering funds are needed for traffic signal revisions. File 03-19-48672P	\$10,000.00

Town/ County Division PROJ. CATEGORY	Project Description	Estimated Cost
Jacksonville/ Onslow Co. Div. 3 SS-4903ED	WBS 48744.1.2 SR 1308 (Gumbranch Road) and Williamsburg Parkway. Initial Spot Safety preliminary engineering funds are needed for traffic signal revisions. File 03-19-48239P	\$9,000.00
Jacksonville/ Onslow Co. Div. 3 SS-4903EE	WBS 48745.1.2 US 17 Business (Wilmington Highway) and SR 1400 (Broadhurst Road). Initial Spot Safety preliminary engineering funds are needed for traffic signal revisions. File 03-19-54178P	\$4,000.00
Jacksonville/ Onslow Co. Div. 3 SS-4903EG	WBS 48782.1.2 SR 1336 (Henderson Drive) in the vicinity of Jacksonville High School. Initial Spot Safety preliminary engineering funds are needed for pedestrian hybrid beacon installation. File 03-19-56341P	\$12,000.00
Johnston Co. Div. 4 SM-5704E	WBS 48803.1.1 US 70 Business at Town Centre Boulevard. Initial Spot Mobility preliminary engineering funds are needed for traffic signal and pavement marking revisions for a dynamic left turn intersection. File 04-19-57270P	\$10,000.00
Johnston Co. Div. 4 SM-5704E	WBS 48803.3.1 US 70 Business at Town Centre Boulevard. Initial Spot Mobility construction funds are needed for traffic signal and pavement marking revisions for a dynamic left turn intersection. File 04-19-57270C	\$40,000.00

Town/ County Division PROJ. CATEGORY	Project Description	Estimated Cost
Johnston Co. Div. 4 SS-4904EY	WBS 48746.1.2 NC 42 between Johnson Estate Road and the US 70 westbound ramps. Initial Spot Safety preliminary engineering funds are needed for pavement marking and signing revisions. File 04-19-55811P	\$1,000.00
Cary/ Wake Co. Div. 5 SM-5705AE	WBS 48802.1.1 SR 1009 (Tryon Road) at SR 3977 (Cary Parkway). Initial Spot Mobility preliminary engineering funds are needed for traffic signal and pavement marking revisions for a dynamic left turn intersection. File 05-19-57095P	\$5,000.00
Cary/ Wake Co. Div. 5 SM-5705AE	WBS 48802.3.1 SR 1009 (Tryon Road) at SR 3977 (Cary Parkway). Initial Spot Mobility construction funds are needed for traffic signal and pavement marking revisions for a dynamic left turn intersection. File 05-19-57095C	\$40,000.00
Cary/ Wake Co. Div. 5 SM-5705AE	WBS 48802.2.1 SR 1009 (Tryon Road) at SR 3977 (Cary Parkway). Initial Spot Mobility right of way and utilities funds are needed for traffic signal and pavement marking revisions for a dynamic left turn intersection. File 05-19-57095R	\$10,000.00
Harnett Co. Div. 6 SS-4906ED	WBS 48757.1.2 SR 1006 (Old Stage Road) at SR 1532 (Langdon Road). Initial Spot Safety preliminary engineering funds are needed for All-Way Stop installation. File 06-19-56083P	\$1,000.00

Town/ County Division PROJ. CATEGORY	Project Description	Estimated Cost
Robeson Co. Div. 6 SS-4906EE	WBS 48758.1.2 NC 211 at SR 1318 (McQueen Road). Initial Spot Safety preliminary engineering funds are needed for All-Way Stop installation. File 06-19-56141P	\$1,000.00
Guilford Co. Div. 7 SS-4907CN	WBS 48759.1.2 SR 1113 (Kivett Drive) at SR 1145 (Riverdale Drive) east of High Point. Initial Spot Safety preliminary engineering funds are needed for All-Way Stop and flasher installation, and radius improvements. File 07-19-5963P	\$5,000.00
Davidson Co. Div. 9 SS-4909CM	WBS 48761.1.2 NC 150 northbound from north of Freyes Creek northward to SR 3271 (Meadowlark Drive). Initial Spot Safety preliminary engineering funds are needed for shoulder improvements and guardrail installation. File 09-19-5958P	\$25,000.00
Mecklenburg Co. Div. 10 SM-5710C	WBS 47660.2.1 I-485 at SR 1004 (Lawyers Road) near Charlotte. \$75,000 in Spot Mobility right of way and utilities funds has previously been approved for widening and turn lane construction. Funds will not be needed, therefore, reduce funds and close. File 10-16-253-1-1	-\$75,000.00
Mecklenburg Co. Div. 10 SM-5710C	WBS 47660.3.1 I-485 at SR 1004 (Lawyers Road) near Charlotte. \$400,000.00 in Spot Mobility construction funds has previously been approved for widening and turn lane construction. Additional funds are needed due to an increase in construction costs. File 10-16-253-1-2	\$160,000.00

Town/ County Division PROJ. CATEGORY	Project Description	Estimated Cost
Mint Hill/ Mecklenburg Co. Div. 10 SS-4910DP	WBS 48762.1.2 SR 5223 (Wilgrove Mint Hill Road) between NC 51 and Pine Hill Road. Initial Spot Safety preliminary engineering funds are needed for roadway improvements. File 10-18-208P	\$5,000.00
Charlotte/ Mecklenburg Co. Div. 10 SS-4910DQ	WBS 48763.1.2 SR 1009 (Monroe Road) at Ashmore Drive. Initial Spot Safety preliminary engineering funds are needed for sight distance improvements and pedestrian refuge installation. File 10-18-227P	\$20,000.00
Wesley Chapel/ Union Co, Div. 10 SM-5710E	WBS 47905.2.1 SR 1346 (Potter Road) and SR 1162 (Wesley Chapel Road) in Wesley Chapel. \$20,000.00 in Spot Mobility right of way and utilities funds has previously been approved for roundabout installation. This project was set up only as a 20% state match to allocated STBGDA (Surface Transportation Block Grant Program - Direct Attributable) funds for this location. U-6087 (47882) will construct the project. Transfer \$20,000.00 from SM-5710E (47905.2.1) to cover the 20% state match needed, and then close WBS 47905.2.1. File 10-17-211-1	\$0.00
Monroe/ Union Co. Div. 10 SM-5710G	WBS 47907.3.1 US 74 and NC 200 in Monroe. \$250,000.00 in Spot Mobility construction funds has previously been approved for turn lane construction. Additional funds are needed due to an increase in construction costs. File 10-17-277-3	\$200,000.00
Monroe/ Union Co. Div. 10 SM-5710G	WBS 47907.2.1 US 74 and NC 200 in Monroe. \$50,000.00 in Spot Mobility right of way and utilities funds has previously been approved for turn lane construction. Additional funds are needed due to an increase in right of way and utilities costs. File 10-17-277-2	\$50,000.00

Town/ County Division PROJ. CATEGORY	Project Description	Estimated Cost
Monroe/ Union Co. Div. 10 SM-5710G	WBS 47907.1.1 US 74 and NC 200 in Monroe. \$25,000.00 in Spot Mobility preliminary engineering funds has previously been approved for turn lane construction. Additional funds are needed due to an increase in preliminary engineering costs. File 10-17-277-1	\$20,000.00
Avery Co. Div. 11 SS-4911BF	WBS 48766.1.2 US 221 Between NC 194 and SR 1503 (Mill Timber Creek Road). Initial Spot Safety preliminary engineering funds are needed for guardrail installation. File 11-18-204P	\$5,000.00
Boone/ Watauga Co. Div. 11 SS-4911BD	WBS 48764.1.2 US 321/US 421/W. King Street at SR 1102 (Water Street). Initial Spot Safety preliminary engineering funds are needed for traffic signal revisions. File 11-19-200P	\$5,000.00
Watauga Co. Div. 11 SS-4911BE	WBS 48765.1.2 NC 194 in the vicinity of SR 1328 (Brookshire Road). Initial Spot Safety preliminary engineering funds are needed for installation of an electronic LED (solar powered) blinker sign, reflectors on existing guardrail, and wider edge lines. File 11-19-201P	\$1,000.00
Lincolnton/ Lincoln Co. Div. 12 SS-4912CZ	WBS 48767.1.2 NC 27/150 (East Main Street) at SR 1001 (Salem Church Road). Initial Spot Safety preliminary engineering funds are needed for traffic signal and pavement marking revisions. File 12-19-200P	\$5,000.00

According to Executive Order No. 2 and G.S. 143B-350(g) the Board is requested to concur with staff recommendations and delegate authority to the Secretary to approve Funds for Specific Spot Safety and Spot Mobility Improvement Projects

Town/ County Division PROJ. CATEGORY	Project Description	Estimated Cost
Burke Co. Div. 13 SS-4913DA	WBS 48768.1.2 NC 181 from SR 1414 to SR 1263 near Morganton. Initial Spot Safety preliminary engineering funds are needed for centerline rumble stripes installation. File 13-19-200P	\$10,000.00
McDowell Co. Div. 13 SS-4913DB	WBS 48769.1.2 NC 226 from US 64 to SR 1794 near Marion. Initial Spot Safety preliminary engineering funds are needed for centerline rumble stripes installation. File 13-19-201P	\$10,000.00
Cherokee Co. Div. 14 SS-4914DT	WBS 48771.1.2 SR 1428 (Airport Rd.) from SR 1374 to 0.4 mile west of SR 1376 near Marble. Initial Spot Safety preliminary engineering funds are needed for guardrail installation. File 14-19-203P	\$5,000.00
Transylvania Co. Div. 14 SS-4914DS	WBS 48770.1.2 US 64 from US 178 to SR 1337 near Rosman. Initial Spot Safety preliminary engineering funds are needed for centerline rumble stripes installation. File 14-19-201P	\$5,000.00

ITEM L SUMMARY

34 PROJECTS

\$669,000.00

### **Division 1**

#### **Rail Program**

Town/ County/PROJ CATEGORY	Project Description	Estimated Cost
Northampton Co. Z-5700AA DIVISION	44803.3.28, RR-1314(008) Railway-Highway Grade Crossing Safety Project at SR 1314 (Pleasant Grove Road) and CSX Crossing #630 105C near Gumberry. Funds are needed for construction to revise grade crossing signals and gates.	\$270,000.00 Cost \$243,000.00 Fed. \$27,000.00 State
	Supportive Services Work Program	
Pasquotank Co. M-0460AJ EXEMPT	50084.1.19, NST-0NST(018) National Summer Transportation Institute (NSTI) Grants. Funds are needed for the 2019 NSTI High School Student Program at Elizabeth City State University (ECSU).	\$49,777.00 Cost \$49,777.00 Fed.
Pasquotank Co. M-0460AK EXEMPT	50084.1.20, NST-0NST(019) National Summer Transportation Institute (NSTI) Grants. Funds are needed for the 2019 NSTI Middle School Student Program at Elizabeth City State University (ECSU).	\$59,595.00 Cost \$59,595.00 Fed.

#### **Division 2**

## Safety

Town/ County/PROJ CATEGORY	Project Description	Estimated Cost
Pitt Co. W-5702N REGIONAL	44848.3.14, HSIP-0011(041) NC 11 at SR 1131 (Reedy Branch Road) in Winterville. Funds are needed for construction to install super street.	\$677,000.00 Cost \$609,300.00 Fed. \$67,700.00 State

#### Rural

Craven Co.	34360.2.5, NHF-0070(049)	\$40,000.00 Cost
R-1015	US 70 (Havelock Bypass) from north of Pine Grove to just	\$32,000.00 Fed.
DIVISION/ REGIONAL	north of the Carteret County Line. \$4,000,000.00 has previously been approved for utilities. Additional funds are needed as requested.	\$8,000.00 State

#### **Division 3**

## Urban

Town/ County/PROJ CATEGORY	Project Description	Estimated Cost
New Hanover Co. U-3338C REGIONAL	34932.2.5, STP-1175(011) SR 1175 (Kerr Avenue) at the US 74 (Martin Luther King, Jr. Parkway) interchange in Wilmington. \$400,000.00 has previously been approved for utilities. Additional funds are needed as requested.	\$1,175,000.00 Cost \$940,000.00 Fed. \$235,000.00 State
	Safety	
Brunswick Co. W-5703Q REGIONAL	44849.2.17, HSIP-0130(012) NC 130 (Whiteville Road) at SR 1321 (Longwood Road) and SR 1330 (Waccamaw School Road). Funds are needed for full right of way and utilities.	\$270,000.00 Cost \$243,000.00 Fed. \$27,000.00 State
New Hanover Co. W-5703R REGIONAL	44849.1.18, HSIP-0132(013) NC 132 (South College Road) at Bragg Drive. Funds are needed for preliminary engineering.	\$112,000.00 Cost \$100,800.00 Fed. \$11,200.00 State

\$109,680.00 Local

## NCDOT July 2019 Board of Transportation Agenda Approval of Funds for Specific Federal - Aid Projects

### **Division 4**

#### Safety

Town/ County/PROJ CATEGORY	Project Description	Estimated Cost
Divisionwide W-5704Z STATEWIDE	44850.3.26, HSIP-00SS(056) Install thermoplastic pavement markings along various routes in Highway Division 4. Funds are needed for construction based on the estimate from the 12-Month Tentative Letting List published May 28, 2019.	\$5,838,000.00 Cost \$5,254,200.00 Fed. \$583,800.00 State
Wayne Co. W-5704F REGIONAL	44850.2.6, HSIP-0581(030) NC 581 between SR 1317 (Buck Swamp Road) and SR 1324 (Nor-Am Road). Funds are needed for full right of way and utilities.	\$252,418.00 Cost \$227,176.00 Fed. \$25,242.00 State
	Supportive Services Work Program	
Halifax Co. M-0460AL EXEMPT	50084.1.24, NST-0NST(023) National Summer Transportation Institute (NSTI) Grants. Funds are needed for the 2019 NSTI Student Program at Roanoke-Chowan Community College.	\$51,889.00 Cost \$51,889.00 Fed.
	Rural	
Edgecombe Co. R-5784DF	44914.3.14, TAP-0441(016) ADA Ramps (Americans with Disabilities Act) for areas with populations > 5,000. Funds are needed for construction to	\$945,900.00 Cost \$756,720.00 Fed. \$79,500.00 State

install concrete curb ramps and retrofit existing ramps.

DIVISION

#### **Division 5**

#### **Congestion Mitigation**

Town/ County/PROJ CATEGORY	Project Description	Estimated Cost
Wake Co. C-5604IA EXEMPT	43714.3.3, CMS-0540(032) Panther Creek Greenway including bridge over Panther Creek and a grade separated crossing at I-540 and Green Level Church Road in Cary. \$1,257,300.00 has previously been approved for construction. Additional funds are needed as requested to install the greenway.	\$2,850,000.00 Cost \$1,425,000.00 Fed. \$1,425,000.00 Local
Wake Co. C-5604ID EXEMPT	43714.2.16, CMAQ-0503(035) Higgins Greenway Expansion Project (Phase 3) to extend greenway approximately 0.8 mile toward downtown Cary. Funds are needed for full right of way and utilities.	\$1,900,000.00 Cost \$1,520,000.00 Fed. \$380,000.00 Local

#### Urban

Wake Co.	44111.3.10, TAPDA-0517(012)	\$210,000.00 Cost
U-5530NA	Research Triangle Park (RTP) / Morrisville Davis Drive	\$105,000.00 Fed.
DIVISION	Trailway Project. \$2,330,000.00 has previously been approved for construction. Additional funds are needed as requested to complete the trail.	\$105,000.00 State

### Safety

Divisionwide	44851.3.26, HSIP-00SS(023)	\$690,000.00 Cost
W-5705Z	Various Interstate and National Highway System routes in	\$621,000.00 Fed.
STATEWIDE	Highway Division 5. Funds are needed for construction to replace guardrail end units.	\$69,000.00 State

### Supportive Services Work Program

Vance Co.	50084.1.23, NST-0NST(022)	\$30,485.00	Cost
M-0460EB	National Summer Transportation Institute (NSTI) Grants.	\$30,485.00	Fed.
EXEMPT	Funds are needed for the 2019 NSTI Student Program at		
	Vance-Granville Community College.		

#### **Division 6**

## Bridge

Town/ County/PROJ CATEGORY	Project Description	Estimated Cost
Cumberland Co. B-4091(L) REGIONAL	33449.2.3, BRSTBG-0095(052) Landscaping - Bridge #85 over Cape Fear River on SR 1737 in Fayetteville (Combined with B-4949(L): Landscaping for Bridge #61 over Cross Creek on I-95 Business / US 301). \$142,231.00 has previously been approved for landscape development. Additional funds are needed as requested for landscaping.	\$192,800.00 Cost \$192,800.00 Fed.
Cumberland Co. B-4490 STATEWIDE	33727.2.FSU1, BRNHS-0024(024) Replace Bridge #116 over two railways and Hillsboro Street on NC 24 / NC 210 in Fayetteville. \$860,000.00 has previously been approved for utilities. Additional funds are needed as requested.	\$2,000,000.00 Cost \$1,600,000.00 Fed. \$400,000.00 State
	Supportive Services Work Program	
Robeson Co. M-0460FC EXEMPT	50841.1.22, NST-0NST(021) National Summer Transportation Institute (NSTI) Grants. Funds are needed for the 2019 NSTI Student Program at University of North Carolina Pembroke.	\$39,269.00 Cost \$39,269.00 Fed.
	Rural	

Cumberland	351963.24, NHP-0295(006)	\$310,000.00 Cost
Co.	Landscaping - Fayetteville Outer Loop from SR 1007 (All	\$248,000.00 Fed.
X-0002CC(L) STATEWIDE	American Freeway) to east of US 401 (Ramsey Street). Funds are needed for landscaping.	\$62,000.00 State

#### **Division 7**

#### Safety

Town/ County/PROJ CATEGORY	Project Description	Estimated Cost
Orange Co. W-5707K DIVISION	44853.3.11, HSIP-1010(016) Franklin Street Pedestrian Improvement Project - SR 1010 (West Franklin Street) between Graham Street and Brewer Lane, including the SR 1927 / SR 1771 (Merritt Mill Road) intersection in Chapel Hill. Funds are needed for construction to install pedestrian accommodations.	\$100,000.00 Cost \$90,000.00 Fed. \$10,000.00 State
	Supportive Services Work Program	
Guilford Co. M-0460GD EXEMPT	50084.1.21, NST-0NST(020) National Summer Transportation Institute (NSTI) Grants. Funds are needed for the 2019 NSTI Student Program at North Carolina A&T State University.	\$63,168.00 Cost \$63,168.00 Fed.

## **Bicycle and Pedestrian**

Guilford Co.	41823.3.21, STPDA-0708(042)	\$5,532,500.00 Cost
EL-5101DL	Various sidewalk projects in Greensboro. Funds are needed	\$4,426,000.00 Fed.
DIVISION	for construction to install sidewalks.	\$1,106,500.00 Local

## **Division 8**

### **Rail Program**

Town/ County/PROJ CATEGORY	Project Description	Estimated Cost
Moore Co. Z-5700HB DIVISION	44803.3.35, RR-0829(009) Railway-Highway Grade Crossing Safety Project at Saint Andrews Drive and Aberdeen Carolina & Western Railway (ACWR) Crossing #465 770G in Pinehurst. Funds are needed for construction to revise grade crossing signals and gates.	\$260,000.00 Cost \$234,000.00 Fed. \$26,000.00 State
Randolph Co. Z-5700HC DIVISION	44803.3.36, RR-1689(002) Railway-Highway Grade Crossing Safety Project at SR 1689 (Stewart Street) and Norfolk Southern Crossing #722 431L near Sophia. Funds are needed for construction to revise grade crossing signals and gates.	\$325,000.00 Cost \$292,500.00 Fed. \$32,500.00 State

### **Division 9**

#### Supportive Services Work Program

Town/ County/PROJ CATEGORY	Project Description	Estimated Cost
Forsyth Co. M-0460IA EXEMPT	50084.1.25, NST-0NST(024) National Summer Transportation Institute (NSTI) Grants. Funds are needed for the 2019 NSTI Student Program at Winston-Salem State University.	\$36,106.00 Cost \$36,106.00 Fed.

### **Division 10**

### **Congestion Mitigation**

Town/ County/PROJ CATEGORY	Project Description	Estimated Cost
Cabarrus Co. C-4916C EXEMPT	44016.3.4, CMS-1034(009) Oakwood Avenue Sidewalk Project along Oakwood Avenue from Windsor Drive to Rogers Lake Road in Kannapolis. \$920,875.00 has previously been approved for construction. Additional funds are needed as requested to install sidewalks.	\$1,436,000.00 Cost \$1,148,800.00 Fed. \$287,200.00 Local
	Urban	
Mecklenburg Co. U-5108 DIVISION	42370.2.2, STBGDA-1001(093) Northcross Drive Extension from NC 73 in Huntersville to Westmoreland Road in Cornelius. This project also includes \$261,250.00 of Strategic Transportation Investment (STI) Bonus Allocation funds (see page K-8 for State STI funding). Funds are needed for full right of way and utilities. This is a Strategic Transportation Investments Transition project.	\$1,193,750.00 Cost \$955,000.00 Fed. \$238,750.00 State
Union Co. U-5987 DIVISION	45966.3.1, STBGDA-1001(078) SR 1367 (Unionville Indian Trail Road) and SR 1515 (Sardis Church Road). Funds are needed for construction to install roundabout and intersection improvements.	\$2,210,000.00 Cost \$1,657,500.00 Fed. \$552,500.00 Local
Union Co. U-6087 DIVISION	47882.2.1, STBGDA-1003(170) SR 1346 (Potter Road) at SR 1162 (Wesley Chapel Road). Funds are needed for full right of way and utilities.	\$100,000.00 Cost \$59,000.00 Fed. \$20,000.00 State \$21,000.00 Local
	Bridge	

## Bridge

Cabarrus Co.	46090.2.1, BRZ-1132(010)	\$60,000.00 Cost
B-5375	Replace Bridge #137 over Dutch Buffalo Creek on SR 1132.	\$48,000.00 Fed.
DIVISION	Funds are needed for full right of way and utilities.	\$12,000.00 State

# **Division 10 (Continued)**

### Safety

Town/ County/PROJ CATEGORY	Project Description	Estimated Cost
Mecklenburg Co. W-5710GB REGIONAL	44856.3.33, HSIP-0052(058) US 52 from the Norwood City Limits northward to NC 138. Funds are needed for construction to install intersection improvements.	\$1,184,500.00 Cost \$1,066,050.00 Fed. \$118,450.00 State
Mecklenburg Co. W-5710R REGIONAL	44856.2.18, HSIP-0051(033) NC 51 from SR 3687 (Park Road) to SR 3611 (Carmel Road). Funds are needed for full right of way and utilities.	\$600,000.00 Cost \$540,000.00 Fed. \$60,000.00 State
Stanly Co. W-5710AF DIVISION	44856.2.34, HSIP-1200(099) SR 1200 (Bethel Church Road) and SR 1211 (Coley Store Road) near Locust. Funds are needed for full right of way and utilities.	\$100,000.00 Cost \$90,000.00 Fed. \$10,000.00 State
Union Co. W-5710Q REGIONAL	44856.3.17, HSIP-0205(004) NC 205 at NC 218 in Union County. Funds are needed for construction to install roundabout.	\$875,000.00 Cost \$787,500.00 Fed. \$87,500.00 State
	Supportive Services Work Program	
Mecklenburg Co.	50084.1.26, NST-0NST(025) National Summer Transportation Institute (NSTI) Grants.	\$54,397.00 Cost \$54,397.00 Fed.

Mecklenburg	50084.1.26, NST-0NST(025)	\$54,397.00 Cost
Co.	National Summer Transportation Institute (NSTI) Grants.	\$54,397.00 Fed.
M-460JA	Funds are needed for the 2019 NSTI Student Program at	
EXEMPT	Johnson C. Smith University.	

# **Division 10 (Continued)**

#### **Bicycle and Pedestrian**

Town/ County/PROJ CATEGORY	Project Description	Estimated Cost
Cabarrus Co. EB-5844 DIVISION	47301.1.1, TAP-2154(003) Little Texas Road Sidewalk Project to install sidewalks along SR 2154 (Little Texas Road) from SR 2180 (Lane Street) to NC 3 (Dale Earnhardt Boulevard) in Kannapolis. Funds are needed for preliminary engineering.	\$800,000.00 Cost \$640,000.00 Fed. \$160,000.00 Local
Mecklenburg Co. EB-5786 DIVISION	46432.3.1, STBGDA-1003(151) Little Sugar Creek Greenway Extension from Ramblewood Lane in Charlotte to Cadillac Street in Pineville. Funds are needed for construction to install greenway.	\$2,740,000.00 Cost \$2,192,000.00 Fed. \$548,000.00 Local
Union Co. EB-5723 DIVISION	50419.1.1, TAP-0074(212) Indian Trail Multi-Use Pathway along US 74 from SR 1520 (Indian Trail Fairview Road) to SR 1367 (Unionville Indian Trail Road), and the South Fork Crooked Creek Greenway from SR 1367 (Unionville Indian Trail Road) to Oakwood Lane. Funds are needed for preliminary engineering.	\$145,000.00 Cost \$116,000.00 Fed. \$29,000.00 Local

### **Division 12**

#### Urban

Town/ County/PROJ CATEGORY	Project Description	Estimated Cost
Iredell Co. U-5817 DIVISION	44389.2.1, STBG-1246(003) Fairview Road Extension Project to extend SR 1246 (Fairview Road) over I-77 to SR 1206 (Alcove Road) and construct parallel north-south connector to SR 1109 (Williamson Road). This is a two-year cashflow project with \$778,000.00 of Federal funds in FFY19 and \$3,072,000.00 in FFY20; and Bonus Allocation State Match funds of \$194,500.00 in FFY19 and \$768,000.00 in FFY20. This project also includes \$4,487,500.00 of Strategic Transportation Investment (STI) Bonus Allocation funds (see page K-10 for State STI funding). Funds are needed for full right of way and utilities.	\$4,812,500.00 Cost \$3,850,000.00 Fed. \$962,500.00 State
	Burol	

#### Rural

Alexander Co.	47917.2.1, APD-1232(007)	\$75,000.00 Cost
R-5870	Appalachian Development Project to construct access road to	\$75,000.00 Fed.
EXEMPT	Alexander Industrial Park. Funds are needed for full right of way and utilities.	

### **Division 13**

#### Interstate

Town/ County/PROJ CATEGORY	Estimated Cost		
Buncombe Co. I-5888B STATEWIDE	46408.3.3, NHPIM-0040(086) I-40 Bridge Rehabilitation in Buncombe County from the Haywood County Line (Milemarker 37) to Milemarker 44. Funds are needed for construction based on the estimate from the 12-Month Tentative Letting List published May 28, 2019	\$5,000,000.00 Cost \$4,000,000.00 Fed. \$1,000,000.00 State	
	Urban		
Burke Co. U-6057 EXEMPT	47412.3.1, APD-1302(084) Appalachian Development Project to construct connector road from South Sterling Street to West Parker Road in Morganton. Funds are needed for construction to install roadway on new	\$1,375,000.00 Cost \$1,375,000.00 Fed.	

location.

### **Division 14**

### Bridge

Town/ County/PROJ CATEGORY	Project Description	Estimated Cost
Transylvania Co. B-5550 DIVISION	43653.1.F1, BRSTP-1402(011) Replace Bridge #102 over Kings Creek on Railroad Avenue in Brevard. \$341,885.00 has previously been approved for preliminary engineering. Additional funds are needed as requested.	\$28,190.00 Cost \$22,552.00 Fed. \$5,638.00 Local
	Rural	
Divisionwide A-0009 EXEMPT	32572.1.FS10, APD-0074(178) Appalachian Development Project for US 74 Corridor "K" from US 19 / US 74 / US 129 in Andrews to NC 28 east of Almond. \$950,000.00 has previously been approved for environmental planning. Additional funds are needed as requested.	\$478,000.00 Cost \$478,000.00 Fed.
Henderson Co. R-5771 EXEMPT	46877.1.1, APD-1690(001) Appalachian Development Project to improve SR 1690 (Broadpointe Drive) and replace Bridge #107 over Knob Creek in Henderson County. \$235,000.00 has previously been approved for preliminary engineering. Additional funds are needed as requested.	\$180,000.00 Cost \$180,000.00 Fed.

#### Statewide

#### **Rail Program**

Town/ County/PROJ CATEGORY	Project Description	Estimated Cost
Statewide Z-5700 SW/REG/DIV	44803.1.1, RR-000S(889) Statewide Planning for Highway-Railway Grade Crossing Safety Projects at various locations across the state. \$750,000.00 has previously been approved for preliminary engineering. Additional funds are needed as requested.	\$710,000.00 Cost \$639,000.00 Fed. \$71,000.00 State
	Supportive Services Work Program	
Statewide M-0478F STATEWIDE	50141.1.6, 0JT-00JT(023) NCDOT Supportive Services allocation for On-the-Job (OJT) Training. Funds are needed for program implementation.	\$153,724.00 Cost \$153,724.00 Fed.
Statewide M-0480F EXEMPT	50142.1.6, DBE-00SS(074) NCDOT Supportive Services for Disadvantaged Business Enterprise (DBE) Statements of Work. Funds are needed for program implementation.	\$1,240,000.00 Cost \$1,240,000.00 Fed.

### ITEM M SUMMARY - 50 PROJECT(S) - (TOTAL FEDERAL AND STATE) \$45,338,130.00

# **STIP ADDITIONS**

DIVISION 3 * EB-6034 BRUNSWICK PROJ.CATEGORY DIVISION	SR 1144 (FIRST STREET), CONSTRUCTION OF BIKE LANES ON BOTH SIDES OF FIRST STREET FROM RALEIGH STREET TO BEAUFORT STREET IN OCEAN ISLE BEACH. <b>PROJECT ADDED AT REQUEST OF MPO.</b>	ENGINEERING RIGHT-OF-WAY CONSTRUCTION	FY 2019 - FY 2019 - FY 2020 - FY 2020 - FY 2020 - FY 2020 - FY 2020 -	\$39,000 \$31,000 \$77,000 \$63,000 \$270,000 \$220,000 \$700,000	(TADA) (L) (TADA) (L) (BGDA) (L)
* EB-6035 Brunswick <b>Proj.category</b> Division	SR 1349, SIDEWALK EXTENSION FROM MULBERRY PARK ALONG WHITE STREET, CONNECTING WITH COMMERCIAL DEVELOPMENT AT THE INTERSECTION OF SMITH AVENUE. <b>PROJECT ADDED AT REQUEST OF MPO.</b>	ENGINEERING RIGHT-OF-WAY CONSTRUCTION	FY 2019 - FY 2019 - FY 2019 - FY 2019 - FY 2020 - FY 2020 -	\$12,000 \$8,000 \$24,000 \$16,000 \$84,000 \$56,000 \$200,000	(TADA) (L) (TADA) (L) (BGDA) (L)
* U-6232 Brunswick <b>Proj.category</b> Division	NC 130 (HOLDEN BEACH ROAD), MASTER PLANNING STUDY TO EXAMINE ROADWAY IMPROVEMENTS ALONG THE HOLDEN BEACH CAUSEWAY CORRIDOR. <u>PROJECT ADDED AT REQUEST OF MPO.</u>	ENGINEERING	FY 2019 - FY 2019	\$32,000 <u>\$8,000</u> \$40,000	(BGDA) (L)
DIVISION 12 * EB-5977 CATAWBA PROJ.CATEGORY DIVISION	9TH STREET NW CONNECTOR, CITY WALK TO OLD LENOIR ROAD IN HICKORY. CONSTRUCT MULTI-USE TRAIL ALONG 9TH STREET NW. <u>ADD PRELIMINARY ENGINEERING IN FY 19 RIGHT-OF-</u> WAY IN FY 19 AND CONSTRUCTION IN FY 20 NOT PREVIOUSLY PROGRAMMED.	ENGINEERING RIGHT-OF-WAY CONSTRUCTION	FY 2019 - FY 2019 - FY 2020 - FY 2020 - FY 2020 - FY 2020 - FY 2020 -	\$278,000 \$70,000 \$86,000 \$22,000 \$1,168,000 \$292,000 \$1,916,000	(TADA) (L) (BGDA) (L) (BGDA) (L)

### **STIP MODIFICATIONS**

#### **DIVISION 1**

I-6028B	US 64 (FUTURE I-87), US 64 ALTERNATE TO NC 125.	CONSTRUCTION	FY 2020 -	\$5,873,000	(NHPIM)
MARTIN	TO STRATEGICALLY BALANCE LETTINGS, DELAY			\$5,873,000	
PROJ.CATEGORY	CONSTRUCTION FROM FY 19 TO FY 20.				
STATEWIDE					

<b>DIVISION</b>	1
-----------------	---

I-6028C MARTIN	US 64 (FUTURE I-87), NC 125 TO US 13/17 AND US 64 INTERCHANGE.	CONSTRUCTION	FY 2020	<u>\$5,242,000</u> \$5,242,000	(NHPIM)
PROJ.CATEGORY STATEWIDE	<u>TO STRATEGICALLY BALANCE LETTINGS, DELAY</u> CONSTRUCTION FROM FY 19 TO FY 20.				

R-2576 Currituck <b>Proj.category</b> Division	NEW ROUTE, MID-CURRITUCK BRIDGE, COINJOCK TO COROLLA. NEW STRUCTURE OVER CURRITUCK SOUND AND UPGRADE APPROACHES. <u>TO STRATEGICALLY BALANCE LETTINGS, DELAY</u> <u>CONSTRUCTION FROM FY 19 TO FY 20.</u>	GARVEE RIGHT-O	FY 2021 - FY 2022 - FY 2023 - FY 2024 - FY 2025 - FY 2026 - FY 2026 - FY 2027 - FY 2028 - FY 2029 -	\$1,647,000 \$1,647,000 \$1,647,000 \$1,647,000 \$1,647,000 \$1,647,000 \$1,647,000 \$1,647,000 \$1,647,000	(BGLT5) (BGLT5) (BGLT5) (BGLT5) (BGLT5) (BGLT5) (BGLT5) (BGLT5) (BGLT5)
		RIGHT-OF-WAY	POST YR- FY 2020 - FY 2021 -	\$8,235,000 \$3,200,000 \$3,200,000	(BGLT5) (S(M)) (S(M))
		UTILITIES	FY 2020 -	\$1,947,000	(BGLT5)
		GARVEE CONSTR	FY 2020 -	\$9,380,000	(BGLT5)
			FY 2021 -	\$9,380,000	(BGLT5)
			FY 2022 -	\$9,380,000	(BGLT5)
			FY 2023 -	\$9,380,000	(BGLT5)
			FY 2024 -	\$9,380,000	(BGLT5)
			FY 2025 -	\$9,380,000	(BGLT5)
			FY 2026 -	\$9,380,000	(BGLT5)
			FY 2027 -	\$9,380,000	(BGLT5)
			FY 2028 -	\$9,380,000	(BGLT5)
			FY 2029 -	\$9,380,000	(BGLT5)
			POST YR-	\$46,900,000	(BGLT5)
		CONSTRUCTION	FY 2020 -	\$9,110,000	(S(M))
			FY 2020 -	\$59,379,000	(BOND R)
			FY 2021 -	\$9,110,000	(S(M))
			FY 2021 -	\$59,379,000	(BOND R)
			FY 2022 -	\$9,110,000	(S(M))
			FY 2022 -	\$59,379,000	(BOND R)
			FY 2023 -	\$9,110,000	(S(M))
				\$59,379,000 \$447,708,000	(BOND R)
				ψττι, ι 00,000	

## **STIP MODIFICATIONS**

<b>DIVISION 1</b>					
* R-2582A	US 158/NC 46, I-95/NC 46 IN ROANOKE RAPIDS TO SR	ENGINEERING	FY 2020 -	\$187,000	(T)
NORTHAMPTON	1312 (ST. JOHN CHURCH ROAD) IN NORTHAMPTON		FY 2021 -	\$187,000	(T)
PROJ.CATEGORY	COUNTY.		FY 2022 -	\$187,000	(T)
DIVISION	PROJECT TO UTILIZE BUILD NC BONDS FOR		FY 2023 -	\$187,000	(T)
	PRELIMINARY ENGINEERING.		FY 2024 -	\$187,000	(T)
			FY 2025 -	\$187,000	(T)
			FY 2026 -	\$187,000	(T)
			FY 2027 -	\$187,000	(T)
			FY 2028 -	\$187,000	(T)
			FY 2029 -	\$187,000	(T)
			POST YR-	\$935,000	(T)
		BUILD NC CONST	FY 2020 -	\$1,630,000	(T)
			FY 2021 -	\$1,630,000	(T)
			FY 2022 -	\$1,630,000	(T)
			FY 2023 -	\$1,630,000	(T)
			FY 2024 -	\$1,630,000	(T)
			FY 2025 -	\$1,630,000	(T)
			FY 2026 -	\$1,630,000	(T)
			FY 2027 -	\$1,630,000	(T)
			FY 2028 -	\$1,630,000	(T)
			FY 2029 -	\$1,630,000	(T)
			POST YR-		(T)
		CONSTRUCTION	FY 2020 -	\$2,320,000	(T)
			FY 2021 -	\$14,693,000	(T)
			FY 2022 -	\$14,694,000	(T)
			FY 2023 -	\$14,693,000	(T)

\$73,655,000

DIVISION 1 * R-5740 PERQUIMANS PROJ.CATEGORY DIVISION	SR 1329 (WOODVILLE ROAD), SR 1331 (RED BANK ROAD) TO SR 1300 (NEW HOPE ROAD). UPGRADE ROADWAY. <u>PROJECT TO UTILIZE BUILD NC BONDS FOR</u> <u>PRELIMINARY ENGINEERING.</u>	ENGINEERING BUILD NC CONST	FY 2021 - FY 2022 - FY 2023 - FY 2024 - FY 2025 - FY 2026 - FY 2027 - FY 2028 -	\$42,000 \$42,000 \$42,000 \$42,000 \$42,000 \$42,000 \$42,000 \$42,000 \$42,000 \$429,000 \$429,000 \$429,000 \$429,000 \$429,000 \$429,000 \$429,000 \$429,000	$ \begin{array}{c} (T) \\ (T) $
			FY 2028 -	\$429,000 \$429,000	(T) (T)
			FY 2029 - POST YR-	\$429,000 \$2,145,000	(T) (T)
		CONSTRUCTION	FY 2020	\$800,000	(T)
				\$7,865,000	
U-5942 PASQUOTANK <b>PROJ.CATEGORY</b> REGIONAL	ELIZABETH CITY, ELIZABETH CITY SIGNAL SYSTEM. <u>TO STRATEGICALLY BALANCE LETTINGS, DELAY</u> <u>CONSTRUCTION FROM FY 19 TO FY 20.</u>	CONSTRUCTION	FY 2020	\$2,600,000 \$2,600,000	(BG5200)

DI	VIS	ON	2
----	-----	----	---

* R-4463A CRAVEN <b>PROJ.CATEGORY</b> REGIONAL	NC 43 CONNECTOR, US 17 BUSINESS TO SOUTH OF US17/US 70. PROJECT TO UTILIZE BUILD NC BONDS FOR PRELIMINARY ENGINEERING.	ENGINEERING RIGHT-OF-WAY UTILITIES BUILD NC CONST	FY 2020 - FY 2021 - FY 2023 - FY 2023 - FY 2025 - FY 2026 - FY 2027 - FY 2028 - FY 2029 - POST YR- FY 2019 - FY 2019 - FY 2020 - FY 2021 - FY 2022 - FY 2023 - FY 2023 - FY 2024 - FY 2025 - FY 2026 - FY 2028 - FY 2029 -	\$51,000 \$51,000 \$51,000 \$51,000 \$51,000 \$51,000 \$51,000 \$51,000 \$51,000 \$51,000 \$51,000 \$51,000 \$55,000 \$1,225,000 \$472,000 \$472,000 \$472,000 \$472,000 \$472,000 \$472,000 \$472,000 \$472,000 \$472,000	$ \begin{array}{c} (T) \\ (T) $
		CONSTRUCTION	FY 2029 - POST YR- FY 2020	\$472,000 \$2,360,000 \$500,000 \$10,070,000	(T) (T) (T)

DIVISI	ON	2
--------	----	---

* R-5777B CRAVEN <b>PROJ.CATEGORY</b> REGIONAL	US 70, WEST THURMAN ROAD/EAST THURMAN ROAD. CONVERT AT-GRADE INTERSECTION TO INTERCHANGE. <u>PROJECT TO UTILIZE BUILD NC BONDS FOR</u> <u>PRELIMINARY ENGINEERING.</u>	ENGINEERING BUILD NC ROW	FY 2020 - $\$5,000$ (T)FY 2021 - $\$5,000$ (T)FY 2022 - $\$5,000$ (T)FY 2023 - $\$5,000$ (T)FY 2023 - $\$5,000$ (T)FY 2024 - $\$5,000$ (T)FY 2025 - $\$5,000$ (T)FY 2026 - $\$5,000$ (T)FY 2027 - $\$5,000$ (T)FY 2028 - $\$5,000$ (T)FY 2029 - $\$5,000$ (T)FY 2029 - $\$5,000$ (T)FY 2029 - $\$5,000$ (T)FY 2029 - $\$5,000$ (T)FY 2020 - $\$1,716,000$ (T)FY 2021 - $\$1,716,000$ (T)FY 2022 - $\$1,716,000$ (T)FY 2023 - $\$1,716,000$ (T)FY 2025 - $\$1,716,000$ (T)FY 2026 - $\$1,716,000$ (T)FY 2027 - $\$1,716,000$ (T)FY 2028 - $\$1,716,000$ (T)FY 2028 - $\$1,716,000$ (T)FY 2028 - $\$1,716,000$ (T)FY 2028 - $\$1,716,000$ (T)FY 2029 - $\$1,716,000$ (T)	
		RIGHT-OF-WAY	FY 2020 - \$1,700,000 (T) FY 2021 - \$1,700,000 (T)	
		UTILITIES	FY 2020 - \$300,000 (T)	
		CONSTRUCTION	FY 2020 - \$2,500,000 (T)	
			FY 2021 - \$15,834,000 (T)	
			FY 2022 - \$15,833,000 (T)	
			FY 2023 - <u>\$15,833,000</u> (T)	
			\$79,515,000	

DIVISION 2 * R-5812 GREENE PROJ.CATEGORY DIVISION	US 13 BYPASS, NC 58 (KINGOLD BOULEVARD) TO NC 91. WIDEN TO THREE LANES WITH CENTER TURN LANE. <b>PROJECT TO UTILIZE BUILD NC BONDS FOR</b> <b>PRELIMINARY ENGINEERING.</b>	ENGINEERING BUILD NC CONST	FY 2020 - FY 2021 - FY 2023 - FY 2023 - FY 2025 - FY 2026 - FY 2027 - FY 2028 - FY 2029 - POST YR- FY 2020 - FY 2021 - FY 2022 - FY 2023 - FY 2023 - FY 2025 - FY 2026 - FY 2026 - FY 2028 - FY 2029 - POST YR- FY 2020 -	\$65,000 \$65,000 \$65,000 \$65,000 \$65,000 \$65,000 \$65,000 \$65,000 \$429,000 \$420,000 \$420,000 \$420,000 \$420,000 \$420,000 \$420,000 \$420,000 \$420,000 \$420,000 \$420,000 \$40,000 \$40,000<\$000\$\$40,000 \$40,000<\$000\$\$40,000 \$40,000<\$000\$\$40,000 \$40,000<\$000\$\$40,000 \$40,000<\$000\$\$40,000 \$40,000<\$000\$\$40,000 \$40,000<\$000\$\$40,000<\$000\$\$40,000 \$40,000<\$000\$\$40,000<\$000\$\$40,000<\$000\$\$40,000<\$000\$\$40,000<\$000\$\$40,000<\$000\$\$40,000<\$000\$\$40,000<\$000\$\$40,000<\$000\$\$40,000<\$000\$\$40,000<\$000\$\$40,000<\$000\$\$40,000<\$000\$\$40,000<\$000\$\$40,000<\$000\$\$40,000<\$000\$\$40,000<\$000\$\$40,000<\$000\$\$40,000\$\$40,000\$ \$40,000\$\$40,000\$\$40,000\$\$40,000\$\$40,000\$\$40,000\$\$40,000\$\$40,00	$ \begin{array}{c} (T) \\ (T) $
11 5606		CONSTRUCTION		\$7,710,000	
U-5606 PITT <b>PROJ.CATEGORY</b> DIVISION	SR 1598 (DICKINSON AVENUE), NC 11 TO READE CIRCLE. IMPROVE ROADWAY. <u>TO STRATEGICALLY BALANCE LETTINGS, DELAY</u> <u>CONSTRUCTION FROM FY 19 TO FY 20.</u>	CONSTRUCTION	FY 2020	<u>\$8,500,000</u> \$8,500,000	(BG5200)

DIVISION 2 * U-5917 PITT PROJ.CATEGORY DIVISION	<text></text>	ENGINEERING BUILD NC ROW	FY 2020 -\$92,000(T)FY 2021 -\$92,000(T)FY 2022 -\$92,000(T)FY 2023 -\$92,000(T)FY 2024 -\$92,000(T)FY 2025 -\$92,000(T)FY 2026 -\$92,000(T)FY 2027 -\$92,000(T)FY 2028 -\$92,000(T)FY 2029 -\$92,000(T)FY 2029 -\$92,000(T)FY 2029 -\$92,000(T)FY 2029 -\$172,000(T)FY 2029 -\$172,000(T)FY 2020 -\$172,000(T)FY 2022 -\$172,000(T)FY 2023 -\$172,000(T)FY 2024 -\$172,000(T)FY 2025 -\$172,000(T)FY 2026 -\$172,000(T)FY 2027 -\$172,000(T)FY 2028 -\$172,000(T)FY 2028 -\$172,000(T)FY 2028 -\$172,000(T)FY 2028 -\$172,000(T)FY 2028 -\$172,000(T)FY 2029 -\$172,000(T)FY 2029 -\$172,000(T)FY 2029 -\$172,000(T)FY 2029 -\$172,000(T)FY 2019 -\$1,315,000(T)	
		UTILITIES CONSTRUCTION	$\begin{array}{rrrrrrrrrrrrrrrrrrrrrrrrrrrrrrrrrrrr$	
DIVISION 3 EB-6025 BRUNSWICK PROJ.CATEGORY DIVISION	RICE HOPE MULTI USE PATH, MULTI USE PATH ALONG NC 133 BETWEEN MORECAMBLE BOULEVARD AND RICE HOPE RUN IN BELVILLE. <u>TO ALLOW ADDITIONAL TIME FOR PLANNING AND</u> <u>DESIGN, DELAY RIGHT-OF-WAY FROM FY 19 TO FY 22</u> <u>AND CONSTRUCTION FROM FY 20 TO FY 22.</u>	ENGINEERING RIGHT-OF-WAY CONSTRUCTION	FY 2019 - \$24,000 (STBGDA) FY 2019 - \$6,000 (L) FY 2022 - \$2,000 (STBGDA) FY 2022 - \$1,000 (L) FY 2022 - \$134,000 (STBGDA) FY 2022 - <u>\$33,000</u> (L) \$200,000	)
EB-6026 Brunswick <b>Proj.category</b> Division	BELVILLE ELEMENTARY MULTI USE PATH, MULTI USE PATH ALONG NC 133 CONNECTING NORTH AND SOUTH ENTRANCES OF HAWKESWATER DEVELOPMENT TO BELVILLE ELEMENTARY SCHOOL. <u>TO ALLOW ADDITIONAL TIME FOR PLANNING AND</u> <u>DESIGN, DELAY RIGHT-OF-WAY FROM FY 19 TO FY 22</u> <u>AND CONSTRUCTION FROM FY 20 TO FY 22.</u>	ENGINEERING RIGHT-OF-WAY CONSTRUCTION	FY 2019 -       \$24,000       (TAPDA)         FY 2019 -       \$6,000       (L)         FY 2022 -       \$2,000       (TAPDA)         FY 2022 -       \$1,000       (L)         FY 2022 -       \$94,000       (TAPDA)         FY 2022 -       \$94,000       (TAPDA)         FY 2022 -       \$1,000       (L)         \$151,000       \$151,000       \$151,000	

DIVISION 3 * R-2303E SAMPSON PROJ.CATEGORY DIVISION	NC 24, US 421/US 701/SR 1296 (SUNSET AVENUE) TO SR 1935 (CECIL ODIE ROAD). PROJECT TO UTILIZE BUILD NC BONDS FOR PRELIMINARY ENGINEERING.	ENGINEERING BUILD NC CONST	FY 2020 - FY 2021 - FY 2022 - FY 2023 - FY 2025 - FY 2026 - FY 2026 - FY 2027 - FY 2028 - FY 2029 - POST YR- FY 2020 - FY 2021 - FY 2022 - FY 2023 - FY 2026 - FY 2026 - FY 2027 - FY 2028 - FY 2028 - FY 2029 - POST YR- FY 2029 - POST YR- FY 2020 - FY 2021 -	\$858,000 \$858,000 \$858,000 \$858,000 \$858,000 \$858,000 \$858,000 \$858,000 \$858,000 \$858,000 \$858,000 \$5,966,000 \$5,967,000	(T) (T) (T) (T) (T) (T) (T) (T) (T) (T)
R-5021 Brunswick <b>Proj.category</b> Division	NC 211, SR 1500 (MIDWAY ROAD) TO NC 87. WIDEN TO MULTI-LANES. <u>TO STRATEGICALLY BALANCE LETTINGS, DELAY</u> <u>CONSTRUCTION FROM FY 19 TO FY 20.</u>	CONSTRUCTION	FY 2020 - FY 2020 - FY 2021 - FY 2022 - FY 2023 -	\$345,000 \$21,005,000 \$21,350,000 \$21,350,000 \$21,350,000 \$85,400,000	(BG5200) (BG5200) (BG5200)
R-5701 PENDER <b>PROJ.CATEGORY</b>	NC 53, US 117 BUSINESS (WALKER STREET/WILMINGTON STREET). IMPROVE INTERSECTION.	RIGHT-OF-WAY UTILITIES	FY 2020 - FY 2020 - FY 2020 -	\$10,000 \$150,000 \$400,000	(T) (L) (T)

PROJ.CATEGORY	INTERSECTION.	UTILITIES	FY 2020 -	\$400,000	(T)
REGIONAL	ADD RIGHT-OF-WAY AND UTILITIES IN FY 20 NOT	CONSTRUCTION	FY 2020 -	\$1,700,000	(T)
	PREVIOUSLY PROGRAMMED.			\$2,260,000	

DIVISION 3 U-4906 ONSLOW PROJ.CATEGORY TRANSITION	SR 1308 (GUM BRANCH ROAD), WEST OF SR 1313 (MILLS FIELDS ROAD) TO EAST OF SR 1324 (RAMSEY ROAD) IN JACKSONVILLE. WIDENING. <u>TO STRATEGICALLY BALANCE LETTINGS, DELAY</u> <u>CONSTRUCTION FROM FY 19 TO FY 20.</u>	CONSTRUCTION	FY 2020 - <u>\$8,700,000</u> \$8,700,000	(BGANY)
DIVISION 4 I-5933 NASH PROJ.CATEGORY STATEWIDE	I-95, WILSON COUNTY LINE (MILEMARKER 124.6) TO THE NORTH OF NC 97 (MILEMARKER 127.6). PAVEMENT AND BRIDGE REHABILITATION. <u>PROJECT SEGMENT ADDED AT THE REQUEST OF THE</u> <u>DIVISION TO ADDRESS BRIDGE REHABILITATION</u> <u>NEED.</u>	CONSTRUCTION	FY 2024 - \$1,800,000 FY 2025 - <u>\$1,800,000</u> \$3,600,000	· · · ·
I-6041A EDGECOMBE <b>PROJ.CATEGORY</b> STATEWIDE	US 64 (FUTURE I-87), BRIDGE REHABILITATION FOR 320155, 320148, 320153, 320156, 320104, 320320, 320325, AND 320326. PROJECT SEGMENT ADDED AT THE REQUEST OF THE DIVISION TO ADDRESS BRIDGE REHABILITATION NEED.	CONSTRUCTION	FY 2020 - <u>\$900,000</u> \$900,000	(NHPIM)
I-6042A EDGECOMBE <b>PROJ.CATEGORY</b> STATEWIDE	US 64 (FUTURE I-87), BRIDGE REHABILITATION FOR 320327 AND 320328. PROJECT SEGMENT ADDED AT THE REQUEST OF THE DIVISION TO ADDRESS BRIDGE REHABILITATION NEED.	CONSTRUCTION	FY 2020 - <u>\$500,000</u> \$500,000	(NHPIM)
I-6045A NASH <b>PROJ.CATEGORY</b> STATEWIDE	US 64 (FUTURE I-87), BRIDGE REHABILITATION FOR 630072 AND 630074. <u>PROJECT SEGMENT ADDED AT THE REQUEST OF THE</u> <u>DIVISION TO ADDRESS BRIDGE REHABILITATION</u> <u>NEED.</u>	CONSTRUCTION	FY 2021 - <u>\$750,000</u> \$750,000	(NHPIM)

# **STIP MODIFICATIONS**

<b>DIVISION</b>	4
-----------------	---

* U-2714 WAYNE <b>PROJ.CATEGORY</b> REGIONAL	US 117, US 70 BYPASS TO SR 1306 (FEDELON TRAIL) IN GOLDSBORO. WIDEN ROADWAY AND MAKE SAFETY IMPROVEMENTS. <u>PROJECT TO UTILIZE BUILD NC BONDS FOR</u> <u>PRELIMINARY ENGINEERING.</u>	ENGINEERING	FY 2020 - FY 2021 - FY 2022 - FY 2023 - FY 2024 - FY 2025 - FY 2026 - FY 2026 - FY 2027 - FY 2028 - FY 2029 - POST YR-	\$144,000 \$144,000 \$144,000 \$144,000 \$144,000 \$144,000 \$144,000 \$144,000 \$144,000 \$144,000 \$144,000 \$120,000	(T) (T) (T) (T) (T) (T) (T) (T) (T)
		BUILD NC CONST	FY 2020 -	\$858,000	(T)
			FY 2021 -	\$858,000	(T)
			FY 2022 -	\$858,000	(T)
			FY 2023 -	\$858,000	(T)
			FY 2024 -	\$858,000	(T)
			FY 2025 -	\$858,000	(T)
			FY 2026 -	\$858,000	(T)
			FY 2027 -	\$858,000	(T)
			FY 2028 -	\$858,000	(T)
			FY 2029 -	\$858,000	(T)
			POST YR-	\$4,290,000	(T)
		CONSTRUCTION	FY 2020 -	\$2,300,000	(T)
			FY 2021 -	\$2,300,000	(T)
				SIU 630 000	

\$19,630,000

DIVISION 4 * U-3609B WAYNE PROJ.CATEGORY REGIONAL	US 13 (BERKELEY BOULEVARD), SR 1003 (NEW HOPE ROAD) TO SR1572 (SAULSTON ROAD). <u>PROJECT TO UTILIZE BUILD NC BONDS FOR</u> <u>PRELIMINARY ENGINEERING.</u>	ENGINEERING	FY 2020 - FY 2021 - FY 2022 - FY 2023 - FY 2024 - FY 2025 - FY 2026 -	\$85,000 \$85,000 \$85,000 \$85,000 \$85,000 \$85,000 \$85,000	(T) (T) (T) (T) (T) (T)
			FY 2027 - FY 2028 - FY 2029 - POST YR-	\$85,000 \$85,000 \$85,000 \$425,000	(T) (T) (T) (T)
		BUILD NC ROW RIGHT-OF-WAY UTILITIES CONSTRUCTION	FY 2020 - FY 2021 - FY 2022 - FY 2023 - FY 2023 - FY 2025 - FY 2026 - FY 2026 - FY 2028 - FY 2029 - POST YR- FY 2020 - FY 2020 - FY 2020 - FY 2021 - FY 2021 - FY 2023 - FY 2024 - FY 2025 - FY 2026 -	\$515,000 \$515,000 \$515,000 \$515,000 \$515,000 \$515,000 \$515,000 \$515,000 \$515,000 \$515,000 \$1,750,000 \$1,750,000 \$1,750,000 \$5,875,000 \$5,875,000 \$5,875,000	$(\overrightarrow{F},\overrightarrow{F},\overrightarrow{F},\overrightarrow{F},\overrightarrow{F},\overrightarrow{F},\overrightarrow{F},\overrightarrow{F},$
<b>DIVISION 5</b> P-5720 WAKE <b>PROJ.CATEGORY</b> REGIONAL	CSX, CROSSING 630601X AT SR 2006 (DURANT ROAD) IN RALEIGH. CONSTRUCT GRADE SEPARATION. <u>TO ALLOW ADDITIONAL TIME TO COMPLETE THE</u> <u>RIGHT-OF-WAY, DELAY CONSTRUCTION FROM FY 19</u> <u>TO FY 20, AT REQUEST OF RAIL DIVISION.</u>	CONSTRUCTION	FY 2020 - FY 2020 - FY 2021 - FY 2022	\$37,750,000 \$516,000 \$480,000 \$4,902,000 \$4,902,000 \$10,800,000	(T) (O) (T) (T)

<b>DIVISION 5</b>					
* U-5302	US 401, SOUTH OF SR 1006 (OLD STAGE ROAD) TO	ENGINEERING	FY 2020 -	\$84,000	(T)
WAKE	SOUTH OF SR 2538 (MECHANICAL BOULEVARD) /		FY 2021 -	\$84,000	(T)
PROJ.CATEGORY	GARNER STATION BOULEVARD IN GARNER. CONVERT		FY 2022 -	\$84,000	(T)
REGIONAL	TO SUPERSTREET.		FY 2023 -	\$84,000	(T)
	PROJECT TO UTILIZE BUILD NC BONDS FOR		FY 2024 -	\$84,000	(T)
	PRELIMINARY ENGINEERING.		FY 2025 -	\$84,000	(T)
			FY 2026 -	\$84,000	(T)
			FY 2027 -	\$84,000	(T)
			FY 2028 -	\$84,000	(T)
			FY 2029 -	\$84,000	(T)
			POST YR-	\$420,000	(T)
		BUILD NC CONST	FY 2020 -	\$515,000	(T)
			FY 2021 -	\$515,000	(T)
			FY 2022 -	\$515,000	(T)
			FY 2023 -	\$515,000	(T)
			FY 2024 -	\$515,000	(T)
			FY 2025 -	\$515,000	(T)
			FY 2026 -	\$515,000 \$515,000	(T)
			FY 2027 - FY 2028 -	\$515,000 \$515,000	(T) (T)
			FY 2028 -	\$515,000	(T) (T)
			POST YR-	\$2,575,000	(T)
		CONSTRUCTION	FY 2020 -		(T)
			112020	\$17,985,000	(•)
				+ ))	
* U-5745	NC 751 (HOPE VALLEY ROAD), SR 1183 (UNIVERSITY	ENGINEERING	FY 2020 -	\$29,000	(T)
DURHAM	DRIVE) INTERSECTION IN DURHAM. CONSTRUCT		FY 2021 -	\$29,000	(T)
PROJ.CATEGORY	ROUNDABOUT.		FY 2022 -	\$29,000	(T)
REGIONAL	PROJECT TO UTILIZE BUILD NC BONDS FOR		FY 2023 -	\$29,000	(T)
	<u>PRELIMINARY ENGINEERING.</u>		FY 2024 -	\$29,000	(T)
			FY 2025 -	\$29,000	(T)
			FY 2026 -	\$29,000	(T)
			FY 2027 -	\$29,000 \$20,000	(T)
			FY 2028 - FY 2029 -	\$29,000 \$20,000	(T)
			POST YR-	\$29,000 \$425,000	(T) (T)
		BUILD NC CONST	FY 2019 -	\$435,000 \$86,000	(T) (T)
			FY 2020 -	\$86,000	(T)
			FY 2021 -	\$86,000	(T)
			FY 2022 -	\$86.000	(1)
			FY 2022 - FY 2023 -	\$86,000 \$86,000	(T) (T)
			FY 2022 - FY 2023 - FY 2024 -	\$86,000 \$86,000 \$86,000	(T)
			FY 2023 -	\$86,000	(T) (T)
			FY 2023 - FY 2024 -	\$86,000 \$86,000	(T)
			FY 2023 - FY 2024 - FY 2025 - FY 2026 - FY 2027 -	\$86,000 \$86,000 \$86,000 \$86,000 \$86,000	(T) (T) (T)
			FY 2023 - FY 2024 - FY 2025 - FY 2026 - FY 2027 - FY 2028 -	\$86,000 \$86,000 \$86,000 \$86,000 \$86,000 \$86,000	(T) (T) (T) (T)
			FY 2023 - FY 2024 - FY 2025 - FY 2026 - FY 2027 - FY 2028 - FY 2029 -	\$86,000 \$86,000 \$86,000 \$86,000 \$86,000 \$86,000 \$86,000	(T) (T) (T) (T) (T) (T) (T)
			FY 2023 - FY 2024 - FY 2025 - FY 2026 - FY 2027 - FY 2028 -	\$86,000 \$86,000 \$86,000 \$86,000 \$86,000 \$86,000	(T) (T) (T) (T) (T) (T)

### **DIVISION 5**

U-5746 WAKE <b>PROJ.CATEGORY</b> REGIONAL	US 401, WAKE TECHNICAL COMMUNITY COLLEGE TO SR 1010 (TEN-TEN ROAD). ADD LANES. <u>TO ALLOW ADDITIONAL TIME FOR STRATEGIC</u> <u>LETTING REVIEW, DELAY RIGHT-OF-WAY FROM FY 19</u> <u>TO FY 20.</u>	RIGHT-OF-WAY UTILITIES CONSTRUCTION	FY 2020 - FY 2020 - FY 2020 - _	\$10,953,000 \$2,313,000 \$3,289,000 \$16,555,000	(T) (T) (T)
* U-5748 Wake <b>PROJ.CATEGORY</b> REGIONAL	US 401, SR 2044 (LIGON MILL ROAD) / SR 2224 (MITCHELL MILL ROAD) IN RALEIGH. CONVERT AT- GRADE INTERSECTION TO INTERCHANGE. <u>PROJECT TO UTILIZE BUILD NC BONDS FOR</u> <u>PRELIMINARY ENGINEERING.</u>	ENGINEERING	FY 2020 - FY 2021 - FY 2022 - FY 2023 - FY 2024 - FY 2025 - FY 2026 - FY 2026 - FY 2027 - FY 2028 - FY 2029 -	\$52,000 \$52,000 \$52,000 \$52,000 \$52,000 \$52,000 \$52,000 \$52,000 \$52,000	(T) (T) (T) (T) (T) (T) (T) (T) (T)
		BUILD NC ROW	POST YR- FY 2020 - FY 2021 - FY 2022 - FY 2023 - FY 2023 - FY 2024 - FY 2025 - FY 2026 - FY 2026 - FY 2027 - FY 2028 - FY 2029 - POST YR-	\$260,000 \$858,000 \$858,000 \$858,000 \$858,000 \$858,000 \$858,000 \$858,000 \$858,000 \$858,000 \$858,000 \$858,000 \$858,000 \$858,000	$ \begin{array}{c} (T) \\ (T) \end{array} $
		RIGHT-OF-WAY	FY 2020 - FY 2021 - FY 2022 -	\$8,310,000 \$8,310,000 \$8,310,000	(T) (T) (T)
		UTILITIES	FY 2020 - FY 2021 - FY 2022 -	\$184,000 \$183,000 \$183,000	(T) (T) (T) (T)
		BUILD NC CONST	FY 2023 - FY 2024 - FY 2025 - FY 2026 - FY 2027 - FY 2028 - FY 2029 - POST YR- FY 2023 -	\$1,030,000 \$1,030,000 \$1,030,000 \$1,030,000 \$1,030,000 \$1,030,000 \$1,030,000 \$8,240,000	(T) (T) (T) (T) (T) (T) (T)
		CONSTRUCTION	Г I 2023	\$2,100,000 \$56,680,000	(T)

### **DIVISION 5**

* U-5750 WAKE <b>PROJ.CATEGORY</b> REGIONAL	NC 54, NC 540 TO PERIMETER PARK DRIVE IN MORRISVILLE. ADD LANES. <u>PROJECT TO UTILIZE BUILD NC BONDS FOR</u> <u>PRELIMINARY ENGINEERING.</u>	ENGINEERING	FY 2020 - FY 2021 - FY 2022 - FY 2023 - FY 2024 - FY 2025 -	\$108,000 \$108,000 \$108,000 \$108,000 \$108,000 \$108,000	(T) (T) (T) (T) (T) (T)
			FY 2026 -	\$108,000	(T)
			FY 2027 -	\$108,000	(T)
			FY 2028 -	\$108,000	(T)
			FY 2029 -	\$108,000	(T)
			POST YR-	\$540,000	(T)
		BUILD NC ROW	FY 2020 -	\$601,000	(T)
			FY 2021 -	\$601,000	(T)
			FY 2022 -	\$601,000	(T)
			FY 2023 -	\$601,000	(T)
			FY 2024 -	\$601,000	(T)
			FY 2025 -	\$601,000	(T)
			FY 2026 -	\$601,000	(T)
			FY 2027 -	\$601,000	(T)
			FY 2028 -	\$601,000	(T)
			FY 2029 -	\$601,000	(T)
			POST YR-	\$3,005,000	(T)
		RIGHT-OF-WAY	FY 2020 -	\$5,179,000	(T)
		UTILITIES	FY 2020 -	\$236,000	(T)
		CONSTRUCTION	FY 2021 -	\$8,450,000	(T)
			FY 2022	\$8,450,000	(T)

\$32,950,000

### **STIP MODIFICATIONS**

### **DIVISION 5**

* U-5827 WAKE <b>PROJ.CATEGORY</b> DIVISION	SR 1632 (LOUIS STEPHENS DRIVE), POPLAR PIKE LANE IN MORRISVILLE TO SR 2153 (LITTLE DRIVE) IN RESEARCH TRIANGLE PARK. CONSTRUCT ROADWAY ON NEW LOCATION. <u>PROJECT TO UTILIZE BUILD NC BONDS FOR</u> <u>PRELIMINARY ENGINEERING.</u>	ENGINEERING BUILD NC CONST	FY 2020 - FY 2021 - FY 2022 - FY 2023 - FY 2025 - FY 2026 - FY 2027 - FY 2028 - FY 2029 - POST YR- FY 2020 - FY 2021 - FY 2021 - FY 2022 - FY 2023 - FY 2024 - FY 2025 - FY 2026 - FY 2026 - FY 2027 - FY 2028 - FY 2028 - FY 2029 - POST YR- FY 2020 -	\$64,000 \$64,000 \$64,000 \$64,000 \$64,000 \$64,000 \$64,000 \$64,000 \$320,000 \$86,000	$ \begin{array}{c} (T) \\ (T) $
DIVISION 6 U-4405A CUMBERLAND PROJ.CATEGORY DIVISION	US 401 (RAEFORD ROAD), OLD RAEFORD ROAD TO EAST OF BUNCE ROAD <u>TO STRATEGICALLY BALANCE LETTINGS, DELAY</u> <u>CONSTRUCTION FROM FY 19 TO FY 20.</u>	CONSTRUCTION	FY 2020	<u>\$29,315,000</u> \$29,315,000	(BGANY)
U-5798B CUMBERLAND <b>PROJ.CATEGORY</b> DIVISION	SR 1102 (GILLIS HILL ROAD), FROM SR 1418 (LINDSAY ROAD) TO NORTH OF SR 1112 (STONEY POINT ROAD). WIDEN TO MULTI-LANES. <u>ADDING PROJECT SEGMENT TO BETTER MATCH</u> <u>PROJECT SCOPE.</u>	RIGHT-OF-WAY UTILITIES CONSTRUCTION	FY 2021 - FY 2021 - FY 2024 - FY 2025 -	\$1,598,000 \$192,000 \$3,450,000 <u>\$3,450,000</u> \$8,690,000	(T) (T)

DIVISION 7 AV-5707 GUILFORD PROJ.CATEGORY STATEWIDE	PIEDMONT TRIAD INTERNATIONAL AIRPORT (GSO), CONSTRUCT TAXIWAY G. <u>AIRPORT OFFICIALS REQUIRE A MODIFIED PROJECT</u> <u>DELIVERY SCHEDULE. DELAY CONSTRUCTION FROM</u> FY 19 TO FY 21, AT REQUEST OF AVIATION DIVISION.	CONSTRUCTION	-	\$500,000 <u>\$15,400,000</u> \$15,900,000	(T) (O)
AV-5708 GUILFORD <b>PROJ.CATEGORY</b> STATEWIDE	PIEDMONT TRIAD INTERNATIONAL AIRPORT (GSO), CONSTRUCT TAXIWAY OVER FUTURE I-73 EAST OF SR 2085 (BRYAN BOULEVARD). <u>TO ALLOW TIME FOR AIRPORT TO RELOCATE RADAR</u> <u>EQUIPMENT, DELAY CONSTRUCTION FROM FY 19 TO</u> FY 20, AT REQUEST OF AVIATION DIVISION.	CONSTRUCTION	FY 2020	<u>\$500,000</u> \$500,000	(T)
AV-5718 GUILFORD <b>PROJ.CATEGORY</b> STATEWIDE	PIEDMONT TRIAD INTERNATIONAL AIRPORT (GSO), HIGH SPEED TAXIWAY TO RUNWAY 5R-23L. <u>AIRPORT OFFICIALS REQUIRE A MODIFIED PROJECT</u> <u>DELIVERY SCHEDULE. DELAY CONSTRUCTION FROM</u> FY 19 TO FY 21, AT REQUEST OF AVIATION DIVISION.	CONSTRUCTION	FY 2021 - FY 2021	\$500,000 <u>\$2,500,000</u> \$3,000,000	(T) (O)

DIVISION 7	
------------	--

2						
* R-4707	US 29; SR 4771 (REEDY FORK PARKWAY), US 29 / SR	ENGINEERING	FY 2020 -	\$217,000	(T)	
GUILFORD	4771 (REEDY FORK PARKWAY) INTERCHANGE		FY 2021 -	\$217,000	(T)	
PROJ.CATEGORY	IMPROVEMENTS IN GREENSBORO. IMPROVE		FY 2022 -	\$217,000	(T)	
REGIONAL	ROADWAY, MODIFY INTERCHANGE, AND REPLACE		FY 2023 -	\$217,000	(T)	
	BRIDGE 400360		FY 2024 -	\$217,000	(T)	
	PROJECT TO UTILIZE BUILD NC BONDS FOR		FY 2025 -	\$217,000	(T)	
	<u>PRELIMINARY ENGINEERING.</u>		FY 2026 -	\$217,000	(T)	
			FY 2027 -	\$217,000	(T)	
			FY 2028 -	\$217,000	(T)	
			FY 2029 -	\$217,000	(T)	
			POST YR-	\$1,085,000	(T)	
		BUILD NC ROW	FY 2020 -	\$1,287,000	(T)	
			FY 2021 -	\$1,287,000	(T)	
			FY 2022 -	\$1,287,000	(T)	
			FY 2023 -	\$1,287,000	(T)	
			FY 2024 -	\$1,287,000	(T)	
			FY 2025 -	\$1,287,000	(T)	
			FY 2026 -	\$1,287,000	(T)	
			FY 2027 -	\$1,287,000	(T)	
			FY 2028 -	\$1,287,000	(T)	
			FY 2029 -	\$1,287,000	(T)	
			POST YR-	\$5,148,000	(T)	
		BUILD NC CONST	FY 2020 -	\$2,145,000	(T)	
			FY 2021 -	\$2,145,000	(T)	
			FY 2022 -	\$2,145,000	(T)	
			FY 2023 -	\$2,145,000	(T)	
			FY 2024 -	\$2,145,000	(T)	
			FY 2025 -	\$2,145,000	(T)	
			FY 2026 -	\$2,145,000	(T)	
			FY 2027 -	\$2,145,000	(T)	
			FY 2028 -	\$2,145,000	(T)	
			FY 2029 -	\$2,145,000	(T)	
				\$10,745,000	(T)	
		CONSTRUCTION	FY 2020 -	\$9,900,000	(T)	
			FY 2021 -		(T)	
			=	\$73,268,000	. ,	

DIVISION 7 * U-2581BA GUILFORD PROJ.CATEGORY	US 70, SR3045 (MOUNT HOPE CHURCH ROAD) TO SR 3175 (BIRCH CREEK ROAD) <u>PROJECT TO UTILIZE BUILD NC BONDS FOR</u>	ENGINEERING	FY 2020 - FY 2021 - FY 2022 -	\$56,000 \$56,000 \$56,000	(T) (T) (T)
DIVISION	PRELIMINARY ENGINEERING.		FY 2023 -	\$56,000	(T)
			FY 2024 -	\$56,000	(T)
			FY 2025 -	\$56,000 \$56,000	(T)
			FY 2026 - FY 2027 -	\$56,000 \$56,000	(T) (T)
			FY 2027 - FY 2028 -	\$56,000 \$56,000	(T) (T)
			FY 2028 -	\$56,000 \$56,000	(T) (T)
			POST YR-	\$280,000	(T)
		BUILD NC CONST	FY 2020 -	\$429,000	(T)
			FY 2021 -	\$429,000	(T)
			FY 2022 -	\$429,000	(T)
			FY 2023 -	\$429,000	(T)
			FY 2024 -	\$429,000	(T)
			FY 2025 -	\$429,000	(T)
			FY 2026 -	\$429,000	(T)
			FY 2027 -	\$429,000	(T)
			FY 2028 -	\$429,000	(T)
			FY 2029 -	\$429,000	(T)
			POST YR-	\$2,145,000	(T)
		CONSTRUCTION	FY 2020	., , .	(T)
				\$13,175,000	
U-5850	SR 1007 (RANDLEMAN ROAD), ELMSLEY DRIVE TO	RIGHT-OF-WAY	FY 2020 -	\$467,000	(T)
GUILFORD	GLENDALE DRIVE IN GREENSBORO. WIDEN TO	UTILITIES	FY 2020 -	\$56,000	(T)
PROJ.CATEGORY	MULTLANES.	CONSTRUCTION	FY 2021 -	\$1,635,000	(T)
DIVISION	TO ALLOW ADDITIONAL TIME TO COMPLETE			\$2,158,000	(')
	PLANNING AND DESIGN, DELAY RIGHT-OF-WAY FROM			<i></i> ,,,	
	FY 19 TO FY 20, AT REQUEST OF DIVISION OFFICE.				

**\* INDICATES FEDERAL AMENDMENT** 

DIVISION	7
----------	---

* U-5896 GUILFORD <b>PROJ.CATEGORY</b> DIVISION	US 29 / US 70 / BUSINESS 85, SR 1009 (SOUTH MAIN STREET) IN HIGH POINT. RECONSTRUCT INTERCHANGE. <u>PROJECT TO UTILIZE BUILD NC BONDS FOR</u> <u>PRELIMINARY ENGINEERING.</u>	ENGINEERING BUILD NC ROW	FY 2020 - FY 2021 - FY 2023 - FY 2023 - FY 2024 - FY 2025 - FY 2026 - FY 2027 - FY 2028 - FY 2029 - POST YR- FY 2020 - FY 2020 - FY 2021 - FY 2022 - FY 2023 - FY 2023 - FY 2025 - FY 2026 - FY 2026 - FY 2028 - FY 2028 - FY 2029 -	\$75,000 \$75,000 \$75,000 \$75,000 \$75,000 \$75,000 \$75,000 \$75,000 \$75,000 \$75,000 \$944,000 \$944,000 \$944,000 \$944,000 \$944,000 \$944,000 \$944,000 \$944,000	$ \begin{array}{c} (T) \\ (T) $
		CONSTRUCTION	FY 2029 - POST YR- FY 2020 - FY 2021 - FY 2022 -	\$944,000 \$3,776,000 \$4,004,000 \$4,004,000 \$4,004,000	(T) (T) (BG5200) (BG5200) (BG5200)
				\$26,353,000	

DIVISION 8 * R-2527 MONTGOMERY PROJ.CATEGORY REGIONAL	NC 24 / NC 27, NC 73 TO TROY BYPASS. WIDEN TO MULTILANES. <u>PROJECT TO UTILIZE BUILD NC BONDS FOR</u> <u>PRELIMINARY ENGINEERING.</u>	ENGINEERING	FY 2020 - FY 2021 - FY 2022 - FY 2023 - FY 2024 -	\$242,000 \$242,000 \$242,000 \$242,000 \$242,000	(T) (T)
		BUILD NC ROW	FY 2025 - FY 2026 - FY 2027 - FY 2028 - FY 2029 - POST YR- FY 2020 -	\$686,000	(T) (T) (T) (T) (T) (T) (T)
			FY 2021 - FY 2022 - FY 2023 - FY 2024 - FY 2025 - FY 2026 - FY 2027 - FY 2028 - FY 2028 - FY 2029 -		(T) (T) (T) (T) (T) (T) (T) (T)
		CONSTRUCTION	POST YR- FY 2021 - FY 2022 - FY 2023 - FY 2024 -	\$11,550,000 \$11,550,000	(T) (T) (T)
* R-5724 CHATHAM	US 15 / US 501, SOUTH OF US 64 BUSINESS TO POWELL PLACE LANE IN PITTSBORO. WIDEN TO MULTILANES, MILL AND RESURFACE, AND CONSTRUCT ROADWAY AND STREETSCAPE IMPROVEMENTS AT TRAFFIC CIRCLE. <u>REVISE DESCRIPTION AND SEGMENT INTO PART A</u> <u>AND B AT THE REQUEST OF DIVISION TO REFLECT</u> <u>CURRENT PROJECT DEVELOPMENT SCOPE. SEE</u> <u>PARTS A AND B BELOW FOR SCHEDULES.</u>				
* R-5724A Chatham <b>Proj.category</b> Division	US 15 / US 501, SOUTH OF US 64 BUSINESS TO NORTH OF US 64 BUSINESS. CONSTRUCT ROADWAY AND STREETSCAPE IMPROVEMENTS AT TRAFFIC CIRCLE. <u>NEW PROJECT BREAK CREATED AT REQUEST OF</u> <u>DIVISION.</u>	RIGHT-OF-WAY UTILITIES CONSTRUCTION	FY 2020 - FY 2020 - FY 2020 -	\$50,000 \$1,000,000 <u>\$2,800,000</u> \$3,850,000	• •

DIVISION 8 * R-5724B CHATHAM PROJ.CATEGORY DIVISION	US 15 / US 501, NORTH OF US 64 BUSINESS TO POWELL PLACE LANE. MILL AND RESURFACE FROM NORTH OF US 64 BUSINESS TO LAUNIS STREET AND WIDEN FROM LAUNIS STREET TO POWELL PLACE LANE. <u>NEW PROJECT BREAK CREATED AT REQUEST OF</u> <u>DIVISION.</u>	RIGHT-OF-WAY UTILITIES CONSTRUCTION	FY 2020 - FY 2020 - FY 2021 - FY 2022	\$235,000 \$28,000 \$3,078,000 \$3,078,000 \$6,419,000	(T) (T) (T) (T)
R-5826B Montgomery <b>Proj.category</b> Division	NC 109, SR 1127 (HEARNE FARM ROAD) TO SR 1174 (PEE DEE ROAD). <u>TO ALLOW ADDITIONAL TIME TO COMPLETE</u> <u>PLANNING AND DESIGN, DELAY RIGHT-OF-WAY FROM</u> <u>FY 19 TO FY 20 AND CONSTRUCTION FROM FY 20 TO</u> <u>FY 21, AT REQUEST OF DIVISION OFFICE.</u>	RIGHT-OF-WAY UTILITIES CONSTRUCTION	FY 2020 - FY 2020 - FY 2020 - FY 2021 - FY 2022 -	\$1,900,000 \$100,000 \$105,000 \$6,400,000 \$6,400,000 \$14,905,000	(T) (T) (T) (T) (T)
* U-5308 Randolph <b>Proj.category</b> Division	SR 1547 (FINCH FARM ROAD), SR 3106 (KENNEDY ROAD) TO I-85 IN TRINITY. WIDEN TO MULTILANES. <u>PROJECT TO UTILIZE BUILD NC BONDS FOR</u> <u>PRELIMINARY ENGINEERING.</u>	ENGINEERING	FY 2020 - FY 2021 - FY 2022 - FY 2023 - FY 2024 - FY 2025 - FY 2026 - FY 2026 - FY 2027 - FY 2028 - FY 2029 - POST YR-	\$121,000 \$121,000 \$121,000 \$121,000 \$121,000 \$121,000 \$121,000 \$121,000 \$121,000 \$121,000 \$121,000	$ \begin{array}{c} (T) \\ (T) $
		BUILD NC ROW	FY 2019 - FY 2020 - FY 2021 - FY 2022 - FY 2023 - FY 2023 - FY 2025 - FY 2025 - FY 2026 - FY 2026 - FY 2027 - FY 2028 - FY 2029 - POST YR-	\$00,000 \$429,000 \$429,000 \$429,000 \$429,000 \$429,000 \$429,000 \$429,000 \$429,000 \$429,000 \$429,000 \$429,000 \$429,000 \$429,000 \$429,000	$\begin{array}{c} (T)\\ (T)\\ (T)\\ (T)\\ (T)\\ (T)\\ (T)\\ (T)\\$
		RIGHT-OF-WAY UTILITIES	FY 2019 - FY 2020 - FY 2019 -	\$4,430,000 \$4,430,000 \$234,000 \$2,106,000	(T) (T) (T)
		CONSTRUCTION	FY 2020 - FY 2020 - FY 2021	\$2,106,000 \$7,695,000 \$7,695,000 \$30,473,000	(T) (T) (T)

### **STIP MODIFICATIONS**

DIVISION 8 U-5813 RANDOLPH PROJ.CATEGORY REGIONAL	US 64, ASHEBORO BYPASS TO EAST OF I-73 / I-74 / US 220 IN ASHEBORO. WIDEN TO MULTILANES, RECONSTRUCT INTERCHANGE AT NC 49, MODIFY INTERCHANGE AT I-73 / I-74 / US 220 AND REPLACE BRIDGE 750171 OVER US 64 AND NC 49. <u>TO ALLOW ADDITIONAL TIME TO COMPLETE DESIGN</u> <u>AND RIGHT-OF-WAY, DELAY CONSTRUCTION FROM</u> <u>FY 20 TO FY 21, AT REQUEST OF PROJECT</u> <u>MANAGEMENT OFFICE.</u>	CONSTRUCTION	FY 2022 - \$8,700,000 (	(NHP) (NHP) (NHP)
DIVISION 9 * B-5766 STOKES PROJ.CATEGORY DIVISION	SR 1674 (SHEPPARD MILL ROAD), REPLACE BRIDGE 840082 OVER DAN RIVER IN DANBURY. <u>TO ALLOW ADDITIONAL TIME TO COMPLETE</u> <u>PLANNING AND DESIGN, DELAY RIGHT-OF-WAY FROM</u> <u>FY 19 TO FY 22 AND CONSTRUCTION FROM FY 20 TO</u> <u>FY 24, AT REQUEST OF DIVISION OFFICE.</u>	RIGHT-OF-WAY CONSTRUCTION	FY 2024 - \$2,175,000 (	(BGOFF) (BGOFF) (BGOFF)
R-5828 Stokes <b>Proj.category</b> Division	US 311 (NORTH MAIN STREET), SR 1918 (FIRST STREET) IN WALNUT COVE. CONSTRUCT ROUNDABOUT. <u>TO ALLOW ADDITIONAL TIME TO COMPLETE THE</u> <u>RIGHT-OF-WAY PHASE, DELAY CONSTRUCTION FROM</u> FY 19 TO FY 20, AT REQUEST OF DIVISION OFFICE.	CONSTRUCTION	FY 2020 - <u>\$1,450,000</u> ( \$1,450,000	(T)

\* INDICATES FEDERAL AMENDMENT

DIVISION 9 * U-2729 FORSYTH PROJ.CATEGORY DIVISION	<text></text>	ENGINEERING BUILD NC ROW RIGHT-OF-WAY UTILITIES CONSTRUCTION	FY 2020 - FY 2021 - FY 2023 - FY 2023 - FY 2025 - FY 2026 - FY 2026 - FY 2027 - FY 2029 - POST YR- FY 2020 - FY 2020 - FY 2021 - FY 2022 - FY 2023 - FY 2025 - FY 2026 - FY 2026 - FY 2027 - FY 2028 - FY 2028 - FY 2029 - POST YR- FY 2029 - POST YR- FY 2029 - FY 2029 - FY 2029 - FY 2019 - FY 2019 - FY 2019 - FY 2021 - FY 2021 - FY 2022 -	\$22,435,000	$ \begin{array}{c} (T) \\ (T) $
U-5899 Forsyth <b>Proj.category</b> Division	NEW ROUTE, FORUM PARKWAY CONNECTOR, SR 3955 (FORUM PARKWAY) TO NC 66 (UNIVERSITY PARKWAY) IN RURAL HALL. CONSTRUCT 2-LANE ROADWAY ON NEW LOCATION. <u>TO OPTIMIZE TIMING OF FUNDING AUTHORIZATION,</u> <u>DELAY RIGHT-OF-WAY FROM FY 19 TO FY 20.</u>	RIGHT-OF-WAY UTILITIES CONSTRUCTION	FY 2020 - FY 2020 - FY 2021 - FY 2022 - _	\$994,000 \$119,000 \$5,250,000 \$5,250,000 \$11,613,000	(T) (T) (T) (T)
U-6155 Forsyth <b>Proj.category</b> Division	SR 1725 (UNIVERSITY PARKWAY), COLISEUM DRIVE IN WINSTON-SALEM. CONSTRUCT INTERSECTION IMPROVEMENTS FOR PEDESTRIAN SAFETY. <u>TO REFLECT CITY'S CURRENT SCOPE OF WORK AND</u> <u>PROJECT DELIVERY SCHEDULE, ADD RIGHT-OF-WAY</u> <u>IN FY 20 NOT PREVIOUSLY PROGRAMMED, AND</u> <u>DELAY CONSTRUCTION FROM FY 19 TO FY 21, AT</u> <u>REQUEST OF DIVISION OFFICE.</u>	ENGINEERING RIGHT-OF-WAY CONSTRUCTION	FY 2019 - FY 2019 - FY 2020 - FY 2020 - FY 2021 - FY 2021 - FY 2021 -	\$60,000 \$15,000 \$25,000 \$6,000 \$45,000 \$65,000 \$281,000	(BGANY) (L) (BGANY) (L) (HSIP) (BGANY) (L)

### **STIP MODIFICATIONS**

### **DIVISION 10**

C-5159 CABARRUS <b>PROJ.CATEGORY</b> EXEMPT	KANNAPOLIS, ROXIE STREET, NC 3 AND DALE EARNHARDT BOULEVARD IN KANNAPOLIS. STREET IMPROVEMENTS. <u>TO ALLOW ADDITIONAL TIME FOR PLANNING AND</u> <u>DESIGN DELAY CONSTRUCTION FROM FY 19 TO FY 20.</u>	ENGINEERING CONSTRUCTION	FY 2019 - FY 2019 - FY 2020 - FY 2020 - _	\$108,000 \$27,000 \$432,000 \$108,000 \$675,000		
* R-2530B STANLY <b>PROJ.CATEGORY</b> REGIONAL	NC 24-27, BIRD ROAD IN ALBEMARLE TO WEST OF THE PEE DEE RIVER <u>PROJECT TO UTILIZE BUILD NC BONDS FOR</u> <u>PRELIMINARY ENGINEERING.</u>	ENGINEERING	FY 2020 - FY 2021 - FY 2022 - FY 2023 - FY 2024 - FY 2025 - FY 2026 - FY 2026 - FY 2027 - FY 2028 - FY 2029 - POST YR-	\$384,000 \$384,000 \$384,000 \$384,000 \$384,000 \$384,000 \$384,000 \$384,000 \$384,000 \$384,000 \$384,000 \$384,000	(T) (T) (T) (T) (T) (T) (T) (T) (T)	
		BUILD NC CONST	FY 2020 - FY 2021 - FY 2022 - FY 2023 - FY 2024 - FY 2025 - FY 2026 - FY 2026 - FY 2027 - FY 2028 - FY 2029 -	\$1,320,000 \$2,574,000 \$2,574,000 \$2,574,000 \$2,574,000 \$2,574,000 \$2,574,000 \$2,574,000 \$2,574,000 \$2,574,000 \$2,574,000 \$2,574,000 \$2,574,000	(T) (T) (T) (T) (T) (T) (T) (T) (T) (T)	
		CONSTRUCTION	FY 2020 - FY 2021 - FY 2022 -	\$1,505,000 \$9,532,000	(T) (T) (T)	
R-5790 ANSON CABARRUS MECKLENBURG STANLY UNION PROLCATECORY	VARIOUS, DIVISION 10 PROGRAM TO UPGRADE INTERSECTIONS TO COMPLY WITH THE AMERICANS WITH DISABILITIES ACT (ADA) USING TRANSPORTATION ALTERNATIVES (TA) FUNDS. <u>TO ALLOW ADDITIONAL TIME FOR PLANNING AND</u> <u>DESIGN DELAY CONSTRUCTION FROM FY 19 TO FY 20.</u>	CONSTRUCTION	FY 2020 - FY 2020	\$3,200,000 <u>\$800,000</u> \$4,000,000	(TA) (O)	

PROJ.CATEGORY

DIVISION

DIVISION 10 R-5798 ANSON PROJ.CATEGORY STATEWIDE	US 74 (ANDREW JACKSON HIGHWAY), GRAHAM STREET TO SR 1749. CONSTRUCT MEDIAN. <u>TO ALLOW ADDITIONAL TIME FOR PLANNING DELAY</u> <u>RIGHT-OF-WAY FROM FY 19 TO FY 20.</u>	RIGHT-OF-WAY UTILITIES CONSTRUCTION	FY 2020 - \$245,0 FY 2021 - \$5,225,0 FY 2020 - \$600,0 FY 2024 - \$3,766,0 FY 2025 - \$3,767,0 FY 2026 - <u>\$3,767,0</u> \$17,370,0	00 (T) 00 (T) 00 (T) 00 (T) 00 (T) 00 (T)
* U-4713A MECKLENBURG <b>PROJ.CATEGORY</b> DIVISION	SR 3440 (MCKEE ROAD) EXTENSION, SR 3448 (PLEASANT PLAINS ROAD) TO SR 1009 (JOHN STREET) <u>PROJECT TO UTILIZE BUILD NC BONDS FOR</u> <u>PRELIMINARY ENGINEERING.</u>	ENGINEERING	FY 2020 -       \$57,0         FY 2021 -       \$57,0         FY 2022 -       \$57,0         FY 2023 -       \$57,0         FY 2024 -       \$57,0         FY 2025 -       \$57,0         FY 2026 -       \$57,0         FY 2027 -       \$57,0         FY 2028 -       \$57,0         FY 2027 -       \$57,0         FY 2028 -       \$57,0         FY 2028 -       \$57,0         FY 2028 -       \$57,0         FY 2028 -       \$57,0         FY 2029 -       \$57,0         POST YR-       \$285,0	<ul> <li>(T)</li> </ul>
		BUILD NC ROW	FY 2019 - \$86,0 FY 2020 - \$86,0 FY 2021 - \$86,0 FY 2022 - \$86,0 FY 2022 - \$86,0 FY 2023 - \$86,0 FY 2024 - \$86,0 FY 2025 - \$86,0 FY 2026 - \$86,0 FY 2026 - \$86,0 FY 2027 - \$86,0 FY 2028 - \$86,0 FY 2028 - \$86,0 FY 2029 - \$86,0 POST YR- \$344,0	00       (T)         00       (T)
		RIGHT-OF-WAY UTILITIES CONSTRUCTION	FY 2019 - \$80,0 FY 2020 - \$1,520,0 FY 2019 - \$500,0	00 (T) 00 (T) 00 (T) 00 (T) 00 (L) 00 (L)
* U-4714AA Mecklenburg <b>Proj.category</b> Division	SR 1009 (JOHN STREET-OLD MONROE ROAD), SR 3448- SR 3474 (TRADE STREET) TO WEST OF I-485. <u>MODIFY SEGMENT A TO SEGMENTS AA AND AC, AND</u> <u>DELAY RIGHT-OF-WAY FROM FY 19 TO FY 25 AND</u> <u>CONSTRUCTION FROM FY 21 TO FY 27 FOR SEGMENT</u> <u>AA AT REQUEST OF MPO. SEGMENT AB ALREADY LET</u> <u>WITH I-5507.</u>	RIGHT-OF-WAY	FY 2025 - \$4,574,0 FY 2026 - \$4,574,0 FY 2027 - \$1,932,0 FY 2028 - \$1,932,0 FY 2029 - \$1,932,0 POST YR- <u>\$1,932,0</u> \$16,876,0	00 (BGANY) 00 (BGANY) 00 (BGANY) 00 (BGANY) 00 (BGANY)

DIVISION 10 * U-4714AC MECKLENBURG UNION PROJ.CATEGORY DIVISION	SR 1009 (JOHN STREET-OLD MONROE ROAD), EAST OF I-485 TO WEST OF MORNINGSIDE MEADOW LANE <u>MODIFY SEGMENT A TO SEGMENTS AA AND AC, WITH</u> <u>RIGHT-OF-WAY IN FY 19 AND CONSTRUCTION IN FY 22</u> <u>AT REQUEST OF MPO. SEGMENT AB ALREADY LET</u> <u>WITH I-5507.</u>	RIGHT-OF-WAY	FY 2019 - FY 2019 - FY 2020 - FY 2020 - FY 2020 - FY 2021 - FY 2021 - FY 2021 - FY 2022 - FY 2022 - FY 2022 - FY 2023 - FY 2023 - FY 2023 - FY 2023 - FY 2024 - FY 2024 - FY 2025 - FY 2025 - FY 2025 -	\$26,000 \$474,000 \$119,000 \$249,000 \$4,513,000 \$1,128,000 \$4,513,000 \$1,925,000 \$1,925,000 \$1,925,000 \$481,000 \$2,200,000 \$1,925,000 \$481,000 \$2,200,000 \$1,925,000 \$481,000 \$2,200,000 \$1,925,000 \$481,000 \$30,823,000	(BGANY) (BGDA) (S(M)) (BGDA) (S(M)) (BGDA) (S(M)) (BGDA) (S(M)) (BGANY) (BGDA) (S(M)) (BGANY) (BGDA) (S(M)) (BGANY) (BGDA) (S(M)) (BGANY) (BGANY) (BGDA) (S(M))
U-5763 MECKLENBURG <b>PROJ.CATEGORY</b> REGIONAL	NC 51 (MATTHEWS TOWNSHIP PARKWAY), SR 3356 (SARDIS ROAD) TO SR 1010 (EAST JOHN STREET/ MONROE ROAD). WIDEN EXISTING ROADWAY. <u>TO ALLOW ADDITIONAL TIME FOR PLANNING DELAY</u> <u>RIGHT-OF-WAY FROM FY 19 TO FY 20.</u>	RIGHT-OF-WAY UTILITIES CONSTRUCTION	FY 2020 - FY 2021 - FY 2020 - FY 2024	\$80,000 \$1,520,000 \$200,000 <u>\$2,100,000</u> \$3,900,000	(T) (T) (T) (T)

<b>DIVISION 10</b>					
* U-6032	SR 2467 (MALLARD CREEK ROAD)/ SR 1445 (DERITA	ENGINEERING	FY 2020 -	\$86,000	(T)
CABARRUS	ROAD), I-485 TO CONCORD MILLS BOULEVARD (SR		FY 2021 -	\$86,000	(T)
MECKLENBURG	1445). WIDEN TO MULTI-LANES.		FY 2022 -	\$86,000	(T)
PROJ.CATEGORY	PROJECT TO UTILIZE BUILD NC BONDS FOR		FY 2023 -	\$86,000	(T)
DIVISION	PRELIMINARY ENGINEERING.		FY 2024 -	\$86,000	(T)
			FY 2025 -	\$86,000	(T)
			FY 2026 -	\$86,000	(T)
			FY 2027 -	\$86,000	(T)
			FY 2028 -	\$86,000	(T)
			FY 2029 -	\$86,000	(T)
			POST YR-	\$430,000	(T)
		BUILD NC ROW	FY 2020 -	\$86,000	(T)
			FY 2021 -	\$86,000	(T)
			FY 2022 -	\$86,000	(T)
			FY 2023 -	\$86,000	(T)
			FY 2024 -	\$86,000	(T)
			FY 2025 -	\$86,000	(T)
			FY 2026 -	\$86,000	(T)
			FY 2027 -	\$86,000	(T)
			FY 2028 -	\$86,000	(T)
			FY 2029 -	\$86,000	(T) (T)
			POST YR-	\$430,000	(T)
		RIGHT-OF-WAY	FY 2020 -	\$700,000 \$700,000	(T)
			FY 2021 -	\$700,000 \$500,000	(T)
		UTILITIES BUILD NC CONST	FY 2020 - FY 2023 -	\$500,000 \$2,050,000	(T) (T)
		DUILD INC CONST	FY 2023 - FY 2024 -	\$2,059,000 \$2,059,000	(T) (T)
			FY 2024 -	\$2,059,000	(T) (T)
			FY 2026 -	\$2,059,000	(T)
			FY 2027 -	\$2,059,000	(T)
			FY 2028 -	\$2,059,000	(T)
			FY 2029 -	\$2,059,000	(T)
				\$16,472,000	(T)
		CONSTRUCTION	FY 2023 -	\$333,000	(T)
			FY 2024 -	\$333,000	(T)
			FY 2025 -	\$334,000	(T)
			-	\$36,365,000	( )
Y-4810K	NORFOLK SOUTHERN MAINLINE, GRADE SEPARATION	RIGHT-OF-WAY	FY 2019 -	\$2,800,000	(T)
CABARRUS	AT ROGERS LAKE ROAD CROSSING (724408Y) IN	CONSTRUCTION	FY 2020 -	\$8,850,000	(T)
PROJ.CATEGORY	KANNAPOLIS.		FY 2020 -	\$450,000	(O)
STATEWIDE	<u>TO STRATEGICALLY BALANCE LETTINGS, DELAY</u> CONSTRUCTION FROM FY 19 TO FY 20.			\$12,100,000	

### **DIVISION 11**

R-2915E	US 221, US 221 BYPASS TO US 221 BUSINESS/NC 88 IN	CONSTRUCTION	FY 2020 -	\$5,575,000	(BGLT5)
ASHE	JEFFERSON		FY 2021 -	\$5,575,000	(BGLT5)
PROJ.CATEGORY	TO STRATEGICALLY BALANCE LETTINGS, DELAY		FY 2022 -	\$5,575,000	(BGLT5)
DIVISION	CONSTRUCTION FROM FY 19 TO FY 20.		FY 2023 -	\$5,575,000	(BGLT5)
				\$22,300,000	

* R-5759 WILKES <b>PROJ.CATEGORY</b> DIVISION	NC 115, US 421 TO 2ND STREET. WIDEN ROADWAY. <u>PROJECT TO UTILIZE BUILD NC BONDS FOR</u> <u>PRELIMINARY ENGINEERING.</u>	ENGINEERING BUILD NC ROW RIGHT-OF-WAY UTILITIES CONSTRUCTION	FY 2020 - FY 2021 - FY 2023 - FY 2023 - FY 2025 - FY 2026 - FY 2027 - FY 2028 - FY 2029 - POST YR- FY 2020 - FY 2020 - FY 2021 - FY 2022 - FY 2023 - FY 2025 - FY 2026 - FY 2027 - FY 2026 - FY 2027 - FY 2028 - FY 2028 - FY 2029 - POST YR- FY 2029 - POST YR- FY 2019 - FY 2019 - FY 2020 - FY 2021 - FY 2020 - FY 2021 - FY 2020 - FY 2020 - FY 2021 - FY 2022 - FY 2022 - FY 2022 -	\$62,000 \$62,000 \$62,000 \$62,000 \$62,000 \$62,000 \$62,000 \$62,000 \$515,000 \$516,000 \$515,000 \$50,000 \$50,000 \$50,000 \$50,000 \$50,000 \$50,000 \$50,000 \$50,000 \$50,000 \$50,000	$(T) \leftarrow (T) $
			FY 2022 - FY 2023		(T) (T)
<b>DIVISION 12</b>					
C-5196 CATAWBA	HICKORY, 16TH STREET (SANDY RIDGE ROAD) AT 21 ST. AVENUE NE IN HICKORY. CONSTRUCT	RIGHT-OF-WAY	FY 2019 - FY 2019 -	\$975,000 \$244,000	(CMAQ) (L)
PROJ.CATEGORY EXEMPT	ROUNDABOUT. <u>TO ALLOW ADDITIONAL TIME FOR PLANNING AND</u> <u>DESIGN DELAY RIGHT-OF-WAY FROM FY 18 TO FY 19</u> <u>AND CONSTRUCTION FROM FY 18 TO FY 21.</u>	CONSTRUCTION	FY 2021 - FY 2021	\$2,722,000 \$680,000 \$4,621,000	(CMAQ) (L)

DIVISION 12 * R-5100A	SR 1109 (WILLIAMSON ROAD), I-77 TO SR 1100	ENGINEERING	FY 2020 -	\$18,000	(T)
IREDELL	(BRAWLEY SCHOOL ROAD). WIDEN TO MULTI-LANES.		FY 2021 -	\$18,000	(T)
PROJ.CATEGORY	TO ALLOW ADDITIONAL TIME FOR PLANNING AND		FY 2022 -	\$18,000	(T)
DIVISION	DESIGN DELAY RIGHT-OF-WAY FROM FY 19 TO FY 20		FY 2023 -	\$18,000	(T)
	AND CONSTRUCTION FROM FY 21 TO FY 22. PROJECT		FY 2024 -	\$18,000	(T)
	TO UTILIZE BUILD NC BONDS FOR PRELIMINARY		FY 2025 -	\$18,000	(T)
	ENGINEERING.		FY 2026 -	\$18,000	(T)
			FY 2027 -	\$18,000	(T)
			FY 2028 -	\$18,000	(T)
			FY 2029 -	\$18,000	(T)
			POST YR-	\$90,000	(T)
		BUILD NC ROW	FY 2020 -	\$600,000	(T)
			FY 2021 -	\$600,000	(T)
			FY 2022 -	\$600,000	(T)
			FY 2023 -	\$600,000	(T)
			FY 2024 -	\$600,000	(T)
			FY 2025 -	\$600,000	(T)
			FY 2026 -	\$600,000	(T)
			FY 2027 -	\$600,000	(T)
			FY 2028 -	\$600,000	(T)
			FY 2029 -	\$600,000	(T)
			POST YR-	\$3,000,000	(T)
		RIGHT-OF-WAY	FY 2020 -	\$50,000	(T)
			FY 2021 -	\$950,000	(T)
		UTILITIES	FY 2020 -	\$500,000	(T)
			FY 2021 -	\$500,000	(T)
		BUILD NC CONST	FY 2022 -	\$2,574,000	(T)
			FY 2023 -	\$2,574,000	(T)
			FY 2024 -	\$2,574,000	(T)
			FY 2025 -	\$2,574,000	(T)
			FY 2026 -	\$2,574,000	(T)
			FY 2027 -	\$2,574,000	(T)
			FY 2028 -	\$2,574,000	(T)
			FY 2029 -	\$2,574,000	(T)
			POST YR-	\$18,018,000	(T)
		CONSTRUCTION	FY 2022 -	\$100,000	(T)
			FY 2023 -	\$100,000	(T)
			FY 2024 -	\$200,000	(T)
				\$50,280,000	
U-5775	US 74 BUSINESS (MARION STREET), INTERSECTION OF	CONSTRUCTION	FY 2020 -	\$100,000	(T)
CLEVELAND	US 74 BUSINESS (MARION STREET), INTERSECTION OF		FY 2020 -	\$300,000	(L)
PROJ.CATEGORY	(CHERRYVILLE ROAD). REALIGN INTERSECTION.		FY 2020 -		
REGIONAL	TO ALLOW ADDITIONAL TIME FOR PLANNING AND			\$2,000,000	(1)
	DESIGN DELAY CONSTRUCTION FROM FY 19 TO FY 20.			ψ <b>∠</b> ,000,000	

DIVIS	ON	12
-------	----	----

DIVISION 12					
* U-5799	SR 1933 TO FORT DOBBS ROAD. WIDEN TO MULTI-	ENGINEERING	FY 2020 -	\$108,000	(T)
	LANES AND REALIGN OFFSET INTERSECTIONS OF SR		FY 2021 -	\$108,000	(T)
IREDELL	1922 AND SR 2171.		FY 2022 -	\$108,000	(T)
PROJ.CATEGORY	PROJECT TO UTILIZE BUILD NC BONDS FOR		FY 2023 -	\$108,000	(T)
REGIONAL	PRELIMINARY ENGINEERING.		FY 2024 -	\$108,000	(T)
			FY 2025 -	\$108,000	(T)
			FY 2026 -	\$108,000	(T)
			FY 2027 -	\$108,000	(T)
			FY 2028 -	\$108,000	(T)
			FY 2029 -	\$108,000	(T)
			POST YR-	\$540,000	(T)
		BUILD NC ROW	FY 2019 -	\$172,000	(T)
			FY 2020 -	\$172,000	(T)
			FY 2021 -	\$172,000	(T)
			FY 2022 -	\$172,000	(T)
			FY 2023 -	\$172,000	(T)
			FY 2024 -	\$172,000	(T)
			FY 2025 -	\$172,000	(T)
			FY 2026 -	\$172,000	(T)
			FY 2027 -	\$172,000	(T)
			FY 2028 -	\$172,000	(T)
			FY 2029 -	\$172,000	(T)
			POST YR-	\$688,000	(T)
		RIGHT-OF-WAY	FY 2019 -	\$600,000	(T)
			FY 2020 -	\$600,000	(T)
		UTILITIES	FY 2019 -	\$400,000	(T)
		CONSTRUCTION	FY 2021 -	\$5,700,000	(T)
			FY 2022 -		(T)
				\$17,200,000	
<b>DIVISION 13</b>					
		OONOTOUOTION		MO 750 000	
* I-5831	I-26, TENNESSEE STATE LINE TO MILEMARKER 9.	CONSTRUCTION	FY 2020 -	\$3,750,000	(BGIM)
MADISON	PAVEMENT AND BRIDGE REHABILITATION.		FY 2021		(BGIM)
	TO ALLOW ADDITIONAL TIME FOR PLANNING AND			\$7,500,000	
STATEWIDE	DESIGN, DELAY CONSTRUCTION FROM FY 19 TO FY				
	20, AND COMBINE WITH I-5867 PER REQUEST FROM DIVISION.				

DIVISION	13	
* U-5818		

* U-5818 McDOWELL <b>PROJ.CATEGORY</b> DIVISION	SR 1001 (SUGAR HILL ROAD), I-40 WESTBOUND RAMPS TO 0.3 MILE WEST OF I-40 EASTBOUND RAMPS. WIDEN ROADWAY. <u>PROJECT TO UTILIZE BUILD NC BONDS FOR</u> <u>PRELIMINARY ENGINEERING.</u>	ENGINEERING RIGHT-OF-WAY UTILITIES BUILD NC CONST	FY 2020 - FY 2021 - FY 2022 - FY 2023 - FY 2024 - FY 2025 - FY 2026 - FY 2027 - FY 2028 - FY 2029 - POST YR- FY 2019 - FY 2019 - FY 2019 - FY 2020 - FY 2021 - FY 2022 -	\$81,000 \$81,000 \$81,000 \$81,000 \$81,000 \$81,000 \$81,000 \$81,000 \$405,000 \$150,000 \$10,000 \$601,000 \$601,000 \$601,000	$ \begin{array}{c} (T) \\ (T) $
		BUILD NG GUNST			
			-	. ,	
			FY 2022 - FY 2023 -		
			FY 2023 - FY 2024 -	\$601,000 \$601,000	(T) (T)
			FY 2024 -	\$601,000	(T) (T)
			FY 2025 -	\$601,000	(T)
			FY 2027 -	\$601,000	(T)
			FY 2028 -	\$601,000	(T)
			FY 2029 -	\$601,000	(T)
			POST YR-	\$2,404,000	(T)
		CONSTRUCTION	FY 2019 -	\$100,000	(T)
			FY 2020 -	\$1,000,000	(T)
			=	\$11,490,000	. ,

DIVISION 13 * U-5833 RUTHERFORD PROJ.CATEGORY DIVISION	SR 2241 (OAK STREET), SR 2159 (PINE RIDGE ROAD) TO US 74. WIDEN EXISTING ROADWAY. <u>PROJECT TO UTILIZE BUILD NC BONDS FOR</u> <u>PRELIMINARY ENGINEERING.</u>	ENGINEERING BUILD NC CONST	FY 2020 - FY 2021 - FY 2023 - FY 2023 - FY 2025 - FY 2026 - FY 2027 - FY 2028 - FY 2029 - POST YR- FY 2029 - FY 2020 - FY 2020 - FY 2021 - FY 2022 - FY 2023 - FY 2023 - FY 2024 - FY 2025 - FY 2026 - FY 2026 - FY 2027 - FY 2028 - FY 2029 - POST YR- FY 2029 - POST YR- FY 2019 -	\$58,000 \$58,000 \$58,000 \$58,000 \$58,000 \$58,000 \$58,000 \$58,000 \$58,000 \$290,000 \$429,000 \$400 \$400 \$400 \$400 \$400 \$400 \$400	$ \begin{array}{c} (T) \\ (T) $
		CONSTRUCTION	FY 2019	\$1,300,000 \$8,605,000	(T)
U-6057 BURKE <b>PROJ.CATEGORY</b> EXEMPT	MORGANTON, SOUTH STERLING STREET TO WEST PARKER ROAD. CONSTRUCT CONNECTOR ROAD. <u>TO ALLOW ADDITIONAL TIME FOR PLANNING AND</u> <u>DESIGN DELAY CONSTRUCTION FROM FY 18 TO FY 19.</u>	CONSTRUCTION	FY 2019	\$1,345,000 \$1,345,000	(APD)

## **STIP MODIFICATIONS**

<b>DIVISION 14</b>					
* R-5734B	US 23/US 441, SR 1652 (WIDE HORIZON DRIVE)/SR 1152	ENGINEERING	FY 2020 -	\$59,000	(T)
MACON	(BELDEN CIRCLE) TO SR 1649 (PRENTISS BRIDGE		FY 2021 -	\$59,000	(T)
PROJ.CATEGORY	ROAD).		FY 2022 -	\$59,000	(T)
REGIONAL	PROJECT TO UTILIZE BUILD NC BONDS FOR		FY 2023 -	\$59,000	(T)
	PRELIMINARY ENGINEERING.		FY 2024 -	\$59,000	(T)
			FY 2025 -	\$59,000	(T)
			FY 2026 -	\$59,000	(T)
			FY 2027 -	\$59,000	(T)
			FY 2028 -	\$59,000	(T)
			FY 2029 -	\$59,000	(T)
			POST YR-	\$295,000	(T)
		BUILD NC ROW	FY 2020 -	\$429,000	(T)
			FY 2021 -	\$429,000	(T)
			FY 2022 -	\$429,000	(T)
			FY 2023 -	\$429,000	(T)
			FY 2024 -	\$429,000	(T)
			FY 2025 -	\$429,000	(T)
			FY 2026 -	\$429,000	(T)
			FY 2027 -	\$429,000 \$420,000	(T)
			FY 2028 - FY 2029 -	\$429,000 \$429,000	(T) (T)
			POST YR-	\$429,000 \$2,145,000	(T)
		<b>RIGHT-OF-WAY</b>	FY 2020 -	\$3,800,000	(T)
			FY 2021 -	\$3,800,000	(T)
		UTILITIES	FY 2020 -	\$650,000	(T)
		0.1211120	FY 2021 -	\$650,000	(T)
		CONSTRUCTION	FY 2023 -	\$5,700,000	(T)
			FY 2024 -	\$5,700,000	(T)
			FY 2025 -	\$5,700,000	(T)
			-	****	

\$33,320,000

\* INDICATES FEDERAL AMENDMENT

DIVIS	ION 1	4
-------	-------	---

* R-5735 CHEROKEE <b>PROJ.CATEGORY</b> DIVISION	US 19/US 74/ US 64/US 129, END OF 4-LANE DIVIDED SECTION TO US 19 BUSINESS (HIWASSEE STREET). IMPROVE ROADWAY. <u>PROJECT TO UTILIZE BUILD NC BONDS FOR</u> <u>PRELIMINARY ENGINEERING.</u>	ENGINEERING BUILD NC CONST	FY 2020 - FY 2021 - FY 2022 - FY 2023 - FY 2024 - FY 2025 - FY 2026 - FY 2027 - FY 2028 - FY 2029 - POST YR- FY 2020 - FY 2020 - FY 2021 - FY 2022 - FY 2023 - FY 2024 - FY 2025 - FY 2026 - FY 2026 - FY 2027 - FY 2028 - FY 2028 - FY 2029 - POST YR- FY 2029 - POST YR- FY 2019 - FY 2029 - POST YR- FY 2019 - FY 2020 -	\$515,000 \$515,000 \$515,000 \$515,000 \$515,000 \$515,000 \$515,000 \$515,000 \$515,000 \$515,000 \$515,000	$ \begin{array}{c} (T)\\ (T)\\ (T)\\ (T)\\ (T)\\ (T)\\ (T)\\ (T)\\$
			FT 2020 -	\$12,055,000 \$21,945,000	(1)

# HIGHWAY PROGRAM STIP MODIFICATIONS

## **DIVISION 14**

* R-5742 Clay <b>Proj.category</b> Division	NC 175, GEORGIA STATE LINE TO US 64. UPGRADE ROADWAY. <u>PROJECT TO UTILIZE BUILD NC BONDS FOR</u> <u>PRELIMINARY ENGINEERING.</u>	ENGINEERING	FY 2020 - FY 2021 - FY 2022 - FY 2023 - FY 2024 - FY 2025 - FY 2026 - FY 2026 - FY 2027 - FY 2028 - FY 2029 - POST YR-	\$134,000 \$134,000 \$134,000 \$134,000 \$134,000 \$134,000 \$134,000 \$134,000 \$134,000 \$134,000 \$134,000 \$134,000	(T) (T) (T) (T) (T) (T) (T) (T) (T)
		BUILD NC CONST	FY 2019 - FY 2020 - FY 2021 - FY 2022 - FY 2023 - FY 2024 - FY 2025 - FY 2026 - FY 2027 - FY 2028 -	\$515,000 \$515,000 \$515,000 \$515,000 \$515,000 \$515,000 \$515,000 \$515,000 \$515,000 \$515,000	(T) (T) (T) (T) (T) (T) (T) (T) (T) (T)
		CONSTRUCTION	FY 2029 - POST YR- FY 2019 - FY 2020 - FY 2021 -	\$515,000 \$2,060,000 \$765,000 \$8,168,000 \$8,168,000 \$26,836,000	(T) (T) (T) (T) (T)

## **STIP MODIFICATIONS**

## **DIVISION 14**

* U-5839 HAYWOOD PROJ.CATEGORY DIVISION	US 276 (RUSS AVENUE), US 23/74 TO US 23 BUSINESS (MAIN STREET). UPGRADE CORRIDOR. <u>PROJECT TO UTILIZE BUILD NC BONDS FOR</u> <u>PRELIMINARY ENGINEERING.</u>	ENGINEERING BUILD NC ROW	FY 2020 - FY 2021 - FY 2022 - FY 2023 - FY 2024 - FY 2025 - FY 2026 - FY 2027 - FY 2028 - FY 2029 - POST YR- FY 2029 - FY 2020 - FY 2020 - FY 2021 - FY 2022 - FY 2023 - FY 2023 - FY 2025 - FY 2026 - FY 2026 - FY 2027 - FY 2028 - FY 2029 -	\$135,000 (T) \$135,000 (T) \$258,000 (T) \$2
		RIGHT-OF-WAY	POST YR- FY 2019 -	\$1,032,000 (T) \$160,000 (T)
			FY 2020 -	\$3,040,000 (T)
		UTILITIES	FY 2019 -	\$750,000 (T)
		CONSTRUCTION	FY 2021 -	\$3,600,000 (T)
			FY 2022 -	\$3,600,000 (T)
			FY 2023 -	<u>\$3,600,000</u> (T) \$20,645,000
				φ=0,0+0,000

# HIGHWAY PROGRAM STIP MODIFICATIONS

## **DIVISION 14**

* U-5840 HENDERSON <b>PROJ.CATEGORY</b> DIVISION	SR 1547 (OLD AIRPORT ROAD), US 25 TO MILLS GAP ROAD. WIDEN ROADWAY. <u>PROJECT TO UTILIZE BUILD NC BONDS FOR</u> <u>PRELIMINARY ENGINEERING.</u>	ENGINEERING BUILD NC CONST	FY 2020 - FY 2021 - FY 2023 - FY 2023 - FY 2025 - FY 2025 - FY 2026 - FY 2027 - FY 2028 - FY 2029 - POST YR- FY 2029 - FY 2020 - FY 2020 - FY 2021 - FY 2022 - FY 2023 - FY 2023 - FY 2025 - FY 2026 - FY 2028 - FY 2028 - FY 2028 - FY 2029 -	\$82,000 \$82,000 \$82,000 \$82,000 \$82,000 \$82,000 \$82,000 \$82,000 \$82,000 \$82,000 \$82,000 \$600,000 \$600,000 \$600,000 \$600,000 \$600,000 \$600,000 \$600,000 \$600,000 \$600,000 \$600,000 \$600,000	$ \begin{array}{c} (T) \\ (T) $
		CONSTRUCTION	FY 2029 - POST YR- FY 2019 -	\$600,000 \$2,400,000 \$2,100,000	(T) (T) (T)
				\$12,330,000	

## **STIP DELETIONS**

## **DIVISION 1**

* B-4577	REPLACE BRIDGE 570071 OVER FLAT SWAMP.	<b>RIGHT-OF-WAY</b>	FY 2019 -	\$67,000	(BGOFF)
MARTIN	DELETE, WORK TO BE ACCOMPLISHED UNDER	CONSTRUCTION	FY 2020 -	\$650,000	(BGOFF)
PROJ.CATEGORY	PROJECT 17BP.1.R.86.			\$717,000	
DIVISION					

## **DIVISION 4**

* B-6043	REPLACE BRIDGE 500037 OVER CSX RR.	<b>RIGHT-OF-WAY</b>	FY 2021 -	\$450,000	(NHPB)
JOHNSTON	DELETE, WORK TO BE ACCOMPLISHED UNDER	CONSTRUCTION	FY 2023 -	\$4,500,000	(NHPB)
PROJ.CATEGORY	PROJECT I-5974.			\$4,950,000	
REGIONAL					

## **STIP DELETIONS**

## **DIVISION 12**

* EB-5791	NC 273 (HIGHLAND STREET), SR 2044 (TUCKASEEGEE	CONSTRUCTION	FY 2019 -	\$344,000	(TA5200)
GASTON	ROAD) TO SUMMIT AVENUE. CONSTRUCT MISSING		FY 2019 -	\$85,000	(L)
PROJ.CATEGORY	SIDEWALK ON BOTH SIDES OF ROAD.			\$429,000	
DIVISION	DELETE AT THE REQUEST OF CITY OF MOUNT HOLLY.				

## **DIVISION 13**

* I-5867	I-26, TENNESSEE STATE LINE TO MILEMARKER 4.	CONSTRUCTION	FY 2020 -	\$2,600,000	(BGIM)
MADISON	PAVEMENT REHABILITATION.		FY 2021 -	\$2,600,000	(BGIM)
PROJ.CATEGORY	DELETE AT THE REQUEST OF DIVISION. WORK TO BE			\$5,200,000	
STATEWIDE	ACCOMPLISHED UNDER I-5831.				

## ITEM N SUMMARY

\$2,856,000	4 PROJECTS	ADDITION S
	76 PROJECTS	MODIFICATIONS
\$11,296,000	4 PROJECTS	DELETIONS
(\$8,440,000)	84 PROJECTS	

\* INDICATES FEDERAL AMENDMENT

## **Aviation Program**

Division Airport County	Project Description
Division 1 Halifax- Northampton County Regional Airport Halifax County	<b>AIRFIELD DRAINAGE REPAIRS</b> This project will repair and backfill significant erosion around approximately 12 drop inlets in the airfield. Costs include design through construction for full award. [PR# 2176]
Division 3 Cape Fear Regional Jetport Brunswick County	<b>LAND ACQUISITION FOR WEST APRON EXPANSION (36244.58.11.2)</b> Reimbursement for 45.5 acres of land acquisition for west apron expansion. [PR# 2176]
Division 4 Johnston County Airport Johnston County	<b>ENVIRONMENTAL ASSESSMENT FOR MID-AIRFIELD DEVELOPMENT</b> This project will complete the environmental assessment for the planned mid-airfield development. This development will enhance airport capacity and will occur in phases per the Airport Layout Plan. [PR# 4188]
Division 5 Person County Airport Person County	RUNWAY SAFETY AREA WIDENING AND PAVEMENT REHAB (DESIGN/BID) - SCOPE CHANGE (36244.60.9.3) The original project award was to design and bid the RSA widening to meet current FAA guidance. This scope change adds runway and other pavement rehabilitation design that can be bid together to reduce overall airport impacts. [PR# 3593]
Division 7 Burlington- Alamance Regional Airport Alamance County	SEWER EXPANSION TO EAST SIDE OF AIRFIELD (36244.16.15.1) This is an additional funding request for Aviation Division Economic Development Funds to support the installation of city sewer to accommodate the development of additional hangars to the east side of the airfield. [PR# 3655]

## **Aviation Program**

Division 8 Raleigh Executive Jetport Lee County	<b>RUNWAY APPROACH CLEARING (DESIGN, PERMIT, BID)</b> This project will include the design, permitting, and bidding phases to clear and grub approximately 100 acres of trees penetrating both runway approaches as identified in a recent approach survey. [PR# 4180]
Division 8 Montgomery County Airport Montgomery County	<b>AIRPORT LAYOUT PLAN UPDATE</b> This project is to update the airport's current ALP which is nearing 10 years old to create an updated plan for the airport's future development. [PR# 4069]
Division 8 Montgomery County Airport Montgomery County	<b>SELF-SERVICE FUEL FARM (36244.64.6.1)</b> This is an additional funding request of to complete construction and activation of the new fuel farm. Additional funds are needed for fuel management software and additional professional services throughout project. [PR# 3257]
Division 8 Moore County Airport Moore County	<b>RUNWAY, TAXIWAY &amp; APRON LIGHTS/SIGNAGE (DESIGN/BID)</b> The existing High Intensity Runway Lights (HIRL), Runway Signs and Runway Distance Remaining Signs, and the existing Taxiway Lights are all reaching the end of their service life. This project will replace the existing runway lights, signs and taxiway lights with LED fixtures, reducing Airport energy usage. [PR# 2496]
Division 11 Ashe County Airport Ashe County	<b>FUEL FARM REPLACEMENT AND TERMINAL FENCE INSTALLATION</b> (36244.29.8.1) This is an additional funding request for \$171,180 to complete construction, construction administration and inspection services for the removal and replacement of the fuel farm and installation of new fence around the terminal area. [PR# 3939]
Division 11 Ashe County Airport Ashe County	<b>RUNWAY PROTECTION ZONE OBSTRUCTION CLEARING</b> Project includes clearing, grubbing, seeding and mulching of approximately 4 acres for Runway 10 and 0.25 acre for Runway 28. [PR# 3984]

### **Aviation Program**

Division 11	APRON EXPANSION & PARTIAL PARALLEL TAXIWAY (CA/RPR/CONST)
Avery County – Morrision Field Avery County	This project will complete the construction phase to expand the apron to meet system plan goals and install partial parallel taxiway to remove direct access to the runway enhancing safety. [PR# 3973]
Division 12	

UPDATE AIRPORT LAYOUT PLAN

This project is to update the airport layout plan and airport layout drawings to reflect forecasts and future improvements. [PR# 2332]

## **RUNWAY RESTORATION GEOTECHNICAL INVESTIGATION**

Division 14 Jackson County Airport Jackson County

Shelby-Cleveland

County Regional

**Cleveland County** 

Airport

This project is to conduct a detailed geotechnical investigation including borings to aid the design of the haul/access road that will be necessary to complete design for the runway restoration project. [PR# 3587]

## ITEM I - 4 SUMMARY – 14 PROJECTS – (TOTAL STATE and FEDERAL COST) \$6,392,679

\*Project selection and approval for award. Costs are estimated. Only eligible costs within the project scope of work will be reimbursed.

SUMMARY: There are a total of 44 agreements for approval by the Board of Transportation

Statewide

NC Department of Information Technology Center for Geographic Information and Analysis 36249.4034	This Project consists of providing Orthoimagery Advisory and Technical Services for the Digital Coastal Orthoimagery 2020 Project in 27 counties of North Carolina, totaling approximately 15,678 square miles and 17,483 orthoimagery tiles (the study area). The Agency shall reimburse the Department 100% of the actual cost of all work performed by the Department, including administrative costs. The estimated cost of the project is \$155,000.
Division 1	
City of Elizabeth City Pasquotank County B-6053 48754.1.1 48754.2.1 48754.3.1	This Project consists of replacement of Municipal Bridge No. 34 over Knobbs Creek on Providence Road in Elizabeth City. The Municipality is responsible for the project. The Department shall reimburse 80% of approved eligible expenses from federal funds, not to exceed \$480,000. The Municipality will provide the 20% non-federal match (\$120,000) and all costs that exceed the total estimated cost of \$600,000.
North Carolina & Virginia Railroad Company (NCVA) Northampton County 80000.1.4.72	This Rail Agreement provides for the approval of Freight Rail and Rail Crossing Safety Improvement (FRRCSI) funds for rail improvements on NCVA track. The Project will replace worn rail from Milepost 59.5 to Milepost 61.1. NCVA will be responsible for performing all the work. The Department will participate in the total cost of the project up to \$510,000. The estimated cost of this project is \$1,000,000.
Division 2	
City of Greenville Pitt County U-5785 44357.3.1	This Project consists of construction of the Turnbury Drive Extension from East Firetower Road to East Arlington Boulevard. The Department is responsible for the project. The Municipality shall assume ownership and maintenance of the Turnbury Drive Extension improvements upon completion of the project.
Town of Ayden Pitt County R-2250 34411.3.7	This Project consists of the installation of ornamental fencing in place of standard woven wire fencing along the town limits of the project. The Municipality shall perform the work. The Department will participate in the construction costs of the project, up to a maximum amount of \$8,247. Costs which exceed that amount shall be borne by the Municipality.

Division 2, cont.

Greenville Utilities Commission Pitt County U-5917 44679.1.1	This Project consists of improvements on SR 1704 (East 14 <sup>th</sup> Street) from the intersection of SR 1708 (Fire Tower Road) to just south of White Hollow Road for the widening of SR 1704. At the request of the Agency, the Department shall prepare the design plans for the sewer line relocations associated with the project. The cost to the Agency is \$12,094.85.
Greenville Utilities Commission Pitt County U-5917 44679.1.1	This Project consists of improvements on SR 1704 (East 14 <sup>th</sup> Street) from the intersection of SR 1708 (Fire Tower Road) to just south of White Hollow Road for the widening of SR 1704. At the request of the Agency, the Department shall prepare the design plans for the water line relocations associated with the project. The cost to the Agency is \$51,073.36.
Greenville Utilities Commission Pitt County U-5917 44679.1.1	This Project consists of improvements on SR 1704 (East 14 <sup>th</sup> Street) from the intersection of SR 1708 (Fire Tower Road) to just south of White Hollow Road for the widening of SR 1704. At the request of the Agency, the Department shall prepare the design plans for the gas line relocations associated with the project. The cost to the Agency is \$52,270.56.
Greenville Utilities Commission Pitt County U-2817 34868.1.FD3	This Project consists of improvements on SR 1700 (Evans Street/Old Tar Road) from SR 1711 (Worthington Road) to US 264A (Greenville Boulevard). At the request of the Agency, the Department shall prepare the design plans for the gas main relocations associated with the project. The cost to the Agency is \$123,474.89.
Greenville Utilities Commission Pitt County U-2817 34868.1.FD3	This Project consists of improvements on SR 1700 (Evans Street/Old Tar Road) from SR 1711 (Worthington Road) to US 264A (Greenville Boulevard). At the request of the Agency, the Department shall prepare the design plans for the water line relocations associated with the project. The cost to the Agency is \$123,999.95.
Greenville Utilities Commission Pitt County U-2817 34868.1.FD3	This Project consists of improvements on SR 1700 (Evans Street/Old Tar Road) from SR 1711 (Worthington Road) to US 264A (Greenville Boulevard). At the request of the Agency, the Department shall prepare the design plans for the sewer line relocations associated with the project. The cost to the Agency is \$49,730.11.

Division 2, cont.

Carolina Coastal Railway (CLNA) Carteret, Pitt and Nash Counties	This CLNA Master Rail Freight Assistance Agreement is for the improvement of railroad infrastructure, health, and safety within the State for the operating efficiency of the rail corridor. Project specific work and funding shall be identified through separate written addenda to this Agreement.
Carolina Coastal Railway (CLNA) Norfolk Southern Railway Company (NSR) Carteret and Pitt Counties Nash County 80000.1.4.78	This Addendum Number 1 to the CLNA Master Rail Freight Assistance Agreement is for the replacement of sixty-two crossties at ABA Milepost 135.8, one thousand three hundred and forty-three ties at Milepost NS 160.5, upgrade to one hundred pound rail and one hundred and thirty-two pound rail, along with track surfacing at Milepost NS 160.5. NSR owns a portion of the railroad. As a partial owner of the railroad, NSR will execute with the Department a Contingent Interest Agreement and Instrument of Indebtedness. The total cost of the project is \$339,184. The Department shall participate in the project costs up to \$169,593.
Division 3	
CSX Transportation Inc. (CSXT) New Hanover County U-4434 37764.1.1	The Department and CSXT, on November 4, 2011, entered into a Master Rail Engineering Agreement (MEA) which detailed the terms and conditions by which CSXT would proceed with necessary engineering and/or design services for various rail improvements within the State. The MEA stipulated that a request for CSXT to perform design review and/or work for each individual rail improvement project would be identified through a separate written agreement to the MEA. This Addendum No. 21 to the Master Rail Engineering Agreement with CSXT covers approval of federal funds to develop preliminary plans for the construction of the Independence Boulevard extension from Randall Parkway to Martin Luther King, Jr. Parkway, and includes grade separated crossings of the CSXT railroad (the "Project"). The specific work provided by this Agreement includes the preliminary engineering, right-of-way acquisition, utility relocation, design, document preparation, and permitting activities necessary to pursue the development of the Project. The Department shall be responsible for the work provide by this Agreement, and CSXT shall be responsible for review. The Department shall reimburse CSXT for 100% of the total project costs. Estimated cost of the work is \$15,000.

Division 3, cont.

City of Wilmington New Hanover County EB-6028 48749.1.1 48749.3.1	This Project consists of construction of a signalized pedestrian crossing at US 17 Business (Market Street) and 21 <sup>st</sup> Street in Wilmington. The Municipality is responsible for the project. The Department shall reimburse 80% of approved eligible expenses from federal funds, not to exceed \$160,000. The Municipality will provide the 20% non-federal match (\$40,000) and all costs that exceed the total estimated cost of \$200,000.
City of Jacksonville Onslow County 3.1067SM 3.2067SM	This Municipal Operations Agreement (Schedule C) provides for the municipal operations of State-owned traffic signals at certain intersections on the State Highway System within or near the City of Jacksonville. The Department shall reimburse the Municipality based on an approved annual amount for the traffic signals operation, maintenance and administrative costs as per the Agreement.
City of Jacksonville Onslow County 3.1067SM 3.2067SM	This Municipal Operations Agreement (Schedule D) provides for the operation of the computerized traffic signal systems as indicated in the Agreement. The Municipality shall be responsible for timing plans, electric traffic signals and other traffic control devices on the State Highway System Streets located within or near the City of Jacksonville. The Department shall reimburse the Municipality based on an approved annual amount for the traffic signals operation, maintenance and administrative costs as per the Agreement.
Division 4	
Town of Micro Johnston County R-5784DK 44914.3.19	This Project consists of curb ramp upgrades to construct ADA compliant curb ramps in Micro. The Department shall perform the work. The Municipality will provide the 20% non-federal match (\$8,225) for the work performed on the non-system streets. The estimated cost of the work is \$41,125. The Municipality is responsible for all costs that exceed \$41,125.

Division 4, cont.

Town of Clayton Johnston County U-5530LA U-5530LB 44111.1.FD5 44111.3.5 44111.3.5

**Division 5** 

Department of Commerce (Commerce) Wake County 32227

Town of Cary Wake County C-5604IB 43714.3.5 This Project consists of the design and construction of Sam's Branch Greenway in Clayton. The Municipality is responsible for the project. This Supplemental Agreement is for an increase in funding. The Department shall reimburse an additional 80% of approved eligible expenses from federal funds, not to exceed \$991,471. The Municipality will provide the 20% non-federal match (\$247,867) to the additional funding and in all costs that exceed the total project funding of \$3,570,338.

On August 15, 2016, the Department and Commerce entered into a Call Center Agreement for the establishment of an operation to distribute current and pertinent information regarding traffic conditions, rail schedules, travel and tourism. The timeframe for the operation of this service was for three years beginning on September 1, 2016 and ending on September 1, 2019 with two one-year renewal options. The parties now wish to exercise the first one-year option. This Supplemental Rail Agreement No. 1 to the Call Center Agreement would extend the timeframe for the operation of the service for one year beginning on September 1, 2019 and ending on September 1, 2020. All other terms and conditions of the Agreement executed on August 15, 2016 will remain the same.

This Project consists of the construction of a gap in the White Oak Creek Greenway in Cary. This Supplemental Agreement revises the funding participation cost share rate from the previous Supplemental Agreement and increases the funding. The Department shall reimburse an additional 80% of approved eligible expenses from federal funds, not to exceed \$2,960,000. The Municipality will provide the 20% non-federal match in the amount of \$740,000 and all costs that exceed the total project funding of \$8,250,000.

Division 5, cont.

Town of Cary Wake County C-5604ID 43714.2.16 43714.3.16	This Project consists of the construction of a greenway trail starting from at Union Street and extending to Kildaire Farm Road near Cary Elementary School in Cary. This Supplemental Agreement revises the funding participation cost share rate from 70/30 to 80/20. The Department shall reimburse 80% of approved eligible expenses from federal funds, not to exceed \$1,520,000. The Municipality will provide the 20% non-federal match (\$380,000) for a total project funding of \$1,900,000 and is responsible for any costs that exceed this amount.
City of Raleigh Wake County U-5826 44398.1.1 44398.2.1 44398.3.1	This Project consists of the widening SR 2000 (Falls of Neuse Road) from I-540 to SR 2006 (Durant Road). At the request of the Municipality, the Department shall include the construction of pedestrian facilities within the Project limits. The Municipality shall reimburse the Department 50% of the actual costs of the pedestrian facilities. The estimated cost of the pedestrian facilities is \$101,872. The estimated cost to the Municipality is \$50,936.
City of Raleigh Wake County B-4654 38454.3.1	This Project consists of replacement of Bridge No. 69 over US 70 on NC 50 (Benson Road) to adjust and relocate water and sewer lines. This Supplemental Utility Construction Agreement is to add funding for the Project. The Municipality's original estimated cost was \$643,904. The Municipality shall reimburse the Department an additional \$172,142. The total estimated cost to the Municipality is \$816,046.
Town of Morrisville Wake County 36249.4033	The Project consists of the new roadway extension of Airport Boulevard from Garden Square Lane to Church Street in Morrisville. The Town is providing \$600,000 to NCDOT for NCDOT to manage the planning and design of this roadway extension.
Division 6	
City of Fayetteville Cumberland County U-5798A 44369.1.2 44369.2.2 44369.3.2	This Project consists of widening SR 1102 (Gillis Hill Road) from north of SR 1112 (Stoney Point Road) to US 401 (Raeford Road). At the request of the Municipality, the Department shall include construction of sidewalks on both sides of SR 1102 (Gillis Hill Road) as betterments. The Municipality shall pay a lump sum of \$150,727.50 for the betterments.

Division 7

Town of Chapel Hill Orange County EB-5721 50417.1.1 50417.3.1	This Project consists of construction of a multi-modal side path along Fordham Boulevard (Highway 15-501) in Chapel Hill. This Supplemental Agreement is for an increase in funding. The Department shall reimburse an additional 80% of approved eligible expenses from federal funds, not to exceed \$400,000. The Municipality will provide the 20% non-federal match (\$100,000) to the additional funding and in all costs that exceed the total estimated cost of \$1,058,000.
City of Greensboro Guilford County 17BP.7.R.107	This Project consists of relocating a 12" sewer line for the Bridge replacement on SR 1005 (Alamance Church Road). This Utility Agreement is for the construction contractor to adjust and relocate sewer lines. The Municipality shall be responsible for 100% of the cost of the sewer lines. The estimated cost is \$52,940.
Division 8	
The Aberdeen & Rockfish Railroad Company (AR) Moore County 80000.1.4.75	This Agreement provides for the approval of Freight Rail and Rail Crossing Safety Improvement (FRRCSI) funds for rail improvements on AR track. The Project will provide an engineering design for a future bridge upgrade over Beaver Creek (MP 38.0), installation of relay ties between MP 0.5 and MP 17.0, and the rehabilitation and capacity expansion of track 7 and 8 at the Fayetteville River Terminal. AR will be responsible for performing all the work. The Department will participate in the total cost of the project up to \$188,700. The estimated cost of this project is \$377,540.
Division 9	
Piedmont Authority for Regional Transportation (P.A.R.T) Davidson and Forsyth Counties C-5600M 50061.4.2	On August 16, 2018, the Department and P.A.R.T. entered into a Reimbursement Agreement for Transit Service that covered the terms and conditions by which P.A.R.T. would be reimbursed for providing additional bus service between Winston-Salem and High Point due to the increase in frequency of the Piedmont train services. This Supplemental Rail Agreement No. 1 to the Reimbursement Agreement for Transit Service extends the duration of the service for 2 years, from 2019 to 2021, with an option for 3 additional years, and increases the Department's participation in the project from \$33,519 to \$50,275. All other provisions of the original agreement executed on August 16, 2018 shall remain the same.

Division 9, cont.

City of Winston-Salem Forsyth County Z-5700IE 44803.3.42	This Rail Municipal Agreement covers the design and construction of highway-rail, grade crossing safety improvements consisting of active traffic control warning devices and related roadway safety improvements at Fourteenth Street (Crossing # 722 043M, MP 26.57). The Department will coordinate with the railroad for the warning device work, and the Municipality shall be responsible for any roadway work. The Department will be responsible for 90% of the cost of the work, and the Municipality will be responsible for 10% of the cost of the work. The estimated total cost of the project is \$320,000.
City of Winston-Salem Whitaker Park Development Authority Forsyth County U-6231 48777.3.1	The Project consists of the construction of new access road to serve Whitaker Park, from SR 4001 (Reynolds Boulevard) to south of SR 2264 (Akron Drive) at intersection of SR 1763 (Indiana Avenue) in Winston- Salem. The Department shall participate in the actual construction costs up to a maximum amount of \$1,300,000. Costs which exceed this amount shall be borne by the Developer and Municipality. The total estimated cost is \$4,000,000.
Division 10	
Wilmington Terminal Railroad, LP (WTRY) North Carolina State Ports Authority (NCSPA) Mecklenburg County 80000.1.4.53	On February 22, 2018, the Department, WTRY, and NCSPA entered into a Rail Freight Assistance Agreement for the modernization of 1,230 feet of existing Track 1 and 3,020 feet of Track 18 on the NCSPA right of way in New Hanover County. The NCSPA was to perform the work and the Department's participation in the project was up to \$625,272.40. This Supplement rail Agreement No. 1 expands the scope of the project to include intermodal improvements at the Charlotte Inland Terminal to support the Queen City Express operations and changes the Department's participation in the project from \$635,272.40 to \$2,243,197. The NCSPA will perform all of the construction work, and the Department will review the bid package and perform a final inspection of the completed project. The total cost of the project is changed from \$1,250,544.80 to \$4,486,392.13. All other terms and conditions of the Rail Freight Assistance Agreement execution on February 22, 2018 will remain the same.

Division 10, cont.

CSX Transportation, Inc. (CSXT) Union County U-6031 47156.1.1	The Department and CSXT, on November 4, 2011, entered into a Master Rail Engineering Agreement (MEA) which detailed the terms and conditions by which CSXT would proceed with necessary engineering and/or design services for various rail improvements within the State. The MEA stipulated that a request for CSXT to perform design review and/or work for each individual rail improvement project would be identified through a separate written agreement to the MEA. This Addendum #19 to the MEA provides the terms for CSXT to review the design plans for the widening of SR 1009 (Charlotte Avenue), from Seymour Street to NC 200 (Dickerson Boulevard). The Department will prepare and submit the plans to CSXT for review and approval. CSXT will review the Department's plans and will be responsible for preparing the project's railroad signal plans. The Department will reimburse CSXT 100% of the cost of work performed by CSXT. The estimated cost of the work is \$15,000.
Town of Harrisburg Cabarrus County 10RE.101315 10RE.201315	This Project consists of routine mowing maintenance within the municipal limits of Harrisburg. The Municipality will perform the work. The Department shall reimburse the Municipality up to a maximum amount of \$16,007.52 annually for the mowing services.
Town of Indian Trail Union County 10RE.209017	This Project consists of routine litter removal within the municipal limits of Indian Trail. The Municipality will perform the work. The Department shall reimburse the Municipality up to a maximum amount of \$31,603.80 annually for the litter removal.
City of Kannapolis Cabarrus County C-5603F 43713.1.6 43713.2.6 43713.3.6	This Project consists of constructing sidewalk along Bethpage Road from South Main Street to Leonard Avenue. The Municipality is responsible for all phases of the Project. This Supplemental Agreement is to reduce the Department's funding on C-5603F by \$440,000 and reallocates it to Project C-5161. The Department shall participate in the revised funding amount, not to exceed \$208,000 (80%) in federal funds. The Municipality will provide the 20% non-federal match (\$52,000) and all costs that exceed the total estimated cost of \$260,000.

Division 10, cont.

City of Kannapolis Cabarrus County C-5161 46226.1.F1 46226.3.3	This Project consists of the construction the Irish Buffalo Creek Greenway and the Oakwood Connector. The Municipality is responsible for all phases of the project. This Supplemental Agreement is to increase funding. The Department shall reimburse an additional 80% of approved eligible expenses from federal funds, not to exceed \$440,000. The Municipality will provide the 20% non- federal match (\$110,000) to the additional funding and in all costs that exceed the estimated cost of \$3,220,000.
Division 12	
Alexander Railroad Company (ARC) Iredell County 80000.1.4.76	This Agreement provides for the approval of Freight Rail and Rail Crossing Safety Improvement (FRRCSI) funds for rail improvements on ARC track. The Project will extend upgrades to the main track and railroad-owned sidings at the western end of the Statesville Yard. The Improvements will include rail, switch and crossing replacement. ARC will be responsible for performing all the work. The Department will participate in the total cost of the project up to \$387,100. The estimated cost of this project is \$774,200.
CSX Transportation (CSXT) Gaston County U-5819 44391.1.1	The Department and CSXT, on November 4, 2011, entered into a Master Rail Engineering Agreement (MEA) which detailed the terms and conditions by which CSXT would proceed with necessary engineering and/or design services for various rail improvements within the State. The MEA stipulated that a request for CSXT to perform design review and/or work for each individual rail improvement project would be identified through a separate written agreement to the MEA. This Addendum No. 20 to the Master Engineering Agreement with CSXT covers approval of State funds to develop preliminary plans for improvements to the intersection at NC 27 (W. Charlotte Avenue) and SR 3456 (Hawthorne Street) on the CSXT railroad (the "Project"). The specific work provided by this Agreement includes the preliminary engineering, right-of-way acquisition, utility relocation, design, document preparation, and permitting activities necessary to pursue the development of the Project. The Department shall be responsible for the work indicated in this Agreement, and CSXT shall be responsible for review. The Department shall reimburse CSXT for 100% of the total project costs. Estimated cost of the work is \$15,000.

Division 12, cont.

City of Claremont Catawba County C-5195 46247.1.1 46247.3.3	This Project consists of constructing sidewalk in multiple locations along Centennial Boulevard, Calvin Street, S. Depot Street, Yount Street, Bethlehem Drive, and School Street in Claremont. The Municipality is responsible for all phases of the project. This Supplemental Agreement increases funding. The Department shall reimburse an additional 80% of approved eligible expenses from federal funds, not to exceed \$100,000. The Municipality will provide the 20% non-federal match (\$25,000) to the additional funding and in all costs that exceed the total estimated cost of \$775,000.
Division 13	
Southeast Shortlines dba thermal Belt Railway (TBRY) Rutherford County 8000.1.4.77	This Agreement provides for the approval of Freight Rail and Rail Crossing Safety Improvement (FRRCSI) funds for rail improvements on Southeast Shortlines dba Thermal Belt Railway (TBRY) tracks, owned by Rutherford Railroad Development Corporation (RRDC). The project will provide 286K upgrades including replacement of crossties and switch ties, installation of relay rail, and track surfacing from MP 403.8 to MP 404.8. TBRY will be responsible for performing all the work. As a condition of the award of funds, RRDC, as owner of the tracks, and the Department will enter into a Contingent Interest Agreement and Instrument of Indebtedness to secure a lien on the project assets for five (5) years. The Department will participate in the total cost of the project up to \$72,170.00. The cost of this project is \$144,340.00.
City of Asheville Buncombe County I-4700 36030.3.GV4	This Project consists of improvements on I-26 from NC 280 (Exit 40) to I-40 at Asheville. The Department is responsible for the Project. At the request of the Municipality, the Department shall include the construction of pedestrian facilities within the Project limits. The Municipality shall reimburse the Department 40% of the actual costs of the pedestrian facilities. The estimated cost of the pedestrian facilities is \$30,000. The estimated cost to the Municipality is \$12,000.
FHWA – Eastern Federal Lands Highway Division (EFLHD) Buncombe County I-4700B 36030.1.FS3	This Memorandum of Agreement is for the I-4700B Blue Ridge Parkway Bridge replacement over I-26 in Buncombe County. This Third Amendment modifies the scope of services to include additional deliverables for pre- construction and construction activities. The Department's maximum participation in the project is \$1,800,000.

## SUMMARY: There are a total of 24 agreements for informational purposes only

Division 2

NC Wildlife Resources Commission Carteret County 36249.4028	This Project consists of dredging up to 500 cubic yards of material from the Cedar Island Wildlife Resources ramp located adjacent to the Ferry Terminal at Cedar Island. The Ferry Division will perform the work. The Agency shall reimburse the Department 100% of the costs. The estimated reimbursement is \$25,000.
Division 3	
Town of Wrightsville Beach New Hanover County 36249.4029	This Project consists of signal plan and equipment modifications at US 74 (Salisbury Street) and US 74/ SR 1452 (Lumina Avenue), [SIN: 03-0054] in Wrightsville Beach. The Department will review the traffic signal plans and inspect the traffic signal installation. The Municipality shall reimburse the Department 100% for the work. The estimated reimbursement is \$5,000.
FDC Amberleigh Shores II SPE, LLC New Hanover County 36249.4031	This Project consists of signal plan and equipment modifications at US 117 (Market Street) and SR 2734 (Marsh Oaks Drive). The Department will review the traffic signal plans and inspect the traffic signal installation. The Developer shall reimburse the Department 100% for the work. The estimated reimbursement is \$5,000.
Quality Oil Company Pender County 36249.4030	This Project consists of signal plan and modifications at NC 50/210 (Roland Avenue) and the Food Lion driveway, [SIN: 03-1092] and signal coordination work by the Department along NC 50/210 related to the GoGas Development. The Department will review the traffic signal plans and inspect the traffic signal installation. The Developer shall reimburse the Department 100% for the work. The estimated reimbursement is \$20,000.
NC Shallotte Smith, LLC Brunswick County 36249.4012	This Project consists of signal review and inspection of overhead signage and structure for signal installation at SR 1357 (Smith Avenue) and SR 1349 (White Street)/Site Access 1 and signal modifications at US 17 Business (Main Street) and SR 1357 (Smith Avenue), [SIN: 03-0415]; and signal coordination work by the Department along SR 1357 (Smith Avenue) and US 17 Business (Main Street) related to the 131 Smith Avenue Development. This Supplemental Agreement is for a correction to the original project scope with no change in funding.

Division 3, cont.

Barfield Properties, LLC Onslow County 36249.3975	This Project consists of signal design, modification and installation at NC 24 (Corbett Avenue) and SR 1511 (Hammocks Beach Road), [SIN: 03-1011], related to Moore's BBQ Development. The Department will perform the work. The Developer shall reimburse the Department 100% for the work. The estimated reimbursement is \$4,950.
Division 4	
Wilson CFA, LLC Wilson County W-5601DQ 50138.3.122	This Project consists of roadway improvements associated with the proposed Chick-fil-A on SR 1001 (Lamm Road). The Department will perform the work. The Developer shall reimburse the Department a fixed cost for the work in the amount of \$80,511.39.
Division 5	
Lee Properties Group Wake County 36249.4024	This Project consists of upgrades to the traffic signal at the intersection of Hopson Road and Keystone Park Drive. The Department will review the traffic signal plans and inspect the traffic signal installation. The Developer shall reimburse the Department 100% for the work. The estimated reimbursement is \$5,000.
RP PR Develop, LLC Durham County 36249.4023	This Project consists of upgrades to the traffic signal at the Page Road and Chin Page Road intersection and the installation of a new signal at the Page Road and Airport Road intersection. The Department will review the traffic signal plans and inspect the traffic signal installation. The Developer shall reimburse the Department 100% for the work. The estimated reimbursement is \$5,000.
Town of Rolesville Wake County 36249.4025	This Project consists of corridor improvements to S. Main Street (US 401 Bus) in Rolesville. The Municipality has requested the Department provide review and oversight of the project plans and design. The Municipality shall reimburse the Department 100% for the work. The estimated reimbursement is \$10,000.
UNC REX Healthcare Wake County 36249.4019	This Project consists of modifications to existing traffic signals at Blue Ridge Road intersections in Raleigh. The developer will be responsible for all costs associated with the signals. The Department will review the traffic signal plans and inspect the traffic signal installation. The Developer shall reimburse the Department 100% for the work. The estimated reimbursement is \$10,000.

Division 7

Town of Chapel Hill Orange County N/A	This Project consists of the traffic signal upgrade for US 15- 501 (Fordham Blvd) at Elliott Road in Chapel Hill. Signal revision work includes adding a fourth leg to the existing three leg intersection with the extension of Elliott Drive. The Department will review the traffic signal plans and inspect the traffic signal installation. There is no funding or reimbursement for this Project.
UNC Chapel Hill Orange County 36249.4027	This Project consists of the traffic signal upgrade at SR 1902 (Manning Drive) and West Drive on the UNC Chapel Hill campus and roadway improvements on West Drive. The Department will review the traffic signal plans and inspect the traffic signal installation. The Developer shall reimburse the Department 100% for the work. The estimated reimbursement is \$5,000.
ZDC NO. 331, LLC Alamance County 36249.4018	This Project consists of traffic signal upgrades for the intersection improvements at SR 1165 (Bonner Bridge Parkway) and SR 1226 (University Drive) in Burlington. The Department will review the traffic signal plans and inspect the traffic signal installation. The Developer shall reimburse the Department 100% for the work. The estimated reimbursement is \$5,000.
Division 9	
Food Lion, LLC Rowan County 36249.4026	This Project consists of the signal upgrade on US 29 at SR 1673 (Main Street) to add an additional roadway connection and install pedestrian signals. The Department will review the traffic signal plans and inspect the traffic signal installation. The Developer shall reimburse the Department 100% for the work. The estimated reimbursement is \$5,000.
Division 10	
MPV Properties Mecklenburg County 36249.4020	This Project consists of the modification of a traffic signal located at NC Highway 24/27 and SR 2810 (Rocky River Church Road). The Department will review the traffic signal plans and inspect the traffic signal installation. The Developer shall reimburse the Department 100% for the work. The estimated reimbursement is \$6,000.

Division 10, cont.

Mecklenburg County 2020CPT.10.01.20601	This Project consists of resurfacing improvements on Tatting Road, Bards Court and Carding Place in the Hearthstone Subdivision in Mecklenburg County. The Department will perform the work. The County shall participate in the costs of the project in the amount of \$38,398.62.
Hope Community Church of Metrolina Mecklenburg County 2020CPT.10.01.20601	This Project consist of resurfacing improvements on Bedford Road from SR 1625 (Sam Wilson Road) to SR 1627 (Laine Road) in Mecklenburg County. The Department will perform the work. The Church shall reimburse the Department 100% for the work. The estimated reimbursement is \$81,232.
City of Charlotte Mecklenburg County C-5533 45506.1.1 45506.2.2 45506.3.2	This Project consists of construction of a roundabout at Shopton and Beam Roads. This Supplemental Agreement extends the completion date of the Project. The Municipality shall complete the project by April 30, 2020 in lieu of June 11, 2019.
City of Charlotte Mecklenburg County 10.2060SM	This Projects consists of municipal operations of traffic signals at certain intersections on State Highway System Streets within the Municipality (Traffic Schedule C). This Supplemental Agreement extends the renewal period of the agreement through June 30, 2020.
City of Charlotte Mecklenburg County 10.2060SM	This Projects consists of municipal operations of computer, communications, equipment and system operations for computerized traffic signal systems on State Highway System Streets within the Municipality (Traffic Schedule D). This Supplemental Agreement extends the renewal period of the agreement through June 30, 2020.
Division 13	
City of Asheville Buncombe County 36249.4021	This Project consists of the addition of pedestrian phasing at three signalized intersections in Asheville: NC 280 (Airport Road) at US 25 (Hendersonville Road); NC 280 (Airport Road) at Old Shoals Road and NC 280 (Airport Road) at the Walmart Supercenter Driveway. The Department will review the traffic signal plans and inspect the traffic signal installation. The Municipality shall reimburse the Department 100% for the work. The estimated reimbursement is \$15,000.

Division 13, cont.

Q2 Group, LLC Buncombe County 36249.4022	This Project consists of the addition of pedestrian signalization across the northern leg and western leg of the intersection of US 25 (Hendersonville Road) and Glenn Bridge Road. The Department will review the traffic signal plans and inspect the traffic signal installation. The Developer shall reimburse the Department 100% for the work. The estimated reimbursement is \$3,500.
Division 14	
Polk County 14SP.20751.3	This Project consists of providing flagging operations for the World Equestrian Games in Polk County. The County will reimburse the Department in the amount of \$134,491.71 for the work. This agenda item supersedes the item that was approved by the BOT on January 10, 2019.

# **Approval of Municipal Street System Changes**

# **Deletions from the State Highway System**

Div	County	Municipality	Road	Termini	Length
8	Randolph	City of Trinity	SR 1598;	To delete .098 miles of SR 1598	0.098
	File Name:	Randolph_2019_07_2	Siler Street M001	(Siler Street) in Randolph County	
14	Henderson	Town of Fletcher	SR 1471; Oakbrook Road	To delete Oakbrook Road	0.233
	File Name:	Henderson_2019_07_			
14	Henderson	Town of Fletcher	SR 2000; Belmont Drive	To delete Belmont Drive	0.145
	File Name:	Henderson_2019_07			
14	Henderson	Town of Fletcher	SR 2034; Higgins Road	To delete Higgins Road	0.200
	File Name:	Henderson_2019_07	00		
14	Henderson	Town of Fletcher	SR 2035; North Westview Court	To delete North Westview Court	0.060
	File Name:	Henderson_2019_07			
14	Henderson	Town of Fletcher	SR 2036; East Sunrise Court	To delete East Sunrise Court	0.050
	File Name:	Henderson_2019_07_			

Total Miles = 0.786

<u>No.</u>		<u>Enacted</u> Page No.
1	Preliminary Right of Way Plans	R-1 – R-3
2	Final Right of Way Plans	R-4
3	Revisions of Final Right of Way Plans	R-5
4	Approval of Conveyance of Highway Right of Way Residues	R-6
5	Approval of Permanent Sewer Easement	R-7
6	Approval of Assignment of Permanent Easements	R-8
7	Approval of Conveyance of Surplus Right of Way	R-9
8	Advance Acquisition of Highway Right of Way	R-10 – R-13

#### Preliminary Right of Way Plans

The Preliminary Right of Way Plans for the below projects, including Secondary Roads and Industrial Access Roads, provide for the construction, design, drainage and control of access as shown on the respective plans.

Based upon the recommendations of the Manager of the Right of Way Unit, the Board finds that such rights of way as shown on these preliminary plans and drawings, including existing public dedicated right of way, are for a public use and are necessary for the construction of said projects.

The rights of way for the location, construction, relocation, and control of access of

highways embraced in the below projects shall be as shown in detail on the preliminary right of

ways plans and drawings for said projects on file in the Right of Way Branch in the Department

of Transportation in Raleigh.

The Board finds such right of way acquisition to be necessary and hereby authorizes the Right of Way Branch to acquire right of way on the below projects either by negotiation or by condemnation through the Attorney General's Office.

#### (Division 2)

Pitt County; I.D. No. B-5612; Project No. 45567.2.1: Bridge No. 24 over the Tar River on NC 222

#### (Division 3)

Duplin County; I.D. No. B-5534; Project No. 55034.2.1: Bridge No. 82 over Burnt Coat Creek on NC 111

Pender County; I.D. No. B-5653; Project No. 45608.2.1: Bridge No. 14 over Turkey Creek on NC 133

Brunswick County; I.D. No. U-5788; Project No. 44360.2.1: US 17 Business (Main Street) at Wall Street/Shallote Avenue

#### (Division 4)

Wilson County; I.D. No. B-6000; Project No. 48195.2.1: Bridge No. 96 over Tributary of Town Creek on SR 1400 (Rock Quarry Road) (Utilities)

Edgecombe County; I.D. No. B-4933; Project No. 40136.2.1: Bridge No. 80 and Bridge No. 49 overflow over the Tar River on NC 33

#### Preliminary Right of Way Plans (continued)

#### (Division 4) (continued)

Halifax County; I.D. No. B-5662; Project No. 45617.2.1: Bridge No. 93 over Conoconnara Swamp on NC 581

#### Nash County; I.D. No. B-5670; Project No. 45625.2.1:

Bridge No. 29 over the Tar River on US 64 Alternate

#### (Division 7)

#### Guilford County; I.D. No. U-5841; Project No. 50232.2.1:

Friendly Avenue from West of Green Valley Road to Lindell Road in Greensboro

#### Guilford County; I.D. No. U-6019: Project No. 47164.2.1:

SR 2334 (Air Harbor Road) at SR 2347 (Lake Brandt Road)

#### (Division 8)

#### Randolph County; I.D. No. U-5308; Project No. 47028.2.2:

SR 1547 (Finch Farm Road) from South of SR 3106 (Kennedy Road) to I-85

#### Randolph County; I.D. No. U-5743: Project No. 50165.2.1:

NC 42 / SR 2164 (Dublin Square Road) from SR 2237 (East Salisbury Street) to North of US 64 / NC 49 (Dixie Drive) in Asheboro (Utilities authorized under 50165.2.2)

#### (Division 9)

### Forsyth County; I.D. No. U-5617; Project No. 47082.2.1:

SR 1173 (Williams Street) West/East of bridge over US 421; East of bridge to West of roundabout at SR 1001 (Shallowford Road)

#### (Division 10)

#### Cabarrus County; I.D. No. B-5813; Project No. 45767.2.1:

Bridge No. 132 over Dutch Buffalo Creek on NC 73

#### (Division 11)

**Wilkes County; I.D. No. R-5759; Project No. 44691.2.1:** NC 115 from US 421 to 2<sup>nd</sup> Street

Caldwell County; I.D. No. U-6033; Project No. 46967.2.1: US 64 (NC 18) and SR 1142 (Callico Road)

#### Caldwell County; I.D. No. U-6035: Project No. 46970.2.1:

SR 1002 (Dudley Shoals Road) and SR 1751 (Grace Chapel Road / Campground Road) / SR 1752 (Peach Orchard Road)

## Caldwell County; I.D. No. U-6036; Project No. 46971.2.1:

SR 1109 (Pinewood Road) from US 321 to SR 1931 (Bert Huffman Road)

### (Division 12)

## Catawba County; I.D. No. U-5777; Project No. 50189.2.1:

NC 127 from 1<sup>st</sup> Avenue Southeast to 2<sup>nd</sup> Avenue Southeast

#### Preliminary Right of Way Plans (continued)

### (Division 12) (continued)

Iredell County; I.D. No. R-5100B; Project No. 41890.2.4: SR 1109 (Williamson Road) from SR 1100 (Brawley School Road) to NC 150 (Utilities authorized under 41890.2.5)

#### Iredell County; I.D. No. U-5780; Project No. 50191.2.1: NC 150 and SR 2399 (Wiggins Road) intersection

## Iredell County; I.D. No. U-5799; Project No. 44371.2.1:

US 21 from SR 1933 to Fort Dobbs Road

### (Division 13)

Mitchell County; I.D. No. B-5893; Project No. 48086.2.1: Bridge No. 19 over Cub Creek on NC 226

### (Division 14)

Cherokee County; I.D. No. R-5861; Project No. 47427.2.1: US 19 / 129 Cherokee County from Georgia State Line to US 64

Henderson County; I.D. No. U-5887: Project No. 44634.2.1: SR 1783 (Highland Lake Road) from NC 225 to US 176

### **Final Right of Way Plans**

Right of way acquisition in accordance with the preliminary right of way plans on file in

the Right of Way Unit has been determined to be necessary for public use and was authorized

by the Board. Certain changes in the right of way have necessitated alteration of the

preliminary right of way plans. Final plans have been prepared and provide for the construction,

design, drainage and control of access for these projects. The Board finds that such rights of

way and control of access as shown on the final plans are for a public use and are necessary

for construction. The sections of roads which were shown on the preliminary plans as sections

of roads to be abandoned are hereby abandoned and removed from the State Highway System

for Maintenance upon the completion and acceptance of the project.

The rights of way for the location, design and construction of highways embraced in the

following projects shall be as shown in detail on the final plans for said projects as follows:

### (Division 1)

### Project No. 34472.2.4; Northampton County; I.D. No. R-2582A:

Drainage, grading, paving and structures on US 158/NC 46 from I-95/NC 46 in Roanoke Rapids to SR 1312 (St. John Church Road) in Northampton County with the right of way indicated upon the final plans for said project.

### (Division 2)

### Project No. 34360.2.4; Craven County; I.D. No. R-1015:

Culvert, drainage, grading, paving, signals, structure, widening and signing on US 70 (Havelock Bypass) from North of Pine Grove to North of Carteret County Line with the right of way indicated upon the final plans for said project.

### Project No. 38422.2.1; Pamlico County; I.D. No. B-4593:

Drainage, grading, paving and structure on Bridge No. 38 over the Trent Creek on NC 55 with the right of way indicated upon the final plans for said project.

### (Division 13)

## Project No. 36030.2.7; Buncombe County; I.D. No. I-4700:

Drainage, grading, paving, signals and structures on I-26 from NC 280 (Exit 40) to I-40 at Asheville with the right of way indicated upon the final plans for said project.

### **Revisions of the Final Right of Way Plans**

Right of way acquisition in accordance with the final right of way plans for the following projects has been determined to be necessary and authorized by the Board. Plans are on file at the Office of the Secretary to the Board of Transportation as an addendum to the minutes of the meetings hereinafter indicated.

Certain changes in right of way, construction and drainage easements, and control of access have been necessitated by alterations in the construction plans of these projects. Amended plan sheets for these projects have been prepared which provide for changes of certain right of way areas, construction and drainage easements and control of access.

The Board finds that the revised areas of right of way, construction and drainage

easements and control of access, as shown on the amended plan sheets hereinafter set out,

are for a public purpose and are necessary for the construction of projects.

The right of way, construction and drainage easements and control of access are hereby revised as shown on the plan sheets incorporated herein as an addendum, said projects, date of original final approval, and revised right of way, easements and access being as follows:

### (Division 7)

#### Project No. 34821.2.4; I.D. No. U-2525C; Guilford County:

Final Right of Way plans approved on the minutes of the March 8, 2018 Board of Transportation Meeting. Revised additional right of way, easements or control of access shown on plan sheet(s) 15, 16 & 18 as presented at the June 27, 2019 Board of Transportation Meeting.

## Approval of Conveyance of Highway Right of Way Residues

It is hereby resolved, based upon the recommendation of the Manager of the Right of

Way Unit, that the following highway right of way conveyances are approved:

### (Division 1)

### Project 6.099005T, Parcel R-2112A 026, US 64 in Robersonville Martin County

Conveyance of an approximate 1.87-acre residual tract to Keel Brothers Farms, the only interested adjacent owner, for the amount of \$700.00.

### (Division 2)

Project 34528.2.2, Parcels R-3307 127, US 70 from existing 4 lanes at Radio Island to US 70

### **Carteret County**

Conveyance of an approximate 0.374-acre residual tract to Robert Earl Melton, as part of the settlement of his Highway Damage claim with the Department for no monetary amount.

## (Division 11)

Project 37044.2.1, Parcel R-3101 073, US 21 from SR 1100 (Oklahoma Road) to SR 1121 (Pine Swamp Road)

## Alleghany County

Conveyance of an approximate 0.954-acre residual tract to Ralph E. Carter, III and Sandra McKnight Carter, the highest bidders after public advertisement, for the bid sum of \$4,775.00.

### Approval of Permanent Sewer Easement

It is hereby resolved, based upon the recommendation of the Manager of the Right of

Way Unit that the following highway right of way conveyances are approved:

### (Division 3)

### Project 34491.2.3 (R-2633B), Parcel 039, US 17 (Wilmington Bypass) Brunswick County

The Department acquired a residual tract from Lincoln Development Company, Inc. A North Carolina Corporation. Brunswick County has requested the Department to allow it to place a 16 inch PVC Force Main on the aforementioned residual tract. The Department has determined the placement of the 16 inch PVC Force Main would cause no damage to the residual tract. This is to request authority for the Manager of Right of Way Unit to execute the appropriate instrument.

### Approval of Assignment of Permanent Easements

It is hereby resolved, based upon the recommendation of the Manager of the Right of

Way Unit that the following highway right of way conveyances are approved:

### (Division 10)

## Project 42376.2.1 (U-5114), Parcel 017, US 21 (Statesville Road) and SR 2136 (Gilead Road) Intersection Improvements Mecklenburg County

The Department acquired Permanent Easements for the construction of the improvement of the intersection of US 21 (Statesville Road) and SR 2136 (Gilead Road). The Department agreed to the assignment of an approximate 0.116 acre area of Permanent Easement to Duke Energy Carolinas due to the acquisition of Dukes current utility line and prior rights. Duke Energy Carolinas has agreed to the assignment for no monetary consideration.

### Approval of Conveyance of Surplus Highway Right of Way (Correction)

It is hereby resolved, based upon the recommendation of the Manager of the Right of

Way Unit, that the following highway right of way conveyances are approved:

### These items are a correction to the items submitted on June 6, 2019 R-6 page.

### (Division 10)

## Project 36780.2.FS2, Parcels I-3802A 163 & 235, US 29 (Concord Parkway North) near the new alignment Kannapolis Highway in Concord Cabarrus County

Disposal of approximately 0.04 acre surplus right of way to Sunset Southstar, LLC for no consideration.

### (Division 14)

### Project 8.3064101, Parcel 174, US 64/74/129 near SR 1613 (Butler Mountain Road) Cherokee County

Disposal of approximately 0.244 acre of surplus right of way to Circle V, LLC for no consideration

## Project 8.3064103, Parcel 019 & 020, US 64 near its intersection with SR 1440 (Burnette Road) and SR 1168 (Industrial Park Road) in Franklin Macon County

Disposal of approximately 1.052 acre of surplus right of way to Dennis N. Stamey for the appraised value of \$20,250.00

### Advance Acquisition of Highway Right of Way

Upon recommendation of the Manager of the Right of Way Unit, the Board has been requested to authorize the acquisition of the following properties through negotiation or condemnation for purposes of highway construction in order to prevent undue hardship on property owners or to protect the right of way corridor from development prior to regular project approval. The Board finds such acquisitions to be necessary, and hereby authorizes the Right of Way Branch to acquire said properties either by negotiation or by condemnation through the Office of the Attorney General.

### **Division 2**

Barbara Hill I. D. No. U-5713 Parcel 600 WBS 50111.1.1, F. A. Project N/A, County of Carteret

Getty NC Leasing Inc I. D. No. U-5713 Parcel 601 WBS 50111.1.1, F. A. Project N/A, County of Carteret

Hilbert Crossing Plaza LLC I. D. No. U-5713 Parcel 602 WBS 50111.1.1, F. A. Project N/A, County of Carteret

WH Capital LLC I. D. No. U-5713 Parcel 603 WBS 50111.1.1, F. A. Project N/A, County of Carteret

FSI Properties LLC I. D. No. U-5713 Parcel 604 WBS 50111.1.1, F. A. Project N/A, County of Carteret

FSI Properties LLC I. D. No. U-5713 Parcel 605 WBS 50111.1.1, F. A. Project N/A, County of Carteret Advance Acquisition of Highway Right of Way (continued)

### **Division 2 (continued)**

Morris Family Ventures LLC I. D. No. U-5713 Parcel 606 WBS 50111.1.1, F. A. Project N/A, County of Carteret

Morris Family Ventures LLC I. D. No. U-5713 Parcel 607 WBS 50111.1.1, F. A. Project N/A, County of Carteret

So Easy, LLC I. D. No. U-5713 Parcel 608 WBS 50111.1.1, F. A. Project N/A, County of Carteret

Craig M and Craig Goess I. D. No. U-5713 Parcel 609 WBS 50111.1.1, F. A. Project N/A, County of Carteret

Bryan Wood I. D. No. U-5713 Parcel 610 WBS 50111.1.1, F. A. Project N/A, County of Carteret

Bryan Wood I. D. No. U-5713 Parcel 611 WBS 50111.1.1, F. A. Project N/A, County of Carteret

L & R Investment Properties, LLC I. D. No. U-5713 Parcel 612 WBS 50111.1.1, F. A. Project N/A, County of Carteret

L & R Investment Properties, LLC I. D. No. U-5713 Parcel 613 WBS 50111.1.1, F. A. Project N/A, County of Carteret

J & H Investments of New Bern LLC I. D. No. U-5713 Parcel 614 WBS 50111.1.1, F. A. Project N/A, County of Carteret Advance Acquisition of Highway Right of Way (continued)

### Division 2 (continued)

Brices Creek Bible Church I. D. No. R-5777AB Parcel 615 WBS 44648.1.2, F. A. Project N/A, County of Carteret

Brices Creek Bible Church I. D. No. R-5777AB Parcel 616 WBS 44648.1.2, F. A. Project N/A, County of Carteret

JK Williams Properties LLC I. D. No. R-5777AB Parcel 617 WBS 44648.1.2, F. A. Project N/A, County of Carteret

971 Associates LLC I. D. No. R-5777AB Parcel 618 WBS 44648.1.2, F. A. Project N/A, County of Carteret

Alcoke Holdings LLC I. D. No. R-5777AB Parcel 619 WBS 44648.1.2, F. A. Project N/A, County of Carteret

Earl and Mitzi Temple I. D. No. R-5777AB Parcel 620 WBS 44648.1.2, F. A. Project N/A, County of Carteret

N&B Co. LLC I. D. No. U-5713 Parcel 621 WBS 50111.1.1, F. A. Project N/A, County of Carteret

Dixie Chemical Co., Inc. I. D. No. R-5777AB Parcel 699 WBS 50111.1.1, F. A. Project N/A, County of Carteret

Advance Acquisition of Highway Right of Way (continued)

### Division 5

Q3, LLC (Quate Industrial Services) (American Tower, Tenant) I.D. No. U-5518 Parcel 904 WBS 43612.2.3 F. A. Project N/A, County of Durham

Gary and Joyce Smith I.D. No. R-2829 Parcel 907 WBS 35517 F. A. Project N/A, County of Wake

### APPROVAL OF ADVANCE ACQUISITION FOR HIGHWAY ROW 25 PROJECT(S) \$ 0.00

R-ITEM SUMMARY

63 PROJECT(S)

TOTAL: \$ 25,725.00

### NORTH CAROLINA BOARD OF TRANSPORTATION RECOMMENDED ALLOCATION OF HIGHWAY MAINTENANCE APPROPRIATIONS FISCAL YEAR 2019 - 2020

There will be no Maintenance Allocation submitted to the Board for approval at the July 2019 Board meeting.

There are no Comprehensive Transportation Plans to be presented for approval at the June 27, 2019 Board of Transportation Meeting.

### ITEM V

### NORTH CAROLINA BOARD OF TRANSPORTATION

There will be no Item V submitted to the Board for approval at the June 27, 2019, Board meeting.



ROY COOPER Governor MICHAEL S. REGAN Secretary TIM BAUMGARTNER Director

June 17, 2019

### Biennial Budget Approval for the North Carolina Division of Mitigation Services

The Division of Mitigation Services (DMS), Department of Environmental Quality, performs offsite mitigation services for the North Carolina Department of Transportation (NCDOT). Each year, DMS provides the Board of Transportation (the Board) a biennial budget for approval based upon mitigation ordered to meet transportation improvement project timelines and objectives.

DMS presented the Biennial Budget for Fiscal Years 2019/2020 and 2020/2021 to the Board during its June 5, 2019 meeting. The budget includes funding for new and existing mitigation projects developed to support transportation initiatives as well as ensuring perpetual protection of these mitigation areas.

DMS is requesting the Board approve the proposed Biennial Budget for Fiscal Years 2019/2020 and 2020/2021 in the amount of \$96,406,203 during its June 26, 2019 meeting.



North Carolina Department of Environmental Quality | Division of Mitigation Services 217 W. Jones Street | 1652 Mail Service Center | Raleigh, North Carolina 27699-1652 919.707.8976



## **NORTH CAROLINA** Department of Transportation



# **Delivering our Federal Program**

June 26, 2019

# Delivering our Federal Program

NC's Total Annual Federal Apportionment ~ \$1.1B

## Various Federal Funding Pots

National Highway Performance Program <b>(NHPP)</b>	Surface Transportation Block Grant <b>(STBG)</b>	Surface Transportation Block Grant – Direct Attributable <b>(STBG-DA)</b>	Highway Safety Improvement Program <b>(HSIP)</b>	Congestion Mitigation & Air Quality Improvement (CMAQ)
National Highway Freight Program <b>(NHFP)</b>	Planning & Research <b>(PL &amp; SPR)</b>	Transportation Alternatives Program <b>(TAP)</b>	Transportation Alternatives Program - Direct Attributable <b>(TAP-DA)</b>	Rail-Highway Crossings

Three ways we can lose Federal Funds:

- 1. Lapsing Funds
- 2. Rescission
- 3. Not Taking Full Advantage of August Redistribution

# 1 – Lapsing Funds

# Preventing Funds from Lapsing

- Funds lapse if not obligated within 4 years
- \$4M in TAP funding lapsed in 2017
- NCDOT continues to utilize TAP funds on ADA curb ramps to help reduce unobligated balance
- We need Local Governments to deliver TAP projects as well to help reduce unobligated balances. This helps us:
  - Ensure funds do not lapse
  - Reduce funds subject to rescission
  - Maximize August Redistribution

# 2 – FAST Act Rescission – 2020

# **FAST** Act Rescission

### SEC. 1438. ADJUSTMENTS.

(a) IN GENERAL.—On July 1, 2020, of the unobligated balances of funds apportioned among the States under chapter 1 of title 23, United States Code, a total of \$7,569,000,000 is permanently rescinded.

Subject to Rescission	Not Subject to Rescission
NHPP	STBG & STBG-DA
NHFP	HSIP
PL	Rail Highway Xing
CMAQ	
TAP & TAP-DA	

# How Will This Affect NC?

- Rescission amount calculated based on remaining balances as of: September 30, 2019
- Funds rescinded: July 1, 2020
  - Will not affect project delivery
- Anticipate losing ~\$20M in the rescission
- Projected national unobligated CA balance < \$7.569B</li>
  - All unobligated subject funds rescinded
  - Additional subject funds proportionally taken from 2020
- The more funds subject to rescission obligated before end of FFY19, the less we will lose in the rescission

# FFY 2019 Delivery Rates to Date

	Available Funds Start of FFY 19	Obligated & MPO Transfer	NCDOT Transfer	Unobligated Balance To Date		
STBG-DA	\$225M	\$38.5M	N/A	\$186.5M		
CMAQ*	\$76.9M	\$37.5M	\$25M	\$14.4M		
TAP*	\$43.7	\$22.5M	\$7M	\$14.2M		
TAP-DA*	\$21.4M	\$4.8M	N/A	\$16.6M		

## \*Funds subject to 2020 rescission

## ncdot.gov

# **CMAQ** Delivery

- Local governments have struggled with delivering their CMAQ projects
- Over the past 3 years, DOT has transferred \$75M to eligible funding sources to use on other projects to ensure funds do not lapse or get rescinded
- Will continue to transfer funds in future years to avoid lapsing funds which could affect previously selected CMAQ projects

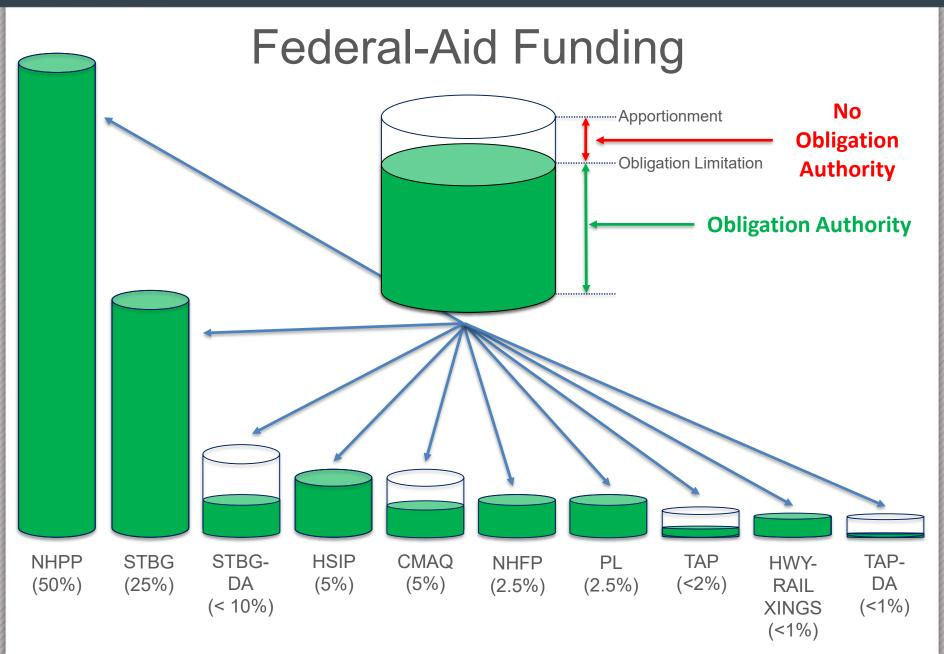
# We Have asked MPO's to Help Avoid Losing Funds By....

- Programming all DA and CMAQ
  - Earlier call for projects
  - Program multiple years
- Obligating funds
  - Funds need to not only be programmed, but obligated
- Utilizing less flexible funds first
  - Use TAP-DA when possible in place of STBG-DA
  - Use up to 50% of TAP funds for any STBG eligible purpose\*

\*New FAST Act provision. Must go through same TAP competitive process.

# 3 – August Redistribution

## ncdot.gov



# August Redistribution

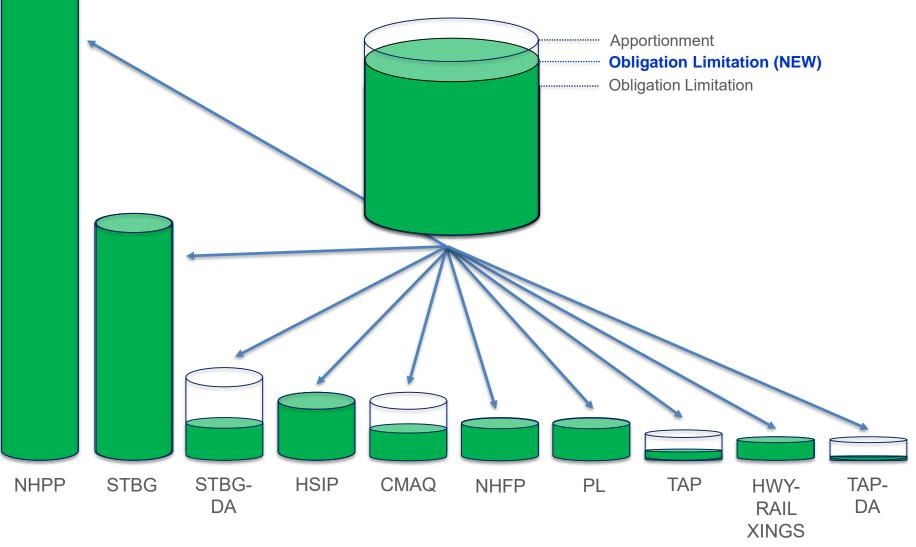
- FHWA redistributes unused Obligation Authority (OA) amongst the States
- Additional OA allows States to obligate additional funds

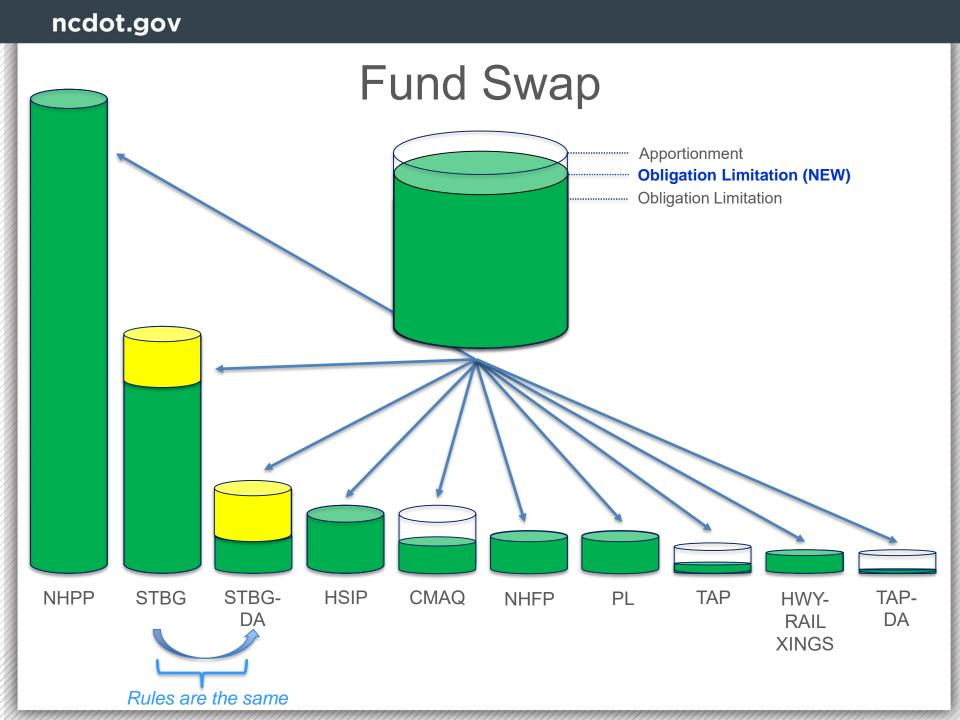
Requirements to receive August Redistribution:

- 1. Utilize all existing OA
- 2. Have additional projects ready to authorize by September 30<sup>th</sup> of the same year
- 3. Have apportionment in respective fund category for each project

## ncdot.gov

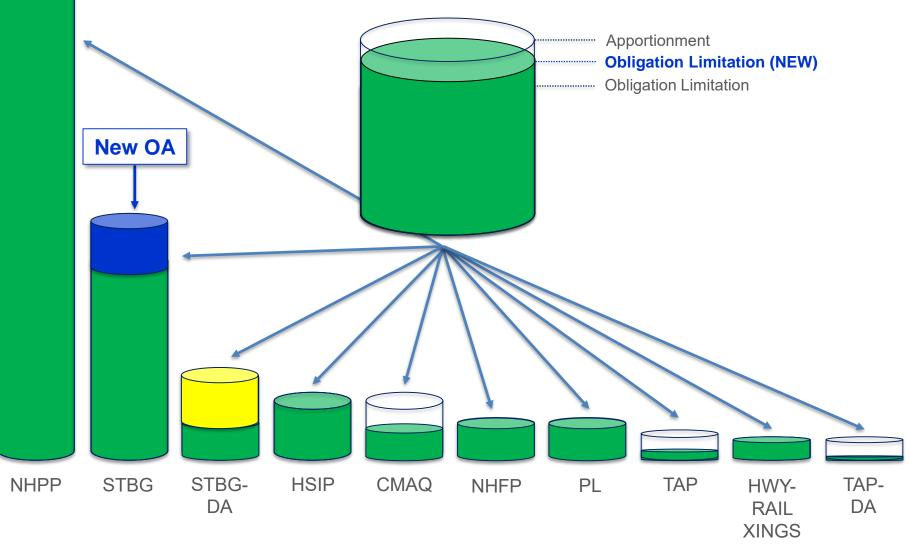






## ncdot.gov





# Asking MPOs to Help Maximize August Redistribution

Improve Their Delivery

Continue with STBG/STBG-DA Fund Swap

- Funds replaced when MPO has a project ready (STBG)
- Same rules for STBG & STBG-DA

Have projects ready to deliver after 2020 Rescission

		Metter A			
		STATE OF NORTH C	AROLINA		
	DEI	PARTMENT OF TRAI	NSPORTATIO	NC	
ROY COOPER GOVERNOR				JAMES H. TROGDON, III Secretary	
		May 29, 2018			
MEMO TO:	Sherry Asl Charlotte F	nley, Technical Coordinating Co Regional Transportation Planni	ommittee (TCC) C	hair MRTPO)	
FROM:	Bobby Lew	ris, Chief Operating Officer lina Department of Transportat	0.1	2.	
SUBJECT:	Switching of	of funding sources for selected	projects in CRTPC	) area	
the Direct Attrib or project mana STEP 1: Reque Our proposal is Direct Attributeb	st CRTPO S	rederal funding for North Cardo Held on April 25, 2018. The fi held on April 25, 2018. The fi were programmed. There is no rements resulting from the proj TBG-DA FUNDS 1,660,641 of the CRTPO's Surf 1,660,641 of the CRTPO's Surf 1,060,641 of the C	for flexible federa impact to schedu bosed swap.	I funds in the years iles, local matches,	
had initially inter These funds will these projects.	ided to use fe be used to m	ater payments on GARVEE bo bar and the payments on GARVEE bo	mance Program (M nds issued as part	Indects where we IHPP) funding. of the funding of	
R-2248 E - Char	77 interchang	Loop - \$4,729,471 ge - \$5,365,326 pop - \$1,521,715 evard - \$244,129			
used anywhere in North University	the state) on	and U-5874 with STBG-Flex 11,860,641 of federal STBG - Project U-5108, Northcross Dr k I-85 overpass in fiscal year 2 ly attributable to the CRTPO at	flex funds (i.e. fun ive Extension and	Project U-5874	
U-5108 - \$4,765,0 U-5874 - \$7,095,€	00	en - La como la desta de la compositiva de la compositiva de la compositiva de la compositiva de la compositiv		ere es rollows;	
Mailing Address NC DEPARTMENT OF TRANS SECRETARY OF TRANSPORT.	ORTATION	Telephone: (919) 707-2800 Fas: (919) 733-9150		Location:	
SIL REFARLY OF TRANSPORT. 1501 MAIL SERVICE CENTER RALEIGH NC 27699-1501	ATION	Chatomer Service: 1-877-368-4968 Website: www.ncdot.gov		1 S. WILMINGTON ST. RALEIGH NC 27601	

# Questions?



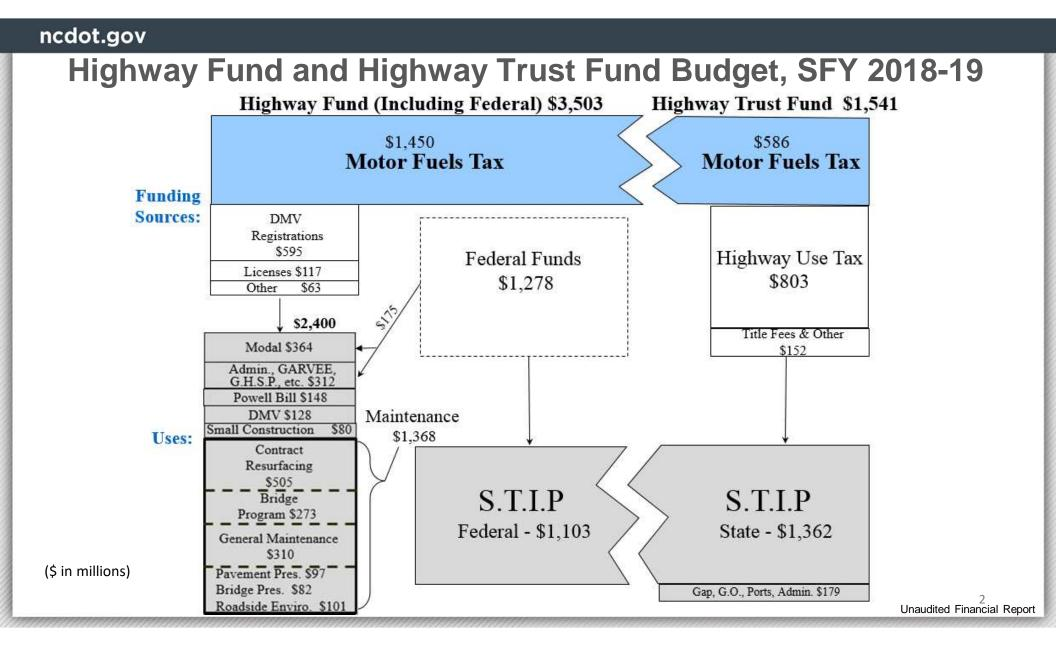
## **NORTH CAROLINA** Department of Transportation

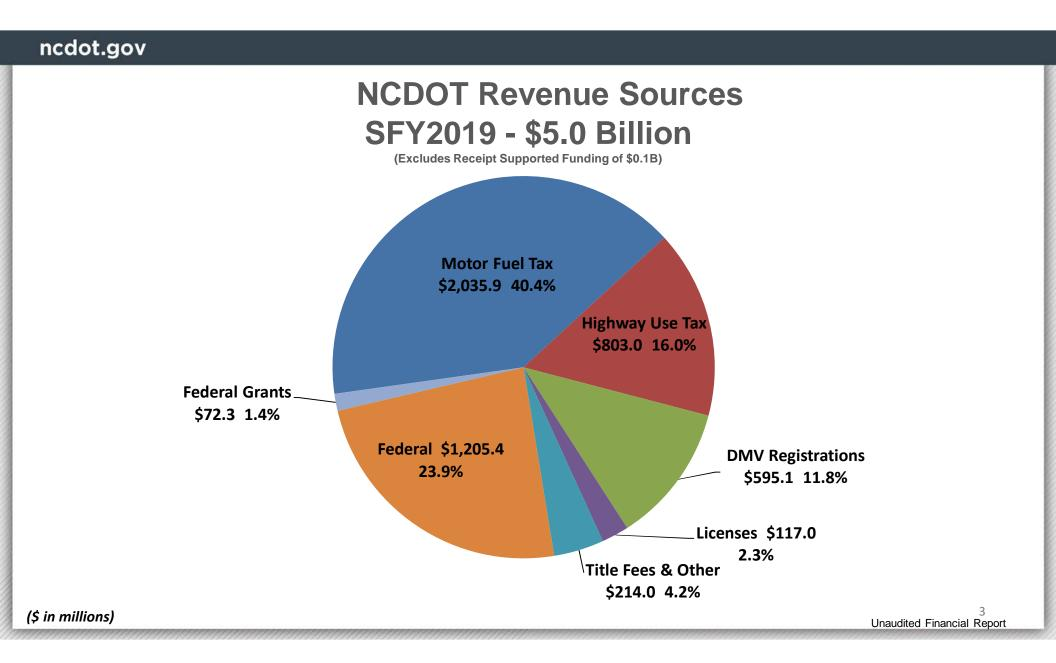


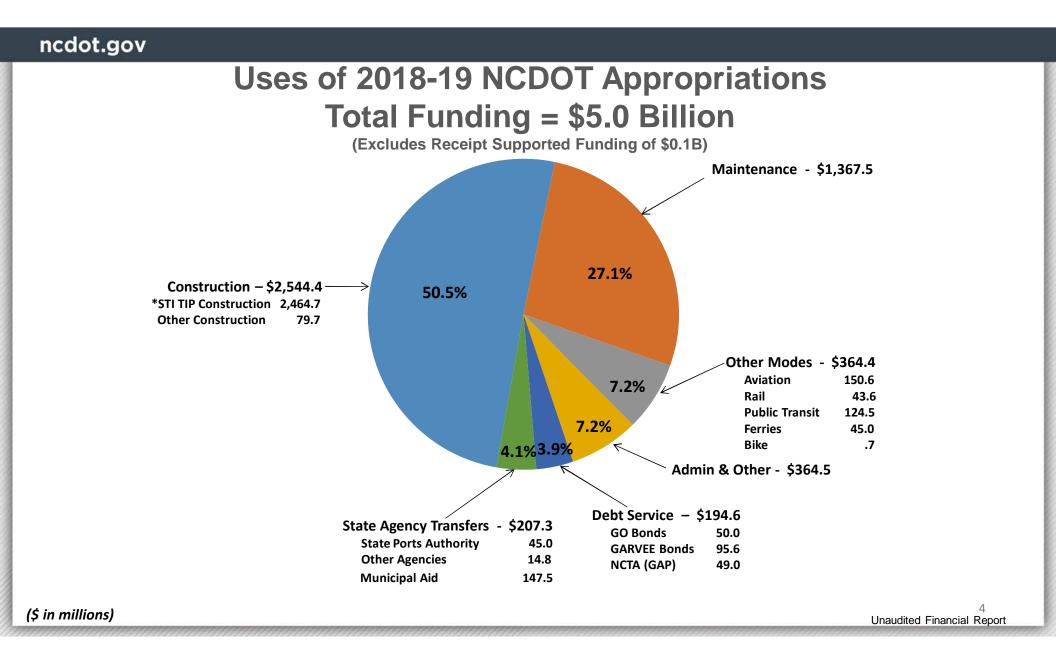
Financial Update As of May 2019

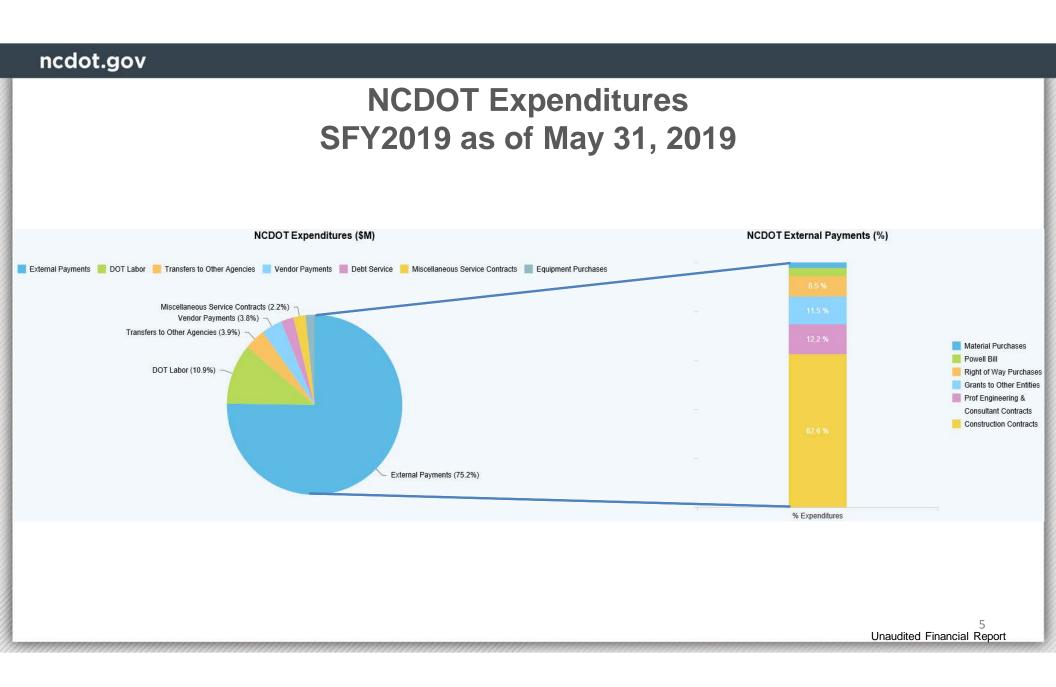
Evan Rodewald, Chief Financial Officer

June 26, 2019









## ncdot.gov

## Revenue Summary May 2019 (\$ in Millions)

					Year Over Year							2018-2019 SFY Budget			
		May 2019		May 2018		018-2019 2017-2018 TD Actual YTD Actual		\$ <b>Δ</b>		% ∆	Annual Budget		%		
State & Federal Collections*:	~	105.7	~	205.6	~	2 071 1	ć 1 001 4	~	00.7	504		2 224 5	0.207		
State Highway Fund Revenues	\$	195.7	Ş	205.6	\$	2,071.1	\$ 1,981.4	\$	89.7	5%		2,224.5	93%		
State Highway Trust Fund Revenues		141.6		132.2		1,449.1	1,388.7		60.5	4%	-	1,540.5	94%		
Total State Funds		337.3		337.8		3,520.2	3,370.1		150.2	4%	\$	3,765.0	93%		
Federal Funds/Participation		203.1		140.3		1,504.9	1,178.2		326.8	28%		1,277.7	118%		
GARVEE Bond Proceeds		-		-		-	31.2		(31.2)			N/A	N/A		
Total	\$	540.4	\$	478.1	\$	5,025.2	\$ 4,579.4	\$	445.7	10%	\$	5,042.7	100%		
					Year Over Year						SFY Budget				
		May	/ May		2018-2019 2017-2018		Annual		Annual						
1		2019	2018		YT	D Actual	YTD Actual \$ $\Delta$		\$ <b>Δ</b>	% ∆	δ Budget		%		
1															
Highway Fund & Trust Fund Details															
Motor Fuel Taxes	\$	179.2	\$	183.3	\$	1,896.0	\$ 1,792.5	\$	103.5	6%	\$	2,035.9	93%		
Highway Use Tax		74.1		70.1		762.3	721.8		40.5	6%		803.0	95%		
DMV/Other Revenue		83.3		82.2		845.7	830.1		15.6	2%		913.1	93%		
Investment Income		0.7		2.2		16.2	25.6		(9.4)	-37%		13.0	125%		
Total Revenue	\$	337.3	\$	337.8	\$	3,520.2	\$ 3,370.1	\$	150.2	4%	\$	3,765.0	93%		

\*Excludes NCTA Revenues

6 Unaudited Financial Report

## ncdot.gov

## Expenditure Summary May 2019 (\$ in millions)

						Year Over		SFY Annual Budget			
	иау-19 Мау-18		2018-2019 Actual	2017-2018 Actual	\$Δ		%∆	2018-2019 Budget	%		
State & Federal Funded Programs:											
Construction	\$	261.4	\$	272.5	\$ 3,041.9	\$ 2,643.7	\$	398.2	15%	\$ 2,544.4	120%
Maintenance		202.9		213.2	1,918.0	1,500.1		417.9	28%	1,367.5	140%
Other Modes		25.4		38.2	414.0	322.3		91.7	28%	364.4	114%
Administration/Other Programs		32.6		27.4	211.5	195.1		16.5	8%	364.5	58%
Debt Service (Including NCTA GAP funds)		31.8		32.2	194.6	196.7		(2.1)	-1%	194.6	100%
Municipal Aid		-		-	147.3	147.7		(0.3)	0%	147.5	100%
Transfers to Other Agencies		(28.5)		0.4	58.3	56.6		1.7	3%	59.8	98%
Total Expenditures*	\$	525.6	\$	583.8	\$ 5,985.8	\$ 5,062.3	\$	923.5	18%	5,042.7	119%

\*Excludes NCTA Expenditures

7 Unaudited Financial Report

### Financial Update SFYTD 2019 as compared SFYTD 2018 (\$ in millions)

	Ma	ıy '19	М	ay '18	YT	D 2019	YT	D 2018	\$ C	hange
<u>Highway Fund &amp; Highway Trust Fund</u>										
Collections	\$	540	\$	478	\$	5,025	\$	4,579	\$	446
Expenditures		526		584		5,986		5,062		924
Net Change	\$	14	\$	(106)	\$	(961)	\$	(483)	\$	(478)
					M	ay '19	М	[ay '18		
Cash Balances:										
Highway Trust Fund					\$	278	\$	1,488		
Highway Fund*						222		38		
Totals					\$	500	\$	1,526		

\*Excludes bond proceeds held by Trustee & GARVEE Debt Service Reserve

8 Unaudited Financial Report



North Carolina Department of Transportation Transportation Program Management Unit - Value Management Innovative Technologies and Products Awareness Report June 26, 2019



### PRODUCT HIGHLIGHT – Heavy Vehicle Ingress/Egress Warning Systems



Solar Advanced Warning Ingress/Egress System with optional Yield Sign – image from SAWS

Two products are currently being used by NCDOT to notify the public of construction/heavy vehicles crossing construction zone intersections; the Solar Advanced Warning Systems - Ingress and Egress System (NP19-8941), and the Branz Technologies - QLynx Trucks Entering Highway Warning System. Both are mobile systems that allow for detection of construction vehicles and notification to drivers of their presence at construction intersections, haul roads, and mining sites. The mobile systems use non-intrusive methods to detect a construction vehicle, and then notify oncoming traffic via a variety of warning lights and signs; while also notifying the construction vehicle driver of the intersection point ahead. The devices are solar powered and are equipped with both BlueTooth and WiFi capabilities

for easy programming and notification to construction vehicles.

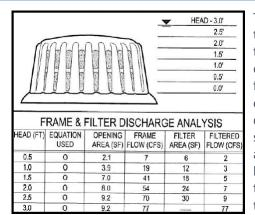
One of the devices is currently being used on a NCDOT project on I-40, south of I-440 (TIP: I-5111); while the other device has completed a field trial on I-95 and is in the process of being added to the Approved Products List.



Solar Advanced Warning Ingress/Egress System with construction truck warning sign – image from SAWS

### For more information, please visit; <u>www.sawsinc.net</u> and www.branztech.com/

### PRODUCT INNOVATION – Silt Saver Frame and Filter Assembly



The Silt Saver Frame and Filter Assembly (NP17-7853) is a cost-effective product that allows NCDOT and contractors to prevent debris from damaging or clogging the stormwater system. It also prevents excessive amounts of siltation from entering the stormwater system. The 2-staged design filter allows for 12 inches of filtration material on the bottom half, while providing for an appropriate amount of overflow protection with 12 inches of green mesh on the top. Typical lab tests demonstrate a continuous filtration rate of approximately 1200 GPM, for the standard model. The filter comes in either a round or square base design and can accommodate both standard and high-flow situations. The filter and frame are

both reusable and can be moved easily to a new location upon completion of the project.

Silt Saver with Round Base filter and discharge analysis – image from Silt-Saver, Inc.

The Silt Saver is currently being used on several projects, including on I-85 north of Charlotte, NC (TIP: I-3802B), and I-85 north of Greenville, South Carolina.

For more information, please visit: <a href="https://siltsaver.com/">https://siltsaver.com/</a>



Example of Silt Saver with Round Base (standard flow) – image from Silt-Saver, Inc.

### Prioritization 6.0 Scoring Criteria, Weights, and Normalization for All Modes (with Criteria Definitions)

Recommended by the P6.0 Workgroup to the Board of Transportation on June 6, 2019

The purpose of this document is to outline the criteria, weights, and scoring process recommendations resulting from the P6.0 Workgroup in accordance with the Strategic Transportation Investments law. The goal is the understanding of each mode's scoring within the overall Prioritization process, in order to achieve approval by the Board of Transportation.

Each mode is displayed with criteria and associated weights for the **Statewide Mobility**, **Regional Impact**, and **Division Needs** categories. Following the criteria and weights is a list of definitions for each criteria, specific to each mode.

Below is an example of how criteria (in any mode) are weighted to calculate a quantitative score, and how that score later combines with the Local Input to create a project's total score.

Quantitative Score vs. Local Input							
Funding	QUANTITATIVE	LOCAL INPUT					
Category	Data	Division	MPO/RPO				
Statewide Mobility	Criteria 1 = 30% Criteria 2 = 25% Criteria 3 = 15% Criteria 4 = 10% Criteria 5 = 15% Criteria 6 = 5%						
Regional Impact	Criteria 1 = 20% Criteria 2 = 20% Criteria 3 = 10% Criteria 4 = 10% Criteria 5 = 10%	15%	15%				
Division Needs	Criteria 1 = 15% Criteria 2 = 15% Criteria 3 = 10% Criteria 4 = 5% Criteria 5 = 5%	25%	25%				

### **Highway Criteria & Weights**

Mobility Projects (Roadway Widening, Intersection/Interchange Improvements, Access Management):

Statewide Mobility			Regional Impact	Division Needs		
30%	Congestion	20%	Benefit-Cost	15%	Benefit-Cost	
25%	Benefit-Cost	20%	Congestion	15%	Congestion	
25%	Freight	10%	Accessibility/Connectivity	10%	Safety	
10%	Economic Competitiveness	10%	Freight	5%	Accessibility/Connectivity	
10%	Safety	10%	Safety	5%	Freight	

Modernization Projects (Modernize Roadway, Upgrade Freeway to Interstate):

Statewide Mobility		Regional Impact			Division Needs		
25%	Freight	25%	Safety	20%	Safety		
25%	Safety	10%	Freight	10%	Pavement Condition		
20%	Paved Shoulder Width	10%	Lane Width	10%	Paved Shoulder Width		
10%	Congestion	10%	Pavement Condition	5%	Freight		
10%	Lane Width	10%	Paved Shoulder Width	5%	Lane Width		
10%	Pavement Condition	5%	Congestion				

**Congestion:** Measurement of the traffic volume (accounting for seasonal traffic) on the roadway compared to the existing capacity of the roadway, weighted by the traffic volume (accounting for seasonal traffic) along the roadway.

**Benefit/Cost:** Measurement of travel time savings and safety benefits the project is expected to provide over 10 years compared to the cost of the project to NCDOT, and the amount of other/local funds compared to the total project cost.

**Freight:** Measurement of truck volume and truck percentage of total traffic on the roadway, and the degree the project is helping to complete a future interstate corridor (if applicable).

**Safety:** Measurement of the existing severity, frequency, and rate of crashes along the roadway and the safety benefits the project is expected to provide over 10 years.

**Economic Competitiveness:** Measurement of the estimated percent change in economic activity within the county and the percent change in the number of long term jobs that the project is expected to provide over 10 years.

**Accessibility/Connectivity:** Measurement of county economic distress indicators and the degree the project upgrades mobility of the roadway, with the goal of improving access to opportunity in rural and less-affluent areas and improving interconnectivity of the transportation network.

**Lane Width:** Measurement of lane width deficiencies compared to the NCDOT standard for each roadway facility type.

**Paved Shoulder Width:** Measurement of paved shoulder width deficiencies compared to the NCDOT standard for each roadway facility type.

**Pavement Condition:** Measurement of overall pavement condition using the NCDOT's pavement condition rating (PCR).

#### **Aviation Criteria & Weights**

Statewide Mobility		Regional Impact			Division Needs		
40%	NCDOA Project Rating	30%	NCDOA Project Rating	25%	NCDOA Project Rating		
30%	FAA ACIP Rating	15%	Benefit/Cost	10%	Benefit/Cost		
20%	Benefit/Cost	15%	FAA ACIP Rating	10%	FAA ACIP Rating		
10%	Constructability Index	10%	Constructability Index	5%	Constructability Index		

**NCDOA Project Rating:** Scores projects based on project categories within the NC Airports System Plan, developed by the NCDOT Division of Aviation (DOA). Points are assigned based on priority and need of the project.

**FAA ACIP Rating:** Scores projects based on ratings within the Federal Aviation Administration (FAA) Airport Capital Improvement Plan (ACIP). Ratings are based on critical airport development and capital needs for the National Airspace System (NAS).

**Constructability Index:** Scores projects based on various measures of a project's readiness for construction.

**Benefit/Cost:** Measurement of a project's total economic contribution compared to the cost of the project to NCDOT, and the amount of other/local funds compared to the total project cost.

#### Bicycle/Pedestrian Criteria & Weights

Statewide Mobility	Regional Impact		Division Needs
(not eligible)		20%	Safety
	(pot oligible)	15%	Accessibility/Connectivity
	(not eligible)	10%	Demand/Density
		5%	Cost Effectiveness

**Safety:** Measurement of the number of bicycle and pedestrian crashes, severity of the crashes, crash risk based on existing surroundings, and safety benefit the project is expected to provide.

**Accessibility/Connectivity:** Measurement of the quantity of destinations near the project, the quantity of connections to existing or planned bicycle/pedestrian facilities, and whether the project improves or connects to a designated bicycle route.

**Demand/Density:** Measurement of the population and employment density within a walkable or bikeable distance of the project.

**Cost Effectiveness:** Measurement of total Safety, Accessibility/Connectivity, and Demand/Density criteria scores compared to the cost of the project to NCDOT.

#### Ferry Criteria & Weights

Statewide Mobility	Regional Impact			Division Needs		
	20%	Capacity/Congestion	15%	Asset Condition		
	15%	Asset Condition	15%	Asset Efficiency		
(not eligible)	15%	Asset Efficiency	10%	Accessibility/Connectivity		
	10%	Accessibility/Connectivity	10%	Benefits		
	10%	Benefits				

**Capacity/Congestion:** Measurement of the number of vehicles left behind at each departure compared to the total number of vehicles loaded and carried by the route.

Asset Condition: Measurement of the asset condition rating by the NCDOT Ferry Division.

**Asset Efficiency:** Measurement of the cost effectiveness of continued maintenance of the asset compared to replacement of the asset.

**Benefits:** Measurement of the monetized value of the number of hours saved by utilizing the ferry route instead of taking the shortest alternative roadway route.

**Accessibility/Connectivity:** Measurement of the number of jobs, services, and other points of interest near the project.

#### Public Transportation Criteria & Weights (Mobility Projects)

Statewide Mobility	Regional Impact		Division Needs		
(not eligible)	25%	Cost Effectiveness	20%	Cost Effectiveness	
	20%	Demand/Density	10%	Demand/Density	
	15%	Impact	10%	Efficiency	
	10%	Efficiency	10%	Impact	

**Impact:** Measurement of the trips generated and relieved by the project in 10 years.

**Demand/Density:** Measurement of the total trips along the project route in 10 years compared to the service area population for the project route.

**Efficiency:** Measurement of the total trips along the project route in 10 years compared to the total revenue seat hours of the project route in 10 years.

**Cost Effectiveness:** Measurement of the trips generated by the project in 10 years compared to the cost of the project to NCDOT (annualized by the lifespan of the project).

#### Public Transportation Criteria & Weights (Demand Response Projects)

Statewide Mobility	R	Regional Impact		Division Needs
(not eligible)	25% Co	ost Effectiveness	15%	Cost Effectiveness
	20% De	emand/Density	15%	Demand/Density
	15% Eff	ficiency	10%	Efficiency
	10% Im	pact	10%	Impact

**Impact:** Measurement of the trips generated by the project in 10 years.

**Demand/Density:** Measurement of the total operating hours of the system in 10 years compared to the service area population for the system.

**Efficiency:** Measurement of the number of vehicles in maximum service by the system compared to the total number of vehicles in the fleet (utilization ratio).

**Cost Effectiveness:** Measurement of the trips generated by the project in 10 years compared to the cost of the project to NCDOT (annualized by the lifespan of the project).

#### Public Transportation Criteria & Weights (Facility Projects)

Statewide Mobility	Regional Impact	Division Needs
(not eligible)		15% Cost Effectiveness
	(not aligible)	15% Impact
	(not eligible)	10% Demand/Density
		10% Efficiency

**Impact:** Measurement of the trips generated by the project in 10 years.

**Demand/Density:** Growth trend of ridership for the system over the previous 5 years.

**Efficiency:** Measurement of the total trips at the facility with the project in place (passenger facilities), the square footage per employee (administrative facilities), or the number of vehicles per bay (maintenance facilities).

**Cost Effectiveness:** Measurement of the trips generated by the project in 10 years compared to the cost of the project to NCDOT (annualized by the lifespan of the project).

#### **Rail Criteria & Weights**

Statewide Mobility			Regional Impact	Division Needs		
35%	Benefit-Cost	25%	Benefit-Cost	15%	System Opportunities	
30%	Safety	15%	Safety	10%	Benefit-Cost	
15%	System Opportunities	10%	Capacity and Diversion	10%	Capacity and Diversion	
10%	Capacity and Diversion	10%	Economic Competitiveness	10%	Safety	
10%	Economic Competitiveness	10%	System Opportunities	5%	Economic Competitiveness	

**Benefit-Cost:** Measurement of monetized benefits compared to the cost of the project to NCDOT, and the amount of other/local funds compared to the total project cost.

**Safety:** Measurement of crash potential at highway/rail crossings, based on the NCDOT Rail Division's Investigative Index.

**System Opportunities:** Measurement of the project's degree of access to industrial/commercial development or nearby points of interest, and the degree of interaction between Rail and other modes.

**Capacity and Diversion:** Measurement of train volume compared to track capacity, and the amount of freight and/or passenger volumes diverted off highways by the project.

Economic Competitiveness: Measurement of the estimated number of full time jobs created in 20 years.

#### Normalization in P6.0

- **Statewide Mobility** (only) No normalization, scores are stand-alone for comparison (Highway, Aviation, and Freight Rail eligible projects)
- **Regional Impact** & **Division Needs** Allocate funds to Highway and Non-Highway modes based on minimum percentages (shown below)

Mode	Statewide Mobility	Regional Impact	Division Needs
Highway		90% minimum (Region competition)	90% minimum (Division competition)
Non-Highway	No Normalization	4% minimum (Statewide competition)	4% minimum (Division competition)
Flex (All Modes)		6% (Region competition)	6% (Division competition)

#### <u>Committed Projects – Not subject to re-evaluation in P6.0</u>

• First Right-of-Way (ROW) OR Construction (CON) date in 2020-2025 based on Final 2020-2029 STIP (first 6 years of STIP)

#### Carryover Projects – Automatically carry over from P5.0 for evaluation in P6.0

Project must meet at least one of the following criteria:

- Programmed in the Final 2020-2029 STIP, but not considered a Committed Project
- Sibling of a programmed project (where unfunded limits are included in a single NEPA/SEPA document)
- Project has a NEPA/SEPA document completed within the last 10 years (2009-2018) or the NEPA/SEPA document is actively being worked on (with scoping meeting completed by 12/31/2018)

#### Number of Project Submittals for Each Mode

MPOs and RPOs:

- Base of 12 submittals, plus:
  - + One additional submittal for every 50,000 in population
  - + One additional submittal for every 500 centerline miles

#### NCDOT Divisions:

• 14 submittals each

All submittals must be coordinated with associated MPOs, RPOs, and Divisions.

#### Number of Local Input Points for Regional Impact and Division Needs Categories

Number of Points per Area:

- Base of 1,000 points, plus:
  - + 100 additional points for every next 50,000 in population
- Maximum 2,500 points per area
- Same allocation of points for Regional Impact and Division Needs categories
- 100 point max per project per category
- <u>Flex Policy</u> (new in P6.0): up to 500 points (half of base allotment) can be transferred between Regional Impact and Division Needs within an organization



### ECONOMIC DEVELOPMENT AND INTERGOVERNMENTAL RELATIONS (EDIR) COMMITTEE - MEETING MINUTES

DATE: <u>4/3/19</u>	TIME:	2:00 PM	LOCATION:	Board Room 150	
MEETING CALLED BY		Chairman Hugh Overholt called the meeting to order.			
BOARD ATTENDEES Chairman Hugh Overholt, Vice Chairman Sam Bowles, Valerie Jordan, Andrew Perkins, Thor Taft, Cullie Tarleton, Gus Tulloss			am Bowles, Valerie Jordan, Andrew Perkins, Thomas		

### AGENDA TOPICS

1. CALL TO ORDER AND APPROVAL OF NOVEMBER 7, 2018 MINUTES - CHAIRMAN HUGH OVERHOLT			
<b>DISCUSSION SUMMARY</b> Chairman Overholt called the meeting to order at 2:05 PM.			
ACTIONS TAKEN	Chairman Overholt asked for a motion to approve the November 7, 2018 EDIR Committee Meeting Minutes as published. Cullie Tarleton made the motion to approve the Minutes. The motion was seconded by Andrew Perkins and approved unanimously by the Committee.		

2. OPENING REMARKS / INTRODUCTION OF GUESTS - CHAIRMAN HUGH OVERHOLT			
	Chairman Overholt reviewed the economic impact of the military in North Carolina, \$70 Billion, which is outpaced only by Agriculture. He emphasized that maintaining military bases and keeping them here is important.		
DISCUSSION SUMMARY	Chairman Overholt introduced three leaders from the Fleet Readiness Center East to make a presentation about their operation in Havelock which is co-located with Marine Corps Air Station Cherry Point:		
	Commanding Officer, Colonel Clarence T. Harper III, USMC		
	Executive Officer, Captain Mark E. Nieto, USN		
	• Executive Director, Mr. James E. Ogburn		
ACTIONS TAKEN	No action taken.		



### ECONOMIC DEVELOPMENT AND INTERGOVERNMENTAL RELATIONS (EDIR) COMMITTEE - MEETING MINUTES

3. FLEET READINESS CENTER EAST (FRCE) - COLONEL CLARENCE T. HARPER III, USMC CAPTAIN MARK E. NIETO, USN MR. JAMES E. OGBURN				
DISCUSSION SUMMARY	<ul> <li>Mr. Ogburn and Captain Nieto provided an overview of the Fleet Readiness Center East, its contribution to national security, and its relationship with the community. Key Points:</li> <li>International military competition has increased which is of interest to FRCE as the primary aviation sustainment service for Marine Corps aviation.</li> <li>FRCE performs maintenance, repair, overhaul, and lifecycle sustainment services on myriad airframes.</li> <li>FRCE is North Carolina's largest industrial employer East of Interstate 95.</li> <li>A healthy transportation infrastructure is key to supporting operations.</li> <li>Hurricane Florence impacted people, revenue and facilities at FRCE. The cost of repairs to facilities will require a supplemental appropriation.</li> <li>FRCE is exploring the use of facilities at the Global Transpark if there is a need for additional capacity.</li> <li>Facility and equipment health as well as planning for future growth of the F-35B and F-35C work program is a challenge FRCE is preparing for.</li> <li>Competition for military facilities is significant. The technical expertise of the workforce at FRCE and the support of the community are tremendous assets.</li> </ul>			
ACTIONS TAKEN	No action taken.			

4. TRANSPORTATION IMPROVEMENTS SUPPORTING CHERRY POINT MCAS - PRESTON HUNTER, PE, DIVISION 2 ENGINEER				
	Chairman Overholt invited Preston Hunter to provide an overview of improvements that have been made or are planned that will benefit the military base at Cherry Point and the surrounding community. Mr. Hunter began by reviewing the location of key installation access points, including the back gate at Slocum Road and US 70, the main gate at Roosevelt Boulevard and NC 101, and a secondary gate at Cunningham Boulevard and NC 101. Improvements include.			
DISCUSSION SUMMARY	• Addition of a flyover and other enhancements on US 70 at the Slocum gate are due to be completed in the Fall and will improve mobility.			
	• A three mile section of NC 101 (Fontana Boulevard) and Miller Boulevard will be upgraded to four lane divided with turn lanes and other intersection improvements. Right of way acquisition is scheduled to begin in FY 2020 and construction in FY 2022.			



### ECONOMIC DEVELOPMENT AND INTERGOVERNMENTAL RELATIONS (EDIR) COMMITTEE - MEETING MINUTES

	<ul> <li>The ten mile Havelock Bypass will be constructed with four lanes and a median. Expected completion is in Spring of 2024.</li> <li>A variety of other regional improvements are in work on US 17 from Jacksonville to New Bern.</li> <li>US 70 is designated as a future interstate from Raleigh to the Port of Morehead City which will link Cherry Point Marine Corps Air Station and Seymour Johnson Air Force Base to the interstate system.</li> </ul>
ACTIONS TAKEN	No action taken.

5. Committee Discussion - Chairman Hugh Overholt			
DISCUSSION SUMMARY	<ul> <li>Chairman Overholt invited Havelock Mayor Will Lewis to say a few words:</li> <li>The \$5 million grant that Governor Cooper presented to Colonel Harper today to contribute to the F-35B Lift Fan Test Facility represents a historic achievement born of tremendous collaboration.</li> <li>"Thank You" for the road improvements at the Slocum Gate which will improve traffic flow and enhance safety for the thousands of Marines, artisans, engineers and logisticians that work at Cherry Point.</li> </ul>		
ACTIONS TAKEN	No action taken.		

Meeting Adjourned: 3:22 PM



### ECONOMIC DEVELOPMENT AND INTERGOVERNMENTAL RELATIONS (EDIR) COMMITTEE - AGENDA

### BOARD OF TRANSPORTATION JUNE 26, 2019

TIME: 2:10 PM

### LOCATION: Room 150

Торіс	Presenter	Тіме
Call to Order	Hugh Overholt, Chair	5 minutes
Roll Call		
Declaration of Quorum		
Approval of April 3, 2019 Minutes		
Opening Remarks / Introduction of Guests	Hugh Overholt, Chair	5 minutes
Rail Network Improvements Supporting North Carolina's Economy	Eddie McFalls, Strategic Initiatives Consultant, NCDOT Rail Division	25 minutes
North Carolina Ports	Brian Clark, Chief Operating Officer, NC Ports	25 minutes
Committee Discussion and Planning	Hugh Overholt, Chair	30 minutes
Adjourn	All	Adjourn



# As we get bigger, the world gets smaller.

## **North Carolina Ports Fast Facts**

- Two locations serving the Carolinas
  - Over 5,000 container gate moves per week
  - Over 4 million tons of general cargo per year
  - 965 ship calls a year
- Directly employ 210
  - Indirectly an additional 27,600
- Financial summary
  - Annual revenue \$50 million
  - Annual cash generation \$14 million
  - Profit \$4.1 million

# **Performance Highlights**

### Wilmington Container Business

- Record FY18 increased container volume 38% over FY17
- Refrigerated Containers tripled '14 –'18
- \*2018 Top 25 North American Container Ports Exports and Total Trade

12 Shipping Carriers calling Wilmington vs. 6 in '14 45 port combinations vs.12 in '14

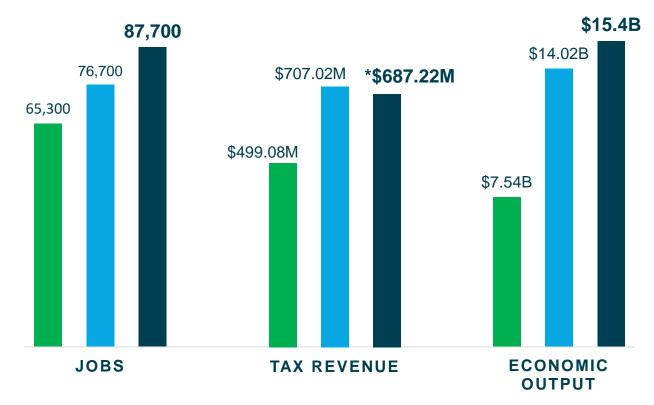
### Morehead City General Cargo

- Record FY18 increased general cargo volume 20% over FY17
- Annual Tons up ~75% from '14 '18

\*Information provided by Journal of Commerce

# **Ports Support North Carolina**

■ 2011 Study ■ 2014 Study ■ 2018 Study



*Economic Contribution of the North Carolina Ports* Institute for Transportation Research and Education, N.C. State University

# **Port of Morehead City**



### Liebherr LPS 420 rail-mounted gantry crane to arrive summer 2019

- Bulk, breakbulk and Ro/Ro
- 128 acres, plus an additional 150 acres on Radio Island
- Navigation channel: 45 ft.
- 9 Berths with 5,366 ft. of wharf frontage
- More than 1 million sq. ft. of storage space
- Rail served by Norfolk Southern
- Routinely service military cargo vessels (26 in CY18)

# **Port of Wilmington**

- Containers, bulk, breakbulk and Ro/Ro
- 284 acres
- Navigation channel: 42 ft.
- Accommodate 1,165 ft. LOA & 158 ft. beam vessels
- On dock intermodal rail (CSX)
- 1 million sq. ft. of covered storage & 125 acres of open storage
- NC Ports employees perform terminal operations



## How Do We Compete?

### SAFE, FAST& EFFICIENT OPERATIONS

### Vessel productivity

• Last 12 month average: 40 net crane moves/hr.

### Gate turn time productivity

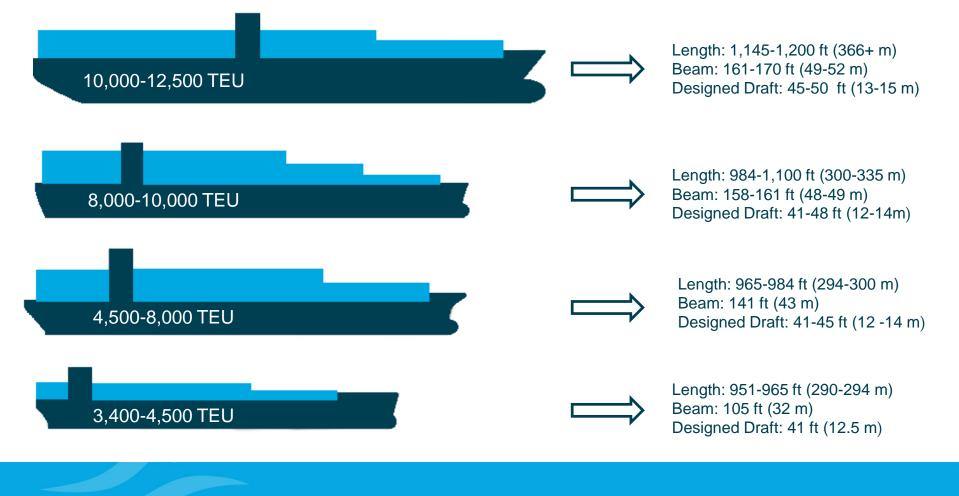
- Last 12 month <u>dual</u> truck turn time: 32 minutes
- Last 12 month <u>single</u> truck turn time: 19 minutes
- Best terminal rates on U.S. East Coast; flexible contract terms
- Port of Wilmington gateway delivers millions of dollars in lower truck costs
- Superior customer service

### Best operational performance on the East and Gulf coasts





# Container Shipping Specifications



# **Port of Wilmington = Big Ship Ready**

ZIM Kota Pekarang 12,000 TEUs 1,083 ft. x 158 ft.

### **Capital Improvement: 14,000 TEU Vessel**





### \$250 million total capital improvement plan

- Turning Basin to 1,500 ft. Phase II (Underway)
- Berth expansions Berth 7– (Underway)
- Feasibility Study navigational (Underway)
- 3 neo-Panamax Cranes
- Container Yard Expansion Master Plan (Underway)
- Expanded yard capacity with additional new equipment
- Increased speed and efficiency of loading/unloading

# **NC Ports Rail Strategy**

- Partner with NCDOT Rail Division
- In Wilmington, Intermodal Containers and Grow New Business
  - Queen City Express
  - Rail Improvement Study
  - Enviva Wood Pellets
- In Morehead City, Transload and Grow New Business
  - Pilot Rail / Organic Grain 2018







A train carrying soybean meal from the Midwest sits at the N.C. Port of Morehead City rail yard, waiting to unload its contents into a vessel bound for Romania. (Bethary Welch photo)

# NC Ports – NCDOT Partnership

Year	Location	Grant	NC Ports Project Title	Partner Match	NC/Port Match	Other Partner	Total Program
2014	МНС	NCDOT FR&RCSI	Transload Equipment	\$177,750	\$177,750		\$355,500
2017	MHC	NCDOT FR&RCSI	West Lead Track Renovation	\$350,000	\$350,000		\$700,000
2014	WIL	NCDOT FR&RCSI	Interchange Track and T2	\$711,047	\$804,953		\$1,516,000
2015	WIL	NCDOT FR&RCSI	Enviva Rail Improvements	\$401,125	\$358,125	\$43,000	\$802,250
2016	WIL	NCDOT FR&RCSI	Rail Storage Track 12 and 13	\$349,350	\$349,350	\$698,700	\$1,397,400
2017	WIL	NCDOT CMAQ	Queen City Express Subsidy	\$1,203,996	\$300,998		\$1,504,994
2017	WIL	NCDOT SIAP	Track 1 and 18	\$625,272	\$312,636	\$312,636	\$1,250,544
2019	WIL	NCDOT FR&RCSI	CIT Paving	\$1,630,000	\$1,620,000		\$3,250,000
2019	WIL	NCDOT CMAQ	Queen City Express Subsidy	\$3,292,754	\$823,189		\$4,115,943
							\$14,892,631

### Infrastructure Recommendations On and Off Port Property

- 1. Container Yard improvements
- 2. General Terminal Rail Improvements
- 3. Beltline Rail Improvements (Safety and Velocity)

### QUEEN CITY Express

Rail service moving double-stacked containers directly from the Port of Wilmington to the CSX Intermodal Terminal in Charlotte, NC



### Available Next Day

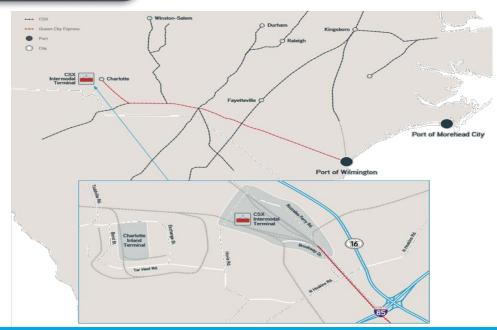
Available for pick up at CSX Ramp

or Charlotte Inland Terminal

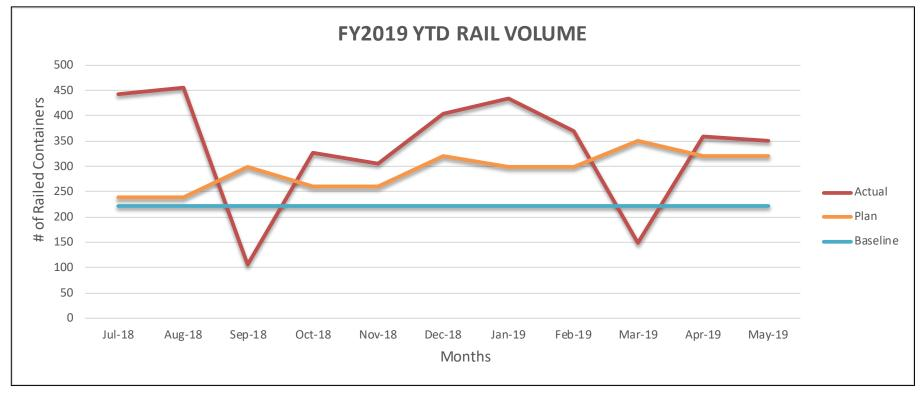
### New and Improved! NEXT DAY service starting 7/1/19

### Product Advantages

- Daily service independent of vessel performance
- Lowers transportation costs for businesses
- Shortens first and last mile truck transit
- No dwell time at Port of Wilmington or Charlotte Intermodal Terminal (CIT)
- Flexible staging and access at CIT



# **QCE FY 2019 Volume Overview**



- Container rail volume as of May 2019 is 115.4% of plan
  - Actual: 3,703
  - Plan: 3,210

# **Strategic Seaports**

 Commitment to the Department of Defense to support the deployment of the Armed Forces of the US to promote national defense.





# NORTH **CAROLINA PORTS**



### **NORTH CAROLINA** Department of Transportation



Rail Network Improvements Supporting North Carolina's Economy

Eddie McFalls, P.E. Strategic Planning NCDOT Rail Division

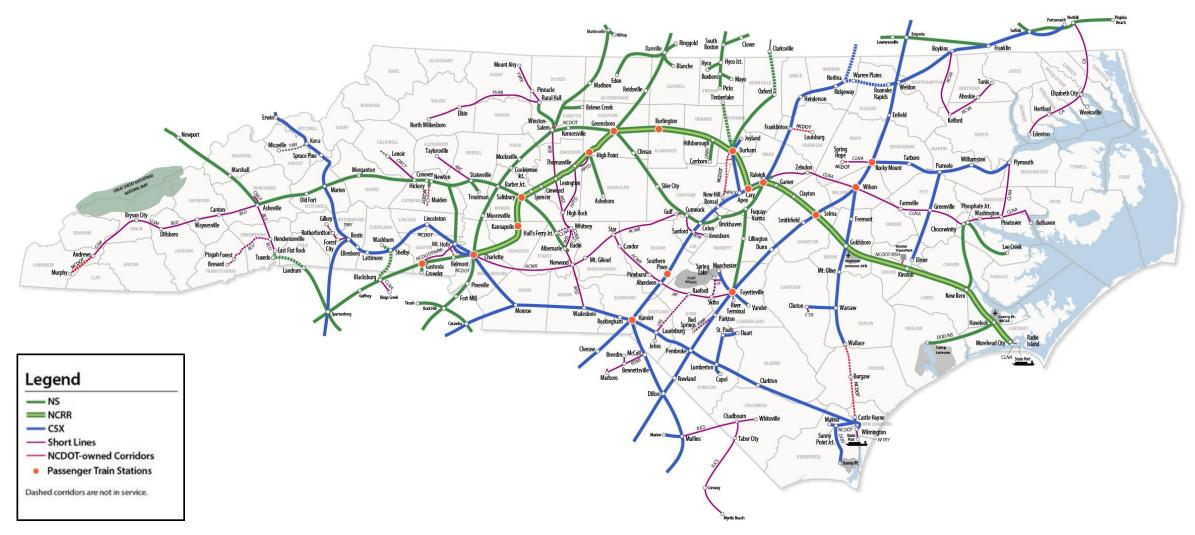
June 26, 2019

### Rail Network Improvements Supporting North Carolina's Economy

- Evolving Rail Network in NC
- Queen City Express
- Improvements to the Charlotte to Wilmington Corridor
- Federal Railroad Administration (FRA) CRISI Grant Awards
  - Wilmington Beltline Improvements
  - Wilmington Rail Realignment
- Freight Rail and Rail Crossing Improvement Fund Projects
  - Ports
  - Seymour Johnson Air Force Base
- CCX
- Rail Plan Update



### North Carolina's Rail Network





### Working with the NC Ports

### **Queen City Express**

- Rail container service between Wilmington
   and Charlotte
- Rail route improvements underway
  - Passing siding improvements, power switches, grade separations

### Wilmington Port access improvements

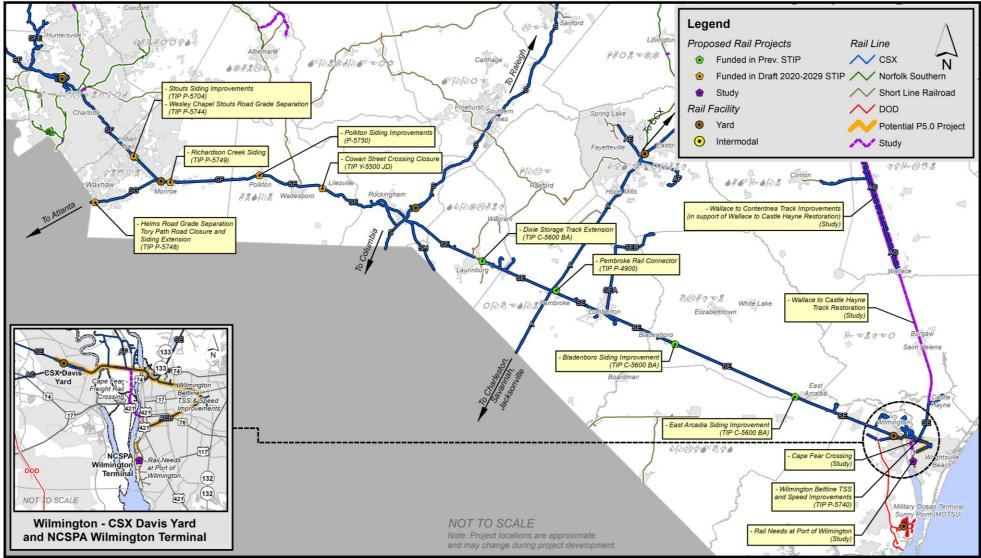
- Developing near-term improvements to existing route to improve safety and speeds
- Coordination with long-range rail realignment







### Enhancing the CSX Network to Support NC Ports

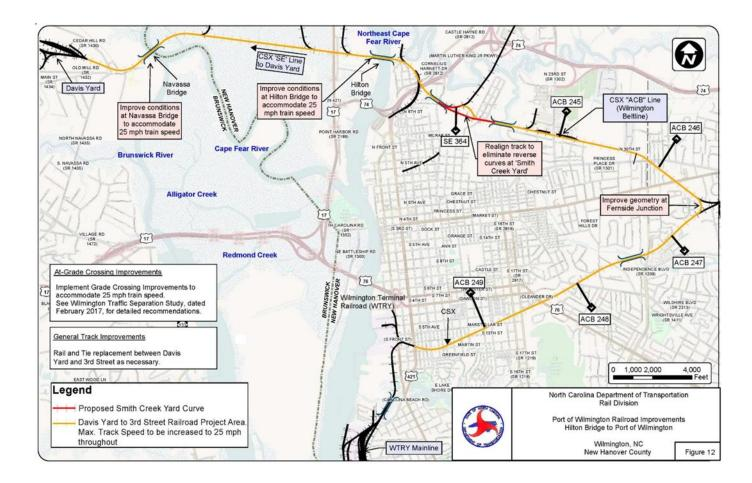


### ncdot.gov



### Wilmington Beltline Improvements

- Upgrades track from FRA
   Class 1 to Class 2 track
- Increases train speeds from 10 mph to 25 mph maximum
- Closes three crossings
- Improves 23 crossings
- Draft 2020-2029 STIP
  - \$41M
  - R/W FY 2025
  - Construction FY 2027
- Part of CRISI Grant Application



## CRISI Grant Award – Piedmont Atlantic Intermodal Rail System

### **Project Components**

- TIP P-5740 Wilmington Beltline
   Improvements
- TIP P-5750 Polkton Siding Extension
- TIP P-5749 Richardson Creek Siding Extension (near Monroe)
- TIP P-5748 Waxhaw Siding Extension and Helms Road Grade Separation

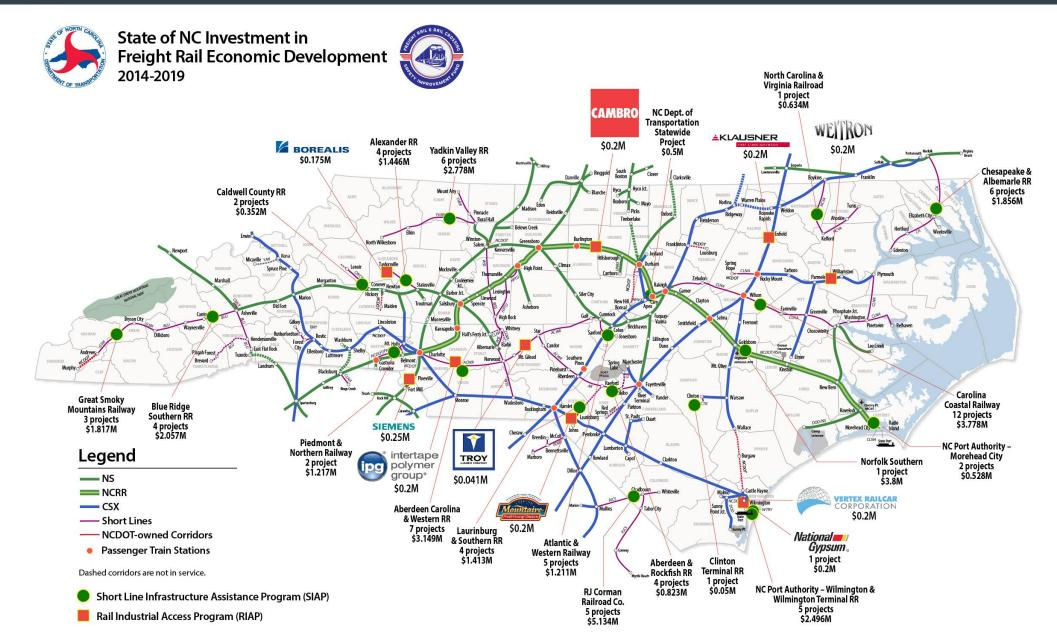
### **Costs / Federal Funding**

- Total Costs \$111M
- CRISI Award \$34.9M

### **Benefits**

- The Piedmont-Atlantic Intermodal Rail System (PAIRS) project is to improve the safety and efficiency of the CSX freight intermodal network on the National Gateway, specifically along the corridor between Charlotte NC and Wilmington NC, and to the greater CSX network in the Southeast. The project:
  - Raises the class of track and maximum speeds in Wilmington to 25 mph
  - Upgrades 23 crossings in Wilmington
  - Closes or grade separates a minimum of 5 crossings
  - Extends three sidings along the corridor

### ncdot.gov



8

### ncdot.gov



## FRCCSI Improvements supporting NC Ports

Port / Railroad	State Funding	Description	Award Year
Port of Wilmington / WTRY	\$205K	Replacement of four at-grade crossing surfaces and the replacement of existing turnout	2019
Charlotte Inland Terminal / Port of Wilmington	\$1.6M	Track improvements and freight intermodal improvements	2019
Port of Morehead City	\$350K	Rebuilding the West Lead Track and switch	2018 (Complete)
Port of Wilmington / WTRY	\$625K	Rebuild intermodal Tracks 1 and 18	2018
Port of Wilmington / WTRY	\$372K	Replace rail, ties, and turnouts, and construct 9600 feet of track storage	2017



## FRRCSI Improvement at Seymour Johnston Air Force Base

- FRRCSI 2017 Award
- Project on NCRR Corridor / NS
- Upgrades the fuel transfer facility
- FRRCSI is contributing \$3.8M
- Total Project Costs (Including NS share) are \$4.9M



## Carolina Connector (CCX) Update

### Terminal Funding

- \$118.1M (NCDOT)
  - includes engineering, terminal and railroad construction
- \$40M (CSX)
  - includes land acquisition, a portion of terminal equipment, environmental work, administrative and development costs
- NCDOT expenditures to date: \$25M
- Construction begins: Spring 2019
- Construction timeline: 18-20 months
- Groundbreaking: April 2019
- Marketing coordination underway





State Rail Plan

What is the State Rail Plan?

- Guides freight and passenger rail investments over next 25 years, including funding strategies
- Required by PRIIA and FAST Act
- Defines the state's vision for rail and outlines how it will be achieved. Defines priorities for a rail system that:
  - Improve access for freight and passenger rail users
  - Enhance safety, resiliency and overall health of the rail network
  - Expand economic opportunities of rail-served markets, industries and businesses





### **NORTH CAROLINA** Department of Transportation



Eddie McFalls, P.E. Strategic Initiatives NCDOT Rail Division ebmcfalls@ncdot.gov 919-707-4727



### FUNDING APPROPRIATIONS STRATEGIES (FAST) COMMITTEE MEETING MINUTES

DATE:June 6, 2019TIME:	10:30am LOCATION: EIC
MEETING CALLED BY	Chairman Tony Lathrop
BOARD ATTENDEES	Chairman Tony Lathrop, Nina Szlosberg-Landis, Allen Moran, Grady Hunt, Allen Moran, and Jack Debnam

#### AGENDA TOPICS

1. MEETING CALL TO ORDER AND APPROVAL OF APRIL 3, 2019 FAST MEETING MINUTES - CHAIRMAN LATHROP	
DISCUSSION SUMMARY	Chairman Lathrop called the meeting to order at approximately 10:30 am on June 6, 2019.
ACTIONS TAKEN	Chairman Lathrop confirmed committee member attendance and declared a quorum. He then asked for a motion to approve the April 3, 2019 FAST Committee meeting minutes. A motion was made and seconded. The Committee voted unanimously to approve the meeting minutes as provided.

2. NC FIRST COMMISSION RECAP - CHAIRMAN LATHROP	
DISCUSSION SUMMARY	Chair Lathrop informed the committee that the NC First Commission committee will begin meeting every other month until early 2021 to review and make recommendations regarding future revenue options for NC's transportation infrastructure. Their findings will be presented to the state legislature in 2021. FAST was created to vet topics, ideas, and speakers for the NC First Commission. Their next meeting will be held Friday July 12, 2019 in the main board room
ACTIONS TAKEN	N/A

3. REVENUE FORECAST UPDATE AND USER PAYS UPDATE - BURT TASAICO	
	Mr. Tasaico gave a brief recap of NCDOT's funding sources: 75% from the state and 25% from federal.
DISCUSSION SUMMARY	Update: The federal fiscal year budget was approved in February 2019, but NCDOT was not notified that funds were available for reimbursements until March 2019. This was because after the budget was approved and signed into law it had to pass through various checks and balances before becoming available to NCDOT through the FMIS system.
	<ul> <li>Forecast Cycle</li> <li>Started at the beginning of the calendar year to determine what happened historically</li> </ul>



3. REVENUE FORECAST UPDATE AND USER PAYS UPDATE - BURT TASAICO		
	<ul> <li>A consensus forecast is developed</li> <li>Changes are seldom made in the first half of the year, but adjustments can be made to the state revenue forecast if the legislature provides additional funding sources</li> <li>SFY 2019 – Monthly Comparison</li> <li>Mr. Tasaico showed a graph depicting two types of lines: a solid line which depicted actual revenue and a dotted line which depicted forecast revenue</li> <li>These lines were graphed based on three different criteria; motor fuel tax, highway use tax, and DMV fees</li> <li>In an ideal scenario, the actual and forecast lines for these criteria would graph identically</li> <li>Using these criteria helps NCDOT determine fuel consumption based on economic conditions and helps to determine if present indicators are a trend or anomaly</li> </ul>	
ACTIONS TAKEN	N/A	

4. NCGA BUDGET UPDATE AND GARVEE/BUILD NC UPDATE - EVAN RODEWALD		
DISCUSSION SUMMARY	<ul> <li>Month end cash balance for April was \$370 million. The books for May have not yet been closed, but the month end cash balance is projected to be around \$470 million.</li> <li>Senate Bill 605 <ul> <li>Passed by the General Assembly</li> <li>This bill serves three purposes</li> <li>1. It lends \$90 million for disaster recovery to be reimbursed from funds owed to NCDOT by FEMA and FHWA.</li> </ul> </li> <li>2. It returns balances that NCDOT transferred from the highway fund to the general fund for disaster relief.</li> <li>3. It repays NCDOT about \$30 million in economic development costs incurred from the Triangle Tire Project.</li> </ul> <li>Garvee Bonds <ul> <li>\$600 million were issued and closed Monday June 3, 2019</li> <li>Interest cost was 2.39%</li> <li>NCDOT received a premium of \$117 million on the sale, net of cost of issuance</li> </ul> </li> <li>Build NC Bonds <ul> <li>\$300 million</li> <li>Remains on schedule</li> <li>Council of State approved the sale unanimously May 23, 2019</li> <li>All three ratings agencies have assigned the Build NC bonds a rating of AA+ or the equivalent; this is the highest rating that can be given short of a general obligation bond which is a AAA.</li> <li>The Build NC bond sale is tentatively scheduled to close June 27, 2019.</li> </ul> </li>	



4. NCGA BUDGET UPDATE AND GARVEE/BUILD NC UPDATE - EVAN RODEWALD	
	<ul> <li>Proposed Budget Overview</li> <li>Three versions of the budget have been published: the Governor's budget, the House budget, and the Senate budget</li> <li>The budget is based on the Highway Fund Revenue forecast of \$2.3 billion in FY19-20 and \$2.4 million in FY 20-21; this is used to fund many aspects of NCDOT's operations</li> <li>Mr. Rodewald then gave an overview of funding that was proposed and approved for various transportation-related funds by the Governor, House, and Senate</li> </ul>
ACTIONS TAKEN	N/A

5. Advocating for Infrastructure Investment - Gary Salamido		
5. Advocating for Infrastructu	<ul> <li>JRE INVESTMENT - GARY SALAMIDO</li> <li>Mr. Salamido's presentation explained how NC Chamber works to move NC forward economically.</li> <li>NC Chamber</li> <li>a nonpartisan business advocacy organization that works in the legislative, regulatory, and political areas to proactively drive positive change to ensure NC is a leading place in the world to do business</li> <li>3 components         <ol> <li>NC Chamber Foundation                 <ul> <li>envisions a long-term strategy for economic prosperity</li> <li>Advocacy                          <ul></ul></li></ul></li></ol></li></ul>	
DISCUSSION SUMMARY	<ul> <li>Vision 2030 <ol> <li>Education and Talent Supply <ul> <li>NC must develop and maintain a talent pipeline by aligning education and workforce development systems</li> <li>These systems must be effective, agile, accountable, flexible, and produce competitive and diverse workforce</li> </ul> </li> <li>Competitive Business Climate <ul> <li>NC continuously strives to make its businesses more competitive to attract new investment in order to create and retain more jobs for residents</li> </ul> </li> <li>Infrastructure and Growth Leadership <ul> <li>NC identifies ways to continue investing in the development and maintenance of a sound physical infrastructure; transportation, water/sewer, energy and broadband/advanced communications to meet the demands of a growing population and economy</li> </ul> </li> </ol></li></ul>	
	NC Can't Afford to Wait 1. Define the Problem - NC faced serious infrastructure funding challenges in 2015	



	<ul> <li>the state was experiencing massive growth with no long-term funding in place</li> <li>Offering Solutions         <ul> <li>the NC Chamber Foundation commissioned a study to offer solutions on how NC could diversify its revenue streams</li> <li>Building a Coalition                 <ul> <li>NC Chamber formed a statewide coalition to develop an advocacy plan</li> <li>this plan included a media push and coalition members helped secure long-term transportation funding reform measures totaling \$1.158 billion</li> </ul> </li> <li>Advocating for Additional Infrastructure Investment         <ul> <li>Prioritized Port Modernization</li> <li>the NC Chamber advocated for a \$70 mil investment to modernize NC's ports</li> <li>Secured Additional Funds through Build NC</li> <li>the NC Chamber backed SB 758, which created alternative financing that would allow NCDOT to address the state's most pressing transportation infrastructure projects</li></ul></li></ul></li></ul>
	to have access to a \$155 million loan that aided in disaster relief NC Chamber invests in 5 main areas for NC's future infrastructure 1. ensuring access to safe water 2. improving access to the digital infrastructure 3. managing the state's solid waste footprint 4. rebuilding the infrastructure of eastern NC 5. long-term plan for power generation in the 21st century
ACTIONS TAKEN	N/A

6. NC GO! - MARK FINLAYSON	
DISCUSSION	<ul> <li>Mr. Finlayson gave an overview of the NC Go! Organization</li> <li>it was formed in 2001 to focus on the value of transportation construction through a combination of various organizations statewide that are interested in the transportation infrastructure improvements</li> <li>it consists of approximately 600 advocates and members</li> <li>it is a 501(c)(4) advocacy organization</li> <li>they want to share pertinent transportation information with their advocate network</li> <li>they will occasionally publish educational documents</li> <li>they perform their work through education, media, and the grassroots network</li> <li>they to the anticipate uncoming issues to that they can provide information to the</li> </ul>
	<ul> <li>they try to anticipate upcoming issues to that they can provide information to the public</li> </ul>



6. NC GO! - MARK FINLAYSON	
	<ul> <li>they support the Build NC bond initiative</li> <li>NCDOT asked NC Go! To be a partner in the inaugural transportation summit held in January 2019, and they were also a partner for the Mobi awards held in March 2019</li> <li>Jack Debnam asked if the presentation NC Go! Gave 6/4/2019 was available and Mr. Finlayson said he would forward it to Amna Cameron and make it available on NC Go's website</li> </ul>
ACTIONS TAKEN	N/A

Mr. Milazzo is the executive director for Regional Transportation Alliance overview of the RTA.	
Discussion       Regional Transportation Alliance (RTA)         • represents the business community in the Research Triangle Pa         • it is a regional program of the Raleigh Chamber of Commerce         • their focus is on a 50-mile radius around RDU International Airp         • the organization prioritizes specific projects         • currently, completing I-540 in southern Wake County is their to         • sustainable funding for RDU is their second priority         • enhancing transit in the Triangle region is their third priority         • enhancing transit in the Triangle region is their third priority         • enhancing transit in the Triangle region is their third priority         • enhancing transit in the Triangle region is their third priority         • enhancing transit of the indirect funding is what makes it a c         • one example of indirect funding is the NC gas tax, paid when ga         • wehicle         • there's no easy way to implement a sustainable funding source and acceptable         • it is a challenge to determine the most sustainable, fairest, and solution for long-term funding         • fuel taxes are failing not because there are more (numerous) fue but because there are SOME         • if every vehicle on the road was fuel-efficient the rate would be this, however, all vehicles are not fuel-efficient, so the rate has         • requiring every NC resident to replace his/her current vehicle wi fuel-efficient is unrealistic         • the cost of projects als	ark (RTP) region bort op priority funding challenge as is pumped into a that is fair, reliable, most acceptable tel-efficient vehicles, e increased to reflect s not risen vith one that is more g oads over NC's



7. REGIONAL TRANSPORTATION ALLIANCE (RTA) - JOE MILAZZO		
	<ul> <li>Access-Based Approach</li> <li>Electric Vehicle Equivalency Fee <ul> <li>assumes the amount of miles driven/year</li> </ul> </li> <li>Vehicle Registration Fee <ul> <li>would eliminate the need for monthly mileage reporting that would be required by the Electric Vehicle Equivalency Fee</li> </ul> </li> <li>Eliminating NC's fuel tax <ul> <li>many out of state travelers avoid paying our fuel tax by fueling before crossing the state line</li> <li>theoretically if NC lowered or eliminated the fuel tax more people would buy fuel in- state, raising convenience store revenues, from which the state legislature could allocate a portion of the sales tax to transportation funding</li> </ul> </li> </ul>	
	Questions	
	<ol> <li>How would the fee for the Electric Vehicle Equivalency be collected and would it be based on the age of the car and fuel efficiency?</li> <li>RTA proposes giving vehicle owners the option of a monthly, semi-monthly, or annual payment.</li> </ol>	
	<ol> <li>Are there any pilot programs in other states like the one RTA is proposing?</li> <li>Mr. Milazzo said that NC is already doing this, it would be accelerated by eliminating the fuel tax.</li> </ol>	
ACTIONS TAKEN	N/A	

Meeting Adjourned: 12:00 PM



### BOARD OF TRANSPORTATION JUNE 26, 2019

TIME: 2:10 PM

LOCATION: EIC

Торіс	Presenter	Тіме
Call to Order	Tony Lathrop, Chair	2:10 PM
Roll Call Declaration of Quorum		
Meeting Minutes Update Approval of June 6, 2019 meeting minutes		
Cash Balance/Financial Update	Evan Rodewald	2:15 PM
Demographics Update	Dr. Michael Cline	2:20 PM
Adjourn	Tony Lathrop, Chair	Adjourn



### HIGHWAYS COMMITTEE MEETING MINUTES

DRAFT

 DATE:
 6/5/2019
 TIME:
 2:30 PM – 3:30 PM
 LOCATION:
 Room 150

MEETING CALLED BY	Chairman Tarleton
BOARD ATTENDEES	Jack Debnam, Grady Hunt, Patrick Molamphy, Gus Tulloss, Michael Alford, Hugh Overholt

#### **AGENDA TOPICS**

1. APPROVAL OF APRIL 2019 MINUTES	
<b>DISCUSSION SUMMARY</b> Motion to approve the April minutes made by Member Tulloss, seconded by Member Debnam.	
ACTIONS TAKEN Motion to approve the April minutes as written passed unanimously.	

#### 2. DIVISION 1 OUTER BANKS BRIDGE PROJECTS, MR. JERRY JENNINGS, PE, DIVISION ENGINEER, NCDOT DIVISION 1

	-
	Mr. Jerry Jennings, Division 1 Engineer, discussed status of bridge projects located on the Outer Banks along NC 12. He provided information regarding the construction, opening and dedication of the Marc Basnight Bridge over the Oregon Inlet. Construction began on the new bridge in March 2016 and was opened to traffic February 25, 2019. The Prime Contractor is PCL Civil Constructors and the Lead Design firm is HDR Engineering. The total revised contract amount is \$252M.
DISCUSSION SUMMARY	Demolition of the previous Bonner Bridge is also included in the construction contract. The demolition of the Bonner Bridge began with the area in the navigational channel, which provides better Mariner access to the Oregon Inlet. Demolition of the bridge will continue with the demolition materials being carried by barges to four offshore reefs. A 1,000 feet section of the Bonner Bridge will be retained at the south end for pedestrian use.
	Mr. Jennings also provided an update regarding the construction of the Rodanthe Bridge, which is a \$145 Million design-build contract awarded in January 2017 to Flatiron Constructors, with RK&K as the lead design firm. Construction began in July 2018. The project is about 17% complete. Challenges with this project include the very shallow water, environmental sensitivity, submerged aquatic vegetation and community concerns. In order to help address the challenges, the



	contractor is using a rail and gantry system to facilitate top-down construction of the bridge. It is scheduled to complete in 2020.
ACTIONS TAKEN	

3. SAFETY EVALUATION PROGRAM, MR. KEVIN LACY, PE, STATE TRAFFIC ENGINEER, NCDOT TRANSPORTATION MOBILITY AND SAFETY

DISCUSSION SUMMARY	Mr. Kevin Lacy, NCDOT State Traffic Engineer, discussed the NC Highway Safety Improvement Program which focuses on safety improvement projects to help reduce crashes. The average annual comprehensive crash cost in 2017 was \$27.4B. The purpose of the NC Highway Safety Improvement Program is to implement effective safety projects to reduce fatalities and injuries while maximizing value (lower cost with high returns). The emphasis areas include lane departures, driver alertness, speed, intersection safety, pedestrians and bicyclists. Typical safety projects for intersection improvements include traffic signals, roundabouts, all-way stops, turn lanes, channelizations, and pedestrian refuge islands. Typical corridor improvement projects include left-overs, superstreet configurations, shoulder and lane widening, guardrail, rumble strips, and curve improvements. System feature improvements include long life pavement markings, median barriers, and flashing yellow arrows. The average return on investment of safety dollars is 14 to 1.
ACTIONS TAKEN	



## HIGHWAYS COMMITTEE Agenda

### BOARD OF TRANSPORTATION JUNE 26, 2019

#### TIME: 3:55 PM – 4:55 PM

LOCATION: 150

Торіс	Presenter	Тіме
Call to Order Roll Call Declaration of Quorum Approval of June 5, 2019 Meeting Minutes	Cullie Tarleton, Chairman	3:55 pm
Dynamic Left Turn Intersections	Joseph Hummer, PhD., P.E., State Traffic Management Engineer, NCDOT Transportation Mobility and Safety Division	4:00 pm
Safety Awareness Program	Robin Barfield, Director, NCDOT Safety & Risk Management	4:20 pm
Other Discussion	Cullie Tarleton, Chairman	4:45 pm
Adjourn	All	4:55 pm



### **NORTH CAROLINA** Department of Transportation



# A Year Of Worker Safety Success

**Robin Barfield** 

June 26, 2019

## Supervisor Growth

- OSHA 10 Hour Construction
- Workers' Compensation Training
- Controlled Substance Recognition Training



## **Program Revisions**

- Current Manuals 50% Revised
- New Policies Created to Guide
- Industrial Hygiene Program
  - Lead
  - Silica
  - Respiratory Protection

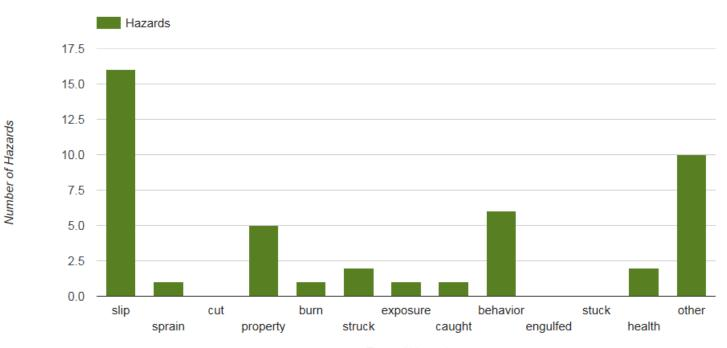
# **Promoting Prevention Tools**

- Hazard Recognition
  - AnyRisk
  - Hazard Recognition Training
- Training Calendar to Unify Efforts
- Manager Safety Planner

## **AnyRisk Tickets**

#### **Hazard Reporting Administration**

♠ ► Connect NCDOT ► Hazard Reporting ► Hazard Reporting Administration




Type of Hazard

## Preventing Falls Is a Priority

- Falls #1 Cause of Injury in NCDOT
- Many Falls involve Level Changes
- Slip Hazards #1 Reported Exposure in AnyRisk Tool

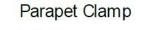
## **NCDOT** in National Discussion

- Leading Research on Fall Protection
   Devices to protect
   Workers
  - Conducted through
     NC State University



### ncdot.gov

## Most Efficient Way to Protect?





#### Slab Clamp



#### Freestanding guardrails



Barrier Supplements





## **3 Point Contact Training**



## Other Ways We Are Preventing Falls

- Submitting Equipment
   Specification Upgrades to
   Equipment Management
- -Competent Fall Protection Trainers



# **Preventing Hearing Loss**

 3M EarFit – Fitting employees with Appropriate Hearing Protection



## **Preventing Lung Disease**

Silica Exposure Control
 Program



## We Train Heroes

 Our Trained First Aid, CPR, and AED Responders Provided Emergency Assistance to Citizens Across the State



### ncdot.gov

# We Survey Hazardous Locations From the Air





# Safety Training Technology

- First Cabinet Agency to Adopt On Demand Supplemental Safety Training
- 100 Supplemental Courses

# Significant Safety Issues are Emphasized in all Divisions

- Hazard Alerts
- Best Practices
- Safety Technology
- Near Misses



https://ops.fhwa.dot.gov/wz/outreach/wz\_awareness.htm

Safety Alert



Template Revision: 5/23/2018

## **Employee Injury**

**Contact Info:** Doug McConnell - 336-903-9123

**Employee Struck by Log** 

Incident Title:

### Location/Area:

Incident Date:

### Div. 11/Ashe Maint.

2/8/2019

#### **Incident Description**

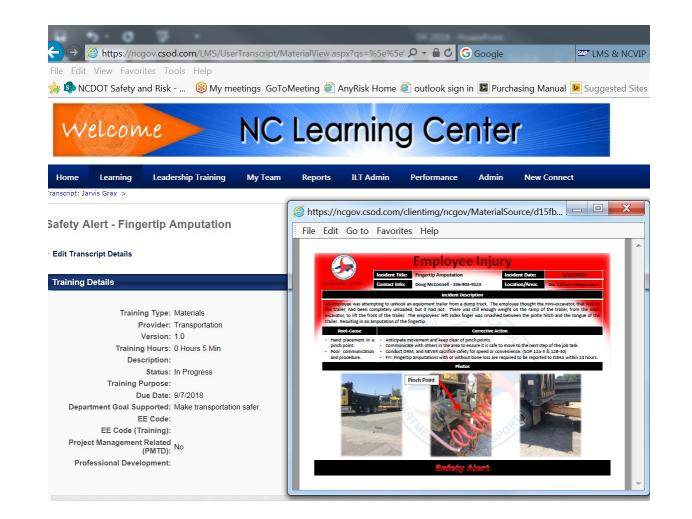
An Ashe County maintenance crew was removing logs from the side of the roadway using an excavator. The excavator was equipped with a bucket and hydraulic thumb attachment that was being used to move the logs. An employee was positioned on the side of the hill. A log began to slide down the hill and the excavator operator attempted to grab it causing the log to twist. The log struck the employee in the back of the legs resulting in a severe laceration requiring surgery.

Root-Cause	Corrective Action
<ul> <li>Potential hazardous energy of being downhill of the logs.</li> <li>Mobile equipment and material movement.</li> <li>Hazard recognition.</li> </ul>	<ul> <li>Remain outside of potential energy sources. i.e. being downhill of logs being moved or being underneath a suspended load.</li> <li>ORM process. Identify hazards and corrective actions.</li> <li>Placement of employees on the ground during mobile equipment operation.</li> </ul>
Photos	




### Safaty Alart

## **Broadcasted Internally Through LMS**



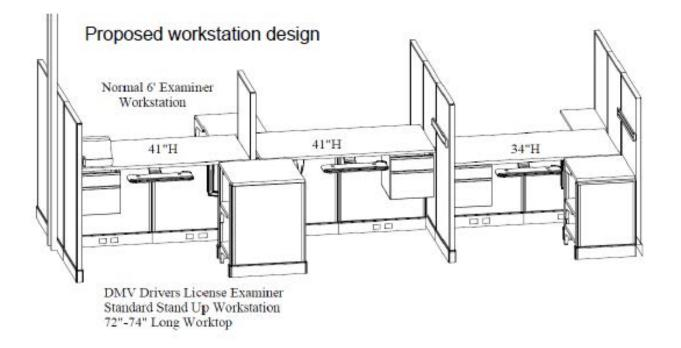
#### ncdot.gov

# Equipping Buildings With Evacuation Equipment



# Adapting Workspaces to Fit our Employees

Office Ergonomic / Industrial Ergonomics



# Preparing for Emergency Action

- Active Shooter Training
- Tornado Drills
- Fire Drills
- Severe Weather Awareness

ncdot.gov

# Preparing To Respond

- Safety Meetings
- COOP



### **Explosive Ordnance Safety School**



# Equipment Operator Safety Training Conference 2019





#### **NORTH CAROLINA** Department of Transportation



# Reducing Delay Using the Dynamic Left Turn Intersection

BOT Highway Committee Briefing by Joe Hummer, PhD, PE, State Traffic Management Engineer June 26, 2019

### Problem



### Problem

- Built dual left turn lane
  - For peak period demand
- Need to operate as protected left turn
  - Dual permitted operation limited
- Long cycle
- Result is much needless off-peak delay
  - Extra delay for all intersection users
  - Fuel consumption, emissions, violations

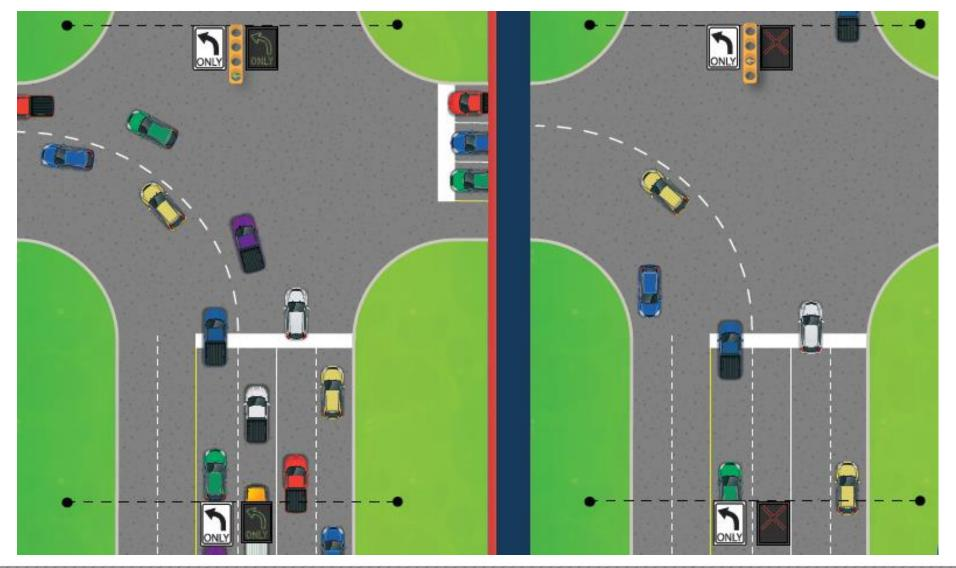
## **Potential Solution**

- Operate as dual left turn lane during peak
   Protected (green arrow) left turn signal
- Close second lane during off-peak
  - Operate as single left turn lane
  - Protected or permitted (flashing yellow arrow) left turn signal
  - Positive offset left turn
- Use lane control signs
  - Like on Edwards Mill Road near PNC Arena

#### ncdot.gov

### Peak





# We Can Do This!


- Legal devices

   Comply with MUTCD
- Signal design
- Pavement marking
- Substantial benefit
- Not too costly
  - Signal estimate ~\$35,000
- Funding through Spot Mobility program
- Divisions and cities on board

## Site Selection Criteria

- Dual left turn lane
- Goldilocks demand
  - Enough demand to matter
  - Do not need dual left turn lanes off-peak
- Plentiful sight distance
  - Could have been permitted left turn
- Compatible signal software


### US-70 Bus at Wal-Mart, Clayton



### US-70 Bus at Wal-Mart, Clayton



## Tryon at Cary Parkway, Cary



### **Estimated Benefits**

Dimension	US-70 Business	Tryon Road
Left turns in DLTi lanes/day	1,400	3,200
Left turns in DLTi lanes, % of total demand	4	7
Hours/day operated with DLTi	23	15
Left turn delay savings, sec/veh	11	7
All vehicle delay savings, sec/veh	1.4	0.4
All vehicle delay savings, veh-hr/year	5,200	2,100
Delay savings benefit, \$/year	67,000	27,000
Installation cost	33,000	33,000

### **Current Status**

- Signal plans delivered in May
- Developing pavement marking plans
- Communications producing materials
- Evaluation planned

• Operational in the Fall

### Down the Road

- Substantial delay savings at two pilot sites
- Reasonable cost, maintenance needs, safety impact, public reaction, ...
- Publish our findings for other states
- Let's go look for other sites statewide
  - Build into TIP projects
  - Retrofit with Spot Mobility funds
- Let's think about other time-of-day innovations

### Thank You!

- Joe Milazzo, RTA
  - Had the idea, cleared devices with FHWA, gently pushed
- Board and DOT management
  - Fostering a culture of innovation
- Division 4, Division 5, Town of Cary
- Many professionals trying to help

### Thank You!

- Let's go fix some intersections and interchanges
- Joe Hummer
  - 919-814-5040, jehummer@ncdot.gov





#### MULTI-MODAL TRANSPORTATION COMMITTEE AGENDA

#### BOARD OF TRANSPORTATION JUNE 26, 2019

TIME: 3:55 PM

LOCATION: EIC

Торіс	Presenter	Тіме
Call to Order Roll Call Declaration of Quorum Approval of June 5, 2019 Meeting Minutes	Chairman Perkins	3:55 PM
Funding Items (PTD - STIP Amendment and STIP Handout, Rail and Aviation)	Multi-Modal Directors	4:00 PM
Multi-Modal Transportation Update	Julie White Deputy Secretary	4:05 PM
Presentation of Bicycle and Pedestrian and Public Transportation Update	Hanna Cockburn, AICP Director of Bicycle and Pedestrian and Public Transportation Divisions	4:20 PM
Presentation of Olli NC Deployment Project	Stephanie Sudano, PE Multi-Modal Transportation Special Projects Engineer	4:35 PM
Adjourn	Chairman Perkins	4:55 PM



#### MULTI-MODAL TRANSPORTATION COMMITTEE MEETING MINUTES

DATE: 06-05-2019 TIME	: 2:30 PM – 3:27 PM LOCATION: EIC Room
MEETING CALLED BY	Vice Chairman Billy Clarke
BOARD ATTENDEES Thomas Taft, Jr., Nina Szlosberg-Landis, Landon Zimmer, Tony Lathrop	

#### **AGENDA TOPICS**

1. MEETING CALLED TO ORDER AND APPROVAL OF FEBRUARY 6, 2019, MINUTES – VICE CHAIRMAN BILLY CLARKE	
DISCUSSION SUMMARY	Vice Chairman Clarke called the Committee to order and asked for a motion to approve the minutes as distributed
ACTIONS TAKEN	A motion to approve February 6, 2019, minutes as distributed was made by Mr. Thomas Taft, Jr. and seconded by Mr. Tony Lathrop The Committee approved the meeting minutes unanimously

2. FUNDING ITEMS (PUBLIC TRANSPORTATION, RAIL, BIKE & PED AND AVIATION)		
DISCUSSION SUMMARY	Information was presented by Bike & Ped Director, Public Transportation Director and Aviation Director.	
ACTIONS TAKEN	<ul> <li>Motion to approve Public Transportation funding items was made by Mrs. Nina Szlosberg-Landis and seconded by Mr. Tony Lathrop.</li> <li>Motion to approve Rail funding items was made by Mrs. Nina Szlosberg-Landis and seconded by Mr. Tony Lathrop.</li> <li>Motion to approve Bike &amp; Ped funding items was made by Landon Zimmer and seconded by Mr. Thomas Taft, Jr.</li> <li>Motion to approve Aviation funding items was made by Mr. Tony Lathrop and seconded by Mr. Thomas Taft, Jr.</li> <li>The Committee approved the funding items unanimously.</li> </ul>	

3. MULTI-MODAL UPDATES – DAVID HOWARD, CHIEF DEPUTY SECRETARY	
DISCUSSION SUMMARY	Budget: Both the House and Senate included additional funds to enhance rail service, maintain our train sets, and make improvements to stations, both included additional funding for our ferry system, both include additional funding to support our UAS program, and both included additional funds for the commercial airports. The House reversed a previous cut to the small urban transit systems, proposed to reduce the required match for locals on bike/ped projects, and removed some of the STI caps on rail projects. The Senate budget included funds for the general



#### MULTI-MODAL TRANSPORTATION COMMITTEE MEETING MINUTES

ACTIONS TAKEN No Action Taken		<ul> <li>aviation airports, eliminated the NCRR dividend payment for our FFCRSI program, and included funding for an Asheville bus to Salisbury to link up with the train.</li> <li>Presented to the Secretary's NC FIRST Commission – on the future of the modes. Deputy Secretary White described a future where seamless mobility drives our economic health, quality of life, and connections to one another and the world. Deputy Secretary White tolt the Commission that investing in connected and multimodal transportation system will spread growth and economic opportunity to communities of all sizes.</li> <li>Passenger Ferry Launch – 45 days from finding the vessel to negotiated lease, shoreside changes to accommodate different boat, on line ticketing and reservations trainings and launch, identifying depth in channel and marking, setting ticket pricing, etc. Planning ribbon cutting June 17th.</li> <li>Rail – We are working with our Congressional delegation including THUD Committee chair Rep. Price and his staff to position NC to pursue federal grant opportunities for corridor acquisition (S Line). Jason testified before the THUD Committee on passenger rail. We met with VA to coordinate on Si line efforts and are planning a trip with Southeast Compact members in July to DC to jointly lobby for the S line.</li> <li>OII – We launched a cross functional leadership team to make sure we are maximizing the opportunity to research and understand AV adoption and infrastructure impacts and are beginning to develop a process for communities to submit interest in hosting an OII in their community.</li> <li>PTD/Bike/Ped - Earlier this year, NCDOT announced its Bicycle &amp; Pedestrian and Public Transportation divisions would be merging into one division focused on community mobility, vibrancy and economic development. Hanna Cockburn, the Director of the Bicycle &amp; Pedestrian Planning Grant Initiative. The program provides funding for Nort Carolina municipalities to develop comprehensive bicycle or pedestrian plans</li></ul>
	ACTIONS TAKEN	No Action Taken



#### **MULTI-MODAL TRANSPORTATION COMMITTEE MEETING MINUTES**

4. RAIL DIVISION UPDATE - JASON ORTHNER, RAIL DIVISION DIRECTOR	
DISCUSSION SUMMARY	<ul> <li>Rail Division's overall mission is to provide safe and efficient movement of people and goods on North Carolina's railroads through freight, passenger and safety programs, supporting job creation and economic growth. Railroads operate in 86 NC Counties and have Direct Economic Impacts for Freight and Passenger Rail in North Carolina – \$1,875M (Freight – \$1,754M, Passenger – \$121M).</li> <li>Major initiatives update are as follows: <ul> <li>Carolina Connector (CCX)</li> <li>Working with the Ports</li> <li>Southeast Corridor Development</li> <li>Rail Operations Improvements</li> <li>Charlotte Gateway Station Construction</li> <li>Freight Rail and Rail Crossing Safety Improvement (FRRCSI)</li> <li>STI Project Delivery</li> <li>State Rail Plan update</li> </ul> </li> </ul>
ACTIONS TAKEN	No Action Taken

5. FERRY DIVISION UPDATE – HAROLE	<ul> <li>PTHOMAS, FERRY DIVISION DIRECTOR</li> <li>Ferry Division's overall mission is connecting people, products and places safely and efficiently with customer focus, accountability and environmental sensitivity to enhance the economy and vitality of North Carolina.</li> <li>North Carolina Ferry System is the 2<sup>nd</sup> Largest State-operated Ferry System in the Nation to include 7 Scheduled Routes, 1 Emergency Route, 21 Ferries, Support Fleet (4 tugs, 3 barges,1 crane barge, &amp; 1 dredge), 13 terminals, State-owned Shipyard and 3 Field Maintenance Shops</li> <li>Ferry Accomplishments: <ul> <li>Overtime Reduction Initiative</li> <li>Career Fair 2019</li> <li>Vessel Construction Completion</li> <li>Passenger Ferry Service Launch</li> <li>ITRE Economic Contribution of the Ferry System to North Carolina</li> <li>Smartsheet deployment for Facility Maintenance</li> </ul> </li> <li>Ongoing Initiatives <ul> <li>Long-Range Plan Development</li> <li>Workforce Initiatives</li> <li>Community College Apprentice Program</li> <li>Technology</li> <li>Vessel Construction</li> </ul> </li> </ul>
ACTIONS TAKEN	Vessel Construction  No Action Taken



#### **NORTH CAROLINA** Department of Transportation



# Bicycle and Pedestrian | Public Transportation Division Update

Hanna Cockburn, AICP Bicycle, Pedestrian and Public Transportation Director June 26, 2019

### Bicycle and Pedestrian Division Programs & Services



### Planning

- Local Planning Grants
- Regional Planning
- Statewide Plan
- State Bike Routes



# Safety & Education

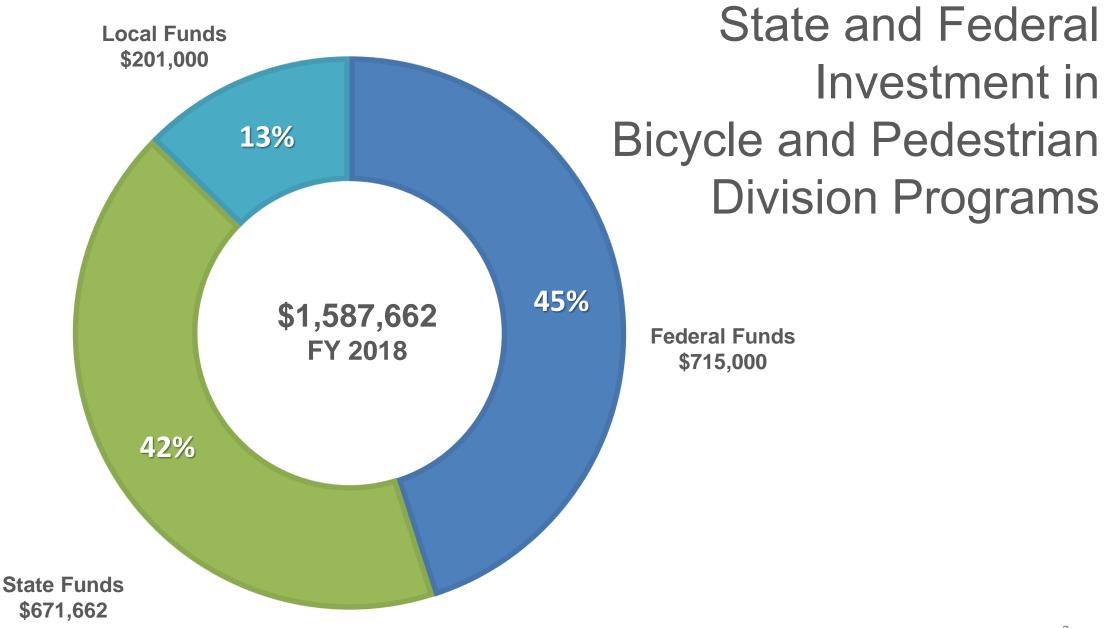
- SRTS
- Watch for Me NC
- Helmet Initiative
- Crash Analysis

### Project Development

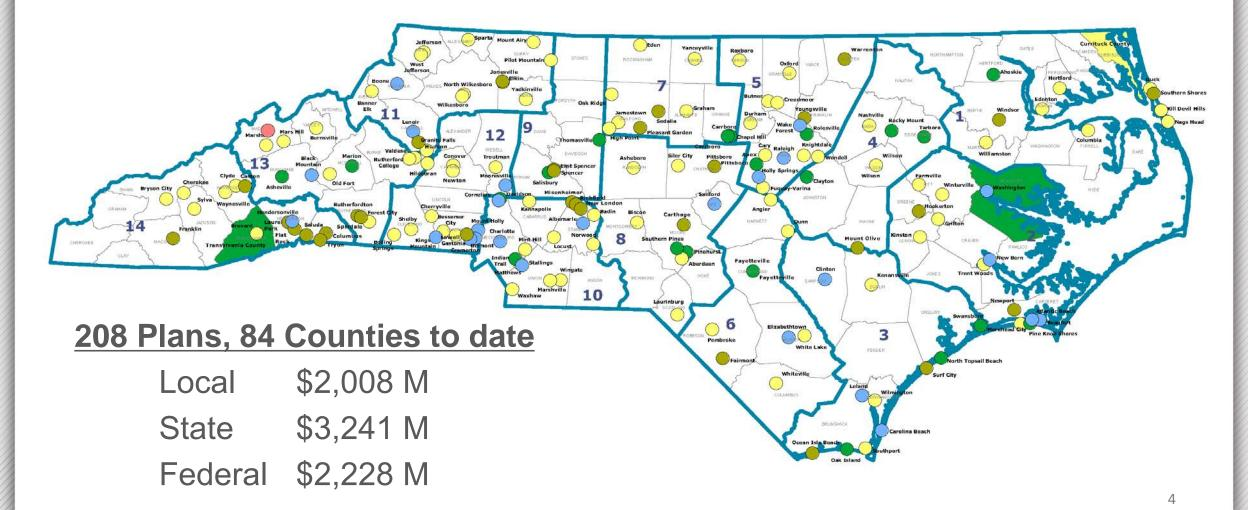
- Project Scoping
- Infrastructure Data
- Travel Counts
- Reporting Metrics



- Locally Administered
   Project Delivery
- Partner Outreach
- Prioritization

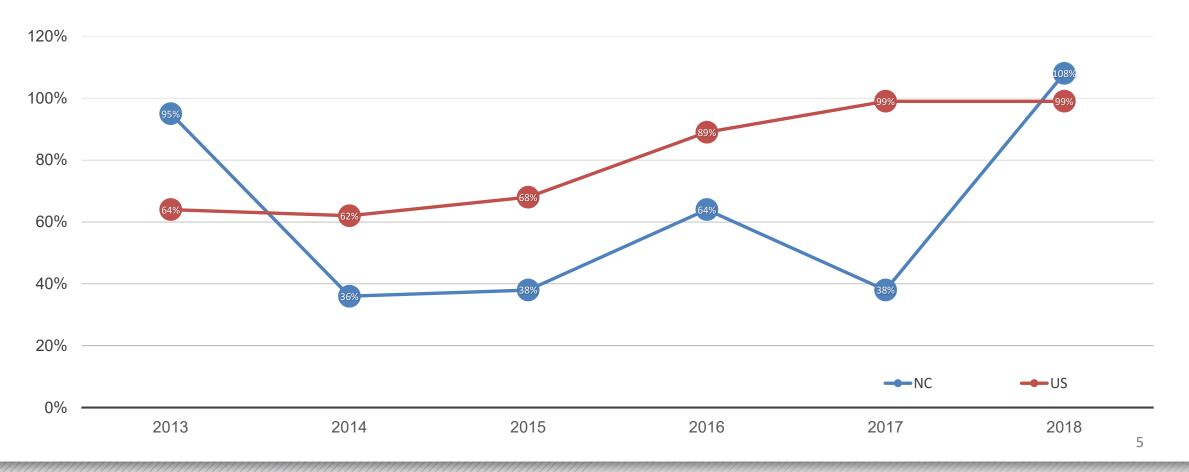


### State Investments in Bicycle & Pedestrian Planning

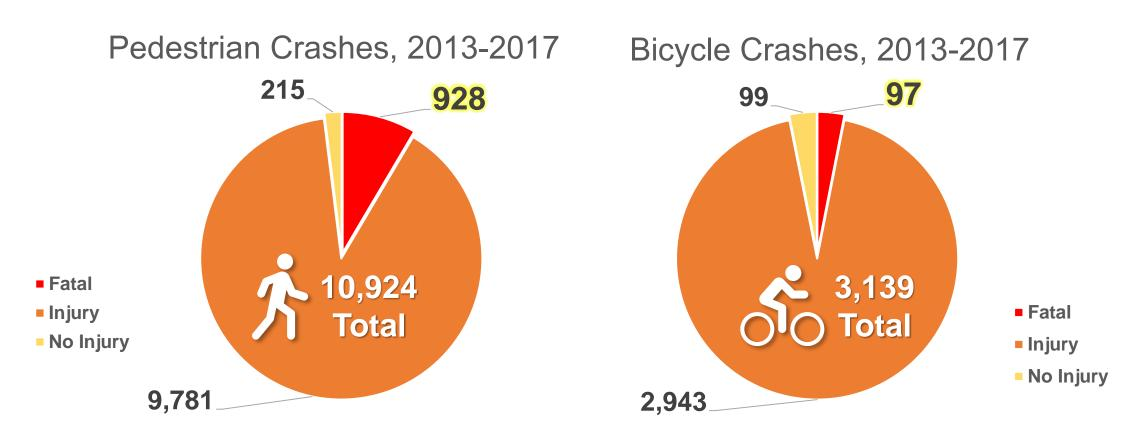


### Federal Investments in Bicycle & Pedestrian Facilities

Transportation Alternatives Program (TAP) Fund Obligation Rate (%)



### **Bicycle & Pedestrian Safety Trends**



NC 7<sup>th</sup> highest total pedestrian fatalities by state NC 8<sup>th</sup> highest rate of bicycle fatalities per capita

### Public Transportation Division Programs & Services



### Planning & Programming

- System Level Plans
- Regional Planning
- Statewide Plan
- System Oversight

Safety & Compliance

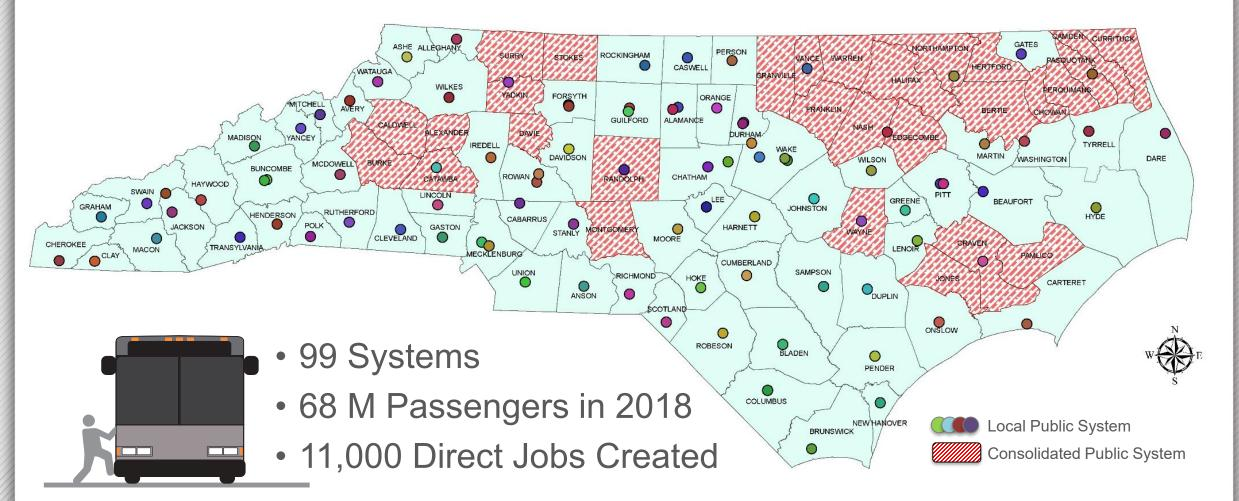
- Driver Training
- System Inspections
- Safety Policy Oversight
- Procurement



### Grant Administration

- Grant Authorization
- Pass-Through Funding
- Accounting
- FTA Reporting

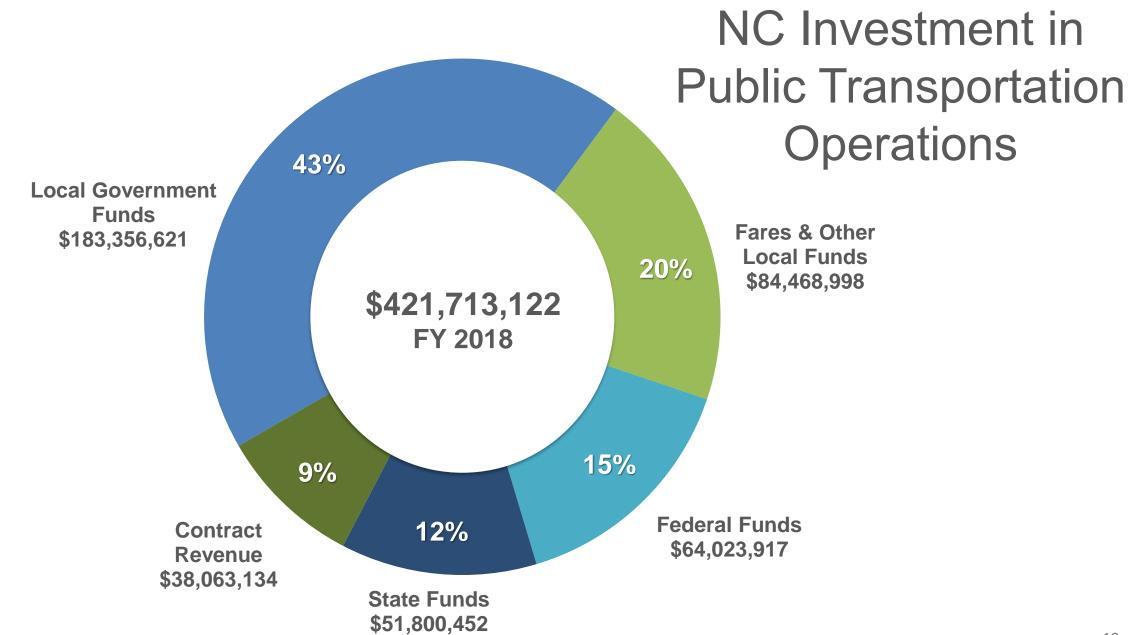
### NC's Public Transportation Systems



# State Investments in Public Transportation

State Operating Assistance	<ul> <li>SMAP – 26 systems</li> <li>ROAP – all 100 counties, EBCI</li> <li>International Trade Show Transportation</li> </ul>
Federal Match Assistance	<ul> <li>Administration</li> <li>Capital</li> <li>Operating</li> <li>Planning</li> </ul>
State Programs	<ul> <li>Intern and Apprentice</li> <li>Technology</li> <li>Transportation Demand Management</li> </ul>

#### ncdot.gov





### 2018-19 Accomplishments

Synthesis of division strategic plans

Reduced subrecipient administrative burden

Updated SPOT 6.0 evaluation criteria

Pilot 'Project Acceleration' planning grant

ncdot.gov

## 2019-20 Initiatives



## Complete Streets policy & implementation guide

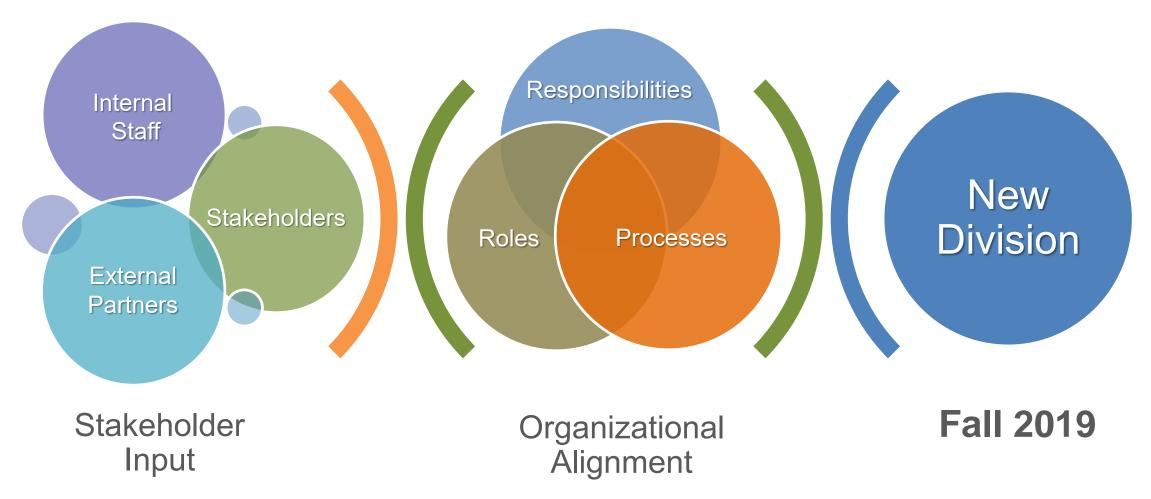
Update performance metrics

Launch division annual report



## Three Modes...One Division

## Merger Process



## Merger Milestones



	Launch
Next Steps	Communications & Branding
	\$ Budget
🖽	Space
	Staff Training
	Link Economic Development Expertise
	Staffing
A 00	Structure
	Strategic Plans
	Determine Merger Steps and Set Timeline



#### **NORTH CAROLINA** Department of Transportation



## Bicycle and Pedestrian | Public Transportation NCDOT Division Overview

## Hanna Cockburn, AICP

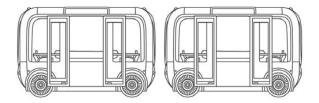
Bicycle & Pedestrian Transportation Director Interim Public Transportation Director jicockburn@ncdot.gov 919-707-2601



#### **NORTH CAROLINA** Department of Transportation



## Olli NC Deployment Project




Stephanie L. Sudano, P.E.

NCDOT Multimodal Special Projects Engineer

June 26, 2019






Coming to North Carolina at a location near you.....

## Fall 2019

#### Two Olli Shuttles!



- NCDOT to partner with local communities urban & rural
  - Fixed-route transit circulator

#### ncdot.gov



- Autonomous Level 4/5 (self-driving)
- Cognitive (IBM Watson)
- Electric
- 25mph max speed
- Operating speed
   15-18 mph
- Seats 8-12 people
- 3-D printed

## Why this project?

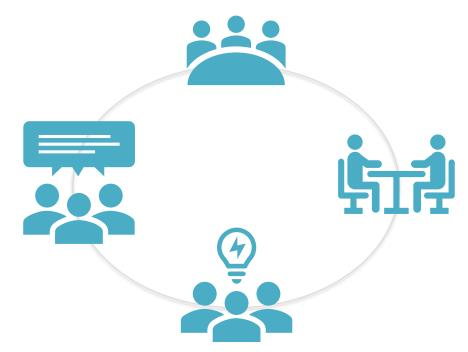
- Safety
- Efficiency and Convenience
- Mobility and Access

#### Why in NC?

- Enhanced transit services and customer experience
- Connected and autonomous vehicle as "first/last" mile solution
- Build awareness of newest transportation technologies
- Explore and enhance V2I technology to improve the State's Traffic Management Systems
- Increase NC's readiness for other autonomous technologies
- Prepare a climate for ripe for economic growth and job creation

# Stakeholder Outreach, Engagement & Collaboration

- Other AV and Transit initiatives in NC
- Local Communities
- Universities
- Public Agencies
- Private Partners
- Other AV and Transit initiatives nationwide



## **Olli NC Project Delivery**

#### Teams:



Olli NC Transit Deployment Team (Olli NC TDT)

- NCDOT Division
   Leaders
- Crosscutting disciplines involved

Olli NC Technical Oversight Team (Olli NC TOT)

- Small Internal
   Team
- Day to Day Oversight
- Technical
   Expertise

Olli NC Community Deployment Teams (Olli NC CDT)

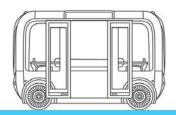
 Local leaders, city, town, and university leaders and staff members

## **Olli NC Project Timeline**

- Phase 1: Deploy into two communities
- Phase 2: Olli NC Competition & Deployment into selected communities

Timeline:

- October 2019 NC's Olli Shuttles are 3-D Printed
- November 2019 Deployment Phase 1
- December 2019 January 2020 Phase 2 Competition
- March 2020 Deployment Phase 2
- November 2021 Olli NC Transit Deployment ends



Stephanie L. Sudano, P.E. NCDOT Multimodal Special Projects Engineer <u>ssudano@ncdot.gov</u> 919-707-2611

Interested in learning more? Ask me to add your name to our "Olli NC Friends" list!





## ROAD/BRIDGE/FERRY NAMING COMMITTEE AGENDA

#### BOARD OF TRANSPORTATION JUNE 26, 2019

TIME: 9:00-10:00 AM

LOCATION: ROOM 160

Торіс	Presenter	Тіме
Call to Order Roll Call Declaration of Quorum Approval of June 5, 2019 Road/Bridge/Ferry Naming Committee Meeting Minutes	Mike Fox, Chair	9:00 AM
Review of Submitted Applications	Dom Ciaramitaro	9:05 AM
Dr Andrew A Best Bridge – 10 <sup>th</sup> Street Connector (SR 1598) Bridge over Dickinson Avenue (SR 1531), Pitt County, Division 2 (Taft)	Dom Ciaramitaro	9:10 AM
Dr Leo W Jenkins Highway – 10 <sup>th</sup> Street Connector (SR 1598) from US 13/ NC 11 to Evans Street (SR 1702), Pitt County, Division 2 (Taft)	Dom Ciaramitaro	9:15 AM
William M Sue Bridge – I-140 Bridge over US 74/76, Brunswick County, Division 3 (Alford)	Dom Ciaramitaro	9:20 AM
Senator James Speed – US 401 from Flat Rock Church Road (SR 1103) to Retail Way, Franklin County, Division 5 (Jordan)	Dom Ciaramitaro	9:25 AM
Lt George H Yarborough Highway – Section of Mt Harmony Church Road (SR 1721) from NC 158 to Allen Creek Road (SR 1730), Person County, Division 5 (Jordan)	Dom Ciaramitaro	9:30 AM
Ray Kelly Highway – NC 65 from Pannel Road (SR 2129) to County Home Road (SR 2371), Rockingham County, Rockingham County, Division 7 (Fox)	Dom Ciaramitaro	9:35 AM

Corporal Henry F Warner Bridge - NC 24/27 Bridge over Little River, Montgomery County, Division 8 (Molamphy)	Dom Ciaramitaro	9:40 AM
<b>Officer Mark A Swaney Bridge –</b> Griffith Street Bridge (SR 2158) over I-77, Mecklenburg County, Division 10 (Bowles)	Dom Ciaramitaro	9:45 AM
Jefferson Davis Highway (US 15 / US 1) Discussion	Dom Ciaramitaro, Kevin Lacy	9:50 AM
Adjourn	All	10:00 AM



## WORKFORCE COMMITTEE MEETING MINUTES

DATE: 02/06/2019 TIME	3:40 pm	LOCATION:	EIC
MEETING CALLED BY	Committee Chair Mike For	x opened the Workf	orce Committee meeting for business.
BOARD ATTENDEES	Board Members: Mike Fox, Mike Alford, Sam Bowles, Cullie Tarleton, Pat Molamphy, Hugh Overholt, Gus Tulloss, Jack Debnam.		

#### AGENDA TOPICS

1. CALL TO ORDER, ROLL CALL, ETHICS STATEMENT, DECLARATION OF QUORUM, APPROVAL OF MINUTES - CHAIRMAN MIKE FOX		
DISCUSSION SUMMARY	Chairman Fox called the Workforce Committee meeting to order, took roll call, read the ethics statement and declared a quorum based on all committee members present. Chairman Fox submitted the December minutes for approval. Mr. Tulloss made a motion to approve, Mr. Overholt seconded and the committee approved the minutes.	
ACTIONS TAKEN	The December minutes were approved.	

2. PILOT PROGRAM REPORT - BOBBY LEWIS P.E., CHIEF OPERATING OFFICER		
DISCUSSION SUMMARY	Mr. Lewis presented a copy of the "Pilot Program NCDOT Salary Adjustment and Retention Funds" report submitted to the General Assembly on Jan. 1, 2019. He reviewed highlights and key data points as well as discussed implementation timelines and next steps. In addition, Mr. Lewis provided updates on the DMV workforce study.	
ACTIONS TAKEN	No actions taken.	

3. RECRUITMENT UPDATE - BOBBY LEWIS P.E., CHIEF OPERATING OFFICER		
DISCUSSION SUMMARY	Mr. Lewis reviewed upcoming recruitment efforts including career fairs, expanding timelines on position postings and encouraging current employees to engage in recruitment.	
ACTIONS TAKEN	No actions taken.	



## WORKFORCE COMMITTEE MEETING MINUTES

4. Next Steps – Full Committee		
DISCUSSION SUMMARY	Discussion with full board concerning industry wide need for engineers and applicable operations and trades employees. Focus should be on overall workforce development, expanding engineering programs, meeting with community colleges	
ACTIONS TAKEN	No actions taken.	

5. ADJOURN - VICE COMMITTEE CHAIR MIKE ALFORD	
DISCUSSION SUMMARY Meeting adjourned at 3:40 pm.	
ACTIONS TAKEN	No actions taken.



## WORKFORCE COMMITTEE AGENDA

### BOARD OF TRANSPORTATION JUNE 26, 2019

**START TIME:** 10:30 a.m.

#### LOCATION: EIC

Торіс	Presenter	Тіме
Call to Order Roll Call Ethics Statement Declaration of Quorum Approval of February 6, 2019 minutes	Mike Fox, Chair	5 minutes
DMV Workforce Pilot Update and Recruitment and Retention Update	Bobby Lewis, P.E., COO	30 minutes
Next Steps	Mike Fox, Chair Bobby Lewis, P.E., COO All committee members	15 minutes
Adjourn	Mike Fox, Chair	

# SPORTAT RAN EPARTMEN INA

## RESOLUTION FOR HAROLD LEE FRANK

WHEREAS, the Davie County Board of Commissioners would like to recognize and honor the distinguished service and accomplishments of Harold Lee Frank; and

**WHEREAS,** Frank has given unselfishly of his time and had worked diligently to advance the well-being of his community and country; and

WHEREAS, Frank has garnered many accolades during his long history of private life and military service; and

**WHEREAS,** Frank is the last living WWII prisoner of war residing in Davie County following his capture and nine months imprisonment in a German prisoner-of-war camp; and

**WHEREAS,** Frank has been awarded a Purple Heart, Bronze Star, Legion of Merit and has been named a knight in the National Order of the Legion of Honor by the president of the French Republic; and

**WHEREAS,** Frank has given tirelessly to his local community by assisting in the founding of the Cornatzer-Dulin Volunteer Fire Department in 1955 and serving as its Chief on multiple occasions; and

**WHEREAS,** Frank was instrumental in the construction of the Cornatzer United Methodist church where he attended for more than 70 years and served in numerous leadership roles; and

**WHEREAS,** Frank was presented the Order of the Long Leaf Pine by Representative Julia Howard for his service to the State of North Carolina; and

**WHEREAS,** the Davie County Board of Commissioners unanimously request that the North Carolina Department of Transportation consider naming a portion of U.S. 64 East through Davie County to honor Harold Lee Frank.

#### NOW, THEREFORE, BE IT RESOLVED:

That the North Carolina Board of Transportation names a portion of U.S. 64 from N.C. 801 to Yadkin River Bridge in Davie County as the *Harold Lee Frank Highway*.

That appropriate signs will be erected at a suitable time.

Adopted this the 27<sup>th</sup> day of June 2019 by the North Carolina Board of Transportation.

muchant S. 7

Chairman

ecretary of Transportation