



Statewide Locally Coordinated Plan | FY 2025-2029

Virtual Public Workshop September 13, 2023

Meeting Agenda



- Introductions and Housekeeping
- Project Overview
- Socioeconomic Data and Existing Services Review
- Engagement
- Questions





Housekeeping





• Please keep your microphone muted throughout the session.



• Please turn off your cameras.



• If you have questions, please submit them in the Q&A box at any time. We'll answer them at the end of the session.



• We'll be polling throughout the session.







• How do you interact with transit?





Project Overview



What is a Locally Coordinated Plan?



- Enhancing Mobility of Seniors & Individuals with Disabilities
- Comprehensive planning and coordinated process to identify and select projects eligible for Federal § 5310 funding
- Recipients:
 - Transportation planning agencies, public and private transportation providers, non-profit transportation providers, human services providers (administer health, employment or other support programs), & other government agencies that administer social service programs
- North Carolina rural areas only (Urban areas conduct their own LCP)



Study Area | LCP Areas



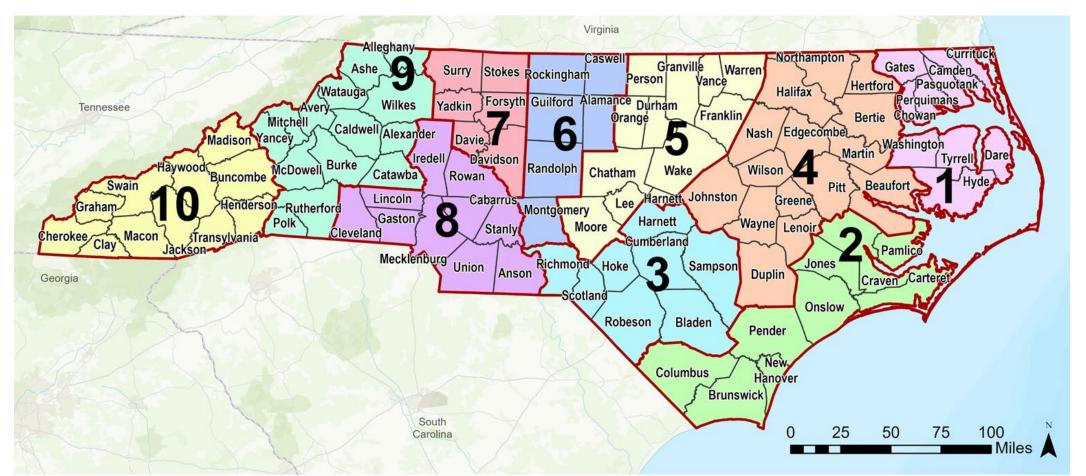




Image Description: A map that shows the state of North Carolina. The State was divided into 10 distinct geographies to help organize and assist the planning process. The analysis and recommendations will be specific to the 10 geographical areas shown on this map.

LCP | Required Elements





- Assessment of available services that identifies current transportation providers
- Assessment of transportation needs for seniors and individuals with disabilities



 Strategies, activities, and/or projects that address the gaps between current services and needs as well as opportunities to achieve efficiencies in service delivery



 Priorities for implementation based on resources, time, and feasibility for implementing specific strategies and/or activities

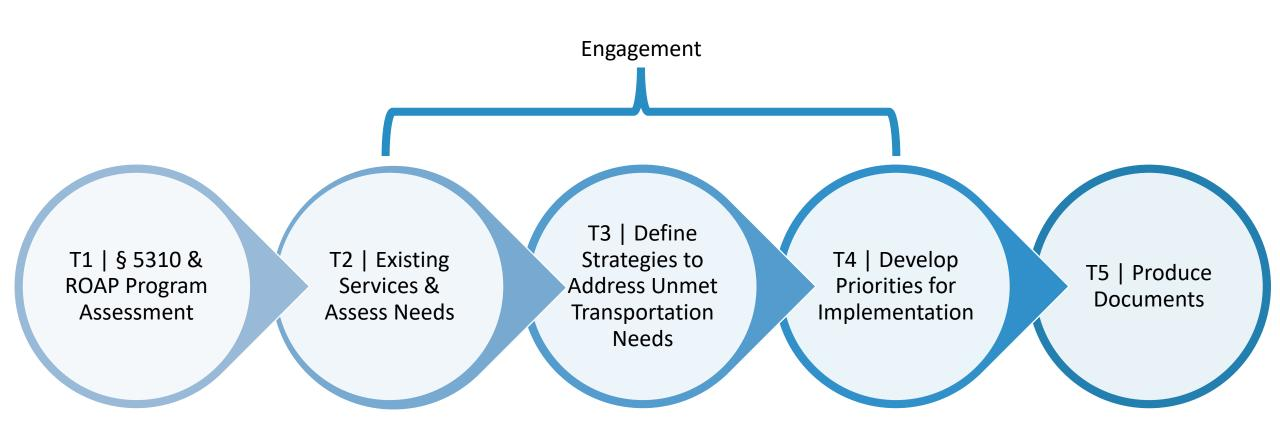


Requires participation by the public (older adults & persons with disabilities)



LCP Process







§ 5310 Funding



- Enhanced Mobility of Seniors & Individuals with Disabilities
- Formula funding based on proportion of population in these two groups in each state
- NCDOT distributes funding to small urban and rural areas
- NCDOT has flexibility in how projects are chosen, but process must be clearly defined



Example Projects



- Buses and vans
- Wheelchair lifts, ramps, and securement devices
- Scheduling systems
- Travel training
- Building an accessible path to a bus stop
- Improving signage or way-finding technology
- Acquisition of transportation services under a contract, lease, or other arrangement





- State formula funding program
- Recipients:
 - County governments or regional public transportation authorities
- LCP serves planning requirement for ROAP



ROAP Funding Streams



Elderly & Disabled Transportation Assistance Program (EDTAP)

 Serves older adults and individuals with disabilities Employment & Transportation Assistance Program (EMPL)

 Serves individuals traveling to work and transportation disadvantaged

Rural General Public (RGP) Program

 Serves individuals traveling within rural areas



What are the differences between § 5310 and ROAP?



§ 5310 Funding

- Federal funding
- All systems eligible
- 55% must support capital projects
- 50% local match needed for operating
- 20% local match needed for capital
- Supports mobility for seniors and individuals with disabilities
- Supports agency operations
- Local match required (for RGP)

• State funding

ROAP Funding

- Only North Carolina counties & agencies are eligible
- Local match not needed for EDTAP and EMPL
- Local match required for RPG
- Subject to State budget



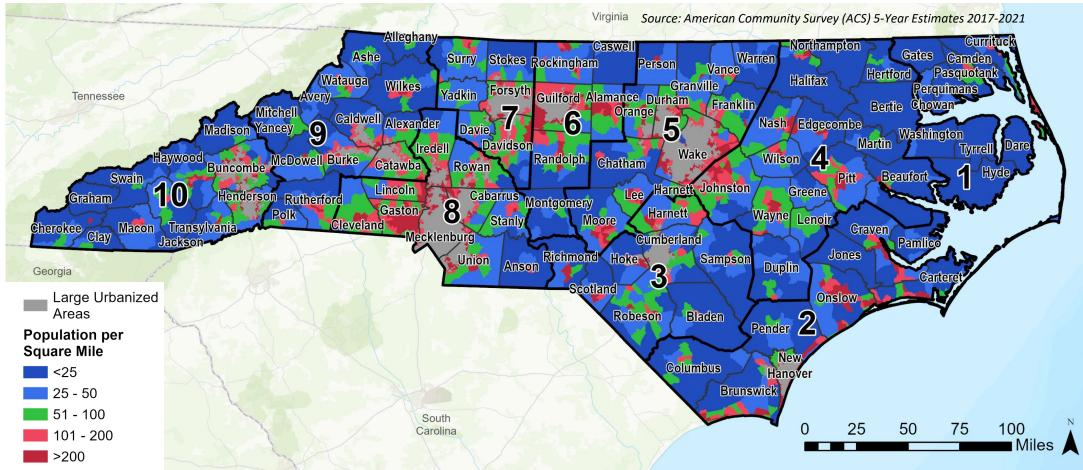


Socioeconomic Data and Existing Services Review



Population Density





benesch

Image Description: This map shows population per square mile. The blues, which show lower population density, are found clustered near the east part of the state. In northeastern areas such as

Bertie, Halifax, Washington, Tyrrell, Hyde, Gates, and Dare counties. In the southeast, the lower population density areas are found in Craven, Jones, Sampson, Bladen, and Columbus counties. Other areas with lower population density are also found in west North Carolina in Alleghany, Wilkes, Ashe, Caldwell, Madison, Swain, Graham, and Cherokee counties. Higher population densities, shown in the reds, are found adjacent to large urbanized areas with more than 200,000 people. These areas are mainly clustered in central North Carolina.

Older Adults



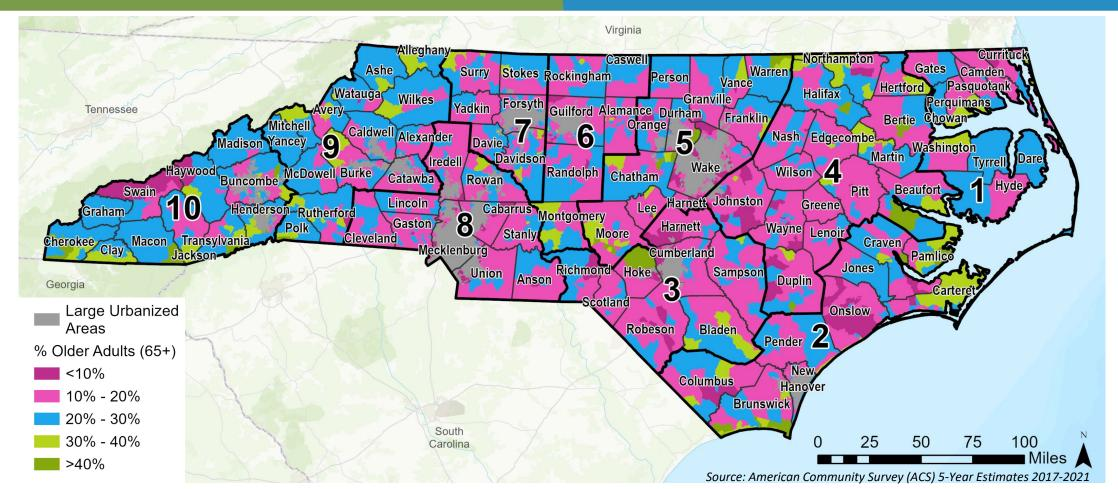




Image Description: This map shows the proportion of older adults throughout North Carolina. Higher concentrations, defined as more than 30 percent, are found near the coast in Beaufort, Pamlico, Carteret, and Brunswick counties. There are pockets of very high concentrations, areas with more than 50% of older adults, in the central part of the state in Hoke County. Clusters of older adults are also observed in the western portion of North Carolina with the majority of counties containing areas where at least one in five adults are older than 65.

Individuals with Disabilities



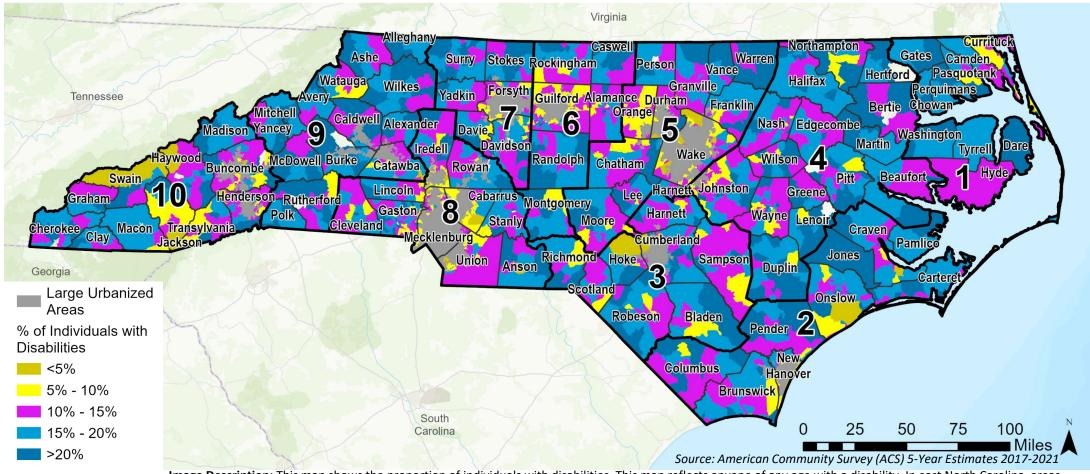
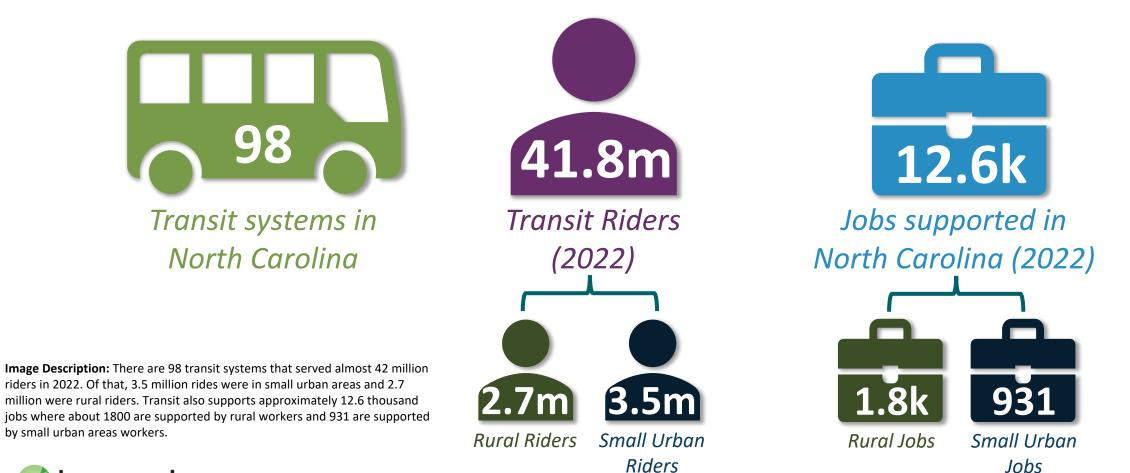




Image Description: This map shows the proportion of individuals with disabilities. This map reflects anyone of any age with a disability. In east North Carolina, areas that have 1 in 4 people with a disability are near the coast in Gates, Hertford, Bertie, Dare, Craven, Jones, and Pender counties. In the western portion of North Carolina, Ashe, Wilkes, Burke, and Rutherford counties have pockets with high concentration of individuals with disabilities. Most of the central part of the state has areas that range from 11 to 20 percent of individuals with disabilities.

Existing Services











• How often do you use transit?







• What is your top trip purpose?








• Do private on-demand services (Uber/Lyft) exist in your community?



Engagement Activities

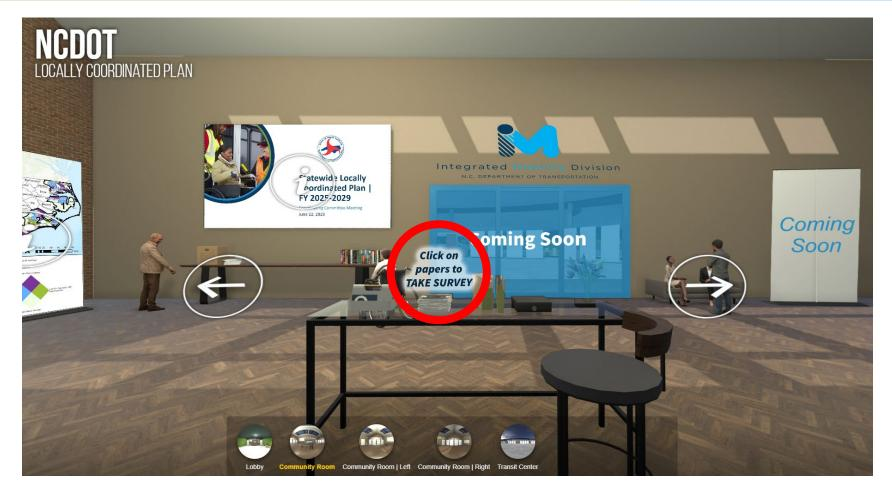






Engagement Activities





Visit and Take the Survey!









• How did you hear about the virtual workshop?







• Have you visited our Virtual Room?







• Have you taken our survey?

Scan here to take the survey!





- Survey ends September 28th!
- Additional public workshops: Sept 13 at 10 am & 6 pm
- Check back in with the virtual room for updates!
- Draft Plan: Winter/Spring 2024

Task	2023	2023								
	Apr	May	Jun	July	Aug	Sep	Oct	Nov	Dec	Jan
Demographic & Existing Services Assessments										
Public Involvement										
Strategy Prioritization and Implementation										
Statewide LCP Report										_







benesch

Public Workshop



Questions?







Thank you!

John Vine-Hodge javinehodge@ncdot.gov

Hart Evans jhevans1@ncdot.gov