* * Fifty Years of STIP • Since 1973 * *




STATE TRANSPORTATION IMPROVEMENT PROGRAM (STIP) Current STIP

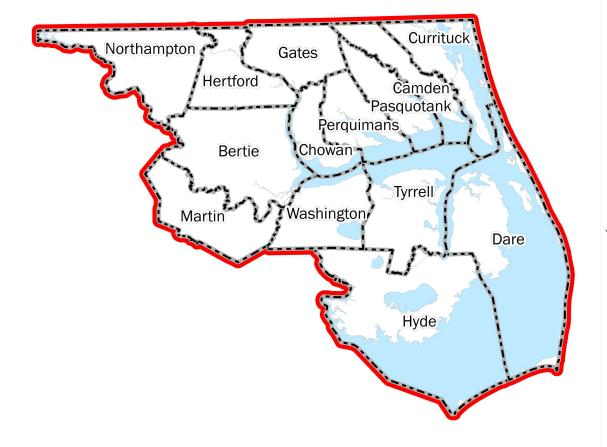


2024 - 2033

NORTH CAROLINA DEPARTMENT OF TRANSPORTATION



Transportation Program





Division 1

Perquimans

Washington

Tyrrell

Bertie

Camden

Chowan

Northampton

Pasquotank

Currituck Dare Gates Hertford Hyde Martin

			BASIC PROJECT INFORMATION	N										FISC	AL YEAR PROJECT PHA	SE SCHEDULED TO S	TART				
COUNTY(S)	ROUTE/CITY	RESPONSIBLE AGENCY	DESCRIPTION	LENGTH (MILES)	MODE	FUNDING PROGRAM	DIVISION(S)	MPOs/RPOs	PROJECT ID	STI CATEGORY FUNDED	FUNDING SOURCE (SEE FUNDING SOURCES TAB FOR MORE INFO)	RIGHT-OF-WAY PROJECTED SCHEDULE	TOTAL REMAINING FUNDS NEEDED FOR RIGHT-OF-WAY	UTILITIES PROJECTED SCHEDULE	TOTAL REMAINING FUNDS NEEDED FOR UTILITIES	CONSTRUCTION PROJECTED SCHEDULE	TOTAL REMAINING FUNDS NEEDED FOR CONSTRUCTION	PROJECTED SCHEDULE FOR OTHER ACTIVITIES	TOTAL REMAINING FUNDS FOR OTHER ACTIVITIES	TOTAL REMAINING FUNDS NEEDED	COMMENT
HERTFORD	TRI-COUNTY AIRPORT (ASJ)	TRI-COUNTY AIRPORT (ASJ)	RUNWAY EXTENSION.		Aviation	STI (Prioritization)	1	Peanut Belt RPO	AV-5778	Division 1	Т					FUNDED FOR PRELIMINARY ENGINEERING ONLY	\$1,700,000			\$1,700,000	
MARTIN	MARTIN COUNTY AIRPORT (MCZ)	MARTIN COUNTY AIRPORT (MCZ)	CONSTRUCT TAXILANES AND APRON.		Aviation	STI (Prioritization)	1	Mid-East RPO	AV-5788	Division 1	Т					2023	\$1,250,000			\$1,250,000	UNDER CONSTRUCTION.
HYDE	HYDE COUNTY AIRPORT (7W6)	HYDE COUNTY AIRPORT (7W6)	EXTEND RUNWAY TO 5000 FEET.		Aviation	STI (Prioritization)	1	Albemarle RPO	AV-5812	Division 1	Т					2023	\$1,800,000			\$1,800,000	UNDER CONSTRUCTION.
HERTFORD	TRI-COUNTY AIRPORT (ASJ)	TRI-COUNTY AIRPORT	CONSTRUCT ACCESS ROAD TO T-HANGARS.		Aviation	STI (Prioritization)	1	Peanut Belt RPO	AV-5878	Not Funded	Т	NOT FUNDED		NOT FUNDED		NOT FUNDED	\$2,200,000	NOT FUNDED		\$2,200,000	
PASQUOTANK	ELIZABETH CITY	,,	WEEKSVILLE ROAD ACCESSIBILITY AND CONNECTIVITY PLAN.	3.6	Bike & Ped	Locally Selected	1	Albemarle RPO	BO-2420	Exempt	DP							2024	\$2,000,000	\$2,000,000	'DP' FUNDS REPRESENT FEDERAL RAISE GRANT FUNDS.
BERTIE, MARTIN, CAMDEN, CHOWAN CURRITUCK, DARE, GATES, HERTFORD, HYDE, NORTHAMPTON, PASQUOTANK, PERQUIMANS, TYRRELL, WASHINGTON	VARIOUS	NCDOT	DIVISION 1 PROGRAM TO UPGRADE INTERSECTIONS TO COMPLY WITH THE AMERICANS WITH DISABILITIES ACT (ADA) USING TRANSPORTATION ALTERNATIVES (TA) FUNDS.		Bike & Ped	Other	1	Albemarle RPO, Peanut Belt RPO, Mid-East RPO	BO-2401	Division 1	TA, TALTS	2024	\$250,000	2024	\$250,000	2024	\$5,000,000	2024	\$500,000	\$6,000,000	
BERTIE, MARTIN, CAMDEN, CHOWAN CURRITUCK, DARE, GATES, HERTFORD, HYDE, NORTHAMPTON, PASQUOTANK, PERQUIMANS, TYRRELL, WASHINGTON	VARIOUS	NCDOT	DIVISION 1 PROGRAM TO UPGRADE INTERSECTIONS TO COMPLY WITH THE AMERICANS WITH DISABILITIES ACT (ADA) USING TRANSPORTATION ALTERNATIVES (TA) FUNDS.		Bike & Ped	Other	1	Albemarle RPO, Peanut Belt RPO, Mid-East RPO	R-5781	Division 1	S, TA					2020	\$3,600,000			\$3,600,000	UNDER CONSTRUCTION. "S" FUNDS REFLECT STATE HIGHWAY FUNDS.
DARE	US 158	NCDOT	CYPRESS KNEE LANE TO JEJAC STREET IN KITTY HAWK. CONSTRUCT SIDEWALK ON WEST SIDE.	3.87	Bike & Ped	STI (Prioritization)	1	Albemarle RPO	EB-5848	Division 1	L, TA5T50					2025	\$1,280,000	2024	\$100,000	\$1,380,000	
MARTIN	EAST MAIN STREET	WILLIAMSTON	BOULEVARD STREET TO RIVER ROAD IN WILLIAMSTON. INSTALL SIDEWALKS AND CURB RAMPS.	0.33	Bike & Ped	STI (Prioritization)	1	Mid-East RPO	EB-5979	Division 1	L, TAANY					2027	\$90,000	2025	\$10,000	\$100,000	
DARE, HYDE	NC 12	NCDOT	HATTERAS AND OCRACOKE ISLAND FERRY RAMP AND DOCK IMPROVEMENTS.		Ferry	Federal Lands Access Program	1	Albemarle RPO	FF-0001	Exempt	FLAP					2026	\$2,430,000	2023	\$1,070,000	\$3,500,000	FLAP PROJECT NC 62. AWARDED \$3.5M.
DARE, HYDE	NC 12	NCDOT	HATTERAS FERRY DOCK IN DARE COUNTY TO OCRACOKE FERRY DOCKS IN HYDE COUNTY. CONSTRUCT TWO PASSENGER FERRIES TO BE USED ALONG NEW ROUTE. IMPLEMENT TRANSIT SYSTEM TO AID PASSENGERS ON OCRACOKE ISLAND.		Ferry	Other	1	Albemarie RPO	F-5702	Division 1											OTHER FUNDS ARE FROM STATE APPROPRIATION 7355.
DARE	NC 12	NCDOT	HATTERAS PARKING LOT IMPROVEMENTS AND CONNECTIVITY MEASURES, HATTERAS LOADING FACILITY	Y	Ferry	Other	1	Albemarle RPO	F-5702A	Division 1											COMPLETED. WORK ACCOMPLISHED UNDER F-5702B.
HYDE	NC 12	NCDOT	OCRACOKE PEDESTRIAN WAITING AND ACCESS ACCOMMODATIONS		Ferry	Other	1	Albemarle RPO	F-5702B	Division 1											COMPLETED.
DARE, HYDE	NC 12	NCDOT	CONSTRUCT TWO PASSENGER FERRIES		Ferry	Other	1	Albemarle RPO	F-5702C	Division 1											UNDER CONSTRUCTION.
DARE, HALIFAX	NC 12	NCDOT	HATTERAS AND OCRACOKE DOCK IMPROVEMENTS		Ferry	Other	1, 4	Albemarle RPO	F-5702E	Division 1, 4											COMPLETED. WORK ACCOMPLISHED UNDER F-5702B.
DARE, HYDE	NC 12	NCDOT	CONSTRUCT RIVER CLASS FERRY.		Ferry	STI (Prioritization)	1	Albemarle RPO	F-5700	Division 1											COMPLETE
BEAUFORT, BERTIE, BRUNSWICK, CARTERET, CHOWAI CRAVEN, CURRITUC DARE, DUPLIN, HYDI NEW HANOVER, ONSLOW, PAMLICO, PERQUIMANS, TYPRELL, WASHINGTON, CAMDEN, GATES, GREENE, HERTFORD JONES, LENOIR, MARTIN, NORTHAMPTON, PASQUOTANK, PENDER, PITT, SAMPSON	K, E, VARIOUS	NCDOT	REPLACEMENT VESSEL (SUPPORT FLEET) FOR TUGS AND BARGES		Ferry	STI (Prioritization)	1, 2, 3	Jacksonville Urban Area MPO, Albemarle RPO, Cape Fear RPO, Wilmington Urban Area MPO, Eastern Carolina RPO, Grand Strand Area Transportation Study, Greenville Urban Area MPO, Mid- Carolina RPO, Mid-East RPO, New Bern Area MPO, Peanut Belt RPO	F-5703	Division 1, 2, 3											

			BASIC PROJECT INFORMATION											FISC	AL YEAR PROJECT PHA	ASE SCHEDULED TO S	START				
COUNTY(S)	ROUTE/CITY	RESPONSIBLE AGENCY	DESCRIPTION	LENGTH (MILES)	MODE	FUNDING PROGRAM	DIVISION(S)	MPOs/RPOs	PROJECT ID	STI CATEGORY FUNDED	FUNDING SOURCE (SEE FUNDING SOURCES TAB FOR MORE INFO)	RIGHT-OF-WAY PROJECTED SCHEDULE	TOTAL REMAINING FUNDS NEEDED FOR RIGHT-OF-WAY	UTILITIES PROJECTED SCHEDULE	TOTAL REMAINING FUNDS NEEDED FOR UTILITIES	CONSTRUCTION PROJECTED SCHEDULE	TOTAL REMAINING FUNDS NEEDED FOR CONSTRUCTION	PROJECTED SCHEDULE FOR OTHER ACTIVITIES	TOTAL REMAINING FUNDS FOR OTHER ACTIVITIES	TOTAL REMAINING FUNDS NEEDED	COMMENT
BEAUFORT, BERTIE, BRUNSWICK, CARTERET, CHOWAN CRAVEN, CURRITUCH DARE, DUPLIN, HYDE NEW HANOVER, ONSLOW, PAMILICO, PERQUIMANS, TYRRELL, WASHINGTON, CAMDEN, GATES, GREENE, HERTFORD, JONES, LENOIR, MARTIN, NORTHAMPTON, PASQUOTANK, PENDER, PITT, SAMPSON	5,	NCDOT	Z-DRIVE TOWING AND PUSHING TUG		Ferry	STI (Prioritization)	1, 2, 3	Albemarle RPO, Cape Fear RPO, Down East RPO, Wilmington Urban Area MPO, Eastern Carolina RPO, Grand Strand Area Transportation Study, Greenville Urban Area MPO, Jacksonville Urban Area MPO, Mid-Carolina RPO, Mid-East RPO, New Bern Area MPO, Peanut Belt RP	F-5703A	Division 1, 2, 3	т					2019	\$3,250,000			\$3,250,000	COMPLETED.
BEAUFORT, BERTIE, BRUNSWICK, CARTERET, CHOWAN CRAVEN, CURRITUCH DARE, DUPLIN, HYDE NEW HANOVER, ONSLOW, PAMLICO, PERQUIMANS, TYRRELL, WASHINGTON, CAMDEN, GATES, GREENE, HERTFORD, JONES, LENOIR, MARTIN, NORTHAMPTON, PASQUOTANK, PENDER, PITT, SAMPSON	5	NCDOT	TWO SUPPORT/ANCHOR TUGS, ONE SUPPORT TUG, THREE BARGES		Ferry	STI (Prioritization)	1, 2, 3	Albemarle RPO, Cape Fear RPO, Down East RPO, Wilmington Urban Area MPO, Eastern Carolina RPO, Grand Strand Area Transportation Study, Greenville Urban Area MPO, Jacksonville Urban Area MPO, Mid- Carolina RPO, Mid-East RPO, New Bern Area MPO, Peanut Belt RP	F-5703B	Division 1, 2, 3	т					2019	\$2,100,000			\$2,100,000	COMPLETED.
CARTERET, HYDE	NC 12	NCDOT	CEDAR ISLAND - OCRACOKE FERRY. REPLACE M/V SILVER		Ferry	STI (Prioritization)	1, 2	Albemarle RPO, Down East RPO	F-5704	Division 1, 2	FBP, T					2025	\$25,600,000	2024	\$1,437,000	\$27,037,000	
DARE, HYDE	HATTERAS - SOUTH DOCK	NCDOT	LAKE SOUND CLASS FERRY CONSTRUCT PASSENGER FERRY.		Ferry	STI (Prioritization)	1	Albemarle RPO	F-5706	Not Funded	T	NOT FUNDED		NOT FUNDED		NOT FUNDED	\$6,500,000	NOT FUNDED		\$6,500,000	
MARTIN	SR 1142 (PRISON CAMP ROAD)	NCDOT	REPLACE BRIDGE 570053 OVER COLLIE SWAMP.	0.25		Bridges	1	Mid-East RPO	B-5503	Division 1											COMPLETED. COMPLETED. BUILD NC BOND FUNDING:
PERQUIMANS	SR 1338 (WYNNE FORK ROAD)	NCDOT	REPLACE BRIDGE 710011 OVER RACOON CREEK. REPLACE BRIDGE 270008 OVER CANAL OF PAMLICO	0.25	Highway	Bridges	1	Albemarle RPO	B-5606	Division 1	Т					2021	\$1,545,000			\$1,545,000	\$1,200,000 FOR CON PAYBACK 2021 - 2035 (FY 2021 / YRS 2&3 SALE).
DARE	NC 12	NCDOT	SOUND IN HATTERAS	0.25	Highway	Bridges	1	Albemarle RPO	B-5610	Region A	BGLT5, NHPB	2021	\$520,000	2021	\$460,000	2024	\$4,800,000			\$5,780,000	RIGHT-OF-WAY IN PROGRESS.
CURRITUCK	US 158	NCDOT	REHABILITATE BRIDGE 260016 OVER CURRITUCK SOUND.	3.16	Highway	Bridges	1	Albemarle RPO	B-5937	Statewide Mobility											COMPLETED.
TYRRELL	US 64	NCDOT	REPLACE BRIDGE 880007 OVER ALLIGATOR RIVER.	4	Highway	Bridges	1	Albemarle RPO	HB-0001	Statewide Mobility	BFP, DP, HFB, T	2023	\$590,000	2023	\$500,000	2024	\$270,600,000			\$271,690,000	RIGHT-OF-WAY IN PROGRESS. DP FUNDS REPRESENT FEDERAL MEGA GRANT FUNDS.
WASHINGTON	NC 32	NCDOT	PRESERVATION OF BRIDGE 930015 ON NC 32 OVER ALBEMARLE SOUND.	3.5	Highway	Bridges	1	Albemarle RPO	HB-0016	Region A	BFP					2027	\$50,000,000			\$50,000,000	
DARE	US 64	NCDOT	PRESERVATION OF BRIDGE 270009 ON US 64 IN MANNS HARBOR.	2.85	Highway	Bridges	1	Albemarle RPO	HB-0017	Region A	BFP					2022	\$38,823,000			\$38,823,000	UNDER CONSTRUCTION.
BERTIE	US 13 / US 17	NCDOT	OVER ROANOKE RIVER OVERFLOW IN BERTIE COUNTY. REPAIR BRIDGES 070155, 070156, 070158, AND 070159.	1	Highway	Bridges	1	Peanut Belt RPO	HB-0070	Statewide Mobility	BFP					2025	\$5,000,000			\$5,000,000	
CURRITUCK	NC 615 (MARSH CAUSEWAY)	NCDOT	HQ/ VC ENTRACE ROAD TO WEST OF KNOTTS ISLAND ROAD. IMPROVE CORRIDOR AT VARIOUS LOCATIONS.	3.89	Highway	Federal Lands Access Program	1	Albemarle RPO	HF-0008	Exempt	FLAP					2025	\$650,000	2023	\$50,000	\$700,000	FLAP PROJECT NC 71. AWARDED \$700K.
BERTIE	US 13 / US 17	NCDOT	SR 1154 (BUDS LANE) TO US 13 BUSINESS OVERPASS. REHABILITATE PAVEMENT	2.18	Highway	Interstate Maintenance	1	Peanut Belt RPO	HI-0024	Statewide Mobility	NHPIM					2029	\$2,200,000			\$2,200,000	
BERTIE	US 17	NCDOT	US 13 BUSINESS OVERPASS TO PAVEMENT JOINT NEAR US 17. REHABILITATE OPEN GRADE FRICTION COURSE	6.48	Highway	Interstate Maintenance	1	Peanut Belt RPO	HI-0025	Statewide Mobility	NHPIM					2029	\$2,000,000			\$2,000,000	
			PAVEMENT. BRIDGES 710014 AND 710080 OVER PERQUIMANS RIVER							Statewide											
PERQUIMANS	US 17	NCDOT	TO SR 1304 (CARTWRIGHT SWAMP ROAD). REHABILITATE PAVEMENT.		Highway	Interstate Maintenance	1	Albemarle RPO	HI-0026	Mobility	NHPIM					2029	\$4,400,000			\$4,400,000	
PERQUIMANS	US 17	NCDOT	SR 1304 (CARTWRIGHT SWAMP ROAD) TO PASQUOTANK COUNTY LINE. REHABILITATE PAVEMENT.	4.17	Highway	Interstate Maintenance	1	Albemarle RPO	HI-0027	Statewide Mobility	NHPIM					2030	\$4,200,000			\$4,200,000	
PERQUIMANS	US 17	NCDOT	US 17 BUSINESS TO BRIDGES 710014 AND 710080 OVER PERQUIMANS RIVER. REHABILITATE PAVEMENT.	1.74	Highway	Interstate Maintenance	1	Albemarle RPO	HI-0028	Statewide Mobility	NHPIM					2030	\$2,000,000			\$2,000,000	
MARTIN	US 13/US 64 (FUTURE I-87)	NCDOT	EDGECOMBE COUNTY LINE TO US 13/17 AND US 64 INTERCHANGE. PAVEMENT REHABILITATION.	18.56	Highway	Interstate Maintenance	1	Mid-East RPO	I-6028	Statewide Mobility											"A" BREAK DELETED, WORK WAS COMPLETED WITH CONTRACT RESURFACING.
MARTIN	US 64 (FUTURE I-87)	NCDOT	US 64 ALTERNATE TO NC 125.	4.7	Highway	Interstate Maintenance	1	Mid-East RPO	I-6028B	Statewide Mobility	NHPIM					2020	\$6,073,000			\$6,073,000	COMPLETED.
MARTIN	US 64 (FUTURE I-87)	NCDOT	NC 125 TO US 13/17 AND US 64 INTERCHANGE.	4.11	Highway	Interstate Maintenance	1	Mid-East RPO	I-6028C	Statewide Mobility	NHPIM					2022	\$6,000,000			\$6,000,000	UNDER CONSTRUCTION.

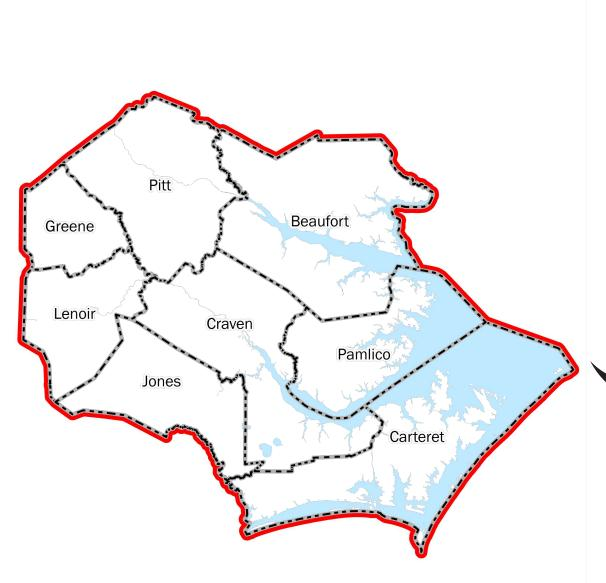
			BASIC PROJECT INFORMATION	N .		_		_					_	FISC	CAL YEAR PROJECT PHA	ASE SCHEDULED TO S	TART		_		
COUNTY(S)	ROUTE/CITY	RESPONSIBLE AGENCY	DESCRIPTION	LENGTH (MILES)	MODE	FUNDING PROGRAM	DIVISION(S)	MPOs/RPOs	PROJECT ID	STI CATEGORY FUNDED	FUNDING SOURCE (SEE FUNDING SOURCES TAB FOR MORE INFO)	RIGHT-OF-WAY PROJECTED SCHEDULE	TOTAL REMAINING FUNDS NEEDED FOR RIGHT-OF-WAY	UTILITIES PROJECTED SCHEDULE	TOTAL REMAINING FUNDS NEEDED FOR UTILITIES	CONSTRUCTION PROJECTED SCHEDULE	TOTAL REMAINING FUNDS NEEDED FOR CONSTRUCTION	PROJECTED SCHEDULE FOR OTHER ACTIVITIES	TOTAL REMAINING FUNDS FOR OTHER ACTIVITIES	TOTAL REMAINING FUNDS NEEDED	COMMENT
PASQUOTANK	US 17 (FUTURE I-87)	NCDOT	PERQUIMANS COUNTY LINE TO NORTH END OF US 17 (ELIZABETH CITY) BYPASS. PAVEMENT REHABILITATION.	10.29	Highway	Interstate Maintenance	1	Albemarle RPO	I-6029	Statewide Mobility	NHP, NHPIM, S(M)					2020	\$11,886,000			\$11,886,000	COMPLETED. GARVEE BOND FUNDING: \$3,203,797 FOR CONSTRUCTION, PAYBACK FY 2020 - 2034.
MARTIN, EDGECOMBE, WASHINGTON, DARE, TYRRELL, NASH	US 64	NCDOT	BROADBAND AND ITS INSTALLATION FROM I-95 INTERCHANGE TO NC 12.	145.54	Highway	Other	1, 4	Albemarle RPO, Mid-East RPO, Upper Coastal Plain RPO, Rocky Mount Urban Area MPO	НВ-0001А	Statewide Mobility	DP, HSIP, T					2026	\$26,500,000			\$26,500,000	
ROBESON, CUMBERLAND, JOHNSTON, NASH, HALIFAX, WILSON, HARNETT, NORTHAMPTON	I-95	NCDOT	INSTALL BROADBAND FIBER ALONG 1-95 FROM SOUTH CAROLINA LINE TO VIRGINIA STATE LINE.	181.34	Highway	Other	1, 4, 6	Upper Coastal Plain RPO, Lumber River RPO, Peanut Belt RPO, Fayetteville Area MPO, Mid- Carolina RPO, Rocky Mount Urban Area MPO	I-5986C	Statewide Mobility	DP, T					2021	\$34,667,000			\$34,667,000	UNDER CONSTRUCTION. LETTING COMBINED WITH R-5777D, HO-0002A, HO-0002B, AND HO-0002C. DP FUNDS REPRESENT FEDERAL INFRA GRANT FUNDS.
DARE	VARIOUS	NCDOT	DEPLOYMENT OF AUTOMATED SHUTTLE AT WRIGHT BROTHERS NATIONAL MEMORIAL.		Highway	Other	1	Albemarle RPO	R-5753A	Exempt	FLTP							2021	\$95,000	\$95,000	
DARE	NC 12	NCDOT	REPLACE BRIDGE 270011 (HERBERT C. BONNER BRIDGE) OVER OREGON INLET AND NC 12 IMPROVEMENTS.	2.7	Highway	Pre-STI (Historic)	1	Albemarle RPO	B-2500	Pre-STI (Transition)											
DARE	NC 12	NCDOT	PHASE II, SHORT-TERM IMPROVEMENTS AT PEA ISLAND.		Highway	Pre-STI (Historic)	1	Albemarle RPO	B-2500AB	Pre-STI											COMPLETED.
PERQUIMANS	US 17 BUSINESS/ NC 37	NCDOT	FROM SOUTH OF PERQUIMANS RIVER BRIDGE TO NORTH OF NC 37. REPLACE BRIDGE 710008.	0.82	Highway	Pre-STI (Historic)	1	Albemarle RPO	R-4467	(Transition) Region A	Т					2019	\$65,512,000	2021	\$2,415,000	\$67,927,000	UNDER CONSTRUCTION. DESIGN BUILD PROJECT. BUILD NC BOND FUNDING:
BERTIE, MARTIN, CAMDEN, CHOWAN, CURRITUCK, DARE, GATES, HERTFORD, HYDE, NORTHAMPTON, PASQUOTANK, PERQUIMANS, TYRRELL, WASHINGTON	VARIOUS	NCDOT	SAFETY IMPROVEMENTS AT VARIOUS LOCATIONS IN DIVISION 1.		Highway	Safety	1	Albemarle RPO, Peanut Belt RPO, Mid-East RPO	HS-2001												
CURRITUCK	US 158	NCDOT	CONSTRUCT ROUNDABOUT AT US 158 AND SR 1147 (INDIANTOWN ROAD).	0.5	Highway	Safety	1	Albemarle RPO	HS-2001A	Region A	HSIP					2023	\$45,000			\$45,000	UNDER CONSTRUCTION.
MARTIN, BERTIE	US 13, US 17, NC 171	NCDOT	UPGRADE CURVE WARNING SIGNS AT VARIOUS LOCATIONS.		Highway	Safety	1	Mid-East RPO, Peanut Belt RPO	HS-2001B	Region A	HSIP					2023	\$35,000			\$35,000	UNDER CONSTRUCTION.
PASQUOTANK	SR 1354 (MILLPOND ROAD)	NCDOT	SR 1354 (MILLPOND ROAD) BETWEEN US 158 AND SR 1001 (TURNPIKE ROAD). UPGRADE PAVEMENT MARKINGS.	4.42	Highway	Safety	1	Albemarle RPO	HS-2001C	Division 1	HSIP					2024	\$40,000			\$40,000	
PASQUOTANK, CAMDEN, PERQUIMANS	VARIOUS	NCDOT	UPGRADE WARNING SIGNS AT CURVES AT VARIOUS LOCATIONS.		Highway	Safety	1	Albemarle RPO	HS-2001D	Division 1	HSIP					2023	\$41,000			\$41,000	UNDER CONSTRUCTION.
BERTIE, CURRITUCK	VARIOUS	NCDOT	UPGRADE WARNING SIGNS AT CURVES AT VARIOUS LOCATIONS.		Highway	Safety	1	Peanut Belt RPO, Albemarle RPO	HS-2001E	Division 1	HSIP					2023	\$12,000			\$12,000	UNDER CONSTRUCTION.
CURRITUCK	US 158	NCDOT	CONSTRUCT U-TURN BULB OUTS AND MODIFY MEDIAN AT INTERSECTION OF US 158 AND EDGEWATER ROAD.	0.36	Highway	Safety	1	Albemarle RPO	HS-2001F	Region A	HSIP, T	2025	\$2,300,000	2025	\$800,000	2025	\$2,400,000			\$5,500,000	RIGHT-OF-WAY IN PROGRESS.
BERTIE, HERTFORD, GATES	US 13; NC 11 / SR 1212 (SHORTCUT ROAD)	NCDOT	SR 1302 (LEAN LUMBER COMPANY ROAD) IN BERTIE COUNTY TO 0.25 MILES NORTH OF SR 1418 (ARROW ROAD) IN HERTFORD COUNTY, AND SR 1212 (SHORTCUT ROAD) IN HERTFORD COUNTY TO US 158 IN GATES COUNTY; 450 FEET SOUTH OF SR 1130 (MODLIN ROAD) TO US 13.	22.2	Highway	Safety	1	Peanut Belt RPO, Albemarle RPO	HS-2001G	Statewide Mobility	HSIP					2024	\$895,000			\$895,000	
TYRRELL	US 64	NCDOT	FROM 0.85 MILES EAST OF SR 1326 (KEISER DRIVE) TO EASTERN INTERSECTION WITH SR 1229 (OLD HIGHWAY 64). INSTALL RUMBLE STRIPES.	5.19	Highway	Safety	1	Albemarie RPO	HS-2001H	Region A	HSIP					2024	\$250,000			\$250,000	
PASQUOTANK	NC 344	NCDOT	FROM SOUTH OF AIRPORT ENTRANCE TO SR 1100 (SAWMILL ROAD). INSTALL RUMBLE STRIPES AND PAVEMENT MARKERS.	3.72	Highway	Safety	1	Albemarle RPO	HS-2001I	Region A	HSIP					2024	\$160,000			\$160,000	
BERTIE, MARTIN, CAMDEN, CHOWAN, CURRITUCK, DARE, GATES, HERTFORD, HYDE, NORTHAMPTON, PASQUOTANK, PERQUIMANS, TYRRELL, WASHINGTON	VARIOUS	NCDOT	SAFETY IMPROVEMENTS AT VARIOUS LOCATIONS IN DIVISION 1.		Highway	Safety	1	Albemarle RPO, Peanut Belt RPO, Mid-East RPO	HS-2401												PROGRAMMED FOR PRELIMINARY ENGINEERING ONLY. INDIVIDUAL PROJECTS AND FUNDING TO BE REQUESTED IN THE FUTURE AS NEEDED.
	US 17	NCDOT	US 17 BUSINESS / NC 343 INTERSECTION. MODIFY THE MEDIAN OPENING AND INSTALL TRAFFIC SIGNAL.	0.5	Highway	Safety	1	Albemarie RPO	HS-2401A	Region A	HSIP					2025	\$1,086,000			\$1,086,000	
HERTFORD, CURRITUCK, MARTIN, DARE, GATES, BERTIE, NORTHAMPTON, CAMDEN	VARIOUS	NCDOT	PRIMARY ROUTES IN DIVISION 1. UPGRADE GUARDRAIL END UNITS.		Highway	Safety	1	Albemarle RPO, Peanut Belt RPO, Mid-Carolina RPO	HS-2401B	Region A	HSIP					2024	\$491,000			\$491,000	

			BASIC PROJECT INFORMATION	N .						_			FISC	CAL YEAR PROJECT PHA	SE SCHEDULED TO S	TART	_			
COUNTY(S)	ROUTE/CITY	RESPONSIBLE AGENCY	DESCRIPTION	LENGTH (MILES)	DDE FUNDING PROGRAM	division(s)	MPOs/RPOs	PROJECT ID	STI CATEGORY FUNDED	FUNDING SOURCE (SEE FUNDING SOURCES TAB FOR MORE INFO)	RIGHT-OF-WAY PROJECTED SCHEDULE	TOTAL REMAINING FUNDS NEEDED FOR RIGHT-OF-WAY	UTILITIES PROJECTED SCHEDULE	TOTAL REMAINING FUNDS NEEDED FOR UTILITIES	CONSTRUCTION PROJECTED SCHEDULE	TOTAL REMAINING FUNDS NEEDED FOR CONSTRUCTION	PROJECTED	TOTAL REMAINING FUNDS FOR OTHER ACTIVITIES	TOTAL REMAINING FUNDS NEEDED	COMMENT
BERTIE, MARTIN, CAMDEN, CHOWAN, CURRITUCK, DARE, GATES, HERTFORD, HYDE, NORTHAMPTON, PASQUOTANK, PERQUIMANS, TYRRELL, WASHINGTON	ARIOUS	NCDOT	DIVISION 1 RUMBLE STRIPS, GUARDRAIL, SAFETY AND LIGHTING IMPROVEMENTS AT SELECTED LOCATIONS.	Hīį	hway Safety	1	Albemarle RPO, Peanut Belt RPO, Mid-East RPO	W-5201												DIVISION PURCHASE ORDER CONTRACT (DPOC). IN PROGRESS.
BERTIE, MARTIN, CAMDEN, CHOWAN, CURRITUCK, DARE, GATES, HERTFORD, HYDE, NORTHAMPTON, PASQUOTANK, PERQUIMANS, TYRRELL, WASHINGTON	ARIOUS	NCDOT	SAFETY IMPROVEMENTS AT VARIOUS LOCATIONS IN DIVISION 1.	Hij	hway Safety	1	Albemarle RPO, Peanut Belt RPO, Mid-East RPO	W-5701												IN PROGRESS.
	R 1333 (WEST MAIN STREET XTENSION)	NCDOT	FROM 0.6 MILES NORTH OF SR 1338 (BEREA CHURCH ROAD) TO 0.2 MILES SOUTH OF SR 1338 (BEREA CHURCH ROAD). IMPROVE HORIZONTAL ALIGNMENT WITH VARIOUS CURVE IMPROVEMENTS.	0.8 Hi	hway Safety	1	Albemarle RPO	W-5701C	Division 1	HSIP	2024	\$170,000			2024	\$1,025,000)		\$1,195,000	RIGHT-OF-WAY IN PROGRESS.
BERTIE, CURRITUCK, CAMDEN, CHOWAN, DARE, GATES, HERTFORD, HYDE, MARTIN, NORTHAMPTON, PASQUOTANK, PERQUIMANS, TYRRELL, WASHINGTON	ARIOUS	NCDOT	SAFETY IMPROVEMENTS AT VARIOUS LOCATIONS.	Hīį	hway Safety	1	Albemarle RPO, Peanut Belt RPO, Mid-East RPO	W-5701DIV	Division 1	HSIP	2022	\$30,000			2020	\$375,000			\$405,000	
BERTIE, CURRITUCK, CAMDEN, CHOWAN, DARE, GATES, HERTFORD, HYDE, MARTIN, NORTHAMPTON, PASQUOTANK, PERQUIMANS, TYRRELL, WASHINGTON	ARIOUS	NCDOT	SAFETY IMPROVEMENTS AT VARIOUS LOCATIONS.	Hij	nway Safety	1	Albemarle RPO, Peanut Belt RPO, Mid-East RPO	W-5701REG	Region A	HSIP	2022	\$30,000			2020	\$375,000			\$405,000	
BERTIE, CURRITUCK, CAMDEN, CHOWAN, DARE, GATES, HERTFORD, HYDE, MARTIN, NORTHAMPTON, PASQUOTANK, PERQUIMANS, TYRRELL, WASHINGTON	ARIOUS	NCDOT	SAFETY IMPROVEMENTS AT VARIOUS LOCATIONS.	Híį	nway Safety	1	Albemarle RPO, Peanut Belt RPO, Mid-East RPO	W-5701SW	Statewide Mobility	HSIP	2022	\$40,000			2020	\$500,000			\$540,000	
BERTIE, MARTIN, CAMDEN, CHOWAN, CURRITUCK, DARE, GATES, HERTFORD, HYDE, NORTHAMPTON, PASQUOTANK, PERQUIMANS, TYRRELL, WASHINGTON	ARIOUS	NCDOT	SAFETY IMPROVEMENTS AT VARIOUS LOCATIONS IN DIVISION 1.	Hij	hway Safety	1	Albemarle RPO, Peanut Belt RPO, Mid-East RPO	W-5801												PROGRAMMED FOR PRELIMINARY ENGINEERING ONLY. INDIVIDUAL PROJECTS AND FUNDING TO BE REQUESTED IN THE FUTURE AS NEEDED.
BERTIE, MARTIN, CAMDEN, CHOWAN, CURRITUCK, DARE, GATES, HERTFORD, HYDE, NORTHAMPTON, PASQUOTANK, PERQUIMANS, TYRRELL, WASHINGTON	ARIOUS	NCDOT	SAFETY IMPROVEMENTS AT VARIOUS LOCATIONS.	Hij	hway Safety	1	Albemarle RPO, Peanut Belt RPO, Mid-East RPO	W-5801DIV	Division 1											

			BASIC PROJECT INFORMATION											FISC	AL YEAR PROJECT PHA	ASE SCHEDULED TO S	TART				
COUNTY(S)	ROUTE/CITY	RESPONSIBLE AGENCY	DESCRIPTION	LENGTH (MILES)	MODE	FUNDING PROGRAM	DIVISION(S)	MPOs/RPOs	PROJECT ID	STI CATEGORY FUNDED	FUNDING SOURCE (SEE FUNDING SOURCES TAB FOR MORE INFO)	RIGHT-OF-WAY PROJECTED SCHEDULE	TOTAL REMAINING FUNDS NEEDED FOR RIGHT-OF-WAY	UTILITIES PROJECTED SCHEDULE	TOTAL REMAINING FUNDS NEEDED FOR UTILITIES	CONSTRUCTION PROJECTED SCHEDULE	TOTAL REMAINING FUNDS NEEDED FOR CONSTRUCTION		TOTAL REMAINING FUNDS FOR OTHER ACTIVITIES	TOTAL REMAINING FUNDS NEEDED	COMMENT
BERTIE, MARTIN, CAMDEN, CHOWAN, CURRITUCK, DARE, GATES, HERTFORD, HYDE, NORTHAMPTON, PASQUOTANK, TYRRELL, WASHINGTON	VARIOUS	NCDOT	SAFETY IMPROVEMENTS AT VARIOUS LOCATIONS.		Highway	Safety	1	Albemarie RPO, Peanut Belt RPO, Mid-East RPO	W-5801REG	Region A											
BERTIE, MARTIN, CAMDEN, CHOWAN, CURRITUCK, DARE, GATES, HERTFORD, HYDE, NORTHAMPTON, PASQUOTANK, PERQUIMANS, TYPRELL, WASHINGTON	VARIOUS	NCDOT	SAFETY IMPROVEMENTS AT VARIOUS LOCATIONS.		Highway	Safety	1	Albemarie RPO, Peanut Belt RPO, Mid-East RPO	W-5801SW	Statewide Mobility											
MARTIN, BEAUFORT	US 17	NCDOT	WASHINGTON BYPASS NORTH OF NC 171 TO MULTI-LANES SOUTH OF	10.01	Highway	STI (Prioritization)	1, 2	Mid-East RPO	R-2511	Division 1, 2	Т	2019	\$10,471,000	2019	\$2,200,000	2022	\$99,343,000			\$112,014,000	UNDER CONSTRUCTION.
DARE	US 64	NCDOT	WILLIAMSTON. WIDEN TO FOUR LANES. EAST OF SR 1153 (OLD FERRY LANDING ROAD) TO US 264. WIDEN TO MULTI-LANES.	. 11.7	Highway	STI (Prioritization)	1	Albemarle RPO	R-2544												PROGRAMMED FOR PLANNING AND ENVIRONMENTAL STUDY ONLY.
DARE	US 64	NCDOT	EAST OF SR 1153 (OLD FERRY LANDING ROAD) TO WEST OF SR 1102 (EAST LAKE ROAD).		Highway	STI (Prioritization)	1	Albemarle RPO	R-2544A	Not Funded	Т	NOT FUNDED	\$1,175,000	NOT FUNDED	\$315,000	NOT FUNDED	\$14,700,000	NOT FUNDED		\$16,190,000	
DARE	US 64	NCDOT	WEST OF SR 1102 (EAST LAKE ROAD) TO EAST OF DARE COUNTY LANDFILL.		Highway	STI (Prioritization)	1	Albemarle RPO	R-2544B	Not Funded	Т	NOT FUNDED	\$1,350,000	NOT FUNDED	\$1,401,000	NOT FUNDED	\$23,300,000	NOT FUNDED		\$26,051,000	
TYRRELL, DARE	US 64 US 64	NCDOT NCDOT	EAST OF DARE COUNTY LANDFILL TO US 264. EAST OF COLUMBIA TO EAST OF THE ALLIGATOR RIVER. WIDEN TO MULTI-LANES.	15.9	Highway Highway	STI (Prioritization) STI (Prioritization)	1	Albemarle RPO Albemarle RPO	R-2544C R-2545	Not Funded	T	NOT FUNDED	\$300,000	NOT FUNDED	\$1,860,000	NOT FUNDED	\$46,200,000	NOT FUNDED		\$48,360,000	PROGRAMMED FOR PLANNING AND ENVIRONMENTAL STUDY ONLY.
TYRRELL	US 64	NCDOT	EAST OF COLUMBIA TO WEST OF SR 1229 (OLD US 64) AT ALLIGATOR RIVER.	7.9	Highway	STI (Prioritization)	1	Albemarle RPO	R-2545AA	Not Funded	Т	NOT FUNDED	\$1,825,000	NOT FUNDED	\$1,395,000	NOT FUNDED	\$24,800,000	NOT FUNDED		\$28,020,000	ENVIRONMENTAL STUDY ONLY.
TYRRELL	US 64	NCDOT	WEST OF SR 1229 (OLD US 64) AT ALLIGATOR RIVER TO WEST OF ALLIGATOR RIVER.	6.3	Highway	STI (Prioritization)	1	Albemarle RPO	R-2545AB	Not Funded	T	NOT FUNDED	\$2,025,000	NOT FUNDED	\$1,611,000	NOT FUNDED	\$72,500,000	NOT FUNDED		\$76,136,000	
DARE, TYRRELL	US 64	NCDOT	WEST OF ALLIGATOR RIVER TO EAST OF SR 1153 (OLD FERRY LANDING ROAD).	2.84	Highway	STI (Prioritization)	1	Albemarle RPO	R-2545B	Not Funded	Т	NOT FUNDED	\$3,175,000	NOT FUNDED	\$1,156,000	NOT FUNDED	\$503,100,000	NOT FUNDED		\$507,431,000	
CURRITUCK, CAMDEN	US 158 (SHORTCUT ROAD)	NCDOT	EAST OF NC 34 (SHAWBORO ROAD) AT BELCROSS IN CAMBEN COUNTY TO US 158/NC 168 (CARATOKE HIGHWAY) IN CURRITUCK COUNTY. WIDEN TO MULTI-LANES.	10.26	Highway	STI (Prioritization)	1	Albemarle RPO	R-2574	Region A	Т	FUNDED FOR PRELIMINARY ENGINEERING ONLY	\$24,151,000	FUNDED FOR PRELIMINARY ENGINEERING ONLY	\$5,176,000	FUNDED FOR PRELIMINARY ENGINEERING ONLY	\$76,201,000			\$105,528,000	
CURRITUCK	NEW ROUTE	NCDOT	MID-CURRITUCK BRIDGE, COINJOCK TO COROLLA. NEW STRUCTURE OVER CURRITUCK SOUND AND UPGRADE APPROACHES.	6.93	Highway	STI (Prioritization)	1	Albemarle RPO	R-2576	Division 1	BGANY, BOND R, S(M), T	2024	\$16,521,000	2026	\$17,412,000	2026	\$434,004,000			\$467,937,000	DESIGN BUILD PROJECT. NORTH CAROLINA TURNPIKE AUTHORITY PROJECT. GARVEE BOND FUNDING: \$130M FOR CONSTRUCTION PAYBACK FY 2024-2038.
NORTHAMPTON	US 158/NC 46	NCDOT	I-95/NC 46 IN ROANOKE RAPIDS TO SR 1333 (MOUNT CARMEL CHURCH ROAD) EAST OF JACKSON. WIDEN TO MULTI-LANES WITH BYPASS OF JACKSON, SOME NEW LOCATION.	15.2	Highway	STI (Prioritization)	1	Peanut Belt RPO	R-2582												
NORTHAMPTON	US 158/NC 46	NCDOT	I-95/NC 46 IN ROANOKE RAPIDS TO SR 1312 (ST. JOHN CHURCH ROAD) IN NORTHAMPTON COUNTY.	7.94	Highway	STI (Prioritization)	1	Peanut Belt RPO	R-2582A	Division 1	Т	2020	\$3,345,000			2020	\$106,809,000	2020	\$8,820,000	\$118,974,000	UNDER CONSTRUCTION. BUILD NC BOND FUNDING: \$3,984,085 FOR PE, \$2,602,458.05 FOR ROW, \$11,917,318.84 FOR CON PAYBACK 2020 - 2034 (FY 2019 / YR 1 SALE); \$2,863,074 FOR PE, \$32,061,742.71 FOR CON PAYBACK 2021 - 2035 (FY 2021 / YR 2&3 SALE).
NORTHAMPTON	US 158/NC 46	NCDOT	SR 1312 (ST. JOHN CHURCH ROAD) TO SR 1333 (MOUNT CARMEL CHURCH ROAD) EAST OF JACKSON.	7.4	Highway	STI (Prioritization)	1	Peanut Belt RPO	R-2582B	Not Funded	Т	NOT FUNDED	\$5,400,000	NOT FUNDED		NOT FUNDED	\$61,400,000	NOT FUNDED		\$66,800,000	
DARE	US 158	NCDOT	US 64-NC 12 TO EASTERN END OF CURRITUCK SOUND BRIDGE. ACCESS MANAGEMENT IMPROVEMENTS.	17.84	Highway	STI (Prioritization)	1	Albemarie RPO	R-3419	Statewide Mobility	Т	FUNDED FOR PRELIMINARY ENGINEERING ONLY	\$20,237,000	FUNDED FOR PRELIMINARY ENGINEERING ONLY	\$9,608,000	FUNDED FOR PRELIMINARY ENGINEERING ONLY	\$137,000,000			\$166,845,000	
MARTIN	NC 125	NCDOT	SR 1182 (EAST COLLEGE ROAD) TO NC 125 NORTHWEST OF WILLIAMSTON. TWO LANES, PART ON NEW LOCATION.	2.16	Highway	STI (Prioritization)	1	Mid-East RPO	R-3826	Region A											COMPLETED.
DARE	US 158	NCDOT	NC 12. IMPROVE INTERSECTION. NC 903 TO SR 1182 (EAST COLLEGE ROAD). UPGRADE		Highway	STI (Prioritization)	1	Albemarle RPO	R-4457	Not Funded	NHP	NOT FUNDED	\$1,100,000	NOT FUNDED		NOT FUNDED		NOT FUNDED		\$7,300,000	
MARTIN	SR 1142 (PRISON CAMP ROAD)	NCDOT	FACILITY.		Highway	STI (Prioritization)	1	Mid-East RPO	R-4705	Division 1	BGANY			2023	\$2,100,000	2022	\$48,147,000			\$50,247,000	UNDER CONSTRUCTION.
DARE	SR 1217 (COLLINGTON ROAD)	NCDOT	DEAD END TO US 158 (CROATON HIGHWAY) IN KILL DEVIL HILLS. OPERATIONAL-SAFETY IMPROVEMENTS.	4.35	Highway	STI (Prioritization)	1	Albemarle RPO	R-5014	Division 1	BGANY					2022	\$22,368,000			\$22,368,000	UNDER CONSTRUCTION.
HERTFORD	US 13/NC 11	NCDOT	NC 11/NC 561 INTERSECTION NEAR AHOSKIE TO US 13/US 158/NC 45 INTERSECTION NEAR WINTON. WIDEN TO MULTI-LANES.	7.8	Highway	STI (Prioritization)	1	Peanut Belt RPO	R-5311												
HERTFORD	US 13/NC 11	NCDOT	WEST OF MODLIN ROAD TO EAST OF NC 11/SR 1213 (OLD NC 11 ROAD). CONSTRUCT GRADE SEPARATION AT SR 1130 (MODLIN ROAD) AND INTERCHANGE AT OLD NC 11/SR 1213 (OLD NC 11 ROAD).	1	Highway	STI (Prioritization)	1	Peanut Belt RPO	R-5311A	Statewide Mobility											COMPLETED.
HERTFORD	US 13/NC 11	NCDOT	NC 11/NC 561 INTERSECTION NEAR AHOSKIE TO US 13/US 158/NC 45 INTERSECTION NEAR WINTON.	s 7.77	Highway	STI (Prioritization)	1	Peanut Belt RPO	R-5311B	Region A	T	2028	\$6,300,000	2028	\$1,200,000	2031	\$101,401,000			\$108,901,000	

			BASIC PROJECT INFORMATION	N										FISO	CAL YEAR PROJECT PHA	SE SCHEDULED TO S	TART				
COUNTY(S)	ROUTE/CITY	RESPONSIBLE AGENCY	DESCRIPTION	LENGTH (MILES)	MODE	FUNDING PROGRAM	DIVISION(S)	MPOs/RPOs	PROJECT ID	STI CATEGORY FUNDED	FUNDING SOURCE (SEE FUNDING SOURCES TAB FOR MORE INFO)	RIGHT-OF-WAY PROJECTED SCHEDULE	TOTAL REMAINING FUNDS NEEDED FOR RIGHT-OF-WAY	UTILITIES PROJECTED SCHEDULE	TOTAL REMAINING FUNDS NEEDED FOR UTILITIES	CONSTRUCTION PROJECTED SCHEDULE	TOTAL REMAINING FUNDS NEEDED FOR CONSTRUCTION	PROJECTED SCHEDULE FOR OTHER ACTIVITIES	TOTAL REMAINING FUNDS FOR OTHER ACTIVITIES	TOTAL REMAINING FUNDS NEEDED	COMMENT
CAMDEN, CURRITUCK	SR 1227/SR 1208 (SOUTH MILLS ROAD) SR 1224/SR 1223	NCDOT	NC 343 IN CAMDEN COUNTY TO NC 168 IN CURRITUCK COUNTY. WIDEN EXISTING LANES, WIDEN EXISTING SHOULDERS, AND INTERSECTION IMPROVEMENTS.	11	Highway	STI (Prioritization)	1	Albemarle RPO	R-5717	Division 1	Т					2025	\$23,700,000			\$23,700,000	RIGHT-OF-WAY IN PROGRESS.
CAMDEN	SR 1224 (OLD SWAMP ROAD)	NCDOT	0.15 SOUTH OF SR 1225 (LILLY ROAD) TO 0.25 MILES NORTH OF SR 1225 (LILLY ROAD).	0.4	Highway	STI (Prioritization)	1	Albemarle RPO	R-5717A	Division 1											UNDER CONSTRUCTION.
CAMDEN	SR 1224 (OLD SWAMP ROAD)	NCDOT	REPLACE BRIDGE 140013 OVER JOYCE CREEK.		Highway	STI (Prioritization)	1	Albemarle RPO	R-5717B	Division 1	Т					2025	\$1,400,000			\$1,400,000	
DARE	SR 1208 (WEST KITTY HAWK ROAD)	NCDOT	SR 1210 (BOB PERRY ROAD) TO IVY LANE. UPGRADE FACILITY AND REPLACE BRIDGE 270040.	1.01	Highway	STI (Prioritization)	1	Albemarle RPO	R-5738	Division 1	Т					2019	\$4,646,000			\$4,646,000	COMPLETED. BUILD NC BOND FUNDING: \$3,561,232 FOR CONSTRUCTION PAYBACK 2019 - 2033 (FY 2019 / YR 1 SALE).
NORTHAMPTON	NC 46	NCDOT	NC 48 IN GASTON TO THE VIRGINIA STATE LINE. UPGRAD AND WIDEN EXISTING LANES AND SHOULDERS.	DE 10.41	Highway	STI (Prioritization)	1	Peanut Belt RPO	R-5739	Division 1	BGANY, T	2022	\$5,065,000	2022	\$10,800,000	2025	\$28,099,000			\$43,964,000	RIGHT-OF-WAY IN PROGRESS.
PERQUIMANS	SR 1329 (WOODVILLE ROAD)	NCDOT	SR 1331 (RED BANK ROAD) TO SR 1300 (NEW HOPE ROAD). UPGRADE ROADWAY.	4.39	Highway	STI (Prioritization)	1	Albemarle RPO	R-5740	Division 1	Т	2019	\$765,000			2021	\$5,841,000	2020	\$1,035,000	\$7,641,000	UNDER CONSTRUCTION. BUILD NC BOND FUNDING: \$599,445.15 FOR ROW PAYBACK 2019 - 2033, \$801,972 FOR PE PAYBACK 2020 - 2034 (FY 2019 / YR 1 SALE).
NORTHAMPTON	NC 305	NCDOT	SEABOARD TOWN LIMITS TO HERTFORD COUNTY LINE. UPGRADE ROADWAY.	24.3	Highway	STI (Prioritization)	1	Peanut Belt RPO	R-5757	Division 1	BGLT5	2023	\$3,200,000	2024	\$4,122,000					\$7,322,000	RIGHT-OF-WAY IN PROGRESS.
NORTHAMPTON	NC 305	NCDOT	HERTFORD COUNTY LINE TO NORTH OF SR 1503 (LASKER ROAD), UPGRADE ROADWAY.	10.33	Highway	STI (Prioritization)	1	Peanut Belt RPO	R-5757A	Division 1	BGLT5					2025	\$19,001,000			\$19,001,000	
NORTHAMPTON	NC 305	NCDOT	NORTH OF SR 1503 (LASKER ROAD) TO SEABOARD TOWN	13.97	Highway	STI (Prioritization)	1	Peanut Belt RPO	R-5757B	Division 1	BGLT5					2025	\$20,700,000			\$20,700,000	
HERTFORD	US 13/NC 42/NC 561 (MEMORIAL DRIVE)	NCDOT	PEACHTREE STREET TO NC 42. WIDEN TO THREE LANES.	0.78	Highway	STI (Prioritization)	1	Peanut Belt RPO	R-5796	Region A	Т	2024	\$2,574,000	2024	\$2,000,000	2025	\$13,735,000			\$18,309,000	RIGHT-OF-WAY IN PROGRESS. INCLUDES B- 5605. BUILD NC BOND FUNDING: \$5,000,000 FOR CONSTRUCTION PAYBACK 2026 - 2040 (FY 2026 / YR 6 SALE).
PERQUIMANS	SR 1336 (HARVEY POINT ROAD)	NCDOT	US 17 TO SR 1350 (CHURCHES LANE). MODERNIZE ROADWAY.	6.13	Highway	STI (Prioritization)	1	Albemarle RPO	R-5806	Division 1	BGLT5					2022	\$5,155,000			\$5,155,000	UNDER CONSTRUCTION.
CAMDEN	NC 343	NCDOT	US 158 IN CAMDEN TO SR 1119 (SOUTH TROTMAN ROAD IN SHILOH. MODERNIZE ROADWAY AND REPLACE BRIDGES 140017 AND 140018 IN CAMDEN COUNTY.	6.82	Highway	STI (Prioritization)	1	Albemarie RPO	R-5807	Division 1	BGANY	2024	\$508,000	2024	\$9,232,000	2027	\$19,701,000			\$29,441,000	
GATES	US 158	NCDOT	SR 1002 (ACORN HILL ROAD) TO PASQUOTANK COUNTY LINE. MODERNIZE ROADWAY.	3.99	Highway	STI (Prioritization)	1	Albemarle RPO	R-5808	Division 1	BGLT5, NHP	2022	\$143,000			2024	\$19,701,000			\$19,844,000	UNDER CONSTRUCTION.
BERTIE	NC 45	NCDOT	HERTFORD COUNTY LINE TO WASHINGTON COUNTY LINE	E. 24.8	Highway	STI (Prioritization)	1	Peanut Belt RPO	R-5809												
BERTIE	NC 45	NCDOT	MODERNIZE ROADWAY. WASHINGTON COUNTY LINE TO US 17 AT MIDWAY.	9.26		STI (Prioritization)	1	Peanut Belt RPO	R-5809A	Division 1	BGLT5, T	2024	\$315,000	2023	\$150,000	2024	\$14,400,000			\$14,865,000	RIGHT-OF-WAY IN PROGRESS.
BERTIE	NC 45	NCDOT	US 17 AT MIDWAY TO SOUTHERN CITY LIMITS OF COLERAIN.	12.41	Highway	STI (Prioritization)	1	Peanut Belt RPO	R-5809B	Division 1	BGLT5	2025	\$3,012,000	2024	\$12,944,000	2027	\$33,500,000			\$49,456,000	
BERTIE	NC 45	NCDOT	SOUTHERN CITY LIMITS OF COLERAIN TO HERTFORD COUNTY LINE.	3.15	Highway	STI (Prioritization)	1	Peanut Belt RPO	R-5809C	Division 1											COMPLETED.
MARTIN	US 17	NCDOT	SR 1119 (RALPH TAYLOR ROAD) TO SR 1205 (HOLLY CREE ROAD). ACCESS MANAGEMENT.	K 2.01	Highway	STI (Prioritization)	1	Mid-East RPO	R-5810	Division 1	BGANY, T	2025	\$30,000	2025	\$720,000	2027	\$8,100,000			\$8,850,000	
HERTFORD	NC 461	NCDOT	NC 45 TO END OF STATE MAINTENANCE. MODERNIZE ROADWAY.	4.05	Highway	STI (Prioritization)	1	Peanut Belt RPO	R-5811	Division 1	Т					2023	\$5,252,000			\$5,252,000	UNDER CONSTRUCTION.
PERQUIMANS	US 17	NCDOT	SOUTH OF US 17 BUSINESS (EDENTON ROAD) TO NORTH OF SR 1220 (WIGGINS ROAD). UPGRADE ROADWAY AND CONVERT INTERSECTIONS TO INTERCHANGES.		Highway	STI (Prioritization)	1	Albemarie RPO	R-5869												
PERQUIMANS	US 17	NCDOT	SR 1336 (HARVEY POINT ROAD) AND SR 1338 (WYNNE FORK ROAD). CONVERT AT-GRADE INTERSECTION TO AN INTERCHANGE.	N 1	Highway	STI (Prioritization)	1	Albemarle RPO	R-5869A	Division 1	NHP	2028	\$6,000,000	2028	\$900,000	2031	\$30,000,000			\$36,900,000	
PERQUIMANS	US 17	NCDOT	SR 1300 (NEW HOPE ROAD). CONVERT AT-GRADE INTERSECTION TO INTERCHANGE.	1	Highway	STI (Prioritization)	1	Albemarle RPO	R-5869B	Division 1	NHP	2028	\$4,200,000	2028	\$2,000,000	2032	\$30,001,000			\$36,201,000	
PERQUIMANS	US 17	NCDOT	SOUTH OF US 17 BUSINESS (EDENTON ROAD) TO NORTH OF SR 1220 (WIGGINS ROAD). UPGRADE ROADWAY.	1	Highway	STI (Prioritization)	1	Albemarle RPO	R-5869C	Not Funded	NHP	NOT FUNDED	\$3,500,000	NOT FUNDED	\$1,000,000	NOT FUNDED	\$135,000,000	NOT FUNDED		\$139,500,000	PROGRAMMED FOR PLANNING & ENVIRONMENTAL STUDY ONLY.
MARTIN	US 13/US 17	NCDOT	MAIN STREET IN WILLIAMSTON. IMPROVE INTERSECTION	N. 0.5	Highway	STI (Prioritization)	1	Mid-East RPO	R-5879	Region A	NHP	2026	\$100,000	2026	\$200,000	2028	\$2,350,000			\$2,650,000	
WASHINGTON	SR 1126 (ROPER NEWLAND ROAD)	NCDOT	SR 1128 (A CANAL ROAD) TO SR 1183 (SHORE DRIVE). MODERNIZE ROADWAY.	4.19	Highway	STI (Prioritization)	1	Albemarle RPO	R-5936	Division 1	Т	2026	\$200,000	2026	\$200,000	2028	\$18,699,000			\$19,099,000	
WASHINGTON	SR 1106 (MORATTOCK ROAD)	NCDOT	SR 1100 (LONG RIDGE ROAD) TO NC 32 SOUTH. MODERNIZE ROADWAY.	2.12	Highway	STI (Prioritization)	1	Albemarle RPO	R-5937	Division 1	Ŧ	2028	\$400,000	2028	\$200,000	2032	\$12,300,000			\$12,900,000	
GATES, CHOWAN	NC 32	NCDOT	NC 37 (GLIDEN ROAD) TO VIRGINIA STATE LINE. MODERNIZE ROADWAY.	17.27	Highway	STI (Prioritization)	1	Albemarle RPO	R-5938	Division 1	T	2028	\$29,184,000	2028	\$26,976,000	2031	\$75,901,000			\$132,061,000	
PERQUIMANS	SR 1300 (NEW HOPE ROAD)	NCDOT	WOODLAND CHURCH ROAD TO SR 1329 (WOODVILLE ROAD). MODERNIZE ROADWAY.	4.38	Highway	STI (Prioritization)	1	Albemarle RPO	R-5939	Division 1	T	2028	\$5,400,000	2028	\$1,400,000	2030	\$14,100,000			\$20,900,000	
TYRRELL	US 64	NCDOT	COLUMBIA TO ALLIGATOR RIVER BRIDGE. MODERNIZE ROADWAY.	14.34	Highway	STI (Prioritization)	1	Albemarle RPO	R-5940	Division 1	NHP	2028	\$900,000	2028	\$9,100,000	2032	\$47,101,000			\$57,101,000	
PASQUOTANK	US 17 BUSINESS	NCDOT	SR 1145 (OAK STUMP ROAD). IMPROVE INTERSECTION.	0.5	Highway	STI (Prioritization)	1	Albemarle RPO	U-5939	Region A	BG5T50	2025	\$2,808,000	2025	\$299,000	2028	\$9,191,000			\$12,298,000	
PASQUOTANK	US 17 (HUGHES BOULEVARD)	NCDOT	SR 1308 (CHURCH STREET) TO US 17 BUSINESS (NORTH	1.49	Highway	STI (Prioritization)	1	Albemarle RPO	U-5940	Region A	NHP	2027	\$15,989,000	2027	\$476,000	2029	\$12,900,000			\$29,365,000	
PASQUOTANK	ELIZABETH CITY	NCDOT	ROAD STREET). ACCESS MANAGEMENT. ELIZABETH CITY SIGNAL SYSTEM.	20	Highway	STI (Prioritization)	1	Albemarle RPO	U-5942	Region A	BG5T50, HP					2021	\$5,359,000				UNDER CONSTRUCTION. HP FUNDS REPRESENT REPURPOSED EARMARK NC 088 IN THE AMOUNT OF \$62,368.
DARE	NC 12	NCDOT	PHASE II, LONG-TERM IMPROVEMENTS AT RODANTHE.		Highway	Transition	1	Albemarle RPO	B-2500B	Pre-STI (Transition)	BGLT5					2023	\$1,000,000			\$1,000,000	COMPLETED.
DARE	RURAL FERRY		SHIPYARD PAINT FACILITY REHABILITATION - RURAL		Public Transportation	Locally Selected	1	Albemarle RPO	TL-0047	Public Transit	5307, S					2024	\$2,000,000			\$2,000,000	
JAIL	MONTE I EURI		FERRY PROGRAM.		(Transit)	Locally Sciented	1	, agenratic RFO	11-004/	i done i i diiSié	3307, 3					2024	ψε,σσσ,σσσ			φ2,000,000	

			BASIC PROJECT INFORMATION	1									FISC	CAL YEAR PROJECT PH	ASE SCHEDULED TO S	TART				
COUNTY(S)	ROUTE/CITY	RESPONSIBLE AGENCY	DESCRIPTION	LENGTH (MILES)	E FUNDING PROGRAM	DIVISION(S)	MPOs/RPOs	PROJECT ID	STI CATEGORY FUNDED	FUNDING SOURCE (SEE FUNDING SOURCES TAB FOR MORE INFO)	PROJECTED SCHEDULE	TAL REMAINING FUNDS NEEDED FOR RIGHT-OF-WAY	UTILITIES PROJECTED SCHEDULE	TOTAL REMAINING FUNDS NEEDED FOR UTILITIES	CONSTRUCTION PROJECTED SCHEDULE	TOTAL REMAINING FUNDS NEEDED FOR CONSTRUCTION	PROJECTED SCHEDULE FOR OTHER ACTIVITIES	TOTAL REMAINING FUNDS FOR OTHER ACTIVITIES	TOTAL REMAINING FUNDS NEEDED	COMMENT
BEAUFORT, PASQUOTANK, PITT, WILSON, BERTIE, CHOWAN, EDGECOMBE, FRANKLIN, MARTIN, NASH, PERQUIMANS, WAKE	GREYHOUND LINES		INTERCITY BUS FROM RALEIGH TO NORFOLK, VA VIA ELIZABETH CITY ALONG US 64, US 301, US 264, AND US 1: WITH STOPS AT RALEIGH, ROCKY MOUNT, WILSON, GREENVILLE, WASHINGTON, WILLIAMSTON, EDENTON, AND ELIZABETH CITY	7 Publi Transport (Trans	ation Operations and	1, 2, 4, 5		TI-6104	Public Transit	5311, L							2020	\$9,248,000	\$9,248,000	FUNDS AUTHORIZED IN PROGRESS
CAMDEN, CHOWAN, CURRITUCK, PASQUOTANK, PERQUIMANS	ALBEMARLE REGIONAL HEALTH SERVICE	ALBEMARLE REGIONAL HEALTH SERVICE	ADMINISTRATION	Publi Transport (Trans	ation Operations and	1	Albemarle RPO	ТК-6104	Public Transit	5311, L, S							2020	\$1,656,000	\$1,656,000	FUNDS AUTHORIZED IN PROGRESS
BERTIE, HALIFAX, HERTFORD, NORTHAMPTON	CHOANOKE PUBLIC TRANSPORTATION AUTHORITY	CHOANOKE PUBLIC TRANSPORTATION AUTHORITY	ADMINISTRATION	Publi Transport (Trans	ation Maintenance	1, 4	Peanut Belt RPO	TK-6119	Public Transit	5311, L, S							2020	\$1,972,000	\$1,972,000	FUNDS AUTHORIZED IN PROGRESS
DARE	DARE COUNTY	DARE COUNTY	ADMINISTRATION	Publi Transport (Trans	ation Maintenance	1	Albemarle RPO	TK-6124	Public Transit	5311, L, S							2020	\$512,000	\$512,000	FUNDS AUTHORIZED IN PROGRESS
GATES	GATES COUNTY	GATES COUNTY	ADMINISTRATION	Publi Transport (Trans	ation Maintenance	1	Albemarle RPO	TK-6129	Public Transit	5311							2020	\$544,000	\$544,000	FUNDS AUTHORIZED IN PROGRESS
HYDE	HYDE COUNTY NON-PROFIT	HYDE COUNTY NON- PROFIT	ADMINISTRATION	Publi Transport (Trans	ation Maintenance	1	Albemarie RPO	TK-6135	Public Transit	5311, L, S							2020	\$400,000	\$400,000	FUNDS AUTHORIZED IN PROGRESS
MARTIN	MARTIN COUNTY	MARTIN COUNTY	ADMINISTRATION	Publi Transport (Trans	ation Maintenance	1	Mid-East RPO	TK-6144	Public Transit	5311, L, S							2020	\$724,000	\$724,000	FUNDS AUTHORIZED IN PROGRESS
TYRRELL	TYRELL COUNTY	TYRELL COUNTY	ADMINISTRATION	Publi Transport (Trans	ation Maintenance	1	Albemarle RPO	TK-6168	Public Transit	5311, L, S							2020	\$88,000	\$88,000	FUNDS AUTHORIZED IN PROGRESS
WASHINGTON	WASHINGTON COUNTY	WASHINGTON COUNTY	ADMINISTRATION	Publi Transport (Trans	ation Operations and	1	Albemarie RPO	TK-6171	Public Transit	5311, L, S							2020	\$356,000	\$356,000	FUNDS AUTHORIZED IN PROGRESS
BERTIE, MARTIN, CAMDEN, CHOWAN, CURRITUCK, DARE, GATES, HERTFORD, HYDE, NORTHAMPTON, PASQUOTANK, PERQUIMANS, TYRRELL, WASHINGTON	VARIOUS	NCDOT	TRAFFIC SEPARATION STUDY IMPLEMENTATION AND CLOSURES IN DIVISION 1.	Rail	Rail-Highway Grade Crossing Closure	1	Albemarle RPO, Peanut Belt RPO, Mid-East RPO	RC-2001	Division 1											PROGRAMMED FOR PRELIMINARY ENGINEERING ONLY. INDIVIDUAL PROJECTS AND FUNDING TO BE REQUESTED IN THE FUTURE AS NEEDED.
BERTIE, MARTIN, CAMDEN, CHOWAN, CURRITUCK, DARE, GATES, HERTFORD, HYDE, NORTHAMPTON, PASQUOTANK, PERQUIMANS, TYRRELL, WASHINGTON	VARIOUS	NCDOT	HIGHWAY-RAIL GRADE CROSSING SAFETY IMPROVEMENTS IN DIVISION 1.	Rail	Rail-Highway Grade Crossing Improvement	1	Albemarle RPO, Peanut Belt RPO, Mid-East RPO	RX-2001	Division 1											
HERTFORD	SR 1409 (HALL SIDING ROAD)	NCDOT	NCVA CROSSING 642347G IN AHOSKIE.	Rail	Rail-Highway Grade Crossing Improvement	1	Peanut Belt RPO	RX-2001A	Division 1	HSIP					2024	\$355,000			\$355,000	UNDER CONSTRUCTION.
BERTIE, MARTIN, CAMDEN, CHOWAN, CURRITUCK, DARE, GATES, HERTFORD, HYDE, NORTHAMPTON, PASQUOTANK, PERQUIMANS, TYRRELL, WASHINGTON	VARIOUS		HIGHWAY-RAIL GRADE CROSSING SAFETY IMPROVEMENTS IN DIVISION 1.	Rail	Rail-Highway Grade	1	Albemarle RPO, Peanut Belt RPO, Mid-East RPO	RX-2401												PROGRAMMED FOR PRELIMINARY ENGINEERING ONLY. INDIVIDUAL PROJECTS AND FUNDING TO BE REQUESTED IN THE FUTURE AS NEEDED.
	SR 1101 (MAIN STREET)	NCDOT	NCVA CROSSING 629828U IN AHOSKIE. IMPROVE HIGHWAY-RAIL GRADE CROSSING SAFETY.	0.5 Rail	Rail-Highway Grade Crossing Improvement	1	Peanut Belt RPO	RX-2401A	Division 1	RR					2026	\$400,000			\$400,000	
HALIFAX, NORTHAMPTON	CSX A LINE	NCDOT	CONSTRUCT NEW MAIN TRACK BETWEEN MILE POST A- 80.7 AND MILE POST A-82.4 INCLUDING REHABILITATION OF CSX SA-LINE BRIDGE OVER ROANOKE RIVER. NEW CONNECTION BETWEEN A-LINE AND SA-LINE AT MILE POST A-80.7 RECONSTRUCT MAIN TRACK BETWEEN MILE POST A-82.4 AND MILE POST A-84.7. CREATE SECOND MAIN.	11 Rail		1,4	Peanut Belt RPO	P-5741	Statewide Mobility	т	FUNDED FOR PRELIMINARY ENGINEERING ONLY	\$5,000,000			FUNDED FOR PRELIMINARY ENGINEERING ONLY	\$62,000,000			\$67,000,000	





Division 2

Beaufort
Carteret
Craven
Greene
Jones
Lenoir
Pamlico
Pitt



			BASIC PROJECT INFORMATION	1										FISC	CAL YEAR PROJECT PH	ASE SCHEDIII ED TO S	START				
			BASIC I NOSECI INI ONIVIZITION											7130	JAL TEART ROSECTION	ASE SCHEDOLED TO					
COUNTY(S)	ROUTE/CITY	RESPONSIBLE AGENCY	DESCRIPTION	LENGTH (MILES)	MODE	FUNDING PROGRAM	DIVISION(S)	MPOs/RPOs	PROJECT ID	STI CATEGORY FUNDED	FUNDING SOURCE (SEE FUNDING SOURCES TAB FOR MORE INFO)	RIGHT-OF-WAY PROJECTED SCHEDULE	TOTAL REMAINING FUNDS NEEDED FOR RIGHT-OF-WAY	UTILITIES PROJECTED SCHEDULE	TOTAL REMAINING FUNDS NEEDED FOR UTILITIES	CONSTRUCTION PROJECTED SCHEDULE	TOTAL REMAINING FUNDS NEEDED FOR CONSTRUCTION	PROJECTED SCHEDULE FOR OTHER ACTIVITIES	TOTAL REMAINING FUNDS FOR OTHER ACTIVITIES	TOTAL REMAINING FUNDS NEEDED	COMMENT
BEAUFORT	WARREN FIELD (OCW)	WARREN FIELD (OCW)	ACQUIRE LAND FOR AND CONSTRUCT RUNWAY 5-23 EXTENSION AND TAXIWAY.) Aviation	STI (Prioritization)	2	Mid-East RPO	AV-5743	Division 2	Т	2028	\$1,635,000			2029	\$3,648,000			\$5,283,000	
CARTERET	MICHAEL J. SMITH FIELD (MRH)	MICHAEL J. SMITH FIELD (MRH)	FULL PARALLEL TAXIWAY 8-26.		Aviation	STI (Prioritization)	2	Down East RPO	AV-5746	Division 2										С	DMPLETE
CRAVEN	COASTAL CAROLINA REGIONAL AIRPORT (EWN)	COASTAL CAROLINA REGIONAL AIRPORT (EWN)	RUNWAY EXTENSION.		Aviation	STI (Prioritization)	2	New Bern Area MPO	AV-5891	Not Funded	Т	NOT FUNDED		NOT FUNDED		NOT FUNDED	\$300,000	NOT FUNDED		\$300,000	
PITT	GREENVILLE	GREENVILLE	CONSTRUCT MULTI-USE PATH AT VARIOUS LOCATIONS INCLUDING ALONG THE TAR RIVER, MOYE BOULEVARD, THE NORFOLK SOUTHERN RAIL CORRIDOR, AND TOWN CREEK IN GREENVILLE.	2.2	7 Bike & Ped	Locally Selected	2	Greenville Urban Area MPO	EB-6042	Exempt	DP, L					2022	\$8,291,000			\$8,291,000 R	NDER CONSTRUCTION. DP FUNDS PRESENT BUILD GRANT FUNDS.
JONES	US 17 BUSINESS (MAIN STREET)		FROM NC 58 TO SR 1366 (EAST STREET) IN POLLOCKSVILLE. CONSTRUCT PEDESTRIAN IMPROVEMENTS.	0.8	Bike & Ped	NCDOT Selected (Other Selection Process)	2	Down East RPO	BN-0005	Exempt	CRPLT5, L, O					2025	\$475,000	2024	\$75,000	\$550,000	
LENOIR	KINSTON RIVERWALK	KINSTON	CASWELL MEMORIAL PARK TO ATLANTIC AVENUE ALONG NEUSE RIVER IN KINSTON. CONSTRUCT 10 FOOT MULTIUSE PATH.	1.5	Bike & Ped	NCDOT Selected (Other Selection Process)	2	Down East RPO	BN-0008	Division 2	CRP550, L	2024	\$5,000			2024	\$3,040,000	2024	\$305,000	\$3,350,000	
BEAUFORT, CARTERET, CRAVEN, PITT, GREENE, JONES LENOIR, PAMLICO	various	NCDOT	DIVISION 2 PROGRAM TO UPGRADE INTERSECTIONS TO COMPLY WITH THE AMERICANS WITH DISABILITIES ACT (ADA) USING TRANSPORTATION ALTERNATIVES (TA) FUNDS.		Bike & Ped	Other	2	Down East RPO, Eastern Carolina RPO, Greenville Urban Area MPO, Mid-East RPO, New Bern Area MPO	BO-2402	Division 2	TA, TALTS	2024	\$250,000	2024	\$250,000	2024	\$5,000,000	2024	\$500,000	\$6,000,000	
PITT	NORTH-SOUTH CONNECTOR	LOCAL	CONSTRUCT GREENWAY / SIDEPATH USING EXISTING ROAD AND SIDEWALK ALONG NORTH GREENE STREET FROM 1ST STREET TO MUMFORD ROAD IN GREENVILLE.	1.	1 Bike & Ped	Other	2	Greenville Urban Area MPO	BO-2418	Exempt	HP, L	2024	\$25,000	2024	\$100,000	2025	\$3,285,000	2023	\$590,000	\$4,000,000	
LENOIR, WILSON, ROWAN, DAVIDSON, RICHMOND, ROBESON, GRANVILLE, HALIFAX JOHNSTON, VANCE, BEAUFORT, CHATHAM	VARIOUS		CONSTRUCT PEDESTRIAN COUNTDOWN SIGNAL HEADS, CROSSWALKS, AND ACCESSIBLE ROUTES AT SIGNALIZED INTERSECTIONS IN 15 MUNICIPALITIES.		Bike & Ped	Other	2, 4, 5, 6, 8, 9	Lumber River RPO, Upper Coastal Plain RPO, Kerr-Tar RPO, Peanut Belt RPO, Cabarrus-Rowan MPO, Central Pines RPO, Eastern Carolina RPO, High Point Urban Area MPO, Mid-East RPO	BO-2419	Division 2, 4, 5, 6, 8, 9	' DP, HSIP, S	2025	\$122,000	2025	\$122,000	2025	\$10,647,000	2024	\$1,409,000	\$12,300,000 FI	ALK NC - CREATING SAFER CROSSINGS. DP INDS REPRESENT FEDERAL RAISE GRANT INDS. S FUNDS REPRESENT SPOT SAFETY IOGRAM FUNDS.
BEAUFORT, CARTERET, CRAVEN, PITT, GREENE, JONES LENOIR, PAMLICO	various	NCDOT	DIVISION 2 PROGRAM TO UPGRADE INTERSECTIONS TO COMPLY WITH THE AMERICANS WITH DISABILITIES ACT (ADA) USING TRANSPORTATION ALTERNATIVES (TA) FUNDS.		Bike & Ped	Other	2	Down East RPO, Eastern Carolina RPO, Greenville Urban Area MPO, Mid-East RPO, New Bern Area MPO	R-5782	Division 2	S, TA					2020	\$3,600,000				NDER CONSTRUCTION. "5" FUNDS REFLECT TATE HIGHWAY FUNDS.
РІТТ	US 264-A (GREENVILLE BOULEVARD)	NCDOT	US 264-A TO US 13 (DICKINSON AVENUE) IN GREENVILLE. CONSTRUCT SIDEWALK AND CURB AND GUTTER.	6.3	1 Bike & Ped	STI (Prioritization)	2	Greenville Urban Area MPO	EB-5980	Not Funded	L, TA50200	NOT FUNDED	\$50,000	NOT FUNDED		NOT FUNDED	\$787,000	NOT FUNDED	\$34,000	\$871,000	
PITT	NC 11 (MEMORIAL DRIVE)	NCDOT	NC 43 (WEST FIFTH STREET) TO SR 1128 (DAVENPORT FARM ROAD) IN GREENVILLE. CONSTRUCT SIDEWALK.	5.0	1 Bike & Ped	STI (Prioritization)	2	Greenville Urban Area MPO	EB-5981	Not Funded	L, TA50200	NOT FUNDED	\$40,000	NOT FUNDED		NOT FUNDED	\$2,044,000	NOT FUNDED	\$83,000	\$2,167,000	
PITT	GREENVILLE	GREENVILLE	SOUTH TAR RIVER GREENWAY. PHASE 3: PITT STREET TO NASH STREET. CONSTRUCT GREENWAY USING EXISTING SIDEWALKS, ROADS AND ON NEW LOCATION ALONG THE RIVER.	0.8	Bike & Ped	Transition	2	Greenville Urban Area MPO	EB-5539	Pre-STI (Transition)										U	NDER CONSTRUCTION.
CRAVEN	CHERRY BRANCH FERRY TERMINAL RURAL FERRY PROGRAM	NCDOT	CHERRY BRANCH FERRY TERMINAL - RURAL FERRY PROGRAM		Ferry	Other	2	Down East RPO	FO-0001												
BEAUFORT, BERTIE, BRUNSWICK, CARTERET, CHOWAN CRAVEN, CURRITUCK DARE, DUPLIN, HYDE NEW HANOVER, ONSLOW, PAMILCO, PERQUIMANS, TYRRELL, WASHINGTON, CAMDEN, GATES, GREENE, HERTFORD, JONES, LENOIR, MARTIN, NORTHAMPTON, PASQUOTANK, PENDER, PITT, SAMPSON	,	NCDOT	REPLACEMENT VESSEL (SUPPORT FLEET) FOR TUGS AND BARGES		Ferry	STI (Prioritization)	1, 2, 3	Jacksonville Urban Area MPO, Albemarle RPO, Cape Fear RPO, Wilmington Urban Area MPO, Eastern Carolina RPO, Grand Strand Area Transportation Study, Greenville Urban Area MPO, Mid- Carolina RPO, Mid-East RPO, New Bern Area MPO, Peanut Belt RPO	F-5703	Division 1, 2, 3											

			BASIC PROJECT INFORMATION											FISC	CAL YEAR PROJECT PHA	ASE SCHEDULED TO S	START				
COUNTY(S)	ROUTE/CITY	RESPONSIBLE AGENCY	DESCRIPTION	LENGTH (MILES)	MODE	FUNDING PROGRAM	DIVISION(S)	MPOs/RPOs	PROJECT ID	STI CATEGORY FUNDED	FUNDING SOURCE (SEE FUNDING SOURCES TAB FOR MORE INFO)	RIGHT-OF-WAY PROJECTED SCHEDULE	TOTAL REMAINING FUNDS NEEDED FOR RIGHT-OF-WAY	UTILITIES PROJECTED SCHEDULE	TOTAL REMAINING FUNDS NEEDED FOR UTILITIES	CONSTRUCTION PROJECTED SCHEDULE	TOTAL REMAINING FUNDS NEEDED FOR CONSTRUCTION	PROJECTED SCHEDULE FOR OTHER ACTIVITIES	TOTAL REMAINING FUNDS FOR OTHER ACTIVITIES	TOTAL REMAINING FUNDS NEEDED	COMMENT
BEAUFORT, BERTIE, BRUNSWICK, CARTERET, CHOWAN CRAVEN, CURRITUCK DARE, DUPLIN, HYDE NEW HANOVER, ONSLOW, PAMLICO, PERQUIMANS, TYRRELL, WASHINGTON, CAMDEN, GATES, GREENE, HERTFORD, JONES, LENOIR, MARTIN, NORTHAMPTON, PASQUOTANK, PENDER, PITT, SAMPSON	5,	NCDOT	Z-DRIVE TOWING AND PUSHING TUG		Ferry	STI (Prioritization)	1, 2, 3	Albemarle RPO, Cape Fear RPO, Down East RPO, Wilmington Urban Area MPO, Eastern Carolina RPO, Grand Strand Area Transportation Study, Greenville Urban Area MPO, Jacksonville Urban Area MPO, Mid- Carolina RPO, Mid-East RPO, New Bern Area MPO, Peanut Belt RP	F-5703A	Division 1, 2, 3	Т					2019	\$3,250,000			\$3,250,000	COMPLETED.
BEAUFORT, BERTIE, BRUNSWICK, CARTERET, CHOWAN CARVEN, CURRITUCK DARE, DUPLIN, HYDE NEW HANOVER, ONSLOW, PAMLICO, PERQUIMANS, TYRRELL, WASHINGTON, CAMDEN, GATES, GREENE, HERTFORD, JONES, LENOIR, MARTIN, NORTHAMPTON, PASQUOTANK, PENDER, PITT, SAMPSON	5,	NCDOT	TWO SUPPORT/ANCHOR TUGS, ONE SUPPORT TUG, THREE BARGES		Ferry	STI (Prioritization)	1, 2, 3	Albemarle RPO, Cape Fear RPO, Down East RPO, Wilmington Urban Area MPO, Eastern Carolina RPO, Grand Strand Area Transportation Study, Greenville Urban Area MPO, Jacksonville Urban Area MPO, Mid- Carolina RPO, Mid-East RPO, New Bern Area MPO, Peanut Belt RP	F-5703B	Division 1, 2, 3	Т					2019	\$2,100,000			\$2,100,000	COMPLETED.
CARTERET, HYDE	NC 12	NCDOT	CEDAR ISLAND - OCRACOKE FERRY. REPLACE M/V SILVER		Ferry	STI (Prioritization)	1, 2	Albemarle RPO, Down East RPO	F-5704	Division 1, 2	FBP, T					2025	\$25,600,000	2024	\$1,437,000	\$27,037,000	
CRAVEN	ROAD) SR 1470 (MAPLE CYPRESS	NCDOT	LAKE SOUND CLASS FERRY REPLACE BRIDGE 240138 AND 240139 OVER NEUSE	0.25	Highway	Bridges	2	Down East RPO	B-4484	Division 2	Т					2021	\$18,700,000			\$18,700,000	UNDER CONSTRUCTION.
LENOIR	NC 903	NCDOT	RIVER. REPLACE BRIDGE 530045 OVER NEUSE RIVER.		Highway	Bridges	2	Eastern Carolina RPO	B-4566	Region B	BFP					2028	\$6,500,000			\$6,500,000	
PAMLICO	NC 55	NCDOT	REPLACE BRIDGE 680038 OVER TRENT CREEK.		Highway	Bridges	2	Down East RPO	B-4593	Region B	NHPB	2022	4252.000			2022	\$6,137,000				UNDER CONSTRUCTION.
PILI	SR 1923 (GARDENVILLE ROAD)	NCDOT	REPLACE BRIDGE 730043 OVER SWIFT CREEK.	0.25	Highway	Bridges	2	Down East RPO, Mid-East RPO	B-4607	Division 2	BGOFF	2022	\$260,000			2022	\$1,775,000			\$2,035,000	UNDER CONSTRUCTION.
CARTERET	US 70	NCDOT	REPLACE BRIDGE 150033 OVER NORTH RIVER AND REPAIRS TO EXISTING STRUCTURE TO SERVE AS DETOUR.		Highway	Bridges	2	Down East RPO	B-4722	Region B											
CARTERET	US 70	NCDOT	REQUIRED REPAIRS NECESSARY FOR EXISTING STRUCTURE TO SERVE AS THE DETOUR ROUTE FOR B-4722B.	0.25	Highway	Bridges	2	Down East RPO	B-4722A												COMPLETED.
PITT	US 13	NCDOT	REPLACE BRIDGE 730038 OVER TAR RIVER IN GREENVILLE.	0.25	Highway	Bridges	2	Greenville Urban Area MPO	B-4786	Region B	NHPB					2022	\$8,200,000			\$8,200,000	UNDER CONSTRUCTION. UNDER CONSTRUCTION. BUILD NC BOND
CARTERET	SR 1335 (ISLAND ROAD)	NCDOT	REPLACE LIFT SPAN ON BRIDGE 150073 AND BRIDGE 150096 OVER THE STRAITS AT HARKERS ISLAND.	0.75	Highway	Bridges	2	Down East RPO	B-4863	Division 2	DP, T					2021	\$73,735,000			\$73,735,000	UNDER CONSTRUCTION. BUILD NC BOND FUNDING: \$16,500,000 FOR CON PAYBACK 2022 – 2036 (FY 2022 / YR 4 SALE). DP FUNDS REPRESENT FEDERAL AID DEMONSTRATION FUNDS.
PITT	NC 222 SR 1112 (MOUTH OF THE CREEK	NCDOT	REPLACE BRIDGE 730024 OVER TAR RIVER.		Highway	Bridges	2	Mid-East RPO	B-5612	Region B	T	2019	\$950,000			2029	\$14,000,000				RIGHT-OF-WAY IN PROGRESS.
BEAUFORT	ROAD)	NCDOT	REPLACE BRIDGE 060009 OVER BLOUNTS CREEK.	0.25	Highway	Bridges	2	Mid-East RPO	B-5614	Division 2	BGOFF	2022	\$319,000	2022	\$650,000	2024	\$12,900,000			\$13,869,000	RIGHT-OF-WAY IN PROGRESS.
LENOIR	SR 1389 (HARDY BRIDGE ROAD)	NCDOT	REPLACE BRIDGE 530052 OVER NEUSE RIVER AND 530152 OVER NEUSE RIVER OVERFLOW.	0.25	Highway	Bridges	2	Eastern Carolina RPO	B-5619	Division 2	BGOFF	2020	\$500,000			2021	\$9,170,000			\$9,670,000	UNDER CONSTRUCTION.
CARTERET	SR 1182 (ATLANTIC BEACH CAUSEWAY)	NCDOT	REHABILITATE BRIDGE 150068 OVER BOGUE SOUND.	0.75	Highway	Bridges	2	Down East RPO	B-5938	Division 2	Т					2019	\$7,995,000			\$7,995,000	UNDER CONSTRUCTION. BUILD NC BOND FUNDING: \$4,817,543 FOR CON PAYBACK 2019 - 2033 (FY 2019 / YR 1 SALE)
CARTERET	NC 58	NCDOT	REHABILITATE BRIDGE 150006 OVER BOGUE SOUND.	0.75	Highway	Bridges	2	Down East RPO	B-5939	Region B	Т					2024	\$3,000,000			\$3,000,000	UNDER CONSTRUCTION
PAMLICO	SR 1302 (JANIERO ROAD)	NCDOT	REPLACE BRIDGE 680057 OVER DAWSON CREEK.	0.25	Highway	Bridges	2	Down East RPO	B-5995	Division 2	BGOFF	2022	\$600,000			2025	\$3,849,000			\$4,449,000	UNDER CONSTRUCTION.
CRAVEN	NC 43 CONNECTOR	NCDOT	US 70 TO NC 43/NC 55.		Highway	Economic Development	2	New Bern Area MPO	R-4463B												COMPLETED. THIS IS AN ECONOMIC DEVELOPMENT PROJECT FOR BOSCH CORPORATION.
GREENE	US 264 (FUTURE I-587)	NCDOT	PITT COUNTY LINE TO WILSON COUNTY LINE. PAVEMENT REHABILITATION.	4.18	Highway	Interstate Maintenance	2	Eastern Carolina RPO	I-6032	Statewide Mobility	NHPIM					2019	\$4,830,000			\$4,830,000	COMPLETED. TO BE LET WITH I-6035. GARVEE BOND FUNDING: \$4,020,000 FOR CON, PAYBACK FY 2019-2033.
PITT	US 264/US 258 (FUTURE I-587)	NCDOT	GREENE COUNTY LINE TO SR 1467 (STANTONSBURG ROAD) INTERCHANGE (GREENVILLE SOUTHWEST BYPASS). PAVEMENT REHABILITATION.	13.19	Highway	Interstate Maintenance	2	Mid-East RPO, Greenville Urban Area MPO	I-6035	Statewide Mobility	NHPIM					2019	\$14,420,000			\$14,420,000	COMPLETE. TO BE LET WITH I-6032. GARVEE BOND FUNDING \$12M FOR CON, PAYBACK FY 2019-2033.
PITT	VARIOUS	NCDOT	UNALLOCATED CARBON REDUCTION PROGRAM FUNDS IN THE GREENVILLE PLANNING ORGANIZATION.		Highway	Locally Selected	2	Greenville Urban Area MPO	HL-0099	Exempt	CRPDA, L					2023	\$1,674,000			\$1,674,000	

			BASIC PROJECT INFORMATION	ı										FIS	CAL YEAR PROJECT PHA	ASE SCHEDULED TO	START				
COUNTY(S)	ROUTE/CITY	RESPONSIBLE AGENCY	DESCRIPTION	LENGTH (MILES)	MODE	FUNDING PROGRAM	DIVISION(S)	MPOs/RPOs	PROJECT ID	STI CATEGORY FUNDED	FUNDING SOURCE (SEE FUNDING SOURCES TAB FOR MORE INFO)	RIGHT-OF-WAY PROJECTED SCHEDULE	TOTAL REMAINING FUNDS NEEDED FOR RIGHT-OF-WAY	UTILITIES PROJECTED SCHEDULE	TOTAL REMAINING FUNDS NEEDED FOR UTILITIES	CONSTRUCTION PROJECTED SCHEDULE	TOTAL REMAINING FUNDS NEEDED FOR CONSTRUCTION	PROJECTED SCHEDULE FOR OTHER ACTIVITIES	TOTAL REMAINING FUNDS FOR OTHER ACTIVITIES	TOTAL REMAINING FUNDS NEEDED	COMMENT
CRAVEN	VARIOUS	NCDOT	UNALLOCATED CARBON REDUCTION PROGRAM FUNDS IN THE NEW BERN PLANNING ORGANIZATION.	V	Highway	Locally Selected	2	New Bern Area MPO	HL-0104	Exempt	CRPDA, L					2023	\$792,000)		\$792,000	
PITT	SR 1571 (WEST 5TH STREET)	GREENVILLE	REHABILITATION AND REALIGNMENT OF SR 1571 (WEST 5TH STREET) FROM CADILLAC STREET TO READE CIRCLE IN GREENVILLE.	N 1.07	Highway	Locally Selected	2	Greenville Urban Area MPO	U-6240	Exempt	DP, L					2022	\$34,077,000)		\$34,077,000	UNDER CONSTRUCTION. DP FUNDS REPRESENT BUILD GRANT FUNDS.
PITT	OXFORD ROAD	NCDOT	REPLACE BRIDGE 730419 OVER MEETING HOUSE BRANCH IN GREENVILLE.	0.25	Highway	Municipal Bridge	2	Greenville Urban Area MPO	HB-0021	Division 2	BFPOFF	2024	\$50,000	2024	\$143,000	2024	\$1,668,000)		\$1,861,000	
PITT	ROCK SPRINGS ROAD	NCDOT	REPLACE BRIDGE 730096 OVER GREENS MILL RUN IN GREENVILLE.	0.25	Highway	Municipal Bridge	2	Greenville Urban Area MPO	HB-0022	Division 2	BFPOFF	2029	\$100,000	2029	\$126,000	2030	\$2,277,000)		\$2,503,000	
PITT	NC 11/NC 903 (GREENVILLE SOUTHWEST BYPASS)	NCDOT	NC 11 TO US 264 (GREENVILLE BYPASS). CONSTRUCT FOUR LANE DIVIDED FACILITY ON NEW LOCATION WITH BYPASS OF WINTERVILLE.	11.25	Highway	Pre-STI (Historic)	2	Greenville Urban Area MPO	R-2250	Pre-STI (Transition)	Т					2023	\$750,000			\$750,000	UNDER CONSTRUCTION.
CRAVEN	US 17 NEW BERN BYPASS	NCDOT	US 17 SOUTH OF NEW BERN TO US 70.		Highway	Pre-STI (Historic)	2	New Bern Area MPO	R-2301A	Pre-STI (Transition)	NHP					2009	\$3,713,000)		\$3,713,000	COMPLETED.
JONES, ONSLOW	US 17	NCDOT	MULTI-LANES NORTH OF JACKSONVILLE TO NEW BERN BYPASS. WIDEN TO MULTI-LANES WITH BYPASSES OF BELGRADE, MAYSVILLE AND POLLOCKSVILLE ON NEW LOCATION.	22.1	Highway	Pre-STI (Historic)	2, 3	Down East RPO, Jacksonville Urban Area MPO	R-2514												
CRAVEN	US 17	NCDOT	MILLS STREET IN BRIDGETON TO NORTH "C" STREET.		Highway	Pre-STI (Historic)	2	Down East RPO	R-3403AA												COMPLETED.
CRAVEN	US 17	NCDOT	NORTH "C" STREET TO NORTH OF SR 1433 (ANTIOCH ROAD).		Highway	Pre-STI (Historic)	2	Down East RPO	R-3403AB												COMPLETED.
CRAVEN	NC 43 CONNECTOR	NCDOT	NC 43/NC 55 TO US 17 IN NEW BERN. CONSTRUCT ROUTE ON NEW LOCATION WITH INTERCHANGE AT US	4.2	Highway	Pre-STI (Historic)	2	New Bern Area MPO	R-4463												
BEAUFORT, CARTERET, CRAVEN, PITT, GREENE, JONES LENOIR, PAMLICO	, VARIOUS	NCDOT	SAFETY IMPROVEMENTS AT VARIOUS LOCATIONS IN DIVISION 2.		Highway	Safety	2	Down East RPO, Eastern Carolina RPO, Greenville Urban Area MPO, Mid-East RPO, New Bern Area MPO	HS-2002												
PITT	SR 1703 (14TH STREET)	NCDOT	INSTALL CROSSWALK, WHEELCHAIR RAMPS, SIDEWALK, AND FENCING ALONG SR 1703 (14TH STREET) FROM HASKETT WAY AND BERKLEY ROAD. REMOVE TWO EXISTING OBSOLETE CROSSWALKS.	0.09	Highway	Safety	2	Greenville Urban Area MPO	HS-2002A	Division 2	HSIP					2021	\$50,000)		\$50,000	COMPLETED.
CARTERET	NC 58	NCDOT	APPROXIMATELY 1280 FEET EAST OF LEE DRIVE IN ATLANTIC BEACH. INSTALL RECTANGULAR RAPID FLASHING BEACONS.	0.5	Highway	Safety	2	Down East RPO	HS-2002AA	Region B	HSIP					2024	\$32,000			\$32,000	
CARTERET	US 70	NCDOT	AT SR 1174 (TURNER STREET) IN BEAUFORT. ADD PEDESTRIAN SIGNAL HEADS AT EXISTING CROSSWALKS.	0.5	Highway	Safety	2	Down East RPO	HS-2002AB	Region B	HSIP					2024	\$55,000)		\$55,000	
CARTERET	US 70	NCDOT	AT SR 1300 (MERRIMON ROAD). UPGRADE TRAFFIC SIGNAL.	0.5	Highway	Safety	2	Down East RPO	HS-2002AC	Region B	HSIP					2024	\$25,000)		\$25,000	
LENOIR, WAYNE	NC 55	NCDOT	FROM .86 MILES WEST OF NC 903 TO NC 11. INSTALL RUMBLE STRIPS.	11.76	Highway	Safety	2, 4	Eastern Carolina RPO	HS-2002AD	Region A, B	HSIP					2025	\$380,000)		\$380,000	
LENOIR	US 70 / US 258 (WEST VERNON AVENUE)	NCDOT	630 FEET EAST OF US 258 IN KINSTON. REMOVE EASTBOUND LEFTOVER.	0.5	Highway	Safety	2	Eastern Carolina RPO	HS-2002AE	Region B	HSIP					2024	\$205,000)		\$205,000	
CARTERET	US 70	NCDOT	FROM GLADYS TEASLEY LANE TO SR 1753 (ARTHUR FRAM ROAD) IN MOREHEAD CITY. CONSTRUCT REDUCED CONFLICT INTERSECTION INCLUDING MODIFICATION OF FIVE FULL-MOVEMENT MEDIAN OPENINGS.	0.65	Highway	Safety	2	Down East RPO	HS-2002AF	Region B	HSIP			2025	\$150,000	2025	\$940,000)		\$1,090,000	
JONES	US 70	NCDOT	AT SR 1002 (WYSE FORK ROAD) / SR 1309 (CASWELL STATION ROAD). CONSTRUCT REDUCED CONFLICT INTERSECTION.	0.5	Highway	Safety	2	Down East RPO	HS-2002AG	Region B	HSIP			2024	\$30,000	2024	\$965,000)		\$995,000	
PITT	US 264 ALTERNATE (GREENVILE BOULEVARD)	NCDOT	FROM 200 FEET SOUTH OF LUCI DRIVE AND NC 33 (10TH STREET) IN GREENVILLE. CONSTRUCT PEDESTRIAN IMPORVEMENTS INCLUDING CROSSWALKS, PEDESTRIAN SIGNAL HEADS, AND SIDEWALK.		Highway	Safety	2	Greenville Urban Area MPO	HS-2002AH	Region B	HSIP			2024	\$125,000	2024	\$315,000			\$440,000	
CARTERET	US 70	NCDOT	AT NC 101 IN BEAUFORT. UPGRADE TRAFFIC SIGNAL AND INSTALL ADVANCE SIGNAL AHEAD FLASHERS.	0.5	Highway	Safety	2	Down East RPO	HS-2002AI	Region B	HSIP					2024	\$55,000)		\$55,000	
CARTERET	NC 24	NCDOT	NC 24 BETWEEN SR 1259 (TAYLOR NOTION ROAD) AND US 70. INSTALL PAVEMENT MARKINGS AND RUMBLE STRIPES ON TWO-WAY LEFT TURN LANE.	15.07	Highway	Safety	2	Down East RPO	HS-2002B	Statewide Mobility	HSIP					2021	\$640,000)		\$640,000	COMPLETED.
LENOIR	US 70	NCDOT	INSTALL RESTRICTED CROSSING INTERSECTIONS AT US 70 AND SR 1324 (KENNEDY HOME ROAD) / SR 1519 (EASON ROAD) AND AT ADJACENT CROSSOVER TO THE WEST.		Highway	Safety	2	Eastern Carolina RPO	HS-2002C	Statewide Mobility	HSIP			2022	\$20,000	2022	\$250,000			\$270,000	UNDER CONSTRUCTION.
BEAUFORT	US 264	NCDOT	CONSTRUCT REDUCED CONFLICT INTERSECTION AT US 264 AND SR 1410 (VOA ROAD).	0.5	Highway	Safety	2	Mid-East RPO	HS-2002D	Statewide Mobility	HSIP	2022	\$15,000			2022	\$939,000			\$954,000	UNDER CONSTRUCTION.
PITT	US 264 ALTERNATE	NCDOT	US 264 ALTERNATE (GREENVILLE BOULEVARD) AT SR 1534 (OLD PACTOLUS ROAD). CONSTRUCT RESTRICTED- CROSSING INTERSECTION.	0.48	Highway	Safety	2	Greenville Urban Area MPO	HS-2002E	Region B	HSIP					2023	\$882,000)		\$882,000	UNDER CONSTRUCTION.
CRAVEN	SR 1001 / SR 1256 (MAIN STREET)	NCDOT	SR 1001 / SR 1256 (MAIN STREET) AT SR 1005 (SUNSET BOULEVARD). INSTALL ALL WAY STOP, REVISE OVERHEAD FLASHER, AND INSTALL CHANNELIZATION.	1	Highway	Safety	2	Down East RPO	HS-2002F	Division 2	HSIP	2024	\$15,000			2025	\$58,000			\$73,000	RIGHT-OF-WAY IN PROGRESS.
CARTERET	NC 58 (SALTER PATH ROAD)	NCDOT	NC 58 (SALTER PATH ROAD) AT THE OCEAN CLUB ENTRANCE JUST WEST OF TRADEWINDS DRIVE. INSTALL CROSSWALK WITH RAPID FLASHING BEACONS.	0.5	Highway	Safety	2	Down East RPO	HS-2002G	Region B	HSIP					2022	\$25,000			\$25,000	COMPLETED.
CARTERET	NC 58 (WEST FORT MACON ROAD)	NCDOT	NC 58 (WEST FORT MACON ROAD) AT ATLANTIC STATION SHOPPING CENTER / ATLANTIC BEACH TOWN PARK. INSTALL PEDESTRIAN HEADS FOR EXISTING SIGNAL AND WHEEL CHAIR RAMP REVISIONS.	0.5	Highway	Safety	2	Down East RPO	HS-2002H	Region B	HSIP					2022	\$12,000			\$12,000	UNDER CONSTRUCTION.

			BASIC PROJECT INFORMATION	N .										FIS	CAL YEAR PROJECT PH	ASE SCHEDULED TO	START				
COUNTY(S)	ROUTE/CITY	RESPONSIBLE AGENCY	DESCRIPTION	LENGTH (MILES)	MODE	FUNDING PROGRAM	DIVISION(S)	MPOs/RPOs	PROJECT ID	STI CATEGORY FUNDED	FUNDING SOURCE (SEE FUNDING SOURCES TAB FOR MORE INFO)	RIGHT-OF-WAY PROJECTED SCHEDULE	TOTAL REMAINING FUNDS NEEDED FOR RIGHT-OF-WAY	UTILITIES PROJECTED SCHEDULE	TOTAL REMAINING FUNDS NEEDED FOR UTILITIES	CONSTRUCTION PROJECTED SCHEDULE	TOTAL REMAINING FUNDS NEEDED FOR CONSTRUCTION		TOTAL REMAINING FUNDS FOR OTHER ACTIVITIES	TOTAL REMAINING FUNDS NEEDED	COMMENT
CARTERET	NC 58	NCDOT	NC 58 JUST WEST OF CEDAR LANE. INSTALL CROSSWALKS CONCRETE MONOLITHIC PEDESTRIAN REFUGE ISLAND, SIDEWALKS, AND RECTANGULAR RAPID-FLASHING BEACONS.	0.5	Highway	Safety	2	Down East RPO	HS-2002I	Region B	HSIP					2024	\$77,000			\$77,000	
PITT	NC 33	NCDOT	NC 33 FROM US 13/NC 11 (MEMORIAL DRIVE) TO DAUGHTRIDGE DRIVE IN GREENVILLE. INSTALL MEDIAN ISLAND AND REVISE PAVEMENT MARKINGS.	0.07	Highway	Safety	2	Greenville Urban Area MPO	HS-2002J	Region B	HSIP					2023	\$120,000			\$120,000	UNDER CONSTRUCTION.
LENOIR	NC 11	NCDOT	NC 11 AT SR 1716 (HARVEY ROUSE ROAD), NC 11 AT NC 118/SR 1091 (GRIFTON-HUGO ROAD), AND NC 11 AT SR 1714 (CREEK ROAD). CONVERT MEDIAN OPENINGS TO REDUCED CONFLICT INTERSECTIONS.	0.68	Highway	Safety	2	Eastern Carolina RPO	HS-2002K	Region B	HSIP			2023	\$80,000	2023	\$1,100,000			\$1,180,000	UNDER CONSTRUCTION.
PITT	US 264 ALTERNATE	NCDOT	US 264 ALTERNATE/NC 43 (GREENVILLE BOULEVARD) AT NC 11/NC 43/NC 903 (MEMORIAL DRIVE) AND NC 11/NC 903 (MEMORIAL DRIVE) AT MALL DRIVE IN GREENVILLE. REVISE AND CONSTRUCT TURN LANES.		Highway	Safety	2	Greenville Urban Area MPO	HS-2002L	Region B	HSIP					2024	\$896,000			\$896,000	
PITT	SR 1598 (10TH STREET)	NCDOT	SR 1598 (10TH STREET) AT COLLEGE HILL DRIVE AND SR 1598 (10TH STREET) AT ELM STREET IN GREENVILLE. UPGRADE TRAFFIC SIGNALS.	0.5	Highway	Safety	2	Greenville Urban Area MPO	HS-2002M	Division 2	HSIP					2024	\$55,000			\$55,000	UNDER CONSTRUCTION.
LENOIR	US 258	NCDOT	US 258 AT SR 1342 (WILL BAKER ROAD / CENTRAL AVENUE). INSTALL FLASHER AND UPGRADE TRAFFIC SIGNAL.	0.5	Highway	Safety	2	Eastern Carolina RPO	HS-2002N	Region B	HSIP					2023	\$62,000			\$62,000	UNDER CONSTRUCTION.
CRAVEN	US 17 BUSINESS (MARTIN LUTHER KING JR. BOULEVARD)	NCDOT	US 17 BUSINESS (MARTIN LUTHER KING JR. BOULEVARD) AT TRENT CREEK ROAD. INSTALL FLASHER.	0.5	Highway	Safety	2	New Bern Area MPO	HS-2002O	Region B	HSIP					2023	\$25,000			\$25,000	under construction.
LENOIR	US 258	NCDOT	US 258 AT SR 1120 (NOBLES MILL ROAD) AND US 258 AT SR 1908 (BILL STROUD ROAD). CONSTRUCT TURN LANES.		Highway	Safety	2	Eastern Carolina RPO	HS-2002P	Region B	HSIP			2024	\$150,000	2024	\$661,000			\$811,000	UTILITY RELOCATION IN PROGRESS.
LENOIR, ONSLOW, JONES	US 258	NCDOT	US 258 BETWEEN NC 24 IN RICHLANDS AND US 70 IN KINSTON. INSTALL RUMBLES STRIPES.	25.07	Highway	Safety	2, 3	Eastern Carolina RPO, Jacksonville Urban Area MPO, Down East RPO	HS-2002Q	Region B	HSIP					2025	\$585,000			\$585,000	
PITT	SR 1702 (EVANS STREET)	NCDOT	SR 1702 (EVANS STREET) AT HOWELL STREET IN GREENVILLE. INSTALL TRAFFIC SIGNAL WITH PEDESTRIAN ACCOMMODATIONS.	0.5	Highway	Safety	2	Greenville Urban Area MPO	HS-2002R	Division 2	HSIP			2023	\$65,000	2023	\$400,000			\$465,000	under construction.
PITT, CRAVEN, EDGECOMBE	NC 43	NCDOT	NC 43 BETWEEN NC 118 IN CRAVEN COUNTY AND SR 1730 (HERMAN GARRIS ROAD) IN PITT COUNTY, NC 43 BETWEEN SR 1205 (ROCK SPRING ROAD) AND THE SOUTHERN LIMITS OF FALKLAND, AND NC 43 BETWEEN THE NORTHERN LIMITS OF FALKLAND IN PITT COUNTY AND NC 42 IN EDGECOMBE COUNTY. INSTALL RUMBLE STRIPES WITH SIX-INCH PAVEMENT MARKINGS.	33.01	Highway	Safety	2, 4	Mid-East RPO, Greenville Urban Area MPO, Down East RPO, Upper Coastal Plain RPO	HS-2002S	Region A, B	HSIP					2024	\$760,000			\$760,000	
PITT, GREENE	US 264	NCDOT	US 264 BETWEEN THE WILSON COUNTY LINE AND SR 1128 (DAVENPORT FARM ROAD) / SR 1206 (BELL ARTHUF ROAD) IN PITT COUNTY. INSTALL RUMBLE STRIPES.	R 11.76	Highway	Safety	2	Mid-East RPO, Eastern Carolina RPO, Greenville Urban Area MPO	HS-2002T	Region B	HSIP					2024	\$378,000			\$378,000	UNDER CONSTRUCTION.
CARTERET	SR 1310 (LENNOXVILLE ROAD)	NCDOT	SR 1310 (LENNOXVILLE ROAD) AT CARTERET AVENUE IN BEAUFORT. INSTALL CROSSWALK SIGNALIZATION.		Highway	Safety	2	Down East RPO	HS-2002U	Division 2	HSIP					2024	\$25,000			\$25,000	UNDER CONSTRUCTION.
CRAVEN	NC 55 (NEUSE BOULEVARD)	NCDOT	AT SR 1215 (SIMMONS STREET) IN NEW BERN. INSTALL PEDESTRIAN SIGNALS AND CROSSWALKS.	0.5	Highway	Safety	2	New Bern Area MPO	HS-2002V	Region B	HSIP					2024	\$18,000			\$18,000	
CRAVEN	NC 55 (NEUSE BOULEVARD)	NCDOT	AT SR 1309 / SR 1402 (GLENBURNIE ROAD) IN NEW BERN INSTALL PEDESTRIAN SIGNALS AND CROSSWALKS.	N. 0.5	Highway	Safety	2	New Bern Area MPO	HS-2002W	Region B	HSIP					2024	\$18,000)		\$18,000	
PITT	SR 1725 (COUNTY HOME ROAD)	NCDOT	AT EXISTING CROSSWALK JUST SOUTH OF DISTRICT PARK DRIVE IN GREENVILLE. INSTALL RECTANGULAR RAPID FLASHING BEACONS.	0.5	Highway	Safety	2	Greenville Urban Area MPO	HS-2002X	Division 2	HSIP					2024	\$35,000	,		\$35,000	UNDER CONSTRUCTION.
CRAVEN	NC 55 (NEUSE BOULEVARD)	NCDOT	AT FORT TOTTEN DRIVE AND FIRST STREET INTERSECTIONS IN NEW BERN. INSTALL PEDESTRIAN HEADS AT FORT TOTTEN DRIVE. UPGRADE BOTH TRAFFIC SIGNALS.	0.5	Highway	Safety	2	New Bern Area MPO	HS-2002Y	Region B	HSIP					2024	\$76,000			\$76,000	
PITT	SR 1131 (REEDY BRANCH ROAD)	NCDOT	SR 1131 (REEDY BRANCH ROAD) AT BULLDOG RUN AND EDDIE SMITH STREET IN WINTERVILLE. INSTALL RECTANGULAR RAPID FLASHING BEACONS.	0.5	Highway	Safety	2	Greenville Urban Area MPO	HS-2002Z	Division 2	HSIP					2024	\$55,000			\$55,000	
CARTERET	US 70	NCDOT	AT SR 1300 (MERRIMON ROAD). UPGRADE TRAFFIC SIGNAL.	0.5	Highway	Safety	2	Down East RPO	HS-2004AC	Region B	HSIP					2024	\$210,000			\$210,000	
LENOIR, WAYNE	NC 55	NCDOT	FROM .86 MILES WEST OF NC 903 TO NC 11. INSTALL RUMBLE STRIPS.	11.76	Highway	Safety	2, 4	Eastern Carolina RPO	HS-2004AD	Region A, B	HSIP					2025	\$490,000			\$490,000	
BEAUFORT, CARTERET, CRAVEN, PITT, GREENE, JONES, LENOIR, PAMLICO	VARIOUS	NCDOT	SAFETY IMPROVEMENTS AT VARIOUS LOCATIONS IN DIVISION 2.		Highway	Safety	2	Down East RPO, Eastern Carolina RPO, Greenville Urban Area MPO, Mid-East RPO, New Bern Area MPO	HS-2402												PROGRAMMED FOR PRELIMINARY ENGINEERING ONLY. INDIVIDUAL PROJECTS AND FUNDING TO BE REQUESTED IN THE FUTURE AS NEEDED.
BEAUFORT, CARTERET, CRAVEN, PITT, GREENE, JONES, LENOIR, PAMLICO	VARIOUS	NCDOT	DIVISION 2 RUMBLE STRIPS, GUARDRAIL, SAFETY AND LIGHTING IMPROVEMENTS AT SELECTED LOCATIONS.		Highway	Safety	2	Down East RPO, Eastern Carolina RPO, Greenville Urban Area MPO, Mid-East RPO	W-5202	Region B											DIVISION PURCHASE ORDER CONTRACT (DPOC) - IN PROGRESS
BEAUFORT, CARTERET, CRAVEN, PITT, GREENE, JONES, LENOIR, PAMLICO		NCDOT	SAFETY IMPROVEMENTS AT VARIOUS LOCATIONS IN DIVISION 2.		Highway	Safety	2	Down East RPO, Eastern Carolina RPO, Greenville Urban Area MPO, Mid-East RPO, New Bern Area MPO	W-5702												IN PROGRESS

			BASIC PROJECT INFORMATION	N										FISC	CAL YEAR PROJECT PH	ASE SCHEDULED TO	START				
COUNTY(S)	ROUTE/CITY	RESPONSIBLE AGENCY	DESCRIPTION	LENGTH (MILES)	MODE	FUNDING PROGRAM	DIVISION(S)	MPOs/RPOs	PROJECT ID	STI CATEGORY FUNDED	FUNDING SOURCE (SEE FUNDING SOURCES TAB FOR MORE INFO)	RIGHT-OF-WAY PROJECTED SCHEDULE	TOTAL REMAINING FUNDS NEEDED FOR RIGHT-OF-WAY	UTILITIES PROJECTED SCHEDULE	TOTAL REMAINING FUNDS NEEDED FOR UTILITIES	CONSTRUCTION PROJECTED SCHEDULE	TOTAL REMAINING FUNDS NEEDED FOR CONSTRUCTION		TOTAL REMAINING FUNDS FOR OTHER ACTIVITIES	TOTAL REMAINING FUNDS NEEDED	COMMENT
BEAUFORT, CARTERET, CRAVEN, PITT, GREENE, JONE LENOIR, PAMLICO		NCDOT	SAFETY IMPROVEMENTS AT VARIOUS LOCATIONS.		Highway	Safety	2	Down East RPO, Eastern Carolina RPO, Greenville Urban Area MPO, Mid-East RPO, New Bern Area MPO	W-5702DIV	Division 2	HSIP	2022	\$30,000			2020	\$375,000			\$405,000	
BEAUFORT, CARTERET, CRAVEN, PITT, GREENE, JONE LENOIR, PAMLICO		NCDOT	SAFETY IMPROVEMENTS AT VARIOUS LOCATIONS.		Highway	Safety	2	Down East RPO, Eastern Carolina RPO, Greenville Urban Area MPO, Mid-East RPO, New Bern Area MPO	W-5702REG	Region B	HSIP	2020	\$131,000			2020	\$3,125,000			\$3,256,000	
BEAUFORT, CARTERET, CRAVEN, PITT, GREENE, JONE LENOIR, PAMLICO		NCDOT	SAFETY IMPROVEMENTS AT VARIOUS LOCATIONS.		Highway	Safety	2	Down East RPO, Eastern Carolina RPO, Greenville Urban Area MPO, Mid-East RPO, New Bern Area MPO	W-5702SW	Statewide Mobility	HSIP	2022	\$40,000			2020	\$500,000			\$540,000	
BEAUFORT, CARTERET, CRAVEN, PITT, GREENE, JONE LENOIR, PAMLICO		NCDOT	SAFETY IMPROVEMENTS AT VARIOUS LOCATIONS IN DIVISION 2.		Highway	Safety	2	Down East RPO, Eastern Carolina RPO, Greenville Urban Area MPO, Mid-East RPO, New Bern Area MPO	W-5802												
CARTERET	SR 1493	NCDOT	SR 1493 (LIVE OAK STREET) AT CAMPEN ROAD. REVISE TRAFFIC SIGNAL, INSTALL PEDESTRIAN CROSSING WITH SIGNAL HEADS, AND UPGRADE SIDEWALK.	0.5	Highway	Safety	2	Down East RPO	W-5802A	Division 2	HSIP					2021	\$38,000			\$38,000	COMPLETED.
CARTERET	NC 58	NCDOT	NC 58 (E. FORT MACON ROAD) AT BROOKS STREET. INSTALL RECTANGULAR RAPID FLASH BEACON AT CROSSWALK.	0.5	Highway	Safety	2	Down East RPO	W-5802B	Region B	HSIP					2021	\$30,000			\$30,000	COMPLETED.
CARTERET	NC 58	NCDOT	NC 58 (E. FORT MACON ROAD) AT E. BOGUE SOUND DRIVE. INSTALL RECTANGULAR RAPID FLASH BEACON AT CROSSWALK.	т 0.5	Highway	Safety	2	Down East RPO	W-5802C	Region B	HSIP					2021	\$30,000			\$30,000	COMPLETED.
PAMLICO, CARTERE CRAVEN	T, US 70, NC 55	NCDOT	US 70 BETWEEN NUNN STREET AND SR 1605 (FRIENDLY ROAD) IN MOREHEAD CITY, AND NC 55 BETWEEN US 17 IN BRIDGETON AND SR 1210 (1ST STREET) IN BAYBORO. INSTALL 6 INCH LONG LIFE PAVEMENT MARKINGS.	28.28	Highway	Safety	2	Down East RPO	W-5802E	Statewide Mobility	HSIP					2021	\$865,000			\$865,000	COMPLETED.
CRAVEN	US 70 (HAVELOCK BYPASS)	NCDOT	NORTH OF PINE GROVE TO NORTH OF CARTERET COUNT LINE. CONSTRUCT MULTI-LANE FACILITY ON NEW LOCATION.	10.1	Highway	STI (Prioritization)	2	Down East RPO, New Bern Area MPO	R-1015												UNDER CONSTRUCTION. GARVEE BOND FUNDING: \$3.8M FOR RIGHT-OF-WAY, \$2.2M FOR UTILITIES, AND \$100M FOR CONSTRUCTION, PAYBACK FY 2019 - 2033.
CRAVEN	US 70 (HAVELOCK BYPASS)	NCDOT	NORTH OF PINE GROVE TO NORTH OF CARTERET COUNT LINE. CONSTRUCT MULTI-LANE FACILITY ON NEW LOCATION.		Highway	STI (Prioritization)	2	New Bern Area MPO	R-1015DIV	Division 2	NHP, S(M)	2019	\$2,603,000	2019	\$1,517,000	2019	\$114,172,000			\$118,292,000	SEE PARENT PROJECT FOR GARVEE DETAILS.
CRAVEN	US 70 (HAVELOCK BYPASS)	NCDOT	NORTH OF PINE GROVE TO NORTH OF CARTERET COUNT LINE. CONSTRUCT MULTI-LANE FACILITY ON NEW LOCATION.		Highway	STI (Prioritization)	2	New Bern Area MPO	R-1015REG	Region B	NHP, S(M)	2019	\$2,603,000	2019	\$1,517,000	2019	\$105,707,000			\$109,827,000	SEE PARENT PROJECT FOR GARVEE DETAILS.
CRAVEN, JONES	US 17 (NEW BERN BYPASS)	NCDOT	US 17 SOUTH OF NEW BERN TO US 17 NORTH OF NEW BERN. FOUR LANE DIVIDED FREEWAY ON NEW LOCATION.	16.1	Highway	STI (Prioritization)	2	New Bern Area MPO, Down East RPO	R-2301												SECTION A GARVEE BOND FUNDING: \$33.9 MILLION FOR CON, PAYBACK FY 2009-2020.
CRAVEN	US 17 NEW BERN BYPASS	NCDOT	US 70 TO US 17 NORTH OF NEW BERN.		Highway	STI (Prioritization)	2	Down East RPO, New Bern Area MPO	R-2301B	Not Funded	Т	NOT FUNDED	\$15,800,000	NOT FUNDED		NOT FUNDED	\$146,000,000	NOT FUNDED		\$161,800,000	
MARTIN, BEAUFORT	US 17	NCDOT	WASHINGTON BYPASS NORTH OF NC 171 TO MULTI-LANES SOUTH OF WILLIAMSTON. WIDEN TO FOUR LANES.	10.01	Highway	STI (Prioritization)	1, 2	Mid-East RPO	R-2511	Division 1, 2	Т	2019	\$10,471,000	2019	\$2,200,000	2022	\$99,343,000			\$112,014,000	UNDER CONSTRUCTION.
CRAVEN	US 17	NCDOT	NC 43 TO SR 1438 (SPRUILL TOWN ROAD). WIDEN TO MULTI-LANES.	15.2	Highway	STI (Prioritization)	2	Down East RPO	R-2513												
CRAVEN	US 17	NCDOT	NORTH OF NC 43 TO SR 1438 (SPRUILL TOWN ROAD).	1.86	Highway	STI (Prioritization)	2	Down East RPO	R-2513A	Division 2	Т	2027	\$3,000,000	2027	\$2,400,000	2028	\$15,200,000			\$20,600,000	
CRAVEN	US 17	NCDOT	SR 1438 (SPRUILL TOWN ROAD) TO SR 1637 (MILL POND ROAD).)	Highway	STI (Prioritization)	2	Down East RPO	R-2513B	Not Funded	Т	NOT FUNDED	\$5,800,000	NOT FUNDED	\$800,000	NOT FUNDED	\$16,300,000	NOT FUNDED		\$22,900,000	
CRAVEN	US 17	NCDOT	SR 1637 (MILL POND ROAD) TO SR 1646 (MILE ROAD).		Highway	STI (Prioritization)	2	Down East RPO	R-2513C	Not Funded	T	NOT FUNDED	\$2,300,000	NOT FUNDED	\$600,000	NOT FUNDED	\$11,300,000	NOT FUNDED		\$14,200,000	
CRAVEN	US 17	NCDOT	SR 1646 (MILE ROAD) IN CRAVEN COUNTY TO SR 1130 (C.C. ROAD) IN BEAUFORT COUNTY.		Highway	STI (Prioritization)	2	Down East RPO	R-2513D	Not Funded	Т	NOT FUNDED	\$4,600,000	NOT FUNDED	\$600,000	NOT FUNDED	\$21,000,000	NOT FUNDED		\$26,200,000	
BEAUFORT	US 17	NCDOT	SR 1130 (C.C. ROAD) TO SOUTH OF SR 1127 (POSSUM TRACK ROAD).		Highway	STI (Prioritization)	2	Mid-East RPO	R-2513E	Not Funded	Т	NOT FUNDED	\$4,600,000	NOT FUNDED	\$600,000	NOT FUNDED	\$18,300,000	NOT FUNDED		\$23,500,000	
LENOIR	US 70 (FUTURE I-42)	NCDOT	EXISTING FREEWAY NEAR LAGRANGE TO EXISTING FREEWAY NEAR DOVER. UPGRADE ROADWAY TO FREEWAY, PART ON NEW LOCATION.	18.7	Highway	STI (Prioritization)	2	Eastern Carolina RPO	R-2553												
LENOIR	US 70 (FUTURE I-42)	NCDOT	EXISTING FREEWAY NEAR LAGRANGE TO SR 1522 (ALBER SUGGS ROAD).	RT	Highway	STI (Prioritization)	2	Eastern Carolina RPO	R-2553A	Not Funded	Т	NOT FUNDED	\$45,842,000	NOT FUNDED	\$1,447,000	NOT FUNDED	\$44,000,000	NOT FUNDED		\$91,289,000	
LENOIR	US 70 (FUTURE I-42)	NCDOT	SR 1522 (ALBERT SUGGS ROAD) TO NC 148 (HARVEY	2.82	Highway	STI (Prioritization)	2	Eastern Carolina RPO	R-2553B	Not Funded	Т	NOT FUNDED	\$8,300,000		\$6,000,000		\$55,801,000			\$70,101,000	
LENOIR	US 70 (FUTURE I-42)	NCDOT	PARKWAY). NC 148 (HARVEY PARKWAY) TO US 70 EAST OF NC 58.		Highway	STI (Prioritization)	2	Eastern Carolina RPO	R-2553C	Statewide Mobility	Т	FUNDED FOR PRELIMINARY ENGINEERING ONLY	\$82,600,000	FUNDED FOR	\$3,900,000 Y	FUNDED FOR	\$320,701,000			\$407,201,000	
LENOIR, JONES	US 70 (FUTURE I-42)	NCDOT	EAST OF NC 58 TO EAST OF SR 1002 (WYSE FORK ROAD).		Highway	STI (Prioritization)	2	Eastern Carolina RPO, Down East	R-2553D	Not Funded	Т	NOT FUNDED	\$14,731,000	NOT FUNDED	\$1,964,000	NOT FUNDED	\$60,000,000	NOT FUNDED		\$76,695,000	
JONES	US 70 (FUTURE I-42)	NCDOT	EAST OF SR 1002 (WYSE FORK ROAD) TO EXISTING		Highway	STI (Prioritization)	2	Down East RPO	R-2553E	Not Funded	Т	NOT FUNDED	\$6,805,000		\$1,756,000		\$53,000,000	NOT FUNDED		\$61,561,000	
CRAVEN	US 17	NCDOT	FREEWAY NEAR DOVER. MILLS STREET IN BRIDGETON TO NC 43. WIDEN TO MUL	LTI 9.8	Highway	STI (Prioritization)	2	Down East RPO, New Bern Area	R-3403	Region B											
		NCDOT	LANES.	7.19			2	MPO Down East RPO, New Bern Area	R-3403B		т	2027	¢6,000,000	2027	\$4,500,000	2020	\$71,800,000			¢83 300 000	
CRAVEN	US 17 NC 43 CONNECTOR		SR 1433 (ANTIOCH ROAD) TO NORTH OF NC 43. US 17 BUSINESS TO SOUTH OF US 17/US 70.		Highway	STI (Prioritization) STI (Prioritization)	2	MPO New Bern Area MPO	R-4463A	Region B Region B	T	2027	\$6,000,000 \$3,440,000		\$4,500,000		\$71,800,000	2020	\$1,725,000	\$82,300,000 \$46,565,000	RIGHT-OF-WAY IN PROGRESS. BUILD NC BOND FUNDING: \$1,335,267 FOR PE, \$191,706.08 FOR ROW PAYBACK 2020 - 2034
CARVEN	TO TO CONNECTOR	NCDOT	33 27 BOSINESS TO SOUTH OF 03 17/03 70.	2.29	ingriway	STER HOHIZALION)		THE SCHILL ALEG WIFU	11 4403A	wegioti p	,	2020	,3,440,000	2023	φ1,300,000	2023	φ+υ,1υυ,υυυ	2020	φ1,120,000	ψ + υ,3 0 3,000	\$191,706.08 FOR ROW PAYBACK 2020 - 2034 (FY 2019 / YR 1 SALE).

			BASIC PROJECT INFORMATION	ı										FISC	CAL YEAR PROJECT PHA	SE SCHEDULED TO S	TART				
COUNTY(S)	ROUTE/CITY	RESPONSIBLE AGENCY	DESCRIPTION	LENGTH (MILES)	MODE	FUNDING PROGRAM	DIVISION(S)	MPOs/RPOs	PROJECT ID	STI CATEGORY FUNDED	FUNDING SOURCE (SEE FUNDING SOURCES TAB FOR MORE INFO)	RIGHT-OF-WAY PROJECTED SCHEDULE	TOTAL REMAINING FUNDS NEEDED FOR RIGHT-OF-WAY	UTILITIES PROJECTED SCHEDULE	TOTAL REMAINING FUNDS NEEDED FOR UTILITIES	CONSTRUCTION PROJECTED SCHEDULE	TOTAL REMAINING FUNDS NEEDED FOR CONSTRUCTION	PROJECTED SCHEDULE FOR OTHER ACTIVITIES	TOTAL REMAINING FUNDS FOR OTHER ACTIVITIES	TOTAL REMAINING FUNDS NEEDED	COMMENT
CARTERET	US 70/NC 12	NCDOT	SR 1429 (OLGA ROAD) TO SR 1350 (WHITEHURST ROAD). UPGRADE ROADWAY.	9.18	Highway	STI (Prioritization)	2	Down East RPO	R-4746	Not Funded	Т	NOT FUNDED	\$30,900,000	NOT FUNDED	\$9,100,000	NOT FUNDED	\$71,199,000	NOT FUNDED		\$111,199,000	
LENOIR	NC 148 (CF HARVEY PARKWAY)	NCDOT	NC 58 TO NC 11. CONSTRUCT MULTI-LANE FACILITY ON NEW LOCATION.	4.07	Highway	STI (Prioritization)	2	Eastern Carolina RPO	R-5703	Region B	Т					2018	\$74,609,000			\$74,609,000	COMPLETE. BUILD NC BOND FUNDING: \$35,950,590 FOR CON PAYBACK 2019 - 2033 (FY 2019 / YR 1 SALE).
CARTERET	SR 1176 (BRIDGES STREET EXTENSION)	NCDOT	SR 1738 (BRIDGES STREET) TO SR 1147 (MCCABE ROAD). WIDEN EXISTING ROADWAY AND CONSTRUCT PART ON NEW LOCATION.	3.02	Highway	STI (Prioritization)	2	Down East RPO	R-5727	Division 2	Т	2027	\$12,701,000	2027	\$1,300,000	2029	\$62,699,000			\$76,700,000	,
CRAVEN	US 70	NCDOT	SR 1124 (GRANTHAM ROAD) TO THE PROPOSED US 70 HAVELOCK BYPASS. UPGRADE ROADWAY TO FREEWAY.	8.6	Highway	STI (Prioritization)	2	New Bern Area MPO	R-5777												
CRAVEN	US 70	NCDOT	TABERNA WAY. CONVERT AT-GRADE INTERSECTION TO INTERCHANGE.	1	Highway	STI (Prioritization)	2	New Bern Area MPO	R-5777A	Statewide Mobility	Т	2020	\$47,438,000	2020	\$300,000	2020	\$50,778,000			\$98,516,000	UNDER CONSTRUCTION. DESIGN BUILD PROJECT. LETTING TO BE COMBINED WITH R-5777B AND U-5713.
CRAVEN	US 70	NCDOT	WEST THURMAN ROAD/EAST THURMAN ROAD. CONVERT AT-GRADE INTERSECTION TO INTERCHANGE.	1	Highway	STI (Prioritization)	2	New Bern Area MPO	R-5777B	Region B	Т	2020	\$47,447,000	2020	\$300,000	2020	\$50,778,000	2020	\$105,000	\$98,630,000	DESIGN BUILD PROJECT. UNDER CONSTRUCTION. LETTING TO BE COMBINED WITH R-5777A AND U-5713. BUILD NC BOND FUNDING: \$84,124 FOR PE, \$6,534.01 FOR ROW PAYBACK 2020 - 2034 (FY 2019 / YR 1 SALE).
CRAVEN	US 70	NCDOT	EAST OF THURMAN ROAD TO HAVELOCK BYPASS. UPGRADE ROADWAY TO FREEWAY AND CONSTRUCT SERVICE ROADS.	6.88	Highway	STI (Prioritization)	2	New Bern Area MPO	R-5777C	Statewide Mobility	Т	2023	\$29,129,000	2023	\$20,586,000	2023	\$278,703,000			\$328,418,000	RIGHT-OF-WAY IN PROGRESS.
CRAVEN, JOHNSTON, WAYNE, LENOIR, CARTERET, WAKE	US 70	NCDOT	INSTALL BROADBAND FIBER ALONG US 70 FROM I-40 TO PORT OF MOREHEAD CITY.	138.47	Highway	STI (Prioritization)	2, 4, 5	Down East RPO, Eastern Carolina RPO, New Bern Area MPO, Upper Coastal Plain RPO, Goldsboro Urban Area MPO, Capital Area MPO	R-5777D	Statewide Mobility	DP, T					2021	\$33,500,000			\$33,500,000	UNDER CONSTRUCTION. LETTING TO BE COMBINED WITH 1-5986C, HO-0002A, HO-0002B, AND HO-0002C. DP FUNDS REPRESENT FEDERAL INFRA GRANT FUNDS.
GREENE	US 13 BYPASS	NCDOT	NC 58 (KINGOLD BOULEVARD) TO NC 91. WIDEN TO THREE LANES WITH CENTER TURN LANE.	1.18	Highway	STI (Prioritization)	2	Eastern Carolina RPO	R-5812	Division 2	L, T					2020	\$9,165,000	2020	\$1,290,000	\$10,455,000	UNDER CONSTRUCTION. BUILD NC BOND FUNDING: \$953,999 FOR PE, \$3.463,495.25 FOR CON PAYBACK 2020 - 2034 (FY 2019 / VR 1 SALE); \$47,286 FOR PE, \$3,150,897 FOR CON PAYBACK 2021 - 2035 (FY 2021 / VR 2&3 SALE).
LENOIR	US 70	NCDOT	SR 1227 (JIM SUTTON ROAD)/SR 1252 (WILLIE MEASLEY ROAD). CONVERT AT GRADE INTERSECTION TO INTERCHANGE.	1	Highway	STI (Prioritization)	2	Eastern Carolina RPO	R-5813	Not Funded	NHP	NOT FUNDED	\$13,200,000	NOT FUNDED	\$7,000,000	NOT FUNDED	\$69,900,000	NOT FUNDED		\$90,100,000	,
LENOIR, GREENE	US 258	NCDOT	SR 1101 (BROWNTOWN ROAD) TO SR 2010 (C. F. HARVEY PARKWAY). WIDEN TO MULTI-LANES.	4.79	Highway	STI (Prioritization)	2	Eastern Carolina RPO	R-5814	Division 2	Т	2027	\$11,900,000	2027	\$3,400,000	2029	\$31,301,000			\$46,601,000	
CARTERET	NC 58 (WEST FORT MACON)	NCDOT	ATLANTIC BEACH CAUSEWAY. ADD RIGHT TURN LANE.		Highway	STI (Prioritization)	2	Down East RPO	R-5816	Region B	Т	2020	\$600,000			2023	\$2,200,000			\$2,800,000	UNDER CONSTRUCTION.
WAYNE, GREENE	US 13	NCDOT	SR 1572 (SAULSTON ROAD) TO SR 1700 (RODELL BARROW ROAD). MODERNIZE ROADWAY.	V 3.64	Highway	STI (Prioritization)	2, 4	Goldsboro Urban Area MPO, Eastern Carolina RPO	R-5853	Division 2, 4	BGANY	2025	\$2,488,000	2025	\$3,040,000	2027	\$8,800,000			\$14,328,000	
CARTERET	NC 24	NCDOT	NC 58. INTERSECTION IMPROVEMENTS.	1	Highway	STI (Prioritization)	2	Down East RPO	R-5858	Statewide	NHP, T	2023	\$750,000			2026	\$8,400,000			\$9,150,000	RIGHT OF WAY IN PROGRESS.
CARTERET	NC 58 (EMERALD DRIVE)	NCDOT	LOON STREET. INSTALL ROUNDABOUT.	0.5	Highway	STI (Prioritization)	2	Down East RPO	R-5884	Mobility Not Funded	T	NOT FUNDED	\$300,000	NOT FUNDED	\$300,000	NOT FUNDED	\$1,400,000	NOT FUNDED		\$2,000,000	
CARTERET	NC 58 (EMERALD DRIVE)	NCDOT	SR 1000 (COAST GUARD ROAD). INSTALL ROUNDABOUT.	0.5	Highway	STI (Prioritization)	2	Down East RPO	R-5886	Not Funded	Т	NOT FUNDED	\$300,000	NOT FUNDED	\$1,600,000	NOT FUNDED	\$1,700,000	NOT FUNDED		\$3,600,000	
BEAUFORT	NC 32	NCDOT	BRICK KILN ROAD. IMPROVE INTERSECTION. SR 1105 (GREENRIDGE ROAD) TO CAROLINA DRIVE.	0.5	Highway	STI (Prioritization)	2	Mid-East RPO	R-5897	Not Funded	Т	NOT FUNDED	\$454,000	NOT FUNDED	\$200,000	NOT FUNDED	\$1,400,000	NOT FUNDED		\$2,054,000	
GREENE	NC 58 (KINGOLD BOULEVARD)	NCDOT	UPGRADE ROADWAY.	0.95	Highway	STI (Prioritization)	2	Eastern Carolina RPO	R-5898	Not Funded	T	NOT FUNDED	\$200,000	NOT FUNDED	\$200,000	NOT FUNDED	\$7,500,000	NOT FUNDED		\$7,900,000	
CARTERET	SR 1175 (BRIDGES STREET)	NCDOT	SR 1243 (BARBOUR ROAD). REALIGN INTERSECTIONS.	1.3	Highway	STI (Prioritization)	2	Down East RPO	R-5941	Division 2	T	2027	\$7,400,000	2027	\$1,100,000	2029	\$2,000,000			\$10,500,000	
GREENE GREENE	US 13/US 258 US 13	NCDOT NCDOT	NC 91 TO US 258 SPLIT. UPGRADE TO FREEWAY. SR 1104 (HULL ROAD). UPGRADE INTERSECTION.	6.45 0.5	Highway Highway	STI (Prioritization) STI (Prioritization)	2	Eastern Carolina RPO Eastern Carolina RPO	R-5942 R-5943	Not Funded Division 2	T BGLT5	NOT FUNDED 2025	\$11,800,000 \$2,000,000	NOT FUNDED 2025	\$2,300,000 \$300,000	NOT FUNDED 2028	\$62,202,000 \$1,200,000	NOT FUNDED		\$76,302,000 \$3,500,000	
CARTERET	NC 58 (EMERALD DRIVE)	NCDOT	MANGROVE DRIVE. UPGRADE INTERSECTION. NC 101 TO SR 1429 (OLGA ROAD). ACCESS	0.5	Highway	STI (Prioritization)	2	Down East RPO	R-5944	Division 2	T	2027	\$337,000	2027	\$100,000	2029	\$3,100,000			\$3,537,000	
CARTERET	US 70 (LIVE OAK STREET)	NCDOT	MANAGEMENT.	1.8	Highway	STI (Prioritization)	2	Down East RPO	R-5945	Division 2	NHP	2027	\$18,400,000	2027	\$5,700,000	2029	\$27,700,000			\$51,800,000	
CARTERET	US 70 (LIVE OAK STREET)	NCDOT	SR 1310 (LENNOXVILLE ROAD). UPGRADE INTERSECTION.	0.5	Highway	STI (Prioritization)	2	Down East RPO	R-5946	Division 2	NHP	2027	\$4,900,000	2027	\$700,000	2029	\$2,200,000			\$7,800,000	
CARTERET	US 70 (CEDAR STREET)	NCDOT	US 70 (LIVE OAK STREET). CONSTRUCT ROUNDABOUT.	0.5	Highway	STI (Prioritization)	2	Down East RPO	R-5962	Not Funded	T	NOT FUNDED	\$3,300,000	NOT FUNDED	\$370,000	NOT FUNDED	\$1,700,000	NOT FUNDED		\$5,370,000	
PITT	SR 1700 (EVANS STREET/ OLD TAR ROAD)	NCDOT	SR 1711 (WORTHINGTON ROAD) IN WINTERVILLE TO US 264 ALTERNATE (GREENVILLE BOULEVARD) IN GREENVILLE. WIDEN TO FOUR LANES.	3.68	Highway	STI (Prioritization)	2	Greenville Urban Area MPO	U-2817	Division 2	BG50200, BG5200	2019	\$22,800,000	2019	\$3,972,000	2026	\$104,300,000			\$131,072,000	RIGHT-OF-WAY IN PROGRESS.
CRAVEN	SR 1763 (MILLER BOULEVARD)	NCDOT	SR 1756 (LAKE ROAD) TO OUTER BANKS DRIVE. WIDEN TO MULTI-LANES. SR 1756 (LAKE ROAD) FROM SR 1763 (MILLER BOULEVARD) TO HAVELOCK BYPASS. CONSTRUCT ROAD IMPROVEMENTS.	3.05	Highway	STI (Prioritization)	2	Down East RPO	U-3431	Division 2	Т	2026	\$17,300,000	2026	\$3,000,000	2029	\$45,001,000			\$65,301,000	
LENOIR	SR 1569 (CAREY ROAD EXTENSION)	NCDOT	SR 1572 (ROUSE ROAD) TO US 258. CONSTRUCT MULTI- LANES ON NEW LOCATION.	1.81	Highway	STI (Prioritization)	2	Eastern Carolina RPO	U-3618	Division 2	BGANY	2025	\$7,701,000	2025	\$2,700,000	2028	\$35,800,000			\$46,201,000	
PITT	SR 1598 (DICKINSON AVENUE)	NCDOT	NC 11 TO READE CIRCLE. IMPROVE ROADWAY.	1.34	Highway	STI (Prioritization)	2	Greenville Urban Area MPO	U-5606	Division 2	BG50200					2022	\$18,365,000			\$18,365,000	UNDER CONSTRUCTION.
CRAVEN	US 70	NCDOT	SR 1124 (GRANTHAM ROAD) TO NEUSE RIVER BRIDGE. UPGRADE ROADWAY TO FREEWAY.	1.8	Highway	STI (Prioritization)	2	New Bern Area MPO	U-5713	Statewide Mobility	Т	2020	\$86,476,000	2020	\$1,000,000	2020	\$152,337,000			\$239,813,000	DESIGN BUILD PROJECT. UNDER CONSTRUCTION. LETTING TO BE COMBINED WITH R-5777A AND R-5777B.
PITT	US 13 (MEMORIAL DRIVE)	NCDOT	NC 43 (5TH STREET). UPGRADE INTERSECTION.	0.5	Highway	STI (Prioritization)	2	Greenville Urban Area MPO	U-5730	Region B	T			2023	\$125,000	2026	\$1,400,000			\$1,525,000	RIGHT-OF-WAY IN PROGRESS.
PITT	SR 1708 (FIRETOWER ROAD)	NCDOT	WEST OF EAST ARLINGTON BOULEVARD TO SR 1704 (FOURTEENTH STREET) IN GREENVILLE. WIDEN TO FOUR LANES.		Highway	STI (Prioritization)	2	Greenville Urban Area MPO	U-5785	Division 2	Т	2024	\$58,200,000	2024	\$7,500,000	2028	\$20,500,000			\$86,200,000	TO BE LET WITH U-5870.
BEAUFORT	SR 1306 (15TH STREET)	NCDOT	US 17 BUSINESS (CAROLINA AVENUE) TO BROWN STREET WIDEN TO MULTI-LANES.	1.56	Highway	STI (Prioritization)	2	Mid-East RPO	U-5860	Division 2	T	2026	\$8,900,000	2026	\$7,500,000	2028	\$22,200,000			\$38,600,000	
PITT	SR 1708 (FIRETOWER ROAD)	NCDOT	SR 1704 (FOURTEENTH STREET) TO NC 33 (EAST 10TH STREET) IN GREENVILLE. WIDEN TO FOUR LANES.	2.18	Highway	STI (Prioritization)	2	Greenville Urban Area MPO	U-5870	Division 2	Т	2024	\$12,616,000	2024	\$1,600,000	2028	\$28,198,000			\$42,414,000	TO BE LET WITH U-5785.
PITT	SR 1203 (ALLEN ROAD)	NCDOT	SR 1467 (STANTONSBURG ROAD) TO US 13 (DICKINSON AVENUE EXTENSION). WIDEN TO FOUR LANES.	2.33	Highway	STI (Prioritization)	2	Greenville Urban Area MPO	U-5875	Division 2	Т	2024	\$435,000	2024	\$650,000	2025	\$45,800,000			\$46,885,000	RIGHT-OF-WAY IN PROGRESS.

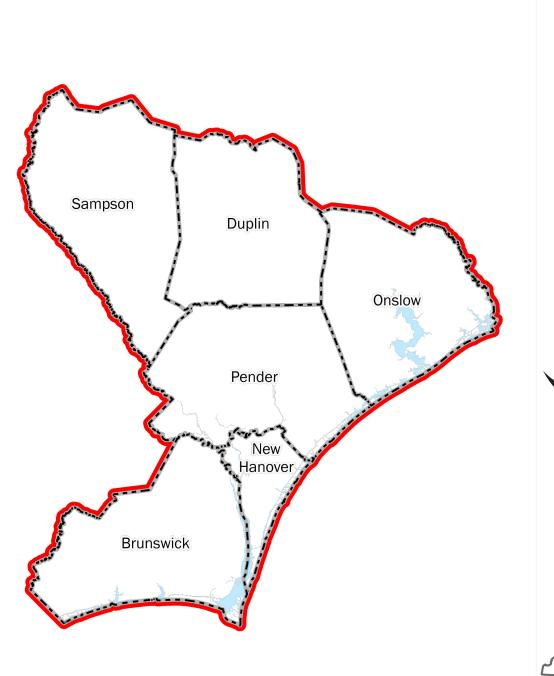
			BASIC PROJECT INFORMATION	N				_					_	FISC	CAL YEAR PROJECT PHA	SE SCHEDULED TO S	TART		_		
COUNTY(S)	ROUTE/CITY	RESPONSIBLE AGENCY	DESCRIPTION	LENGTH (MILES)	MODE	FUNDING PROGRAM	DIVISION(S)	MPOs/RPOs	PROJECT ID	STI CATEGORY FUNDED	FUNDING SOURCE (SEE FUNDING SOURCES TAB FOR MORE INFO)	RIGHT-OF-WAY PROJECTED SCHEDULE	TOTAL REMAINING FUNDS NEEDED FOR RIGHT-OF-WAY	UTILITIES PROJECTED SCHEDULE	TOTAL REMAINING FUNDS NEEDED FOR UTILITIES	CONSTRUCTION PROJECTED SCHEDULE	TOTAL REMAINING FUNDS NEEDED FOR CONSTRUCTION	PROJECTED SCHEDULE FOR OTHER ACTIVITIES	TOTAL REMAINING FUNDS FOR OTHER ACTIVITIES	TOTAL REMAINING FUNDS NEEDED	COMMENT
CARTERET	US 70 (ARENDELL STREET)		4TH STREET TO SR 1175 (RADIO ISLAND ROAD). WIDEN TO MULTI-LANES.	1.35	Highway	STI (Prioritization)	2	Down East RPO	U-5876	Statewide Mobility	BGANY	FUNDED FOR PRELIMINARY ENGINEERING ONLY	\$10,800,000 Y	FUNDED FOR PRELIMINARY ENGINEERING ONL	\$4,000,000	FUNDED FOR PRELIMINARY ENGINEERING ONLY	\$85,202,000			\$100,002,000	
PITT	SR 1704 (FOURTEENTH STREET)	NCDOT	RED BANKS ROAD TO SR 1708 (FIRETOWER ROAD). WIDEN TO ADD MEDIAN AND PROTECTED LEFT-TURN LANES.	1.38	Highway	STI (Prioritization)	2	Greenville Urban Area MPO	U-5917	Division 2	Т	2019	\$952,000	2024	\$2,772,000	2026	\$22,700,000	2020	\$1,740,000	\$28,164,000	RIGHT-OF-WAY IN PROGRESS. BUILD NC BOND FUNDING: \$793,508.60 FOR ROW PAYBACK 2019 - 2033, \$1,349,849 FOR PE PAYBACK 2020 - 2034 (FY 2019 / YR 1 SALE).
PITT	GREENVILLE	NCDOT	GREENVILLE SIGNAL SYSTEM.	25	Highway	STI (Prioritization)	2	Greenville Urban Area MPO	U-5952	Region B	BG50200			2026	\$750,000	2028	\$12,000,000			\$12,750,000	
PITT	NC 43	NCDOT	SR 1708 (FIRETOWER ROAD) TO SR 1711 (WORTHINGTON ROAD). WIDEN TO MULTI-LANES.	3.19	Highway	STI (Prioritization)	2	Greenville Urban Area MPO	U-5991	Division 2	BGANY	2027	\$14,000,000	2027	\$7,500,000	2029	\$30,200,000			\$51,700,000	
CRAVEN	NC 55 (NEUSE BOULEVARD)		US 17 BUSINESS (MLK BOULEVARD). CONSTRUCT ROUNDABOUT.	0.5	Highway	STI (Prioritization)	2	New Bern Area MPO	U-5993	Region B	T	2026	\$790,000			2028	\$4,200,000			\$4,990,000	
CARTERET	US 70 (LIVE OAK STREET)	NCDOT	NC 101. CONSTRUCT ONE LANE ROUNDABOUT.		Highway	STI (Prioritization)	2	Down East RPO	U-6058	Region B	BG5T50, L, T	2023	\$859,000	2024	\$1,200,000	2025	\$5,600,000			\$7,659,000	RIGHT-OF-WAY IN PROGRESS. LOCAL FUNDS CONTRIBUTION BY TOWN OF BEAUFORT.
CRAVEN	US 70	NCDOT	SR 1309 (GLENBURNIE ROAD). IMPROVE INTERCHANGE.	1	Highway	STI (Prioritization)	2	New Bern Area MPO	U-6102	Not Funded	Т	NOT FUNDED	\$2,700,000	NOT FUNDED	\$500,000	NOT FUNDED	\$21,200,000	NOT FUNDED		\$24,400,000	
PITT	NC 33 (10TH STREET)	NCDOT	OXFORD ROAD TO SR 1702 (EVANS STREET). ACCESS MANAGEMENT.	3	Highway	STI (Prioritization)	2	Greenville Urban Area MPO	U-6125	Not Funded	Т	NOT FUNDED	\$6,800,000	NOT FUNDED	\$3,500,000	NOT FUNDED	\$14,199,000	NOT FUNDED		\$24,499,000	
PITT	NC 43 (CHARLES BOULEVARD)	NCDOT	US 264A (GREENVILLE BOULEVARD) TO SR 1726 (BELLS FORK ROAD). ACCESS MANAGEMENT.	1.96	Highway	STI (Prioritization)	2	Greenville Urban Area MPO	U-6147	Not Funded	T	NOT FUNDED	\$5,900,000	NOT FUNDED	\$800,000	NOT FUNDED	\$12,001,000	NOT FUNDED		\$18,701,000	
PITT	SR 1467 (STANTONSBURG ROAD)		SR 1204 (B'S BARBEQUE ROAD) TO NC 11 (MEMORIAL DRIVE). ACCESS MANAGEMENT.	1.99	Highway	STI (Prioritization)	2	Greenville Urban Area MPO	U-6195	Not Funded	Т	NOT FUNDED	\$9,000,000	NOT FUNDED	\$2,100,000	NOT FUNDED	\$21,601,000	NOT FUNDED		\$32,701,000	
PITT	SR 1702 (EVANS STREET)	NCDOT	SR 1155 (RED BANKS ROAD) TO WEST 5TH STREET.	1.8	Highway	STI (Prioritization)	2	Greenville Urban Area MPO	U-6196	Not Funded	T	NOT FUNDED	\$10,500,000	NOT FUNDED	\$900,000	NOT FUNDED	\$9,300,000	NOT FUNDED		\$20,700,000	
PITT	SR 1711 (WORTHINGTON ROAD)		ACCESS MANAGEMENT. SR 1725 (COUNTY HOME ROAD). UPGRADE	0.5	Highway	STI (Prioritization)	2	Greenville Urban Area MPO	U-6197	Division 2	Т	2027	\$900,000	2027	\$500,000	2029	\$1,600,000			\$3,000,000	
CRAVEN	US 17 ALTERNATE (MARTIN		INTERSECTION. US 70 TO SR 1278 (TRENT ROAD). UPGRADE TO REDUCE	0.5		STI (Prioritization)	2		U-6198	Not Funded	т	NOT FUNDED	\$18,000,000		\$3,100,000	NOT FUNDED	\$24,700,000	NOT FUNDED		\$45,800,000	
PITT	LUTHER KING JR. BOULEVARD) NC 33	NCDOT	CONFLICT INTERSECTIONS. SR 1755 (BLACKJACK-SIMPSON ROAD) TO SR 1760	5.6	Highway	STI (Prioritization)	2	New Bern Area MPO Greenville Urban Area MPO, Mid-	U-6215	Not Funded	T	NOT FUNDED	\$18,000,000		\$2,900,000	NOT FUNDED	\$24,700,000			\$101,100,000	
CARTERET	US 70		(MOBLEYS BRIDGE ROAD). WIDEN TO MULTI-LANES. REPLACEMENT OF BRIDGE NO. 33 OVER NORTH RIVER.		Highway	Transition	2	East RPO	B-4722B	Bagian B											COMPLETED.
				+	Highway			Down East RPO Jacksonville Urban Area MPO,		Region B Pre-STI											
ONSLOW, JONES	US 17		SOUTH OF BELGRADE TO NORTH OF MAYSVILLE.	4.36	Highway	Transition	2, 3	Down East RPO	R-2514B	(Transition) Pre-STI											COMPLETED.
JONES	US 17	NCDOT	NORTH OF MAYSVILLE TO SOUTH OF NC 58.	5.66	Highway	Transition	2	Down East RPO	R-2514C	(Transition)											COMPLETED.
JONES	US 17		SOUTH OF NC 58 TO THE NEW BERN BYPASS.	5.8	Highway	Transition	2	Down East RPO	R-2514D	(Transition)											COMPLETED.
CRAVEN CRAVEN	NC 43 CONNECTOR US 70	NCDOT NCDOT	SOUTH OF US17/US 70 TO US 70. SLOCUMB ROAD AT CHERRY POINT MILITARY BASE.	2.5	Highway Highway	Transition Transition	2	New Bern Area MPO Down East RPO	R-4463AA R-5516	Pre-STI											COMPLETED. COMPLETE
CRAVEN	CRAVEN AREA RURAL TRANSPORTATION SYSTEM	CRAVEN AREA RURAL	CONSTRUCT INTERCHANGE. TA-5165 RURAL VEHICLE REPLACEMENT.		Public Transportation (Transit)		2	New Bern Area MPO	TA-5165	(Transition) Public Transit	5307, L							2020	\$463,000	\$463,000	FUNDS AUTHORIZED IN PROGRESS
CRAVEN	TRANSPORTATION SYSTEM CRAVEN AREA RURAL	TRANSPORTATION	MOBILITY MANAGEMENT	-	Public Transportation (Transit)	Capital (Non-STI)	2	New Bern Area MPO	TC-5100	Public Transit	5307, L							2020	\$180,000	\$180,000	FUNDS AUTHORIZED IN PROGRESS
PITT	GREENVILLE AREA TRANSIT	GREENVILLE AREA TRANSIT	FLEET SERVICE BUILDING EXPANSION.	-	Public Transportation (Transit)	Capital (Non-STI)	2	Greenville Urban Area MPO	TL-0009	Public Transit	CARES, L					2021	\$976,000			\$976,000	
PITT	GREENVILLE AREA TRANSIT	GREENVILLE AREA TRANSIT	SAFETY & SECURITY	-	Public Transportation (Transit)	Capital (Non-STI)	2	Greenville Urban Area MPO	TS-5112	Public Transit	5307							2020	\$15,000	\$15,000	FUNDS AUTHORIZED IN PROGRESS
CRAVEN	CRAVEN AREA RURAL TRANSPORTATION SYSTEM	CRAVEN AREA RURAL TRANSPORTATION SYSTEM	LEASE OF TABLETS	-	Public Transportation (Transit)	Capital (Non-STI)	2	New Bern Area MPO	TT-5206	Public Transit	5307, L							2020	\$36,000	\$36,000	FUNDS AUTHORIZED IN PROGRESS
PITT	GREENVILLE AREA TRANSIT	GREENVILLE AREA TRANSIT	OPERATING ASSISTANCE	-	Public Transportation (Transit)	Miscellaneous/Other	2	Greenville Urban Area MPO	TO-4726	Public Transit	5307, L, SMAP							2020	\$5,420,000	\$5,420,000	FUNDS AUTHORIZED IN PROGRESS
CRAVEN	CRAVEN AREA RURAL TRANSPORTATION SYSTEM	CRAVEN AREA RURAL TRANSPORTATION SYSTEM	OPERATING ASSISTANCE.		Public Transportation (Transit)	Miscellaneous/Other	2	New Bern Area MPO	TO-5024	Public Transit	5307, L							2020	\$3,750,000	\$3,750,000	
CRAVEN	CRAVEN AREA RURAL TRANSPORTATION SYSTEM	CRAVEN AREA RURAL TRANSPORTATION SYSTEM	OPERATING ASSISTANCE		Public Transportation (Transit)	Miscellaneous/Other	2	New Bern Area MPO	TO-5204	Public Transit	5307, L							2020	\$480,000	\$480,000	FUNDS AUTHORIZED IN PROGRESS
CRAVEN	CRAVEN AREA RURAL TRANSPORTATION SYSTEM	CRAVEN AREA RURAL TRANSPORTATION SYSTEM	OPERATING ASSISTANCE		Public Transportation (Transit)	Miscellaneous/Other	2	Down East RPO	TO-6102	Public Transit	5311, L							2020	\$344,000	\$344,000	FUNDS AUTHORIZED IN PROGRESS
PITT	GREENVILLE AREA TRANSIT	GREENVILLE AREA TRANSIT	PREVENTIVE MAINTENANCE	<u> </u>	Public Transportation (Transit)	Operations and Maintenance	2	Greenville Urban Area MPO	TG-5107B	Public Transit	5307, L							2020	\$2,700,000	\$2,700,000	FUNDS AUTHORIZED IN PROGRESS
PITT	GREENVILLE AREA TRANSIT	GREENVILLE AREA TRANSIT	OPERATING ASSISTANCE - ADA PARATRANSIT SERVICE		Public Transportation (Transit)	Operations and Maintenance	2	Greenville Urban Area MPO	TG-5107C	Public Transit	5307, L							2020	\$600,000	\$600,000	FUNDS AUTHORIZED IN PROGRESS


			BASIC PROJECT INFORMATION										FISC	CAL YEAR PROJECT PH	ASE SCHEDULED TO S	TART				
COUNTY(S)	ROUTE/CITY	RESPONSIBLE AGENCY	DESCRIPTION	LENGTH (MILES) MO	DE FUNDING PROGRAM	DIVISION(S)	MPOs/RPOs	PROJECT ID	STI CATEGORY FUNDED	FUNDING SOURCE (SEE FUNDING SOURCES TAB FOR MORE INFO)	RIGHT-OF-WAY PROJECTED SCHEDULE	TOTAL REMAINING FUNDS NEEDED FOR RIGHT-OF-WAY	UTILITIES PROJECTED SCHEDULE	TOTAL REMAINING FUNDS NEEDED FOR UTILITIES	CONSTRUCTION PROJECTED SCHEDULE	TOTAL REMAINING FUNDS NEEDED FOR CONSTRUCTION	PROJECTED SCHEDULE FOR OTHER ACTIVITIES	TOTAL REMAINING FUNDS FOR OTHER ACTIVITIES	TOTAL REMAINING FUNDS NEEDED	COMMENT
BEAUFORT, PASQUOTANK, PITT, WILSON, BERTIE, CHOWAN, EDGECOMBE, FRANKLIN, MARTIN, NASH, PERQUIMANS, WAKE	GREYHOUND LINES	GREYHOUND LINES	INTERCITY BUS FROM RALEIGH TO NORFOLK, VA VIA ELIZABETH CITY ALONG US 64, US 301, US 264, AND US 17 WITH STOPS AT RALEIGH, ROCKY MOUNT, WILSON, GREENVILLE, WASHINGTON, WILLIAMSTON, EDENTON, AND ELIZABETH CITY	Pub Transpo (Trar	tation Uperations and Maintenance	1, 2, 4, 5		TI-6104	Public Transit	5311, L							2020	\$9,248,000	\$9,248,000	FUNDS AUTHORIZED IN PROGRESS
BEAUFORT	BEAUFORT COUNTY DEVELOPMENT CENTER, INC.	BEAUFORT COUNTY DEVELOPMENT CENTER, INC.	ADMINISTRATION	Pub Transpo (Trar	tation Operations and	2	Mid-East RPO	TK-6110	Public Transit	5311, L, S							2020	\$564,000	\$564,000	FUNDS AUTHORIZED IN PROGRESS
CARTERET	CARTERET COUNTY	CARTERET COUNTY	ADMINISTRATION	Pub Transpo (Trar	tation Operations and	2	Down East RPO	TK-6115	Public Transit	5311, L, S							2020	\$300,000	\$300,000	FUNDS AUTHORIZED IN PROGRESS
	CRAVEN AREA RURAL TRANSPORTATION SYSTEM	CRAVEN AREA RURAL TRANSPORTATION SYSTEM	ADMINISTRATION	Pub Transpo (Trar	tation Uperations and	2	Down East RPO	TK-6122	Public Transit	5311, L, S							2020	\$1,356,000	\$1,356,000	FUNDS AUTHORIZED IN PROGRESS
GREENE	GREENE COUNTY	GREENE COUNTY	ADMINISTRATION	Pub Transpo (Trar	tation Uperations and	2	Eastern Carolina RPO	TK-6131	Public Transit	5311, L, S							2020	\$460,000	\$460,000	FUNDS AUTHORIZED IN PROGRESS
PITT	PITT COUNTY	PITT COUNTY	ADMINISTRATION	Pub Transpo (Trar	tation Operations and	2	Mid-East RPO	TK-6154	Public Transit	5311, L, S							2020	\$720,000	\$720,000	FUNDS AUTHORIZED IN PROGRESS
LENOIR	LENOIR COUNTY	LENOIR COUNTY	ADMINISTRATION	Pub Transpo (Trar	tation Operations and	2	Eastern Carolina RPO	TK-6178	Public Transit	5311, L, S							2020	\$1,048,000	\$1,048,000	FUNDS AUTHORIZED IN PROGRESS
PITT	GREENVILLE AREA TRANSIT	GREENVILLE AREA TRANSIT	PLANNING ASSISTANCE - 5303	Pub Transpo (Trar	tation Planning	2	Greenville Urban Area MPO	TP-5107	Public Transit	5303, L, S							2020	\$132,000	\$132,000	FUNDS AUTHORIZED IN PROGRESS
	CRAVEN AREA RURAL TRANSPORTATION SYSTEM	CRAVEN AREA RURAL TRANSPORTATION SYSTEM	SHORT RANGE PLANNING	Pub Transpo (Trar	tation Planning	2	New Bern Area MPO	TP-5122	Public Transit	5307, L							2020	\$30,000	\$30,000	FUNDS AUTHORIZED IN PROGRESS
PITT	GREENVILLE AREA TRANSIT	GREENVILLE AREA TRANSIT	ROUTINE CAPITAL - BUS STOP SHELTERS, BENCHES, SHOP EQUIPMENT, SPARE PARTS, ENGINES, FAREBOX, SERVICE VEHICLES, ETC	Pub Transpo (Trar	tation Preventive Maintenance	e 2	Greenville Urban Area MPO	TG-4767	Public Transit	5307, L							2020	\$2,404,000	\$2,404,000	FUNDS AUTHORIZED IN PROGRESS
CRAVEN	CARTS	CARTS	TG-5026 LEASE OF TABLETS	Pub Transpo (Trar	tation Preventive Maintenance	e 2	New Bern Area MPO	TG-5026	Public Transit	5307, L							2022	\$0		
CRAVEN	CARTS	CARTS	TG-5122 SHORT RANGE PLANNING	Pub Transpo (Trar	tation Routine Capital and	e 2	New Bern Area MPO	TG-5122	Public Transit	5307, L							2023	\$0		
CRAVEN	TRANSPORTATION SYSTEM CRAVEN AREA RURAL	TRANSPORTATION SYSTEM CRAVEN AREA RURAL	PREVENTIVE MAINTENANCE	Pub Transpo (Trar	tation Preventive Maintenance	e 2	New Bern Area MPO	TG-5256	Public Transit	5307, L							2020	\$170,000	\$170,000	FUNDS AUTHORIZED IN PROGRESS
CRAVEN	TRANSPORTATION SYSTEM CRAVEN AREA RURAL	TRANSPORTATION SYSTEM CRAVEN AREA RURAL	ADA/PARATRANSIT	Pub Transpo (Trar	tation Preventive Maintenance	e 2	New Bern Area MPO	TG-5257	Public Transit	5307, L							2020	\$313,000	\$313,000	FUNDS AUTHORIZED IN PROGRESS
CARTERET	CARTERET COUNTY	CARTERET COUNTY	PURCHASE EXPANSION VEHICLE.	Pub Transpo (Trar	tation STI (Prioritization) sit)	2	Down East RPO	TA-6717	Division 2	5311, L, T					2020	\$70,000			\$70,000	
CARTERET	CARTERET COUNTY	CARTERET COUNTY	PURCHASE EXPANSION VEHICLE.	Pub Transpo (Trar	tation STI (Prioritization)	2	Down East RPO	TA-6718	Division 2	5311, L, T					2020	\$70,000			\$70,000	
BEAUFORT, CARTERET, CRAVEN, PITT, GREENE, JONES, LENOIR, PAMLICO	VARIOUS	NCDOT	TRAFFIC SEPARATION STUDY IMPLEMENTATION AND CLOSURES IN DIVISION 2.	Ra	Rail-Highway Grade Crossing Closure	2	Down East RPO, Eastern Carolina RPO, Greenville Urban Area MPO, Mid-East RPO, New Bern Area MPO	RC-2002	Division 2											
PITT	EAST STREET	NCDOT	CLOSURE OF EAST STREET AT CSX (CROSSING 628 794Y) IN BETHEL.	Ra	Rail-Highway Grade Crossing Closure	2	Mid-East RPO	RC-2002A	Division 2	RR					2024	\$560,000			\$560,000	
BEAUFORT, CARTERET, CRAVEN, PITT, GREENE, JONES, LENOIR, PAMLICO	VARIOUS	NCDOT	HIGHWAY-RAIL GRADE CROSSING SAFETY IMPROVEMENTS IN DIVISION 2.	Ra	Rail-Highway Grade Crossing Improvement	2	Down East RPO, Eastern Carolina RPO, Greenville Urban Area MPO, Mid-East RPO, New Bern Area MPO	RX-2002	Division 2											
PITT	SR 1726 (PORTERTOWN ROAD)	NCDOT	CLNA CROSSING 465482M IN GREENVILLE. CONSTRUCT SAFETY IMPROVEMENTS.	Ra	Rail-Highway Grade Crossing Improvement	2	Greenville Urban Area MPO	RX-2002A	Division 2	RR					2024	\$362,000			\$362,000	
	SR 1704 (FOURTEENTH STREET)	NCDOT	CLNA CROSSING 465488D IN GREENVILLE. CONSTRUCT SAFETY IMPROVEMENTS.	Ra	Rail-Highway Grade Crossing Improvement	2	Greenville Urban Area MPO	RX-2002B	Division 2	RR					2024	\$345,000			\$345,000	
	US 264 ALTERNATE (GREENVILLE BOULEVARD)	NCDOT	CLNA CROSSING 465489K IN GREENVILLE. CONSTRUCT SAFETY IMPROVEMENTS.	Ra	Crossing Improvement	2	Greenville Urban Area MPO	RX-2002C	Division 2	RR					2024	\$345,000			\$345,000	
LENOIR	LINCOLN STREET	NCDOT	NORFOLK SOUTHERN CROSSING 722766G IN KINSTON. CONSTRUCT SAFETY IMPROVEMENTS.	Ra	Crossing Improvement	2	Eastern Carolina RPO	RX-2002D	Division 2	RR					2025	\$411,000			\$411,000	
PITT	SR 1530 (AIRPORT ROAD)	NCDOT	CSX CROSSING 641860P IN GREENVILLE. CONSTRUCT SAFETY IMPROVEMENTS.	Ra	Rail-Highway Grade Crossing Improvement	2	Greenville Urban Area MPO	RX-2002E	Division 2	RR					2027	\$530,000			\$530,000	
BEAUFORT, CARTERET, CRAVEN, PITT, GREENE, JONES, LENOIR, PAMLICO	VARIOUS	NCDOT	HIGHWAY-RAIL GRADE CROSSING SAFETY IMPROVEMENTS IN DIVISION 2.	Ra	Crossing Improvement	2	Down East RPO, Eastern Carolina RPO, Greenville Urban Area MPO, Mid-East RPO, New Bern Area MPO	RX-2402	Division 2											PROGRAMMED FOR PRELIMINARY ENGINEERING ONLY. INDIVIDUAL PROJECTS AND FUNDING TO BE REQUESTED IN THE FUTURE AS NEEDED.
PITT	US 258 BUSINESS (MAIN STREET)	NCDOT	CLNA CROSSING 465540F IN FARMVILLE. IMPROVE HIGHWAY-RAIL GRADE CROSSING SAFETY.	0.5 Ra	Rail-Highway Grade Crossing Improvement	2	Mid-East RPO	RX-2402A	Division 2	RR					2026	\$400,000			\$400,000	
PITT	SR 1139 (WILSON STREET / MOYE- TURNAGE ROAD)	NCDOT	CLNA CROSSING 465535J IN FARMVILLE. IMPROVE HIGHWAY-RAIL GRADE CROSSING SAFETY.	0.5 Ra	Pail Highway Grado	2	Mid-East RPO	RX-2402B	Division 2	RR					2026	\$400,000			\$400,000	

May 2024 2-8

			BASIC PROJECT INFORMATION											FISC	AL YEAR PROJECT PH	IASE SCHEDULED TO	START				
COUNTY(S)	ROUTE/CITY	RESPONSIBLE AGENCY	DESCRIPTION	LENGTH (MILES)	MODE	FUNDING PROGRAM	DIVISION(S)	MPOs/RPOs	PROJECT ID	STI CATEGORY FUNDED	FUNDING SOURCE (SEE FUNDING SOURCES TAB FOR MORE INFO)	RIGHT-OF-WAY PROJECTED SCHEDULE	TOTAL REMAINING FUNDS NEEDED FOR RIGHT-OF-WAY	UTILITIES PROJECTED SCHEDULE	TOTAL REMAINING FUNDS NEEDED FOR UTILITIES	CONSTRUCTION PROJECTED SCHEDULE	TOTAL REMAINING FUNDS NEEDED FOR CONSTRUCTION		FUNDS FOR OTHER	TOTAL REMAINING FUNDS NEEDED	COMMENT
PITT	US 264 (MARLBORO ROAD)	NCDOT	CLNA CROSSING 465544H IN FARMVILLE. IMPROVE HIGHWAY-RAIL GRADE CROSSING SAFETY.	0.5	Rail	Rail-Highway Grade Crossing Improvement	2	Mid-East RPO	RX-2402C	Division 2	RR					2027	\$400,000			\$400,000	
CARTERET	NS/NCRR EC LINE		CONSTRUCT GRADE SEPARATION AT US 70 EASTBOUND AND WESTBOUND. CLOSE EXISTING AT-GRADE CROSSING NEAR NEWPORT.	0	Rail	STI (Prioritization)	2	Down East RPO	P-5742	Not Funded	О, Т	NOT FUNDED	\$2,000,000	NOT FUNDED		NOT FUNDED	\$13,000,000	NOT FUNDED		\$15,000,000	OTHER FUNDS PROVIDED BY NS.

May 2024 2-9





Division 3

Brunswick Duplin New Hanover Onslow Pender Sampson



			BASIC PROJECT INFORMATIO	ON										FISC	CAL YEAR PROJECT PHA	SE SCHEDULED TO	START				
COUNTY(S)	ROUTE/CITY	RESPONSIBLE AGENCY	DESCRIPTION	LENGTH (MILES)	MODE	FUNDING PROGRAM	DIVISION(S)	MPOs/RPOs	PROJECT ID	STI CATEGORY FUNDED	FUNDING SOURCE (SEE FUNDING SOURCES TAB FOR MORE INFO)	RIGHT-OF-WAY PROJECTED SCHEDULE	TOTAL REMAINING FUNDS NEEDED FOR RIGHT-OF-WAY	UTILITIES PROJECTED SCHEDULE	TOTAL REMAINING FUNDS NEEDED FOR UTILITIES	CONSTRUCTION PROJECTED SCHEDULE	TOTAL REMAINING FUNDS NEEDED FOR CONSTRUCTION	PROJECTED SCHEDULE FOR OTHER ACTIVITIES	TOTAL REMAINING FUNDS FOR OTHER ACTIVITIES	TOTAL REMAINING FUNDS NEEDED	COMMENT
NEW HANOVER	WILMINGTON INTERNATIONAL (ILM)	WILMINGTON INTERNATIONAL AIRPORT (ILM)	EXTEND RUNWAY 6-24 PHASE 1.		Aviation	STI (Prioritization)	3	Wilmington Urban Area MPO	AV-5730	Not Funded	О, Т	NOT FUNDED		NOT FUNDED		NOT FUNDED	\$5,000,000	NOT FUNDED		\$5,000,000	OTHER FUNDS PROVIDED BY ILM.
ONSLOW	ALBERT J. ELLIS AIRPORT (OAJ)	ALBERT J. ELLIS AIRPORT (OAJ)	DESIGN AND CONSTRUCT RUNWAY 23 HOLDING APRON	N.	Aviation	STI (Prioritization)	3	Jacksonville Urban Area MPO	AV-5733	Region B	О, Т					2022	\$750,000			\$750,000	UNDER CONSTRUCTION.
BRUNSWICK	CAPE FEAR REGIONAL (SUT)	CAPE FEAR REGIONAL (SUT)	APPROACH CLEARING AT RUNWAY 5 AND RUNWAY 23.	0	Aviation	STI (Prioritization)	3	Cape Fear RPO	AV-5739	Division 3											COMPLETED.
PENDER	HENDERSON FIELD (ACZ)	HENDERSON FIELD (ACZ)	EXTEND RUNWAY TO 5500 FEET.	0	Aviation	STI (Prioritization)	3	Cape Fear RPO	AV-5744	Division 3	T	2022	\$1,978,000			2024	\$13,105,000			\$15,083,000	RIGHT-OF-WAY IN PROGRESS.
NEW HANOVER	WILMINGTON INTERNATIONAL (ILM)	WILMINGTON INTERNATIONAL AIRPORT (ILM)	EXPAND THE GENERAL AVIATION APRON.		Aviation	STI (Prioritization)	3	Wilmington Urban Area MPO	AV-5795	Statewide Mobility	О, Т					FUNDED FOR PRELIMINARY ENGINEERING ONLY	\$1,300,000			\$1,300,000	OTHER FUNDS PROVIDED BY ILM.
NEW HANOVER	INTERNATIONAL (ILM) WILMINGTON	INTERNATIONAL (ILM) WILMINGTON	INCREASE WIDTH OF ALL TAXIWAYS.		Aviation	STI (Prioritization)	3	Wilmington Urban Area MPO	AV-5796	Not Funded	О, Т	NOT FUNDED		NOT FUNDED		NOT FUNDED	\$3,800,000	NOT FUNDED		\$3,800,000	OTHER FUNDS PROVIDED BY ILM.
NEW HANOVER	WILMINGTON INTERNATIONAL (ILM)	WILMINGTON INTERNATIONAL AIRPORT (ILM)	TAXIWAY IMPROVEMENTS.		Aviation	STI (Prioritization)	3	Wilmington Urban Area MPO	AV-5798	Statewide Mobility	О, Т					2028	\$5,600,000			\$5,600,000	OTHER FUNDS PROVIDED BY ILM.
NEW HANOVER	WILMINGTON INTERNATIONAL (ILM)	WILMINGTON INTERNATIONAL AIRPORT (ILM)	WIDEN NORTH-SOUTH TAXIWAY SYSTEM.		Aviation	STI (Prioritization)	3	Wilmington Urban Area MPO	AV-5799	Not Funded	О, Т	NOT FUNDED		NOT FUNDED		NOT FUNDED	\$6,500,000	NOT FUNDED		\$6,500,000	OTHER FUNDS PROVIDED BY ILM.
NEW HANOVER	WILMINGTON INTERNATIONAL (ILM)	WILMINGTON INTERNATIONAL AIRPORT (ILM)	EXPANSION OF AIR CARRIER APRON.		Aviation	STI (Prioritization)	3	Wilmington Urban Area MPO	AV-5801	Statewide Mobility	О, Т					2021	\$3,940,000			\$3,940,000	UNDER CONSTRUCTION. OTHER FUNDS PROVIDED BY ILM.
ONSLOW	ALBERT J. ELLIS AIRPORT (OAJ)	ALBERT J. ELLIS AIRPORT (OAJ)	ACQUIRE LAND FOR ROADWAY RELOCATION, RPZ AND RUNWAY EXTENSION.		Aviation	STI (Prioritization)	3	Jacksonville Urban Area MPO	AV-5804	Region B	О, Т	2023	\$697,000								RIGHT-OF-WAY IN PROGRESS. OTHER FUNDS ARE AIRPORT FUNDS.
ONSLOW	ALBERT J. ELLIS AIRPORT (OAJ)	ALBERT J. ELLIS AIRPORT (OAJ)	ACQUIRE LAND FOR RUNWAY EXTENSION AND ROADWARELOCATION.	'AY	Aviation	STI (Prioritization)	3	Jacksonville Urban Area MPO	AV-5805	Region B	O, T	2023	\$361,000							\$361,000	RIGHT-OF-WAY IN PROGRESS. OTHER FUNDS ARE AIRPORT FUNDS.
ONSLOW	ALBERT J. ELLIS AIRPORT (OAJ)	ALBERT J. ELLIS AIRPORT (OAJ)	EXTEND RUNWAY 23 AND TAXIWAY A.		Aviation	STI (Prioritization)	3	Jacksonville Urban Area MPO	AV-5806	Region B	О, Т					2025	\$12,880,000			\$12,880,000	OTHER FUNDS ARE AIRPORT FUNDS
PENDER	HENDERSON FIELD (ACZ)	HENDERSON FIELD (ACZ)	APRON EXPANSION.		Aviation	STI (Prioritization)	3	Cape Fear RPO	AV-5815	Division 3	T					2025	\$6,100,000			\$6,100,000	
SAMPSON	CLINTON SAMPSON COUNTY AIRPORT (CTZ)	(CTZ)	REHABILITATE RUNWAY.		Aviation	STI (Prioritization)	3	Mid-Carolina RPO	AV-5823	Division 3	Т					2025	\$2,200,000			\$2,200,000	
NEW HANOVER	WILMINGTON INTERNATIONAL AIRPORT (ILM)	WILMINGTON INTERNATIONAL AIRPORT (ILM)	REHABILITATE RUNWAY.		Aviation	STI (Prioritization)	3	Wilmington Urban Area MPO	AV-5885	Statewide Mobility	О, Т					2024	\$7,500,000			\$7,500,000	OTHER FUNDS PROVIDED BY ILM.
NEW HANOVER	WILIMINGTON INTERNATION (ILM)	WILMINGTON INTERNATIONAL AIRPORT (ILM)	TAXIWAY J IMPROVEMENTS.		Aviation	STI (Prioritization)	3	Wilmington Urban Area MPO	AV-5886	Not Funded	0, Т	NOT FUNDED		NOT FUNDED		NOT FUNDED	\$5,600,000	NOT FUNDED		\$5,600,000	OTHER FUNDS PROVIDED BY ILM.
BRUNSWICK	VARIOUS	NCDOT	GRAND STRAND AREA METROPOLITAN PLANNING ORGANIZATION TRANSPORTATION ALTERNATIVES PROGRAM.		Bike & Ped	Locally Selected	3	Grand Strand Area Transportation Study	BL-0021	Division 3	TADA					2022	\$1,423,000			\$1,423,000	
NEW HANOVER	VARIOUS	NEW HANOVER COUNTY	MIDDLE SOUND LOOP CONNECTOR CONSTRUCTION ANI PORTERS NECK WALMART CONNECTOR. CONSTRUCT MULTI-USE PATH.	ID	Bike & Ped	Locally Selected	3	Wilmington Urban Area MPO	BL-0040	Division 3	BGDA, L					2024	\$692,000			\$692,000	UNDER CONSTRUCTION.
NEW HANOVER	WILMINGTON	WILMINGTON	WILMINGTON RAIL TRAIL. CONSTRUCT MULTI-USE PATH FROM 3RD STREET IN DOWNTOWN WILMINGTON TO TH LOVE GROVE BRIDGE MULTI-USE PATH FACILITY.		Bike & Ped	Locally Selected	3	Wilmington Urban Area MPO	BL-0045	Division 3	BGDACV							2022	\$680,000	\$680,000	
BRUNSWICK	SR 1116 (OCEAN BOULEVARD)	NCDOT	INSTALL BIKE LANES ALONG SR 1116 (OCEAN BOULEVARD) FROM JUST WEST OF SHELL DRIVE TO DUNESCAPE DRIVE IN HOLDEN BEACH.	6.14	Bike & Ped	Locally Selected	3	Grand Strand Area Transportation Study	BL-0046	Division 3	BGDA, L					2022	\$1,613,000			\$1,613,000	UNDER CONSTRUCTION.
NEW HANOVER	FORT FISHER BOULEVARD, K AVENUE, AND NORTH 3RD STR	KURE BEACH	INTERSECTION IMPROVEMENTS INCLUDING ADA CROSSWALKS, PEDESTRIAN ACTUATED PUSH BUTTONS, AND SIDEWALK CONNECTIONS IN KURE BEACH.		Bike & Ped	Locally Selected	3	Wilmington Urban Area MPO	BL-0059	Division 3	BGDACV, L	2024	\$53,000			2024	\$302,000	2023	\$57,000	\$412,000	RIGHT-OF-WAY IN PROGRESS.
ONSLOW	SR 1308 (GUM BRANCH ROAD)	JACKSONVILLE	CONSTRUCT PEDESTRIAN IMPROVEMENTS ALONG GUM BRANCH ROAD FROM ONSVILLE DRIVE TO ONSVILLE DRIVE.	1.49	Bike & Ped	Locally Selected	3	Jacksonville Urban Area MPO	BL-0073	Division 3	CRPDA, L							2024	\$320,000	\$320,000	
BRUNSWICK	US 17	LELAND	INSTALLATION OF SIGNALIZED ZEBRA-TYPE PEDESTRIAN CROSSING AT PLOOF ROAD AND OLDE WATERFORD WA' IN LELAND.		Bike & Ped	Locally Selected	3	Wilmington Urban Area MPO	BL-0074	Division 3	BGDA, L	2024	\$24,000			2025	\$548,000	2023	\$262,000	\$834,000	
NEW HANOVER	WRIGHTSVILLE BEACH	WRIGHTSVILLE BEACH	INSTALLATION OF ON-STREET BICYCLE LANES AND PEDESTRIAN CROSSWALKS ALONG US 76 (CAUSEWAY DRIVE) AND US 74 (WEST SALISBURY STREET) IN WRIGHTSVILLE BEACH.	2.1	Bike & Ped	Locally Selected	3	Wilmington Urban Area MPO	BL-0075	Division 3	BGDA, L					2024	\$337,000	2024	\$10,000	\$347,000	
NEW HANOVER	US 117 (COLLEGE ROAD)	BELVILLE	SR 2048 (GORDON ROAD) TO SR 2206 (NORTHCHASE PARKWAY). CONSTRUCT BICYCLE AND PEDESTRIAN IMPROVEMENTS.	2.5	Bike & Ped	Locally Selected	3	Wilmington Urban Area MPO	BL-0118	Division 3	BGDA, L	2025	\$513,000			2026	\$1,787,000			\$2,300,000	
BRUNSWICK	RICE HOPE MULTI-USE PATH	BELVILLE	MULTI-USE PATH ALONG NC 133 BETWEEN MORECAMBLE BOULEVARD AND RICE HOPE RUN IN BELVILLE.	0.17	Bike & Ped	Locally Selected	3	Wilmington Urban Area MPO	EB-6025	Division 3	BGDA, L					2024	\$182,000	2020	\$18,000	\$200,000	UNDER CONSTRUCTION.
BRUNSWICK	BELVILLE ELEMENTARY MULTI-USE PATH	BELVILLE	MULTI-USE PATH ALONG NC 133 CONNECTING NORTH AND SOUTH ENTRANCES OF HAWKESWATER DEVELOPMENT TO BELVILLE ELEMENTARY SCHOOL.		Bike & Ped	Locally Selected	3	Wilmington Urban Area MPO	EB-6026	Division 3	L, TADA					2024	\$442,000	2020	\$52,000	\$494,000	UNDER CONSTRUCTION.
NEW HANOVER	SR 1403 (MIDDLE SOUND LOOP)	New Hanover County	CONSTRUCT MULTI-USE PATH SOUTH OF MARKET STREE FROM RED CEDAR ROAD TO EXISTING TRAIL AT CORNER OF MARKET STREET AND MIDDLE SOUND LOOP ROAD.		Bike & Ped	Locally Selected	3	Wilmington Urban Area MPO	EB-6027	Division 3	L	2021	\$500,000			2024	\$1,000,000			\$1,500,000	UNDER CONSTRUCTION.
NEW HANOVER	WILMINGTON	WILMINGTON	CONSTRUCT SIGNALIZED PEDESTRIAN CROSSING AT US : BUSINESS (MARKET STREET) AND 21ST STREET.	17 0	Bike & Ped	Locally Selected	3	Wilmington Urban Area MPO	EB-6028	Division 3	L, TADA					2023	\$164,000			\$164,000	UNDER CONSTRUCTION

			BASIC PROJECT INFORMATION											EICC	AL YEAR PROJECT PH	ASE SCHEDIII ED TO	START				
			BASIC PROJECT INFORMATION											risc	TEAN FROJECT PH.	SE SCHEDOLED IO					
COUNTY(S)	ROUTE/CITY	RESPONSIBLE AGENCY	DESCRIPTION	LENGTH (MILES)	MODE	FUNDING PROGRAM	DIVISION(S)	MPOs/RPOs	PROJECT ID	STI CATEGORY FUNDED	FUNDING SOURCE (SEE FUNDING SOURCES TAB FOR MORE INFO)	RIGHT-OF-WAY PROJECTED SCHEDULE	TOTAL REMAINING FUNDS NEEDED FOR RIGHT-OF-WAY	UTILITIES PROJECTED SCHEDULE	TOTAL REMAINING FUNDS NEEDED FOR UTILITIES	CONSTRUCTION PROJECTED SCHEDULE	TOTAL REMAINING FUNDS NEEDED FOR CONSTRUCTION	PROJECTED SCHEDULE FOR OTHER ACTIVITIES	TOTAL REMAINING FUNDS FOR OTHER ACTIVITIES	TOTAL REMAINING FUNDS NEEDED	COMMENT
BRUNSWICK	SR 1144 (FIRST STREET)	OCEAN ISLE BEACH	CONSTRUCTION OF BIKE LANES ON BOTH SIDES OF FIRST STREET FROM EAST OF WEST FIRST STREET EXTENSION TO EAST OF GREENSBORO STREET IN OCEAN ISLE BEACH.	2.8	Bike & Ped	Locally Selected	3	Grand Strand Area Transportation Study	EB-6034	Division 3	BGDA, L					2021	\$1,036,000			\$1,036,000 U	NDER CONSTRUCTION.
NEW HANOVER	CAROLINA BEACH	CAROLINA BEACH	CONSTRUCT BIKE LANES ALONG ST. JOSEPH AVENUE AND LEWIS DRIVE FROM LAKE PARK BOULEVARD TO ACCESS DRIVE IN CAROLINA BEACH.	1.	Bike & Ped	Locally Selected	3	Wilmington Urban Area MPO	EB-6039	Division 3	BGDA, L, TADA	2025	\$60,000			2025	\$1,231,000	2021	\$747,000	\$2,038,000	
NEW HANOVER, BRUNSWICK, PENDE	R VARIOUS	NCDOT	WILMINGTON URBAN AREA MPO TRANSPORTATION ALTERNATIVES PROGRAM.		Bike & Ped	Locally Selected	3	Wilmington Urban Area MPO	U-5527	Division 3	TADA					2022	\$11,914,000			\$11,914,000 II	I PROGRESS.
PENDER	SR 1510 (EAST WILMINGTON STREET)		FROM US 117 BUSINESS TO US 117 BYPASS CORRIDOR IN BURGAW. CONSTRUCT EIGHT FOOT MULTI-USE PATH.	0.6	7 Bike & Ped	NCDOT Selected (Other Selection Process)	3	Cape Fear RPO	BN-0007	Exempt	CRPLT5, L					2024	\$867,000	2024	\$50,000	\$917,000	
DUPLIN, ONSLOW, PENDER, SAMPSON, BRUNSWICK, NEW HANOVER	VARIOUS	NCDOT	DIVISION 3 PROGRAM TO UPGRADE INTERSECTIONS TO COMPLY WITH THE AMERICANS WITH DISABILITIES ACT (ADA) USING TRANSPORTATION ALTERNATIVES (TA) FUNDS.		Bike & Ped	Other	3	Cape Fear RPO, Eastern Carolina RPO, Jacksonville Urban Area MPO, Mid-Carolina RPO, Wilmington Urban Area MPO, Grand Strand Area Transportation Study	BO-2403	Division 3	TA, TALT5	2024	\$250,000	2024	\$250,000	2024	\$5,000,000	2024	\$500,000	\$6,000,000	
DUPLIN, ONSLOW, PENDER, SAMPSON, BRUNSWICK, NEW HANOVER	VARIOUS	NCDOT	DIVISION 3 PROGRAM TO UPGRADE INTERSECTIONS TO COMPLY WITH THE AMERICANS WITH DISABILITIES ACT (ADA) USING TRANSPORTATION ALTERNATIVES (TA) FUNDS.		Bike & Ped	Other	3	Cape Fear RPO, Eastern Carolina RPO, Jacksonville Urban Area MPO, Mid-Carolina RPO, Wilmington Urban Area MPO, Grand Strand Area Transportation Study	R-5783	Division 3	S, TA					2020	\$3,600,000				NDER CONSTRUCTION. "S" FUNDS REFLECT FATE HIGHWAY FUNDS.
NEW HANOVER	SR 1219 (SOUTH 17TH STREET)	WILMINGTON	HARBOUR DRIVE TO SHIPYARD BOULEVARD. CONSTRUCT MULTI-USE PATH.	1.7	5 Bike & Ped	STI (Prioritization)	3	Wilmington Urban Area MPO	EB-5600	Division 3	BGANY, L	2024	\$30,000			2025	\$738,000	2022	\$150,000		LANNING, DESIGN, RIGHT-OF-WAY, AND ONSTRUCTION BY CITY OF WILMINGTON.
BRUNSWICK	NC 211 (NORTH HOWE STREET)	SOUTHPORT	EAST OWEN STREET TO DOSHER HOSPITAL IN SOUTHPORT. CONSTRUCT SIDEWALK.	0.2	Bike & Ped	STI (Prioritization)	3	Cape Fear RPO	EB-5982	Division 3	L, TA5T50	2024	\$50,000			2025	\$175,000	2023	\$30,000	\$255,000	
SAMPSON	BEAMAN STREET	CLINTON	NORTH BOULEVARD TO SAMPSON REGIONAL MEDICAL CENTER IN CLINTON. CONSTRUCT SIDEWALK.	0.6	5 Bike & Ped	STI (Prioritization)	3	Mid-Carolina RPO	EB-6011	Not Funded	L, TA5T50	NOT FUNDED	\$10,000	NOT FUNDED		NOT FUNDED	\$105,000	NOT FUNDED	\$18,000	\$133,000	
ONSLOW	DOWNTOWN GREENWAY	JACKSONVILLE	CHANEY AVENUE TO WARDOLA DRIVE IN JACKSONVILLE. CONSTRUCT MULTI-USE PATH.	0.5	Bike & Ped	STI (Prioritization)	3	Jacksonville Urban Area MPO	EB-6012	Division 3	L, TA50200					2022	\$1,367,000			\$1,367,000 U	NDER CONSTRUCTION.
BEAUFORT, BERTIE, BRUNSWICK, CARTERET, CHOWAN CRAVEN, CURRITUCH DARE, DUPLIN, HYDE NEW HANOVER, ONSLOW, PAMLICO, PERQUIMANS, TYRRELL, WASHINGTON, CAMDEN, GATES, GREENE, HERTFORD, JONES, LENOIR, MARTIN, NORTHAMPTON, PASQUOTANN, PENDER, PITT, SAMPSON	ζ,	NCDOT	REPLACEMENT VESSEL (SUPPORT FLEET) FOR TUGS AND BARGES		Ferry	STI (Prioritization)	1, 2, 3	Jacksonville Urban Area MPO, Albemarle RPO, Cape Fear RPO, Wilmington Urban Area MPO, Eastern Carolina RPO, Grand Strand Area Transportation Study, Greenville Urban Area MPO, Mid- Carolina RPO, Mid-East RPO, New Bern Area MPO, Peanut Belt RPO	F-5703	Division 1, 2, 3											
BEAUFORT, BERTIE, BRUNSWICK, CARTERET, CHOWAN CRAVEN, CURRITUCI DARE, DUPLIN, HYD NEW HANOVER, ONSLOW, PAMILICO, PERQUIMANS, TYRRELL, WASHINGTON, CAMDEN, GATES, GREENE, HERTFORD, JONES, LENOIR, MARTIN, NORTHAMPTON, PASQUOTANK, PENDER, PITT, SAMPSON	ς,	NCDOT	Z-DRIVE TOWING AND PUSHING TUG		Ferry	STI (Prioritization)	1, 2, 3	Albemarle RPO, Cape Fear RPO, Down East RPO, Wilmington Urban Area MPO, Eastern Carolina RPO, Grand Strand Area Transportation Study, Greenville Urban Area MPO, Jacksonville Urban Area MPO, Mid-Carolina RPO, Mid-East RPO, New Bern Area MPO, Peanut Belt RP	F-5703A	Division 1, 2, 3	т					2019	\$3,250,000			\$3,250,000 C	OMPLETED.

			BASIC PROJECT INFORMATION											FISC	AL YEAR PROJECT PHA	SE SCHEDULED TO S	TART				
COUNTY(S)	ROUTE/CITY	RESPONSIBLE AGENCY	DESCRIPTION	LENGTH (MILES)	MODE	FUNDING PROGRAM	DIVISION(S)	MPOs/RPOs	PROJECT ID	STI CATEGORY FUNDED	FUNDING SOURCE (SEE FUNDING SOURCES TAB FOR MORE INFO)	RIGHT-OF-WAY PROJECTED SCHEDULE	TOTAL REMAINING FUNDS NEEDED FOR RIGHT-OF-WAY	UTILITIES PROJECTED SCHEDULE	TOTAL REMAINING FUNDS NEEDED FOR UTILITIES	CONSTRUCTION PROJECTED SCHEDULE	TOTAL REMAINING FUNDS NEEDED FOR CONSTRUCTION	PROJECTED SCHEDULE FOR OTHER ACTIVITIES	TOTAL REMAINING FUNDS FOR OTHER ACTIVITIES	TOTAL REMAINING FUNDS NEEDED	COMMENT
BEAUFORT, BERTIE, BRUNSWICK, CARTERET, CHOWAN CRAVEN, CURRITUCK DARE, DUPLIN, HYDE NEW HANOVER, ONSLOW, PAMILCO, PERQUIMANS, TYRELL, WASHINGTON, CAMDEN, GATES, GREENE, HERTFORD, JONES, LENOIR, MARTIN, NORTHAMPTON, PASQUOTANK, PENDER, PITT, SAMPSON	various	NCDOT	TWO SUPPORT/ANCHOR TUGS, ONE SUPPORT TUG, THREE BARGES		Ferry	STI (Prioritization)	1, 2, 3	Albemarle RPO, Cape Fear RPO, Down East RPO, Wilmington Urban Area MPO, Eastern Carolina RPO, Grand Strand Area Transportation Study, Greenville Urban Area MPO, Jacksonville Urban Area MPO, Mid- Carolina RPO, Mid-East RPO, New Bern Area MPO, Peanut Belt RP	F-5703B	Division 1, 2, 3	т					2019	\$2,100,000			\$2,100,000	COMPLETED.
BRUNSWICK, NEW	SOUTHPORT-FORT FISHER	NCDOT	SOUTHPORT-FORT FISHER FERRY. CONSTRUCT RIVER		Ferry	STI (Prioritization)	3	Cape Fear RPO, Wilmington Urban	F-5705	Not Funded	T	NOT FUNDED		NOT FUNDED		NOT FUNDED	\$14,000,000	NOT FUNDED		\$14,000,000	
HANOVER BRUNSWICK, NEW	SOUTHPORT - FORT FISHER	NCDOT	CLASS FERRY. CONSTRUCT MOORING FACILITIES.		Ferry	STI (Prioritization)	3	Area MPO Cape Fear RPO, Wilmington Urban	F-5707	Region B	FBP, T				+	2025	\$5,000,000	2023	\$2,031,000	\$7,031,000	
HANOVER	SR 1342 (MAKATOKA ROAD	NCDOT		0.25			3	Area MPO				2022	\$550,000			2023		2023	\$2,031,000		UNDER CONSTRUCTION.
BRUNSWICK	NORTHWEST)		REPLACE BRIDGE 090100 OVER MUDDY BRANCH.	1	Highway	Bridges	3	Cape Fear RPO	B-4439	Division 3	BGOFF	2022	\$330,000				\$1,250,000				
SAMPSON	US 13	NCDOT	REPLACE BRIDGE 810009 OVER SOUTH RIVER OVERFLOW	. 0.25	Highway	Bridges	3	Mid-Carolina RPO	B-4635	Highway Fund Statewide	HFB					2021	\$2,250,000				UNDER CONSTRUCTION.
SAMPSON	NC 24	NCDOT	REPLACE BRIDGE 810056 OVER SIX RUNS CREEK.	0.25	Highway	Bridges	3	Mid-Carolina RPO	B-4636	Mobility	BFP, HFB	2020	\$390,000			2029	\$5,900,000				RIGHT-OF-WAY IN PROGRESS.
SAMPSON DUPLIN	SR 1817 (BRADSHAW ROAD) NC 11/NC 111	NCDOT NCDOT	REPLACE BRIDGE 810188 OVER WARD SWAMP. REPLACE BRIDGE 300082 OVER BURNT COAT CREEK.	0.25		Bridges Bridges	3	Mid-Carolina RPO Eastern Carolina RPO	B-5310 B-5534	Division 3 Highway Fund	BGOFF HFB	2023	\$100,000			2024 2021	\$1,500,000 \$2,675,000			. ,,	RIGHT-OF-WAY IN PROGRESS. UNDER CONSTRUCTION.
SAMPSON	SR 1904 (PINE RIDGE ROAD) SR 1515 (OLD MILL CREEK ROAD	NCDOT	REPLACE BRIDGE 810248 OVER SIX RUNS CREEK.	0.25	Highway	Bridges	3	Mid-Carolina RPO	B-5621	Division 3	BGOFF	2021	\$154,000			2022	\$2,500,000			\$2,654,000	UNDER CONSTRUCTION.
BRUNSWICK	SE)	NCDOT	REPLACE BRIDGE 090040 OVER MILL CREEK.	0.25	Highway	Bridges	3	Cape Fear RPO	B-5629	Division 3	BGOFF	2022	\$115,000			2023	\$2,450,000			\$2,565,000	UNDER CONSTRUCTION.
SAMPSON	SR 1620 (TIMOTHY ROAD)	NCDOT	REPLACE BRIDGE 810169 OVER BIG JUNIPER RUN.	0.25	Highway	Bridges	3	Mid-Carolina RPO	B-5631	Division 3	BGOFF					2022	\$1,320,000				UNDER CONSTRUCTION.
DUPLIN	SR 1828 (CYPRESS CREEK ROAD)	NCDOT	REPLACE BRIDGE 300187 OVER BLACK SWAMP.	0.25	Highway	Bridges	3	Eastern Carolina RPO	B-5632	Division 3	BGOFF	2023	\$190,000			2023	\$5,142,000				UNDER CONSTRUCTION.
DUPLIN	NC 11 SR 1135 (PROVIDENCE CHURCH	NCDOT	REPLACE BRIDGE 300036 OVER MAXWELL CREEK.	0.25	Highway	Bridges	3	Eastern Carolina RPO	B-5639	Highway Fund	HFB	2020	\$56,000			2021	\$3,422,000				UNDER CONSTRUCTION.
DUPLIN	ROAD)	NCDOT	REPLACE BRIDGE 300052 OVER ROCKFISH CREEK.	0.25	Highway	Bridges	3	Eastern Carolina RPO	B-5647	Division 3	BGOFF	2023	\$60,000	2023	\$25,000	2024	\$1,750,000				RIGHT-OF-WAY IN PROGRESS.
ONSLOW	SR 1509 (QUEENS CREEK ROAD)	NCDOT	REPLACE BRIDGE 660077 OVER QUEEN'S CREEK.	0.25	Highway	Bridges	3	Jacksonville Urban Area MPO	B-5944	Division 3	BFP	2028	\$500,000			2030	\$10,099,000			\$10,599,000	
DUPLIN	US 117 NBL SR 1300 (ASH-LITTLE RIVER ROAD	NCDOT	REPLACE BRIDGE 300016 OVER CSX RAILROAD. BRIDGE PRESERVATION OF BRIDGE 300017 OVER CSX.	0.25	Highway	Bridges	3	Eastern Carolina RPO Grand Strand Area Transportation	B-5981	Statewide Mobility	BGLT5	2022	\$443,000			2024	\$7,100,000			\$7,543,000	UNDER CONSTRUCTION.
BRUNSWICK	NORTHWEST)	NCDOT	REPLACE BRIDGE 090126 OVER CAWCAW SWAMP.	0.25	Highway	Bridges	3	Study	B-5996	Division 3	BGOFF	2022	\$100,000			2022	\$2,000,000			\$2,100,000	UNDER CONSTRUCTION.
SAMPSON	SR 1206 (WRIGHT BRIDGE ROAD)	NCDOT	REPLACE BRIDGE 810072 OVER GREAT COHARIE CREEK.	0.25	Highway	Bridges	3	Mid-Carolina RPO	B-6049	Division 3	BGOFF	2023	\$340,000			2024	\$6,201,000			\$6,541,000	UNDER CONSTRUCTION.
SAMPSON	SR 1804 (HOUSES MILL ROAD)	NCDOT	REPLACE BRIDGE 810178 OVER SEVENMILE SWAMP.	0.25	Highway	Bridges	3	Mid-Carolina RPO	BR-0121	Division 3	DP					2021	\$1,400,000			\$1,400,000	UNDER CONSTRUCTION. DP FUNDS REPRESENT FEDERAL BUILD GRANT FUNDING.
SAMPSON	SR 1703 (OLD GOLDSBORO ROAD)	NCDOT	REPLACE BRIDGE 810348 OVER BEAVERDAM CREEK.	0.25	Highway	Bridges	3	Mid-Carolina RPO	BR-0122	Division 3	DP					2021	\$727,000			\$727,000	UNDER CONSTRUCTION. DP FUNDS REPRESENT FEDERAL BUILD GRANT FUNDING.
DUPLIN	SR 1162 (BAY ROAD)	NCDOT	REPLACE BRIDGE 300045 OVER ISLAND CREEK.	0.25	Highway	Bridges	3	Eastern Carolina RPO	BR-0243	Highway Fund	HFB					2022	\$1,700,000			\$1,700,000	UNDER CONSTRUCTION. PROJECT REPRESENTS HFB 3.R.83 PROJECT.
NEW HANOVER	US 17/76/421	NCDOT	REPLACE BRIDGE 640013 (CAPE FEAR MEMORIAL BRIDGE OVER CAPE FEAR RIVER.	0.8	Highway	Bridges	3	Wilmington Urban Area MPO	HB-0039												PROGRAMMED FOR PRELIMINARY ENGINEERING ONLY.
NEW HANOVER	US 76 AND US 74	NCDOT	REPLACE BRIDGES 640021, 640022, AND 640024 IN NEW	0.9	Highway	Bridges	3	Wilmington Urban Area MPO	HB-0040												PROGRAMMED FOR PRELIMINARY
BRUNSWICK	NEW ROUTE		HANOVER COUNTY. ALONG NORTH SIDE OF US 74 FROM 0.5 MILES EAST OF BRUNSWICK COUNTY LINE TO 1.5 MILES EAST OF BRUNSWICK COUNTY LINE. CONSTRUCT ROAD ON NEW LOCATION AND CONSTRUCT INTERSECTIONS WITH US 74 ON EAST AND WEST TERMINI.	1	Highway	Economic Development	3	Cape Fear RPO	HE-0016	Division 3	Т					2024	\$9,400,000	2024	\$600,000		ENGINEERING ONLY. THIS IS AN ECONOMIC DEVELOPMENT PROJECT FOR EPSILON ADVANCED MATERIALS.
NEW HANOVER	NEW ROUTE	NCDOT	SR 1302 (23RD STREET) TO 26TH STREET. CONSTRUCT ROUTE ON NEW LOCATION.	0.61	Highway	Economic Development	3	Wilmington Urban Area MPO	U-5926	Division 3	L, T	2024	\$840,000	2024	\$344,000					\$1,184,000	THIS IS AN ECONOMIC DEVELOPMENT PROJECT FOR SALVATION ARMY/AAI. CONSTRUCTION IS BEING ACCOMPLISHED UNDER U-4434.
SAMPSON	I-40	NCDOT	I-40 FROM THE JOHNSTON COUNTY LINE (MILE MARKER 340) TO THE DUPLIN COUNTY LINE (MILE MARKER 360). PAVEMENT REHABILITATION.	20.18	Highway	Interstate Maintenance	3	Mid-Carolina RPO	HI-0011	Statewide Mobility	NHFP, NHPIM					2028	\$22,399,000			\$22,399,000	
DUPLIN	1-40	NCDOT	I-40 FROM THE SAMPSON COUNTY LINE (MILE MARKER 360) TO THE PENDER COUNTY LINE (MILE MARKER 388). PAVEMENT REHABILITATION.	28	Highway	Interstate Maintenance	3	Eastern Carolina RPO	HI-0012	Statewide Mobility	NHPIM					2028	\$31,100,000			\$31,100,000	
DUPLIN, PENDER	1-40	NCDOT	DUPLIN COUNTY LINE (MILE MARKER 360) TO WEST OF US 117 (MILE MARKER 390). PAVEMENT AND BRIDGE REHABILITATION.	35.89	Highway	Interstate Maintenance	3	Eastern Carolina RPO, Cape Fear RPO	1-5940	Statewide Mobility	BGIM					2019	\$29,326,000			\$29,326,000	GARVEE BOND FUNDING \$24.0 M; PAYBACK FY 2019-2033. UNDER CONSTRUCTION.
BRUNSWICK	I-140	NCDOT	US 17 TO NORTH OF US 74. PAVEMENT REHABILITATION.	5.08	Highway	Interstate Maintenance	3	Wilmington Urban Area MPO	I-6036	Statewide Mobility	NHPIM					2024	\$11,080,000				UNDER CONSTRUCTION.
NEW HANOVER	I-140	NCDOT	US 421 TO I-40. PAVEMENT AND BRIDGE	6.79	Highway	Interstate Maintenance	3	Wilmington Urban Area MPO	I-6037	Statewide	NHPIM					2028	\$7,300,000			\$7,300,000	
NEW HANOVER,	1-40		REHABILITATION. I-40 FROM END I-40 (MILE MARKER 420) TO NC 210 (MILE				-			Mobility Statewide											LINIDED CONCEDITORS
PENDER	1-40	NCDOT	MARKER 408). PAVEMENT REHABILITATION.	11.88	Highway	Interstate Maintenance	3	Wilmington Urban Area MPO	I-6039	Mobility	NHFP, NHPIM					2023	\$13,200,000			\$13,200,000	UNDER CONSTRUCTION.

			BASIC PROJECT INFORMATION	N										FISC	CAL YEAR PROJECT PH	ASE SCHEDULED TO	START				
COUNTY(S)	ROUTE/CITY	RESPONSIBLE AGENCY	DESCRIPTION	LENGTH (MILES)	MODE	FUNDING PROGRAM	DIVISION(S)	MPOs/RPOs	PROJECT ID	STI CATEGORY FUNDED	FUNDING SOURCE (SEE FUNDING SOURCES TAB FOR MORE INFO)	RIGHT-OF-WAY PROJECTED SCHEDULE	TOTAL REMAINING FUNDS NEEDED FOR RIGHT-OF-WAY	UTILITIES PROJECTED SCHEDULE	TOTAL REMAINING FUNDS NEEDED FOR UTILITIES	CONSTRUCTION PROJECTED SCHEDULE	TOTAL REMAINING FUNDS NEEDED FOR CONSTRUCTION	PROJECTED SCHEDULE FOR OTHER ACTIVITIES	TOTAL REMAINING FUNDS FOR OTHER ACTIVITIES	TOTAL REMAINING FUNDS NEEDED	COMMENT
PENDER	1-40	NCDOT	WEST OF US 117 (MILE MARKER 388) TO NC 210 (MILE MARKER 408), PAVEMENT REHABILITATION.	15.05	Highway	Interstate Maintenance	3	Cape Fear RPO	I-6040	Statewide Mobility	NHPIM					2022	\$19,768,000			\$19,768,000	UNDER CONSTRUCTION.
NEW HANOVER	WILMINGTON	WILMINGTON	CONSTRUCT A NEW NORTH GATE ON NORTH CAROLINA PORTS AUTHORITY PROPERTY.		Highway	Locally Selected	3	Wilmington Urban Area MPO	HL-0040	Division 3	BGDA, L							2022	\$313,000	\$313,000	PROGRAMMED FOR PLANNING AND ENVIRONMENTAL STUDIES ONLY.
ONSLOW	VARIOUS	NCDOT	UNALLOCATED CARBON REDUCTION PROGRAM FUNDS I THE JACKSONVILLE PLANNING ORGANIZATION.	IN	Highway	Locally Selected	3	Jacksonville Urban Area MPO	HL-0102	Exempt	CRPDA, L					2023	\$1,499,000			\$1,499,000	
BRUNSWICK	VARIOUS	NCDOT	UNALLOCATED CARBON REDUCTION PROGRAM FUNDS I THE GRAND STRAND AREA TRANSPORTATION STUDY PLANNING ORGANIZATION.	IN	Highway	Locally Selected	3	Grand Strand Area Transportation Study	HL-0103	Exempt	CRPDA, L					2023	\$289,000			\$289,000	
NEW HANOVER, BRUNSWICK, PENDER	VARIOUS	NCDOT	UNALLOCATED CARBON REDUCTION PROGRAM FUNDS IN THE WILMINGTON PLANNING ORGANIZATION.	IN	Highway	Locally Selected	3	Wilmington Urban Area MPO	HL-0107	Exempt	CRPDA, L					2023	\$3,128,000			\$3,128,000	
NEW HANOVER	SOUTH 3RD STREET	WILMINGTON	INSTALLATION OF TRAFFIC SIGNALS WITH PEDESTRIAN SIGNAL HEADS AT INTERSECTION OF SOUTH 3RD STREET AND ANN STREET IN WILMINGTON.	0.5	Highway	Locally Selected	3	Wilmington Urban Area MPO	HL-0109	Division 3	BGDA, L	2024	\$61,000			2025	\$664,000	2024	\$489,000	\$1,214,000	
NEW HANOVER	SOUTH 3RD STREET	WILMINGTON	INSTALLATION OF TRAFFIC SIGNAL WITH PEDESTRIAN SIGNAL HEADS AT INTERSECTION OF SOUTH 3RD STREET AND ORANGE STREET.	0.5	Highway	Locally Selected	3	Wilmington Urban Area MPO	HL-0110	Division 3	BGDA, HF	2024	\$296,000			2025	\$274,000	2023	\$59,000	\$629,000	MATCHING FUNDS ARE PROVIDED BY NCDOT DIVISION 3 HIGHWAY FUNDS - SPOT SAFETY.
BRUNSWICK	NC 133	BELVILLE	BELVILLE RIVERWALK PARK ENTRANCE. CONSTRUCT TRAFFIC SIGNAL AND RELATED PEDESTRIAN INFRASTRUCTURE.		Highway	Locally Selected	3	Wilmington Urban Area MPO	HL-0131	Region B	CRPDA, L					2026	\$1,458,000	2025	\$81,000	\$1,539,000	
NEW HANOVER, BRUNSWICK, PENDER	VARIOUS	NCDOT	WILMINGTON URBAN AREA METROPOLITAN PLANNING ORGANIZATION PLANNING (PL) SUPPLEMENT.		Highway	Locally Selected	3	Wilmington Urban Area MPO	U-5525	Division 3	BGDA, L							2020	\$19,340,000	\$19,340,000	
NEW HANOVER, BRUNSWICK, PENDER	VARIOUS	NCDOT	WILMINGTON URBAN AREA MPO STP-DA PROGRAM.		Highway	Locally Selected	3	Wilmington Urban Area MPO	U-5534	Division 3	BGANY, BGDA, BGDACV, L	2022	\$220,000	2024	\$420,000	2020	\$10,806,000			\$11,446,000	IN PROGRESS
BRUNSWICK	VARIOUS	NCDOT	GRAND STRAND AREA TRANSPORTATION STUDY METROPOLITAN PLANNING ORGANIZATION PLANNING (PL) SUPPLEMENT.		Highway	Locally Selected	3	Grand Strand Area Transportation Study	U-5910	Division 3	BGDA, L							2023	\$290,000	\$290,000	IN PROGRESS
NEW HANOVER, BRUNSWICK, PENDER	{ VARIOUS	NCDOT	WILMINGTON URBAN METROPOLITAN PLANNING ORGANIZATION STBGDA RESERVE ACCOUNT.		Highway	Locally Selected	3	Wilmington Urban Area MPO	U-5989	Division 3	BGANY, BGDA					2022	\$90,954,000			\$90,954,000	
BRUNSWICK	VARIOUS	NCDOT	GRAND STRAND AREA METROPOLITAN PLANNING ORGANIZATION STBGDA RESERVE ACCOUNT.		Highway	Locally Selected	3	Grand Strand Area Transportation Study	U-5990	Division 3	BGANY, BGDA					2022	\$11,641,000			\$11,641,000	
NEW HANOVER	CAROLINA BEACH	CAROLINA BEACH	CONSTRUCT NEW TRAFFIC SIGNAL AND IMPROVE PEDESTRIAN ACCOMMODATIONS AT THE INTERSECTION OF US 421 (LAKE PARK BOULEVARD) AND HAMLET AVENUE IN CAROLINA BEACH.	0.5	Highway	Locally Selected	3	Wilmington Urban Area MPO	U-6233	Division 3	BGDA, S	2022	\$40,000			2024	\$256,000	2021	\$18,000	\$314,000	RIGHT-OF-WAY IN PROGRESS. S FUNDS REPRESENT HIGH IMPACT LOW COST HIGHWAY FUNDS.
NEW HANOVER	WILMINGTON	WILMINGTON	TRAFFIC SIGNAL PRE-EMPTION FOR EMERGENCY VEHICLES PROJECT.		Highway	Locally Selected	3	Wilmington Urban Area MPO	U-6235	Division 3	BGDA, L					2024	\$784,000	2020	\$487,000	\$1,271,000	
COLUMBUS, ROBESON, CLEVELAND, ANSON, GASTON, POLK, SCOTLAND, HENDERSON, RICHMOND, RUTHERFORD, MECKLENBURG, BRUNSWICK, BUNCOMBE, UNION	US 74	NCDOT	I-40 IN ASHEVILLE TO I-140 IN WILMINGTON. IMPLEMEN BROADBAND, ITS, AND RESILIENCY IMPROVEMENTS.	NT 279.24	Highway	Other	3, 6, 8, 10, 12 13, 14	Lumber River RPO, Cape Fear RPO, Gaston-Cleveland-Lincoln MPO, Foothills RPO, French Broad River MPO, Rocky River RPO, Charlotte Regional TPO, Wilmington Urban Area MPO	HO-0002												DP REPRESENTS FEDERAL INFRA GRANT FUNDS.
COLUMBUS, ROBESON, BRUNSWICK	US 74	NCDOT	I-95 IN LUMBERTON TO I-140 IN WILMINGTON. INSTALL BROADBAND.	69.67	Highway	Other	3, 6	Cape Fear RPO, Lumber River RPO, Wilmington Urban Area MPO	HO-0002C	Statewide Mobility	HSIP					2021	\$10,456,000			\$10,456,000	UNDER CONSTRUCTION. LETTING TO BE COMBINED WITH R-5777D, I-5986C, HO-0002A, AND HO-0002B. UNDER CONSTRUCTION.
COLUMBUS, ROBESON, ANSON, SCOTLAND, RICHMOND, BRUNSWICK, UNION	US 74	NCDOT	EASTERN END OF MONROE BYPASS TO I-140 IN WILMINGTON. VULNERABILITY ASSESSMENTS, INSTALLATION OF FLOOD GAUGES, AND FLOOD MONITORING.	156.15	Highway	Other	3, 6, 8, 10	Lumber River RPO, Cape Fear RPO, Rocky River RPO, Charlotte Regional TPO, Wilmington Urban Area MPO	HO-0002D	Statewide Mobility	DP, T							2022	\$2,200,000	\$2,200,000	
SAMPSON, CUMBERLAND	NC 24	NCDOT	SR 1853 (JOHN NUNNERY ROAD) IN CUMBERLAND COUNTY TO SR 1404 (DOWDY ROAD) IN SAMPSON COUNTY.	6.95	Highway	Pre-STI (Historic)	3, 6	Mid-Carolina RPO	R-2303B	Pre-STI (Transition)											COMPLETED.
SAMPSON	NC 24	NCDOT	WEST OF SR 1262 (AIRPORT ROAD) TO EAST OF US 421.		Highway	Pre-STI (Historic)	3	Mid-Carolina RPO	R-2303DA												COMPLETED.
JONES, ONSLOW	US 17	NCDOT	MULTI-LANES NORTH OF JACKSONVILLE TO NEW BERN BYPASS. WIDEN TO MULTI-LANES WITH BYPASSES OF BELGRADE, MAYSVILLE AND POLLOCKSVILLE ON NEW LOCATION.	22.1	Highway	Pre-STI (Historic)	2, 3	Down East RPO, Jacksonville Urban Area MPO	R-2514												
ONSLOW	US 17	NCDOT	MULTI-LANE SECTION NORTH OF JACKSONVILLE TO SOUTH OF BELGRADE.	6.17	Highway	Pre-STI (Historic)	3	Jacksonville Urban Area MPO	R-2514A	Pre-STI (Transition)											COMPLETED.
BRUNSWICK, NEW HANOVER	I-140/US 17 (WILMINGTON BYPASS)	NCDOT	US 17 SOUTH OF NC 87 IN BRUNSWICK COUNTY TO I-40 IN NEW HANOVER COUNTY. FOUR LANE DIVIDED FREEWAY ON NEW LOCATION.	20.2	Highway	Pre-STI (Historic)	3	Wilmington Urban Area MPO	R-2633												
BRUNSWICK, NEW HANOVER	I-140/US 17 WILMINGTON BYPASS	NCDOT	NC 87 SOUTH OF BISHOP TO US 74/US 76 EAST OF MALMO IN BRUNSWICK COUNTY.	5.3	Highway	Pre-STI (Historic)	3	Wilmington Urban Area MPO	R-2633AA	Pre-STI (Transition)	NHP					2010	\$6,810,000			\$6,810,000	COMPLETED. GARVEE BOND FUNDING: \$31.05M FOR CONSTRUCTION, PAYBACK 2010 - 2021.
BRUNSWICK, NEW HANOVER	I-140/US 17 WILMINGTON BYPASS	NCDOT	NC 87 SOUTH OF BISHOP TO US 74/US 76 EAST OF MALMO IN BRUNSWICK COUNTY.		Highway	Pre-STI (Historic)	3	Wilmington Urban Area MPO	R-2633AB												COMPLETED.
NEW HANOVER, BRUNSWICK	I-140/US 17 WILMINGTON BYPASS	NCDOT	SR 1430 (CEDAR HILL ROAD) TO WEST OF US 421 NORTH OF WILMINGTON.	1	Highway	Pre-STI (Historic)	3	Wilmington Urban Area MPO	R-2633BB	Pre-STI (Transition)	NHP					2013	\$51,250,000			\$51,250,000	COMPLETED. GARVEE BOND FUNDING: \$100M FOR CONSTRUCTION, PAYBACK 2013 - 2024.

			BASIC PROJECT INFORMATION	N			1				T			FISC	CAL YEAR PROJECT PH.	ASE SCHEDULED TO S	START				
COUNTY(S)	ROUTE/CITY	RESPONSIBLE AGENCY	DESCRIPTION	LENGTH (MILES)	MODE	FUNDING PROGRAM	DIVISION(S)	MPOs/RPOs	PROJECT ID	STI CATEGORY FUNDED	FUNDING SOURCE (SEE FUNDING SOURCES TAB FOR MORE INFO)	RIGHT-OF-WAY PROJECTED SCHEDULE	TOTAL REMAINING FUNDS NEEDED FOR RIGHT-OF-WAY	UTILITIES PROJECTED SCHEDULE	TOTAL REMAINING FUNDS NEEDED FOR UTILITIES	CONSTRUCTION PROJECTED SCHEDULE	TOTAL REMAINING FUNDS NEEDED FOR CONSTRUCTION	PROJECTED SCHEDULE FOR OTHER ACTIVITIES	TOTAL REMAINING FUNDS FOR OTHER ACTIVITIES	TOTAL REMAINING FUNDS NEEDED	COMMENT
BRUNSWICK, NEW HANOVER	I-140/US 17 WILMINGTON BYPASS	NCDOT	US 74/US 76 EAST OF MALMO IN BRUNSWICK COUNTY TO WEST OF US 421 NORTH OF WILMINGTON.		Highway	Pre-STI (Historic)	3	Wilmington Urban Area MPO	R-2633BC												COMPLETED.
NEW HANOVER	I-140/US 17 WILMINGTON BYPASS	NCDOT	WEST OF US 421 NORTH OF WILMINGTON TO WEST OF NC 133.	3.6	Highway	Pre-STI (Historic)	3	Wilmington Urban Area MPO	R-2633CA												COMPLETED.
NEW HANOVER	I-140/US 17 WILMINGTON BYPASS	NCDOT	WEST OF NC 133 TO US 117.	3.544	Highway	Pre-STI (Historic)	3	Wilmington Urban Area MPO	R-2633CB												COMPLETED.
NEW HANOVER	I-140/US 17 WILMINGTON BYPASS	NCDOT	US 117 TO EAST OF I-40 SOUTH OF CASTLE HAYNE.	0.85	Highway	Pre-STI (Historic)	3	Wilmington Urban Area MPO	R-2633CC												COMPLETED.
BRUNSWICK, NEW HANOVER	I-140/US 17 WILMINGTON BYPASS	NCDOT	IMPLEMENTATION OF INTELLIGENT TRANSPORTATION SYSTEMS (ITS).	20.13	Highway	Pre-STI (Historic)	3	Wilmington Urban Area MPO	R-2633D	Pre-STI (Transition)											COMPLETED.
ONSLOW	SR 1702 (WEST HUFF DRIVE)	NCDOT	SR 1308 (BELL FORK ROAD) TO EAST OF SR 1470 (WESTERN BOULEVARD).	1.4	Highway	Pre-STI (Historic)	3	Jacksonville Urban Area MPO	U-4007A												COMPLETED.
ONSLOW	JACKSONVILLE PARKWAY	NCDOT	COUNTRY CLUB ROAD TO SR 1470 (WESTERN BOULEVARD).	0	Highway	Pre-STI (Historic)	3	Jacksonville Urban Area MPO	U-4007B												COMPLETED.
NEW HANOVER	US 17 BUSINESS (MARKET STREET)	NCDOT	SR 1272 (NEW CENTRE DRIVE) TO MARTIN LUTHER KING JR., BOULEVARD.	0.089	Highway	Pre-STI (Historic)	3	Wilmington Urban Area MPO	U-4902A												COMPLETED.
LENOIR, ONSLOW, JONES	US 258	NCDOT	US 258 BETWEEN NC 24 IN RICHLANDS AND US 70 IN KINSTON. INSTALL RUMBLES STRIPES.	25.07	Highway	Safety	2, 3	Eastern Carolina RPO, Jacksonville Urban Area MPO, Down East RPO	HS-2002Q	Region B	HSIP					2025	\$585,000			\$585,000	
DUPLIN, ONSLOW, PENDER, SAMPSON, BRUNSWICK, NEW HANOVER	VARIOUS	NCDOT	SAFETY IMPROVEMENTS AT VARIOUS LOCATIONS IN DIVISION 3.		Highway	Safety	3	Cape Fear RPO, Eastern Carolina RPO, Jacksonville Urban Area MPO, Mid-Carolina RPO, Wilmington Urban Area MPO, Grand Strand Area Transportation Study	HS-2003												
NEW HANOVER	SR 1217 (17TH STREET)	NCDOT	INSTALL NEAR SIDE SIGNAL HEADS ON PEDESTAL ON BOTH SIDES OF SR 1217 (17TH STREET) AT DOCK STREET IN WILMINGTON.		Highway	Safety	3	Wilmington Urban Area MPO	HS-2003A	Division 3	HSIP					2024	\$34,000			\$34,000	UNDER CONSTRUCTION.
ONSLOW	SR 1308 (BELL FORK ROAD)	NCDOT	AT BRYNN MARR ROAD. UPGRADE TRAFFIC SIGNAL, SIGNING, AND PAVEMENT MARKINGS.		Highway	Safety	3	Jacksonville Urban Area MPO	HS-2003AA	Division 3	HSIP					2024	\$246,000			\$246,000	
ONSLOW	SR 1428 (RIGGS ROAD)	NCDOT	FROM NAUTICAL WAVE ROAD TO SR 1744 (HUBERT BOULEVARD). INSTALL PAVEMENT MARKINGS.		Highway	Safety	3	Jacksonville Urban Area MPO	HS-2003AB	Division 3	HSIP					2024	\$52,000			\$52,000	
PENDER	US 117	NCDOT	AT SR 1411 (ASHTON ROAD / OLD RIVER ROAD). INSTALL TRAFFIC SIGNAL.	0.5	Highway	Safety	3	Cape Fear RPO	HS-2003AC	Region B	HSIP					2024	\$298,000			\$298,000	
NEW HANOVER	US 117/NC 132 (COLLEGE ROAD)	NCDOT	AT CREWS DRIVE. UPGRADE TRAFFIC SIGNAL.	0.5	Highway	Safety	3	Wilmington Urban Area MPO	HS-2003AD	Region B	HSIP					2024	\$123,000			\$123,000	
NEW HANOVER	US 117 / NC 132 (COLLEGE ROAD)	NCDOT	AT SR 1411 (WRIGHTSVILLE AVENUE) IN WILMINGTON. INSTALL CROSSWALKS AND PEDESTRIAN COUNTDOWN HEADS.	0.5	Highway	Safety	3	Wilmington Urban Area MPO	HS-2003AE	Statewide Mobility	HSIP					2024	\$110,000			\$110,000	
ONSLOW	US 17 BUSINESS (MARINE BOULEVARD)	NCDOT	AT SR 1308 (GUM BRANCH ROAD / BELL FORK ROAD) IN JACKSONVILLE. UPDATE / INSTALL TRAFFIC SIGNAL, PAVEMENT MARKINGS, CURB RAMPS, AND PEDESTRIAN ACCOMMODATIONS.		Highway	Safety	3	Jacksonville Urban Area MPO	HS-2003AF	Region B	HSIP					2024	\$82,000			\$82,000	
ONSLOW	US 17 BUSINESS (MARINE BOULEVARD)	NCDOT	AT SR 1336 (ONSLOW DRIVE) IN JACKSONVILLE. UPDATE INSTALL TRAFFIC SIGNAL, PAVEMENT MARKINGS, AND PEDESTRIAN ACCOMMODATIONS.	/	Highway	Safety	3	Jacksonville Urban Area MPO	HS-2003AG	Region B	HSIP					2024	\$144,000			\$144,000	
SAMPSON, DUPLIN	US 117	NCDOT	US 117 CONNECTOR BETWEEN I-40 IN SAMPSON COUTY AND THE WAYNE COUNTY LINE. INSTALL GUARDRAIL.	6.95	Highway	Safety	3	Eastern Carolina RPO, Mid-Carolina RPO	HS-2003AH	Region B	HSIP					2024	\$439,000			\$439,000	
NEW HANOVER	US 117/NC 132 (COLLEGE ROAD)	NCDOT	AT SR 2160 (LONG RIDGE ROAD). INSTALL TRAFFIC SIGNA WITH PEDESTRIAN ACCOMMODATIONS.	AL	Highway	Safety	3	Wilmington Urban Area MPO	HS-2003AI	Region B	HSIP					2024	\$439,000			\$439,000	
ONSLOW	US 17 (MARINE BOULEVARD)	NCDOT	AT US 17 BUSINESS (MARINE BOULEVARD) AND HENDERSON DRIVE IN JACKSONVILLE. UPGRADE TRAFFIC SIGNAL AND PAVEMENT MARKINGS, AND INSTALL PEDESTRIAN IMPROVEMENTS.		Highway	Safety	3	Jacksonville Urban Area MPO	HS-2003AJ	Region B	HSIP	2024	\$51,000			2024	\$159,000			\$210,000	
NEW HANOVER	SR 1301 (PRINCESS PLACE DRIVE)	NCDOT	AT NORTH 30TH STREET IN WILMINGTON. UPGRADE TRAFFIC SIGNAL AND PAVEMENT MARKINGS, AND		Highway	Safety	3	Wilmington Urban Area MPO	HS-2003AK	Division 3	HSIP	2024	\$16,000			2024	\$151,000			\$167,000	
PENDER	US 117	NCDOT	INSTALL PEDESTRIAN SIGNALS. AT NC 53 IN BURGAW. UPGRADE TRAFFIC SIGNAL.	0.5	Highway	Safety	3	Cape Fear RPO	HS-2003AL	Region B	HSIP					2024	\$12,000			\$12,000	
ONSLOW	NC 53 (WESTERN BOULEVARD)	NCDOT	AT FORUM ROAD/MARTY GOLDMAN WAY IN JACKSONVILLE. INSTALL CROSSWALKS AND PEDESTRIAN SIGNALS.		Highway	Safety	3	Jacksonville Urban Area MPO	HS-2003AM	Region B	HSIP					2024	\$178,000			\$178,000	
NEW HANOVER	US 17/76 (DAWSON STREET AND WOOSTER STREET)	NCDOT	AT SR 1216 (16TH STREET) AND SR 1217 (17TH STREET) II WILMINGTON. UPGRADE TRAFFIC SIGNALS, AND INSTALL CROSSWALKS AND PEDESTRIAN SIGNALS.		Highway	Safety	3	Wilmington Urban Area MPO	HS-2003AN	Region B	HSIP					2024	\$147,000			\$147,000	
NEW HANOVER	SR 1175 (KERR AVENUE)	NCDOT	AT SR 2048 (GORDON ROAD)/SR 1327 (FARLEY DRIVE). UPGRADE TRAFFIC SIGNAL.	0.5	Highway	Safety	3	Wilmington Urban Area MPO	HS-2003AO	Division 3	HSIP					2024	\$33,000			\$33,000	
NEW HANOVER	SR 1302 (23RD STREET)	NCDOT	AT SR 1301 (PRINCESS PLACE DRIVE) IN WILMINGTON. UPGRADE TRAFFIC SIGNAL AND INSTALL PEDESTRIAN SIGNALS	0.5	Highway	Safety	3	Wilmington Urban Area MPO	HS-2003AP	Region B	HSIP					2024	\$195,000			\$195,000	
NEW HANOVER	SR 2817 (17TH STREET)	NCDOT	AT CASTLE STREET IN WILMINGTON. UPGRADE TRAFFIC SIGNAL AND SIGNS, AND INSTALL PEDESTRIAN SIGNALS AND CURB BUMP OUTS.	0.5	Highway	Safety	3	Wilmington Urban Area MPO	HS-2003AQ	Division 3	HSIP					2024	\$141,000			\$141,000	
BRUNSWICK	US 17 BUSINESS	NCDOT	AT NC 906 (MIDWAY ROAD). INSTALL TRAFFIC SIGNAL	0.5	Highway	Safety	3	Cape Fear RPO	HS-2003AR	Region B	HSIP					2024	\$257,000			\$257,000	
BRUNSWICK	US 74/76 (ANDREW JACKSON HIGHWAY)	NCDOT	EASTBOUND RAMP AT SR 1426 (LANVALE ROAD). INSTALLTRAFFIC SIGNAL.	0.5	Highway	Safety	3	Wilmington Urban Area MPO	HS-2003AS	Region B	HSIP					2024	\$237,000			\$237,000	
ONSLOW	NC 24	NCDOT	AT SR 1445 (NORRIS ROAD) IN SWANSBORO. INSTALL CROSSWALKS, RAMPS, PEDESTRIAN SIGNALS, AND 100 FEET OF SIDEWALK.		Highway	Safety	3	Jacksonville Urban Area MPO	HS-2003AT	Region B	HSIP					2024	\$130,000			\$130,000	
DUPLIN, SAMPSON	VARIOUS	NCDOT	INSTALL PAVEMENT MARKINGS ALONG VARIOUS ROUTE		Highway	Safety	3	Eastern Carolina RPO, Mid-Carolina RPO	HS-2003B	Division 3	HSIP					2021	\$3,432,000			\$3,432,000	UNDER CONSTRUCTION.
DUPLIN	SR 1535 (LIDDELL ROAD)	NCDOT	SR 1535 (LIDDELL ROAD) AND SR 1534 (DRUMMERSVILLE ROAD). INSTALL ALL WAY STOP.	0.5	Highway	Safety	3	Eastern Carolina RPO	HS-2003C	Division 3	HSIP					2024	\$31,000			\$31,000	

			BASIC PROJECT INFORMATION	N										FISC	CAL YEAR PROJECT PH	ASE SCHEDULED TO	START			
COUNTY(S)	ROUTE/CITY	RESPONSIBLE AGENCY	DESCRIPTION	LENGTH (MILES)	MODE	FUNDING PROGRAM	DIVISION(S)	MPOs/RPOs	PROJECT ID	STI CATEGORY FUNDED	FUNDING SOURCE (SEE FUNDING SOURCES TAB FOR MORE INFO)	RIGHT-OF-WAY PROJECTED SCHEDULE	FUNDS NEEDED FOR RIGHT-OF-WAY	UTILITIES PROJECTED SCHEDULE	TOTAL REMAINING FUNDS NEEDED FOR UTILITIES	CONSTRUCTION PROJECTED SCHEDULE	TOTAL REMAINING FUNDS NEEDED FOR CONSTRUCTION	SCHEDULE FOR FUND	REMAINING S FOR OTHER CTIVITIES	
BRUNSWICK	US 17	NCDOT	US 17 AND SR 1130 (MOUNT PISGAH ROAD) / SR 1344 (SELLERS ROAD). INSTALL SIGNALIZED LEFTOVER.		Highway	Safety	3	Grand Strand Area Transportation Study	HS-2003D	Statewide Mobility	HSIP					2025	\$269,000		\$269,	000
DUPLIN	US 117 (SYCAMORE STREET)	NCDOT	US 117 (SYCAMORE STREET) AND SR 1102 (CHARITY ROAD) IN ROSE HILL. REVISE TRAFFIC SIGNAL AND PAVEMENT MARKINGS.	0.5	Highway	Safety	3	Eastern Carolina RPO	HS-2003E	Region B	HSIP					2025	\$97,000		\$97,	000
PENDER	US 17	NCDOT	NC 210 INTERSECTION IN SURF CITY. REVISE TRAFFIC SIGNAL AND INSTALL BE PREPARED TO STOP SIGNS.	0.5	Highway	Safety	3	Cape Fear RPO	HS-2003F	Statewide Mobility	HSIP					2024	\$271,000		\$271,	000
BRUNSWICK	NC 130	NCDOT	NC 130 AND SR 1120 (SABBATH HOME ROAD) / SR 1239 (OCEAN VIEW AVENUE) IN HOLDEN BEACH. REVISE TRAFFIC SIGNAL AND PAVEMENT MARKINGS.	0.5	Highway	Safety	3	Grand Strand Area Transportation Study	HS-2003G	Region B	HSIP					2024	\$84,000		\$84,	000
NEW HANOVER	US 117 / NC 132 (COLLEGE ROAD)	NCDOT	US 117 / NC 132 (COLLEGE ROAD) AT LAKE AVENUE- HUGH MCRAE PARK IN WILMINGTON. REVISE TRAFFIC SIGNAL.	0.5	Highway	Safety	3	Wilmington Urban Area MPO	HS-2003H	Statewide Mobility	HSIP					2025	\$66,000		\$66,	000
DUPLIN	NC 403	NCDOT	NC 403 AT SR 1306 (BEAUTANCUS ROAD). INSTALL ALL WAY STOP, STOP AHEAD WARNING SIGNS, BRIGHTSIDES, STOP BARS, CONCRETE ISLAND, AND REFRESH PAVEMEN MARKINGS. REMOVE ACTUATED CURVE WARNING FLASHER.		Highway	Safety	3	Eastern Carolina RPO	HS-2003I	Region B	HSIP					2024	\$154,000		\$154,	000
NEW HANOVER	US 17 (OLEANDER DRIVE)	NCDOT	US 17 (OLEANDER DRIVE) AT 42ND STREET IN WILMINGTON. REVISE TRAFFIC SIGNAL AND PAVEMENT MARKINGS.	0.5	Highway	Safety	3	Wilmington Urban Area MPO	HS-2003J	Statewide Mobility	HSIP					2025	\$59,000		\$59,	000
NEW HANOVER	US 74 WESTBOUND ON-RAMP	NCDOT	US 74 WESTBOUND ON-RAMP AND SR 1627 (3RD STREET / MARTIN LUTHER KING JUNIOR BOULEVARD) IN WILMINGTON. REVISE TRAFFIC SIGNAL.	T 0.5	Highway	Safety	3	Wilmington Urban Area MPO	HS-2003K	Statewide Mobility	HSIP					2025	\$16,000		\$16,	000
NEW HANOVER	US 17-76 (OLEANDER DRIVE)	NCDOT	US 17-76 (OLEANDER DRIVE) AND SR 1421 (GREENVILLE LOOP ROAD) / GREENVILLE AVENUE IN WILMINGTON. REVISE TRAFFIC SIGNAL.	0.5	Highway	Safety	3	Wilmington Urban Area MPO	HS-2003L	Region B	HSIP					2025	\$84,000		\$84,	000
DUPLIN	US 117 (NORWOOD STREET)	NCDOT	US 117 (NORWOOD STREET) AND SR 1173 (SOUTHERLAND STREET) IN WALLACE. REVISE TRAFFIC SIGNAL.	0.5	Highway	Safety	3	Eastern Carolina RPO	HS-2003M	Region B	HSIP					2025	\$44,000		\$44,	000
DUPLIN	NC 24 BUSINESS (ROUTELEDGE ROAD)	NCDOT	NC 24 BUSINESS (ROUTELEDGE ROAD) AND NC 24 / NC 903 (SOUTH KENANSVILLE BYPASS). REVISE TRAFFIC SIGNAL AND PAVEMENT MARKINGS.	0.5	Highway	Safety	3	Eastern Carolina RPO	HS-2003N	Statewide Mobility	HSIP					2023	\$252,000		\$252,	000
BRUNSWICK	US 74/76	NCDOT	US 74/76 AT SR 1714 (ENTERPRISE DRIVE) AND US 74/76 AT SR 1494 (WOOD TREATMENT ROAD). INSTALL TRAFFIC SIGNALS.		Highway	Safety	3	Wilmington Urban Area MPO	HS-2003O	Statewide Mobility	HSIP					2026	\$533,000		\$533,	000
NEW HANOVER	US 117 (SHIPYARD BOULEVARD)	NCDOT	US 117 (SHIPYARD BOULEVARD) AT CONVERSE ROAD / LONGSTREET DRIVE IN WILMINGTON. UPGRADE TRAFFIC SIGNAL AND ADD PEDESTRIAN ACCOMMODATIONS.	0.5	Highway	Safety	3	Wilmington Urban Area MPO	HS-2003P	Statewide Mobility	HSIP					2026	\$271,000		\$271,	2000
NEW HANOVER	US 17 (DAWSON STREET)	NCDOT	US 17 (DAWSON STREET) AT US 421 (3RD STREET) IN WILMINGTON. UPGRADE TRAFFIC SIGNAL, UPGRADE PAVEMENT MARKINGS, AND ADD PEDESTRIAN ACCOMMODATIONS.	0.5	Highway	Safety	3	Wilmington Urban Area MPO	HS-2003Q	Region B	HSIP					2026	\$184,000		\$184,	000
NEW HANOVER	US 421	NCDOT	US 421 AT SR 1573 (DOW ROAD) IN CAROLINA BEACH. UPGRADE TRAFFIC SIGNAL.	0.5	Highway	Safety	3	Wilmington Urban Area MPO	HS-2003R	Region B	HSIP					2026	\$23,000		\$23,	000
NEW HANOVER	US 17 BUSINESS (MARKET STREET)	NCDOT	US 17 BUSINESS (MARKET STREET) AND SR 1272 (NEW CENTRE DRIVE). INSTALL CROSSWALKS.	0.5	Highway	Safety	3	Wilmington Urban Area MPO	HS-2003S	Region B	HSIP					2026	\$114,000		\$114,	000
NEW HANOVER	US 17 BUSINESS (MARKET STREET)	NCDOT	US 17 BUSINESS (MARKET STREET) AT SR 2219 (GREEN MEADOWS DRIVE) IN WILMINGTON. UPGRADE TRAFFIC SIGNAL.	0.5	Highway	Safety	3	Wilmington Urban Area MPO	HS-2003T	Statewide Mobility	HSIP					2026	\$32,000		\$32,	000
NEW HANOVER	SR 2048 (GORDON ROAD)	NCDOT	SR 2048 (GORDON ROAD) JUST WEST OF I-40. INSTALL SIX	X	Highway	Safety	3	Wilmington Urban Area MPO	HS-2003U	Division 3	HSIP					2023	\$37,000		\$37,	000 UNDER CONSTRUCTION.
NEW HANOVER	US 17/76 (OLEANDER DRIVE)	NCDOT	US 17/76 (OLEANDER DRIVE) AT SR 1209 (INDEPENDENCE BOULEVARD) IN WILMINGTON. UPGRADE TRAFFIC SIGNA WITH PEDESTRIAN ACCOMMODATIONS.		Highway	Safety	3	Wilmington Urban Area MPO	HS-2003V	Statewide Mobility	HSIP					2026	\$23,000		\$23,	000
BRUNSWICK	US 17	NCDOT	US 17 AT SR 1136 (RED BUG ROAD) AND US 17 AT SR 1345 (ROYAL OAK ROAD). INSTALL A REDUCED CONFLICT INTERSECTION.	0.5	Highway	Safety	3	Grand Strand Area Transportation Study	HS-2003W	Statewide Mobility	HSIP					2023	\$1,900,000		\$1,900,	000 UNDER CONSTRUCTION.
ONSLOW	NC 24	NCDOT	AT SR 1514 (PHILLIPS LOOP ROAD) IN SWANSBORO. INSTALL CROSSWALKS WITH PEDESTRIAN SIGNALS AND ADVANCE FLASHERS.	0.5	Highway	Safety	3	Jacksonville Urban Area MPO	HS-2003X	Statewide Mobility	HSIP					2026	\$202,000		\$202,	000
NEW HANOVER	US 117 / NC 132 (COLLEGE ROAD)	NCDOT	AT SR 2313 (WILSHIRE BOULEVARD) IN WILMINGTON. INSTALL PEDESTRIAN COUNTDOWN HEADS.	0.5	Highway	Safety	3	Wilmington Urban Area MPO	HS-2003Y	Statewide Mobility	HSIP					2026	\$63,000		\$63,	000
NEW HANOVER	US 17/76 (WOOSTER STREET)	NCDOT	AT SR 1217 (17TH STREET) IN WILMINGTON. REVISE TRAFFIC SIGNAL AND INSTALL PEDESTRIAN COUNTDOWN HEADS.	N 0.5	Highway	Safety	3	Wilmington Urban Area MPO	HS-2003Z	Region B	HSIP					2026	\$114,000		\$114,	
DUPLIN, ONSLOW, PENDER, SAMPSON, BRUNSWICK, NEW HANOVER	VARIOUS	NCDOT	SAFETY IMPROVEMENTS AT VARIOUS LOCATIONS IN DIVISION 3.		Highway	Safety	3	Cape Fear RPO, Eastern Carolina RPO, Mid-Carolina RPO, Wilmington Urban Area MPO, Down East RPO, Jacksonville Urban Area MPO, Grand Strand Area Transportation Study	HS-2403											PROGRAMMED FOR PRELIMINARY ENGINEERING ONLY. INDIVIDUAL PROJECTS AND FUNDING TO BE REQUESTED IN THE FUTURE AS NEEDED.
DUPLIN, ONSLOW, PENDER, SAMPSON, BRUNSWICK, NEW HANOVER	SR 1216 (16TH STREET); SR 1217 (17TH STREET)		QUEEN STREET AND CASTLE STREET INTERSECTIONS; QUEEN STREET INTERSECTION IN WILMINGTON. INSTALL CROSSWALKS AND OTHER PEDESTRIAN IMPROVEMENTS.		Highway	Safety	3		HS-2403A		HSIP					2024	\$403,000		\$403,	000

	COMMENT
(DF	DIVISION PURCHASE ORDER CONTRACT (DPOC). IN PROGRESS.
\$12,183,000 FU	UNDER CONSTRUCTION. BUILD NC BOND FUNDING: \$5,500,000 FOR CON PAYBACK 2021 - 2035 (FY 2021 / YRS 2&3 SALE).
IN	IN PROGRESS
\$5,005,000 US	RIGHT-OF-WAY IN PROGRESS. BG-DA FUNE USED FOR CONSTRUCTION OF MULTI-USE PATH EXTENSION FOR MONKEY JUNCTION PEDESTRIAN IMPROVEMENT PROJECT.
\$405,000	
\$405,000	
\$540,000	
\$42,000	
\$476,000 UN	UNDER CONSTRUCTION.
\$85,000 UN	UNDER CONSTRUCTION.
\$17,000 CO	COMPLETED.
\$57,000 CO	COMPLETED.
\$5,055,000 \$47,846,000 FO	UNDER CONSTRUCTION. BUILD NC BOND FUNDING: \$3,416,253 FOR PE, \$3,411,206. FOR ROW, \$4,631,935.65 FOR CON PAYBA 2020 - 2034 (FY 2019 / YR 1 SALE); \$518,4: FOR PE, \$19,782,317 FOR CON PAYBACK 2021 - 2035 (FY 2021 / YR 2&3 SALE).
\$375,575,000 PL	PLANNING/DESIGN IN PROGRESS.
	\$85,000 \$17,000 \$57,000 \$5,055,000 \$47,846,000

			BASIC PROJECT INFORMATION	N										FISC	CAL YEAR PROJECT PHA	ASE SCHEDULED TO	START				
COUNTY(S)	ROUTE/CITY	RESPONSIBLE AGENCY	DESCRIPTION	LENGTH (MILES)	MODE	FUNDING PROGRAM	DIVISION(S)	MPOs/RPOs	PROJECT ID	STI CATEGORY FUNDED	FUNDING SOURCE (SEE FUNDING SOURCES TAB FOR MORE INFO)	RIGHT-OF-WAY PROJECTED SCHEDULE	TOTAL REMAINING FUNDS NEEDED FOR RIGHT-OF-WAY	UTILITIES PROJECTED SCHEDULE	TOTAL REMAINING FUNDS NEEDED FOR UTILITIES	CONSTRUCTION PROJECTED SCHEDULE	TOTAL REMAINING FUNDS NEEDED FOR CONSTRUCTION	PROJECTED SCHEDULE FOR OTHER ACTIVITIES	TOTAL REMAINING FUNDS FOR OTHER ACTIVITIES	TOTAL REMAINING FUNDS NEEDED	COMMENT
PENDER, NEW HANOVER	US 17	NCDOT	US 17 BYPASS SOUTH OF HAMPSTEAD TO NC 210.	6.87	Highway	STI (Prioritization)	3	Wilmington Urban Area MPO	R-3300A	Region B	т	2025	\$10,000,000			2026	\$218,340,000			\$228,340,000	RIGHT-OF-WAY IN PROGRESS. BUILD NC BOND FUNDING: \$20,000,000 FOR CONSTRUCTION PAYBACK 2026 - 2040 (FY 2026 / YR 6 SALE).
PENDER	US 17	NCDOT	NC 210 TO US 17 NORTH OF HAMPSTEAD.	5.45	Highway	STI (Prioritization)	3	Wilmington Urban Area MPO	R-3300B	Region B	Т					2022	\$229,552,000			\$229,552,000	UNDER CONSTRUCTION. BUILD NC BOND FUNDING: \$55.8M FOR CON PAYBACK 2022 2036 (FY 2022 / YR 4 SALE).
BRUNSWICK	NC 211	NCDOT	SR 1500 (MIDWAY ROAD) TO NC 87. WIDEN TO FOUR	6.55	Highway	STI (Prioritization)	3	Cape Fear RPO	R-5021	Division 3	BGANY			2023	\$10,850,000	2022	\$239,876,000			\$250,726,000	UNDER CONSTRUCTION.
PENDER	NC 53	NCDOT	US 117 BUSINESS (WALKER STREET/WILMINGTON STREET). IMPROVE INTERSECTION.	0.5	Highway	STI (Prioritization)	3	Cape Fear RPO	R-5701	Region B	L, T	2025	\$90,000	2025	\$172,000	2027	\$1,450,000			\$1,712,000	
PENDER	NC 53	NCDOT	US 117 BYPASS TO SR 1509 (STAG PARK ROAD). WIDEN TO MULTI-LANES.	0.55	Highway	STI (Prioritization)	3	Cape Fear RPO	R-5850	Not Funded	BGLT5	NOT FUNDED	\$6,400,000	NOT FUNDED	\$2,700,000	NOT FUNDED	\$6,300,000	NOT FUNDED		\$15,400,000	
BRUNSWICK	US 17	NCDOT	NC 904. UPGRADE TO REDUCED CONFLICT INTERSECTION.	1	Highway	STI (Prioritization)	3	Grand Strand Area Transportation Study	R-5851	Not Funded	Т	NOT FUNDED	\$1,700,000	NOT FUNDED	\$340,000	NOT FUNDED	\$5,900,000	NOT FUNDED		\$7,940,000)
BRUNSWICK	US 17	NCDOT	US 17 BUSINESS SOUTH OF SHALLOTTE AND US 17 BUSINESS NORTH OF SHALLOTTE. CONVERT INTERSECTIONS TO REDUCED CONFLICT INTERSECTIONS.	. 1	Highway	STI (Prioritization)	3	Grand Strand Area Transportation Study	R-5857	Statewide Mobility	Т	2023	\$770,000	2023	\$325,000	2026	\$21,600,000			\$22,695,000	RIGHT-OF-WAY IN PROGRESS.
BRUNSWICK	I-74 (CAROLINA BAYS PARKWAY EXTENSION)	NCDOT	FROM SC STATE LINE TO US 17 AT NC 130. CONSTRUCT FREEWAY ON NEW LOCATION.		Highway	STI (Prioritization)	3	Cape Fear RPO, Grand Strand Area Transportation Study	R-5876	Not Funded	0	NOT FUNDED	\$128,600,000	NOT FUNDED	\$5,300,000	NOT FUNDED	\$232,800,000	NOT FUNDED		\$366,700,000	PROGRAMMED FOR PLANNING AND ENVIRONMENTAL STUDY ONLY.
PENDER	US 17	NCDOT	NC 210 (SURF CITY). INTERSECTION IMPROVEMENT AT US 17 AND NC 210 NEAR SURF CITY.	0.5	Highway	STI (Prioritization)	3	Cape Fear RPO	R-5877	Not Funded	NHP	NOT FUNDED	\$13,600,000	NOT FUNDED	\$1,400,000	NOT FUNDED	\$9,200,000	NOT FUNDED		\$24,200,000)
ONSLOW	NC 24 (WEST CORBETT AVENUE)	NCDOT	BELGRADE-SWANSBORO ROAD TO FRONT STREET. CONSTRUCT REDUCED CONFLICT INTERSECTIONS.	2.91	Highway	STI (Prioritization)	3	Jacksonville Urban Area MPO	R-5885	Not Funded	NHP	NOT FUNDED	\$15,304,000	NOT FUNDED	\$802,000	NOT FUNDED	\$28,699,000	NOT FUNDED		\$44,805,000	
ONSLOW	NC 24 (WEST CORBETT AVENUE)	NCDOT	REPLACE CULVERT EAST OF WEST SHORE DRIVE.		Highway	STI (Prioritization)	3	Jacksonville Urban Area MPO	R-5885A	Region B	NHP	2025	\$115,000	2025	\$84,000	2027	\$1,500,000			\$1,699,000)
PENDER	NC 210	NCDOT	SR 1560 (WATTS LANDING ROAD). CONSTRUCT ROUNDABOUT.	0.5	Highway	STI (Prioritization)	3	Cape Fear RPO	R-5899	Division 3	BGANY	2025	\$1,044,000	2025	\$117,000	2027	\$2,600,000			\$3,761,000	
PENDER	NC 50/NC 210	NCDOT	SR 1534 (BELT ROAD). CONSTRUCT ROUNDABOUT. SR 1112 (SUNSET HARBOR ROAD) TO NC 906 (MIDWAY	0.5	Highway	STI (Prioritization)	3	Cape Fear RPO	R-5900	Division 3	T	2025	\$5,000,000	2025	\$800,000	2028	\$1,300,000			\$7,100,000)
BRUNSWICK	NC 211	NCDOT	ROAD). WIDEN ROADWAY. JONES ROAD TO SR 1565 (SMALLWOOD ROAD). WIDEN	3.47	Highway	STI (Prioritization)	3	Cape Fear RPO	R-5947	Not Funded	Т	NOT FUNDED	\$7,300,000	NOT FUNDED	\$4,300,000	NOT FUNDED	\$45,700,000	NOT FUNDED		\$57,300,000)
ONSLOW	SR 1509 (QUEENS CREEK ROAD)	NCDOT	ROADWAY.	2.18	Highway	STI (Prioritization)	3	Jacksonville Urban Area MPO Goldsboro Urban Area MPO,	R-5948	Not Funded	T	NOT FUNDED	\$4,600,000	NOT FUNDED	\$10,300,000	NOT FUNDED	\$12,600,000	NOT FUNDED		\$27,500,000)
WAYNE, DUPLIN, SAMPSON	US 117 (FUTURE I-795)	NCDOT	I-40 TO I-795. UPGRADE ROADWAY TO INTERSTATE STANDARDS, PART ON NEW LOCATION.	24.3	Highway	STI (Prioritization)	3, 4	Eastern Carolina RPO, Mid-Carolina RPO	U-3125												
DUPLIN, SAMPSON	US 117 (FUTURE 1-795)	NCDOT	I-40 TO SR 1006 (WEST TRADE ROAD).	5.31	Highway	STI (Prioritization)	3	Eastern Carolina RPO, Mid-Carolina RPO	U-3125A	Not Funded	NHP	NOT FUNDED	\$7,183,000	NOT FUNDED	\$2,238,000	NOT FUNDED	\$103,500,000	NOT FUNDED		\$112,921,000	PROGRAMMED FOR PLANNING AND ENVIRONMENTAL STUDY ONLY.
WAYNE, DUPLIN	US 117 (FUTURE I-795)	NCDOT	SR 1006 (WEST TRADE STREET) TO NORTH OF SR 1135 (COUNTRY CLUB ROAD).	6.73	Highway	STI (Prioritization)	3, 4	Eastern Carolina RPO	U-3125B	Not Funded	NHP	NOT FUNDED	\$25,266,000	NOT FUNDED	\$10,475,000	NOT FUNDED	\$73,300,000	NOT FUNDED		\$109,041,000	PROGRAMMED FOR PLANNING AND ENVIRONMENTAL STUDY ONLY.
NEW HANOVER	SR 1175 (KERR AVENUE)	NCDOT	RANDALL PARKWAY TO US 74 (MARTIN LUTHER KING, JR. PARKWAY) IN WILMINGTON. WIDEN TO MULTI-LANES.	3.2	Highway	STI (Prioritization)	3	Wilmington Urban Area MPO	U-3338												
NEW HANOVER	SR 1175 (KERR AVENUE)	NCDOT	SR 1175 (KERR AVENUE) INTERCHANGE AT US 74 (MARTIN LUTHER KING, JR. PARKWAY).	1	Highway	STI (Prioritization)	3	Wilmington Urban Area MPO	U-3338C	Region B	BGANY					2028	\$26,800,000			\$26,800,000	RIGHT-OF-WAY IN PROGRESS.
ONSLOW	US 17	NCDOT	US 17 BUSINESS TO SR 1326 (DRUMMER KELLUM ROAD) IN JACKSONVILLE. ADD ADDITIONAL LANES AND	1.4	Highway	STI (Prioritization)	3	Jacksonville Urban Area MPO	U-4007												
ONSLOW	US 17	NCDOT	CONSTRUCT ROUTES ON NEW LOCATION. WESTERN BOULEVARD TO FAIRWAY DRIVE.	0	Highway	STI (Prioritization)	3	Jacksonville Urban Area MPO	U-4007C	Not Funded	NHP	NOT FUNDED	\$34,775,000	NOT FUNDED		NOT FUNDED	\$26,300,000			\$61,075,000)
ONSLOW	US 17	NCDOT	FAIRWAY DRIVE TO DRUMMER KELLUM ROAD. NC 53: FROM US 17 (MARINE BOULEVARD) TO SR 2716	0	Highway	STI (Prioritization)	3	Jacksonville Urban Area MPO	U-4007D	Not Funded Statewide	NHP	NOT FUNDED	\$32,345,000	NOT FUNDED		NOT FUNDED	\$16,600,000	NOT FUNDED		\$48,945,000)
ONSLOW	NC 53 SR 1209 (INDEPENDENCE	NCDOT	(EXCHANGE DRIVE). RANDALL PARKWAY TO US 74 (MARTIN LUTHER KING, JR.		Highway	STI (Prioritization)	3	Jacksonville Urban Area MPO	U-4007E	Mobility	ı	2028	\$8,099,000	2028	\$430,000	2030	\$10,300,000				COMBINED WITH U-5736 AND U-5508.
NEW HANOVER	BOULEVARD EXTENSION)	NCDOT	PARKWAY) IN WILMINGTON. MULTI-LANES ON NEW LOCATION.	1.81	Highway	STI (Prioritization)	3	Wilmington Urban Area MPO	U-4434	Division 3	BGANY	2027	\$88,701,000	2027	\$3,632,000	2031	\$128,601,000			\$220,934,000	UNDER CONSTRUCTION. BUILD NC BOND
NEW HANOVER	SR 1409 (MILITARY CUTOFF ROAD EXTENSION)	NCDOT	SR 1409 (MILITARY CUTOFF ROAD) TO US 17 (MARKET STREET) IN WILMINGTON. MULTI-LANES ON NEW LOCATION.	3.61	Highway	STI (Prioritization)	3	Wilmington Urban Area MPO	U-4751	Statewide Mobility	Т					2018	\$85,750,000	2021	\$14,850,000	\$100,600,000	FUNDING: \$11,536,407 FOR PE, \$28,080,28; FOR CON PAYBACK 2021 - 2035 (FY 2021 / YRS 2&3 SALE).
NEW HANOVER	LENDIRE ROAD	NCDOT	LENDIRE ROAD, WEST OF US 17 BUSINESS (MARKET STREET) TO US 17 BUSINESS (MARKET STREET)/SR 1403 (MIDDLE SOUND LOOP ROAD). REALIGN ROADWAY.	0.31	Highway	STI (Prioritization)	3	Wilmington Urban Area MPO	U-4751A	Statewide Mobility											UNDER CONSTRUCTION.
NEW HANOVER	US 17 BUSINESS (MARKET STREET)	NCDOT	COLONIAL DRIVE TO SR 1402 (PORTERS NECK ROAD). ACCESS MANAGEMENT IMPROVEMENTS.	8.6	Highway	STI (Prioritization)	3	Wilmington Urban Area MPO	U-4902												
NEW HANOVER	US 17 BUSINESS (MARKET STREET)	NCDOT	CSX RAILROAD TO CINEMA DRIVE; JACKSONVILLE STREET TO NORTH OF US 117/NC 132 (COLLEGE ROAD).	1.4	Highway	STI (Prioritization)	3	Wilmington Urban Area MPO	U-4902B	Not Funded	Т	NOT FUNDED	\$10,050,000	NOT FUNDED	\$2,900,000	NOT FUNDED	\$9,700,000	NOT FUNDED		\$22,650,000	
NEW HANOVER	US 17 BUSINESS (MARKET STREET)	NCDOT	NORTH OF US 117/NC 132 (COLLEGE ROAD) TO STATION ROAD.	2.19	Highway	STI (Prioritization)	3	Wilmington Urban Area MPO	U-4902C	Statewide Mobility	Т	2028	\$46,088,000	2028	\$10,811,000	2030	\$55,101,000			\$112,000,000	INCLUDES U-5880.
NEW HANOVER	US 17 BUSINESS (MARKET STREET)	NCDOT	SR 1403 (MIDDLE SOUND LOOP ROAD) TO SR 2290 (MENDEHNALL DRIVE)/ SR 2734 (MARSH OAKS DRIVE).	1.66	Highway	STI (Prioritization)	3	Wilmington Urban Area MPO	U-4902D	Statewide Mobility	Т					2019	\$27,609,000	2021	\$4,290,000	\$31,899,000	UNDER CONSTRUCTION. BUILD NC BOND FUNDING: \$3,333,437 FOR PE, \$9,936,773 FOR CON PAYBACK 2021 - 2035 (FY 2021 / YRS 2&3 SALE).
ONSLOW	NC 24 (LEJEUNE BOULEVARD)	NCDOT	NC 53 (WESTERN BOULEVARD) IN JACKSONVILLE. UPGRADE INTERSECTION AND DRAINAGE.	0.5	Highway	STI (Prioritization)	3	Jacksonville Urban Area MPO	U-5508	Statewide Mobility	BG50200	2028	\$799,000	2028	\$190,000	2030	\$2,700,000			\$3,689,000	COMBINE WITH U-5736 AND U-4007E.
NEW HANOVER	NC 132 (COLLEGE ROAD)	NCDOT	SR 1272 (NEW CENTRE DRIVE) TO US 421 (CAROLINA BEACH ROAD). ACCESS MANAGEMENT AND TRAVEL TIM IMPROVEMENTS.	1E 9.7	Highway	STI (Prioritization)	3	Wilmington Urban Area MPO	U-5702												
NEW HANOVER	NC 132 (COLLEGE ROAD)	NCDOT	IMPROVEMENTS. SR 1272 (NEW CENTRE DRIVE) TO US 117 (SHIPYARD BOULEVARD). ACCESS MANAGEMENT AND TRAVEL TIME IMPROVEMENTS.	2.64	Highway	STI (Prioritization)	3	Wilmington Urban Area MPO	U-5702A	Statewide Mobility	NHP	2029	\$56,100,000	2029	\$13,900,000	2031	\$24,500,000			\$94,500,000	PLANNING/DESIGN IN PROGRESS.
NEW HANOVER	<u> </u>		IIVII NO VEIVIEIVIS.																		

			BASIC PROJECT INFORMATION	N										FISC	CAL YEAR PROJECT PHA	ASE SCHEDULED TO S	START				
COUNTY(S)	ROUTE/CITY	RESPONSIBLE AGENCY	DESCRIPTION	LENGTH (MILES)	MODE	FUNDING PROGRAM	DIVISION(S)	MPOs/RPOs	PROJECT ID	STI CATEGORY FUNDED	FUNDING SOURCE (SEE FUNDING SOURCES TAB FOR MORE INFO)	RIGHT-OF-WAY PROJECTED SCHEDULE	TOTAL REMAINING FUNDS NEEDED FOR RIGHT-OF-WAY	UTILITIES PROJECTED SCHEDULE	TOTAL REMAINING FUNDS NEEDED FOR UTILITIES	CONSTRUCTION PROJECTED SCHEDULE	TOTAL REMAINING FUNDS NEEDED FOR CONSTRUCTION		NDS FOR OTHER I	OTAL REMAINING FUNDS NEEDED	COMMENT
NEW HANOVER	NC 132 (COLLEGE ROAD)	NCDOT	US 76 (OLEANDER DRIVE). INTERSECTION IMPROVEMENTS.	0.5	Highway	STI (Prioritization)	3	Wilmington Urban Area MPO	U-5704	Statewide Mobility	NHP	FUNDED FOR PRELIMINARY ENGINEERING ONLY	\$21,182,000	FUNDED FOR PRELIMINARY ENGINEERING ONLY	\$3,400,000	FUNDED FOR PRELIMINARY ENGINEERING ONLY	\$14,100,000			\$38,682,000	
NEW HANOVER	US 74 (EASTWOOD ROAD)	NCDOT	SR 1409 (MILITARY CUTOFF ROAD) INTERSECTION IN WILMINGTON. CONVERT AT-GRADE INTERSECTION TO AN INTERCHANGE.	1	Highway	STI (Prioritization)	3	Wilmington Urban Area MPO	U-5710	Statewide Mobility	NHP	2023	\$16,900,000	2023	\$4,000,000	2026	\$45,001,000			\$65,901,000	RIGHT-OF-WAY IN PROGRESS.
NEW HANOVER	NEW LOCATION	NCDOT	FROM SR 1409 (MILITARY CUTOFF ROAD) AT DRYSDALE DRIVE TO US 74 (EASTWOOD ROAD). ROADWAY ON NEW LOCATION.	0.3	Highway	STI (Prioritization)	3	Wilmington Urban Area MPO	U-5710A	Statewide Mobility	BGANY, T	2019	\$2,575,000			2022	\$8,200,000			\$10,775,000	UNDER CONSTRUCTION.
ONSLOW	NC 24	NCDOT	US 258 (RICHLANDS HIGHWAY) INTERSECTION. CONVERT AT-GRADE INTERSECTION TO INTERCHANGE.	T 1	Highway	STI (Prioritization)	3	Jacksonville Urban Area MPO	U-5716	Statewide Mobility	Т	2022	\$42,556,000	2028	\$2,900,000	2030	\$49,599,000			\$95,055,000	PROJECT BEING LET WITH U-5739.
ONSLOW	US 17 BUSINESS (MARINE BOULEVARD)	NCDOT	SR 1308 (BELL FORK ROAD) IN JACKSONVILLE. IMPROVE INTERSECTION.	0.5	Highway	STI (Prioritization)	3	Jacksonville Urban Area MPO	U-5728	Region B	BG50200, T	2024	\$590,000			2025	\$4,800,000	ı İ		\$5,390,000	RIGHT-OF-WAY IN PROGRESS.
NEW HANOVER	US 421 (CAROLINA BEACH ROAD)	NCDOT	US 421 (BURNETT AVENUE) TO US 117 (SHIPYARD BOULEVARD) IN WILMINGTON. UPGRADE ROADWAY.	1.6	Highway	STI (Prioritization)	3	Wilmington Urban Area MPO	U-5729												
NEW HANOVER	US 421	NCDOT	US 421 (BURNETT AVENUE) TO US 117 (SHIPYARD BOULEVARD) IN WILMINGTON. UPGRADE ROADWAY.	1.54	Highway	STI (Prioritization)	3	Wilmington Urban Area MPO	U-5729REG	Region B	T	2028	\$21,200,000	2028	\$6,560,000	2030	\$16,160,000			\$43,920,000	
NEW HANOVER	US 421	NCDOT	US 117 (SHIPYARD BOULEVARD). INTERSECTION IMPROVEMENTS.	0.5	Highway	STI (Prioritization)	3	Wilmington Urban Area MPO	U-5729SW	Statewide Mobility	Т	2028	\$5,300,000	2028	\$1,640,000	2030	\$4,040,000	ı İ		\$10,980,000	
NEW HANOVER	US 74	NCDOT	US 17/US 421 IN WILMINGTON. CONSTRUCT A FLY-OVER AND FREE FLOW RAMP AT INTERCHANGE.	1	Highway	STI (Prioritization)	3	Wilmington Urban Area MPO	U-5731	Statewide Mobility	BGLT5	2027	\$6,800,000	2027	\$540,000	2029	\$6,800,000			\$14,140,000	
PENDER	US 17	NCDOT	US 17 FROM SR 1582 (WASHINGTON ACRES ROAD) TO VISTA LANE. CONVERT TO REDUCED CONFLICT INTERSECTIONS.	5.51	Highway	STI (Prioritization)	3	Wilmington Urban Area MPO	U-5732	Region B	Т	FUNDED FOR PRELIMINARY ENGINEERING ONLY	\$19,536,000			FUNDED FOR PRELIMINARY ENGINEERING ONLY	\$35,900,000			\$55,436,000	
PENDER	DAN OWEN DRIVE EXTENSION	NCDOT	SR 1570 (FACTORY ROAD) TO DAN OWEN DRIVE.		Highway	STI (Prioritization)	3	Wilmington Urban Area MPO	U-5732A	Region B											COMPLETED.
NEW HANOVER	US 421 (SOUTH FRONT STREET)	NCDOT	US 17 BUSINESS/US 76/US 421 (CAPE FEAR MEMORIAL BRIDGE) TO US 421 (BURNETT BOULEVARD) IN WILMINGTON. WIDEN TO MULTI-LANES.	0.99	Highway	STI (Prioritization)	3	Wilmington Urban Area MPO	U-5734	Region B	BGANY	2025	\$14,800,000	2025	\$1,100,000	2027	\$15,700,000			\$31,600,000	
ONSLOW	US 17 (WILMINGTON HIGHWAY)	NCDOT	SR 1130 (OLD MAPLEHURST ROAD) IN JACKSONVILLE. CONSTRUCT INTERCHANGE AND ASSOCIATED IMPROVEMENTS TO MCAS NEW RIVER MAIN GATE.	1	Highway	STI (Prioritization)	3	Jacksonville Urban Area MPO	U-5735	Region B	Т	2027	\$28,864,000	2027	\$8,328,000	2031	\$52,699,000			\$89,891,000	
ONSLOW	US 17 (WILMINGTON HIGHWAY)	NCDOT	ROADWAY IMPROVEMENTS TO DOUGLAS GATE ENTRANCE.		Highway	STI (Prioritization)	3	Jacksonville Urban Area MPO	U-5735A	Exempt	0					2021	\$1,075,000			\$1,075,000	COMPLETED. OTHER FUNDS REPRESENT DEPARTMENT OF DEFENSE FUNDS.
ONSLOW	NC 53 (WESTERN BOULEVARD)	NCDOT	US 17 (MARINE BOULEVARD) TO NC 24 (LEJEUNE BOULEVARD) IN JACKSONVILLE. CONSTRUCT ACCESS MANAGEMENT IMPROVEMENTS.	2.55	Highway	STI (Prioritization)	3	Jacksonville Urban Area MPO	U-5736	Region B	BG50200	2028	\$10,501,000	2028	\$3,400,000	2030	\$45,800,000			\$59,701,000	COMBINED WITH U-4007E AND U-5508.
ONSLOW	US 258/NC 24 (RICHLANDS HIGHWAY)	NCDOT	SR 1212 (PONY FARM ROAD) TO SR 1213 (BLUE CREEK ROAD). CONSTRUCT REDUCED CONFLICT INTERSECTIONS.	2.16	Highway	STI (Prioritization)	3	Jacksonville Urban Area MPO	U-5739	Region B	Т	2028	\$3,500,000	2028	\$3,100,000	2030	\$27,699,000			\$34,299,000	PROJECT BEING LET WITH WITH U-5716.
ONSLOW	NC 24 (LEJEUNE BOULEVARD)	NCDOT	NC 24 BUSINESS (JOHNSON BOULEVARD) TO NC 172. CONSTRUCT ACCESS MANAGEMENT IMPROVEMENTS.	11.18	Highway	STI (Prioritization)	3	Jacksonville Urban Area MPO	U-5741	Region B	Т	FUNDED FOR PRELIMINARY ENGINEERING ONLY	\$7,368,000	FUNDED FOR PRELIMINARY ENGINEERING ONLY	\$3,664,000	FUNDED FOR PRELIMINARY ENGINEERING ONLY	\$49,601,000			\$60,633,000	PROJECT INCLUDES B-5650.
ONSLOW	SR 2715 (TRADE STREET)	NCDOT	NC 53 (WESTERN BOULEVARD) TO MCDANIEL DRIVE IN JACKSONVILLE. CONSTRUCT ROADWAY ON NEW LOCATION.	0.28	Highway	STI (Prioritization)	3	Jacksonville Urban Area MPO	U-5787	Division 3	T	2025	\$11,700,000	2025	\$1,500,000	2027	\$5,900,000			\$19,100,000	RIGHT-OF-WAY IN PROGRESS.
BRUNSWICK	US 17 BUSINESS (MAIN STREET)	NCDOT	WALL STREET/SHALLOTTE AVENUE. REALIGN INTERSECTION.	0.5	Highway	STI (Prioritization)	3	Grand Strand Area Transportation Study	U-5788	Division 3	Т					2021	\$1,964,000	ı İ		\$1,964,000	UNDER CONSTRUCTION.
ONSLOW	NC 53 (WESTERN BOULEVARD)	NCDOT	SR 2714 (JACKSONVILLE PARKWAY). IMPROVE INTERSECTION.	0.5	Highway	STI (Prioritization)	3	Jacksonville Urban Area MPO	U-5789	Region B	Т					2025	\$4,551,000			\$4,551,000	RIGHT-OF-WAY IN PROGRESS.
NEW HANOVER	US 421 (CAROLINA BEACH ROAD)	NCDOT	NC 132 (SOUTH COLLEGE ROAD) TO SANDERS ROAD IN WILMINGTON. WIDEN EXISTING ROADWAY AND CONSTRUCT FLYOVERS AT US 421 AND NC 132.	1.03	Highway	STI (Prioritization)	3	Wilmington Urban Area MPO	U-5790	Division 3	Т	2027	\$6,064,000	2027	\$6,428,000	2029	\$20,499,000			\$32,991,000	
ONSLOW	SR 2714 (JACKSONVILLE PARKWAY EXTENSION)	NCDOT	NC 53 (WESTERN BOULEVARD) TO US 17 (NEW BERN HIGHWAY). WIDEN TO MULTI-LANES, PART ON NEW LOCATION.	3.83	Highway	STI (Prioritization)	3	Jacksonville Urban Area MPO	U-5791	Division 3											
ONSLOW	SR 2714	NCDOT	NC 53 (WESTERN BOULEVARD) TO SR 1324 (RAMSEY ROAD).	1.55	Highway	STI (Prioritization)	3	Jacksonville Urban Area MPO	U-5791A	Division 3	Т	2027	\$16,300,000	2027	\$850,000	2029	\$62,670,000			\$79,820,000	PLANNING/DESIGN IN PROGRESS. BUILD NC BOND FUNDING: \$10,000,000 FOR CONSTRUCTION PAYBACK 2028 - 2042 (FY 2028 / YR 8 SALE).
ONSLOW	SR 2714	NCDOT	SR 1324 (RAMSEY ROAD) TO US 17 (NEW BERN HIGHWAY).		Highway	STI (Prioritization)	3	Jacksonville Urban Area MPO	U-5791B	Not Funded	Т	NOT FUNDED	\$7,900,000	NOT FUNDED	\$4,100,000	NOT FUNDED	\$22,600,000	NOT FUNDED		\$34,600,000	
NEW HANOVER	US 117 / NC 132 (COLLEGE ROAD)	NCDOT	US 17 BUSINESS (MARKET STREET) TO SR 2048 (GORDON ROAD). UPGRADE ROADWAY.	1.9	Highway	STI (Prioritization)	3	Wilmington Urban Area MPO	U-5792	Division 3	BGANY	2025	\$22,800,000	2025	\$3,200,000	2027	\$109,600,000			\$135,600,000	
ONSLOW	SR 1308 (GUM BRANCH ROAD)	NCDOT	SR 1322 (SUMMERSILL SCHOOL ROAD) TO SR 1390 (COUNTRY CLUB BOULEVARD). UPGRADE TO REDUCED CONFLICT INTERSECTIONS.	3.8	Highway	STI (Prioritization)	3	Jacksonville Urban Area MPO	U-5793												
ONSLOW	SR 1308 (GUM BRANCH ROAD)	NCDOT	SR 1322 (SUMMERSILL SCHOOL ROAD) TO SR 1324 (RAMSEY ROAD).	0.68	Highway	STI (Prioritization)	3	Jacksonville Urban Area MPO	U-5793A	Division 3	Т	FUNDED FOR PRELIMINARY ENGINEERING ONLY	\$6,200,000	FUNDED FOR PRELIMINARY ENGINEERING ONLY	\$1,600,000	FUNDED FOR PRELIMINARY ENGINEERING ONLY	\$9,199,000			\$16,999,000	
ONSLOW	SR 1308 (GUM BRANCH ROAD)	NCDOT	SR 1324 (RAMSEY ROAD) TO SR 1390 (COUNTRY CLUB BOULEVARD).	3.1	Highway	STI (Prioritization)	3	Jacksonville Urban Area MPO	U-5793B	Division 3	Т	FUNDED FOR PRELIMINARY ENGINEERING ONLY	\$15,600,000	FUNDED FOR PRELIMINARY ENGINEERING ONLY	\$7,100,000	FUNDED FOR PRELIMINARY ENGINEERING ONLY	\$40,100,000			\$62,800,000	
BRUNSWICK	US 17 (SHALLOTTE BYPASS)	NCDOT	SR 1357 (SMITH AVENUE). UPGRADE INTERSECTION TO INTERCHANGE.	1	Highway	STI (Prioritization)	3	Grand Strand Area Transportation Study	U-5862	Region B	Т	2028	\$8,500,000	2028	\$3,500,000	2030	\$32,401,000			\$44,401,000	
NEW HANOVER	NC 133 (CASTLE HAYNE ROAD)	NCDOT	I-140/US 17 (WILMINGTON BYPASS) TO SR 1310 (DIVISION DRIVE) IN WILMINGTON. WIDEN TO MULTI- LANES.	3.66	Highway	STI (Prioritization)	3	Wilmington Urban Area MPO	U-5863	Not Funded	Ŧ	NOT FUNDED	\$4,800,000	NOT FUNDED	\$3,800,000	NOT FUNDED	\$26,800,000	NOT FUNDED		\$35,400,000	

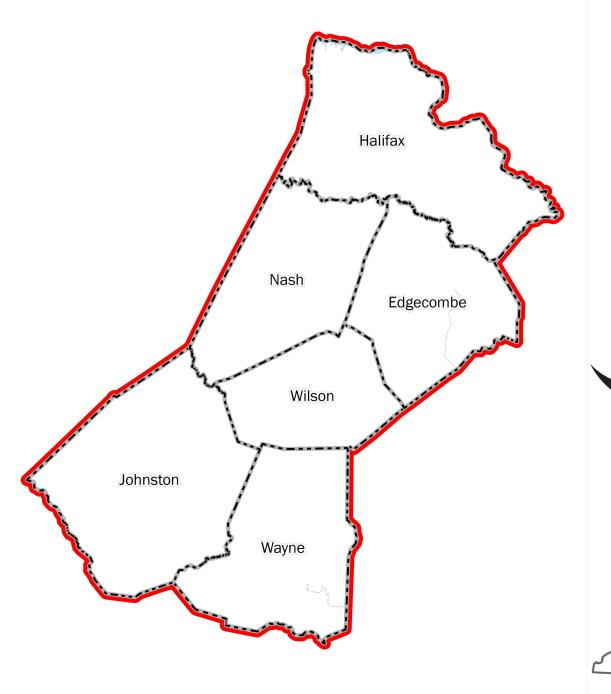
			BASIC PROJECT INFORMATION	l										FISC	CAL YEAR PROJECT PH	ASE SCHEDULED TO S	TART				
COUNTY(S)	ROUTE/CITY	RESPONSIBLE AGENCY	DESCRIPTION	LENGTH (MILES)	MODE	FUNDING PROGRAM	DIVISION(S)	MPOs/RPOs	PROJECT ID	STI CATEGORY FUNDED	FUNDING SOURCE (SEE FUNDING SOURCES TAB FOR MORE INFO)	RIGHT-OF-WAY PROJECTED SCHEDULE	TOTAL REMAINING FUNDS NEEDED FOR RIGHT-OF-WAY	UTILITIES PROJECTED SCHEDULE	TOTAL REMAINING FUNDS NEEDED FOR UTILITIES	CONSTRUCTION PROJECTED SCHEDULE	TOTAL REMAINING FUNDS NEEDED FOR CONSTRUCTION	PROJECTED SCHEDULE FOR OTHER ACTIVITIES	TOTAL REMAINING FUNDS FOR OTHER ACTIVITIES	TOTAL REMAINING FUNDS NEEDED	COMMENT
ONSLOW	COMMERCE DRIVE EXTENSION	NCDOT	COMMERCE DRIVE TO SR 1406 (PINEY GREEN ROAD). CONSTRUCT ROADWAY ON NEW LOCATION.	0.24	Highway	STI (Prioritization)	3	Jacksonville Urban Area MPO	U-5878	Division 3	T					2022	\$3,417,000			\$3,417,000	UNDER CONSTRUCTION.
NEW HANOVER	US 117 / NC 132 (COLLEGE ROAD)	NCDOT	SOUTH OF SR 1272 (NEW CENTRE DRIVE) TO US 17 BUSINESS (MARKET STREET). UPGRADE ROADWAY.	2.88	Highway	STI (Prioritization)	3	Wilmington Urban Area MPO	U-5881	Statewide Mobility	Т	FUNDED FOR PRELIMINARY ENGINEERING ONLY	\$179,000	FUNDED FOR PRELIMINARY ENGINEERING ONLY	\$180,000 Y	FUNDED FOR PRELIMINARY ENGINEERING ONLY	\$39,099,000			\$39,458,000	
onslow	SR 1336 (HENDERSON ROAD)	NCDOT	SR 1308 (GUM BRANCH ROAD) TO NC 53 (WESTERN BOULEVARD). UPGRADE TO REDUCED CONFLICT INTERSECTIONS.	1.13	Highway	STI (Prioritization)	3	Jacksonville Urban Area MPO	U-5903	Division 3	Т	2028	\$7,400,000	2028	\$4,400,000	2030	\$43,600,000			\$55,400,000	
BRUNSWICK	NC 133	NCDOT	US 17/US 74/US 76 TO SR 1554 (OLD RIVER ROAD). MODERNIZE ROADWAY.	0.48	Highway	STI (Prioritization)	3	Wilmington Urban Area MPO	U-5914	Division 3	T					2023	\$2,428,000			\$2,428,000	UNDER CONSTRUCTION.
BRUNSWICK	US 17	NCDOT	NC 211. CONVERT INTERSECTION TO INTERCHANGE.	1	Highway	STI (Prioritization)	3	Cape Fear RPO, Grand Strand Area Transportation Study	U-5932	Statewide Mobility	Т	FUNDED FOR PRELIMINARY ENGINEERING ONLY	\$41,400,000	FUNDED FOR PRELIMINARY ENGINEERING ONLY	\$2,300,000	FUNDED FOR PRELIMINARY ENGINEERING ONLY	\$43,000,000			\$86,700,000	
ONSLOW	NC 210	NCDOT	US 17 TO SOUTH OF SR 1518 (OLD FOLKSTONE ROAD). WIDEN TO MULTI-LANES.	5.76	Highway	STI (Prioritization)	3	Jacksonville Urban Area MPO	U-5949	Region B	Т	2028	\$28,664,000	2028	\$20,100,000	2032	\$76,701,000			\$125,465,000	
ONSLOW	US 17 BUSINESS (MARINE BOULEVARD)	NCDOT	SR 1336 (HENDERSON DRIVE). IMPROVE INTERSECTION.	0.5	Highway	STI (Prioritization)	3	Jacksonville Urban Area MPO	U-5950	Region B	BG50200	2025	\$90,000	2025	\$200,000	2027	\$1,300,000			\$1,590,000	
ONSLOW	US 17	NCDOT	US 17 BUSINESS (MARINE BOULEVARD). UPGRADE AT- GRADE INTERSECTION TO PARTIAL INTERCHANGE.	1	Highway	STI (Prioritization)	3	Jacksonville Urban Area MPO	U-5951	Region B	BG50200	2026	\$630,000	2026	\$70,000	2028	\$18,299,000			\$18,999,000	
NEW HANOVER	NC 133 (CASTLE HAYNE ROAD)	NCDOT	NORTH 23RD STREET. CONSTRUCT ROUNDABOUT. NC 172 (SNEADS FERRY ROAD/SR 1518 (OLD FOLKSTONE	1	Highway	STI (Prioritization)	3	Wilmington Urban Area MPO	U-5954	Region B	BGLT5	2025	\$721,000	2025	\$600,000	2027	\$5,200,000			\$6,521,000	
ONSLOW	US 17	NCDOT	ROAD). INSTALL SUPER-STREET WITH INTERSECTION IMPROVEMENTS. SR 1308 (GUM BRANCH ROAD) TO US 17 (MARINE	0.5	Highway	STI (Prioritization)	3	Jacksonville Urban Area MPO	U-6065	Statewide Mobility	BGLT5, HSIP	2025	\$1,000,000	2025	\$1,178,000	2028	\$8,700,000			\$10,878,000	
ONSLOW	NC 53 (WESTERN BOULEVARD)	NCDOT	BOULEVARD). UPGRADE TO REDUCED CONFLICT INTERSECTIONS. SR 1403 (COUNTRY CLUB ROAD/HARGETT STREET).	3.39	Highway	STI (Prioritization)	3	Jacksonville Urban Area MPO	U-6081	Not Funded	Т	NOT FUNDED	\$2,400,000		\$1,000,000		\$50,800,000	NOT FUNDED		\$54,200,000	
ONSLOW	SR 1308 (BELL FORK ROAD)	NCDOT	IMPROVE INTERSECTION.	1	Highway	STI (Prioritization)	3	Jacksonville Urban Area MPO	U-6082	Division 3	BG50200	2025	\$1,300,000	2025	\$900,000	2028	\$4,300,000			\$6,500,000	
BRUNSWICK	US 17 (SHALLOTTE BYPASS)	NCDOT	US 17 BUSINESS SOUTH (MAIN STREET). UPGRADE EXISTING AT GRADE INTERSECTION TO INTERCHANGE.	2	Highway	STI (Prioritization)	3	Grand Strand Area Transportation Study	U-6104	Not Funded	NHP	NOT FUNDED	\$4,233,000	NOT FUNDED	\$300,000	NOT FUNDED	\$19,200,000	NOT FUNDED		\$23,733,000	
ONSLOW	US 17	NCDOT	MCDANIEL DRIVE / WORKSHOP LANE. UPGRADE INTERSECTION.	0.5	Highway	STI (Prioritization)	3	Jacksonville Urban Area MPO	U-6107	Statewide Mobility	NHP	FUNDED FOR PRELIMINARY ENGINEERING ONLY	\$1,600,000	FUNDED FOR PRELIMINARY ENGINEERING ONLY	\$460,000	FUNDED FOR PRELIMINARY ENGINEERING ONLY	\$3,900,000			\$5,960,000	
SAMPSON	NC 24 (SOUTHWEST BOULEVARD/MLK JR BOULEVARD)	NCDOT	BUTLER ROAD/TRAM ROAD. IMPROVE INTERSECTION.	0.5	Highway	STI (Prioritization)	3	Mid-Carolina RPO	U-6126	Not Funded	NHP	NOT FUNDED	\$302,000	NOT FUNDED	\$126,000	NOT FUNDED	\$2,500,000	NOT FUNDED		\$2,928,000	
NEW HANOVER	US 76 (OLEANDER DRIVE)	NCDOT	GREENVILLE LOOP ROAD AND GREENVILLE AVENUE. UPGRADE INTERSECTION.	0.5	Highway	STI (Prioritization)	3	Wilmington Urban Area MPO	U-6128	Region B	BGANY	2027	\$3,700,000	2027	\$600,000	2029	\$3,600,000			\$7,900,000	
ONSLOW	US 258/NC 24 (RICHLANDS HIGHWAY)	NCDOT	SR 1329 (RHODESTOWN FIRE DEPARTMENT ROAD). IMPROVE INTERSECTION.	0.5	Highway	STI (Prioritization)	3	Jacksonville Urban Area MPO	U-6148	Not Funded	NHP	NOT FUNDED	\$329,000		\$140,000	NOT FUNDED	\$750,000	NOT FUNDED		\$1,219,000	
NEW HANOVER ONSLOW	WILMINGTON SR 1308 (GUM BRANCH ROAD)	NCDOT NCDOT	WILMINGTON CITYWIDE SIGNAL SYSTEM. WILLIAMSBURG PARKWAY TO INDIAN DRIVE. UPGRADE	39.2 0.86	Highway Highway	STI (Prioritization) STI (Prioritization)	3	Wilmington Urban Area MPO Jacksonville Urban Area MPO	U-6199 U-6200	Division 3 Not Funded	T T	2028 NOT FUNDED	\$100,000 \$3,500,000		\$950,000 \$1,600,000	2030 NOT FUNDED	\$15,361,000 \$9,700,000	NOT FUNDED		\$16,411,000 \$14,800,000	
NEW HANOVER	SR 1175 (KERR AVENUE)	NCDOT	TO REDUCED CONFLICT INTERSECTIONS. SR 1411 (WRIGHTSVILLE AVENUE) TO US 76 (OLEANDER DRIVE). CONSTRUCT ROADWAY ON NEW LOCATION.	0.3	Highway	STI (Prioritization)	3	Wilmington Urban Area MPO	U-6201	Division 3	т	2028	\$4,200,000		\$400,000	2030	\$4,498,000	NOTTONDED		\$9,098,000	
NEW HANOVER	SR 2048 (GORDON ROAD)	NCDOT	US 17 (MARKET STREET) TO I-40. WIDEN TO FOUR LANES.	. 2.49	Highway	STI (Prioritization)	3	Wilmington Urban Area MPO	U-6202	Division 3	Т	2022	\$17,835,000	2024	\$5,251,000	2025	\$38,801,000			\$61,887,000	RIGHT-OF-WAY IN PROGRESS. BUILD NC BOND FUNDING: \$5,000,000 FOR RIGHT-OF- WAY PAYBACK 2022 - 2036 (FY 2022 / YR 4 SALE).
SAMPSON	NC 24	NCDOT	SR 1404 (DOWDY ROAD) TO SR 1303 (MITCHELL LOOP ROAD).	6.12	Highway	Transition	3	Mid-Carolina RPO	R-2303C	Pre-STI (Transition)											COMPLETED.
SAMPSON	NC 24	NCDOT	SR 1303 (MITCHELL LOOP ROAD) TO US 421/US 701/SR 1296 (SUNSET AVENUE).	6.9	Highway	Transition	3	Mid-Carolina RPO	R-2303D	Pre-STI (Transition)											COMPLETED.
ONSLOW, JONES	US 17	NCDOT	SOUTH OF BELGRADE TO NORTH OF MAYSVILLE.	4.36	Highway	Transition	2, 3	Jacksonville Urban Area MPO, Down East RPO	R-2514B	Pre-STI (Transition)											COMPLETED.
BRUNSWICK	I-140/US 17 WILMINGTON BYPASS	NCDOT	US 74/US 76 EAST OF MALMO IN BRUNSWICK COUNTY TO SR 1430 (CEDAR HILL ROAD).	7.6	Highway	Transition	3	Wilmington Urban Area MPO	R-2633BA	Pre-STI (Transition)	NHP					2014	\$30,750,000			\$30,750,000	COMPLETED. GARVEE BOND FUNDING: \$50M FOR CONSTRUCTION, PAYBACK 2014 - 2025.
NEW HANOVER	SR 1175 (KERR AVENUE)	NCDOT	RANDALL PARKWAY TO US 74 (MARTIN LUTHER KING, JR. PARKWAY).	1.49	Highway	Transition	3	Wilmington Urban Area MPO	U-3338B	Pre-STI (Transition)											COMPLETED.
ONSLOW	SR 1308 (GUM BRANCH ROAD)	NCDOT	WEST OF SR 1313 (MILLS FIELDS ROAD) TO EAST OF SR 1324 (RAMSEY ROAD) IN JACKSONVILLE. MODERNIZE ROADWAY, PROVIDE PAVED SHOULDERS, AND INTERSECTION IMPROVEMENTS.	7.42	Highway	Transition	3	Jacksonville Urban Area MPO	U-4906	Pre-STI (Transition)	BGANY					2021	\$15,953,000			\$15,953,000	UNDER CONSTRUCTION.
ONSLOW	NC 53 (WESTERN BOULEVARD)	NCDOT	NC 53 (WESTERN BOULEVARD) AT SR 1336 (HENDERSON DRIVE). INTERSECTION IMPROVEMENTS.	0.5	Highway	Transition	3	Jacksonville Urban Area MPO	W-5203U	Region B	HSIP, S(M)			2023	\$61,000	2023	\$2,363,000			\$2,424,000	UNDER CONSTRUCTION.
ONSLOW	JACKSONVILLE TRANSIT	JACKSONVILLE TRANSIT	EXPANSION BUS - FIXED ROUTE	Т	Public ransportation (Transit)	Capital (Non-STI)	3	Jacksonville Urban Area MPO	TA-4943	Public Transit	5307, L, S							2020	\$1,587,000	\$1,587,000	
ONSLOW	JACKSONVILLE TRANSIT	JACKSONVILLE TRANSIT	REPLACEMENT BUS - FIXED ROUTE	Т	Public ransportation (Transit)	Capital (Non-STI)	3	Jacksonville Urban Area MPO	TA-4944	Public Transit	5307, L							2020	\$2,516,000	\$2,516,000	
NEW HANOVER	TRANSPORTATION AUTHORITY CAPE FEAR PUBLIC	FEAR PUBLIC	REPLACEMENT LTV	T	Public ransportation (Transit)	Capital (Non-STI)	3	Wilmington Urban Area MPO	TA-5221	Public Transit	5307, L, S							2020	\$365,000	\$365,000	FUNDS AUTHORIZED IN PROGRESS
NEW HANOVER	TRANSPORTATION AUTHORITY CAPE FEAR PUBLIC	FEAR PUBLIC	REPLACEMENT LTV	Т	Public ransportation (Transit)	Capital (Non-STI)	3	Wilmington Urban Area MPO	TA-5222	Public Transit	5309, 5339, L, S							2020	\$1,301,000	\$1,301,000	FUNDS AUTHORIZED IN PROGRESS
NEW HANOVER	TRANSPORTATION AUTHORITY CAPE FEAR PUBLIC	TRANSPORTATION AUTHORITY CAPE FEAR PUBLIC		T	Public ransportation (Transit)	Capital (Non-STI)	3	Wilmington Urban Area MPO	TA-5223	Public Transit	5339, L, S							2020	\$3,234,000	\$3,234,000	

May 2024 3-10

			BASIC PROJECT INFORMATION	ı									FISC	CAL YEAR PROJECT PH	ASE SCHEDULED TO S	TART				
COUNTY(S)	ROUTE/CITY	RESPONSIBLE AGENCY	DESCRIPTION	LENGTH MODE (MILES)	FUNDING PROGRAM	DIVISION(S)	MPOs/RPOs	PROJECT ID	STI CATEGORY FUNDED	FUNDING SOURCE (SEE FUNDING SOURCES TAB FOR MORE INFO)	RIGHT-OF-WAY PROJECTED SCHEDULE	TOTAL REMAINING FUNDS NEEDED FOR RIGHT-OF-WAY	UTILITIES PROJECTED SCHEDULE	TOTAL REMAINING FUNDS NEEDED FOR UTILITIES	CONSTRUCTION PROJECTED SCHEDULE	TOTAL REMAINING FUNDS NEEDED FOR CONSTRUCTION	PROJECTED SCHEDULE FOR OTHER ACTIVITIES	TOTAL REMAINING FUNDS FOR OTHER ACTIVITIES	TOTAL REMAINING FUNDS NEEDED	COMMENT
NEW HANOVER	TRANSPORTATION AUTHORITY CAPE FEAR PUBLIC	TRANSPORTATION AUTHORITY CAPE FEAR PUBLIC	REPLACEMENT TROLLEY	Public Transportation (Transit)	Capital (Non-STI)	3	Wilmington Urban Area MPO	TA-5224	Public Transit	5339							2020	\$700,000	\$700,000	
NEW HANOVER	CAPE FEAR PUBLIC TRANSPORTATION AUTHORITY (WAVE)	CAPE FEAR PUBLIC TRANSPORTATION AUTHORITY (WAVE)	PASSANGER AMENITY UPGRADES (INSTALLATION OF TRANSIT SHELTERS AND BENCHES) STBGP- \$339,000. TRANSIT AUTHORITY WILL INSTALL SHELTERS, LIGHTING AND LANDING PLATFORMS ALONG EXISTING ROUTES.	Public Transportation (Transit)	Capital (Non-STI)	3	Wilmington Urban Area MPO	TC-0027	Public Transit	5309, BGDA, L							2023	\$518,000	\$518,000	
WILSON, LEE, ROWAN, BRUNSWICK, NEW HANOVER, PENDER, JOHNSTON, ALAMANCE, ROCKINGHAM, MCDOWELL, MONTGOMERY, EGGECOMBE, FRANKLIN, GRANVILLE, NASH, RANDOLPH, VANCE, WARREN	INTEGRATED MOBILITY DIVISION		THE PROJECT WILL EXPAND ON-DEMAND TRANSIT SERVICES FOR UP TO 11 RURAL COMMUNITIES ACROSS NORTH CAROLINA. THIS PROJECT WILL EMPLOY TWO PRIMARY ON-DEMAND SERVICE MODELS: SOFTWARE AS A SERVICE (SAAS) AND TURNKEY, ALSO REFERRED TO AS TRANSPORTATION AS A SERVICE (TAAS).	Public Transportation (Transit)	Capital (Non-STI)	3, 4, 5, 7, 8, 9, 13	Wilmington Urban Area MPO, Upper Coastal Plain RPO, Piedmont Triad RPO, Greensboro Urban Area MPO, Winston-Salem Urban Area MPO, Kerr-Tar RPO, Foothills RPO	TC-0031	Public Transit	L, RTAP, S							2024	\$25,000	\$25,000	
ONSLOW	JACKSONVILLE TRANSIT	JACKSONVILLE TRANSIT	CONSTRUCT AN URBAN FIXED-ROUTE SATELLITE TRANSFER FACILITY FOR JACKSONVILLE TRANSIT TO INCLUDE PUBLIC PARKING, SHELTERS, RESTROOMS AND PESSENGER TERMINAL	Public Transportation (Transit)	Capital (Non-STI)	3	Jacksonville Urban Area MPO	TL-0001	Public Transit	5307					2020	\$1,000,000			\$1,000,000	NEW PROJECT DEVELOPED FOR FEDERAL FUNDING AWARD.
ONSLOW	JACKSONVILLE TRANSIT	JACKSONVILLE TRANSIT	CONSTRUCT PEDESTRIAN ACCESS AND SAFETY IMPROVEMENTS FOR JACKSONVILLE TRANSIT WITHIN 1/2 MILE OF HIGH VOLUME URBAN FIXED ROUTE BUS STOPS. IMPROVEMENTS WILL INCLUDE NEW SIDE WALK CONNECTIONS, ADA RETROFIT OF EXISTING SIDE WALKS AND CONSTRUCTION OF HIGH VISIBILITY CROSSWALKS AT KEY ROADWAY INTERSECTIONS.	Public Transportation (Transit)	Capital (Non-STI)	3	Jacksonville Urban Area MPO	TL-0002	Public Transit	5307					2020	\$900,000			\$900,000	NEW PROJECT DEVELOPED FOR FEDERAL FUNDING AWARD.
NEW HANOVER	CAPE FEAR PUBLIC TRANSPORTATION AUTHORITY		PLANNING ASSISTANCE - SHORT RANGE DEVELOPMENT	Public Transportation	Capital (Non-STI)	3	Wilmington Urban Area MPO	TP-5110	Public Transit	5307, L, S							2023	\$190,000	\$190,000	FUNDS AUTHORIZED IN PROGRESS
NEW HANOVER	CAPE FEAR PUBLIC TRANSPORTATION AUTHORITY	AUTHORITY CAPE FEAR PUBLIC TRANSPORTATION AUTHORITY	MOBILITY MANAGER PROVIDES OVERSIGHT AND MANAGEMENT OF SECTION 5310 FUNDS AND ADMINISTERS THE PROGRAMS AND PROJECTS SUPPORTED BY THESE FUNDS.	(Transit) Public Transportation (Transit)	Capital (Non-STI)	3	Wilmington Urban Area MPO	TQ-8019	Public Transit	5310, L							2023	\$371,000	\$371,000	FUNDS AUTHORIZED IN PROGRESS
NEW HANOVER	CAPE FEAR PUBLIC TRANSPORTATION AUTHORITY		PROJECTS FUHFILLS THE ALLOCATION FOR NON- TRADITIONAL TRANSPORTATION PROJECTS AS DEFINED IN THE GRANT. THE PROJECT SUPPORTS THE COMMUNIT' GRANT OFFERING TO NON-PROFITS AND GOVERNMENTAL ORGANIZAIONS TO REMOVE TRANSPORTATION BARRIERS AND CONNECT ELDERS AND INDIVIDUALS WITH DISABILITIES TO NEEDED RESOURCES.	Transportation (Transit)	Capital (Non-STI)	3	Wilmington Urban Area MPO	TQ-9001	Public Transit	5310, L							2022	\$568,000	\$568,000	
NEW HANOVER	CAPE FEAR PUBLIC TRANSPORTATION AUTHORITY	CAPE FEAR PUBLIC TRANSPORTATION AUTHORITY	SAFETY & SECURITY - MIN. 1% SET ASIDE	Public Transportation (Transit)	Capital (Non-STI)	3	Wilmington Urban Area MPO	TS-5103	Public Transit	5307, L							2020	\$96,000	\$96,000	FUNDS AUTHORIZED IN PROGRESS
ONSLOW	JACKSONVILLE TRANSIT	JACKSONVILLE TRANSIT	SAFETY & SECURITY - MIN. 1% SET ASIDE	Public Transportation (Transit)	Capital (Non-STI)	3	Jacksonville Urban Area MPO	TS-5114	Public Transit	5307							2020	\$116,000	\$116,000	FUNDS AUTHORIZED IN PROGRESS
ONSLOW	JACKSONVILLE TRANSIT	JACKSONVILLE TRANSIT	TECHNOLOGY - VEHICLE TRACKING, FARE COLLECTION, PASSENGER INFORMATION, DATA COMMUNICATIONS, TRAFFIC SIGNAL PRIORITY	Public Transportation (Transit)	Capital (Non-STI)	3	Jacksonville Urban Area MPO	TT-4907	Public Transit	5307, L							2020	\$1,140,000	\$1,140,000	
NEW HANOVER	CAPE FEAR PUBLIC TRANSPORTATION AUTHORITY	CAPE FEAR PUBLIC TRANSPORTATION AUTHORITY	ADA	Public Transportation	Locally Selected	3	Wilmington Urban Area MPO	TA-6700	Division 3	BGDA, L					2020	\$180,000			\$180,000	
NEW HANOVER	CAPE FEAR PUBLIC TRANSPORTATION AUTHORITY	CAPE FEAR PUBLIC	PREVENTIVE MAINTENANCE	(Transit) Public Transportation (Transit)	Locally Selected	3	Wilmington Urban Area MPO	TG-6784	Division 3	BGDA, L					2020	\$420,000			\$420,000	
NEW HANOVER	CAPE FEAR PUBLIC TRANSPORTATION AUTHORITY - WAVE T	TRANSPORTATION	CAPITAL IMPROVEMENT PROJECT TO SECURE AUTOMATIC PASSENGER COUNTRE (APC) TECHNOLOGY FOR THE PURPOSE OF COLLECTING STOP LEVEL BOARDINGS AND ALIGHTINGS FOR FIXED ROUTE PUBLIC TRANSPORTATION SERVICES.	Public Transportation	Locally Selected	3	Wilmington Urban Area MPO	TL-0017	Division 3	BGDA, L							2022	\$200,000	\$200,000	
NEW HANOVER	CAPE FEAR PUBLIC TRANSPORTATION AUTHORITY	CAPE FEAR PUBLIC TRANSPORTATION AUTHORITY	OPERATING ASSISTANCE	Public Transportation (Transit)	Miscellaneous/Other	3	Wilmington Urban Area MPO	TO-4751	Public Transit	5307, L, SMAP							2022	\$17,437,000	\$17,437,000	FUNDS AUTHORIZED IN PROGRESS
ONSLOW	JACKSONVILLE TRANSIT	JACKSONVILLE TRANSIT	OPERATING ASSISTANCE	Public Transportation (Transit)	Miscellaneous/Other	3	Jacksonville Urban Area MPO	TO-4923	Public Transit	5307, L, SMAP							2020	\$7,990,000	\$7,990,000	
BRUNSWICK	BRUNSWICK TRANSIT SYSTEM, INC	BRUNSWICK TRANSIT SYSTEM, INC.	ADMINISTRATION	Public Transportation (Transit)	Operations and Maintenance	3	Cape Fear RPO	TK-6112	Public Transit	5311, L, S							2020	\$712,000	\$712,000	FUNDS AUTHORIZED IN PROGRESS
PENDER	PENDER ADULT SERVICES, INC.	PENDER ADULT SERVICES, INC.	ADMINISTRATION	Public Transportation (Transit)	Operations and Maintenance	3	Cape Fear RPO	TK-6152	Public Transit	5311, L, S							2020	\$480,000	\$480,000	FUNDS AUTHORIZED IN PROGRESS
SAMPSON	SAMPSON COUNTY		ADMINISTRATION	Public Transportation (Transit)	Operations and Maintenance	3	Mid-Carolina RPO	TK-6162	Public Transit	5311, L, S							2020	\$632,000	\$632,000	FUNDS AUTHORIZED IN PROGRESS
NEW HANOVER	CAPE FEAR PUBLIC TRANSPORTATION AUTHORITY	CAPE FEAR PUBLIC TRANSPORTATION AUTHORITY	ADMINISTRATION	Public Transportation (Transit)	Operations and Maintenance	3	Wilmington Urban Area MPO	TK-6176	Public Transit	5311, L, S							2020	\$872,000	\$872,000	FUNDS AUTHORIZED IN PROGRESS

May 2024 3-11

			BASIC PROJECT INFORMATION	l .	_						_	FIS	CAL YEAR PROJECT PH	IASE SCHEDULED TO	START				
COUNTY(S)	ROUTE/CITY	RESPONSIBLE AGENCY	DESCRIPTION	LENGTH MODE (MILES)	FUNDING PROGRAM	DIVISION(S)	MPOs/RPOs	PROJECT ID	STI CATEGORY FUNDED	FUNDING SOURCE (SEE FUNDING SOURCES TAB FOR MORE INFO)	RIGHT-OF-WAY PROJECTED SCHEDULE TOTAL REMAINING FUNDS NEEDED FOR RIGHT-OF-WAY	UTILITIES PROJECTED SCHEDULE	TOTAL REMAINING FUNDS NEEDED FOR UTILITIES	CONSTRUCTION PROJECTED SCHEDULE	TOTAL REMAINING FUNDS NEEDED FOR CONSTRUCTION	PROJECTED SCHEDULE FOR OTHER ACTIVITIES	TOTAL REMAINING FUNDS FOR OTHER ACTIVITIES	TOTAL REMAINING FUNDS NEEDED	COMMENT
DUPLIN	DUPLIN COUNTY	DUPLIN COUNTY	ADMINISTRATION	Public Transportation (Transit)	Operations and Maintenance	3	Eastern Carolina RPO	TK-6177	Public Transit	5311, L, S						2020	\$836,000	\$836,000	FUNDS AUTHORIZED IN PROGRESS
NEW HANOVER	CAPE FEAR PUBLIC TRANSPORTATION AUTHORITY	TRANSPORTATION	PROJECT PROVIDES OPERATING SUPPORT FOR FIXED BUS ROUTE 205 LONG LEAF PARK WHICH SERVICES NOVANT HOSPITAL AND THE MEDICAL CENTER. THIS ROUTE CARRIES A HIGH CONCENTRATION OF INDIVIDUALS WITH DISABILITIES AS IDENTIFIED THROUGH AN EXTENSIVE ONBOARD SURVEY EFFORT CONDUCTED IN FY17. A SURVEY EFFORT IS SLATED FOR FY23.	Public	Operations and Maintenance	3	Wilmington Urban Area MPO	TQ-6513	Public Transit	5310, L						2023	\$866,000	\$866,000	FUNDS AUTHORIZED IN PROGRESS
NEW HANOVER	CAPE FEAR PUBLIC TRANSPORTATION AUTHORITY	CAPE FEAR PUBLIC TRANSPORTATION AUTHORITY	PROJECT IS FOR ADMINISTRATIVE SUPPORT REQUIRED TO EFFECTVELY MANAGE THE SECTION 5310 PROGRAM AND ANNUAL FUNDING ALLOCATION FROM FTA.		Operations and Maintenance	3	Wilmington Urban Area MPO	TQ-7005	Public Transit	5310						2021	\$180,000	\$180,000	
ONSLOW	JACKSONVILLE TRANSIT	JACKSONVILLE TRANSIT	PLANNING ASSISTANCE - 5307	Public Transportation (Transit)	n Planning	3	Jacksonville Urban Area MPO	TP-4908	Public Transit	5307, L, S						2020	\$745,000	\$745,000	
ONSLOW	JACKSONVILLE TRANSIT	JACKSONVILLE TRANSIT	PLANNING ASSISTANCE - 5303	Public Transportation (Transit)	n Planning	3	Jacksonville Urban Area MPO	TP-5102	Public Transit	5303, L, S						2020	\$335,000	\$335,000	
NEW HANOVER	CAPE FEAR PUBLIC TRANSPORTATION AUTHORITY	CAPE FEAR PUBLIC TRANSPORTATION AUTHORITY	PLANNING ASSISTANCE - 5303	Public Transportation (Transit)	n Planning	3	Wilmington Urban Area MPO	TP-5111	Public Transit	5303, L, S						2020	\$1,648,000	\$1,648,000	FUNDS AUTHORIZED IN PROGRESS
ONSLOW	JACKSONVILLE TRANSIT	JACKSONVILLE TRANSIT	NON-FIXED ROUTE ADA PARATRANSIT	Public Transportation (Transit)	Routine Capital and Preventive Maintenance	3	Jacksonville Urban Area MPO	TG-4952	Public Transit	5307, L						2020	\$761,000	\$761,000	
ONSLOW	JACKSONVILLE TRANSIT	JACKSONVILLE TRANSIT	PREVENTIVE MAINTENANCE - FIXED ROUTE	Public Transportation (Transit)	Routine Capital and Preventive Maintenance	3	Jacksonville Urban Area MPO	TG-5109	Public Transit	5307, L						2020	\$2,076,000	\$2,076,000	
ONSLOW	JACKSONVILLE TRANSIT	JACKSONVILLE TRANSIT	JACKSONVILLE TRANSIT - MOBILITY MANAGEMENT ROUTINE CAPITAL-BUS STOP SHELTERS, BENCHES, SHOP	Public Transportation (Transit) Public	Routine Capital and Preventive Maintenance	3	Jacksonville Urban Area MPO	TG-5220	Public Transit	5307, L, S						2020	\$312,000	\$312,000	
ONSLOW	JACKSONVILLE TRANSIT	JACKSONVILLE TRANSIT	EQUIPMENT, SPARE PARTS, ENGINES, SERVICE VEHICLES, ETC.	Transportation (Transit) Public	Routine Capital and Preventive Maintenance	3	Jacksonville Urban Area MPO	TG-5225	Public Transit	5307, L						2020	\$149,000	\$149,000	
ONSLOW	JACKSONVILLE TRANSIT	JACKSONVILLE TRANSIT	MOBILITY MANAGEMENT	Transportation (Transit)	Routine Capital and Preventive Maintenance	3	Jacksonville Urban Area MPO	TG-5225C	Public Transit	5307, L						2020	\$653,000	\$653,000	
NEW HANOVER	CAPE FEAR PUBLIC TRANSPORTATION AUTHORITY	CAPE FEAR PUBLIC TRANSPORTATION AUTHORITY	THE PREVENTATIVE MAINTENACE PROJECT WILL ENSURE THE FTA FUNDED ASSESTS ARE MAINTAINED TO THE FTA STATE OF GOOD REPAIR REQUIREMENTS AND THAT SERVICE CONTINUES WITHOUT DISRUPTION.	Public Transportation (Transit)	Routine Capital and Preventive Maintenance	3	Wilmington Urban Area MPO	TG-5243	Public Transit	5307, L						2023	\$1,125,000	\$1,125,000	
NEW HANOVER	TRANSPORTATION AUTHORITY CAPE FEAR PUBLIC	TRANSPORTATION AUTHORITY CAPE FEAR PUBLIC	PREVENTIVE MAINTENANCE	Public Transportation (Transit)	Routine Capital and Preventive Maintenance	3	Wilmington Urban Area MPO	TG-5245	Public Transit	5307, L						2020	\$2,464,000	\$2,464,000	
BRUNSWICK, NEW HANOVER	CAPE FEAR PUBLIC TRANSPORTATION AUTHORITY	CAPE FEAR PUBLIC TRANSPORTATION AUTHORITY	THE OPERATING ASSISTANCE PROJECT WILL ALLOW THE CONTINUATION OF COMPLEMENTARY PARATRANSIT SERVICE TO TWO COUNTIES AND FOUR MUNICIPLITIES WITHIN THE UZA.	Public Transportation (Transit)	Routine Capital and Preventive Maintenance	3	Wilmington Urban Area MPO	TG-5246	Public Transit	5307, L						2023	\$1,093,000	\$1,093,000	
ONSLOW	JACKSONVILLE TRANSIT	JACKSONVILLE TRANSIT	FACILITY - TRANSIT CENTER - DOWNTOWN	Public Transportation (Transit)	STI (Prioritization)	3	Jacksonville Urban Area MPO	TD-4904	Division 3	5307, 5309, L, T				2020	\$11,055,000			\$11,055,000	
NEW HANOVER	CAPE FEAR PUBLIC TRANSPORTATION AUTHORITY	CAPE FEAR PUBLIC TRANSPORTATION AUTHORITY	ROUTE 201 IN WILMINGTON, UPGRADE AMMENITIES AND BUS STOPS	Public Transportation (Transit)	STI (Prioritization)	3	Wilmington Urban Area MPO	TG-6177	Public Transit	5307, L, T				2023	\$66,000			\$66,000	
DUPLIN, ONSLOW, PENDER, SAMPSON, BRUNSWICK, NEW HANOVER	VARIOUS	NCDOT	TRAFFIC SEPARATION STUDY IMPLEMENTATION AND CLOSURES IN DIVISION 3.	Rail	Rail-Highway Grade Crossing Closure	3	Cape Fear RPO, Eastern Carolina RPO, Jacksonville Urban Area MPO, Mid-Carolina RPO, Wilmington Urban Area MPO, Grand Strand Area Transportation Study	RC-2003	Division 3										PROGRAMMED FOR PRELIMINARY ENGINEERING ONLY. INDIVIDUAL PROJECTS AND FUNDING TO BE REQUESTED IN THE FUTURE AS NEEDED.
DUPLIN, ONSLOW, PENDER, SAMPSON, BRUNSWICK, NEW HANOVER	VARIOUS	NCDOT	HIGHWAY-RAIL GRADE CROSSING SAFETY IMPROVEMENTS IN DIVISION 3.	Rail	Rail-Highway Grade Crossing Improvement	3	Cape Fear RPO, Eastern Carolina RPO, Jacksonville Urban Area MPO, Mid-Carolina RPO, Wilmington Urban Area MPO, Grand Strand Area Transportation Study	RX-2003	Division 3										PROGRAMMED FOR PRELIMINARY ENGINEERING ONLY. INDIVIDUAL PROJECTS AND FUNDING TO BE REQUESTED IN THE FUTURE AS NEEDED.
DUPLIN, ONSLOW, PENDER, SAMPSON, BRUNSWICK, NEW HANOVER	VARIOUS	NCDOT	HIGHWAY-RAIL GRADE CROSSING SAFETY IMPROVEMENTS IN DIVISION 3.	Rail	Rail-Highway Grade Crossing Improvement	3	Cape Fear RPO, Eastern Carolina RPO, Mid-Carolina RPO, Wilmington Urban Area MPO, Down East RPO, Jacksonville Urban Area MPO, Grand Strand Area Transportation Study	RX-2403											PROGRAMMED FOR PRELIMINARY ENGINEERING ONLY. INDIVIDUAL PROJECTS AND FUNDING TO BE REQUESTED IN THE FUTURE AS NEEDED.
NEW HANOVER, BRUNSWICK	CSX SE LINE	CSXT RR	WILMINGTON BELTLINE SPEED IMPROVEMENT PROJECT.	13 Rail	STI (Prioritization)	3	Wilmington Urban Area MPO	P-5740	Statewide Mobility										DP FUNDS REPRESENT FEDERAL CRISI GRANT.
NEW HANOVER, BRUNSWICK	CSX SE LINE	WILMINGTON	TIE AND RAIL REHABILITATION, CURVE REALIGNMENT, AND UPGRADE RAIL BRIDGES.	Rail	STI (Prioritization)	3	Wilmington Urban Area MPO	P-5740A	Statewide Mobility	DP, T				2023	\$33,000,000			\$33,000,000	UNDER CONSTRUCTION.
NEW HANOVER	CSX SE LINE	NCDOT	IMPROVEMENTS TO HIGHWAY GRADE CROSSINGS, CLOSI AND IMPROVE VARIOUS EXISTING AT-GRADE CROSSINGS		STI (Prioritization)	3	Wilmington Urban Area MPO	P-5740B	Statewide Mobility	DP, T	2023 \$2,600,00	0		2024	\$4,349,000			\$6,949,000	RIGHT-OF-WAY IN PROGRESS.
NEW HANOVER, BRUNSWICK	CSX SE LINE	WILMINGTON	INSTALLATION OF RAILROAD GRADE CROSSING SIGNALS AND GATES AT VARIOUS AT-GRADE CROSSINGS.	Rail	STI (Prioritization)	3	Wilmington Urban Area MPO	P-5740C	Statewide Mobility	DP, T				2024	\$9,900,000			\$9,900,000	UNDER CONSTRUCTION.





Division 4

Edgecombe Halifax Johnston Nash Wayne Wilson



			BASIC PROJECT INFORMATION										FISC	CAL YEAR PROJECT PHA	SE SCHEDULED TO S	TART				
COUNTY(S)	ROUTE/CITY	RESPONSIBLE AGENCY	DESCRIPTION	LENGTH MODE	FUNDING PROGRAM	DIVISION(S)	MPOs/RPOs	PROJECT ID	STI CATEGORY FUNDED	FUNDING SOURCE (SEE FUNDING SOURCES TAB FOR MORE INFO)	RIGHT-OF-WAY PROJECTED SCHEDULE	TOTAL REMAINING FUNDS NEEDED FOR RIGHT-OF-WAY	UTILITIES PROJECTED SCHEDULE	TOTAL REMAINING FUNDS NEEDED FOR UTILITIES	CONSTRUCTION PROJECTED SCHEDULE	TOTAL REMAINING FUNDS NEEDED FOR CONSTRUCTION	PROJECTED SCHEDULE FOR OTHER ACTIVITIES	TOTAL REMAINING FUNDS FOR OTHER ACTIVITIES	TOTAL REMAINING FUNDS NEEDED	COMMENT
JOHNSTON	JOHNSTON COUNTY AIRPORT (JNX)	JOHNSTON COUNTY AIRPORT (JNX)	LAND ACQUISITION & CLEARING PROJECT.	Aviation	STI (Prioritization)	4	Upper Coastal Plain RPO	AV-5745	Division 4	T					2023	\$2,664,000			\$2,664,000	
WAYNE	MOUNT OLIVE MUNICIPAL AIRPORT (W40)	MOUNT OLIVE MUNICIPAL AIRPORT (W40)	EXTEND RUNWAY TO 5500 FEET.	Aviation	STI (Prioritization)	4	Eastern Carolina RPO	AV-5811	Division 4	T					2027	\$1,000,000			\$1,000,000	
HALIFAX	(IXA) HALIFAX NORTHAMPTON REGIONAL AIRPORT	(IXA) HALIFAX NORTHAMPTON REGIONAL AIRPORT	CONSTRUCT TAXI LANE AND PREPARATION FOR ADDITIONAL T-HANGARS.	Aviation	STI (Prioritization)	4	Peanut Belt RPO	AV-5822	Division 4	Т					2024	\$910,000			\$910,000	
HALIFAX	HALIFAX NORTHAMPTON REGIONAL AIRPORT (IXA)	HALIFAX NORTHAMPTON REGIONAL AIRPORT (IXA)	CONSTRUCT TAXILANE AND APRON.	Aviation	STI (Prioritization)	4	Peanut Belt RPO	AV-5833	Division 4	Т					2026	\$2,300,000			\$2,300,000	
WAYNE	WAYNE EXECUTIVE JETPORT (GWW)	WAYNE EXECUTIVE JETPORT (GWW)	EXTEND RUNWAY.	Aviation	STI (Prioritization)	4	Goldsboro Urban Area MPO	AV-5843	Division 4	Т				ī	FUNDED FOR PRELIMINARY ENGINEERING ONLY	\$7,700,000			\$7,700,000	
NASH	ROCKY MOUNT WILSON AIRPORT (RWI)	ROCKY MOUNT WILSON AIRPORT (RWI)	CONSTRUCT TAXIWAY AND T HANGARS.	Aviation	STI (Prioritization)	4	Rocky Mount Urban Area MPO	AV-5845	Division 4	T					2019	\$3,133,000			\$3,133,000	UNDER CONSTRUCTION.
EDGECOMBE	TARBORO EDGECOMBE AIRPORT (ETC)	TARBORO EDGECOMBE AIRPORT (ETC)	RUNWAY EXTENSION.	0 Aviation	STI (Prioritization)	4	Upper Coastal Plain RPO	AV-5897	Division 4	Т				[FUNDED FOR PRELIMINARY ENGINEERING ONLY	\$4,500,000			\$4,500,000	
EDGECOMBE	NC 43 BUSINESS	ROCKY MOUNT	CONSTRUCT SIDEWALK ON COKEY ROAD AND REX STREET.	0.58 Bike & Ped	Locally Selected	4	Rocky Mount Urban Area MPO	BL-0032	Division 4	CMAQ, L	2024	\$10,000			2023	\$340,000	2022	\$100,000	\$450,000	UNDER CONSTRUCTION.
JOHNSTON	SR 1004 (EAST MAIN STREET)		SECOND STREET TO US 70 BUSINESS / NC 42 IN CLAYTON. COMPLETE SIDEWALK GAP AND INCLUDE CROSSING IMPROVEMENTS.	0.35 Bike & Ped	Locally Selected	4	Capital Area MPO	BL-0050	Exempt	CMAQ, L	2024	\$200,000			2024	\$440,000	2024	\$10,000	\$650,000	RIGHT-OF-WAY IN PROGRESS.
EDGECOMBE	US 64 WEST ALTERNATE	TARRBORO	WEST HOWARD STREET TO NC 111 (WEST WILSON STREET). CONSTRUCT 10' MULTI-USE PATH ALONG WESTERN BOULEVARD IN TARBORO.	0.69 Bike & Ped	Locally Selected	4	Upper Coastal Plain RPO	BL-0064	Exempt	CMAQ, L	2024	\$51,000			2024	\$717,000	2023	\$134,000	\$902,000	
NASH WAKE, JOHNSTON,	ROCKY MOUNT	ROCKY MOUNT	WINSTEAD AVENUE. CONSTRUCT SIDEWALKS.	2.27 Bike & Ped	Locally Selected	4	Rocky Mount Urban Area MPO	C-5549	Exempt	CMAQ			_		2025	\$688,000			\$688,000	
FRANKLIN, GRANVILLE, HARNETT	VARIOUS		CAPITAL AREA MPO: BICYCLE, PEDESTRIAN, TRANSIT, AND TRANSPORTATION ALTERNATIVES PROGRAM (TAP)-ELIGIBLE PROJECTS.	Bike & Ped	Locally Selected	4, 5, 6	Capital Area MPO	U-5530	Division 4, 5, 6	BGDA, L, TADA					2020	\$3,500,000			\$3,500,000	
WAKE, JOHNSTON, FRANKLIN, GRANVILLE, HARNETT	VARIOUS		CAPITAL AREA METROPOLITAN PLANNING ORGANIZATION (CAMPO) TRANSPORTATION ALTERNATIVES DIRECT ATTRIBUTABLE (DA) FUNDS - RESERVED FOR FUTURE PROGRAMMING.	Bike & Ped	Locally Selected	4, 5, 6	Capital Area MPO	U-6218	Division 4, 5, 6	TADA					2022	\$21,180,000			\$21,180,000	
JOHNSTON	US 70 BUSINESS (WEST MAIN STREET)	SMITHFIELD	FROM SR 1913 (WILSON'S MILLS ROAD) TO NEUSE RIVER BRIDGE IN SMITHFIELD. CONSTRUCT EIGHT FOOT MULTI- USE PATH.	1 Bike & Ped	NCDOT Selected (Other Selection Process)	4	Upper Coastal Plain RPO	BN-0001	Exempt	CMAQ, CRP550, L	2024	\$100,000			2025	\$2,344,000	2024	\$225,000	\$2,669,000	WEST MARKET STREET MULTI-USE PATH.
WILSON	WILSON	WILSON	HOMINY CREEK GREENWAY AND TRAIL NETWORK PLAN.	3.8 Bike & Ped	Other	4	Upper Coastal Plain RPO	BL-0069	Exempt	DP							2023	\$950,000		DP FUNDING REFLECTS REBUILDING AMERICAN INFRASTRUCTURE WITH SUSTAINABILITY AND EQUITY (RAISE) GRANT.
EDGECOMBE, JOHNSTON, NASH, WAYNE, HALIFAX, WILSON	VARIOUS	NCDOT	DIVISION 4 PROGRAM TO UPGRADE INTERSECTIONS TO COMPLY WITH THE AMERICANS WITH DISABILITIES ACT (ADA) USING TRANSPORTATION ALTERNATIVES (TA) FUNDS.	Bike & Ped	Other	4	Upper Coastal Plain RPO, Eastern Carolina RPO, Goldsboro Urban Area MPO, Peanut Belt RPO, Rocky Mount Urban Area MPO	BO-2404	Division 4	TA, TALT5	2024	\$250,000	2024	\$250,000	2024	\$5,000,000	2024	\$500,000	\$6,000,000	
EDGECOMBE, NASH	THOMAS STREET		CONSTRUCT PEDESTRIAN BRIDGE OVER MAIN STREET IN ROCKY MOUNT.	Bike & Ped	Other	4	Rocky Mount Urban Area MPO	BO-2417	Exempt	HP, L	2024	\$390,000			2026	\$5,803,000	2024	\$1,248,000	\$7,441,000	HP FUNDS REPRESENT FEDERAL EARMARK FUNDS. DEMO ID NC198.
LENOIR, WILSON, ROWAN, DAVIDSON, RICHMOND, ROBESON, GRANVILLE, HALIFAX, JOHNSTON, VANCE, BEAUFORT, CHATHAM	VARIOUS		CONSTRUCT PEDESTRIAN COUNTDOWN SIGNAL HEADS, CROSSWALKS, AND ACCESSIBLE ROUTES AT SIGNALIZED INTERSECTIONS IN 15 MUNICIPALITIES.	Bike & Ped	Other	2, 4, 5, 6, 8, 9	Lumber River RPO, Upper Coastal Plain RPO, Kerr-Tar RPO, Peanut Belt RPO, Cabarrus-Rowan MPO, Central Pines RPO, Eastern Carolina RPO, High Point Urban Area MPO, Mid-East RPO	BO-2419	Division 2, 4, 5, 6, 8, 9	DP, HSIP, S	2025	\$122,000	2025	\$122,000	2025	\$10,647,000	2024	\$1,409,000	\$12,300,000	WALK NC - CREATING SAFER CROSSINGS. DP FUNDS REPRESENT FEDERAL RAISE GRANT FUNDS. S FUNDS REPRESENT SPOT SAFETY PROGRAM FUNDS.
WAKE, JOHNSTON, FRANKLIN, GRANVILLE, HARNETT	VARIOUS	NCDOT	PEDESTRIAN, BICYCLE, AND TRANSIT PROJECTS IN THE CAPITAL AREA METROPOLITAN PLANNING ORGANIZATION (CAMPO).	Bike & Ped	Other	4, 5, 6	Capital Area MPO	EL-5100	Division 4, 5, 6											
EDGECOMBE, JOHNSTON, NASH, WAYNE, HALIFAX, WILSON	VARIOUS	NCDOT	DIVISION 4 PROGRAM TO UPGRADE INTERSECTIONS TO COMPLY WITH THE AMERICANS WITH DISABILITIES ACT (ADA) USING TRANSPORTATION ALTERNATIVES (TA) FUNDS.	Bike & Ped	Other	4	Upper Coastal Plain RPO, Eastern Carolina RPO, Goldsboro Urban Area MPO, Peanut Belt RPO, Rocky Mount Urban Area MPO	R-5784	Division 4	S, TA					2020	\$3,600,000			\$3,600,000	UNDER CONSTRUCTION. S FUNDS REFLECT STATE HIGHWAY FUNDS.
WAYNE	STONEY CREEK GREENWAY	GOLDSBORO	US 70 BYPASS TO SR 1560 (ROYALL AVENUE). CONSTRUCT 10 FOOT WIDE ASPHALT GREENWAY.	0.39 Bike & Ped	STI (Prioritization)	4	Goldsboro Urban Area MPO	EB-5707	Division 4	L, SRTS					2022	\$391,000			\$391,000	UNDER CONSTRUCTION.
NASH	US 64 BUSINESS (SUNSET AVENUE)		SR 1836 (MAY DRIVE) TO US 301 BUSINESS, NORTH BOUND (CHURCH STREET). INSTALL PEDESTRIAN SIGNALS.	1.7 Bike & Ped	STI (Prioritization)	4	Rocky Mount Urban Area MPO	EB-5711	Division 4	L, TA50200					2024	\$580,000			\$580,000	
EDGECOMBE	NC 97 (ATLANTIC AVENUE)		US 64 TO EAST RALEIGH BOULEVARD IN ROCKY MOUNT. PEDESTRIAN IMPROVEMENTS.	1.71 Bike & Ped	STI (Prioritization)	4	Rocky Mount Urban Area MPO	EB-5729	Division 4	L, TA50200					FUNDED FOR PRELIMINARY ENGINEERING ONLY	\$7,400,000	FUNDED FOR PRELIMINARY ENGINEERING ONL	\$1,200,000 Y	\$8,600,000	
NASH	US 301 BUSINESS (CHURCH STREET)		US 64 TO NC 97 (RALEIGH BOULEVARD) OVERPASS. CONSTRUCT STREETSCAPE IMPROVEMENTS. ADD SIDEWALK AND BICYCLE LANES.	1.69 Bike & Ped	STI (Prioritization)	4	Rocky Mount Urban Area MPO	EB-5761	Division 4	L, TA50200, TA5200	2025	\$50,000			2025	\$2,500,000	2023	\$200,000	\$2,750,000	

			BASIC PROJECT INFORMATION											FISC	CAL YEAR PROJECT PHA	ASE SCHEDULED TO S	START				
COUNTY(S)	ROUTE/CITY	RESPONSIBLE AGENCY	DESCRIPTION	LENGTH (MILES)	MODE	FUNDING PROGRAM	DIVISION(S)	MPOs/RPOs	PROJECT ID	STI CATEGORY FUNDED	FUNDING SOURCE (SEE FUNDING SOURCES TAB FOR MORE INFO)	RIGHT-OF-WAY PROJECTED SCHEDULE	TOTAL REMAINING FUNDS NEEDED FOR RIGHT-OF-WAY	UTILITIES PROJECTED SCHEDULE	TOTAL REMAINING FUNDS NEEDED FOR UTILITIES	CONSTRUCTION PROJECTED SCHEDULE	TOTAL REMAINING FUNDS NEEDED FOR CONSTRUCTION	PROJECTED SCHEDULE FOR OTHER ACTIVITIES	TOTAL REMAINING FUNDS FOR OTHER ACTIVITIES	TOTAL REMAINING FUNDS NEEDED	COMMENT
EDGECOMBE, NASH	ROCKY MOUNT	ROCKY MOUNT	US 301 BUSINESS, RIVER DRIVE TO MONK STREET IN ROCKY MOUNT. CONVERT ABANDONED RAILROAD TO MULTI-USE PATH.	2.43	Bike & Ped	STI (Prioritization)	4	Rocky Mount Urban Area MPO	EB-5763	Division 4	L, TA50200	2025	\$300,000			2025	\$1,500,000	2022	\$200,000	\$2,000,000	
WAYNE	GOLDSBORO	GOLDSBORO	BERKELEY BOULEVARD, US 70 BUSINESS (EAST ASH STREET) TO SR 1900 (ELM STREET) IN GOLDSBORO. CONSTRUCT SIDEWALK ON EAST SIDE.	0.33	Bike & Ped	STI (Prioritization)	4	Goldsboro Urban Area MPO	EB-5850	Division 4	L, TA50200			2024	\$200,000	2025	\$1,200,000	2024	\$19,000	\$1,419,000	
NASH	US 64 BUSINESS (THOMAS STREET)	ROCKY MOUNT	SR 1005 (EAST RALEIGH BOULEVARD TO US 64 BUSINESS (SUNSET AVENUE) IN ROCKY MOUNT. ADD PEDESTRIAN SIGNALS.		Bike & Ped	STI (Prioritization)	4	Rocky Mount Urban Area MPO	EB-5905	Division 4	BG50200, L					2027	\$120,000			\$120,000	
EDGECOMBE	EAST RALEIGH BOULEVARD	ROCKY MOUNT	US 64 TO ARLINGTON STREET IN ROCKY MOUNT. PEDESTRIAN IMPROVEMENTS.	2.28	Bike & Ped	STI (Prioritization)	4	Rocky Mount Urban Area MPO	EB-5984	Division 4	L, TA50200					2028	\$2,700,000	2026	\$300,000	\$3,000,000	
JOHNSTON	EAST CLAYTON CONNECTOR	CLAYTON	SR 2851 (EAST FRONT STREET) TO SR 1902 (GLEN LAUREL ROAD). CONSTRUCT GREENWAY.	1.06	Bike & Ped	STI (Prioritization)	4	Capital Area MPO	EB-6016	Division 4	L, TAANY	2027	\$10,000			2028	\$1,242,000	2026	\$258,000	\$1,510,000	
JOHNSTON	MOUNTAINS TO SEA TRAIL	CLAYTON	FOX RIDGE ROAD TO NEUSE RIVER BRIDGE. CONSTRUCT	0.54	Bike & Ped	STI (Prioritization)	4	Capital Area MPO	EB-6017	Division 4	L, TAANY					2028	\$414,000	2026	\$83,000	\$497,000	
DARE, HALIFAX	NC 12	NCDOT	HATTERAS AND OCRACOKE DOCK IMPROVEMENTS		Ferry	Other	1, 4	Albemarle RPO	F-5702E	Division 1, 4											COMPLETED. WORK ACCOMPLISHED UNDER
	SR 2143 (BEULAHTOWN ROAD)	NCDOT	REPLACE BRIDGE 500216 OVER LITTLE BUFFALO CREEK.	0.25	Highway	Bridges	4	Upper Coastal Plain RPO	B-4562	Division 4											F-5702B. UNDER CONSTRUCTION. DESIGN BUILD
	SR 1958 (BENNETTS BRIDGE ROAD)		REPLACE BRIDGE 950117 OVER NE CAPE FEAR RIVER.	0.25	Highway	Bridges	4	Eastern Carolina RPO	B-4844	Highway Fund	HFB					2021	\$1,200,000			\$1,200,000	PROJECT. UNDER CONSTRUCTION. HFB FUNDS REPRESENT HIGHWAY FUND BRIDGE FUNDS.
EDGECOMBE	US 258	NCDOT	REPLACE BRIDGE 320022 OVER TOWN CREEK.	0.25	Highway	Bridges	4	Upper Coastal Plain RPO	B-4931	Highway Fund	HFB					2021	\$2,129,000			\$2,129,000	COMPLETE.
EDGECOMBE	NC 33	NCDOT	REPLACE BRIDGE 320080 OVER TAR RIVER. REPLACE BRIDGE 320049 OVER TAR RIVER OVERFLOW.	0.25	Highway	Bridges	4	Upper Coastal Plain RPO	B-4933	Region A	BFP	2025	\$860,000			2027	\$11,699,000			\$12,559,000	
JOHNSTON	1-95	NCDOT	REPLACE BRIDGE 500118 AND 500119 OVER CSX	0.25	Highway	Bridges	4	Upper Coastal Plain RPO	B-4937	Statewide	Т	2027	\$9,400,000	2027	\$300,000	2029	\$34,400,000			\$44,100,000	
	NC 111 / NC 122	NCDOT	RAILROAD. REPLACE BRIDGE 320011 OVER TOWN CREEK.	0.25	Highway	Bridges	4	Upper Coastal Plain RPO	B-5655	Mobility Highway Fund	HFB		,			2021	\$1,950,000				COMPLETE.
HALIFAX	SR 1100 (BELLS BRIDGE ROAD)	NCDOT	REPLACE BRIDGE 410065 AND 410066 OVER DEEP CREEK.		Highway	Bridges	4	Peanut Belt RPO	B-5660	Division 4											UNDER CONSTRUCTION.
HALIFAX	NC 561	NCDOT	REPLACE BRIDGE 410093 OVER CONOCONNARA SWAMP.	0.25	Highway	Bridges	4	Peanut Belt RPO	B-5662	Highway Fund	HFB					2021	\$2,581,000			\$2,581,000	UNDER CONSTRUCTION.
JOHNSTON	SR 1555 (BARBOUR MILL ROAD)	NCDOT	REPLACE BRIDGE 500145 OVER SWIFT CREEK.	0.25	Highway	Bridges	4	Capital Area MPO	B-5664	Division 4											UNDER CONSTRUCTION.
HALIFAX	SR 1309 (SPRUILLS BRIDGE ROAD)	NCDOT	REPLACE BRIDGE 410138 OVER LITTLE FISHING CREEK.		Highway	Bridges	4	Peanut Belt RPO	B-5665	Highway Fund											UNDER CONSTRUCTION. DIVISION PURCHASE ORDER CONTRACT.
WILSON	US 117	NCDOT	REPLACE BRIDGE 970047 OVER SEABOARD COAST LINE RAILROAD.	0.25	Highway	Bridges	4	Upper Coastal Plain RPO	B-5666	Highway Fund	HFB					2022	\$4,469,000			\$4,469,000	UNDER CONSTRUCTION.
EDGECOMBE NASH	NC 97 NC 581	NCDOT NCDOT	REPLACE BRIDGE 320087 OVER SWIFT CREEK. REPLACE BRIDGE 630091 OVER TAR RIVER.	0.25 0.25	Highway Highway	Bridges Bridges	4	Upper Coastal Plain RPO Upper Coastal Plain RPO	B-5671 B-5947	Highway Fund Region A	HFB NHPB	2021	\$400,000	2021	\$138,000	2021 2023	\$2,279,000 \$7,162,000			. , .,	COMPLETE. UNDER CONSTRUCTION.
EDGECOMBE	NC 97	NCDOT	REPLACE BRIDGE 320051 OVER TAR RIVER.	0.25	Highway	Bridges	4	Rocky Mount Urban Area MPO	B-5952	Region A	BFP	2028	\$100,000	2028	\$703,000		\$6,900,000			\$7,703,000	
NASH	SR 1522 (HALIFAX ROAD)	NCDOT	REPLACE BRIDGE 630203 OVER I-95.	0.25	Highway	Bridges	4	Upper Coastal Plain RPO	B-5980	Statewide Mobility	NHPB	2020	\$2,100,000			2021	\$18,000,000			\$20,100,000	UNDER CONSTRUCTION. PROJECT LET WITH BR-0036 AND BR-0039.
	SR 1399 (ZACK'S MILL ROAD) SR 1339 (SHARPE SHORE ROAD)	NCDOT NCDOT	REPLACE BRIDGE 500277 OVER POLECAT BRANCH. REPLACE BRIDGE 970092 OVER TOWN SWAMP.	0.25	Highway Highway	Bridges Bridges	4	Capital Area MPO Upper Coastal Plain RPO	B-5997 B-5998	Division 4 Division 4											UNDER CONSTRUCTION. UNDER CONSTRUCTION
WILSON	SR 1400 (ROCK QUARRY ROAD)	NCDOT	REPLACE BRIDGE 970096 OVER TRIBUTARY OF TOWN CREEK.	0.25	Highway	Bridges	4	Upper Coastal Plain RPO	B-6000	Division 4											UNDER CONSTRUCTION
JOHNSTON	SR 1153 (MILL CREEK ROAD) SR 1126 (FAITH BAPTIST CHURCH	NCDOT	REPLACE BRIDGE 500068 OVER JUNIPER SWAMP.	0.25	Highway	Bridges	4	Upper Coastal Plain RPO	B-6001	Division 4	BGOFF					2021	\$1,015,000			\$1,015,000	UNDER CONSTRUCTION.
EDGECOMBE	ROAD)	NCDOT	REPLACE BRIDGE 320064 OVER TOWN CREEK.	0.25	Highway	Bridges	4	Upper Coastal Plain RPO	B-6002	Highway Fund	HFB					2021	\$1,200,000			\$1,200,000	COMPLETE.
JOHNSTON	1-95	NCDOT	REPLACE BRIDGE 500082 AND 500085 OVER BLACK CREEK AND BRIDGE 500100 AND 500101 OVER NEUSE RIVER.	0.25	Highway	Bridges	4	Upper Coastal Plain RPO	B-6044	Statewide Mobility	BFP	2023	\$110,000			2029	\$28,800,000			\$28,910,000	
JOHNSTON	SR 2137 (PITTMAN ROAD) SR 2130 (E MAIN STREET) SR	NCDOT	REPLACE BRIDGE 500109 ON SR 2137 (PITTMAN ROAD) OVER I-95, BRIDGE 500110 ON SR 2130 (EAST MAIN STREET) OVER I-95, AND BRIDGE 500112 ON SR 2339 (BAGLEY ROAD) OVER I-95.	0.25	Highway	Bridges	4	Upper Coastal Plain RPO	B-6050	Division 4	BFP	2025	\$1,500,000	2025	\$3,800,000	2027	\$45,200,000			\$50,500,000	
	NC 33 SR 1510	NCDOT NCDOT	REPLACE BRIDGE 630041 OVER I-95. REPLACE BRIDGE 630224 OVER I-95.	0.25 0.25	Highway Highway	Bridges Bridges	4	Upper Coastal Plain RPO Upper Coastal Plain RPO	BR-0036 BR-0039	Highway Fund Highway Fund	HFB HFB					2021 2021	\$4,700,000 \$5,200,000				UNDER CONSTRUCTION. UNDER CONSTRUCTION.
	SR 1404 (SEVEN BRIDGES ROAD)	NCDOT	REPLACE BRIDGES 320003, 320004, 320005 OVER SWIFT CREEK.	0.5	Highway	Bridges	4	Upper Coastal Plain RPO	BR-0111	Division 4	DP	2020	\$420,000	2020	\$56,000	2021	\$5,450,000			\$5,926,000	COMPLETE. DP FUNDS REPRESENT FEDERAL
EDGECOMBE	SR 1616 (SHARP POINT ROAD)	NCDOT	REPLACE BRIDGE 320035 OVER OTTER CREEK.	0.25	Highway	Bridges	4	Upper Coastal Plain RPO	BR-0112	Division 4	DP					2021	\$1,112,000			\$1,112,000	BUILD GRANT FUNDING. COMPLETE. DP FUNDS REPRESENT FEDERAL
	SR 1601 (SLEDGE ROAD)		REPLACE BRIDGE 410115 OVER ROCKY SWAMP.	0.25	Highway	Bridges	4	Peanut Belt RPO	BR-0113	Division 4	DP, HFB	2020	\$130,000			2021	\$796,000			\$926,000	BUILD GRANT FUNDING. UNDER CONSTRUCTION. HFB FUNDS REPRESENT HIGHWAY FUND BRIDGE FUNDS. DP FUNDS REPRESENT FEDERAL BUILD
NACH	CD 4402 (COODED 2042)	NCDOT	DEDITOR COMPANY CONTRACTOR CONTRA	0.05	III-L.	Dai:	<u> </u>	Ularan Caratal Bl. 1 222	DD 0446	History 6 1	1150					2024	A4 000			64.000	GRANT FUNDING.
	SR 1403 (COOPER ROAD) SR 1243 (LEGGETT ROAD)	NCDOT NCDOT	REPLACE BRIDGE 630080 OVER GIDEON SWAMP. REPLACE BRIDGE 320054 OVER TAR RIVER.	0.25	Highway Highway	Bridges Bridges	4	Upper Coastal Plain RPO Rocky Mount Urban Area MPO	BR-0116 BR-0241	Highway Fund Highway Fund	HFB HFB					2021	\$1,000,000 \$3,600,000		1	\$3,600,000	UNDER CONSTRUCTION. COMPLETE. PROJECT REPRESENTS HFB
	SR 1745 (BEND OF THE RIVER	NCDOT								†		2026	6210.000	2026	\$240,000				1		4.R.101 PROJECT.
NASH	ROAD)		REPLACE BRIDGE 630110 OVER TAR RIVER RESERVOIR.	0.25	Highway	Bridges	4	Rocky Mount Urban Area MPO	HB-0038	Division 4	BGOFF	2026	\$310,000	2026	\$310,000	2027	\$6,200,000			\$6,820,000	PROGRAMMED FOR PRELIMINARY
JOHNSTON	US 301	NCDOT	REPLACE BRIDGE 500056 OVER BLACK CREEK. FROM US-158 TO NORTH OF SR 1734 (KENNAMETAL	0.25	Highway	Bridges	4	Upper Coastal Plain RPO	HB-0042												ENGINEERING ONLY. UNDER CONSTRUCTION. THIS IS AN
HALIFAX	SR 1710 (GRACE DRIVE/ WATKINS DRIVE) AND SR 1737	NCDOT	DRIVE). WIDEN TO FOUR LANES. REALIGN SR 1737 (POWER PLACE) AND US-158 INTERSECTION.	0.72	Highway	Economic Development	4	Peanut Belt RPO	HE-0003	Division 4	Т					2022	\$2,050,000			\$2,050,000	ECONOMIC DEVELOPMENT PROJECT FOR ROSEBURG FOREST PRODUCTS.
EDGECOMBE	NEW ROUTE	NCDOT	SR 1252 (DUNBAR ROAD) TO SR 1225 (KINGSBORO ROAD). CONSTRUCT TWO LANE ROAD ON NEW LOCATION AND IMPROVEMENTS TO SR 1225 TO SERVE KINGSBORO MEGASITE.	2.5	Highway	Economic Development	4	Upper Coastal Plain RPO	R-5868	Division 4											UNDER CONSTRUCTION. THIS IN AN ECONOMIC DEVELOPMENT PROJECT FOR TRIANGLE TYRE.
WILSON	US 264	NCDOT	US 264 FROM I-795 TO TOISNOT SWAMP. PAVEMENT REHABILITATION.	7.05	Highway	Interstate Maintenance	4	Upper Coastal Plain RPO	HI-0006	Statewide Mobility	NHPIM					2022	\$10,255,000			\$10,255,000	UNDER CONSTRUCTION.
WILSON	US 264	NCDOT	US 264 FROM TOISNOT SWAMP TO THE GREENE COUNTY LINE, PAVEMENT REHABILITATION.	8.23	Highway	Interstate Maintenance	4	Upper Coastal Plain RPO	HI-0007	Statewide Mobility	NHPIM					2022	\$11,015,000			\$11,015,000	UNDER CONSTRUCTION.
JOHNSTON	1-95	NCDOT	I-95 FROM MILE MARKER 97 TO MILE MARKER 101. PAVEMENT REHABILITATION.	4.01	Highway	Interstate Maintenance	4	Upper Coastal Plain RPO	HI-0008	Statewide Mobility	NHPIM			_		2022	\$7,229,000			\$7,229,000	UNDER CONSTRUCTION.
			US 264 FROM THE US 64 / US 264 SPLIT TO THE WILSON			· ·		Upper Coastal Plain RPO, Capital	T T												

			BASIC PROJECT INFORMATION											FISC	CAL YEAR PROJECT PHA	ASE SCHEDULED TO S	TART				
COUNTY(S)	ROUTE/CITY	RESPONSIBLE AGENCY	DESCRIPTION	LENGTH (MILES)	MODE	FUNDING PROGRAM	DIVISION(S)	MPOs/RPOs	PROJECT ID	STI CATEGORY FUNDED	FUNDING SOURCE (SEE FUNDING SOURCES TAB FOR MORE INFO)	RIGHT-OF-WAY PROJECTED SCHEDULE	TOTAL REMAINING FUNDS NEEDED FOR RIGHT-OF-WAY	UTILITIES PROJECTED SCHEDULE	TOTAL REMAINING FUNDS NEEDED FOR UTILITIES	CONSTRUCTION PROJECTED SCHEDULE	TOTAL REMAINING FUNDS NEEDED FOR CONSTRUCTION	PROJECTED SCHEDULE FOR OTHER ACTIVITIES	TOTAL REMAINING FUNDS FOR OTHER ACTIVITIES	TOTAL REMAINING FUNDS NEEDED	COMMENT
WILSON	US 264	NCDOT	US 264 FROM THE WILSON COUNTY LINE TO I-95. PAVEMENT REHABILITATION.	4.55	Highway	Interstate Maintenance	4	Upper Coastal Plain RPO	HI-0014	Statewide Mobility	NHPIM					2026	\$6,091,000			\$6,091,000	
JOHNSTON	1-95	NCDOT	US 70 (EXIT 97) TO US 301 (EXIT 107). PAVEMENT AND BRIDGE REHABILITATION.	10.7	Highway	Interstate Maintenance	4	Upper Coastal Plain RPO	I-3318	,											
JOHNSTON	1-95	NCDOT	US 70 (EXIT 97) TO NORTH OF SR 1001 (MILE MARKER 100).	2.859	Highway	Interstate Maintenance	4	Upper Coastal Plain RPO	I-3318A											(COMPLETED.
JOHNSTON	1-40	NCDOT	SR 1010 (CLEVELAND ROAD) (MILE MARKER 312.2) TO WEST OF SR 1211 (MORGAN ROAD) (MILE MARKER 328.5). PAVEMENT REHABILITATION.	16.64	Highway	Interstate Maintenance	4	Upper Coastal Plain RPO	I-5781	Statewide Mobility											JNDER CONSTRUCTION. NATIONAL HIGHWAY FREIGHT PROGRAM PROJECT.
JOHNSTON	I-95	NCDOT	SOUTH OF SR 1001 (LIZZIE MILL ROAD) TO THE JOHNSTON/WILSON COUNTY LINE NORTH OF NC 222. PAVEMENT REHABILITATION.	11.75	Highway	Interstate Maintenance	4	Upper Coastal Plain RPO	1-5786	Statewide Mobility										I	UNDER CONSTRUCTION.
JOHNSTON	1-95	NCDOT	REPLACE BRIDGE 500117 ON SR 2399 (TRUCK STOP ROAD) OVER I-95 AND ADJUST SERVICE ROADS AND APPROACHES.		Highway	Interstate Maintenance	4	Upper Coastal Plain RPO	I-5786A	Statewide Mobility											
HALIFAX	1-95	NCDOT	NC 481 (MILE MARKER 154) TO MILE MARKER 167. PAVEMENT REHABILITATION.	18	Highway	Interstate Maintenance	4	Peanut Belt RPO	I-5932												
HALIFAX	I-95	NCDOT	NC 561 (MILE MARKER 160) TO MILE MARKER 167.	7.19	Highway	Interstate Maintenance	4	Peanut Belt RPO	I-5932A	Statewide Mobility	BGLT5					2021	\$7,376,000			\$7,376,000	JNDER CONSTRUCTION.
HALIFAX	I-95	NCDOT	NC 481 (MILE MARKER 154) TO NC 561 (MILE MARKER 160).	6.83	Highway	Interstate Maintenance	4	Peanut Belt RPO	I-5932B	Statewide Mobility	BGLT5					2021	\$7,823,000			\$7,823,000	JNDER CONSTRUCTION.
NASH	I-95	NCDOT	SR 1770 (SUNSET AVENUE) (MILE MARKER 137.4) TO SR 1544 (NORTH HALIFAX ROAD) (MILE MARKER 142.1). PAVEMENT AND BRIDGE REHABILITATION.	3.92	Highway	Interstate Maintenance	4	Upper Coastal Plain RPO, Rocky Mount Urban Area MPO	1-5934	Statewide Mobility	NHPIM					2026	\$9,000,000			\$9,000,000	
WILSON	1-95	NCDOT	JOHNSTON COUNTY LINE (MILE MARKER 108.2) TO NORTH OF SR 1116 (GOVERNOR HUNT ROAD) (MILE MARKER 114.5). PAVEMENT REHABILITATION.	6.41	Highway	Interstate Maintenance	4	Upper Coastal Plain RPO	1-5936	Statewide Mobility	NHPIM					2021	\$3,303,000				JNDER CONSTRUCTION.
EDGECOMBE	US 64 (FUTURE I-87)	NCDOT	SR 1225 (KINGSBORO ROAD) TO NC 33. PAVEMENT REHABILITATION.	10.18	Highway	Interstate Maintenance	4	Upper Coastal Plain RPO	I-6041	Statewide Mobility	HP, NHPIM, S(M)					2023	\$20,659,000			\$20,659,000	JNDER CONSTRUCTION. HP FUNDS REPRESENT FEDERAL EARMARK FUNDS. DEMO ID NC196.
EDGECOMBE	US 64 (FUTURE I-87)	NCDOT	REHABILITATE BRIDGES 320104, 320155, 320148, 320153, 320154, 320156, 320157, 320320, 320325, AND 320326.	,	Highway	Interstate Maintenance	4	Upper Coastal Plain RPO	I-6041A	Statewide Mobility	NHPIM					2022	\$4,000,000				JNDER CONSTRUCTION. JNDER CONSTRUCTION. HP FUNDS
EDGECOMBE	US 64 (FUTURE I-87)	NCDOT	NC 33 TO MARTIN COUNTY LINE. PAVEMENT REHABILITATION.	10.45	Highway	Interstate Maintenance	4	Upper Coastal Plain RPO	I-6042	Statewide Mobility Statewide	HP, NHPIM, S(M)					2023	\$21,025,000			\$21,025,000 I	REPRESENT FEDERAL EARMARK FUNDS. DEMO ID NC196.
EDGECOMBE	US 64 (FUTURE I-87)	NCDOT	REHABILITATE BRIDGE 320327 AND 320328.		Highway	Interstate Maintenance	4	Upper Coastal Plain RPO	I-6042A	Mobility	NHPIM					2022	\$300,000			\$300,000	JNDER CONSTRUCTION.
JOHNSTON	US 70 (FUTURE I-42)	NCDOT	SR 1003 (BUFFALO ROAD) TO WAYNE COUNTY LINE. PAVEMENT REHABILITATION.	13.32	Highway	Interstate Maintenance	4	Upper Coastal Plain RPO	I-6044	Statewide Mobility	NHPIM					2019	\$6,090,000			\$6,090,000	JNDER CONSTRUCTION. GARVEE BOND :UNDING \$5,075,132 FOR CONSTRUCTION, PAYBACK FY 2019-2033.
NASH	US 64 (FUTURE I-87)	NCDOT	SR 1306 (SOUTH OLD FRANKLIN ROAD) TO SR 1603 (OLD CARRIAGE ROAD). PAVEMENT REHABILITATION.	11.12	Highway	Interstate Maintenance	4	Upper Coastal Plain RPO, Rocky Mount Urban Area MPO	I-6045	Statewide Mobility	NHFP, NHPIM					2023	\$16,660,000			\$16,660,000	JNDER CONSTRUCTION.
NASH	US 64 (FUTURE I-87)	NCDOT	BRIDGE REHABILITATION FOR 630072 AND 630074.		Highway	Interstate Maintenance	4	Upper Coastal Plain RPO, Rocky Mount Urban Area MPO	I-6045A	Statewide Mobility	NHPIM					2022	\$520,000			\$520,000	JNDER CONSTRUCTION.
EDGECOMBE, NASH	US 64 (FUTURE I-87)	NCDOT	SR 1603 (OLD CARRIAGE ROAD) TO SR 1225 (KINGSBORO ROAD). PAVEMENT REHABILITATION.	12.63	Highway	Interstate Maintenance	4	Rocky Mount Urban Area MPO, Upper Coastal Plain RPO	I-6046	Statewide Mobility	NHPIM					2022	\$24,006,000			\$24,006,000	UNDER CONSTRUCTION.
WAYNE	1-795	NCDOT	WILSON COUNTY LINE TO SR 2075 (ASH STREET). UPGRADE GUARDRAIL, SHOULDER AND MEDIAN REPAIRS.	13.55	Highway	Interstate Maintenance	4	Eastern Carolina RPO, Goldsboro Urban Area MPO	I-6047	Statewide Mobility	NHPIM, S(M)					2020	\$6,893,000			\$6,893,000	UNDER CONSTRUCTION. GARVEE BOND FUNDING: \$3,775,252 FOR CONSTRUCTION, PAYBACK FY 2020-2034.
WAYNE	US 117 (FUTURE I-795)	NCDOT	US 70 TO DUPLIN COUNTY LINE. PAVEMENT AND BRIDGE REHABILITATION.	16.69	Highway	Interstate Maintenance	4	Eastern Carolina RPO, Goldsboro Urban Area MPO	I-6048	Statewide Mobility	NHPIM					2021	\$7,892,000			\$7,892,000	JNDER CONSTRUCTION.
WAKE, JOHNSTON, FRANKLIN, GRANVILLE, HARNETT	VARIOUS	NCDOT	INTERSECTION IMPROVEMENTS AT MULTIPLE LOCATIONS WITHIN THE CAPITAL AREA METROPOLITAN PLANNING ORGANIZATION (CAMPO) BOUNDARY.		Highway	Locally Selected	4, 5, 6	Capital Area MPO	HL-0008	Exempt											PROGRAMMED FOR PLANNING AND NVIRONMENTAL STUDY ONLY
WILSON	SR 1356 (RALEIGH ROAD PARKWAY)	NCDOT	SR 1356 (RALEIGH ROAD PARKWAY) FROM ATLANTIC CHRISTIAN COLLEGE DRIVE (CITY STREET) TO NC 42/NC 58 IN WILSON. MODERNIZATION OF ROADWAY.	0.47	Highway	Locally Selected	4	Upper Coastal Plain RPO	HL-0034	Exempt	ВА			2022	\$75,000	2023	\$2,357,000	2021	\$45,000	\$2,477,000	JNDER CONSTRUCTION.
WAYNE	VARIOUS	NCDOT	UNALLOCATED CARBON REDUCTION PROGRAM FUNDS IN THE GOLDSBORO PLANNING ORGANIZATION.	I	Highway	Locally Selected	4	Goldsboro Urban Area MPO	HL-0097	Exempt	CRPDA, L					2023	\$867,000			\$867,000	
WAKE, JOHNSTON, FRANKLIN, GRANVILLE, HARNETT	VARIOUS	NCDOT	UNALLOCATED CARBON REDUCTION PROGRAM FUNDS IN THE CAPITAL AREA METROPOLITAN PLANNING ORGANIZATION.	I	Highway	Locally Selected	4, 5, 6	Capital Area MPO	HL-0105	Exempt	CRPDA, L					2023	\$12,588,000			\$12,588,000	
NASH, EDGECOMBE, WILSON	VARIOUS	NCDOT	UNALLOCATED CARBON REDUCTION PROGRAM FUNDS IN THE ROCKY MOUNT PLANNING ORGANIZATION.	I	Highway	Locally Selected	4	Rocky Mount Urban Area MPO	HL-0106	Exempt	CRPDA, L					2023	\$971,000			\$971,000	
JOHNSTON	US 70 BUSINESS	NCDOT	INTERSECTION OF US 70 BUSINESS AND SR 1553 (SHOTWELL ROAD). IMPROVE INTERSECTION.	0.5	Highway	Locally Selected	4	Capital Area MPO	HL-0127	Exempt	CRPDA, HF(M)					2024	\$5,750,000				HF(M) REPRESENTS HIGH-IMPACT LOW-COST FUNDS
JOHNSTON	SOUTH ROBERTSON STREET MAIN STREET		SOUTH ROBERTSON STREET AND AMELIA CHURCH ROAD FROM MAIN STREET TO KENMORE DRIVE. MAIN STREET FROM SOUTH ROBERTSON STREET TO SOUTH MOORE STREET IN CLAYTON. INSTALL CURB AND GUTTER, CONSTRUCT SIDEWALKS, AND IMPROVE INTERSECTION.		Highway	Locally Selected	4	Capital Area MPO	HL-0129	Division 4	L, TADA	2024	\$550,000					2024	\$700,000	\$1,250,000	
WAKE, JOHNSTON, FRANKLIN, GRANVILLE, HARNETT	VARIOUS	NCDOT	CAPITAL AREA METROPOLITAN PLANNING ORGANIZATION (CAMPO) SURFACE TRANSPORTATION BLOCK GRANT DIRECT ATTRIBUTABLE (DA) FUNDS - RESERVED FOR FUTURE PROGRAMMING.		Highway	Locally Selected	4, 5, 6	Capital Area MPO	U-4735	Division 4, 5, 6	BGDA					2028	\$77,938,000			\$77,938,000	

		BASIC PROJECT INFORMATION	N										FISC	CAL YEAR PROJECT PHA	ASE SCHEDULED TO S	TART				
COUNTY(S) ROUTE/CITY	RESPONSIBLE AGENCY	DESCRIPTION	LENGTH (MILES)	MODE	FUNDING PROGRAM	DIVISION(S)	MPOs/RPOs	PROJECT ID	STI CATEGORY FUNDED	FUNDING SOURCE (SEE FUNDING SOURCES TAB FOR MORE INFO)	RIGHT-OF-WAY PROJECTED SCHEDULE	TOTAL REMAINING FUNDS NEEDED FOR RIGHT-OF-WAY	UTILITIES PROJECTED SCHEDULE	TOTAL REMAINING FUNDS NEEDED FOR UTILITIES	CONSTRUCTION PROJECTED SCHEDULE	TOTAL REMAINING FUNDS NEEDED FOR CONSTRUCTION	PROJECTED SCHEDULE FOR OTHER ACTIVITIES	TOTAL REMAINING FUNDS FOR OTHER ACTIVITIES	TOTAL REMAINING FUNDS NEEDED	COMMENT
WAKE, JOHNSTON, FRANKLIN, GRANVILLE, HARNETT	NCDOT	CAPITAL AREA METROPOLITAN PLANNING ORGANIZATION (CAMPO) PLANNING (PL) SUPPLEMENT.		Highway	Locally Selected	4, 5, 6	Capital Area MPO	U-4850	Division 4, 5, 6	BGDA, L							2022	\$19,000,000	\$19,000,000	FORMERLY U-9999B - IN PROGRESS
WAKE, JOHNSTON, FRANKLIN, GRANVILLE, HARNETT	NCDOT	OPERATIONAL IMPROVEMENTS FOR SAFETY AND CONGESTION MITIGATION.		Highway	Locally Selected	4, 5, 6	Capital Area MPO	U-5118	Division 4, 5, 6	BGDA, L					2020	\$4,477,000			\$4,477,000	IN PROGRESS. PLANNING, DESIGN, RIGHT-OF- WAY AND CONSTRUCTION BY OTHERS.
JOHNSTON SR 1560 (RANCH ROAD EXTENSION)	NCDOT	US 70 BUSINESS/NC 42 TO SR 1560 (RANCH ROAD) IN CLAYTON. NEW LOCATION EXTENSION OF RANCH ROAD.	. 0.4	Highway	Locally Selected	4	Capital Area MPO	U-6223	Division 4	BGDA, HF, L, S	2021	\$2,169,000			2022	\$11,250,000			\$13,419,000	UNDER CONSTRUCTION. S FUNDING REFLECTS LEGISLATIVE CONTINGENCY FUNDS. HF FUNDING REFLECTS HIGH IMPACT- LOW COST HIGHWAY FUNDS.
WAKE, JOHNSTON, FRANKLIN, VARIOUS GRANVILLE	NCDOT	PROJECTS TO IMPROVE CONGESTION AND AIR QUALITY IN THE CAPITAL AREA MPO.		Highway	Other	4, 5	Capital Area MPO	C-5604	Exempt	BGDA, CMAQ, L	2020	\$1,188,000			2020	\$23,622,000	2020	\$4,081,000	\$28,891,000	IN PROGRESS
EDGECOMBE, NASH VARIOUS	NCDOT	PROJECTS TO IMPROVE CONGESTION AND AIR QUALITY IN THE ROCKY MOUNT MPO.		Highway	Other	4	Rocky Mount Urban Area MPO	C-5616	Exempt	CMAQ, L	2020	\$116,000			2020	\$910,000	2020	\$348,000	\$1,374,000	
JOHNSTON, EDGECOMBE, NASH	NCDOT	PROJECTS TO IMPROVE CONGESTION AND AIR QUALITY IN THE UPPER COASTAL PLAIN RPO.		Highway	Other	4	Upper Coastal Plain RPO	C-5619	Exempt	CMAQ, L	2020	\$420,000			2020	\$2,495,000	2020	\$1,260,000	\$4,175,000	
MARTIN, EDGECOMBE, WASHINGTON, DARE, TYRRELL, NASH	NCDOT	BROADBAND AND ITS INSTALLATION FROM I-95 INTERCHANGE TO NC 12.	145.54	Highway	Other	1, 4	Albemarle RPO, Mid-East RPO, Upper Coastal Plain RPO, Rocky Mount Urban Area MPO	HB-0001A	Statewide Mobility	DP, HSIP, T					2026	\$26,500,000			\$26,500,000	
COLUMBUS, ROBESON, CLEVELAND, ANSON, GASTON, POLK, SCOTLAND, HENDERSON, RICHMOND, RICHMOND, MECKLENBURG, BRUNSWICK, BUNCOMBE, UNION	NCDOT	I-40 IN ASHEVILLE TO I-140 IN WILMINGTON. IMPLEMEN BROADBAND, ITS, AND RESILIENCY IMPROVEMENTS.	NT 279.24	Highway	Other	3, 6, 8, 10, 12 13, 14	Lumber River RPO, Cape Fear RPO, Gaston-Cleveland-Lincoln MPO, Foothills RPO, French Broad River MPO, Rocky River RPO, Charlotte Regional TPO, Wilmington Urban Area MPO	HO-0002												DP REPRESENTS FEDERAL INFRA GRANT FUNDS.
MECKLENBURG, WAKE, GUILFORD, FORSYTH, DURHAM, CABARRUS, GASTON, JOHNSTON, UNION, CATAWBA, DAVIDSON, IREDELL, ORANGE, ROWAN, NASH, DAVIE, EDGECOMBE, GRANVILLE, HAYWOOD	NCDOT	NCDOT TRAFFIC SYSTEMS OPERATIONS. INSTALL STATEWIDE ITS DEVICE OPERATIONS.		Highway	Other	4, 5, 7, 9, 10, 12, 14	Charlotte Regional TPO, Capital Area MPO, Durham-Chapel Hill- Carrboro MPO, Winston-Salem Urban Area MPO, Greensboro Urban Area MPO, Cabarrus-Rowan MPO, High Point Urban Area MPO, Gaston-Cleveland-Lincoln MPO, Greater Hickory MPO, Rocky Mount Urban Area MP	но-0005	Exempt	CMAQ, S(M)					2022	\$21,605,000			\$21,605,000	UNDER CONSTRUCTION.
MECKLENBURG, WAKE, GUILFORD, FORSYTH, DURHAM, CABARRUS, GASTON, JOHNSTON, UNION, CATAWBA, DAVIDSON, IREDELL, ORANGE, ROWAN, LINCOLN, NASH, CHATHAM, DAVIE, EDGECOMBE, FRANKLIN, GRANVILLE, HAYWOOD, PERSON, SWAIN	NCDOT	NORTH CAROLINA AIR AWARENESS OUTREACH PROGRAI TO PROVIDE EDUCATION AND PRODUCE DAILY AIR QUALITY FORECAST.		Highway	Other	4, 5, 7, 8, 9, 10 12, 14	Charlotte Regional TPO, Capital Area MPO, Durham-Chapel Hill-Carrboro MPO, Cabarrus-Rowan MPO, Winston-Salem Urban Area MPO, Gaston-Cleveland-Lincoln MPO, Greensboro Urban Area MPO, High Point Urban Area MPO, Greater Hickory MPO, Kerr-Tar RPO, Rocky Mount	НО-0009	Exempt	CMAQ, L, S							2022	\$1,604,000	\$1,604,000	"S" FUNDING REFLECTS PARTICIPATION BY DAQ - IN PROGRESS
WAKE, IREDELL, MECKLENBURG, ROWAN, CLEVELAND, UNION, CABARRUS, GASTON, JOHNSTON, DURHAM, LINCOLN, FRANKLIN, ORANGE, CHATHAM, GRANVILLE, HARNETT		IMPLEMENT STATEWIDE TRAFFIC OPERATIONS ACTIVITIES SUCH AS TRAFFIC MANAGEMENT CENTERS, TRAVELER INFORMATION, INTELLIGENT TRANSPORTATION SYSTEM (ITS), AND TRAFFIC INCIDENT AND EVENT MANAGEMEN IN THE TRIANGLE AND METROLINA AREAS.	IS	Highway	Other	4, 5, 6, 7, 8, 9	Capital Area MPO, Charlotte Regional TPO, Gaston-Cleveland- Lincoln MPO, Cabarrus-Rowan MPO, Durham-Chapel Hill- Carrboro MPO	HO-0010A	Statewide Mobility	CRPANY, S(M)							2023	\$4,000,000	\$4,000,000	

			BASIC PROJECT INFORMATION	1		T								FISC	AL YEAR PROJECT PHA	ASE SCHEDULED TO	START	ı	ı		
COUNTY(S)	ROUTE/CITY	RESPONSIBLE AGENCY	DESCRIPTION	LENGTH (MILES)	MODE	FUNDING PROGRAM	DIVISION(S)	MPOs/RPOs	PROJECT ID	STI CATEGORY FUNDED	FUNDING SOURCE (SEE FUNDING SOURCES TAB FOR MORE INFO)	RIGHT-OF-WAY PROJECTED SCHEDULE	TOTAL REMAINING FUNDS NEEDED FOR RIGHT-OF-WAY	UTILITIES PROJECTED SCHEDULE	TOTAL REMAINING FUNDS NEEDED FOR UTILITIES	CONSTRUCTION PROJECTED SCHEDULE	TOTAL REMAINING FUNDS NEEDED FOR CONSTRUCTION	PROJECTED SCHEDULE FOR OTHER ACTIVITIES	TOTAL REMAINING FUNDS FOR OTHER ACTIVITIES	TOTAL REMAINING FUNDS NEEDED	COMMENT
ROBESON, CUMBERLAND, JOHNSTON, NASH, HALIFAX, WILSON, HARNETT, NORTHAMPTON	I-95	NCDOT	INSTALL BROADBAND FIBER ALONG I-95 FROM SOUTH CAROLINA LINE TO VIRGINIA STATE LINE.	181.34	Highway	Other	1, 4, 6	Upper Coastal Plain RPO, Lumber River RPO, Peanut Belt RPO, Fayetteville Area MPO, Mid- Carolina RPO, Rocky Mount Urban Area MPO	I-5986C	Statewide Mobility	DP, T					2021	\$34,667,000			\$34,667,000	UNDER CONSTRUCTION. LETTING COMBINED WITH R-5777D, HO-0002A, HO-0002B, AND HO-0002C. DP FUNDS REPRESENT FEDERAL INFRA GRANT FUNDS.
JOHNSTON	NC 42	NCDOT	US 70 AT CLAYTON TO EAST OF SR 1902 (GLEN LAUREL ROAD).	1.5	Highway	Pre-STI (Historic)	4	Capital Area MPO	R-3825A												COMPLETED.
LENOIR, WAYNE	NC 55	NCDOT	FROM .86 MILES WEST OF NC 903 TO NC 11. INSTALL RUMBLE STRIPS.	11.76	Highway	Safety	2, 4	Eastern Carolina RPO	HS-2002AD	Region A, B	HSIP					2025	\$380,000			\$380,000	
PITT, CRAVEN, EDGECOMBE	NC 43	NCDOT	NC 43 BETWEEN NC 118 IN CRAVEN COUNTY AND SR 1730 (HERMAN GARRIS ROAD) IN PITT COUNTY, NC 43 BETWEEN SR 1205 (ROCK SPRING ROAD) AND THE SOUTHERN LIMITS OF FALKLAND, AND NC 43 BETWEEN THE NORTHERN LIMITS OF FALKLAND IN PITT COUNTY AND NC 42 IN EDGECOMBE COUNTY. INSTALL RUMBLE STRIPES WITH SIX-INCH PAVEMENT MARKINGS.	33.01	Highway	Safety	2, 4	Mid-East RPO, Greenville Urban Area MPO, Down East RPO, Upper Coastal Plain RPO	HS-2002S	Region A, B	HSIP					2024	\$760,000			\$760,000	
EDGECOMBE, JOHNSTON, NASH, WAYNE, HALIFAX, WILSON	VARIOUS	NCDOT	SAFETY IMPROVEMENTS AT VARIOUS LOCATIONS IN DIVISION 4.		Highway	Safety	4	Upper Coastal Plain RPO, Peanut Belt RPO, Capital Area MPO, Eastern Carolina RPO, Goldsboro Urban Area MPO, Rocky Mount Urban Area MPO	HS-2004												
NASH	US 64	NCDOT	US 64 BUSINESS (SUNSET AVENUE) AT RIVER DRIVE/LAKE DRIVE IN ROCKY MOUNT. CONSTRUCT PEDESTRIAN CROSSING INCLUDING REFUGE ISLAND, SIDEWALK, RECTANGULAR RAPID-FLASHING BEACONS, AND CONVERSION OF FULL MOVEMENT MEDIAN OPENING TO LEFT-OVER INTO LAKE DRIVE AND REVERSING ONE-WAY TRAFFIC FLOW ON RIVER DRIVE.	0.5	Highway	Safety	4	Rocky Mount Urban Area MPO	HS-2004AA	Region A	HSIP					2024	\$215,000			\$215,000	
EDGECOMBE	US 64 BUSINESS (RALEIGH BOULEVARD)	NCDOT	AT NC 43 (FAIRVIEW ROAD) IN ROCKY MOUNT. INSTALL PEDESTRIAN SIGNAL HEADS.	0.5	Highway	Safety	4	Rocky Mount Urban Area MPO	HS-2004AB	Region A	HSIP					2024	\$28,000			\$28,000	
WAYNE	SR 1556 (WAYNE MEMORIAL DRIVE)	NCDOT	FROM US 70 BYPASS TO THE GREENE COUNTY LINE. INSTALL RUMBLE STRIPES WITH PAVEMENT MARKINGS.	7.3	Highway	Safety	4	Goldsboro Urban Area MPO	HS-2004AC	Division 4	HSIP					2024	\$210,000			\$210,000	
JOHNSTON	NC 39	NCDOT	FROM US 301 NORTH OF SELMA TO THE WAKE COUNT LINE. INSTALL RUMBLE STRIPS AND PAVEMENT MARKINGS.	18.5	Highway	Safety	4	Capital Area MPO, Upper Coastal Plain RPO	HS-2004AD	Region A	HSIP					2025	\$490,000			\$490,000	
NASH	NC 97	NCDOT	INSTALL LEFT TURN LANE AT NC 97 AND SR 1603 (OLD CARRIAGE ROAD).	0.5	Highway	Safety	4	Rocky Mount Urban Area MPO	HS-2004B	Region A	HSIP	2022	\$86,000			2022	\$205,000			\$291,000	UNDER CONSTRUCTION.
WAYNE	SR 1537 (AIRPORT ROAD)	NCDOT	INSTALL ALL WAY STOP AT SR 1537 (AIRPORT ROAD) AND SR 1545 (MT. CARMEL CHURCH ROAD).	0.5	Highway	Safety	4	Goldsboro Urban Area MPO	HS-2004C	Division 4	HSIP					2022	\$66,000			\$66,000	UNDER CONSTRUCTION.
WAYNE	SR 1002 (PIKEVILLE-PRINCETON ROAD)	NCDOT	INSTALL ALL WAY STOP WITH ISLAND AT SR 1002 (PIKEVILLE-PRINCETON ROAD) AND SR 1320 (HINNANT ROAD).	0.5	Highway	Safety	4	Eastern Carolina RPO	HS-2004D	Division 4	HSIP					2022	\$65,000			\$65,000	UNDER CONSTRUCTION.
WAYNE	NC 111	NCDOT	INSTALL ALL WAY STOP UTILIZING EXISTING OVERHEAD FLASHERS AT NC 111 AND SR 1754 (ZION CHURCH ROAD)	. 0.5	Highway	Safety	4	Eastern Carolina RPO	HS-2004E	Region A	HSIP					2022	\$152,000			\$152,000	UNDER CONSTRUCTION.
WILSON	SR 1103 (WIGGINS MILL ROAD)	NCDOT	INSTALL ALL WAY STOP UTILIZING EXISTING OVERHEAD FLASHERS AT SR 1103 (WIGGINS MILL ROAD) AND SR 1169 (RADFORD ROAD).	0.5	Highway	Safety	4	Upper Coastal Plain RPO	HS-2004F	Division 4	HSIP					2022	\$30,000			\$30,000	UNDER CONSTRUCTION. LETTING COMBINED WITH HS-2004G AND HS-2004H.
HALIFAX	NC 48	NCDOT	INSTALL ALL WAY STOP AND REVISE EXISTING OVERHEAD AND SHOULDER-MOUNTED FLASHERS AT NC 48 AND NC 903.	0.5	Highway	Safety	4	Peanut Belt RPO	HS-2004G	Region A	HSIP					2022	\$50,000			\$50,000	UNDER CONSTRUCTION. LETTING COMBINED WITH HS-2004F AND HS-2004H.
NASH	SR 1001 (OLD BAILEY HIGHWAY)	NCDOT	INSTALL ALL WAY STOP AT SR 1001 (OLD BAILEY HIGHWAY) AND SR 1717 (MACEDONIA ROAD / SANDY CROSS ROAD).	0.5	Highway	Safety	4	Upper Coastal Plain RPO	HS-2004H	Division 4	HSIP					2022	\$25,000			\$25,000	UNDER CONSTRUCTION. LETTING COMBINED WITH HS-2004F AND HS-2004G.
WAYNE	SR 1744 (INDIAN SPRINGS ROAD)	NCDOT	INSTALL ALL WAY STOP AT SR 1744 (INDIAN SPRINGS ROAD) AND SR 1941 (NORTHEAST CHURCH ROAD).	0.5	Highway	Safety	4	Eastern Carolina RPO	HS-2004I	Division 4	HSIP					2022	\$65,000			\$65,000	UNDER CONSTRUCTION.
HALIFAX, JOHNSTON	VARIOUS	NCDOT	INSTALL LONG LIFE PAVEMENT MARKINGS.		Highway	Safety	4	Peanut Belt RPO, Upper Coastal Plain RPO	HS-2004J	Division 4	HSIP					2022	\$5,246,000			\$5,246,000	UNDER CONSTRUCTION.
JOHNSTON	NC 242	NCDOT	CURVE IMPROVEMENTS BETWEEN 0.08 MILES AND 0.31 MILES NORTH OF SR 1116 (GODWIN LAKE ROAD).	0.23	Highway	Safety	4	Upper Coastal Plain RPO	HS-2004L	Region A	HSIP	2023	\$272,000			2023	\$542,000			\$814,000	UNDER CONSTRUCTION.
NASH	NC 48	NCDOT	INSTALL MINI ROUNDABOUTS ALONG NC 48 (GOLDROCK ROAD) AT WATERLOO DRIVE / ROUNDTREE DRIVE AND A GREYSON ROAD / CUNNINGHAM DRIVE.	T 0.5	Highway	Safety	4	Rocky Mount Urban Area MPO	HS-2004M	Region A	HSIP					2023	\$441,000			\$441,000	UNDER CONSTRUCTION.
NASH	SR 1700 (OAK LEVEL ROAD)	NCDOT	SR 1700 (OAK LEVEL ROAD) AT SR 1603 (OLD CARRIAGE ROAD). REVISE TRAFFIC SIGNAL.	0.5	Highway	Safety	4	Rocky Mount Urban Area MPO	HS-2004N	Division 4	HSIP					2023	\$351,000			\$351,000	UNDER CONSTRUCTION.
WILSON	SR 1320 (AIRPORT BOULEVARD)	NCDOT	SR 1320 (AIRPORT BOULEVARD) AT CHELSEA DRIVE AND SR 1320 (AIRPORT BOULEVARD) AT JETSTREAM DRIVE IN WILSON. INSTALL TRAFFIC SIGNALS.	0.5	Highway	Safety	4	Upper Coastal Plain RPO	HS-2004O	Division 4	HSIP			2023	\$140,000	2024	\$520,000			\$660,000	UNDER CONSTRUCTION.
JOHNSTON	US 301 (BRIGHTLEAF BOULEVARD)	NCDOT	US 301 (BRIGHTLEAF BOULEVARD) AT NORTH STREET IN SMITHFIELD. INSTALL / UPGRADE HIGH VISIBILITY CROSSWALKS, AUDIBLE COUNTDOWN PEDESTRIAN SIGNAL HEADS, PEDESTRIAN IMPROVEMENTS, TRAFFIC SIGNAL, AND TRAFFIC SIGNAL SYSTEM.	0.5	Highway	Safety	4	Upper Coastal Plain RPO	HS-2004P	Region A	HSIP					2023	\$350,000			\$350,000	UNDER CONSTRUCTION.
NASH	US 64	NCDOT	US 64 AT BRIDGES 630019 AND 630020 OVER TAR RIVER. PAVEMENT IMPROVEMENTS.	0.5	Highway	Safety	4	Upper Coastal Plain RPO	HS-2004Q	Region A	HSIP					2023	\$692,000			\$692,000	UNDER CONSTRUCTION.

			BASIC PROJECT INFORMATION	I I										FISC	CAL YEAR PROJECT PHA	SE SCHEDULED TO S	TART				
COUNTY(S)	ROUTE/CITY	RESPONSIBLE AGENCY	DESCRIPTION	LENGTH (MILES)	MODE	FUNDING PROGRAM	DIVISION(S)	MPOs/RPOs	PROJECT ID	STI CATEGORY FUNDED	FUNDING SOURCE (SEE FUNDING SOURCES TAB FOR MORE INFO)	RIGHT-OF-WAY PROJECTED SCHEDULE	TOTAL REMAINING FUNDS NEEDED FOR RIGHT-OF-WAY	UTILITIES PROJECTED SCHEDULE	TOTAL REMAINING FUNDS NEEDED FOR UTILITIES	CONSTRUCTION PROJECTED SCHEDULE	TOTAL REMAINING FUNDS NEEDED FOR CONSTRUCTION	PROJECTED SCHEDULE FOR OTHER ACTIVITIES	TOTAL REMAINING FUNDS FOR OTHER ACTIVITIES	TOTAL REMAINING FUNDS NEEDED	COMMENT
EDGECOMBE, HALIFAX	S 258	NCDOT	US 258 BETWEEN THE PITT COUNTY LINE AND US 64 IN EDGECOMBE COUNTY AND BETWEEN PRINCEVILLE AND SR 1102 (MULLIN ROAD) IN HALIFAX COUNTY. INSTALL LONG LIFE PAVEMENT MARKINGS, SNOWPLOWABLE PAVEMENT MARKERS, AND RUMBLE STRIPES.	31.69	Highway	Safety	4	Upper Coastal Plain RPO, Peanut Belt RPO	HS-2004R	Region A	HSIP					2023	\$780,000			\$780,000	UNDER CONSTRUCTION.
JOHNSTON SR	R 1902 (GLEN LAUREL ROAD)	NCDOT	SR 1902 (GLEN LAUREL ROAD) AT SR 1903 (VINSON ROAD). TRAFFIC SIGNAL INSTALLATION.	0.5	Highway	Safety	4	Capital Area MPO	HS-2004S	Division 4	HSIP					2023	\$350,000			\$350,000	UNDER CONSTRUCTION.
HALIFAX US	S 158	NCDOT	US 158 FROM EASTERN LITTLETON TOWN LIMITS AND 0.15 MILES WEST OF SR 1432 (EVERETTS SCHOOL ROAD). INSTALL RUMBLE STRIPES WITH SIX-INCH PAVEMENT MARKINGS.	9.41	Highway	Safety	4	Peanut Belt RPO	HS-2004T	Region A	HSIP					2024	\$230,000			\$230,000	UNDER CONSTRUCTION.
NASH, WILSON NC	C 58	NCDOT	NC 58 FROM NORTHERN STATONSBURG TOWN LIMITS TO 0.3 MILES NORTH OF SR 1622 (EVANSDALE ROAD) IN WILSON COUNTY. NC 58 FROM SOUTH OF SR 1314 (THOMPSON CHAPEL CHURCH ROAD) IN WILSON COUNTY TO SOUTHERN NASHVILLE TOWN LIMIT IN NASH COUNTY NC 58 FROM SOUTH OF SR 1004 (TAYLORS STORE ROAD) TO SOUTHERN CASTALIA TOWN LIMIT IN NASH COUNTY. INSTALL RUMBLE STRIPS WITH SIX-INCH PAVEMENT MARKINGS.	Υ (.	Highway	Safety	4	Upper Coastal Plain RPO, Rocky Mount Urban Area MPO	HS-2004U	Region A	HSIP					2024	\$690,000			\$690,000	UNDER CONSTRUCTION.
WAYNE, EDGECOMBE, NC WILSON	C 111	NCDOT	NC 111 FROM WAYNE/DUPLIN COUNTY LINE TO SR 1727 (DOLLARD TOWN ROAD). NC 111 FROM US 70 BYPASS OVERPASS TO NC 222. NC 111/NC 222 FROM FREMONT LIMITS TO SR 1513 (RED HILL ROAD). NC 111/NC 222 FROM STANTONSBURG LIMITS TO SARATOGA LIMITS. NC 111 FROM NC 222 IN WILSON COUNTY TO SR 1344 (SARA LEE ROAD) IN EDGECOMBE COUNTY. NC 111 FROM PRINCEVILLE TO EDGECOMBE/MARTIN COUNTY LINE. INSTALL RUMBLE STRIPS WITH SIX-INCH PAVEMENT MARKINGS.		Highway	Safety	4	Upper Coastal Plain RPO, Eastern Carolina RPO, Goldsboro Urban Area MPO	HS-2004V	Region A	HSIP					2024	\$2,161,000			\$2,161,000	UNDER CONSTRUCTION.
JOHNSTON US	S 70	NCDOT	US 70 AT US 70A/SR 2532 (WEST EDWARDS STREET) AND US 70 AT SR 2314 (PONDFIELD ROAD). INSTALL REDUCED CONFLICT INTERSECTION WITH WESTBOUND U-TURN AT SR 2314 (PONDFIELD ROAD).	0.38	Highway	Safety	4	Upper Coastal Plain RPO	HS-2004W	Statewide Mobility	HSIP					2024	\$800,000			\$800,000	
NASH, HALIFAX NC	C 43	NCDOT	NC 43 FROM 0.5 MILES NORTH OF SR 1425 (CASTALIA ROAD) IN NASH COUNTY TO NC 561 IN HALIFAX COUNTY. INSTALL RUMBLE STRIPS.	. 13.51	Highway	Safety	4	Upper Coastal Plain RPO, Peanut Belt RPO	HS-2004X	Region A	HSIP					2024	\$361,000			\$361,000	UNDER CONSTRUCTION.
JOHNSTON, NASH, WAYNE, WILSON, EDGECOMBE, HALIFAX	ARIOUS	NCDOT	194 FREEWAY RAMPS. INSTALL WRONG WAY PAVEMENT MARKINGS AND SIGNS	0.5	Highway	Safety	4	Upper Coastal Plain RPO, Peanut Belt RPO, Capital Area MPO, Eastern Carolina RPO, Goldsboro Urban Area MPO, Rocky Mount Urban Area MPO	HS-2004Y	Statewide Mobility	HSIP					2024	\$650,000			\$650,000	
NASH US	S 301	NCDOT	US 301 AT SR 1545 (BISHOP ROAD). INSTALL CROSSWALKS AND PEDESTRIAN SIGNAL HEADS.	0.5	Highway	Safety	4	Rocky Mount Urban Area MPO	HS-2004Z	Region A	HSIP					2024	\$17,000			\$17,000	
EDGECOMBE, JOHNSTON, NASH, WAYNE, HALIFAX, WILSON	ARIOUS	NCDOT	VULNERABLE ROAD USER PEDESTRIAN / BICYCLE IMPROVEMENT PROGRAM IN DIVISION 4.		Highway	Safety	4	Upper Coastal Plain RPO, Peanut Belt RPO, Capital Area MPO, Eastern Carolina RPO, Goldsboro Urban Area MPO, Rocky Mount Urban Area MPO	HS-2019												
EDGECOMBE, JOHNSTON, HALIFAX	ARIOUS	NCDOT	VULNERABLE ROAD USER PEDESTRIAN / BICYCLE IMPROVEMENT PROGRAM.		Highway	Safety	4	Upper Coastal Plain RPO, Goldsboro Urban Area MPO, Rocky Mount Urban Area MPO	HS-2019DIV	Division 4	VRU					2023	\$300,000			\$300,000	
EDGECOMBE, JOHNSTON, HALIFAX	ARIOUS	NCDOT	VULNERABLE ROAD USER PEDESTRIAN / BICYCLE IMPROVEMENT PROGRAM.		Highway	Safety	4	Upper Coastal Plain RPO, Goldsboro Urban Area MPO, Rocky Mount Urban Area MPO	HS-2019REG	Region A	VRU					2023	\$300,000			\$300,000	
EDGECOMBE, JOHNSTON, HALIFAX	ARIOUS	NCDOT	VULNERABLE ROAD USER PEDESTRIAN / BICYCLE IMPROVEMENT PROGRAM.		Highway	Safety	4	Upper Coastal Plain RPO, Goldsboro Urban Area MPO, Rocky Mount Urban Area MPO	HS-2019SW	Statewide Mobility	VRU					2023	\$400,000			\$400,000	
EDGECOMBE, JOHNSTON, NASH, WAYNE, HALIFAX, WILSON	ARIOUS	NCDOT	SAFETY IMPROVEMENTS AT VARIOUS LOCATIONS IN DIVISION 4.		Highway	Safety	4	Upper Coastal Plain RPO, Peanut Belt RPO, Capital Area MPO, Eastern Carolina RPO, Goldsboro Urban Area MPO, Rocky Mount Urban Area MPO	HS-2404												PROGRAMMED FOR PRELIMINARY ENGINEERING ONLY. INDIVIDUAL PROJECTS AND FUNDING TO BE REQUESTED IN THE FUTURE AS NEEDED.
WAYNE NO	C 55	NCDOT	SR 1006 (GRANTHAM SCHOOL ROAD) INTERSECTION. REALIGN INTERSECTION.	0.5	Highway	Safety	4	Eastern Carolina RPO	HS-2404A	Region A	HSIP	2025	\$75,000	2025	\$96,000	2026	\$524,000			\$695,000	
EDGECOMBE, JOHNSTON, NASH, WAYNE, HALIFAX, WILSON	ARIOUS	NCDOT	DIVISION 4 RUMBLE STRIPS, GUARDRAIL, SAFETY AND LIGHTING IMPROVEMENTS AT SELECTED LOCATIONS.		Highway	Safety	4	Upper Coastal Plain RPO, Eastern Carolina RPO, Goldsboro Urban Area MPO, Peanut Belt RPO, Rocky Mount Urban Area MPO	W-5204												DIVISION PURCHASE ORDER CONTRACT (DPOC) - IN PROGRESS
JOHNSTON, WILSON VA	ARIOUS	NCDOT	DIVISION 4 RUMBLE STRIPS, GUARDRAIL, SAFETY AND LIGHTING IMPROVEMENTS AT SELECTED LOCATIONS.		Highway	Safety	4	Capital Area MPO, Upper Coastal Plain RPO	W-5204DIV	Division 4											
JOHNSTON SR	R 1524 (OLD DRUG STORE ROAD)	NCDOT	IMPROVE SUPERELEVATION IN CURVE ON SR 1524 (OLD DRUG STORE ROAD) SOUTH OF SR 1525 (CORNWALLIS ROAD). INSTALL SIGNAL AT INTERSECTION OF SR 1524 (OLD DRUG STORE ROAD) AND SR 1525 (CORNWALLIS ROAD).	0.5	Highway	Safety	4	Capital Area MPO	W-5204E	Division 4	HSIP	2023	\$200,000			2024	\$650,000			\$850,000	RIGHT-OF-WAY IN PROGRESS.
JOHNSTON, WILSON VA	ARIOUS	NCDOT	DIVISION 4 RUMBLE STRIPS, GUARDRAIL, SAFETY AND LIGHTING IMPROVEMENTS AT SELECTED LOCATIONS.		Highway	Safety	4	Capital Area MPO, Upper Coastal Plain RPO	W-5204REG	Region A											

			BASIC PROJECT INFORMATION	N										FISC	CAL YEAR PROJECT PH	ASE SCHEDULED TO S	START				
COUNTY(S)	ROUTE/CITY	RESPONSIBLE AGENCY	DESCRIPTION	LENGTH (MILES)	MODE	FUNDING PROGRAM	DIVISION(S)	MPOs/RPOs	PROJECT ID	STI CATEGORY FUNDED	FUNDING SOURCE (SEE FUNDING SOURCES TAB FOR MORE INFO)	RIGHT-OF-WAY PROJECTED SCHEDULE	TOTAL REMAINING FUNDS NEEDED FOR RIGHT-OF-WAY	UTILITIES PROJECTED SCHEDULE	TOTAL REMAINING FUNDS NEEDED FOR UTILITIES	CONSTRUCTION PROJECTED SCHEDULE	TOTAL REMAINING FUNDS NEEDED FOR CONSTRUCTION		TOTAL REMAINING FUNDS FOR OTHER ACTIVITIES	TOTAL REMAINING FUNDS NEEDED	COMMENT
EDGECOMBE, JOHNSTON, NASH, WAYNE, HALIFAX, WILSON	VARIOUS	NCDOT	SAFETY IMPROVEMENTS AT VARIOUS LOCATIONS IN DIVISION 4.		Highway	Safety	4	Upper Coastal Plain RPO, Eastern Carolina RPO, Goldsboro Urban Area MPO, Peanut Belt RPO, Rocky Mount Urban Area MPO	W-5704												IN PROGRESS
EDGECOMBE, JOHNSTON, NASH, WAYNE, HALIFAX, WILSON	VARIOUS	NCDOT	SAFETY IMPROVEMENTS AT VARIOUS LOCATIONS.		Highway	Safety	4	Upper Coastal Plain RPO, Eastern Carolina RPO, Goldsboro Urban Area MPO, Peanut Belt RPO, Rocky Mount Urban Area MPO	W-5704DIV	Division 4	HSIP	2020	\$144,000			2022	\$360,000			\$504,000	
JOHNSTON	SR 1700 (COVERED BRIDGE ROAD)	NCDOT	SAFETY IMPROVEMENTS FROM 0.1 MILES EAST OF SR 1003 (BUFFALO ROAD) TO 0.1 MILES WEST OF SR 2685 (HELENA LANE).	1.41	Highway	Safety	4	Capital Area MPO	W-5704E	Division 4	HSIP, T	2023	\$1,800,000			2025	\$12,600,000			\$14,400,000	
WAYNE	SR 1927 (GENOA ROAD)	NCDOT	SR 1927 (GENOA ROAD) AT CRESCENT DRIVE. INTERSECTION IMPROVEMENTS.	0.5	Highway	Safety	4	Goldsboro Urban Area MPO	W-5704K	Division 4	HSIP					2024	\$274,000	ı l		\$274,000	UNDER CONSTRUCTION.
EDGECOMBE, JOHNSTON, NASH, WAYNE, HALIFAX, WILSON	VARIOUS	NCDOT	SAFETY IMPROVEMENTS AT VARIOUS LOCATIONS.		Highway	Safety	4	Upper Coastal Plain RPO, Eastern Carolina RPO, Goldsboro Urban Area MPO, Peanut Belt RPO, Rocky Mount Urban Area MPO	W-5704REG	Region A	HSIP	2022	\$30,000			2020	\$455,000			\$485,000	
EDGECOMBE, JOHNSTON, NASH, WAYNE, HALIFAX, WILSON	VARIOUS	NCDOT	SAFETY IMPROVEMENTS AT VARIOUS LOCATIONS.		Highway	Safety	4	Upper Coastal Plain RPO, Eastern Carolina RPO, Goldsboro Urban Area MPO, Peanut Belt RPO, Rocky Mount Urban Area MPO	W-5704SW	Statewide Mobility	HSIP	2022	\$40,000			2022	\$480,000			\$520,000	
EDGECOMBE, JOHNSTON, NASH, WAYNE, HALIFAX, WILSON	VARIOUS	NCDOT	SAFETY IMPROVEMENTS AT VARIOUS LOCATIONS IN DIVISION 4.		Highway	Safety	4	Upper Coastal Plain RPO, Eastern Carolina RPO, Goldsboro Urban Area MPO, Peanut Belt RPO, Rocky Mount Urban Area MPO	W-5804												
WILSON	US 301	NCDOT	US 301 AT NC 581. CONSTRUCT A REDUCED CONFLICT INTERSECTION WITH TRUCK BULB-OUTS AT THE ADJACENT U-TURN POINTS.	1	Highway	Safety	4	Upper Coastal Plain RPO	W-5804A	Region A	HSIP	2021	\$100,000			2022	\$2,584,000)		\$2,684,000	UNDER CONSTRUCTION.
NASH	NC 43	NCDOT	NC 43 AT SR 1500 (SWIFT CREEK SCHOOL ROAD). REALIGINTERSECTION.	0.75	Highway	Safety	4	Upper Coastal Plain RPO	W-5804B	Region A	HSIP	2023	\$45,000			2023	\$892,000	1		\$937,000	UNDER CONSTRUCTION.
JOHNSTON	1-40	NCDOT	ACCESS IMPROVEMENTS IN THE VICINITY OF EXISTING I- 40/NC 42 INTERCHANGE (EXIT 312).	1	Highway	STI (Prioritization)	4	Capital Area MPO	I-4739	Statewide Mobility	NHP	2019	\$19,305,000			2018	\$40,137,000			\$59,442,000	UNDER CONSTRUCTION. DESIGN BUILD PROJECT. COORDINATE WITH I-5111. GARVEE BOND FUNDING: \$15M FOR RIGHT-OF-WAY, PAYBACK FY 2019 - 2033.
WAKE, JOHNSTON	1-40	NCDOT	I-440 / US 64 (EXIT 301) TO NC 42 (EXIT 312). ADD 2 GENERAL-PURPOSE LANES IN EACH DIRECTION.	10.71	Highway	STI (Prioritization)	4, 5	Capital Area MPO	I-5111												UNDER CONSTRUCTION. DESIGN-BUILD PROJECT. GARVEE BOND FUNDING: \$15M FOR RIGHT-OF-WAY, PAYBACK 2019-2033.
JOHNSTON	1-40	NCDOT	WAKE COUNTY LINE TO NC 42.	1.55	Highway	STI (Prioritization)	4	Capital Area MPO	I-5111REG	Region A	NHP	2019	\$3,479,000			2018	\$23,795,000 \$44,448,000				SEE PARENT PROJECT FOR GARVEE DETAILS.
	I-95	NCDOT NCDOT	US 70 BUSINESS. UPGRADE INTERCHANGE. US 701/NC 96. CONSTRUCT INTERCHANGE.	1	Highway Highway	STI (Prioritization) STI (Prioritization)	4	Upper Coastal Plain RPO Upper Coastal Plain RPO	I-5972 I-5974	Region A Region A	NHP NHP, T	2026	\$13,920,000	2026	\$2,026,000	2024	\$44,448,000			\$44,448,000	RIGHT-OF-WAY IN PROGRESS
CUMBERLAND, HARNETT, JOHNSTON	1-95	NCDOT	I-95 BUSINESS/US 301 (EXIT 56) TO I-40 (EXIT 81). WIDEN TO EIGHT LANES.	N 26	Highway	STI (Prioritization)	4, 6	Mid-Carolina RPO, Fayetteville Area MPO, Upper Coastal Plain RPO	I-5986												
HARNETT, JOHNSTON	1-95	NCDOT	SR 1002 (LONG BRANCH ROAD - EXIT 71) TO I-40 (EXIT 81). WIDEN TO EIGHT LANES.	10.72	Highway	STI (Prioritization)	4, 6	Mid-Carolina RPO, Upper Coastal	I-5986B	Statewide Mobility	Т	2020	\$42,100,000	2020	\$700,000	2022	\$92,456,000			\$135,256,000	UNDER CONSTRUCTION. LETTING TO BE COMBINED WITH I-5878 AND I-5883.
HARNETT, JOHNSTON	I-95	NCDOT	SR 1001 (LONG BRANCH ROAD - EXIT 71) TO I-40 (EXIT 81). CLEARING FOR UTILITIES.	10.72	Highway	STI (Prioritization)	4, 6	Mid-Carolina RPO, Upper Coastal	I-5986BA	Statewide Mobility	Т					2020	\$144,000			\$144,000	UNDER CONSTRUCTION.
JOHNSTON	I-95	NCDOT	SR 1007 (BROGDEN ROAD). IMPROVE INTERCHANGE.	1	Highway	STI (Prioritization)	4	Upper Coastal Plain RPO	I-6061	Division 4	Т	2027	\$1,300,000	2027	\$1,900,000	2029	\$17,198,000			\$20,398,000	
WAKE, JOHNSTON	NEW ROUTE (FUTURE NC 540)	NCDOT	SOUTHERN WAKE FREEWAY / TRIANGLE EXPRESSWAY SOUTHEAST EXTENSION (RALEIGH OUTER LOOP), EAST O US 401 TO 1-40. CONSTRUCT FREEWAY ON NEW LOCATION.	DF 8.64	Highway	STI (Prioritization)	4, 5	Capital Area MPO	R-2828	Statewide Mobility	NHP					2019	\$135,750,000			\$135,750,000	UNDER CONSTRUCTION. COORDINATE WITH I-5111. NORTH CAROLINA TURNPIKE AUTHORITY DESIGN-BUILD PROJECT.
JOHNSTON	NC 42	NCDOT	NC 50 TO US 70 BUSINESS. WIDEN TO MULTI-LANES.	8.64	Highway	STI (Prioritization)	4	Capital Area MPO	R-3410	Region A	BGANY	2027	\$14,697,000	2027	\$19,600,000	2029	\$74,200,000			\$108,497,000	
HALIFAX	NEW ROUTE	NCDOT	NC 125 TO SOUTH OF US 158. CONSTRUCT THREE LANE FACILITY ON NEW LOCATION.	1.49	Highway	STI (Prioritization)	4	Peanut Belt RPO	R-3822	Division 4											UNDER CONSTRUCTION. COMBINED FOR LETTING WITH U-5725. CONSTRUCTION FUNDS SHOWN UNDER U-5725.
JOHNSTON	NC 42	NCDOT	US 70 TO SR 1003 (BUFFALO ROAD). WIDEN TO MULTI- LANES.	6.1	Highway	STI (Prioritization)	4	Capital Area MPO	R-3825												
JOHNSTON	NC 42	NCDOT	EAST OF SR 1902 (GLEN LAUREL ROAD) TO SR 1003 (BUFFALOE ROAD).	4.35	Highway	STI (Prioritization)	4	Capital Area MPO	R-3825B	Division 4	Т					2019	\$68,448,000			\$68,448,000	UNDER CONSTRUCTION. BUILD NC BOND FUNDING: \$16,239,286.10 FOR CON PAYBACK 2019 - 2033 (FY 2019 / YR 1 SALE); \$17,683,202 FOR CON PAYBACK 2021 - 2035 (FY 2021 / YR 2&3 SALE).
JOHNSTON	SR 1003 (BUFFALO ROAD)	NCDOT	US 70 TO SR 1934 (OLD BEULAH ROAD). WIDEN TO THRE LANES.	1.27	Highway	STI (Prioritization)	4	Upper Coastal Plain RPO	R-5718	Division 4	BGANY, T	2022	\$6,937,000	2022	\$1,190,000	2025	\$14,301,000			\$22,428,000	RIGHT-OF-WAY IN PROGRESS.
NASH	SR 1770 (EASTERN AVENUE)	NCDOT	SR 1003 (RED OAK ROAD) TO SR 1603 (OLD CARRIAGE ROAD) IN ROCKY MOUNT. WIDEN TO MULTI-LANES.	2.41	Highway	STI (Prioritization)	4	Rocky Mount Urban Area MPO	R-5720	Division 4	Т	2020	\$12,252,000	2020	\$1,470,000					\$13,722,000	UNDER CONSTRUCTION. DESIGN-BUILD PROJECT. COMBINED WITH U-5026 FOR LETTING. CONSTRUCTION FUNDS SHOWN UNDER U-5026.
JOHNSTON	NC 242	NCDOT	SR 1168 (TARHEEL ROAD) TO I-40. WIDEN ROADWAY.	0.65	Highway	STI (Prioritization)	4	Upper Coastal Plain RPO	R-5761	Division 4	Т	2027	\$2,200,000	2027	\$500,000	2029	\$13,300,000			\$16,000,000	
CRAVEN, JOHNSTON, WAYNE, LENOIR, CARTERET, WAKE	US 70	NCDOT	INSTALL BROADBAND FIBER ALONG US 70 FROM I-40 TO PORT OF MOREHEAD CITY.	138.47	Highway	STI (Prioritization)	2, 4, 5	Down East RPO, Eastern Carolina RPO, New Bern Area MPO, Upper Coastal Plain RPO, Goldsboro Urban Area MPO, Capital Area	R-5777D	Statewide Mobility	DP, T					2021	\$33,500,000			\$33,500,000	UNDER CONSTRUCTION. LETTING TO BE COMBINED WITH 1-5986C, HO-0002A, HO-0002B, AND HO-0002C. DP FUNDS REPRESENT FEDERAL INFRA GRANT FUNDS.
											i .					1	1	1			

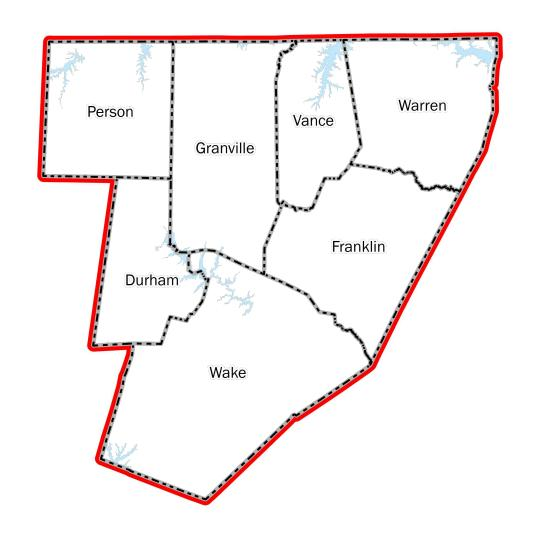
			BASIC PROJECT INFORMATION											FIS	CAL YEAR PROJECT PHA	SE SCHEDULED TO S	TART				
COUNTY(S)	ROUTE/CITY	RESPONSIBLE AGENCY	DESCRIPTION	LENGTH (MILES)	MODE	FUNDING PROGRAM	DIVISION(S)	MPOs/RPOs	PROJECT ID	STI CATEGORY FUNDED	FUNDING SOURCE (SEE FUNDING SOURCES TAB FOR MORE INFO)	RIGHT-OF-WAY PROJECTED SCHEDULE	TOTAL REMAINING FUNDS NEEDED FOR RIGHT-OF-WAY	UTILITIES PROJECTED SCHEDULE	TOTAL REMAINING FUNDS NEEDED FOR UTILITIES	CONSTRUCTION PROJECTED SCHEDULE	TOTAL REMAINING FUNDS NEEDED FOR CONSTRUCTION	PROJECTED SCHEDULE FOR OTHER ACTIVITIES	TOTAL REMAINING FUNDS FOR OTHER ACTIVITIES	TOTAL REMAINING FUNDS NEEDED	COMMENT
WAYNE, JOHNSTON	US 70	NCDOT	US 70 BYPASS TO EAST OF SR 2314 (PONDFIELD ROAD). UPGRADE TO FREEWAY STANDARDS.	7.2	Highway	STI (Prioritization)	4	Upper Coastal Plain RPO, Eastern Carolina RPO, Goldsboro Urban Area MPO	R-5829												
WAYNE, JOHNSTON	us 70	NCDOT	US 70 BYPASS TO WEST OF SR 2372 (EDWARDS ROAD / NORTH PEARL STREET). UPGRADE TO FREEWAY STANDARDS.	5.1	Highway	STI (Prioritization)	4	Eastern Carolina RPO, Goldsboro Urban Area MPO, Upper Coastal Plain RPO	R-5829A	Statewide Mobility	Т	FUNDED FOR PRELIMINARY ENGINEERING ONL	\$40,072,000 Y	FUNDED FOR PRELIMINARY ENGINEERING ONL	\$7,908,000 Y	FUNDED FOR PRELIMINARY ENGINEERING ONLY	\$101,598,000)		\$149,578,000	
JOHNSTON	US 70	NCDOT	WEST OF SR 2372 (EDWARDS ROAD / NORTH PEARL STREET) TO EAST OF SR 2314 (PONDFIELD ROAD). UPGRADE TO FREEWAY STANDARDS.	2.22	Highway	STI (Prioritization)	4	Upper Coastal Plain RPO	R-5829B	Statewide Mobility	Т	FUNDED FOR PRELIMINARY ENGINEERING ONL	\$13,077,000 Y	FUNDED FOR PRELIMINARY ENGINEERING ONL	\$4,774,000 Y	FUNDED FOR PRELIMINARY ENGINEERING ONLY	\$71,901,000			\$89,752,000)
WAYNE, GREENE	US 13	NCDOT	SR 1572 (SAULSTON ROAD) TO SR 1700 (RODELL BARROW ROAD). MODERNIZE ROADWAY.	3.64	Highway	STI (Prioritization)	2, 4	Goldsboro Urban Area MPO, Eastern Carolina RPO	R-5853	Division 2, 4	BGANY	2025	\$2,488,000	2025	\$3,040,000	2027	\$8,800,000)		\$14,328,000	0
EDGECOMBE	US 258	NCDOT	SR 1601 (COLONIAL ROAD) TO US 64. WIDEN ROADWAY.	1.77	Highway	STI (Prioritization)	4	Upper Coastal Plain RPO	R-5949	Division 4	Т	2027	\$1,901,000	2027	\$900,000	2029	\$25,400,000)		\$28,201,000	
JOHNSTON	SR 1501 (SWIFT CREEK ROAD)	NCDOT	AIRPORT INDUSTRIAL DRIVE TO DRIVEWAY JUST NORTH OF JOHNSTON COUNTY AIRPORT. WIDEN ROADWAY.	0.29	Highway	STI (Prioritization)	4	Upper Coastal Plain RPO	R-5950	Division 4	Т	2027	\$2,000,000	2027	\$1,222,000	2029	\$3,600,000)		\$6,822,000	0
NASH	NC 43	NCDOT	SR 1613 (WOODRUFF AVENUE) TO I-95. WIDEN TO MULTI-LANES.	0.61	Highway	STI (Prioritization)	4	Upper Coastal Plain RPO	U-2561	Division 4											
NASH	NC 43	NCDOT	SR 1613 (WOODRUFF AVENUE) TO I-95.	1.65	Highway	STI (Prioritization)	4	Upper Coastal Plain RPO	U-2561C	Division 4	BGLT5	2026	\$3,131,000	2026	\$2,968,000	2028	\$7,601,000			\$13,700,000) LINDER CONCERNATION BUT 2 NO 2017
WAYNE	US 117 BUS/US 117 (N. WILLIAMS STREET)	NCDOT	FROM NORTH OF US 70 TO SR 1571 (TOMMY'S ROAD) IN GOLDSBORO. WIDEN TO FOUR LANES AND MAKE SAFETY IMPROVEMENTS.	0.96	Highway	STI (Prioritization)	4	Goldsboro Urban Area MPO	U-2714	Region A	L, T	2020	\$3,510,000			2020	\$24,687,000	2020	\$4,290,000	\$32,487,000	UNDER CONSTRUCTION. BUILD NC BOND FUNDING: \$3,291,791 FOR PE, \$2,733,041.73 FOR ROW PAYBACK 2020 - 2034 (FY 2019 / YR 1 SALE); \$41,064 FOR PE, \$13,115,419 FOR CON PAYBACK 2021 - 2035 (FY 2021 / YR 2&3 SALE).
WAYNE, DUPLIN, SAMPSON	US 117 (FUTURE I-795)	NCDOT	I-40 TO I-795. UPGRADE ROADWAY TO INTERSTATE STANDARDS, PART ON NEW LOCATION.	24.3	Highway	STI (Prioritization)	3, 4	Goldsboro Urban Area MPO, Eastern Carolina RPO, Mid-Carolina RPO	U-3125												
WAYNE, DUPLIN	US 117 (FUTURE I-795)	NCDOT	SR 1006 (WEST TRADE STREET) TO NORTH OF SR 1135 (COUNTRY CLUB ROAD).	6.73	Highway	STI (Prioritization)	3, 4	Eastern Carolina RPO	U-3125B	Not Funded	NHP	NOT FUNDED	\$25,266,000	NOT FUNDED	\$10,475,000	NOT FUNDED	\$73,300,000	NOT FUNDED		\$109,041,000	PROGRAMMED FOR PLANNING AND ENVIRONMENTAL STUDY ONLY.
WAYNE	US 117 (FUTURE I-795)	NCDOT	NORTH OF SR 1135 (COUNTRY CLUB ROAD) TO SOUTH OF SR 1129 (SOUTH LANDFILL ROAD).	3.61	Highway	STI (Prioritization)	4	Goldsboro Urban Area MPO, Eastern Carolina RPO	U-3125C	Region A	NHP	2026	\$100,000	2026	\$138,000	2028	\$13,300,000			\$13,538,000	0
WAYNE	US 117 (FUTURE I-795)	NCDOT	SOUTH OF SR 1129 (SOUTH LANDFILL ROAD) TO SOUTH OF SR 1927 (GENOA ROAD).	2.42	Highway	STI (Prioritization)	4	Goldsboro Urban Area MPO	U-3125D	Region A	NHP	2027	\$13,530,000	2027	\$2,172,000	2029	\$59,400,000)		\$75,102,000)
WAYNE	US 117 (FUTURE I-795)	NCDOT	SOUTH OF SR 1927 (GENOA ROAD) TO NORTH OF NC 581 (ARRINGTON BRIDGE ROAD).	1.82	Highway	STI (Prioritization)	4	Goldsboro Urban Area MPO	U-3125E	Not Funded	NHP	NOT FUNDED	\$35,788,000	NOT FUNDED	\$1,513,000	NOT FUNDED	\$135,500,000	NOT FUNDED		\$172,801,000	0
WAYNE	US 117 (FUTURE I-795)	NCDOT	NORTH OF NC 581 (ARRINGTON BRIDGE ROAD) TO I-795.	3.48	Highway	STI (Prioritization)	4	Goldsboro Urban Area MPO	U-3125F	Not Funded	NHP	NOT FUNDED	\$20,760,000	NOT FUNDED	\$4,729,000	NOT FUNDED	\$62,700,000	NOT FUNDED		\$88,189,000)
WAYNE	US 13 (BERKELEY BOULEVARD)	NCDOT	SR 1560 (ROYAL AVENUE) TO NORTH OF SR 1572 (SAULSTON ROAD) IN GOLDSBORO. WIDEN TO MULTI- LANES.	3	Highway	STI (Prioritization)	4	Goldsboro Urban Area MPO	U-3609												
WAYNE	US 13 (BERKELEY BOULEVARD)	NCDOT	FROM SR 1003 (NEW HOPE ROAD) TO US 70 BYPASS WITH INTERSECTION IMPROVEMENTS AT SR 1572 (SAULSTON ROAD). WIDEN TO FOUR LANES.	3.46	Highway	STI (Prioritization)	4	Goldsboro Urban Area MPO	U-3609B	Region A	Т	2020	\$23,339,000	2020	\$3,750,000	2025	\$32,070,000	2020	\$2,400,000	\$61,559,000	RIGHT-OF-WAY IN PROGRESS. BUILD NC BOND FUNDING: \$1,862,685 FOR PE, \$1,253.83 FOR ROW PAYBACK 2020 - 2034 (FY 2019 / YR 1 SALE); \$10,000,000 FOR CONSTRUCTION PAYBACK 2025 - 2039 (FY 2025 / YR 5 SALE).
WAYNE	US 13 (BERKELEY BOULEVARD)	NCDOT	REALIGNMENT OF HOOD SWAMP ROAD.	0.19	Highway	STI (Prioritization)	4	Goldsboro Urban Area MPO	U-3609BA	Region A	Т					2022	\$2,030,000)		\$2,030,000	UNDER CONSTRUCTION.
WAYNE	US 70 BUSINESS (EAST ASH STREET)	NCDOT	SR 1711 (SOUTH OAK FOREST ROAD) TO US 70 BYPASS. WIDEN TO THREE LANES.	1.88	Highway	STI (Prioritization)	4	Goldsboro Urban Area MPO	U-4407	Region A	Т	2026	\$3,979,000	2026	\$2,090,000	2028	\$17,499,000)		\$23,568,000)
EDGECOMBE	NC 111 (WILSON STREET)	NCDOT	US 64 ALTERNATE (WESTERN BOULEVARD) TO NC 122 (MCNAIR ROAD). WIDEN TO THREE LANES.	2.28	Highway	STI (Prioritization)	4	Upper Coastal Plain RPO	U-4424	Division 4	Т					2023	\$20,000,000)		\$20,000,000	UNDER CONSTRUCTION.
WAYNE	SR 1556 (WAYNE MEMORIAL DRIVE)	NCDOT	SR 1003 (NEW HOPE ROAD) TO US 70 IN GOLDSBORO. WIDEN TO FOUR LANES.	0.87	Highway	STI (Prioritization)	4	Goldsboro Urban Area MPO	U-4753	Division 4	Т	2019	\$4,180,000			2026	\$8,260,000			\$12,440,000	RIGHT-OF-WAY IN PROGRESS.
EDGECOMBE	SR 1250 (SPRINGFIELD ROAD)	NCDOT	US 64 ALTERNATE TO SR 1243 (LEGGETT ROAD). WIDEN TO THREE LANES.	1.26	Highway	STI (Prioritization)	4	Rocky Mount Urban Area MPO	U-4762	Division 4	Т					2019	\$6,255,000	2021	\$1,995,000	\$8,250,000	COMPLETE. BUILD NC BOND FUNDING: \$2,244,841.69 FOR CON PAYBACK 2019 - 2033 (FY 2019 / YR 1 SALE); \$1,547,726 FOR PE, \$2,609,121 FOR CON PAYBACK 2021 - 2035 (FY 2021 / YR 2&3 SALE).
NASH	I-95	NCDOT	SR 1770 (SUNSET AVENUE) IN ROCKY MOUNT. CONVERT GRADE SEPARATION TO AN INTERCHANGE.	1	Highway	STI (Prioritization)	4	Rocky Mount Urban Area MPO	U-5026	Division 4	L, T	2020	\$33,837,000	2020	\$336,000	2020	\$76,136,000			\$110,309,000	UNDER CONSTRUCTION. DESIGN-BUILD PROJECT. COMBINED WITH R-5720 FOR DETTING. BUILD NC BOND FUNDING: \$20,595,497.59 FOR CON PAYBACK 2021 - 2035 (FY 2021 / YR 2&3 SALE).
WAYNE	US 13 (BERKELEY BOULEVARD)	NCDOT	REALIGNMENT OF SR 1709 (CENTRAL HEIGHTS ROAD) AT BERKELEY BOULEVARD IN GOLDSBORO.	0.62	Highway	STI (Prioritization)	4	Goldsboro Urban Area MPO	U-5724	Region A	Т					2023	\$19,839,000			\$19,839,000	UNDER CONSTRUCTION.
HALIFAX	NC 125	NCDOT	I-95 TO SR 1745 (OLD FARM ROAD). WIDEN TO FOUR LANES.	1.63	Highway	STI (Prioritization)	4	Peanut Belt RPO	U-5725	Division 4	T					2019	\$27,240,000	2021	\$2,130,000	\$29,370,000	UNDER CONSTRUCTION. COMBINED FOR LETTING WITH R-3822. BUILD NC BOND FUNDING: \$1,652,087 FOR PE, \$11,562,760 FOR CON, PAYBACK 2021 - 2035 (FY 2021 / SALE YEARS 2&3).
JOHNSTON	US 301/NC 39/NC 96	NCDOT	SR 1623 (BOOKER DAIRY ROAD) TO SR 2302 (RICKS ROAD). CONSTRUCT ACCESS MANAGEMENT IMPROVEMENTS.	1.58	Highway	STI (Prioritization)	4	Upper Coastal Plain RPO	U-5726	Division 4	BG5T50	2025	\$11,200,000	2025	\$1,400,000	2028	\$14,600,000)		\$27,200,000)
WILSON	SR 1309 (BLOOMERY ROAD) / SR 1382 (PACKHOUSE ROAD)	NCDOT	US 264 ALTERNATE TO NC 58. WIDEN AND UPGRADE FACILITY.	3.46	Highway	STI (Prioritization)	4	Upper Coastal Plain RPO	U-5794	Not Funded	T	NOT FUNDED	\$1,000,000	NOT FUNDED	\$946,000	NOT FUNDED	\$9,199,000	NOT FUNDED		\$11,145,000	0
WAYNE	US 117	NCDOT	SR 1120 (O'BERRY ROAD) IN GOLDSBORO. CONSTRUCT INTERCHANGE.	1	Highway	STI (Prioritization)	4	Goldsboro Urban Area MPO	U-5796	Division 4											UNDER CONSTRUCTION.
NASH	NC 48	NCDOT	NC 4 INTERSECTION. CONSTRUCT ROUNDABOUT.	0.42	Highway	STI (Prioritization)	4	Rocky Mount Urban Area MPO	U-5911	Division 4	Т	2025	\$69,000	2025	\$2,136,000	2027	\$5,625,000)		\$7,830,000	0
WILSON JOHNSTON	US 264 ALTERNATE (RALEIGH ROAD PARKWAY) CLAYTON	NCDOT NCDOT	SR 1320 (AIRPORT BOULEVARD) TO EAST OF SR 1165 (FOREST HILLS ROAD). SAFETY IMPROVEMENTS. CLAYTON SIGNAL SYSTEM.	1.12	Highway	STI (Prioritization)	4	Upper Coastal Plain RPO Capital Area MPO	U-5941 U-5943	Region A	BG5T50 BG50200	2026 2025	\$12,100,000 \$10,000		\$3,900,000 \$260,000	2028	\$11,000,000 \$4,500,000			\$27,000,000	D RIGHT-OF-WAY IN PROGRESS.
WILSON	WILSON	NCDOT	WILSON CITY SIGNAL SYSTEM.	26.1		STI (Prioritization)	4	Upper Coastal Plain RPO	U-5945	Division 4	BG50200 BG5T50	2023	\$10,000	2024	\$700,000	2025	\$6,600,000			\$7,300,000	
NASH	NC 43 (BENVENUE ROAD)	NCDOT	US 64 BYPASS OFFRAMP. CONSTRUCT ROUNDABOUT.	1	Highway	STI (Prioritization)	4	Rocky Mount Urban Area MPO	U-5947	Region A	Т	2022	\$80,000	2022	\$800,000	2022	\$5,600,000			\$6,480,000	UNDER CONSTRUCTION.


		_	BASIC PROJECT INFORMATION	1			_							FISC	AL YEAR PROJECT PH	ASE SCHEDULED TO S	TART		_		
COUNTY(S)	ROUTE/CITY	RESPONSIBLE AGENCY	DESCRIPTION	LENGTH (MILES)	MODE	FUNDING PROGRAM	DIVISION(S)	MPOs/RPOs	PROJECT ID	STI CATEGORY FUNDED	FUNDING SOURCE (SEE FUNDING SOURCES TAB FOR MORE INFO)	RIGHT-OF-WAY PROJECTED SCHEDULE	TOTAL REMAINING FUNDS NEEDED FOR RIGHT-OF-WAY	UTILITIES PROJECTED SCHEDULE	TOTAL REMAINING FUNDS NEEDED FOR UTILITIES	CONSTRUCTION PROJECTED SCHEDULE	TOTAL REMAINING FUNDS NEEDED FOR CONSTRUCTION	PROJECTED SCHEDULE FOR OTHER ACTIVITIES	TOTAL REMAINING FUNDS FOR OTHER ACTIVITIES	TOTAL REMAINING FUNDS NEEDED	COMMENT
WAYNE	SR 1556 (WAYNE MEMORIAL DRIVE)	NCDOT	LOCKHAVEN DRIVE TO COUNTRY DAY ROAD. CONSTRUCT ACCESS MANAGEMENT IMPROVEMENTS.	0.26	Highway	STI (Prioritization)	4	Goldsboro Urban Area MPO	U-5994	Division 4	Т					2023	\$450,000			\$450,000	UNDER CONSTRUCTION.
NASH	SR 1603 (OLD CARRIAGE ROAD)	NCDOT	WIDEN TO FOUR LANES FROM GREEN HILLS ROAD THROUGH US 64 BRIDGE. WIDEN TO THREE LANES FROM SOUTH OF US 64 BRIDGE TO SR 1770 (EASTERN AVENUE).	1.33	Highway	STI (Prioritization)	4	Rocky Mount Urban Area MPO	U-5996	Division 4	Т	2020	\$529,000			2022	\$23,940,000			\$24,469,000	UNDER CONSTRUCTION.
JOHNSTON	NC 42	NCDOT	SR 1003 (BUFFALO ROAD) TO WILSON COUNTY LINE. MODERNIZE ROADWAY.	11.43	Highway	STI (Prioritization)	4	Capital Area MPO, Upper Coastal Plain RPO	U-5998	Division 4	BGANY	2024	\$3,400,000	2024	\$3,000,000	2027	\$14,801,000			\$21,201,000	
WAKE, JOHNSTON	I-40; I-87; I-440; US 1 / US 64	NCDOT	I-40 FROM SR 1728 (WADE AVENUE) TO NC 42, I-440, I-87 FROM I-40 TO I-540, US 1 FROM NC 540 TO I-40. CONVERT FACILITIES TO MANAGED FREEWAYS, TO INCLUDE RAMP METERING.	50.54	Highway	STI (Prioritization)	4, 5	Capital Area MPO	U-6101	Not Funded	NHP	NOT FUNDED	\$1,000,000	NOT FUNDED	\$500,000	NOT FUNDED	\$138,201,000	NOT FUNDED		\$139,701,000	
WAYNE	US 70	NCDOT	SR 1711 (NORTH OAK FOREST ROAD). IMPROVE INTERSECTION.	0.5	Highway	STI (Prioritization)	4	Goldsboro Urban Area MPO	U-6110	Region A	NHP	2025	\$200,000	2025	\$2,200,000	2027	\$4,100,000			\$6,500,000	
WILSON	NC 58 (NASH STREET NW)	NCDOT	SR 1330 (AIRPORT ROAD)/SR 1332 (LAKE WILSON ROAD). IMPROVE INTERSECTION.	0.5	Highway	STI (Prioritization)	4	Upper Coastal Plain RPO	U-6111	Region A	Т	2027	\$700,000	2027	\$400,000	2029	\$5,400,000			\$6,500,000	
JOHNSTON, WAKE	US 70 BUSINESS	NCDOT	GREENFIELD PARKWAY TO NC 42. UPGRADE ROADWAY TO REDUCED CONFLICT INTERSECTIONS.	7.08	Highway	STI (Prioritization)	4, 5	Capital Area MPO	U-6113	Not Funded	Т	NOT FUNDED	\$7,600,000	NOT FUNDED	\$1,500,000	NOT FUNDED	\$83,200,000	NOT FUNDED		\$92,300,000	
NASH, EDGECOMBE	US 64	NCDOT	NC 58 (WASHINGTON STREET), EXIT 459, TO SR 1233 (THOMAS ROAD) OVERPASS. UPGRADE TO INTERSTATE STANDARDS.	15.14	Highway	STI (Prioritization)	4	Rocky Mount Urban Area MPO	U-6149	Not Funded	NHP	NOT FUNDED	\$11,800,000	NOT FUNDED	\$2,200,000	NOT FUNDED	\$137,000,000	NOT FUNDED		\$151,000,000	
JOHNSTON	NC 210	NCDOT	NC 50 TO SR 1330 (RALEIGH ROAD). UPGRADE TO REDUCED CONFLICT INTERSECTIONS.	2.06	Highway	STI (Prioritization)	4	Capital Area MPO	U-6203	Division 4	Т	2026	\$28,963,000	2026	\$4,360,000	2029	\$45,201,000			\$78,524,000	
WAYNE	SR 1556 (WAYNE MEMORIAL DRIVE)	NCDOT	COUNTRY DAY ROAD TO NEW HOPE ROAD. ACCESS MANAGEMENT.	1.08	Highway	STI (Prioritization)	4	Goldsboro Urban Area MPO	U-6204	Division 4	BG50200	2025	\$3,500,000	2025	\$2,400,000	2028	\$11,401,000			\$17,301,000	
WAYNE	SR 1556 (WAYNE MEMORIAL DRIVE)	NCDOT	US 70 BYPASS TO SR 1547 (STONEY CREEK CHURCH ROAD). WIDEN ROADWAY.	2.79	Highway	STI (Prioritization)	4	Goldsboro Urban Area MPO	U-6205	Division 4	T	2027	\$1,100,000	2027	\$1,600,000	2029	\$4,800,000			\$7,500,000	
WAYNE	SR 1713 (MILLER'S CHAPEL ROAD)	NCDOT	US 70 TO SR 1712 (THOROUGHFARE ROAD). MODERNIZE ROADWAY.	1	Highway	STI (Prioritization)	4	Goldsboro Urban Area MPO	U-6206	Division 4	Т	2027	\$2,500,000	2027	\$900,000	2029	\$5,600,000			\$9,000,000	
WAYNE	NC 581 (BILL LANE BOULEVARD)	NCDOT	ARRINGTON BRIDGE ROAD TO NC 111. MODERNIZE ROADWAY.	2.1	Highway	STI (Prioritization)	4	Goldsboro Urban Area MPO	U-6207	Division 4	Т	2027	\$1,700,000	2027	\$400,000	2029	\$5,001,000			\$7,101,000	
JOHNSTON	NEW ROUTE	NCDOT	SR 1010 (CLEVELAND ROAD) TO NC 42. CONSTRUCT ROADWAY ON NEW LOCATION.	1.46	Highway	STI (Prioritization)	4	Capital Area MPO	U-6208	Division 4	Т	2027	\$15,900,000	2027	\$6,200,000	2029	\$17,000,000			\$39,100,000	
JOHNSTON	SR 1010 (CLEVELAND ROAD)	NCDOT	NC 42 TO SR 1555 (BARBER MILL ROAD). WIDEN TO MULTI-LANES.	5.13	Highway	STI (Prioritization)	4	Capital Area MPO	U-6216	Division 4	Т	2027	\$34,300,000	2027	\$6,654,000	2029	\$43,700,000			\$84,654,000	
JOHNSTON	US 70	NCDOT	US 70 BUSINESS TO NEUSE RIVER BRIDGE. CONVERT TO FREEWAY WITH INTERCHANGES AT SR 1501 (SWIFT CREEK ROAD) AND SR 1919 (WILSON'S MILLS ROAD).	K 5.63	Highway	STI (Prioritization)	4	Upper Coastal Plain RPO	W-5600	Region A	NHP					2021	\$83,693,000			\$83,693,000	UNDER CONSTRUCTION.
NASH	ROCKY MOUNT	ROCKY MOUNT	BENVENUE ROAD (NC 43/NC 48) AT JEFFREYS ROAD. INTERSECTION IMPROVEMENTS.	0.5	Highway	Transition	4	Rocky Mount Urban Area MPO	C-5546	Exempt	CMAQ					2024	\$130,000			\$130,000	UNDER CONSTRUCTION.
JOHNSTON	I-95	NCDOT	REPLACE BRIDGE NO. 114 AND BRIDGE NO. 116 AND APPROACHES OVER LITTLE RIVER.		Highway	Transition	4	Upper Coastal Plain RPO	I-3318BB	Pre-STI (Transition)										ı	JNDER CONSTRUCTION.
WAYNE	US 13 (BERKELEY BOULEVARD)	NCDOT	SR 1560 (ROYAL AVENUE) TO SR 1003 (NEW HOPE ROAD).	. 1	Highway	Transition	4	Goldsboro Urban Area MPO	U-3609A	Pre-STI (Transition)										(COMPLETED.
WAYNE	SR 1556 (WAYNE MEMORIAL DRIVE)	NCDOT	SR 1622 (WOODSIDE DRIVE) TO SR 1752 (SAULSTON- PATETOWN ROAD). SAFETY IMPROVEMENTS INCLUDING WIDENING, SHOULDERS, SUPERELEVATION REVISIONS, OVERLAYING PAVEMENT MARKINGS AND SIGNING.	2.52	. Highway	Transition	4	Eastern Carolina RPO	W-5500	Pre-STI (Transition)										l	under construction
WILSON, LEE, ROWAN, BRUNSWICK, NEW HANOVER, PENDER, JOHNSTON, ALAMANCE, ROCKINGHAM, MCDOWELL, MONTGOMERY, EDGECOMBE, FRANKLIN, GRANVILLE, NASH, RANDOLPH, VANCE, WARREN	INTEGRATED MOBILITY DIVISION		THE PROJECT WILL EXPAND ON-DEMAND TRANSIT SERVICES FOR UP TO 11 RURAL COMMUNITIES ACROSS NORTH CAROLINA. THIS PROJECT WILL EMPLOY TWO PRIMARY ON-DEMAND SERVICE MODELS: SOFTWARE AS A SERVICE (SAAS) AND TURNKEY, ALSO REFERRED TO AS TRANSPORTATION AS A SERVICE (TAAS).		Public Transportation (Transit)	Capital (Non-STI)	3, 4, 5, 7, 8, 9,	Wilmington Urban Area MPO, Upper Coastal Plain RPO, Piedmont Triad RPO, Greensboro Urban Area MPO, Winston-Salem Urban Area MPO, Kerr-Tar RPO, Foothills RPO	TC-0031	Public Transit	L, RTAP, S							2024	\$25,000	\$25,000	
EDGECOMBE, NASH	TAR RIVER TRANSIT	TAR RIVER TRANSIT	PURCHASE AND INSTALL 20 BUS SHELTERS		Public Transportation (Transit)	Capital (Non-STI)	4	Rocky Mount Urban Area MPO	TL-0015	Public Transit	CARES							2022	\$150,000	\$150,000	
EDGECOMBE, NASH	TAR RIVER TRANSIT	TAR RIVER TRANSIT	UPDATE THE TAR RIVER TANSIT AUTOMATED VEHICLE LOCATOR SYSTEM		Public Transportation (Transit)	Capital (Non-STI)	4	Rocky Mount Urban Area MPO	TL-0016	Public Transit	CARES							2022	\$300,000	\$300,000	
WAYNE	GOLDSBORO-WAYNE TRANSPORTATION AUTHORITY	GOLDSBORO-WAYNE TRANSPORTATION AUTHORITY	PLANNING ASSISTANCE		Public Transportation (Transit)	Capital (Non-STI)	4	Goldsboro Urban Area MPO	TP-5116	Public Transit	5303, L, S							2020	\$124,000	\$124,000	FUNDS AUTHORIZED IN PROGRESS
WAYNE	GOLDSBORO-WAYNE TRANSPORTATION AUTHORITY	GOLDSBORO-WAYNE TRANSPORTATION AUTHORITY	SAFETY & SECURITY - MIN. 1% SET ASIDE		Public Transportation (Transit)	Capital (Non-STI)	4	Goldsboro Urban Area MPO	TS-5129	Public Transit	5307, L							2020	\$20,000	\$20,000	UNDS AUTHORIZED IN PROGRESS
WILSON	INTERGRATED MOBILITY DIVISION		COMMUNITY PROJECT FUNDING FOR CITY OF WILSON RIDE MICROTRANSIT EXPANSION.		Public Transportation (Transit)	Locally Selected	4	Upper Coastal Plain RPO	TL-0033	Public Transit	CPF, L							2024	\$2,500,000	\$2,500,000	
WAYNE	GOLDSBORO-WAYNE TRANSPORTATION AUTHORITY	GOLDSBORO-WAYNE TRANSPORTATION AUTHORITY	OPERATING ASSISTANCE		Public Transportation (Transit)	Miscellaneous/Other	4	Goldsboro Urban Area MPO	TO-4719	Public Transit	5307, L, SMAP							2020	\$3,360,000	\$3,360,000	UNDS AUTHORIZED IN PROGRESS

			BASIC PROJECT INFORMATION	ı									FISC	CAL YEAR PROJECT PH	ASE SCHEDULED TO S	TART				
COUNTY(S)	ROUTE/CITY	RESPONSIBLE AGENCY	DESCRIPTION	LENGTH (MILES) MODE	FUNDING PROGRAM	DIVISION(S)	MPOs/RPOs	PROJECT ID	STI CATEGORY FUNDED	FUNDING SOURCE (SEE FUNDING SOURCES TAB FOR MORE INFO)	RIGHT-OF-WAY PROJECTED SCHEDULE	TOTAL REMAINING FUNDS NEEDED FOR RIGHT-OF-WAY	UTILITIES PROJECTED SCHEDULE	TOTAL REMAINING FUNDS NEEDED FOR UTILITIES	CONSTRUCTION PROJECTED SCHEDULE	TOTAL REMAINING FUNDS NEEDED FOR CONSTRUCTION	PROJECTED SCHEDULE FOR OTHER ACTIVITIES	TOTAL REMAINING FUNDS FOR OTHER ACTIVITIES	TOTAL REMAINING FUNDS NEEDED	COMMENT
WILSON	CITY OF WILSON	CITY OF WILSON	OPERATING ASSISTANCE	Public Transportation (Transit)	Miscellaneous/Other	4	Upper Coastal Plain RPO	TO-4779	Public Transit	5311, L, SMAP							2020	\$4,464,000	\$4,464,000	FUNDS AUTHORIZED IN PROGRESS
EDGECOMBE, NASH	TAR RIVER TRANSIT	TAR RIVER TRANSIT	OPERATING ASSISTANCE	Public Transportation (Transit)	Miscellaneous/Other	4	Rocky Mount Urban Area MPO	TO-5127	Public Transit	5307, L, SMAP							2020	\$4,000,000	\$4,000,000	FUNDS AUTHORIZED IN PROGRESS
WAYNE	GOLDSBORO-WAYNE TRANSPORTATION AUTHORITY	GOLDSBORO-WAYNE TRANSPORTATION AUTHORITY	E OPERATING ASSISTANCE	Public Transportation (Transit)	Miscellaneous/Other	4	Goldsboro Urban Area MPO	TO-6107	Public Transit	5311, L							2020	\$168,000	\$168,000	FUNDS AUTHORIZED IN PROGRESS
WAYNE	TRANSPORTATION AUTHORITY GOLDSBORO-WAYNE	TRANSPORTATION AUTHORITY GOLDSBORO-WAYNE	PREVENTIVE MAINTENANCE	Public Transportation (Transit)	Operations and Maintenance	4	Goldsboro Urban Area MPO	TG-4752B	Public Transit	5307, L							2020	\$1,004,000	\$1,004,000	FUNDS AUTHORIZED IN PROGRESS
WAYNE	TRANSPORTATION AUTHORITY GOLDSBORO-WAYNE	TRANSPORTATION AUTHORITY GOLDSBORO-WAYNE	OPERATING ASSISTANCE - ADA PARATRANSIT SERVICE	Public Transportation (Transit)	Operations and Maintenance	4	Goldsboro Urban Area MPO	TG-4752C	Public Transit	5307, L							2020	\$700,000	\$700,000	FUNDS AUTHORIZED IN PROGRESS
EDGECOMBE, NASH	TAR RIVER TRANSIT	TAR RIVER TRANSIT	OPERATING ASSISTANCE - ADA PARATRANSIT SERVICE	Public Transportation (Transit)	Operations and Maintenance	4	Rocky Mount Urban Area MPO	TG-4785A	Public Transit	5307, L							2020	\$480,000	\$480,000	FUNDS AUTHORIZED IN PROGRESS
EDGECOMBE, NASH	TAR RIVER TRANSIT	TAR RIVER TRANSIT	PREVENTIVE MAINTENANCE	Public Transportation (Transit)	Operations and Maintenance	4	Rocky Mount Urban Area MPO	TG-4785B	Public Transit	5307, L							2020	\$2,400,000	\$2,400,000	FUNDS AUTHORIZED IN PROGRESS
BEAUFORT, PASQUOTANK, PITT, WILSON, BERTIE, CHOWAN, EDGECOMBE, FRANKLIN, MARTIN, NASH, PERQUIMANS, WAKE	GREYHOUND LINES	GREYHOUND LINES	INTERCITY BUS FROM RALEIGH TO NORFOLK, VA VIA ELIZABETH CITY ALONG US 64, US 301, US 264, AND US 17 WITH STOPS AT RALEIGH, ROCKY MOUNT, WILSON, GREENVILLE, WASHINGTON, WILLIAMSTON, EDENTON, AND ELIZABETH CITY	7 Public Transportation (Transit)	Operations and Maintenance	1, 2, 4, 5		TI-6104	Public Transit	5311, L							2020	\$9,248,000	\$9,248,000	FUNDS AUTHORIZED IN PROGRESS
WILSON	CITY OF WILSON	CITY OF WILSON	ADMINISTRATION	Public Transportation (Transit)	Operations and Maintenance	4	Upper Coastal Plain RPO	TK-5178	Public Transit	5311, L, S							2020	\$1,304,000	\$1,304,000	FUNDS AUTHORIZED IN PROGRESS
WAYNE	GOLDSBORO-WAYNE TRANSPORTATION AUTHORITY	GOLDSBORO-WAYNE TRANSPORTATION AUTHORITY		Public Transportation (Transit)	Operations and Maintenance	4	Goldsboro Urban Area MPO	TK-5179	Public Transit	5311, L, S							2020	\$1,224,000	\$1,224,000	FUNDS AUTHORIZED IN PROGRESS
EDGECOMBE, NASH	TAR RIVER TRANSIT	TAR RIVER TRANSIT	ADMINISTRATION	Public Transportation (Transit)	Operations and Maintenance	4	Rocky Mount Urban Area MPO	TK-5180	Public Transit	5311, L, S							2020	\$780,000	\$780,000	FUNDS AUTHORIZED IN PROGRESS
BERTIE, HALIFAX, HERTFORD, NORTHAMPTON	CHOANOKE PUBLIC TRANSPORTATION AUTHORITY	CHOANOKE PUBLIC TRANSPORTATION AUTHORITY	ADMINISTRATION	Public Transportation (Transit)	Operations and Maintenance	1, 4	Peanut Belt RPO	TK-6119	Public Transit	5311, L, S							2020	\$1,972,000	\$1,972,000	FUNDS AUTHORIZED IN PROGRESS
JOHNSTON	JOHNSTON COUNTY COUNCIL ON AGING, INC.	JOHNSTON COUNTY COUNCIL ON AGING, INC.		Public Transportation (Transit)	Operations and Maintenance	4	Upper Coastal Plain RPO	TK-6138	Public Transit	5311, L, S							2020	\$1,176,000	\$1,176,000	FUNDS AUTHORIZED IN PROGRESS
WILSON	WILSON COUNTY	WILSON COUNTY	ADMINISTRATION	Public Transportation (Transit)	Operations and Maintenance	4	Upper Coastal Plain RPO	TK-6173	Public Transit	5311, L, S							2020	\$344,000	\$344,000	FUNDS AUTHORIZED IN PROGRESS
WAYNE	TRANSPORTATION AUTHORITY GOLDSBORO-WAYNE		ROUTINE CAPITAL - BUS STOP SHELTERS, BENCHES, SHOP EQUIPMENT, SPARE PARTS, ENGINES, FAREBOX, SERVICE VEHICLES, ETC		Routine Capital and Preventive Maintenance	4	Goldsboro Urban Area MPO	TG-4752A	Public Transit	5307, L							2020	\$120,000	\$120,000	FUNDS AUTHORIZED IN PROGRESS
WAYNE	GOLDSBORO-WAYNE TRANSPORTATION AUTHORITY		ROUTINE CAPITAL - BUS STOP SHELTERS, BENCHES, SHOP EQUIPMENT, SPARE PARTS, ENGINES, FAREBOX, SERVICE VEHICLES, ETC		Routine Capital and Preventive Maintenance	4	Goldsboro Urban Area MPO	TG-6146	Public Transit	5311							2020	\$176,000	\$176,000	FUNDS AUTHORIZED IN PROGRESS
IOHNSTON	JOHNSTON COUNTY	JOHNSTON COUNTY	PURCHASE EXPANSION VEHICLES.	Public Transportation (Transit)	STI (Prioritization)	4	Upper Coastal Plain RPO, Capital Area MPO	TA-6720	Division 4	5311, L, T					2026	\$330,000			\$330,000	
NASH	TAR RIVER TRANSIT	TAR RIVER TRANSIT	ENLARGE DRIVERS BREAKROOM	Public Transportation (Transit)	STI (Prioritization)	4	Rocky Mount Urban Area MPO	TD-5281	Division 4	T							2025	\$15,000	\$15,000	
WAKE, JOHNSTON	VARIOUS	GO RALEIGH	BUS RAPID TRANSIT SERVICE, MORRISVILLE TO CLAYTON. CONSTRUCT INFRASTRUCTURE, PURCHASE VEHICLES, AND ESTABLISH SERVICE.	Public 33.93 Transportation (Transit)	STI (Prioritization)	4, 5	Capital Area MPO	TO-6166	Region A, C											
JOHNSTON, WAKE	VARIOUS	GO RALEIGH	BUS RAPID TRANSIT SERVICE, GARNER TO CLAYTON. CONSTRUCT INFRASTRUCTURE, PURCHASE VEHICLES, AND ESTABLISH SERVICE.	Public 15.03 Transportation (Transit)	STI (Prioritization)	4, 5	Capital Area MPO	TO-6166D	Region A, C	L, T	FUNDED FOR PRELIMINARY ENGINEERING ONLY	\$21,993,000	FUNDED FOR PRELIMINARY ENGINEERING ONLY	\$6,114,000	FUNDED FOR PRELIMINARY ENGINEERING ONLY	\$115,650,000	FUNDED FOR PRELIMINARY ENGINEERING ONLY	\$1,500,000	\$145,257,000	
HALIFAX, WAKE, NASH, EDGECOMBE	CSXT RR	CSXT RR	CONGESTION MITIGATION CROSSOVERS.	Rail	Other	4, 5	Peanut Belt RPO, Capital Area MPO, Rocky Mount Urban Area MPO	P-5005												IN PROGRESS.
EDGECOMBE, NASH	CSX A LINE	CSXT RR	CONSTRUCT FREIGHT RAIL AND INTERMODAL TERMINAL INFRASTRUCTURE (CCX) ALONG NATIONAL GATEWAY CORRIDOR.	12 Rail	Other	4	Rocky Mount Urban Area MPO, Upper Coastal Plain RPO	P-5711	Statewide Mobility											
EDGECOMBE	CSX A LINE	CSXT RR	CCX INTERMODAL TERMINAL AND TRACK IMPROVEMENTS.	Rail	Other	4	Rocky Mount Urban Area MPO	P-5711A	Statewide Mobility	Т					2020	\$43,100,000			\$43,100,000	UNDER CONSTRUCTION.
EDGECOMBE, NASH	CSX A LINE	NCDOT	HIGHWAY IMPROVEMENTS	Rail	Other	4	Rocky Mount Urban Area MPO	P-5711C	Statewide Mobility											UNDER CONSTRUCTION.
EDGECOMBE, JOHNSTON, NASH, WAYNE, HALIFAX, WILSON	various	NCDOT	TRAFFIC SEPARATION STUDY IMPLEMENTATION AND CLOSURES IN DIVISION 4.	Rail	Rail-Highway Grade Crossing Closure	4	Upper Coastal Plain RPO, Eastern Carolina RPO, Goldsboro Urban Area MPO, Peanut Belt RPO, Rocky Mount Urban Area MPO	RC-2004	Division 4											

			BASIC PROJECT INFORMATION	1										EIC	CAL YEAR PROJECT PH	ASE SCHEDIII ED TO S	TAAT				
COUNTY(S)	ROUTE/CITY	RESPONSIBLE AGENCY	DESCRIPTION	LENGTH (MILES)	MODE	FUNDING PROGRAM	DIVISION(S)	MPOs/RPOs	PROJECT ID	STI CATEGORY FUNDED	FUNDING SOURCE (SEE FUNDING SOURCES TAB FOR MORE INFO)	RIGHT-OF-WAY PROJECTED SCHEDULE	TOTAL REMAINING FUNDS NEEDED FOR RIGHT-OF-WAY	UTILITIES PROJECTED SCHEDULE	TOTAL REMAINING FUNDS NEEDED FOR UTILITIES	CONSTRUCTION PROJECTED SCHEDULE	TOTAL REMAINING FUNDS NEEDED FOR CONSTRUCTION	PROJECTED SCHEDULE FOR OTHER ACTIVITIES	TOTAL REMAINING FUNDS FOR OTHER ACTIVITIES	TOTAL REMAINING FUNDS NEEDED	COMMENT
WILSON	SR 1163 (GOLDSBORO STREET)	NCDOT	AT-GRADE CROSSING IMPROVEMENTS AT CSX (CROSSING 629 847Y) IN WILSON.	i	Rail	Rail-Highway Grade Crossing Closure	4	Upper Coastal Plain RPO	RC-2004A	Division 4	RR	2024	\$50,000	2025	\$50,000	2025	\$1,200,000			\$1,300,000	
JOHNSTON	SR 2383 (PRESTON STREET)	NCDOT	CLOSURE OF SR 2383 (PRESTON STREET) AT CSX (CROSSING 629 950L) IN SELMA.		Rail	Rail-Highway Grade Crossing Closure	4	Upper Coastal Plain RPO	RC-2004B	Division 4	RR	2025	\$50,000	2025	\$20,000	2025	\$500,000			\$570,000	
EDGECOMBE, JOHNSTON, NASH, WAYNE, HALIFAX, WILSON	VARIOUS	NCDOT	HIGHWAY-RAIL GRADE CROSSING SAFETY IMPROVEMENTS IN DIVISION 4.		Rail	Rail-Highway Grade Crossing Improvement	4	Upper Coastal Plain RPO, Eastern Carolina RPO, Goldsboro Urban Area MPO, Peanut Belt RPO, Rocky Mount Urban Area MPO	RX-2004	Division 4											
WILSON	SR 1163 (GOLDSBORO STREET / HERRING AVENUE)	NCDOT	CSX CROSSING 629847Y IN WILSON. INSTALL ACTIVE WARNING DEVICES.		Rail	Rail-Highway Grade Crossing Improvement	4	Upper Coastal Plain RPO	RX-2004A	Division 4	RR					2024	\$800,000			\$800,000	
WILSON	SR 1100 (CHICOPEE ROAD)	NCDOT	CSX CROSSING 629847Y IN WILSON. INSTALL ACTIVE WARNING DEVICES.		Rail	Rail-Highway Grade Crossing Improvement	4	Upper Coastal Plain RPO	RX-2004B	Division 4	RR					2023	\$1,450,000			\$1,450,000	INDER CONSTRUCTION.
JOHNSTON	SR 1357 (GILBERT ROAD)	NCDOT	CSX CROSSING 629731X NEAR BENSON. INSTALL ACTIVE WARNING DEVICES.		Rail	Rail-Highway Grade Crossing Improvement	4	Upper Coastal Plain RPO	RX-2004C	Division 4	RR					2024	\$1,400,000			\$1,400,000	INDER CONSTRUCTION.
JOHNSTON	PARRISH DRIVE	NCDOT	CSX CROSSING 629739C IN BENSON. CONSTRUCT SAFETY IMPROVEMENTS.		Rail	Rail-Highway Grade Crossing Improvement	4	Upper Coastal Plain RPO	RX-2004D	Division 4	RR					2024	\$388,000			\$388,000	
WILSON	SR 1329 (VAN SLYKE ROAD)	NCDOT	CSX CROSSING 629843W IN WILSON. CONSTRUCT SAFETY IMPROVEMENTS.		Rail	Rail-Highway Grade Crossing Improvement	4	Upper Coastal Plain RPO	RX-2004E	Division 4	RR					2024	\$417,000			\$417,000	
WAYNE	BAIN STREET	NCDOT	NORFOLK SOUTHERN CROSSING 722874X IN GOLDSBORO. CONSTRUCT SAFETY IMPROVEMENTS.		Rail	Rail-Highway Grade Crossing Improvement	4	Goldsboro Urban Area MPO	RX-2004F	Division 4	RR					2024	\$417,000			\$417,000	
JOHNSTON	SR 2130 (MAIN STREET)	NCDOT	CSX CROSSING 629943B IN MICRO. CONSTRUCT SAFETY IMPROVEMENTS.		Rail	Rail-Highway Grade Crossing Improvement	4	Upper Coastal Plain RPO	RX-2004G	Division 4	RR					2025	\$417,000			\$417,000	
JOHNSTON	SR 1709 (STALLINGS STREET)	NCDOT	NORFOLK SOUTHERN CROSSING 735396M IN CLAYTON. CONSTRUCT SAFETY IMPROVEMENTS.		Rail	Rail-Highway Grade Crossing Improvement	4	Capital Area MPO	RX-2004H	Division 4	RR					2025	\$475,000			\$475,000	
WILSON	GREEN STREET	NCDOT	CSX CROSSING 629849M IN WILSON. CONSTRUCT SAFETY IMPROVEMENTS.		Rail	Rail-Highway Grade Crossing Improvement	4	Upper Coastal Plain RPO	RX-2004I	Division 4	RR					2025	\$417,000			\$417,000	
JOHNSTON	SR 2339 (BAGLEY ROAD)	NCDOT	CSX CROSSING 629939L IN KENLY. CONSTRUCT SAFETY IMPROVEMENTS.		Rail	Rail-Highway Grade Crossing Improvement	4	Upper Coastal Plain RPO	RX-2004J	Division 4	RR					2026	\$434,000			\$434,000	
JOHNSTON	LEE STREET	NCDOT	CSX CROSSING 629964U IN SMITHFIELD. CONSTRUCT SAFETY IMPROVEMENTS.		Rail	Rail-Highway Grade Crossing Improvement	4	Upper Coastal Plain RPO	RX-2004K	Division 4	RR					2027	\$388,000			\$388,000	
JOHNSTON	SR 2500 (WALLPAT ROAD)	NCDOT	CSX CROSSING 629966H IN SMITHFIELD. CONSTRUCT SAFETY IMPROVEMENTS.		Rail	Rail-Highway Grade Crossing Improvement	4	Upper Coastal Plain RPO	RX-2004L	Division 4	RR					2027	\$388,000			\$388,000	
WAYNE	JEFFERSON STREET	NCDOT	NORFOLK SOUTHERN CROSSING 722868U IN GOLDSBORO. CONSTRUCT SAFETY IMPROVEMENTS.		Rail	Rail-Highway Grade Crossing Improvement	4	Goldsboro Urban Area MPO	RX-2004M	Division 4	RR					2027	\$411,000			\$411,000	
EDGECOMBE, JOHNSTON, WAYNE, WILSON, HALIFAX, NASH	VARIOUS	NCDOT	HIGHWAY-RAIL GRADE CROSSING SAFETY IMPROVEMENTS IN DIVISION 4.		Rail	Rail-Highway Grade Crossing Improvement	4	Upper Coastal Plain RPO, Eastern Carolina RPO, Goldsboro Urban Area MPO, Peanut Belt RPO, Rocky Mount Urban Area MPO	RX-2404											E	ROGRAMMED FOR PRELIMINARY NGINEERING ONLY. INDIVIDUAL PROJECTS IND FUNDING TO BE REQUESTED IN THE UTURE AS NEEDED.
WILSON	NC 58	NCDOT	CLNA CROSSING 465577V IN STANTONSBURG. IMPROVE HIGHWAY-RAIL GRADE CROSSING SAFETY.	0.5	5 Rail	Rail-Highway Grade Crossing Improvement	4	Upper Coastal Plain RPO	RX-2404A	Division 4	RR					2027	\$400,000			\$400,000	
WILSON	SR 1607 (CHARLESTON STREET)	NCDOT	CLNA CROSSING 465596A IN WILSON. IMPROVE HIGHWAY-RAIL GRADE CROSSING SAFETY.	0.5	Rail	Rail-Highway Grade Crossing Improvement	4	Upper Coastal Plain RPO	RX-2404B	Division 4	RR					2027	\$400,000			\$400,000	
WILSON	TARBORO STREET ANNEX	NCDOT	CLNA CROSSING 465604P IN WILSON. IMPROVE HIGHWAY-RAIL GRADE CROSSING SAFETY.	0.5	Rail	Rail-Highway Grade Crossing Improvement	4	Upper Coastal Plain RPO	RX-2404C	Division 4	RR					2027	\$400,000			\$400,000	
HALIFAX, NORTHAMPTON	CSX A LINE	NCDOT	CONSTRUCT NEW MAIN TRACK BETWEEN MILE POST A-80.7 AND MILE POST A-82.4 INCLUDING REHABILITATION OF CSX SA-LINE BRIDGE OVER ROANOKE RIVER. NEW CONNECTION BETWEEN A-LINE AND SA-LINE AT MILE POST A-80.7. RECONSTRUCT MAIN TRACK BETWEEN MILE POST A-82.4 AND MILE POST A-84.7. CREATE SECOND MAIN.	11	L Rail	STI (Prioritization)	1, 4	Peanut Belt RPO	P-5741	Statewide Mobility	Т	FUNDED FOR PRELIMINARY ENGINEERING ONLY	\$5,000,000			FUNDED FOR PRELIMINARY ENGINEERING ONLY	\$62,000,000			\$67,000,000	
JOHNSTON	NS/NCRR H LINE	CLAYTON	CONSTRUCT GRADE SEPARATION AT SR 1553 (SHOTWELL ROAD). CLOSE EXISTING AT-GRADE CROSSING IN CLAYTON.		Rail	STI (Prioritization)	4	Capital Area MPO	P-5743	Not Funded	О, Т	NOT FUNDED	\$3,000,000	NOT FUNDED		NOT FUNDED	\$11,100,000	NOT FUNDED		\$14,100,000	OTHER FUNDS PROVIDED BY NS.
HALIFAX	VARIOUS	CSXT RR	CAROLINIAN CORRIDOR - CSXT MP A 101.0 (ENFIELD CROSSING).		Rail	Transition	4	Peanut Belt RPO	P-5005A	Pre-STI (Transition)											
EDGECOMBE, NASH	VARIOUS	CSXT RR	CAROLINIAN CORRIDOR - CSXT MP A 115.9 (ARMSTRONG CROSSING).		Rail	Transition	4	Rocky Mount Urban Area MPO	P-5005B	Pre-STI (Transition)											
HALIFAX	VARIOUS	CSXT RR	CAROLINIAN CORRIDOR - CSXT MP A 86.4 (SOUTH WELDON CROSSING).		Rail	Transition	4	Peanut Belt RPO	P-5005C	Pre-STI (Transition)											

May 2024 4-11





Division 5

Durham Franklin Granville Person Vance Wake Warren

			BASIC PROJECT INFORMATION	N									FISO	CAL YEAR PROJECT PHA	SE SCHEDULED TO S	TART				
										FUNDING SOURCE		TOTAL REMAINING				TOTAL REMAINING				
COUNTY(S)	ROUTE/CITY	RESPONSIBLE AGENCY	DESCRIPTION	LENGTH (MILES) MODE	FUNDING PROGRAM	DIVISION(S)	MPOs/RPOs	PROJECT ID	STI CATEGORY FUNDED	(SEE FUNDING SOURCES TAB FOR MORE INFO)	RIGHT-OF-WAY PROJECTED SCHEDULE	FUNDS NEEDED FOR RIGHT-OF-WAY	UTILITIES PROJECTED SCHEDULE	TOTAL REMAINING FUNDS NEEDED FOR UTILITIES	CONSTRUCTION PROJECTED SCHEDULE	FUNDS NEEDED FOR CONSTRUCTION	PROJECTED SCHEDULE FOR OTHER ACTIVITIES		TOTAL REMAINING FUNDS NEEDED	COMMENT
WAKE	RALEIGH DURHAM INTERNATIONAL AIRPORT (RDU)	AIRPORT (RDU)	RECONSTRUCT RUNWAY 5L-23R.	Aviation	STI (Prioritization)	5	Capital Area MPO	AV-5700	Statewide Mobility	О, Т					2023	\$104,500,000			\$104,500,000	
PERSON	PERSON COUNTY EXECUTIVE AIRPORT (TDF)		EXTEND RUNWAY TO TOTAL LENGTH OF 7000 FT, CONSTRUCT TAXIWAY EXTENSION AND RELOCATE SR 1311 (CATES MILL ROAD).	Aviation	STI (Prioritization)	5	Kerr-Tar RPO	AV-5818	Division 5	Т					2028	\$15,200,000			\$15,200,000	
FRANKLIN	TRIANGLE NORTH EXECUTIVE AIRPORT (LHZ)	TRIANGLE NORTH EXECUTIVE AIRPORT (LHZ)	CONSTRUCT RUNWAY EXTENSION, TO INCLUDE RELOCATION OF UTILITIES, NAVAID AND ROADWAYS.	Aviation	STI (Prioritization)	5	Capital Area MPO	AV-5819	Division 5	Т	2026	\$3,100,000			2028	\$22,700,000			\$25,800,000	
WAKE	VARIOUS	FUQUAY-VARINA	DOWNTOWN FUQUAY-VARINA TO FUQUAY VARINA HIGI SCHOOL IN FUQUAY-VARINA. CONSTRUCT SIDEWALK EXTENSIONS AND IMPROVE SAFETY OF PEDESTRIAN CROSSING.	H Bike & Ped	Locally Selected	5	Capital Area MPO	BL-0022	Division 5	BGDA, L	2023	\$187,000	2023	\$75,000	2024	\$1,180,000	2022	\$164,000	\$1,606,000	
WAKE	SR 1152 (HOLLY SPRINGS ROAD)	HOLLY SPRINGS	FLINT POINT LANE TO MIDDLECREST WAY IN HOLLY SPRINGS. ENHANCE PEDESTRIAN SAFETY.	0.41 Bike & Ped	Locally Selected	5	Capital Area MPO	BL-0023	Division 5	BGDA, L					2022	\$1,115,000			\$1,115,000	UNDER CONSTRUCTION
WAKE	SR 3112 (NW CARY PARKWAY)	CARY	VICINITY OF BLACK CREEK IN CARY. CONSTRUCT SIDEWALK EXTENSIONS AND IMPROVE SAFETY OF PEDESTRIAN CROSSING.	Bike & Ped	Locally Selected	5	Capital Area MPO	BL-0024	Division 5	BGDA, L	2022	\$40,000	2022	\$162,000	2023	\$6,744,000			\$6,946,000	UNDER CONSTRUCTION
WAKE	SR 2000 (WAKE FOREST ROAD)	RALEIGH	FOREST RIDGE ROAD TO RONALD DRIVE IN RALEIGH. EXTEND EXISTING SIDEWALKS. SR 2153 (LOUIS STEPHENS DRIVE) TO CSX RAILROAD IN	0.12 Bike & Ped	Locally Selected	5	Capital Area MPO	BL-0025	Division 5	BGANY, L	2024	\$200,000			2024	\$1,339,000	2022	\$150,000	\$1,689,000	
WAKE	LITTLE DRIVE	RALEIGH	RESEARCH TRIANGLE PARK. CONSTRUCT GREENWAY TRAIL.	0.24 Bike & Ped	Locally Selected	5	Capital Area MPO	BL-0026	Division 5	BGDA, L					2024	\$1,063,000	2022	\$219,000	\$1,282,000	
WAKE	CRABTREE CREEK GREENWAY	RALEIGH	LASSITER MILL ROAD TO HERTFORD STREET IN RALEIGH. CONSTRUCT GREENWAY TRAIL.	0.14 Bike & Ped	Locally Selected	5	Capital Area MPO	BL-0027	Division 5	BGDA, L					2024	\$1,689,000			\$1,689,000	
DURHAM	SR 1127 (CHAPEL HILL STREET); WEST CLUB BOULEVARD	DURHAM	WEST CLUB BOULEVARD, WASHINGTON ST TO SR 1322 (BROAD ST); BLACKWELL STREET / CORCORAN STREET / FOSTER STREET, ATT TRAILHEAD TO WASHINGTON STREET; SR 1127 (CHAPEL HILL STREET), RAMSEUR STREET TO SWIFT AVENUE IN DURHAM. CONSTRUCT BUFFERED BICYCLE LANES.	4.44 Bike & Ped	Locally Selected	5	Durham-Chapel Hill-Carrboro MPO	BL-0028	Division 5	BGDA, CMAQ, L					2024	\$2,565,000	2024	\$175,000	\$2,740,000	
DURHAM	US 15 BUSINESS / US 501 BUSINESS (DURHAM-CHAPEL HI	DURHAM	SR 2295 (SOUTH ROXBORO ROAD), SR 1158 (CORNWALLI ROAD) TO SUMMIT STREET; SOUTH ROXBORO STREET, SHADY CREEK DRIVE TO MARTIN LUTHER KING JR. PARKWAY; SR 1322 (BROAD STREET), US 70 BUSINESS (MAIN STREET) TO GUESS ROAD; US 15 BUSINESS / US 501 BUSINESS (DURHAM-CHAPEL HILL BOULEVARD), NATION AVENUE TO SR 1183 (UNIVERSITY DRIVE) IN DURHAM. CONSTRUCT BUFFERED BICYCLE LANES.	IS 8.67 Bike & Ped	Locally Selected	5	Durham-Chapel Hill-Carrboro MPO	BL-0030	Division 5	BGDA, BGDACV, L					2025	\$179,000	2022	\$36,000	\$215,000	
DURHAM	BIVINS STREET; CLEVELAND STREET; CORPORATION STREE	DURHAM	ENGLEWOOD AVENUE; GEORGIA AVENUE TO WATTS STREET; KNOX STREET, WATTS STREET TO ACADIA STREET; BIVINS STREET, SR 1127 (CHAPPEL HILL ROAD) TO ARNETTE AVENUE; IREDELL STREET, US 70 BUSINESS (MAIN STREET) TO WEST CLUB BOULEVARD; MARYLAND AVENUE, WEST CLUB BOULEVARD TO ELLERBE CREEK TRAIL; CLEVELAND STREET / CORPORATION STREET, US 70 BUSINESS / NC 98 (HOLLOWAY STREET) TO RIGSBEE AVENUE; JUNIPER STREET, SPRUCE STREET TO GUTHRIE AVENUE; LINCOLN STREET / GRANT STREET, LAWSON STREET TO LAKELAND STREET; RIDGEWAY AVENUE / LAKELAND STREET, LAWSON STREET TO MATHISON STREET; LAVENDER AVENUE, ELGIN STREET TO STPEHENSON STREET; STEPHENSON STREET, LAVENDER AVENUE TO SR 1669 (CLUB BOULEVARD); UMSTEAD STREET / LODGE STREET, SR 1118 (FAYETTEVILLE STREET) TO FARGO STREET IN DURHAM. CONSTRUCT BICYCLE ACCOMODATIONS.	8.23 Bike & Ped	Locally Selected	5	Durham-Chapel Hill-Carrboro MPO	BL-0031	Division 5	BGDA, L					2024	\$404,000	2024	\$60,000	\$464,000	
WAKE	CRABTREE CREEK GREENWAY	CARY	BOND PARK TO SR 1615 (HIGH HOUSE ROAD) IN CARY. CONSTRUCT GREENWAY BETWEEN BLACK CREEK AND WHITE OAK CREEK GREENWAYS AND BETWEEN BOND PARK AND PRESTON FIELDS PARK.	0.53 Bike & Ped	Locally Selected	5	Capital Area MPO	BL-0036	Exempt	CMAQ, L					2024	\$1,402,000	2024	\$248,000	\$1,650,000	
WAKE	CRABTREE CREEK GREENWAY CONNECTOR	CARY	CRABTREE CREEK GREENWAY TO WESTON GREENWAY IN CARY. CONSTRUCT 10-FOOT GREENWAY INCLUDING GRADE SEPARATION UNDER WESTON PARKWAY.	0.21 Bike & Ped	Locally Selected	5	Capital Area MPO	BL-0037	Exempt	CMAQ, L					2024	\$2,828,000	2024	\$20,000	\$2,848,000	
WAKE	EAST JONES STREET	FUQUAY-VARINA	US 401 / NC 42 TO NORTH WOODROW STREET IN FUQUAY-VARINA. CONSTRUCT SIDEWALKS.	0.29 Bike & Ped	Locally Selected	5	Capital Area MPO	BL-0038	Exempt	CMAQ, L	2022	\$65,000	2022	\$75,000	2024	\$353,000	2022	\$72,000	\$565,000	RIGHT-OF-WAY IN PROGRESS
WAKE	NOTTINGHAM DRIVE; JOHNSON STREET NORWELL BOULEVARD	CARY	NORWELL BOUJEVARD FROM BEXLEY BLUFF LANE TO WESTON PKWY, NOTTINGHAM DRIVE FROM DONALDSON DRIVE TO BUCK JONES ROAD, AND JOHNSON STREET FROM SR 1652 (NORTH HARRISON AVENUE) TO NORTH ACADEMY STREET IN CARY. CONSTRUCT SIDEWALK IMPROVEMENTS.	0.71 Bike & Ped	Locally Selected	5	Capital Area MPO	BL-0039	Exempt	CMAQ, L	2024	\$167,000			2024	\$1,144,000	2022	\$50,000	\$1,361,000	
WAKE	VARIOUS	APEX	COMPLETE SIDEWALKS GAPS IN DOWNTOWN APEX ON HILLCREST ROAD, PATE STREET, HUNTER STREET, CASH STREET, APEX PEAKWAY, AND AMBERGATE STATION. INCLUDE CROSSING IMPROVEMENTS AT INTERSECTION OF NORTH SALEM STREET AND HUNTER STREET.	Bike & Ped	Locally Selected	5	Capital Area MPO	BL-0047	Division 5	L, TADA	2024	\$221,000			2024	\$1,524,000	2024	\$20,000	\$1,765,000	
WAKE	SR 1616 / NON-SYSTEM (OLD APEX ROAD)	CARY	WEST CHATHAM STREET TO MURPHY DRIVE IN CARY, INCLUDING CSX RAILROAD CROSSING. COMPLETE SIDEWALK GAPS.	1.29 Bike & Ped	Locally Selected	5	Capital Area MPO	BL-0048	Division 5	BGDA, L					2024	\$1,975,000	2024	\$25,000	\$2,000,000	

			BASIC PROJECT INFORMATION	N I										FISC	CAL YEAR PROJECT PHASE S	SCHEDULED TO ST	ART				
COUNTY(S)	ROUTE/CITY	RESPONSIBLE AGENCY	DESCRIPTION	LENGTH (MILES)	MODE	FUNDING PROGRAM	DIVISION(S)	MPOs/RPOs	PROJECT ID	STI CATEGORY FUNDED	FUNDING SOURCE (SEE FUNDING SOURCES TAB FOR MORE INFO)	RIGHT-OF-WAY PROJECTED SCHEDULE	TOTAL REMAINING FUNDS NEEDED FOR RIGHT-OF-WAY	UTILITIES PROJECTED SCHEDULE	FUNDS NEEDED	ONSTRUCTION PROJECTED SCHEDULE	TOTAL REMAINING FUNDS NEEDED FOR CONSTRUCTION	PROJECTED SCHEDULE FOR OTHER ACTIVITIES	TOTAL REMAINING FUNDS FOR OTHER ACTIVITIES	TOTAL REMAINING FUNDS NEEDED	COMMENT
WAKE	SR 1632 (LOUIS STEPHENS DRIVE)	MORRISVILLE	GRAY MARBLE ROAD TO ADDENBROCK DRIVE IN MORRISVILLE, AND NORTHEAST CORNER OF LOUIS STEPHENS DRIVE AND SR 1635 (MCCRIMMON PARKWAY) COMPLETE SIDEWALK GAPS.	0.63	Bike & Ped	Locally Selected	5	Capital Area MPO	BL-0049	Exempt	CMAQ, L					2026	\$550,000	2025	\$10,000	\$560,000	
WAKE	SR 1379 (PENNY ROAD)	NCDOT	SR 4720 (LOCH HIGHLANDS DRIVE) TO EAST OF ENTRANCE TO OAK GROVE ELEMENTARY SCHOOL IN RALEIGH. COMPLETE SIDEWALK GAPS.	0.28	Bike & Ped	Locally Selected	5	Capital Area MPO	BL-0051	Exempt	CMAQ, S	2024	\$50,000			2024	\$350,000	2023	\$50,000	\$450,000	"S" REFERS TO SPOT SAFETY HIGHWAY FUNDS
WAKE	SR 6107 (NORTH MAIN STREET)	HOLLY SPRINGS	TRELLIS POINTE DRIVE TO ARBOR CREEK DRIVE IN HOLLY SPRINGS. COMPLETE SIDEWALK GAPS.	0.24	Bike & Ped	Locally Selected	5	Capital Area MPO	BL-0052	Exempt	CMAQ, L	2024	\$250,000			2024	\$500,000	2024	\$75,000	\$825,000	
FRANKLIN	FRANKLIN COUNTY RAILS TO TRAILS	FRANKLINTON	DOWNTOWN FRANKLINTON TRAIN DEPOT TO SR 1003 (PERRY'S CHAPEL ROAD) USING ABANDONED RAIL CORRIDOR IN FRANKLINTON. CONSTRUCT GREENWAY.	2.82	Bike & Ped	Locally Selected	5	Capital Area MPO	BL-0053	Exempt	CMAQ, L	2024	\$120,000			2024	\$3,000,000	2024	\$600,000	\$3,720,000	
WAKE	SR 2768 (SOUTHEAST JUDD PARKWAY)	FUQUAY-VARINA	SOUTH OF LOGAN MEADOW COURT TO NORTH OF OLDWYCK DRIVE IN FUQUAY-VARINA. COMPLETE SIDEWALK GAPS.	0.07	Bike & Ped	Locally Selected	5	Capital Area MPO	BL-0054	Division 5	BGDA, L					2026	\$615,000	2023	\$60,000	\$675,000	
PERSON	NC 157 (HURDLE MILLS ROAD); SOUTHERN MIDDLE SCHOOL	ROXBORO	SOUTHERN MIDDLE SCHOOL ROAD FROM NC 157 (HURDLE MILLS ROAD) TO DELTA DRIVE, AND NC 157 (HURDLE MILLS ROAD) FROM SANDSTONE WAY TO CLEVELAND LANE IN ROXBORO. CONSTRUCT SIDEWALK. NC 157 AT SOUTHERN MIDDLE SCHOOL ROAD INTERSECTION. INTERSECTION MPROVEMENTS /CROSSWALK IMPROVEMENTS, ACCESSIBLE PEDESTRIAN SIGNALS AND RECTANGULAR RAPID FLASHING BEACONS ACROSS NC 157.	ı	Bike & Ped	Locally Selected	5	Kerr-Tar RPO	BL-0061	Exempt	CMAQ, L	2025	\$65,000			2025	\$450,000	2023	\$130,000	\$645,000	
DURHAM	(HORTON ROAD) SR 1443	NCDOT	NC 157 (GUESS ROAD) TO US 501 (ROXBORO ROAD) IN DURHAM. CONSTRUCT MULTI-USE PATH AND COMPLETE SIDEWALK GAPS.	E 1.6	Bike & Ped	Locally Selected	5	Durham-Chapel Hill-Carrboro MPO	BL-0063	Exempt	CMAQ, L	2025	\$571,000			2025	\$275,000	2024	\$359,000	\$1,205,000	
WAKE	US 401 (SOUTH SAUNDERS STREET)	RALEIGH	SR 1009 (LAKE WHEELER ROAD) TO NORTH OF DOROTHEA DRIVE IN RALEIGH. CONSTRUCT SHARED USE PATH.	0.12	Bike & Ped	Locally Selected	5	Capital Area MPO	BL-0089	Exempt	CMAQ, L, L(M)					2024	\$1,095,000	2024	\$10,000	\$1,105,000	
WAKE	HIGGINS GREENWAY	CARY	SHIRLEY DRIVE TO NORTH OF INTERSECTION OF WALNUT STREET AND SR 1300 (KILDAIRE FARM ROAD) IN CARY. COMPLETE A GAP OF GREENWAY TRAIL.	T 0.27	Bike & Ped	Locally Selected	5	Capital Area MPO	BL-0091	Exempt	CMAQ, L					2024	\$2,450,000	2024	\$10,000	\$2,460,000	
WAKE	ALSTON RIDGE GREENWAY	FUQUAY-VARINA	ALSTON RIDGE GREENWAY TO BASS LAKE GREENWAY IN FUQUAY-VARINA. COMPLETE A GAP OF GREENWAY TRAIL.	0.41	Bike & Ped	Locally Selected	5	Capital Area MPO	BL-0092	Exempt	CMAQ, L					2024	\$1,531,000	2024	\$17,000	\$1,548,000	
WAKE	UTLEY CREEK GREENWAY WEST	HOLLY SPRINGS	NC 55 AND HOLLY GLEN SUBDIVISION SIDEWALK IN HOLLY SPRINGS. COMPLETE A GAP OF GREENWAY TRAIL.	1.06	Bike & Ped	Locally Selected	5	Capital Area MPO	BL-0093	Exempt	CMAQ, L, L(M)					2024	\$2,750,000	2024	\$10,000	\$2,760,000	
WAKE	SAUNDERS STREET	APEX	SAUNDERS STREET AT WEST CHATHAM STREET TO HINTON STREET IN APEX. CONSTRUCT SIDEWALK EXTENSIONS.	0.4	Bike & Ped	Locally Selected	5	Capital Area MPO	BL-0095	Division 5	BGDA, L					2024	\$1,344,000	2024	\$20,000	\$1,364,000	
WAKE	HIGGINS GREENWAY (PHASE IV)		KILDARE FARM ROAD TO HARRISON AVENUE IN CARY. CONSTRUCT MULTI-USE PATH.		Bike & Ped	Locally Selected	5	Capital Area MPO	BL-0106	Exempt	CMAQ, L					2024	\$2,951,000	2024	\$10,000	\$2,961,000	
WAKE	ALSTON RIDGE GREENWAY		ALSTON RIDGE TO BASS LAKE GREEWAY IN FUQUAY VARINA. CONSTRUCT 2000 FEET OF GREENWAY.	0.41	Bike & Ped	Locally Selected	5	Capital Area MPO	BL-0107	Exempt	CMAQ, L					2024	\$1,548,000	2024	\$10,000	\$1,558,000	
WAKE	UTLEY CREEK GREENWAY WEST		PARKWAY GREENWAY CONNECTION AND ALIGNMENT IN HOLLY SPRINGS.	N	Bike & Ped	Locally Selected	5	Capital Area MPO	BL-0108	Exempt	CMAQ, L					2024	\$2,750,000	2024	\$10,000	\$2,760,000	
WAKE	SOUTHWEST DOWNTOWN BIKE AND PEDESTRIAN GATEWAY		LAKE WHEELER ROAD FROM CENTENNIAL PARKWAY TO WEST SOUTH STREET IN RALEIGH. CONSTRUCT SHARED USE PATH.		Bike & Ped	Locally Selected	5	Capital Area MPO	BL-0109	Exempt	CMAQ, L					2024	\$1,095,000	2024	\$10,000	\$1,105,000	
GRANVILLE	EAST INDUSTRY DRIVE SIDEWALK		250 FEET WEST OF THE INTERSECTION OF LEWIS STREET AND EAST INDUSTRY DRIVE TO SPEED EEZ CARWASH DRIVEWAY. CONSTRUCT SIDEWALK.		Bike & Ped	Locally Selected	5	Kerr-Tar RPO	BN-0002	Exempt	CMAQ, L					2024	\$659,000	2024	\$10,000	\$669,000	
GRANVILLE	NC 56	CREEDMOOR	GREENWAY IN CREEDMOOR. CONSTRUCT BIKE- PEDESTRIAN TRAIL SYSTEM.	2.76	Bike & Ped	Locally Selected	5	Capital Area MPO	C-5166	Exempt											PROJECT COMPLETE BY TOWN OF CREEDMOOR; LET WITH EB-5513
GRANVILLE WAKE	NC 56 CRABTREE CREEK GREENWAY	CREEDMOOR	GREENWAY IN CREEDMOOR - WESTERN SECTION CONSTRUCT GREENWAY CONNECTING EXISTING GREENWAY IN CARY THROUGH MORRISVILLE, INCLUDING		Bike & Ped Bike & Ped	Locally Selected	5	Capital Area MPO Capital Area MPO	C-5166B C-5168	Exempt Exempt											PROJECT COMPLETE UNDER CONSTRUCTION BY TOWN OF
DUDUANA	MADIOUS	DUDUANA	REPLACEMENT OF TRAIN TRESTLE.		D:1 0 D-4	Lassilla Calastad		Durchaus Chanal Hill Coach are MDO	6.5402	District F											MORRISVILLE
DURHAM	VARIOUS	DURHAM	CONSTRUCT SIDEWALKS IN DURHAM.	0.44	Bike & Ped	Locally Selected	5	Durham-Chapel Hill-Carrboro MPO	C-5183	Division 5	BGDA, CMAQ, L,					2022	Ø4 705 05 °			84 705 055	LINDED CONCEDUCTION
DURHAM WAKE	SR 1945 (S. ALSTON AVE.) SR 1306 (LAURA DUNCAN ROAD)	DURHAM	SR 1171 (RIDDLE RD.) TO CAPPS ST. APEX COMMUNITY PARK AND NORTH SALEM STREET IN	+	Bike & Ped Bike & Ped	Locally Selected Locally Selected	5	Durham-Chapel Hill-Carrboro MPO Capital Area MPO	C-5183B EB-6019	Exempt Division 5	TADA BGDA, L					2023	\$1,795,000 \$544,000				UNDER CONSTRUCTION PLANNING / DESIGN / RIGHT OF WAY / CONSTRUCTION BY TOWN OF APEX. UNDE
WAKE	BEAVER CREEK GREENWAY	APEX	APEX. IMPROVE SAFETY OF PEDESTRIAN CROSSING. KELLY ROAD PARK TO APEX NATURE PARK IN APEX. GREENWAY EXTENSION. REALIGN ADJACENT SEGMENT	1.21	Bike & Ped	Locally Selected	5	Capital Area MPO	EB-6021	Division 5	L, L(M), TADA					2022	\$8,201,000			\$8,201,000	CONSTRUCTION.
WAKE	(SR 1307) WEST CHATHAM STREET	APEX	OF EXISTING BEAVER CREEK GREENWAY. HUNTER STREET TO SAUNDER STREET IN APEX. CONSTRUCT SIDEWALK EXTENSIONS AND IMPROVE		Bike & Ped	Locally Selected	5	Capital Area MPO	EB-6046	Division 5	BGDA, L					2024	\$953,000	2024	\$10,000		
WAKE	US 64 BUSINESS WENDELL BOULEVARD (WENDELL BOULEVA	WENDELL	SAFETY OF PEDESTRIAN CROSSING. NORTH OF SR 2346 (HANOR LANE) TO EAST OF SR 2353 (OLD WILSON ROAD) IN WENDELL. CONSTRUCT GEOMETRIC IMPROVEMENTS, SIDEWALK EXTENSION ANI INSTALL PEDESTRIAN CROSSING AT SR 2329 (MARSHBURN ROAD).		Bike & Ped	Locally Selected	5	Capital Area MPO	EB-6048	Division 5	BGDA, L	2023	\$75,000			2023	\$1,575,000			\$1,650,000	UNDER CONSTRUCTION
DURHAM, ORANGE, CHATHAM	VARIOUS	NCDOT	DURHAM-CHAPEL HILL-CARRBORO (DCHC) MPO. BICYCLE PEDESTRIAN, AND TRANSPORTATION ALTERNATIVES PROGRAM (TAP)-ELIGIBLE PROJECTS.	Ε,	Bike & Ped	Locally Selected	5, 7, 8	Durham-Chapel Hill-Carrboro MPO	U-4726	Division 5, 7, 8	BGANY, BGDA, L	2021	\$1,909,000			2021	\$11,766,000			\$13,675,000	IN PROGRESS
DURHAM	SR 1321 (HILLANDALE ROAD)	DURHAM	I-85 TO NC 147 (DURHAM FREEWAY) IN DURHAM. PEDESTRIAN IMPROVEMENTS.		Bike & Ped	Locally Selected	5	Durham-Chapel Hill-Carrboro MPO	U-4726HN	Exempt	CMAQ, L					2024	\$1,965,000			\$1,965,000	

	_		BASIC PROJECT INFORMATION	N	_								FISC	CAL YEAR PROJECT PHASE SCH	EDULED TO START					
COUNTY(S)	ROUTE/CITY	RESPONSIBLE AGENCY	DESCRIPTION	LENGTH MODE (MILES)	FUNDING PROGRAM	DIVISION(S)	MPOs/RPOs	PROJECT ID	STI CATEGORY FUNDED	FUNDING SOURCE (SEE FUNDING SOURCES TAB FOR MORE INFO)	RIGHT-OF-WAY PROJECTED SCHEDULE	TOTAL REMAINING FUNDS NEEDED FOR RIGHT-OF-WAY	UTILITIES PROJECTED SCHEDULE	FUNDS NEEDED PRO	DJECTED FUN	AL REMAINING NDS NEEDED FOR NSTRUCTION	PROJECTED SCHEDULE FOR OTHER ACTIVITIES	TOTAL REMAINING FUNDS FOR OTHER ACTIVITIES	TOTAL REMAINING FUNDS NEEDED	COMMENT
DURHAM	CARPENTER - FLETCHER ROAD	DURHAM	WOODCROFT PARKWAY (CITY MAINTAINED) TO SR 1945 (ALSTON AVENUE). CONSTRUCT BIKE LANES AND SIDEWALKS.	5 Bike & Ped	Locally Selected	5	Durham-Chapel Hill-Carrboro MPO	U-4726HO	Division 5	BGANY, L, TADA	2024	\$27,000			2025	\$7,881,000			\$7,908,000	
WAKE, JOHNSTON, FRANKLIN, GRANVILLE, HARNETT	VARIOUS	NCDOT	CAPITAL AREA MPO: BICYCLE, PEDESTRIAN, TRANSIT, AN TRANSPORTATION ALTERNATIVES PROGRAM (TAP)-ELIGIBLE PROJECTS.	Bike & Ped	Locally Selected	4, 5, 6	Capital Area MPO	U-5530	Division 4, 5, 6	BGDA, L, TADA					2020	\$3,500,000			\$3,500,000	
WAKE, JOHNSTON, FRANKLIN, GRANVILLE, HARNETT	VARIOUS	NCDOT	CAPITAL AREA METROPOLITAN PLANNING ORGANIZATION (CAMPO) TRANSPORTATION ALTERNATIVES DIRECT ATTRIBUTABLE (DA) FUNDS - RESERVED FOR FUTURE PROGRAMMING.	Bike & Ped	Locally Selected	4, 5, 6	Capital Area MPO	U-6218	Division 4, 5, 6	TADA					2022	\$21,180,000			\$21,180,000	
DURHAM, ORANGE, CHATHAM	VARIOUS	NCDOT	DURHAM-CHAPEL HILL-CARRBORO METROPOLITAN PLANNING ORGANIZATION (DCHCMPO) TRANSPORTATION ALTERNATIVES DIRECT ATTRIBUTABLI (DA) FUNDS - RESERVED FOR FUTURE PROGRAMMING.	E Bike & Ped	Locally Selected	5, 7, 8	Durham-Chapel Hill-Carrboro MPO	U-6219	Division 5, 7, 8	TADA					2023	\$9,449,000			\$9,449,000	
FRANKLIN	EAST INDUSTRY DRIVE SIDEWALK		250 FEET WEST OF THE INTERSECTION OF LEWIS STREET AND EAST INDUSTRY DRIVE TO SPEED EEZ CARWASH DRIVEWAY. CONSTRUCT SIDEWALK.	0.85 Bike & Ped	NCDOT Selected (Other Selection Process)	5	Kerr-Tar RPO	C-5610B	Exempt	CMAQ, L					2025	\$961,000			\$961,000	
FRANKLIN	SMOKE TREE WAY, NORTH MAIN STREET, HOSPITAL DRIVE		SMOKE TREE WAY, NORTH MAIN STREET, AND HOSPITAI DRIVE. CONSTRUCT 2245 FEET OF SIDEWALKS WITH CROSSWALK AT SMOKE TREE WAY.	L Bike & Ped	NCDOT Selected (Other Selection Process)	5	Kerr-Tar RPO	C-5610E	Exempt	CMAQ, L	2024	\$157,000			2025	\$550,000	2024	\$148,000	\$855,000	
DURHAM, WAKE, FRANKLIN, GRANVILLE, PERSON, VANCE, WARREN	VARIOUS	NCDOT	DIVISION 5 PROGRAM TO UPGRADE INTERSECTIONS TO COMPLY WITH THE AMERICANS WITH DISABILITIES ACT (ADA) USING TRANSPORTATION ALTERNATIVES (TA) FUNDS.	Bike & Ped	Other	5	Kerr-Tar RPO, Capital Area MPO, Durham-Chapel Hill-Carrboro MPO	BO-2405	Division 5	HF(M), TA, TALT5					2024	\$5,000,000	2024	\$500,000	\$5,500,000	
WAKE	SR 1153 (TINGEN ROAD)		CONSTRUCT A PEDESTRIAN BRIDGE OVER CSX RAILROAD WITHIN THE EXISTING ALIGNMENT OF SR 1153 (TINGEN ROAD) IN APEX.		Other	5	Capital Area MPO	BO-2416	Exempt	HP, L	2025	\$48,000					2024	\$640,000	\$688,000	HP REPRESENTS FUNDS FROM 2023 FEDERAL APPROPRIATIONS ACT. UTIL AND CON PHASES ARE UNFUNDED AT THIS TIME.
LENOIR, WILSON, ROWAN, DAVIDSON, RICHMOND, ROBESON, GRANVILLE, HALIFAX, JOHNSTON, VANCE, BEAUFORT, CHATHAM	VARIOUS		CONSTRUCT PEDESTRIAN COUNTDOWN SIGNAL HEADS, CROSSWALKS, AND ACCESSIBLE ROUTES AT SIGNALIZED INTERSECTIONS IN 15 MUNICIPALITIES.	Bike & Ped	Other	2, 4, 5, 6, 8, 9	Lumber River RPO, Upper Coastal Plain RPO, Kerr-Tar RPO, Peanut Belt RPO, Cabarrus-Rowan MPO, Central Pines RPO, Eastern Carolina RPO, High Point Urban Area MPO, Mid-East RPO	BO-2419	Division 2, 4, 5, 6, 8, 9	DP, HSIP, S	2025	\$122,000	2025	\$122,000	2025	\$10,647,000	2024	\$1,409,000	\$12,300,000	WALK NC - CREATING SAFER CROSSINGS. DP FUNDS REPRESENT FEDERAL RAISE GRANT FUNDS. S FUNDS REPRESENT SPOT SAFETY PROGRAM FUNDS.
WAKE, JOHNSTON, FRANKLIN, GRANVILLE, HARNETT	VARIOUS	NCDOT	PEDESTRIAN, BICYCLE, AND TRANSIT PROJECTS IN THE CAPITAL AREA METROPOLITAN PLANNING ORGANIZATION (CAMPO).	Bike & Ped	Other	4, 5, 6	Capital Area MPO	EL-5100	Division 4, 5, 6											
DURHAM, WAKE, FRANKLIN, GRANVILLE, PERSON, VANCE, WARREN	VARIOUS	NCDOT	DIVISION 5 PROGRAM TO UPGRADE INTERSECTIONS TO COMPLY WITH THE AMERICANS WITH DISABILITIES ACT (ADA) USING TRANSPORTATION ALTERNATIVES (TA) FUNDS.	Bike & Ped	Other	5	Kerr-Tar RPO, Capital Area MPO, Durham-Chapel Hill-Carrboro MPO	R-5785	Division 5	S, TA					2023	\$1,100,000			\$1,100,000	
DURHAM, ORANGE	SR 2220 (OLD CHAPEL HILL ROAD) SR 1838 (OLD DURHAM	DURHAM	US 15 / US 501 IN ORANGE COUNTY TO SR 1116 (GARRETT ROAD) IN DURHAM COUNTY. BICYCLE, PEDESTRIAN, AND TRANSIT IMPROVEMENTS; AND CONSTRUCTION OF ROUNDABOUT.	2.7 Bike & Ped	Pre-STI (Historic)	5, 7	Durham-Chapel Hill-Carrboro MPO	EB-4707	Pre-STI (Transition)											
DURHAM	LASALLE STREET	DURHAM	KANGAROO DRIVE TO SPRUNT AVENUE IN DURHAM. CONSTRUCT SIDEWALKS ON BOTH SIDES FROM KANGAROO DRIVE TO US 70 BUSINESS (HILLSBOROUGH ROAD) AND ON ONE SIDE FROM HILLSBOROUGH ROAD TO SPRUNT AVENUE.		STI (Prioritization)	5	Durham-Chapel Hill-Carrboro MPO	EB-5703	Division 5	L, TAANY	2022	\$150,000			2025	\$1,300,000			\$1,450,000	RIGHT-OF-WAY IN PROGRESS
DURHAM	RAYNOR STREET	DURHAM	NORTH MIAMI BOULEVARD TO NORTH HARDEE STREET DURHAM. CONSTRUCT SIDEWALK ON ONE SIDE OF STREET.	IN 0.35 Bike & Ped	STI (Prioritization)	5	Durham-Chapel Hill-Carrboro MPO	EB-5704	Division 5	L, TAANY	2022	\$169,000			2025	\$580,000			\$749,000	RIGHT-OF-WAY IN PROGRESS
DURHAM	NC 54	DURHAM	NC 55 TO RESEARCH TRIANGLE PARK WESTERN LIMIT IN DURHAM. CONSTRUCT SECTIONS OF SIDEWALK ON SOUTH SIDE.	0.57 Bike & Ped	STI (Prioritization)	5	Durham-Chapel Hill-Carrboro MPO	EB-5708	Division 5	L, SRTS, TAANY	2021	\$177,000			2025	\$430,000			\$607,000	RIGHT-OF-WAY IN PROGRESS
DURHAM	US 501 BYPASS (NORTH DUKE STREET)	DURHAM	MURRAY AVENUE TO US 501 BUSINESS (NORTH ROXBORO ROAD) IN DURHAM. CONSTRUCT SIDEWALK ON EAST SIDE TO FILL IN EXISTING GAPS.	2.42 Bike & Ped	STI (Prioritization)	5	Durham-Chapel Hill-Carrboro MPO	EB-5715	Division 5	L, TAANY	2021	\$296,000			2025	\$2,680,000			\$2,976,000	RIGHT-OF-WAY IN PROGRESS BY CITY OF DURHAM
WAKE	SR 1012 (WESTERN BOULEVARD)	NCDOT	CONSTRUCT BICYCLE / PEDESTRIAN TUNNEL IMMEDIATELY WEST OF SR 1321 (AVENT FERRY ROAD) IN RALEIGH.	N 0.06 Bike & Ped	STI (Prioritization)	5	Capital Area MPO	EB-5718	Division 5	L, TAANY					2028	\$4,000,000				PROJECT) AND TO-6166
DURHAM	BRYANT BRIDGE NORTH / GOOSE CREEK WEST TRAIL	DURHAM	NC 55 TO TO DREW-GRANBY PARK IN DURHAM. CONSTRUCT SHARED-USE PATH AND CONNECTING SIDEWALKS.	1.11 Bike & Ped	STI (Prioritization)	5	Durham-Chapel Hill-Carrboro MPO	EB-5720	Division 5	HP, L, TAANY	2025	\$1,800,000			2025	\$7,327,000			\$9,127,000	SCOPE AND COST OF EB-5833 PROJECT IS COMBINED WITH EB-5720. HP REPRESENTS FUNDS FROM 2023 FEDERAL APPROPRIATIONS ACT.
WAKE	SR 3015 (AIRPORT BOULEVARD)	MORRISVILLE	MCCRIMMON PARKWAY TO FACTORY SHOPPES ROAD IN MORRISVILLE. CONSTRUCT SIDEWALK.	0.98 Bike & Ped	STI (Prioritization)	5	Capital Area MPO	EB-5814	Division 5	L, TAANY					2022	\$800,000			\$800,000	UNDER CONSTRUCTION
DURHAM	NC 157 / SR 1322 (GUESS ROAD)	DURHAM	HILLCREST DRIVE TO SR 1407 (WEST CARVER STREET) IN DURHAM. CONSTRUCT SIDEWALKS ON BOTH SIDES.	1.14 Bike & Ped	STI (Prioritization)	5	Durham-Chapel Hill-Carrboro MPO	EB-5834	Division 5	BGDACV, L, TAANY	2025	\$204,000			2026	\$1,293,000	2023	\$108,000	\$1,605,000	
DURHAM	NC 55 (APEX AVENUE)	DURHAM	SR 1171 (RIDDLE ROAD) TO CECIL STREET IN DURHAM. CONSTRUCT SIDEWALK ON EAST SIDE TO FILL IN MISSING GAPS.		STI (Prioritization)	5	Durham-Chapel Hill-Carrboro MPO	EB-5835	Division 5	L, TAANY	2027	\$50,000			2028	\$1,196,000	2023	\$105,000	\$1,351,000	
DURHAM	THIRD FORK CREEK TRAIL	DURHAM	SOUTHERN BOUNDARIES PARK TO AMERICAN TOBACCO TRAIL IN DURHAM. CONSTRUCT SHARED USE PATH AND SIDEWALKS, AND INSTALL BEACON AT SR 1158 (CORNWALLIS ROAD) CROSSING.		STI (Prioritization)	5	Durham-Chapel Hill-Carrboro MPO	EB-5837	Division 5	L, TAANY	2024	\$17,000			2026	\$5,600,000			\$5,617,000	

			BASIC PROJECT INFORMATION			1	1							FISC	CAL YEAR PROJECT PHA	ASE SCHEDULED TO S	TART				
COUNTY(S)	ROUTE/CITY	RESPONSIBLE AGENCY	DESCRIPTION	LENGTH (MILES)	MODE	FUNDING PROGRAM	DIVISION(S)	MPOs/RPOs	PROJECT ID	STI CATEGORY FUNDED	FUNDING SOURCE (SEE FUNDING SOURCES TAB FOR MORE INFO)	RIGHT-OF-WAY PROJECTED SCHEDULE	TOTAL REMAINING FUNDS NEEDED FOR RIGHT-OF-WAY	UTILITIES PROJECTED SCHEDULE	TOTAL REMAINING FUNDS NEEDED FOR UTILITIES	CONSTRUCTION PROJECTED SCHEDULE	TOTAL REMAINING FUNDS NEEDED FOR CONSTRUCTION	PROJECTED SCHEDULE FOR OTHER ACTIVITIES	TOTAL REMAINING FUNDS FOR OTHER ACTIVITIES	TOTAL REMAINING FUNDS NEEDED	COMMENT
WAKE	SR 1637 (CHURCH STREET)	MORRISVILLE	SR 3014 (MORRISVILLE-CARPENTER ROAD) TO DURHAM COUNTY LINE IN MORRISVILLE. CONSTRUCT SIDEWALKS TO FILL IN GAPS.	2.97	Bike & Ped	STI (Prioritization)	5	Capital Area MPO	EB-5838	Division 5	L, TAANY	2025	\$250,000			2025	\$1,450,000	2022	\$300,000	\$2,000,000	
WAKE	BLACK CREEK GREENWAY	CARY	PHASES I, II AND V, WEST DYNASTY DRIVE TO OLD REEDY CREEK ROAD IN CARY. CONSTRUCT GREENWAY.	2.74	Bike & Ped	STI (Prioritization)	5	Capital Area MPO	EB-5894	Division 5	CMAQ, L, TAANY					2023	\$6,231,000			\$6,231,000	
WAKE	NC 55 (EAST WILLIAMS STREET)	HOLLY SPRINGS	SR 1301 (SUNSET LAKE ROAD) TO NC 55 IN HOLLY SPRINGS. CONSTRUCT SIDEWALK.	0.9	Bike & Ped	STI (Prioritization)	5	Capital Area MPO	EB-5895	Division 5	L, TAANY					2021	\$500,000			\$500,000	UNDER CONSTRUCTION
DURHAM	DURHAM RAIL TRAIL	DURHAM	PETTIGREW STREET TO AVONDALE DRIVE IN DURHAM. CONSTRUCT MULTI-USE TRAIL ON FORMER RAIL CORRIDOR.	1.75	Bike & Ped	STI (Prioritization)	5	Durham-Chapel Hill-Carrboro MPO	EB-5904	Division 5	BGDA, DP, L, TAANY, TADA					2025	\$17,409,000			\$17,409,000	RIGHT-OF-WAY IN PROGRESS BY CITY OF DURHAM; "DP" FUNDING REFLECTS REBUILDING AMERICAN INFRASTRUCTURE WITH SUSTAINABILITY AND EQUITY (RAISE) GRANT
GRANVILLE	NC 56	CREEDMOOR	GREENWAY IN CREEDMOOR - EASTERN SECTION	1.61	Bike & Ped	Transition	5	Capital Area MPO	C-5166A	Exempt											PROJECT COMPLETE
GRANVILLE	US 15	CREEDMOOR	SR 1110 IWEST HILLSBORO STREET) TO NC 56 IN CREEDMOOR. CONSTRUCT SIDEWALK / PATH.	0.78	Bike & Ped	Transition	5	Capital Area MPO	EB-5513	Pre-STI (Transition)											PROJECT COMPLETE BY CITY OF CREEDMOOR; LET WITH C-5166A AND C- 5166B
DURHAM	NC 751 / SR 1183 / SR 2220 / NON- SYSTEM (UNIVERSIT	DURHAM	SR 1116 (GARRETT ROAD) TO SR 1158 (CORNWALLIS ROAD) IN DURHAM. ADD BICYCLE LANES AND PEDESTRIAN IMPROVEMENTS.	3.07	Bike & Ped	Transition	5	Durham-Chapel Hill-Carrboro MPO	EB-5514	Pre-STI (Transition)											UNDER CONSTRUCTION BY CITY OF DURHAM
DURHAM	SR 1158 (CORNWALLIS ROAD)	DURHAM	SR 2295 (SOUTH ROXBORO STREET) TO SR 1127 (CHAPEL HILL ROAD) IN DURHAM. BICYCLE AND PEDESTRIAN	1.17	Bike & Ped	Transition	5	Durham-Chapel Hill-Carrboro MPO	U-4724	Pre-STI (Transition)	BGANY, BGDA, L	2024	\$2,233,000			2025	\$4,978,000			\$7,211,000	RIGHT-OF-WAY IN PROGRESS
WAKE	NC 50	NCDOT	FEATURES. REPLACE BRIDGE 910069 OVER US 70 IN GARNER.	0.25		Bridges	5	Capital Area MPO	B-4654	Region C	BFP					2024	\$9,000,000			\$9,000,000	
WAKE	SR 1006 (OLD STAGE ROAD)	NCDOT	REPLACE BRIDGE 910277 OVER BLACK CREEK.	0.25	Highway	Bridges	5	Capital Area MPO	B-4655	Highway Fund											UNDER CONSTRUCTION
WAKE	US 70/US 401/NC 50 (CAPITAL BOULEVARD)	NCDOT	REPLACE BRIDGE 910227 OVER PEACE STREET AND BRIDGE 910213 OVER US 401 (CAPITAL BOULEVARD) IN RALEIGH AND REVISE INTERCHANGE AT PEACE STREET.	0.25	Highway	Bridges	5	Capital Area MPO	B-5121	Region C											UNDER CONSTRUCTION; PARTICIPATION BY CITY OF RALEIGH; INCLUDES B-5317
WAKE	SR 1321 (AVENT FERRY ROAD)	NCDOT	REPLACE BRIDGE 910318 OVER LAKE JOHNSON IN RALEIGH.	0.25	Highway	Bridges	5	Capital Area MPO	B-5130	Division 5	BFP					2029	\$3,650,000			\$3,650,000	RIGHT-OF-WAY IN PROGRESS
WAKE	SR 1162 (APEX BARBECUE ROAD)	NCDOT	REPLACE BRIDGE 910362 OVER BEAVER CREEK IN APEX.	0.25	Highway	Bridges	5	Capital Area MPO	B-5161	Division 5											UNDER CONSTRUCTION PRIDGE BURGHASE
FRANKLIN	SR 1600 (EAST RIVER ROAD)	NCDOT	REPLACE BRIDGE 340076 OVER SYCAMORE CREEK.	0.25	Highway	Bridges	5	Kerr-Tar RPO	B-5210	Division 5											UNDER CONSTRUCTION - BRIDGE PURCHASE ORDER CONTRACT (BPOC)
WAKE	US 70 WESTBOUND / NC 50 NORTHBOUND	NCDOT	REPLACE BRIDGE 910213 OVER US 401 (CAPITAL BOULEVARD) IN RALEIGH. REPLACE BRIDGE 910126 OVER SMITHS	0.25	Highway	Bridges	5	Capital Area MPO	B-5317	Region C											SCOPE AND COST INCLUDED IN B-5121
WAKE	SR 2044 (LIGON MILL ROAD)	NCDOT	CREEK IN WAKE FOREST.	0.25	Highway	Bridges	5	Capital Area MPO	B-5318	Division 5	BFP					2023	\$11,000,000			\$11,000,000	RIGHT-OF-WAY IN PROGRESS
GRANVILLE	SR 1139 (ENON ROAD)	NCDOT	REPLACE BRIDGE 380096 OVER TAR RIVER.	0.25	Highway	Bridges	5	Kerr-Tar RPO	B-5320	Division 5											PROJECT COMPLETE
GRANVILLE	SR 1442 (DAVE WINSTON ROAD) SR 1630 (GREEN LEVEL CHURCH	NCDOT	REPLACE BRIDGE 380143 OVER JOHNSON CREEK.	0.25	Highway	Bridges	5	Kerr-Tar RPO	B-5323	Division 5	BFPOFF					2023	\$4,183,000				UNDER CONSTRUCTION
WAKE	ROAD)	NCDOT	REPLACE BRIDGE 910061 OVER KIT CREEK IN CARY. REPLACE BRIDGE 310080 OVER SR 1308 (CORNWALLIS	0.25	Highway	Bridges	5	Capital Area MPO	B-5673	Division 5	HFB	2024	\$290,000			2029	\$6,600,000			\$6,890,000	
DURHAM	US 15 / US 501 NORTHBOUND	NCDOT	ROAD) IN DURHAM.	0.25	Highway	Bridges	5	Durham-Chapel Hill-Carrboro MPO	B-5674	Region C	BFP	2026	\$700,000			2028	\$5,449,000			\$6,149,000	
WAKE	US 401 (CAPITAL BOULEVARD)	NCDOT	REPLACE BRIDGE 910146 OVER CRABTREE CREEK IN RALEIGH.	0.25	Highway	Bridges	5	Capital Area MPO	B-5684	Region C	BFP	2029	\$6,300,000	2029	\$380,000	2030	\$11,600,000			\$18,280,000	
WAKE	NC 231	NCDOT	REPLACE BRIDGE 910034 OVER NORFOLK SOUTHERN RAILROAD IN WENDELL. REPLACE BRIDGES 910115 AND 910117 OVER NORFOLK	0.25	Highway	Bridges	5	Capital Area MPO	B-5986	Region C	BFP, HFB	2027	\$1,104,000	2027	\$352,000	2028	\$5,300,000			\$6,756,000	
WAKE	US 401	NCDOT	SOUTHERN RAILROAD AND AN UNNAMED TRIBUTARY OF SWIFT CREEK.	0.25	Highway	Bridges	5	Capital Area MPO	B-5987	Region C	NHPB	2026	\$640,000	2026	\$640,000	2029	\$24,500,000			\$25,780,000	RIGHT OF WAY IN PROGRESS.
FRANKLIN	SR 1609 (BAPTIST CHURCH ROAD)	NCDOT	REPLACE BRIDGE 340078 OVER TAR RIVER	0.25	Highway	Bridges	5	Capital Area MPO	B-6003	Division 5	BGOFF	2029	\$440,000			2031	\$4,400,000			\$4,840,000	
FRANKLIN	US-401	NCDOT	REPLACE BRIDGE 340056 OVER SANDY CREEK.	0.25	Highway	Bridges	5	Capital Area MPO	HB-0024	Division 5	BGLT5	2027	\$100,000	2027	\$100,000	2029	\$2,846,000			\$3,046,000	
WAKE	SR 1179 (BRIDGE STREET)	NCDOT	REPLACE BRIDGE 910497 OVER NORFOLK SOUTHERN RAILROAD IN FUQUAY-VARINA.	0.25	Highway	Bridges	5	Capital Area MPO	HB-0029	Division 5	BGOFF	2027	\$100,000	2027	\$100,000	2029	\$2,000,000			\$2,200,000	
WAKE	NEW ROUTE; SR 1152 (HOLLY SPRINGS - NEW HILL ROAD)	NCDOT	NEW ROUTE INTERSECTING GREEN OAKS PARKWAY BETWEEN THOMAS MILL ROAD AND NC 55, SR 1153 INTERSECTION WITH BENNET KNOLL PARKWAY, AND SR 1152 INTERSECTION WITH SR 1153 IN HOLLY SPRINGS. CONSTRUCT ACCESS ROAD AND INTERSECTION IMPROVEMENTS.	1.55	Highway	Economic Development	5	Capital Area MPO	HE-0002	Division 5	т					2025	\$9,690,000			\$9,690,000	THIS IS AN ECONOMIC DEVELOPMENT PROJECT FOR FUJIFILM DIOSYNTH BIOTECHNOLOGIES.
DURHAM	VARIOUS	NCDOT	CONSTRUCT ACCESS ROAD AND INTERSECTION IMPROVEMENTS AT SR 1004 (OLD OXFORD ROAD), SR 1794 (TEKNIKA PARKWAY), AND SR 2635 (INTERNATIONAL DRIVE).		Highway	Economic Development	5	Durham-Chapel Hill-Carrboro MPO	HE-0007	Division 5											THIS IS AN ECONOMIC DEVELOPMENT PROJECT FOR MERCK.
DURHAM	SR 1004 (OLD OXFORD ROAD)	NCDOT	FIRST AVE (MERCK DRIVEWAY). CONSTRUCT RIGHT TURN LANF.	0.1	Highway	Economic Development	5	Durham-Chapel Hill-Carrboro MPO	HE-0007A	Division 5	Т					2024	\$165,000	2023	\$25,000	\$190,000	THIS IS AN ECONOMIC DEVELOPMENT PROJECT FOR MERCK.
DURHAM	SR 1794 (TEKNIKA PARKWAY)	NCDOT	SR 1632 (RED MILL ROAD) CONSTRUCT TURN LANES AND SIGNALIZE INTERSECTION.	0.5	Highway	Economic Development	5	Durham-Chapel Hill-Carrboro MPO	HE-0007B	Division 5	Т	2024	\$95,000			2025	\$815,000	2023	\$90,000	\$1,000,000	PROJECT FOR MERCK. THIS IS AN ECONOMIC DEVELOPMENT PROJECT FOR MERCK. RIGHT-OF-WAY IN PROGRESS
DURHAM	SR 2635 (INTERNATIONAL DRIVE)	NCDOT	SR 1004 (OLD OXFORD RD) TO NEW LOCATION. CONSTRUCT NEW LANES.	0.49	Highway	Economic Development	5	Durham-Chapel Hill-Carrboro MPO	HE-0007C	Division 5	Т							2023	\$600,000	\$600,000	THIS IS AN ECONOMIC DEVELOPMENT PROJECT FOR MERCK. PROGRAMMED FOR PLANNING AND ENVIRONMENTAL STUDY
WAKE	VARIOUS	NCDOT	INTERCHANGE IMPROVEMENTS AT US 1 / SR 1127 (NEW HILL-HOLLEMANN ROAD), INTERSECTION IMPROVEMENTS AT BOTH SR 1127 (NEW HILL-HOLLEMANN ROAD) / SR 1149 (FRIENDSHIP ROAD) AND SR 1149 (FRIENDSHIP ROAD) / SR 1149 (FRIENDSHIP ROAD) / SR 1149 (FRIENDSHIP ROAD) / SR 1149 (FRIENDSHIP ROAD) / SR 1149 (FRIENDSHIP ROAD) /		Highway	Economic Development	5	Capital Area MPO	HE-0010	Division 5	Т	2025	\$200,000			2026	\$9,300,000	2023	\$500,000	\$10,000,000	ONLY THIS IS AN ECONOMIC DEVELOPMENT PROJECT FOR AMGEN.

			BASIC PROJECT INFORMATION	ı		_					_		_	FISO	CAL YEAR PROJECT PH	ASE SCHEDULED TO	START		_		
COUNTY(S)	ROUTE/CITY	RESPONSIBLE AGENCY	DESCRIPTION	LENGTH (MILES)	MODE	FUNDING PROGRAM	DIVISION(S)	MPOs/RPOs	PROJECT ID	STI CATEGORY FUNDED	FUNDING SOURCE (SEE FUNDING SOURCES TAB FOR MORE INFO)	RIGHT-OF-WAY PROJECTED SCHEDULE	TOTAL REMAINING FUNDS NEEDED FOR RIGHT-OF-WAY	UTILITIES PROJECTED SCHEDULE	TOTAL REMAINING FUNDS NEEDED FOR UTILITIES	CONSTRUCTION PROJECTED SCHEDULE	TOTAL REMAINING FUNDS NEEDED FOR CONSTRUCTION	PROJECTED SCHEDULE FOR OTHER ACTIVITIES	TOTAL REMAINING FUNDS FOR OTHER ACTIVITIES	TOTAL REMAINING FUNDS NEEDED	COMMENT
WAKE	SR 5220 (JONES SAUSAGE ROAD)	NCDOT	SR 1004 (EAST GARNER ROAD) TO 1-40 IN GARNER. WIDEN ROADWAY FROM SOUTH OF SR 2585 (WILMINGTON ROAD) TO 1-40, INCLUDING ACCESS POINT IMPROVEMENTS, AND CONSTRUCT IMPROVEMENTS AT SR 1004 INTERSECTION AND 1-40 INTERCHANGE.	1.44	Highway	Economic Development	5	Capital Area MPO	U-6099	Division 5											UNDER CONSTRUCTION; THIS IS AN ECONOMIC DEVELOPMENT PROJECT FOR AMAZON
GRANVILLE, DURHAM	I-85 / US 15	NCDOT	NORTH OF SR 1637 (REDWOOD ROAD) IN DURHAM COUNTY TO SOUTH OF US 15 / SR 1100 (GATE ONE ROAD) IN GRANVILLE COUNTY. PAVEMENT REHABILITATION.	2.03	Highway	Interstate Maintenance	5	Durham-Chapel Hill-Carrboro MPO, Capital Area MPO, Kerr-Tar RPO	HI-0001	Statewide Mobility	NHPIM					2022	\$5,665,000			\$5,665,000	UNDER CONSTRUCTION
NASH, WAKE, JOHNSTON	US 264	NCDOT	US 264 FROM THE US 64 / US 264 SPLIT TO THE WILSON COUNTY LINE. PAVEMENT REHABILITATION.	14.27	Highway	Interstate Maintenance	4, 5	Upper Coastal Plain RPO, Capital Area MPO	HI-0013	Statewide Mobility	NHPIM					2027	\$16,500,000			\$16,500,000	
DURHAM	I-885	NCDOT	I-40 TO 0.4 MILES NORTH OF TW ALEXANDER DRIVE. PAVEMENT REHABILITATION.	2.28	Highway	Interstate Maintenance	5	Durham-Chapel Hill-Carrboro MPO	HI-0023	Statewide Mobility	NHPIM					2024	\$3,300,000			\$3,300,000	
DURHAM	I-85	NCDOT	ORANGE COUNTY LINE TO US 15 / US 501 IN DURHAM. PAVEMENT REHABILITATION	2.49	Highway	Interstate Maintenance	5	Durham-Chapel Hill-Carrboro MPO	I-5941	Statewide Mobility	NHFP, NHPIM, PROTCT					2024	\$26,600,000			\$26,600,000	
WAKE	1-40	NCDOT	SR 1728 (WADE AVENUE) TO I-440 / US 1 IN RALEIGH. PAVEMENT AND BRIDGE REHABILITATION.	3.84	Highway	Interstate Maintenance	5	Capital Area MPO	1-5943	Statewide Mobility	NHPIM					2022	\$18,419,000			\$18,419,000	UNDER CONSTRUCTION
WAKE	I-87 / US 64 / US 264	NCDOT	I-440 IN RALEIGH TO SR 1003 (ROLESVILLE ROAD). PAVEMENT REHABILITATION.	9.91	Highway	Interstate Maintenance	5	Capital Area MPO	I-5944	Statewide Mobility	NHPIM					2031	\$28,600,000			\$28,600,000	
WAKE	I-540	NCDOT	TRIANGLE TOWNE CENTER BOULEVARD IN RALEIGH TO I- 495 / US 64 / US 264 IN KNIGHTDALE. PAVEMENT REHABILITATION.	8.97	Highway	Interstate Maintenance	5	Capital Area MPO	1-5945	Statewide Mobility	NHPIM					2031	\$27,900,000			\$27,900,000	
DURHAM	I-40	NCDOT	US 15 / US 501 TO EAST OF NC 147. PAVEMENT REHABILITATION.	9.24	Highway	Interstate Maintenance	5	Durham-Chapel Hill-Carrboro MPO	I-5993	Statewide Mobility	NHFP, NHPIM					2026	\$37,331,000			\$37,331,000	TO BE LET WITH I-5994
WAKE, DURHAM	I-40	NCDOT	EAST OF NC 147 TO SR 1728 (WADE AVENUE). PAVEMENT REHABILITATION.	9.37	Highway	Interstate Maintenance	5	Capital Area MPO, Durham-Chapel Hill-Carrboro MPO	I-5995	Statewide Mobility	NHFP, NHPIM					2026	\$32,399,000			\$32,399,000	Combined with I-5996.
WAKE	I-440 / US 1	NCDOT	SR 1728 (WADE AVENUE) TO SR 2000 (WAKE FOREST ROAD) IN RALEIGH. PAVEMENT REHABILITATION.	4.85	Highway	Interstate Maintenance	5	Capital Area MPO	I-5997	Statewide Mobility	NHPIM					2024	\$23,100,000			\$23,100,000	
WAKE, DURHAM	I-540	NCDOT	I-40 IN DURHAM TO US 70 IN RALEIGH. PAVEMENT REHABILITATION.	4.25	Highway	Interstate Maintenance	5	Capital Area MPO, Durham-Chapel Hill-Carrboro MPO	I-5998	Statewide Mobility	NHPIM					2026	\$14,999,000			\$14,999,000	COORDINATE WITH I-5999 AND I-6000
WAKE	I-540	NCDOT	US 70 (GLENWOOD AVENUE) TO EAST OF TRIANGLE TOWN BOULEVARD IN RALEIGH. PAVEMENT REHABILITATION.	12.53	Highway	Interstate Maintenance	5	Capital Area MPO	1-5999	Statewide Mobility	NHPIM					2024	\$12,511,000			\$12,511,000	COORDINATE WITH I-5998 AND I-6000;
WAKE, DURHAM	I-540	NCDOT	I-40 IN DURHAM TO US 1 IN RALEIGH. BRIDGE PRESERVATION / REHABILITATION.	16.34	Highway	Interstate Maintenance	5	Capital Area MPO, Durham-Chapel Hill-Carrboro MPO	I-6000	Statewide Mobility	NHPIM					2029	\$7,610,000			\$7,610,000	COORDINATE WITH I-5998 AND I-5999
WAKE, FRANKLIN	I-87 / FUTURE I-87 / US 64 / US 264	NCDOT	SR 1003 (ROLESVILLE ROAD) TO NASH COUNTY LINE. PAVEMENT REHABILITATION.	13.38	Highway	Interstate Maintenance	5	Capital Area MPO, Kerr-Tar RPO	I-6001	Statewide Mobility	NHPIM					2025	\$30,000,000			\$30,000,000	
WAKE	US 401	NCDOT	SR 1393 (HILLTOP-NEEDMORE ROAD) / SR 2751 (HILLTOP ROAD) / SR 2752 (AIR PARK ROAD) INTERSECTION AND SR 1375 (LAKE WHEELER ROAD) INTERSECTION IN FUQUAY- VARINA. CONVERT TO REDUCED-CONFLICT INTERSECTIONS AND REALIGN SR 2751 TO INTERSECT OPPOSITE SR 1375.		Highway	Locally Selected	5	Capital Area MPO	HL-0006	Exempt	NНРВА	2024	\$2,601,000	2024	\$509,000	2025	\$30,500,000			\$33,610,000	
WAKE	NC 55	NCDOT	SR 1191 (TECHNOLOGY DRIVE) / SR 6107 (EAST WILLIAMS STREET) IN APEX. CONVERT INTERSECTION TO INTERCHANGE OR ALTERNATIVE INTERSECTION.	1	Highway	Locally Selected	5	Capital Area MPO	HL-0007	Exempt	BA, NHPBA	2024	\$9,100,000	2024	\$2,900,000	2025	\$27,099,000	2021	\$2,615,000	\$41,714,000	
WAKE, JOHNSTON, FRANKLIN, GRANVILLE, HARNETT	VARIOUS	NCDOT	INTERSECTION IMPROVEMENTS AT MULTIPLE LOCATIONS WITHIN THE CAPITAL AREA METROPOLITAN PLANNING ORGANIZATION (CAMPO) BOUNDARY.	S	Highway	Locally Selected	4, 5, 6	Capital Area MPO	HL-0008	Exempt											PROGRAMMED FOR PLANNING AND ENVIRONMENTAL STUDY ONLY
WAKE	NC 50 (BENSON ROAD)	NCDOT	SR 2812 (TIMBER DRIVE) INTERSECTION IN GARNER. INTERSECTION IMPROVEMENTS.	0.5	Highway	Locally Selected	5	Capital Area MPO	HL-0008C	Exempt	BA	2022	\$100,000			2024	\$525,000			\$625,000	RIGHT-OF-WAY IN PROGRESS
WAKE	SR 1152 (HOLLY SPRINGS ROAD)	NCDOT	SR 1301 (SUNSET LAKE ROAD) INTERSECTION IN HOLLY SPRINGS. INTERSECTION IMPROVEMENTS.	0.5	Highway	Locally Selected	5	Capital Area MPO	HL-0008D	Exempt	ВА	2024	\$630,000	2024	\$170,000	2025	\$3,400,000			\$4,200,000	RIGHT-OF-WAY IN PROGRESS
WAKE	SR 1010 (TEN-TEN ROAD)		SR 1006 (OLD STAGE ROAD) AND SR 1010 (TEN TEN ROAD) INTERSECTION IMPROVEMENTS.	0.5	Highway	Locally Selected	5	Capital Area MPO	HL-0008F	Exempt	BGBA	2025	\$510,000	2025	\$50,000	2026	\$2,000,000			\$2,560,000	
WAKE	SR 1375 (LAKE WHEELER ROAD)	NCDOT	SR 1393 (HILLTOP-NEEDMORE ROAD) INTERSECTION IN FUQUAY VARINA. INTERSECTION IMPROVEMENTS.	0.5	Highway	Locally Selected	5	Capital Area MPO	HL-0008G	Exempt	BA, BGBA	2023	\$790,000	2024	\$240,000	2025	\$2,000,000			\$3,030,000	RIGHT-OF-WAY IN PROGRESS
WAKE	SR 1371 / SR 1375 (LAKE WHEELER ROAD)	NCDOT	SR 1375 (SIMPKINS ROAD) / NON-SYSTEM (SIMPKINS FARM LANE) INTERSECTION. INTERSECTION IMPROVEMENTS.	0.5	Highway	Locally Selected	5	Capital Area MPO	HL-0008H	Exempt	ВА	2022	\$251,000	2022	\$300,000	2024	\$1,750,000			\$2,301,000	RIGHT-OF-WAY IN PROGRESS
WAKE	SR 1006 (OLD STAGE ROAD)		SR 1006 (OLD STAGE ROAD) AND SR 2736 (ROCK SERVICE STATION ROAD) INTERSECTION IMPROVEMENTS	0.5	Highway	Locally Selected	5	Capital Area MPO	HL-0008I	Exempt	ВА	2024	\$3,100,000	2024	\$350,000	2025	\$9,300,000			\$12,750,000	RIGHT-OF-WAY IN PROGRESS
WAKE	NC 50		NC 50 (BENSON ROAD) AT SR 2728 (RAND ROAD) AND SR 2711 (BUFFALOE ROAD). INTERSECTION IMPROVEMENTS, INCLUDING WIDENING OF BENSON ROAD BETWEEN RAND ROAD AND BUFFALOE ROAD.		Highway	Locally Selected	5	Capital Area MPO	HL-0008J	Exempt	BGBA	2024	\$1,000,000	2025	\$600,000	2025	\$14,300,000	2024	\$10,000	\$15,910,000	
WAKE	SR 1010 (TEN-TEN ROAD)	NCDOT	SR 1386 (BELLS LAKE ROAD) , SR 1386 (GRAHAM NEWTON ROAD) INTERSECTION. INTERSECTION IMPROVEMENTS.	0.5	Highway	Locally Selected	5	Capital Area MPO	HL-0008L	Exempt	ВА	2023	\$300,000	2023	\$225,000	2025	\$3,000,000			\$3,525,000	RIGHT-OF-WAY IN PROGRESS
WAKE	NC 42	NCDOT	SR 2735 (JOHNSON ROAD) INTERSECTION.INTERSECTION IMPROVEMENTS.	0.5	Highway	Locally Selected	5	Capital Area MPO	HL-00080	Exempt	BA	2023	\$175,000	2023	\$125,000	2025	\$1,300,000			\$1,600,000	RIGHT-OF-WAY IN PROGRESS
WAKE	SR 1010 (TEN-TEN ROAD)	NCDOT	NC 50 INTERSECTION. INTERSECTION IMPROVEMENTS.	0.5	Highway	Locally Selected	5	Capital Area MPO	HL-0008P	Exempt	BA, HSIP	2023	\$370,000	2023	\$240,000	2025	\$2,700,000			\$3,310,000	RIGHT-OF-WAY IN PROGRESS
WAKE	SR 1390 (OPTIMIST FARM ROAD)	NCDOT	SR 1386 (BELLS LAKE ROAD) INTERSECTION IN APEX. INTERSECTION IMPROVEMENTS.	0.5	Highway	Locally Selected	5	Capital Area MPO	HL-0008Q	Exempt	ВА	2024	\$360,000	2024	\$60,000	2025	\$3,034,000	2023	\$10,000	\$3,464,000	RIGHT-OF-WAY IN PROGRESS
WAKE	SR 1379 (PENNY ROAD)	NCDOT	SR 1382 (OLDE SOUTH ROAD) INTERSECTION IN RALIEGH. INTERSECTION IMPROVEMENTS.	0.5	Highway	Locally Selected	5	Capital Area MPO	HL-0008S	Exempt											DELETED.
WAKE	SR 1301 (SUNSET LAKE ROAD)	FUQUAY-VARINA	US 401 TO SR 1431 (PRODUCTS ROAD) IN FUQUAY- VARINA. WIDEN TO FOUR LANE FACILITY.	0.55	Highway	Locally Selected	5	Capital Area MPO	HL-0027	Division 5	BGDA, L	2023	\$385,000	2023	\$575,000	2024	\$578,000	2022	\$62,000	\$1,600,000	RIGHT-OF-WAY IN PROGRESS

			BASIC PROJECT INFORMATION											FISC	CAL YEAR PROJECT PH	ASE SCHEDULED TO	START				
COUNTY(S)	ROUTE/CITY	RESPONSIBLE AGENCY	DESCRIPTION	LENGTH (MILES)	MODE	FUNDING PROGRAM	DIVISION(S)	MPOs/RPOs	PROJECT ID	STI CATEGORY FUNDED	FUNDING SOURCE (SEE FUNDING SOURCES TAB FOR MORE INFO)	RIGHT-OF-WAY PROJECTED SCHEDULE	TOTAL REMAINING FUNDS NEEDED FOR RIGHT-OF-WAY	UTILITIES PROJECTED SCHEDULE	TOTAL REMAINING FUNDS NEEDED FOR UTILITIES	CONSTRUCTION PROJECTED SCHEDULE	TOTAL REMAINING FUNDS NEEDED FOR CONSTRUCTION	PROJECTED SCHEDULE FOR OTHER ACTIVITIES	TOTAL REMAINING FUNDS FOR OTHER ACTIVITIES	TOTAL REMAINING FUNDS NEEDED	COMMENT
WAKE	US 401	FUQUAY-VARINA	SR 1404 (MILL CREEK DRIVE) / IDEAL LANE IN FUQUAY- VARINA. IMPROVE INTERSECTION.	0.5	Highway	Locally Selected	5	Capital Area MPO	HL-0028	Exempt	BGDA, L, L(M)					2024	\$3,202,000	2022	\$134,000	\$3,336,000	UNDER CONSTRUCTION
WAKE	NC 55	HOLLY SPRINGS	SR 1115 (AVENT FERRY ROAD) TO SOUTH MAIN STREET IN HOLLY SPRINGS. CONSTRUCT 3RD SOUTHBOUND LANE.	0.39	Highway	Locally Selected	5	Capital Area MPO	HL-0029	Exempt	BGDA, L	2023	\$102,000			2024	\$914,000			\$1,016,000	RIGHT-OF-WAY IN PROGRESS
WAKE	SOUTH MAIN STREET	HOLLY SPRINGS	SR 1152 (HOLLY SPRINGS ROAD) TO EARP STREET IN HOLL	0.12	Highway	Locally Selected	5	Capital Area MPO	HL-0030	Division 5	BGDA, L	2023	451000			2024	749000			1200000	RIGHT-OF-WAY IN PROGRESS
WAKE	SR 1007 (POOLE ROAD)	NCDOT	SR 2233 (SMITHFIELD ROAD). UPGRADE INTERSECTION.	0.5	Highway	Locally Selected	5	Capital Area MPO	HL-0031	Division 5	BGDA, S	2022	\$340,000	2022	\$150,000	2024	\$1,700,000			\$2,190,000	"S" FUNDING REFLECTS SPOT MOBILITY FUNDS. RIGHT-OF-WAY IN PROGRESS
WAKE	LAKE BOONE TRAIL	RALEIGH	I-440 TO RIDGE ROAD IN RALEIGH. UPGRADE ROADWAY TO COMPLETE STREET.	0.5	Highway	Locally Selected	5	Capital Area MPO	HL-0032	Division 5	BGDA, L					2024	\$1,264,000			\$1,264,000	
WAKE	(SR 3126) AIRPORT BOULEVARD	NCDOT	GARDEN SQUARE LANE TO SR 1637 (CHURCH STREET) IN MORRISVILLE. CONSTRUCT ROADWAY ON NEW LOCATION.	0.44	Highway	Locally Selected	5	Capital Area MPO	HL-0033	Division 5	BGDA, L	2022	\$600,000			2025	\$6,474,000			\$7,074,000	RIGHT-OF-WAY IN PROGRESS
WAKE	SR 2768 (JUDD PARKWAY)	FUQUAY-VARINA	US 401 (SOUTH MAIN STREET) INTERSECTION IN FUQUAY- VARINA. CONSTRUCT TURN LANES.	0.5	Highway	Locally Selected	5	Capital Area MPO	HL-0041	Exempt	CMAQ, S, S(M)	2022	\$63,000			2023	\$745,000	2022	\$86,000	\$894,000	S(M) and S represent SPOT Mobility Funds of \$400k. RIGHT-OF-WAY IN PROGRESS
WAKE	(JUDD PARKWAY) SR 1110 / SR 5056	FUQUAY-VARINA	NC 55 (BROAD STREET) INTERSECTION IN FUQUAY- VARINA. CONSTRUCT DEDICATED TURN LANES ON SR 5056 LEG OF JUDD PARKWAY.	0.5	Highway	Locally Selected	5	Capital Area MPO	HL-0042	Exempt	CMAQ, L	2023	\$140,000	2023	\$260,000	2024	\$1,274,000	2022	\$253,000	\$1,927,000	RIGHT-OF-WAY IN PROGRESS
WAKE	(SIX FORKS ROAD) SR 1005	NCDOT	SR 2006 (DURANT ROAD) INTERSECTION IN RALEIGH. ADD NORTHBOUND AND WESTBOUND RIGHT TURN LANES.	0.5	Highway	Locally Selected	5	Capital Area MPO	HL-0043	Exempt	CMAQ, S	2024	\$275,000			2025	\$1,040,000	2022	\$190,000	\$1,505,000	"S" FUNDING REFLECTS SPOT MOBILITY FUNDS
FRANKLIN	(BUNN ROAD) SR 1230	LOUISBURG	KENMORE AVENUE TO US 401 / NC 56 (BICKETT BOULEVARD) IN LOUISBURG. REDUCE 4 LANES TO 2 LANES AND CONSTRUCT BICYCLE AND PEDESTRIAN IMPROVEMENTS.	0.35	Highway	Locally Selected	5	Kerr-Tar RPO	HL-0044	Exempt	CMAQ, L	2025	\$38,000			2024	\$462,000	2022	\$106,000	\$606,000	
WAKE	SR 1349 (DILLARD DRIVE)	NCDOT	VILLAGE TAVERN ROAD TO SR 1319 (JONES FRANKLIN ROAD) IN RALEIGH. INSTALL TWO WAY LEFT TURN LANE.	0.15	Highway	Locally Selected	5	Capital Area MPO	HL-0050	Division 5	BGDA, HF	2023	\$299,000			2025	\$973,000			\$1,272,000	"S" funds represent SPOT Mobility funds. RIGHT-OF-WAY IN PROGRESS
WAKE	SR 1319 (JONES FRANKLIN ROAD)	NCDOT	ATHENS DRIVE IN RALEIGH. INSTALL LEFT TURN LANES.		Highway	Locally Selected	5	Capital Area MPO	HL-0051	Division 5	BGDA, S	2024	\$80,000			2026	\$400,000	2023	\$110,000	\$590,000	
WAKE	BLUE RIDGE ROAD	RALEIGH	HOMEWOOD BANKS DRIVE TO CRABTREE VALLEY AVENUE IN RALEIGH. ADD CENTER TURN LANE, RAISED MEDIAN, COMPLETE STREETS IMPROVEMENTS, AND GRADE SEPARATION WITH HOUSE CREEK GREENWAY CONNECTION.	0.32	Highway	Locally Selected	5	Capital Area MPO	HL-0052	Division 5	BGDA, L, S					2024	\$7,997,000	2024	\$10,000	\$8,007,000	
DURHAM, ORANGE, CHATHAM	VARIOUS	NCDOT	UNALLOCATED CARBON REDUCTION PROGRAM FUNDS IN THE DURHAM PLANNING ORGANIZATION.	I	Highway	Locally Selected	5, 7, 8	Durham-Chapel Hill-Carrboro MPO	HL-0094	Exempt	CRPDA, L					2023	\$4,945,000			\$4,945,000	
WAKE, JOHNSTON, FRANKLIN, GRANVILLE, HARNETT	VARIOUS	NCDOT	UNALLOCATED CARBON REDUCTION PROGRAM FUNDS IN THE CAPITAL AREA METROPOLITAN PLANNING ORGANIZATION.	I	Highway	Locally Selected	4, 5, 6	Capital Area MPO	HL-0105	Exempt	CRPDA, L					2023	\$12,588,000			\$12,588,000	
WAKE	SR 1005 (SIX FORKS ROAD)	RALEIGH	ROWAN STREET TO SR 1827 (LYNN ROAD) IN RALEIGH. CONSTRUCT SIX-LANE MEDIAN DIVIDED AVENUE WITH SIDEWALKS. SEPARATED BIKEWAYS, PROTECTED INTERSECTIONS, UPGRADED TRAFFIC SIGNALS AND UPGRADED TRANSIT STOPS. INTERSECTION OF US 15 AND SR 1129 (HESTER ROAD) IN	1.69	Highway	Locally Selected	5	Capital Area MPO	HL-0119	Division 5	BGANY, L					2024	\$28,000,000	2024	\$10,000	\$28,010,000	
GRANVILLE	US 15	CREEDMOOR	CREEDMOOR. IMPROVE INTERSECTION.		Highway	Locally Selected	5	Capital Area MPO	HL-0120	Division 5											PROJECT DELETED.
WAKE	NC 50	CREEDMOOR	INTERSECTION OF NC 50 AND SR 1901 (OLD WEAVER TRAIL) IN CREEDMOOR. IMPROVE INTERSECTION.	0.5	Highway	Locally Selected	5	Capital Area MPO	HL-0121	Division 5	BGDA, HF(M)	2024	\$103,000			2024	\$777,000	2024	\$266,000	\$1,146,000	HF(M) REPRESENTS SPOT MOBILITY FUNDS FOR THE MATCHING FUNDS
WAKE	NC 50	NCDOT	INTERSECTION OF NC 50 AND MOUNT VERNON CHURCH ROAD. IMPROVE INTERSECTION.	0.5	Highway	Locally Selected	5	Capital Area MPO	HL-0122	Division 5	BGDA, HF, HF(M)	2024	\$187,000			2025	\$210,000	2024	\$232,000	\$629,000	HF and HF(M) REPRESENT SPOT MOBILITY FUNDING
DURHAM, ORANGE, CHATHAM	VARIOUS	NCDOT	DURHAM-CHAPEL HILL-CARRBORO METROPOLITAN PLANNING ORGANIZATION (DCHCMPO) PLANNING ALLOCATION AND UNIFIED WORK PROGRAM.		Highway	Locally Selected	5, 7, 8	Durham-Chapel Hill-Carrboro MPO	U-4727	Division 5, 7, 8	BGDA, L							2024	\$25,394,000	\$25,394,000	PRIOR YEAR AMOUNT INCLUDES \$223K FEDERAL TIGER GRANT
WAKE, JOHNSTON, FRANKLIN, GRANVILLE, HARNETT	VARIOUS	NCDOT	CAPITAL AREA METROPOLITAN PLANNING ORGANIZATION (CAMPO) SURFACE TRANSPORTATION BLOCK GRANT DIRECT ATTRIBUTABLE (DA) FUNDS - RESERVED FOR FUTURE PROGRAMMING.		Highway	Locally Selected	4, 5, 6	Capital Area MPO	U-4735	Division 4, 5, 6	BGDA					2028	\$77,938,000			\$77,938,000	
WAKE, JOHNSTON, FRANKLIN, GRANVILLE, HARNETT	VARIOUS	NCDOT	CAPITAL AREA METROPOLITAN PLANNING ORGANIZATION (CAMPO) PLANNING (PL) SUPPLEMENT.		Highway	Locally Selected	4, 5, 6	Capital Area MPO	U-4850	Division 4, 5, 6	BGDA, L							2022	\$19,000,000	\$19,000,000	FORMERLY U-9999B - IN PROGRESS
DURHAM, ORANGE, CHATHAM	VARIOUS	NCDOT	DURHAM-CHAPEL HILL-CARRBORO METROPOLITAN PLANNING ORGANIZATION (DCHCMPO) SURFACE TRANSPORTATION BLOCK GRANT DIRECT ATTRIBUTABLE (DA) FUNDS - RESERVED FOR FUTURE PROGRAMMING.		Highway	Locally Selected	5, 7, 8	Durham-Chapel Hill-Carrboro MPO	U-5023	Division 5, 7, 8	BGDA					2023	\$48,984,000			\$48,984,000	INCLUDES \$137K TO BE ALLOCATED TO TG- 5235; \$1548K ALLOCATED TO U-4726.
WAKE, JOHNSTON, FRANKLIN, GRANVILLE, HARNETT	VARIOUS	NCDOT	OPERATIONAL IMPROVEMENTS FOR SAFETY AND CONGESTION MITIGATION.		Highway	Locally Selected	4, 5, 6	Capital Area MPO	U-5118	Division 4, 5, 6	BGDA, L					2020	\$4,477,000			\$4,477,000	IN PROGRESS. PLANNING, DESIGN, RIGHT-OF- WAY AND CONSTRUCTION BY OTHERS.
WAKE	MORRISVILLE PARKWAY EXTENSION	CARY	SR 1600 / SR 1625 (GREEN LEVEL CHURCH ROAD) TO EAST OF NC 55 IN CARY. MULTI-LANE FACILITY ON NEW LOCATION, INCLUDING INTERCHANGE AT NC 540 (TRIANGLE EXPRESSWAY / WESTERN WAKE FREEWAY).	1.83	Highway	Locally Selected	5	Capital Area MPO	U-5315												PART C CONSTRUCTION BY TOWN OF CARY
WAKE	MORRISVILLE PARKWAY EXTENSION	CARY	WEST OF HIGHCROFT DRIVE TO EAST OF MILLS PARK DRIVE IN CARY. CONSTRUCT 2-LANE FACILITY ON 4-LANE RIGHT OF WAY.	0.48	Highway	Locally Selected	5	Capital Area MPO	U-5315A	Division 5											PROJECT COMPLETE.
WAKE	MORRISVILLE PARKWAY EXTENSION	CARY	NC 540 (TRIANGLE EXPRESSWAY / WESTERN WAKE FREEWAY). CONSTRUCT INTERCHANGE.	1	Highway	Locally Selected	5	Capital Area MPO	U-5315B	Division 5											PROJECT COMPLETE.

			BASIC PROJECT INFORMATION	N .									1	FISC	CAL YEAR PROJECT PH	ASE SCHEDULED TO S	TART	1			
COUNTY(S)	ROUTE/CITY	RESPONSIBLE AGENCY	DESCRIPTION	LENGTH (MILES)	MODE	FUNDING PROGRAM	DIVISION(S)	MPOs/RPOs	PROJECT ID	STI CATEGORY FUNDED	FUNDING SOURCE (SEE FUNDING SOURCES TAB FOR MORE INFO)	RIGHT-OF-WAY PROJECTED SCHEDULE	TOTAL REMAINING FUNDS NEEDED FOR RIGHT-OF-WAY	UTILITIES PROJECTED SCHEDULE	TOTAL REMAINING FUNDS NEEDED FOR UTILITIES	CONSTRUCTION PROJECTED SCHEDULE	TOTAL REMAINING FUNDS NEEDED FOR CONSTRUCTION	PROJECTED SCHEDULE FOR OTHER ACTIVITIES	TOTAL REMAINING FUNDS FOR OTHER ACTIVITIES	TOTAL REMAINING FUNDS NEEDED	COMMENT
WAKE	SR 1650 (REEDY CREEK ROAD)	CARY	NC 54 (NE MAYNARD ROAD) TO SR 1652 (HARRISON AVENUE) IN CARY. WIDEN FROM 2 TO 3 LANES, TO INCLUDE ROUNDABOUTS, AS WELL AS PEDESTRIAN AND BICYCLE ENHANCEMENTS.	1.2	Highway	Locally Selected	5	Capital Area MPO	U-5501	Division 5	BGDA, L					2020	\$7,692,000			\$7,692,000	UNDER CONSTRUCTION BY TOWN OF CARY
WAKE	SR 1650 (REEDY CREEK ROAD)	CARY	SR 1652 (HARRISION AVENUE) TO SOUTH OF WATTS POND LANE IN CARY, WIDEN ROADWAY TO THREE LANE! INSTALL ROUNDABOUTS AND PEDESTRIAN ENHANCEMENTS	0.38	Highway	Locally Selected	5	Capital Area MPO	U-5501A	Division 5											
WAKE	SR 1930 (STADIUM DRIVE) SR 1933 (WEST NORTH AVENUE	WAKE FOREST	SR 1930 (STADIUM DRIVE), US 1 TO SR 1954 (NORTH WINGATE STREET) IN WAKE FOREST. COMPLETE STREET IMPROVEMENTS TO INCLUDE: WIDEN TO THREE-LANE CURB AND GUTTER SECTION, CONSTRUCT SIDEWALK, MULTI-USE PATH, BICYCLE LANES, AND PEDESTRIAN / TRANSIT AMENITIES.	1.33	Highway	Locally Selected	5	Capital Area MPO	U-5515	Division 5											UNDER CONSTRUCTION BY TOWN OF WAKE FOREST
WAKE	SR 1115 (AVENT FERRY ROAD)	HOLLY SPRINGS	WEST OF SR 1101 (PINEY GROVE - WILBON ROAD) TO VILLAGE WALK DRIVE IN HOLLY SPRINGS. OPERATIONAL IMPROVEMENTS.	0.25	Highway	Locally Selected	5	Capital Area MPO	U-5529	Division 5	BGDA, L					2020	\$2,330,000			\$2,330,000	UNDER CONSTRUCTION BY TOWN OF HOLLY SPRINGS
WAKE	SR 1521 (LAKE PINE DRIVE)	APEX	WIDEN TO 3 LANES - NORTH OF MACGREGOR PINES ROAD TO NORTH OF VERSAILLES DRIVE. INCL. 10 FT MULTI-USE PATH EAST SIDE; 5 FT SIDEWALK WEST SIDE.	0.31	Highway	Locally Selected	5	Capital Area MPO	U-5537	Division 5	BGDA, L					2021	\$585,000			\$585,000	UNDER CONSTRUCTION BY TOWN OF APEX
ORANGE, DURHAM	VARIOUS	CHAPEL HILL	VARIABLE MESSAGE SIGNS FOR TRAFFIC MANAGEMENT ON MAJOR CORRIDORS IN CHAPEL HILL.		Highway	Locally Selected	5, 7	Durham-Chapel Hill-Carrboro MPO	U-5543	Exempt											UNDER CONSTRUCTION BY TOWN OF CHAPEL HILL
WAKE	SR 3014 (MORRISVILLE- CARPENTER ROAD)	MORRISVILLE	SR 1613 (DAVIS DRIVE) TO WEST OF NC 54 IN MORRISVILLE. WIDEN TO 4-LANE DIVIDED FACILITY.	1.2	Highway	Locally Selected	5	Capital Area MPO	U-5618	Division 5	BGDA, L, S					2020	\$7,463,000			\$7,463,000	UNDER CONSTRUCTION BY TOWN OF MORRISVILLE; "S" FUNDS REFLECT CONTRACT RESURFACING ALLOCATION
WAKE	APEX PEAKWAY	APEX	JAMES STREET TO TOWHEE DRIVE. CONSTRUCT GRADE SEPARATED INTERCHANGE FOR APEX PEAKWAY AT SOUTH SALEM STREET AND CSX RR.	0.25	Highway	Locally Selected	5	Capital Area MPO	U-5928	Division 5	BGDA, L, RR					2024	\$25,000,000			\$25,000,000	
WAKE	SR 2542 (ROCK QUARRY ROAD)	RALEIGH	OLDE BIRCH ROAD TO SR 2544 (SUNNYBROOK ROAD) IN RALEIGH. WIDEN TO 4-LANE DIVIDED FACILITY.	0.83	Highway	Locally Selected	5	Capital Area MPO	U-6093	Division 5	BGDA, L	2021	\$1,891,000			2022	\$11,062,000			\$12,953,000	RIGHT-OF-WAY IN PROGRESS
WAKE	SR 1152 (HOLLY SPRINGS ROAD)	HOLLY SPRINGS	EAST OF NC 55 TO FLINT POINT LANE IN HOLLY SPRINGS. WIDEN FROM 2 TO 4 LANES.	0.83	Highway	Locally Selected	5	Capital Area MPO	U-6094	Division 5	BGDA, L	2020	\$1,480,000			2024	\$1,521,000			\$3,001,000	RIGHT OF WAY IN PROGRESS BY TOWN OF HOLLY SPRINGS
WAKE	SR 2763 (OLD HONEYCUTT ROAD) SR 1301 (PURFOY ROAD)	FUQUAY-VARINA	INTERSECTION OF OLD HONEYCUTT ROAD (SR 2763) AND PURFOY ROAD (SR 1301) IN FUQUAY-VARINA. INTERSECTION IMPROVEMENTS.	0.5	Highway	Locally Selected	5	Capital Area MPO	U-6096	Division 5											UNDER CONSTRUCTION
WAKE	NC 98	WAKE FOREST	CAMP KANATA RD AND NC 98 IN WAKE FOREST. IMPROVINTERSECTION, ADD TURN LANES ON NC 98.	O.75	Highway	Locally Selected	5	Capital Area MPO	U-6222	Exempt	BGDA, S					2021	\$1,050,000	2020	\$150,000	\$1,200,000	"S" FUNDING REFLECTS SPOT SAFETY PROGRAM MATCH; UNDER CONSTRUCTION
WAKE	SR 2700 (WHITE OAK RD)	GARNER	SR 2709 (ACKERMAN RD), SR 2547 (HEBRON CHURCH RD AND SR 2700 (WHITE OAK RD) IN GARNER. IMPROVE INTERSECTION AND ADD MULTI-LANE ROUNDABOUT.	1.06	Highway	Locally Selected	5	Capital Area MPO	U-6225	Division 5	BGDA, L	2021	\$75,000			2024	\$2,080,000			\$2,155,000	PLANNING / DESIGN / RIGHT OF WAY / CONSTRUCTION BY TOWN OF GARNER. RIGHT-OF-WAY IN PROGRESS.
WAKE	SR 1624 (CARPENTER FIRE STATION	CARY	NC 55 TO CAMERON POND DRIVE IN CARY. WIDEN TO	0.95	Highway	Locally Selected	5	Capital Area MPO	U-6227	Division 5	BGANY, BGDA, L	2021	\$5,629,000			2024	\$8,100,000			\$13,729,000	RIGHT OF WAY IN PROGRESS.
WAKE	US 401 BUSINESS (SOUTH MAIN STREET) SR 2051 ROAD);	ROLESVILLE	MULTI LANES. SR 2051 (BURLINGTON MILLS ROAD), EAST OF ROLESVILL MIDDLE SCHOOL TO US 401 BUSINESS (SOUTH MAIN STREET) IN ROLESVILLE. REALIGN ROADWAY AND CONSTRUCT NEW INTERSECTION WITH SOUTH MAIN STREET. US 401 BUSINESS (SOUTH MAIN STREET), SR 2051 (BURLINGTON MILLS ROAD) TO NORTH OF SR 1003 (EAST YOUNG STREET) / SR 1945 (WEST YOUNG STREET) IN ROLESVILLE. CONSTRUCT SIDEWALK EXTENSIONS AND COMPLETE STREET IMRPOVEMENTS.	0.5	Highway	Locally Selected	5	Capital Area MPO	U-6241	Division 5	BGDA, L					2022	\$20,452,000			\$20,452,000	UNDER CONSTRUCTION
WAKE	SR 2015 (DIXIE FOREST ROAD) / SR 3555 (OLD WAKE FO	RALEIGH	SR 2015 / SR 2041 (SPRING FOREST ROAD) TO US 1 (CAPITAL BOULEVARD) IN RALEIGH. UPGRADE TO A COMPLETE STREET.	1.44	Highway	Locally Selected	5	Capital Area MPO	U-6242	Division 5	BGDA, L	2023	\$1,700,000	2023	\$1,100,000	2024	\$11,148,000			\$13,948,000	RIGHT-OF-WAY IN PROGRESS.
WAKE	SR 1152 (HOLLY SPRINGS ROAD)	HOLLY SPRINGS	FLINT POINT LANE TO SR 1301 (SUNSET LAKE ROAD) IN HOLLY SPRINGS. WIDEN TO A FOUR-LANE MEDIAN-DIVIDED FACILITY AND CONSTRUCT SIDEWALK.	1.52	Highway	Locally Selected	5	Capital Area MPO	U-6243	Division 5	BGDA, L					2022	\$18,000,000			\$18,000,000	UNDER CONSTRUCTION
WAKE	US 64 BUSINESS (WENDELL BOULEVARD) WENDELL BOULEV	WENDELL	SR 1007 (WENDELL FALLS PARKWAY) IN WENDELL. IMPROVE INTERSECTION AND INCLUDE CLOSURE OF WALL STREET.	0.5	Highway	Locally Selected	5	Capital Area MPO	U-6244	Exempt	BGDA, L	2022	\$110,000			2024	\$423,000			\$533,000	RIGHT-OF-WAY IN PROGRESS.
WAKE	SHELLEY ROAD	RALEIGH	REPLACE BRIDGE NUMBER 378 OVER MINE CREEK FROM SHADOWBROOK DRIVE TO FOREST LAWN COURT.	0.25	Highway	Municipal Bridge	5	Capital Area MPO	HM-0002	Division 5	BFPOFF			2024	\$250,000	2024	\$2,500,000			\$2,750,000	
WAKE	CHESWICK DRIVE	RALEIGH	REPLACE BRIDGE NUMBER 627 OVER BIG BRANCH CONNECTING OAKLAND DRIVE TO CHESWICK DRIVE.	0.25	Highway	Municipal Bridge	5	Capital Area MPO	HM-0003	Division 5	BFPOFF	2024	\$250,000	2025	\$250,000	2025	\$1,250,000	2024	\$500,000	\$2,250,000	
GRANVILLE	VEAZEY ROAD		INTERSECTION OF VEAZEY ROAD, CENTRAL AVENUE, AND WESTBROOK. INSTALL ROUNDABOUT.	0.5	Highway	NCDOT Selected (Other Selection Process)	5	Kerr-Tar RPO	HN-0024	Division 5	CRPLT5, HF(M), L, T(M)					2024	\$2,009,000	2024	\$700,000	\$2,709,000	HF REPRESENTS HIGH-IMPACT LOW-COST HIGHWAY FUNDS
WAKE, DURHAM, ORANGE	TRIANGLE J COUNCIL OF GOVERNMENTS	TRIANGLE J COUNCIL OF GOVERNMENTS (COG)	TRIANGLE J COUNCIL OF GOVERNMENTS (COG). TRANSPORTATION DEMAND MANAGEMENT PROGRAM FOR ORGANIZATIONS IN TRIANGLE OZONE NON- ATTAINMENT AREA.		Highway	Other	5, 7	Capital Area MPO, Durham-Chapel Hill-Carrboro MPO	C-4924	Exempt											
WAKE, DURHAM, ORANGE	TRIANGLE J COUNCIL OF GOVERNMENTS	NCDOT	TRANSPORTATION DEMAND MANAGEMENT PROGRAM FOR ORGANIZATIONS IN CAPITAL AREA MPO (CAMPO)		Highway	Other	5, 7	Capital Area MPO, Durham-Chapel Hill-Carrboro MPO	C-4924A	Exempt											IN PROGRESS
WAKE, DURHAM, ORANGE	TRIANGLE J COUNCIL OF GOVERNMENTS	NCDOT	TRANSPORTATION DEMAND MANAGEMENT PROGRAM FOR ORGANIZATIONS IN DURHAM-CHAPEL HILL- CARRBORO (DCHC)		Highway	Other	5, 7	Capital Area MPO, Durham-Chapel Hill-Carrboro MPO	C-4924B	Exempt	CMAQ, L							2022	\$714,000	\$714,000	IN PROGRESS

			BASIC PROJECT INFORMATION	1										EISC	AL YEAR PROJECT PH	ASE SCHEDILLED TO S	TART				
COUNTY(S)	ROUTE/CITY	RESPONSIBLE AGENCY	DESCRIPTION	LENGTH (MILES)	MODE	FUNDING PROGRAM	DIVISION(S)	MPOs/RPOs	PROJECT ID	STI CATEGORY FUNDED	FUNDING SOURCE (SEE FUNDING SOURCES TAB FOR MORE INFO)	RIGHT-OF-WAY PROJECTED SCHEDULE	TOTAL REMAINING FUNDS NEEDED FOR RIGHT-OF-WAY	UTILITIES PROJECTED SCHEDULE	TOTAL REMAINING FUNDS NEEDED FOR UTILITIES	CONSTRUCTION PROJECTED SCHEDULE	TOTAL REMAINING FUNDS NEEDED FOR CONSTRUCTION	PROJECTED SCHEDULE FOR OTHER ACTIVITIES	TOTAL REMAINING FUNDS FOR OTHER ACTIVITIES	TOTAL REMAINING FUNDS NEEDED	COMMENT
WAKE, JOHNSTON, FRANKLIN, GRANVILLE	VARIOUS	NCDOT	PROJECTS TO IMPROVE CONGESTION AND AIR QUALITY IN THE CAPITAL AREA MPO.		Highway	Other	4, 5	Capital Area MPO	C-5604	Exempt	BGDA, CMAQ, L	2020	\$1,188,000			2020	\$23,622,000	2020	\$4,081,000	\$28,891,000 I	N PROGRESS
WAKE	MINGO CREEK GREENWAY	KNIGHTDALE	EXISTING GREENWAY TO KNIGHTDALE STATION PARK IN KNIGHTDALE		Highway	Other	5	Capital Area MPO	C-5604HA	Exempt	CMAQ, L	2024	\$300,000			2023	\$3,431,000			\$3,731,000 l	JNDER CONSTRUCTION
WAKE	HIGGINS GREENWAY	CARY	TOWN OF CARY HIGGINS GREENWAY PHASE 3		Highway	Other	5	Capital Area MPO	C-5604ID	Exempt	CMAQ, L					2023	\$1,249,000			\$1,249,000	
DURHAM, ORANGE, CHATHAM	VARIOUS	NCDOT	PROJECTS TO IMPROVE CONGESTION AND AIR QUALITY IN THE DURHAM / CHAPEL HILL / CARRBORO MPO.		Highway	Other	5, 7, 8	Durham-Chapel Hill-Carrboro MPO	C-5605	Exempt	CMAQ, L	2020	\$447,000			2020	\$6,095,000	2020	\$2,051,000		N PROGRESS
DURHAM	VARIOUS	DURHAM	INSTALL SIGNS & KIOSKS		Highway	Other	5	Durham-Chapel Hill-Carrboro MPO	C-5605H	Exempt	CMAQ, L					2024	\$605,000			\$605,000	
GRANVILLE, FRANKLIN, PERSON	VARIOUS	HENDERSON COUNTY	PROJECTS TO IMPROVE CONGESTION AND AIR QUALITY IN THE KERR-TAR RPO.		Highway	Other	5	Kerr-Tar RPO	C-5610	Exempt	CMAQ, L	2020	\$105,000			2020	\$618,000	2020	\$315,000	\$1,038,000	N PROGRESS
WAKE	RALEIGH		NEW HOPE ROAD AND EVA MAE DRIVE. CONSTRUCT TURN LANES.	0.5	Highway	Other	5	Capital Area MPO	HN-0012	Exempt	CMAQ, L	2025	\$63,000			2026	\$676,000	2024	\$161,000	\$900,000	
DURHAM	ERWIN ROAD		ERWIN ROAD AT CORNWALLIS ROAD. CONSTRUCT TURN LANES.	0.5	Highway	Other	5	Durham-Chapel Hill-Carrboro MPO	HN-0013	Exempt	CMAQ, L	2025	\$100,000			2026	\$746,000	2024	\$258,000	\$1,104,000	
DURHAM	CORNWALLIS ROAD		CORNWALLIS ROAD AND ALSTON AVENUE. CONSTRUCT TURN LANES.	0.5	Highway	Other	5	Durham-Chapel Hill-Carrboro MPO	HN-0014	Exempt	CMAQ, L	2025	\$44,000			2026	\$546,000	2024	\$248,000	\$838,000	
GRANVILLE	US 158		US 158 AND DORSEY ROAD. CONSTRUCT ROUNDABOUT.	0.5	Highway	Other	5	Kerr-Tar RPO	HN-0015	Region C	CMAQ, CRPLT5, T(M)	2025	\$156,000			2026	\$1,945,000	2024	\$700,000	\$2,801,000	
WAKE	RALEIGH		COLE-GLENWOOD-WADE AVENUE. CONSTRUCT TURN LANES.	0.5	Highway	Other	5	Capital Area MPO	HN-0016	Exempt	CMAQ, L	2025	\$25,000			2026	\$235,000	2024	\$124,000		
GRANVILLE	US 15		HESTER ROAD AND US 15. CONSTRUCT ROUNDABOUT.	0.5	Highway	Other	5	Capital Area MPO	HN-0017	Exempt	CMAQ, HF(M)	2025	\$180,000			2026	\$1,716,000	2024	\$322,000		HF(M) REPRESENTS SPOT MOBILITY FUNDS FOR THE MATCHING FUNDS
WAKE	ZEBULON		PEARCES ROAD AND PROCTOR STREET. CONSTRUCT ROUNDABOUT.	0.5	Highway	Other	5	Capital Area MPO	HN-0018	Exempt	CMAQ, L	2025	\$125,000			2026	\$690,000	2024	\$118,000	\$933,000	
WAKE	VARIOUS	NCDOT	NCDOT MULTI-MODAL CONNECTED VEHICLE PILOT PROGRAM, NORTH CAROLINA STATE UNIVERSITY CAMPUS IN RALEIGH.		Highway	Other	5	Capital Area MPO	HO-0001	Exempt	DP, S					2022	\$227,000	2021	\$311,000	\$538,000	DP" FUNDS REFLECT FEDERAL ADVANCED RANSPORTATION AND CONGESTION MANAGEMENT TECHNOLOGIES DEPLOYMENT (ATCMTD) PROGRAM GRANT
WAKE	NCSU CAMPUS	NCDOT	MULTIMODAL CONNECTED VEHICLE PILOT (MMCVP) CONNECTED VEHICLE INFRASTRUCTURE, CONNECTED VEHICLE APPLICATIONS, TRAFFIC SIGNAL IMPROVEMENTS, PROJECT MANAGEMENT.		Highway	Other	5	Capital Area MPO	HO-0001AA	Exempt	DP, S					2023	\$2,981,000	2021	\$369,000		UNDER CONSTRUCTION
WAKE	NCSU CAMPUS NCSU CAMPUS	NCDOT NCDOT	FIBER OPTIC CABLE INSTALLATION. ECO DRIVING APPLICATION		Highway Highway	Other Other	5 5	Capital Area MPO Capital Area MPO	HO-0001AB HO-0001AC	Exempt Exempt	DP, S DP, S					2024 2024	\$168,000 \$704,000	2022 2023	\$150,000 \$74,000		PROJECT DELETED
WAKE	NCSU CAMPUS	NCDOT	SYSTEMS ENGINEERING, GRANT ADMINISTRATION		Highway	Other	5	Capital Area MPO	HO-0001B	Exempt	DP, S							2021	\$200,000		
MECKLENBURG, WAKE, GUILFORD, FORSYTH, DURHAM, CABARRUS, GASTON, JOHNSTON, UNION, CATAWBA, DAVIDSON, IREDELL, ORANGE, ROWAN, NASH, DAVIE, EDGECOMBE, GRANVILLE, HAYWOOD	VARIOUS	NCDOT	NCDOT TRAFFIC SYSTEMS OPERATIONS. INSTALL STATEWIDE ITS DEVICE OPERATIONS.		Highway Highway	Other Other	5 4, 5, 7, 9, 10, 12, 14	Capital Area MPO Charlotte Regional TPO, Capital Area MPO, Durham-Chapel Hill- Carrboro MPO, Winston-Salem Urban Area MPO, Generius-Rowan MPO, High Point Urban Area MPO, Gaston-Cleveland-Lincoln MPO, Greater Hickory MPO, Rocky Mount Urban Area MP	HO-0001C	Exempt Exempt	DP, S CMAQ, S(M)					2022	\$21,605,000	2021	\$310,000		UNDER CONSTRUCTION.
MECKLENBURG, WAKE, GUILFORD, FORSYTH, DURHAM, CABARRUS, GASTON, JOHNSTON, UNION, CATAWBA, DAVIDSON, IREDELL, ORANGE, ROWAN, LINCOLN, NASH, CHATHAM, DAVIE, EDGECOMBE, FRANKLIN, GRANVILLE, HAYWOOD, PERSON, SWAIN	NORTH CAROLINA DEPARTMENT OF ENVIRONMENT AND NATUR	NCDOT	NORTH CAROLINA AIR AWARENESS OUTREACH PROGRAM TO PROVIDE EDUCATION AND PRODUCE DAILY AIR QUALITY FORECAST.	м	Highway	Other		Charlotte Regional TPO, Capital Area MPO, Durham-Chapel Hill- Carrboro MPO, Cabarrus-Rowan MPO, Winston-Salem Urban Area MPO, Gaston-Cleveland-Lincoln MPO, Greensboro Urban Area MPO, High Point Urban Area MPO, Greater Hickory MPO, Kerr-Tar RPO, Rocky Mount	но-0009	Exempt	CMAQ, L, S							2022	\$1,604,000	\$1,604,000	S" FUNDING REFLECTS PARTICIPATION BY DAQ - IN PROGRESS

			BASIC PROJECT INFORMATION	I									FISC	CAL YEAR PROJECT PH	ASE SCHEDULED TO S	TART				
COUNTY(S)	ROUTE/CITY	RESPONSIBLE AGENCY	DESCRIPTION	LENGTH MO	DE FUNDING PROGRAM	DIVISION(S)	MPOs/RPOs	PROJECT ID	STI CATEGORY FUNDED	FUNDING SOURCE (SEE FUNDING SOURCES TAB FOR MORE INFO)	RIGHT-OF-WAY PROJECTED SCHEDULE	TOTAL REMAINING FUNDS NEEDED FOR RIGHT-OF-WAY	UTILITIES PROJECTED SCHEDULE	TOTAL REMAINING FUNDS NEEDED FOR UTILITIES	CONSTRUCTION PROJECTED SCHEDULE	TOTAL REMAINING FUNDS NEEDED FOR CONSTRUCTION	PROJECTED SCHEDULE FOR OTHER ACTIVITIES	TOTAL REMAINING FUNDS FOR OTHER ACTIVITIES	TOTAL REMAINING FUNDS NEEDED	COMMENT
WAKE, IREDELL, MECKLENBURG, ROWAN, CLEVELAND UNION, CABARRUS, GASTON, JOHNSTON DURHAM, LINCOLN, FRANKLIN, ORANGE, CHATHAM, GRANVILLE, HARNETT	STATEWIDE TRAFFIC OPERATIONS	NCDOT	IMPLEMENT STATEWIDE TRAFFIC OPERATIONS ACTIVITIES SUCH AS TRAFFIC MANAGEMENT CENTERS, TRAVELER INFORMATION, INTELLIGENT TRANSPORTATION SYSTEMS (ITS), AND TRAFFIC INCIDENT AND EVENT MANAGEMENT IN THE TRIANGLE AND METROLINA AREAS.	S High	way Other	4, 5, 6, 7, 8, 9	Capital Area MPO, Charlotte Regional TPO, Gaston-Cleveland- Lincoln MPO, Cabarrus-Rowan MPO, Durham-Chapel Hill- Carrboro MPO	HO-0010A	Statewide Mobility	CRPANY, S(M)							2023	\$4,000,000	\$4,000,000	
ALAMANCE, CUMBERLAND, DURHAM, GUILFORD WAKE, CASWELL, CHATHAM, GRANVILLE, HARNETT, HOKE, LEE MONTGOMERY, MOORE, ORANGE, PERSON, RANDOLPH, RICHMOND, ROCKINGHAM, SCOTLAND		NCDOT	LIDAR DATA COLLECTION	High	way Other	5, 6, 7, 8	Capital Area MPO, Durham-Chapel Hill-Carrboro MPO, Fayetteville Area MPO, Greensboro Urban Area MPO, Burlington-Graham MPO, Cabarrus-Rowan MPO, Central Pines RPO, High Point Urban Area MPO, Kerr-Tar RPO, Lumber River RPO, Mid-Carolina RPO, Northwest Piedm	M-0563D	Statewide Mobility	PROTCT							2024	\$1,285,000	\$1,285,000	
WARREN, VANCE	1-85		US 158 (MILE POST 213.5) IN VANCE COUNTY TO VIRGINIA STATE LINE. PAVEMENT REHABILITATION AND	19 High	way Pre-STI (Historic)	5	Kerr-Tar RPO	I-0914	Pre-STI (Transition)											
WARREN, VANCE	I-85	NCDOT	SIGN UPGRADES. REFURBISH SIGNS AND SIGNPOSTS	High	way Pre-STI (Historic)	5	Kerr-Tar RPO	I-0914A	(COMPLETE
WARREN, VANCE	I-85	NCDOT	ITS DEPLOYMENT FOR PARTS BA AND BB	High		5	Kerr-Tar RPO	I-0914BC	Pre-STI (Transition)											UNDER CONSTRUCTION
DURHAM	1-40	NCDOT	ORANGE COUNTY LINE TO NC 147 (DURHAM FREEWAY /	10.626 High	way Pre-STI (Historic)	5	Durham-Chapel Hill-Carrboro MPO	I-3306B	(Transition)											COMPLETE
WAKE	1-40	NCDOT	TRIANGLE EXPRESSWAY) IN DURHAM SR 1728 (WADE AVENUE) TO I-440 / US 1 / US 64. WIDEN			5	Capital Area MPO	1-4744	Pre-STI	NHP					2009	\$4,635,000			\$4,635,000	PROJECT COMPLETE - GARVEE BOND FUNDING \$42.2 MILLION; PAYBACK FY 2009 -
WAKE	I-40; SR 1728 (WADE AVENUE)	NCDOT	TO SIX LANES. EAST OF I-540 TO WADE AVENUE (EXIT 289) INCLUDING RAMPS, AND SR 1728 (WADE AVENUE) FROM I-40 TO SR 3009 (EDWARDS MILL ROAD). MILL AND RESURFACE ROADWAY, SHOULDERS AND RAMPS.			5	Capital Area MPO	I-5112	(Transition) Pre-STI (Transition)	BGANY, NHP					2009	\$637,000				FY 2020 PROJECT COMPLETE - GARVEE BOND FUNDING \$5.8 MILLION; CONSTRUCTION - PAYBACK FY 2009-2020
DURHAM	I-85	NCDOT		5.3 High	way Pre-STI (Historic)	5	Durham-Chapel Hill-Carrboro MPO	I-5729	Statewide											UNDER CONSTRUCTION
			SR 2044 (LIGON MILL ROAD) TO NORTH OF SR 2225				1		Mobility											
WAKE	US 401	NCDOT	(LOUISBURY ROAD)	2.237 High	way Pre-STI (Historic)	5	Capital Area MPO	R-2814A												COMPLETE
WAKE	US 401		ROLESVILLE BYPASS, NORTH OF SR 2225 (LOUISBURY ROAD) TO NC 96 ON NEW LOCATION	6.401 High	way Pre-STI (Historic)	5	Capital Area MPO	R-2814B	Pre-STI (Transition)	BGANY	2009	\$1,727,000			2011	\$7,083,000			\$8,810,000	COMPLETE; GARVEE BOND FUNDING \$15.8 MILLION FOR RIGHT-OF-WAY - PAYBACK FY 2009 - FY 2020 AND \$21.5 MILLION FOR CONSTRUCTION - PAYBACK FY 2011 - FY 2022
FRANKLIN	US 401		SR 1700 (FOX PARK ROAD) SOUTH OF LOUISBURG TO NC 39 IN LOUISBURG	1.022 High	way Pre-STI (Historic)	5	Kerr-Tar RPO	R-2814E												COMPLETE
WAKE	US 64 BUSINESS (WENDELL BOULEVARD)	NCDOT	SR 1003 (ROLESVILLE ROAD-EAGLE ROCK ROAD) IN WENDELL. CONNECTIVITY AND ACCESS IMPROVEMENTS	High	way Pre-STI (Historic)	5	Capital Area MPO	U-5323	Region C											PROGRAMMED FOR PLANNING AND ENVIRONMENTAL STUDY ONLY BY TOWN OF
DURHAM, WAKE, FRANKLIN, GRANVILLE, PERSON, VANCE, WARREN	VARIOUS	NCDOT	AND SAFETY ENHANCEMENTS. SAFETY IMPROVEMENTS AT VARIOUS LOCATIONS IN DIVISION 5.	High	way Safety	5	Kerr-Tar RPO, Capital Area MPO, Durham-Chapel Hill-Carrboro MPO	HS-2005												WENDELL - IN PROGRESS
GRANVILLE	SR 1602 (MAIN STREET)	NCDOT	SR 1207 (SPRING STREET) INTERSECTION IN OXFORD. CONSTRUCT MINI-ROUNDABOUT.	High	way Safety	5	Kerr-Tar RPO	HS-2005A	Division 5	HSIP					2021	\$100,000			\$100,000	UNDER CONSTRUCTION
WARREN	NC 903		NC 903 CAUSEWAY ON EATONS FERRY BRIDGE OVER LAKE		·	5	Kerr-Tar RPO	HS-2005B	Region C	HSIP					2021	\$130,000				UNDER CONSTRUCTION
DURHAM	NC 54		GASTON. UPGRADE GUARDRAIL. NC 55 IN DURHAM. INSTALL CONCRETE PEDESTRIAN	+ +				HS-2005C		HSIP					2024	\$75,000			\$75,000	
DUNHAIVI	IVC 34	NCDOT	REFUGE ISLANDS IN ALL QUADRANTS.		way Safety	5	Durham-Chapel Hill-Carrboro MPO	no-2005C	Region C	HOIL					2024	\$75,000			\$75,000	
DURHAM	SR 1303 (PICKETT ROAD)	NCDOT	SR 1116 (GARRETT ROAD)/(LUNA LANE) INTERSECTION IN DURHAM. INSTALL ALL WAY STOP.	0.5 High	way Safety	5	Durham-Chapel Hill-Carrboro MPO	HS-2005D	Division 5	HSIP	2024	\$2,000			2024	\$40,000	1		\$42,000	
DURHAM	US 15 / US 501 BUSINESS		NC 751 (ACADEMY ROAD) INTERCHANGE IN DURHAM. INSTALL GUARDRAIL.	0.5 High	way Safety	5	Durham-Chapel Hill-Carrboro MPO	HS-2005E	Region C	HSIP					2024	\$175,000			\$175,000	
WAKE	VARIOUS	NCDOT	DOWNTOWN RALEIGH BUSINESS DISTRICT. TRAFFIC SIGNAL REVISIONS AT VARIOUS LOCATIONS.	High	way Safety	5	Capital Area MPO	HS-2005F	Division 5	HSIP					2023	\$200,000			\$200,000	UNDER CONSTRUCTION
WAKE	SR 2215 (BUFFALOE ROAD)	NCDOT	SR 2214 (SOUTHHALL ROAD)/BRINTONS COTTAGE STREET AND VALLEY STREAM DRIVE INTERSECTIONS IN RALEIGH. TRAFFIC SIGNALS REVISIONS, CURB RAMPS, AND PAVEMENT MARKINGS.		way Safety	5	Capital Area MPO	HS-2005G	Division 5	HSIP					2024	\$147,000			\$147,000	
	<u> </u>			<u> </u>						<u> </u>				<u> </u>	<u> </u>		<u> </u>	<u> </u>	<u> </u>	

			BASIC PROJECT INFORMATIO	N										FISC	CAL YEAR PROJECT PH	ASE SCHEDULED TO	START			
COUNTY(S)	ROUTE/CITY	RESPONSIBLE AGENCY	DESCRIPTION	LENGTH (MILES)	MODE	FUNDING PROGRAM	DIVISION(S)	MPOs/RPOs	PROJECT ID	STI CATEGORY FUNDED	FUNDING SOURCE (SEE FUNDING SOURCES TAB FOR MORE INFO)	RIGHT-OF-WAY PROJECTED SCHEDULE	TOTAL REMAINING FUNDS NEEDED FOR RIGHT-OF-WAY	UTILITIES PROJECTED SCHEDULE	TOTAL REMAINING FUNDS NEEDED FOR UTILITIES	CONSTRUCTION PROJECTED SCHEDULE	TOTAL REMAINING FUNDS NEEDED FOR CONSTRUCTION	PROJECTED TOTAL REMA SCHEDULE FOR OTHER ACTIVITIES ACTIVITIE	THER FUNDS NEEDED	G COMMENT
WAKE	SR 1645(LUMLEY ROAD)	NCDOT	I-540 WESTBOUND RAMP/ARCO CORPORATE DRIVE IN RALEIGH. WIDENING, TURN LANE CONSTRUCTION, TRAFFIC SIGNAL UPGRADE.	0.5	Highway	Safety	5	Capital Area MPO	HS-2005I	Division 5	HSIP					2024	\$180,000		\$180,00	0
WAKE	SR 2516 (HODGE ROAD)	NCDOT	THE MINGO CREEK TRAIL CROSSING. RELOCATE CROSSWALK.		Highway	Safety	5	Capital Area MPO	HS-2005J	Division 5	HSIP			2024	\$0	2024	\$200,000		\$200,00	0
WAKE	US 401	NCDOT	SR 2108/SR 2036 (NEW HOPE ROAD) AND US 401 AT CALVARY DRIVE. INSTALL PEDESTRIAN SIGNALS AND CROSSWALKS.	0.5	Highway	Safety	5	Capital Area MPO	HS-2005K	Region C	HSIP					2024	\$170,000		\$170,00	0
DURHAM	SR 1327 (GREGSON STREET)	NCDOT	SR 1327 (GREGSON STREET) AT KNOX STREET. INSTALL TRAFFIC SIGNAL.	0.5	Highway	Safety	5	Durham-Chapel Hill-Carrboro MPO	HS-2005L	Division 5	HSIP					2024	\$110,000		\$110,00	0
DURHAM	NC 55 (ALSTON AVENUE)	NCDOT	SR 1670 (GEER STREET) IN DURHAM. REVISE TRAFFIC SIGNAL AND INSTALL PEDESTRIAN SIGNAL HEADS.	0.5	Highway	Safety	5	Durham-Chapel Hill-Carrboro MPO	HS-2005M	Region C	HSIP					2024	\$62,000		\$62,00	0
DURHAM	NC 98	NCDOT	NC 98 AT SR 1919 (LYNN ROAD). WIDEN FOR LEFT TURN LANES.	0.5	Highway	Safety	5	Durham-Chapel Hill-Carrboro MPO	HS-2005N	Region C	HSIP, L, T	2024	\$500,000			2026	\$1,785,000		\$2,285,00	0
WARREN	US 1 / US 158	NCDOT	US 1 / US 158 AT SR 1237 (MASON DREWRY ROAD). INTERSECTION REALIGNMENT.	0.5	Highway	Safety	5	Kerr-Tar RPO	HS-2005O	Statewide Mobility	HSIP			2024	\$80,000	2024	\$335,000		\$415,00	0
PERSON	US 501	NCDOT	US 501 AT NC 57 (HILLSBOROUGH ROAD). INSTALL TRAFFIC SIGNAL.	0.5	Highway	Safety	5	Kerr-Tar RPO	HS-2005P	Region C	HSIP					2024	\$260,000		\$260,00	0
WAKE	SR 1142 (HUMIE OLIVE ROAD)	NCDOT	SR 1142 (HUMIE OLIVE ROAD) AT BLAZING TRAIL DRIVE/DRIVEWAY ACCESS TO APEX FRIENDSHIP HIGH AND ELEMENTARY SCHOOLS. INSTALL TRAFFIC AND PEDESTRIAN SIGNALS.	0.5	Highway	Safety	5	Capital Area MPO	HS-2005Q	Division 5	HSIP					2024	\$130,000		\$130,00	0
DURHAM	NC 98 NC 98	NCDOT	NC 98 NC 98 AT SR 1815 (MINERAL SPRINGS ROAD). CONSTRUCT RIGHT TURN LANES AND SIDEWALK.	0.5	Highway	Safety	5	Durham-Chapel Hill-Carrboro MPO	HS-2005S	Region C	HSIP					2025	\$700,000		\$700,00	0
DURHAM, WAKE, FRANKLIN, GRANVILLE, PERSON, VANCE, WARREN	VARIOUS	NCDOT	SAFETY IMPROVEMENTS AT VARIOUS LOCATIONS IN DIVISION 5.		Highway	Safety	5	Kerr-Tar RPO, Capital Area MPO, Durham-Chapel Hill-Carrboro MPO	HS-2405											PROGRAMMED FOR PRELIMINARY ENGINEERING ONLY. INDIVIDUAL PROJECTS AND FUNDING TO BE REQUESTED IN THE FUTURE AS NEEDED.
GRANVILLE, VANCE, PERSON	VARIOUS	NCDOT	VARIOUS SECONDARY ROUTES INSTALL LONG LIFE PAVEMENT MARKINGS.		Highway	Safety	5	Kerr-Tar RPO	HS-2405F	Division 5	HSIP					2024	\$1,850,000		\$1,850,00	0
	SR 1349 (DILLARD DRIVE)	NCDOT	SR 1349 (DILLARD DRIVE) AT DILLARD DRVIE MIDDLE SCHOOL / ORABELLE COURT. INSTALL TRAFFIC SIGNAL WITH PEDESTRIAN ACCOMMODATIONS.	0.5	Highway	Safety	5	Capital Area MPO	HS-2405G	Division 5	HSIP	2024	\$8,000	2024	\$30,000	2025	\$297,000		\$335,00	0
WAKE	SR 2049 (FORESTVILLE ROAD)	NCDOT	SR 2049 (FORESTVILLE ROAD) AT CASHEW DRIVE. INSTAL TRAFFIC SIGNAL WITH PEDESTRIAN ACCOMMODATIONS		Highway	Safety	5	Capital Area MPO	HS-2405H	Division 5	HSIP	2024	\$2,000	2024	\$20,000	2025	\$243,000		\$265,00	0
DURHAM	SR 1110 (BARBEE CHAPEL ROAD)	NCDOT	SR 1110 (BARBEE CHAPEL ROAD) AT DOWNING CREEK PARKWAY/HALES WOOD ROAD. INSTALL TRAFFIC SIGNA WITH PEDESTRIAN ACCOMMODATIONS.	L 0.5	Highway	Safety	5	Durham-Chapel Hill-Carrboro MPO	HS-2405I	Division 5	HSIP	2024	\$2,000	2024	\$2,000	2025	\$120,000		\$124,00	0
WAKE	US 70-401 (SOUTH SAUNDERS STREET)	NCDOT	US 70-401 (SOUTH SAUNDERS STREET) AT I-440 / I-40 INTERCHANGE. UPGRADE RAMP TRAFFIC SIGNALS.	0.5	Highway	Safety	5	Capital Area MPO	HS-2405J	Division 5	HSIP					2025	\$360,000		\$360,00	0
GRANVILLE	NC 96 (MARTIN LUTHER KING JR. AVENUE)	NCDOT	SR 1646 (E. INDUSTRY DRIVE) INTERSECTION. INSTALL/UPGRADE PEDESTRIAN ACCOMMODATIONS.	0.5	Highway	Safety	5	Kerr-Tar RPO	HS-2405N	Division 5	HSIP					2025	\$284,000		\$284,00	0
DURHAM, WAKE, FRANKLIN, GRANVILLE, PERSON, VANCE, WARREN	VARIOUS	NCDOT	DIVISION 5 RUMBLE STRIPS, GUARDRAIL, SAFETY AND LIGHTING IMPROVEMENTS AT SELECTED LOCATIONS.		Highway	Safety	5	Kerr-Tar RPO, Capital Area MPO, Durham-Chapel Hill-Carrboro MPO	W-5205											UNDER CONSTRUCTION
WAKE, DURHAM	VARIOUS	NCDOT	DIVISION 5 RUMBLE STRIPS, GUARDRAIL, SAFETY AND LIGHTING IMPROVEMENTS AT SELECTED LOCATIONS - DIVISION NEEDS CATEGORY		Highway	Safety	5	Capital Area MPO, Durham-Chapel Hill-Carrboro MPO	W-5205DIV	Division 5										
WAKE	VARIOUS	NCDOT	DIVISION 5 RUMBLE STRIPS, GUARDRAIL, SAFETY AND LIGHTING IMPROVEMENTS AT SELECTED LOCATIONS - REGIONAL IMPACT CATEGORY		Highway	Safety	5	Capital Area MPO	W-5205REG	Region C										
DURHAM, WAKE, FRANKLIN, GRANVILLE, PERSON, VANCE, WARREN	VARIOUS	NCDOT	SAFETY IMPROVEMENTS AT VARIOUS LOCATIONS IN DIVISION 5.		Highway	Safety	5	Kerr-Tar RPO, Capital Area MPO, Durham-Chapel Hill-Carrboro MPO	W-5705											IN PROGRESS;
DURHAM	US 501 BUSINESS (ROXBORO STREET)	NCDOT	US 501 BUSINESS (ROXBORO STREET) AT SR 1443 (HORTON ROAD) AND SR 1641 (DENFIELD STREET). CONSTRUCT LEFT TURN LANES.	0.5	Highway	Safety	5	Durham-Chapel Hill-Carrboro MPO	W-5705AI	Region C	HSIP					2025	\$1,320,000		\$1,320,00	0
DURHAM, WAKE, FRANKLIN, GRANVILLE, PERSON, VANCE, WARREN	VARIOUS	NCDOT	SAFETY IMPROVEMENTS AT VARIOUS LOCATIONS.		Highway	Safety	5	Kerr-Tar RPO, Capital Area MPO, Durham-Chapel Hill-Carrboro MPO	W-5705DIV	Division 5	HSIP	2020	\$104,000			2020	\$540,000		\$644,00	0
VANCE	SR 1001 (WARRENTON ROAD)	NCDOT	SR 1001 (WARRENTON ROAD) AT SR 1507 (BROOKSTON ROAD). SAFETY IMPROVEMENTS.	0.5	Highway	Safety	5	Kerr-Tar RPO	W-5705G	Division 5	HSIP					2025	\$503,000		\$503,00	0
DURHAM, WAKE, FRANKLIN, GRANVILLE, PERSON, VANCE, WARREN	VARIOUS	NCDOT	SAFETY IMPROVEMENTS AT VARIOUS LOCATIONS.		Highway	Safety	5	Kerr-Tar RPO, Capital Area MPO, Durham-Chapel Hill-Carrboro MPO	W-5705REG	Region C	HSIP	2020	\$104,000			2020	\$540,000		\$644,00	0
DURHAM, WAKE, FRANKLIN, GRANVILLE, PERSON, VANCE, WARREN	VARIOUS	NCDOT	SAFETY IMPROVEMENTS AT VARIOUS LOCATIONS.		Highway	Safety	5	Kerr-Tar RPO, Capital Area MPO, Durham-Chapel Hill-Carrboro MPO	W-5705SW	Statewide Mobility	HSIP	2020	\$137,000			2020	\$720,000		\$857,00	0

			BASIC PROJECT INFORMATION	N										FISC	CAL YEAR PROJECT PH	ASE SCHEDULED TO	START				
COUNTY(S)	ROUTE/CITY	RESPONSIBLE AGENCY	DESCRIPTION	LENGTH (MILES)	MODE	FUNDING PROGRAM	DIVISION(S)	MPOs/RPOs	PROJECT ID	STI CATEGORY FUNDED	FUNDING SOURCE (SEE FUNDING SOURCES TAB FOR MORE INFO)	RIGHT-OF-WAY PROJECTED SCHEDULE	TOTAL REMAINING FUNDS NEEDED FOR RIGHT-OF-WAY	UTILITIES PROJECTED SCHEDULE	TOTAL REMAINING FUNDS NEEDED FOR UTILITIES	CONSTRUCTION PROJECTED SCHEDULE	TOTAL REMAINING FUNDS NEEDED FOR CONSTRUCTION	PROJECTED SCHEDULE FOR OTHER ACTIVITIES	TOTAL REMAINING FUNDS FOR OTHER ACTIVITIES	TOTAL REMAINING FUNDS NEEDED	COMMENT
DURHAM, WAKE, FRANKLIN, GRANVILLE, PERSON, VANCE, WARREN	VARIOUS	NCDOT	SAFETY IMPROVEMENTS AT VARIOUS LOCATIONS IN DIVISION 5		Highway	Safety	5	Kerr-Tar RPO, Capital Area MPO, Durham-Chapel Hill-Carrboro MPO	W-5805												W-5805B PROJECT DELETED AT REQUEST OF DIVISION; WORK TO BE ACCOMPLISHED UNDER U-6023.
WAKE	NC 42	NCDOT	SR 1101 (PINEY GROVE - WILBON ROAD) INTERSECTION. CONSTRUCT ROUNDABOUT.	0.5	Highway	Safety	5	Capital Area MPO	W-5805A	Region C	HSIP	2025	\$235,000			2026	\$725,000			\$960,000	
WAKE	NC 98 BUSINESS	NCDOT	US 1, CLOVERLEAF DRIVE, AND RETAIL DRIVE / HAMPTON WAY IN WAKE FOREST. REVISE TRAFFIC SIGNALS.	N 0.5	Highway	Safety	5	Capital Area MPO	W-5805B	Region C											PROJECT DELETED; WORK TO BE ACCOMPLISHED UNDER U-6023.
WAKE	SR 1820 (LEAD MINE ROAD)	NCDOT	SR 1827 (LYNN ROAD) INTERSECTION IN RALEIGH. CONSTRUCT PEDESTRIAN REFUGE ISLANDS, AND REVISE CURB RAMPS, CROSSWALKS, AND OTHER PAVEMENT MARKINGS.	0.5	Highway	Safety	5	Capital Area MPO	W-5805C	Division 5	HSIP					2022	\$292,000			\$292,000	UNDER CONSTRUCTION
WAKE	NC 42	NCDOT	BRIDGE 910023 OVER MIDDLE CREEK. INSTALL GUARDRAIL.	0.5	Highway	Safety	5	Capital Area MPO	W-5805D	Region C	HSIP					2022	\$184,000			\$184,000	UNDER CONSTRUCTION
WAKE	NC 98	NCDOT	SR 2057 / SR 4465 (MOORES POND ROAD). CONSTRUCT ROUNDABOUT.		Highway	Safety	5	Capital Area MPO	W-5805E	Region C	HSIP	2023	\$140,000	2023	\$125,000	2024	\$1,540,000			\$1,805,000	RIGHT-OF-WAY IN PROGRESS
WAKE, FRANKLIN, WARREN	VARIOUS	NCDOT	INSTALL LONG-LIFE PAVEMENT MARKINGS		Highway	Safety	5	Capital Area MPO, Kerr-Tar RPO	W-5805F	Division 5	HSIP					2021	\$2,553,000			\$2,553,000	COMPLETE
VANCE	US 1	NCDOT	SR 1113 (LAKE LODGE ROAD) INTERSECTION. CONVERT FULL-MOVEMENT INTERSECTION TO UNSIGNALIZED REDUCED CONFLICT INTERSECTION.	0.5	Highway	Safety	5	Kerr-Tar RPO	W-5805G	Statewide Mobility	CRPLT5, HSIP, T(M)	2024	\$100,000			2025	\$955,000			\$1,055,000	,
WAKE	SR 1004 (GARNER ROAD); TIMBER DRIVE EAST	NCDOT	SR 2539 (YEARGAN ROAD), SR 2564 (CREECH ROAD), ANI SHENSTONE BOULEVARD INTERSECTIONS IN GARNER. UPGRADE TRAFFIC SIGNALS	D 1	Highway	Safety	5	Capital Area MPO	W-5805H	Division 5	HSIP					2021	\$75,000			\$75,000	UNDER CONSTRUCTION
ORANGE, DURHAM	I-85	NCDOT	WEST OF SR 1006 (ORANGE GROVE ROAD) IN ORANGE COUNTY TO WEST OF SR 1400 (SPARGER ROAD) IN DURHAM COUNTY. ADD LANES.	7.8	Highway	STI (Prioritization)	5, 7	Durham-Chapel Hill-Carrboro MPO	I-0305	Statewide Mobility											COORDINATE WITH U-5845
ORANGE, DURHAM	I-85	NCDOT	WEST OF SR 1006 (ORANGE GROVE ROAD) IN ORANGE COUNTY TO WEST OF SR 1400 (SPARGER ROAD) IN DURHAM COUNTY. ADD LANES.	7.81	Highway	STI (Prioritization)	5, 7	Durham-Chapel Hill-Carrboro MPO	I-0305A	Statewide Mobility	NHP	FUNDED FOR PRELIMINARY ENGINEERING ONLY	\$17,900,000	FUNDED FOR PRELIMINARY ENGINEERING ONLY	\$1,200,000	FUNDED FOR PRELIMINARY ENGINEERING ONLY	\$120,898,000			\$139,998,000	PROJECT FUNDED FOR PRELIMINARY ENGINEERING ONLY.
ORANGE, DURHAM	I-40	NCDOT	I-85 IN ORANGE COUNTY TO NC 147 (DURHAM FREEWAY / TRIANGLE EXPRESSWAY) IN DURHAM COUNTY. WIDEN TO SIX LANES AND INSTALL ITS.		Highway	STI (Prioritization)	5, 7	Durham-Chapel Hill-Carrboro MPO	I-3306												
WAKE, JOHNSTON	I-40	NCDOT	I-440 / US 64 (EXIT 301) TO NC 42 (EXIT 312). ADD 2 GENERAL-PURPOSE LANES IN EACH DIRECTION.	10.71	Highway	STI (Prioritization)	4, 5	Capital Area MPO	I-5111												UNDER CONSTRUCTION. DESIGN-BUILD PROJECT. GARVEE BOND FUNDING: \$15M FOR RIGHT-OF-WAY, PAYBACK 2019-2033.
WAKE	1-40	NCDOT	I-440 / US 64 (EXIT 301) TO JOHNSTON COUNTY LINE.	9.18	Highway	STI (Prioritization)	5	Capital Area MPO	I-5111SW	Statewide Mobility	NHP	2019	\$15,826,000			2018	\$108,398,000			\$124,224,000	SEE PARENT PROJECT FOR GARVEE DETAILS.
WAKE	I-40	NCDOT	SR 1002 (AVIATION PARKWAY) INTERCHANGE. IMPROVE INTERCHANGE AND CONSTRUCT AUXILIARY LANE ON 1-4I WESTBOUND FROM SR 1002 TO SR 3015 (AIRPORT BOULEVARD).		Highway	STI (Prioritization)	5	Capital Area MPO	I-5506	Statewide Mobility											PROJECT COMPLETE.
WAKE	I-40	NCDOT	SR 3015 (AIRPORT BOULEVARD). REVISE INTERCHANGE; CONSTRUCT AUXILIARY LANES ON I-40 EASTBOUND FROM I-540 TO SR 3015 (AIRPORT BOULEVARD) AND FROM SR 3015 TO SR 1002 (AVIATION PARKWAY), AND CONSTRUCT AUXILIARY LANE ON I-40 WESTBOUND FROM SR 3015 (AIRPORT BOULEVARD) TO I-540.	2.5 M	Highway	STI (Prioritization)	5	Capital Area MPO	I-5700	Statewide Mobility	NHP, S(M)					2020	\$51,733,000			\$51,733,000	UNDER CONSTRUCTION; GARVEE BOND FUNDING: \$10 MILLION FOR CONSTRUCTIOI - PAYBACK 2020-2034
WAKE	I-40 / US 64	NCDOT	I-440 / US 1 / US 64 TO SR 1370 (LAKE WHEELER ROAD) II RALEIGH. ADD LANES.	N 4.44	Highway	STI (Prioritization)	5	Capital Area MPO	I-5701	Statewide Mobility	NHP			2027	\$3,400,000	2027	\$91,600,000			\$95,000,000	DESIGN-BUILD PROJECT - TO BE LET WITH I-
WAKE	I-40	NCDOT	I-440 / US 1 / US 64 INTERCHANGE IN RALEIGH. RECONSTRUCT INTERCHANGE.	1	Highway	STI (Prioritization)	5	Capital Area MPO	I-5703	Statewide Mobility	NHP	2027	\$35,000,000	2027	\$7,200,000	2027	\$152,000,000			\$194,200,000	DESIGNARIJI D PROJECT - TO BE LET WITH I-
DURHAM	1-40	NCDOT	NC 55 (ALSTON AVENUE) TO I-885 (DURHAM FREEWAY / TRIANGLE EXPRESSWAY) IN DURHAM. CONSTRUCT WESTBOUND AUXILIARY LANE.	0.53	Highway	STI (Prioritization)	5	Durham-Chapel Hill-Carrboro MPO	I-5707	Statewide Mobility	NHP	2025	\$800,000	2025	\$190,000	2027	\$9,300,000			\$10,290,000)
WAKE	I-440 / US 1	NCDOT	SR 2000 (WAKE FOREST ROAD) IN RALEIGH. INTERCHANGE IMPROVEMENTS.	1	Highway	STI (Prioritization)	5	Capital Area MPO	I-5708	Statewide Mobility	NHP	2019	\$1,736,000			2026	\$9,100,000			\$10,836,000	RIGHT-OF-WAY IN PROGRESS; GARVEE BONDS: \$1.445 MILLION FOR RIGHT-OF-WA' - PAYBACK 2019 - 2033
WAKE	I-440 / US 1	NCDOT	US 70 (GLENWOOD AVENUE) IN RALEIGH. CONSTRUCT INTERCHANGE IMPROVEMENTS, REVISE US 70 INTERSECTION WITH SR 1670 (BLUE RIDGE ROAD) / SR 1820 (LEAD MINE ROAD), AND REPLACE BRIDGE 910494 ON SR 1670.	1	Highway	STI (Prioritization)	5	Capital Area MPO	I-5870	Statewide Mobility	Т	FUNDED FOR PRELIMINARY ENGINEERING ONLY	\$193,101,000	FUNDED FOR PRELIMINARY ENGINEERING ONLY	\$5,000,000	FUNDED FOR PRELIMINARY ENGINEERING ONLY	\$213,700,000			\$411,801,000	
WAKE	1-40	NCDOT	NC 54 IN RALEIGH. INTERCHANGE IMPROVEMENTS.	1	Highway	STI (Prioritization)	5	Capital Area MPO	I-5873	Region C											UNDER CONSTRUCTION
WAKE	1-40	NCDOT	SR 1002 (AVIATION PARKWAY) TO SR 1652 (HARRISON AVENUE) IN CARY. CONSTRUCT AUXILIARY LANES IN BOT DIRECTIONS.	TH 2.33	Highway	STI (Prioritization)	5	Capital Area MPO	I-5966	Statewide Mobility	NHP	2028	\$430,000	2028	\$200,000	2031	\$56,800,000			\$57,430,000	
WAKE	I-540	NCDOT	US 70 TO SR 1829 (LEESVILLE ROAD) IN RALEIGH. CONSTRUCT EASTBOUND AUXILIARY LANE.	2.53	Highway	STI (Prioritization)	5	Capital Area MPO	I-5968	Statewide Mobility	NHP	2028	\$3,200,000	2028	\$10,000	2030	\$20,502,000			\$23,712,000	
WAKE	I-440 / US 1	NCDOT	US 401 (CAPITAL BOULEVARD) IN RALEIGH. INTERCHANG IMPROVEMENTS.	GE 1	Highway	STI (Prioritization)	5	Capital Area MPO	I-5970	Statewide Mobility	NHP	FUNDED FOR PRELIMINARY ENGINEERING ONLY	\$48,399,000	FUNDED FOR PRELIMINARY ENGINEERING ONLY	\$3,300,000	FUNDED FOR PRELIMINARY ENGINEERING ONLY	\$89,898,000			\$141,597,000	
WAKE	I-87 / US 64 / US 264	NCDOT	US 64 BUSINESS (WENDELL BOULEVARD) TO US 264. WIDEN TO 6 LANES.	6.82	Highway	STI (Prioritization)	5	Capital Area MPO	I-6005	Statewide Mobility	NHP	FUNDED FOR PRELIMINARY ENGINEERING ONLY	\$2,700,000	FUNDED FOR PRELIMINARY ENGINEERING ONLY	\$100,000	FUNDED FOR PRELIMINARY ENGINEERING ONLY	\$53,699,000			\$56,499,000	
DURHAM, WAKE	I-40 SR 1728 (WADE AVENUE)	NCDOT	NC 54 (EXIT 273) TO SR 1728 (WADE AVENUE), I-40 TO SI 1664 (BLUE RIDGE ROAD) CONVERT FACILITY TO A MANAGED FREEWAY WITH RAMP METERING AND OTHE ATM / ITS COMPONENTS.	15.76	Highway	STI (Prioritization)	5	Durham-Chapel Hill-Carrboro MPO, Capital Area MPO	I-6006	Statewide Mobility	NHP	FUNDED FOR PRELIMINARY ENGINEERING ONLY	\$500,000	FUNDED FOR PRELIMINARY ENGINEERING ONLY	\$500,000	FUNDED FOR PRELIMINARY ENGINEERING ONLY	\$114,999,000			\$115,999,000	

			BASIC PROJECT INFORMATION	N I										FIS	CAL YEAR PROJECT PH.	ASE SCHEDULED TO	START				
COUNTY(S)	ROUTE/CITY	RESPONSIBLE AGENCY	DESCRIPTION	LENGTH (MILES)	MODE	FUNDING PROGRAM	DIVISION(S)	MPOs/RPOs	PROJECT ID	STI CATEGORY FUNDED	FUNDING SOURCE (SEE FUNDING SOURCES TAB FOR MORE INFO)	RIGHT-OF-WAY PROJECTED SCHEDULE	TOTAL REMAINING FUNDS NEEDED FOR RIGHT-OF-WAY	UTILITIES PROJECTED SCHEDULE	TOTAL REMAINING FUNDS NEEDED FOR UTILITIES	CONSTRUCTION PROJECTED SCHEDULE	TOTAL REMAINING FUNDS NEEDED FOR CONSTRUCTION	PROJECTED SCHEDULE FOR OTHER ACTIVITIES	TOTAL REMAINING FUNDS FOR OTHER ACTIVITIES	TOTAL REMAINING FUNDS NEEDED	COMMENT
WAKE	I-87 / US 64 / US 264	NCDOT	SR 2233 (SMITHFIELD ROAD). CONVERT INTERCHANGE TO DIVERGING DIAMOND.	0 1	Highway	STI (Prioritization)	5	Capital Area MPO	I-6007	Statewide Mobility	NHP	FUNDED FOR PRELIMINARY ENGINEERING ONLY	\$7,100,000	FUNDED FOR PRELIMINARY ENGINEERING ONL	\$3,700,000 Y	FUNDED FOR PRELIMINARY ENGINEERING ONL	\$32,100,000			\$42,900,000	
DURHAM	I-85 / US 15	NCDOT	EAST OF SR 1827 (MIDLAND TERRACE) TO SR 1632 (RED MILL ROAD) IN DURHAM. ADD LANES.	3.19	Highway	STI (Prioritization)	5	Durham-Chapel Hill-Carrboro MPO	I-6010	Not Funded	NHP	NOT FUNDED	\$10,417,000	NOT FUNDED	\$1,774,000	NOT FUNDED	\$55,301,000	NOT FUNDED		\$67,492,000	
WAKE	NEW ROUTE (FUTURE NC 540)	NCDOT	SOUTHERN WAKE FREEWAY / TRIANGLE EXPRESSWAY SOUTHEAST EXTENSION (RALEIGH OUTER LOOP), NC 55 (SOUTH) TO EAST OF US 401 SOUTH. FREEWAY ON NEW LOCATION.	, 7.8	Highway	STI (Prioritization)	5	Capital Area MPO	R-2721	Statewide Mobility											COORDINATE WITH U-5746; NORTH CAROLINA TURNPIKE AUTHORITY DESIGN- BUILD PROJECT
WAKE	NC 540	NCDOT	NC 55 BYPASS TO EAST OF SR 1152 (HOLLY SPRINGS ROAD). CONSTRUCT FREEWAY ON NEW LOCATION.	2.84	Highway	STI (Prioritization)	5	Capital Area MPO	R-2721A	Statewide Mobility	NHP					2019	\$79,500,000			\$79,500,000	UNDER CONSTRUCTION
WAKE	NC 540	NCDOT	EAST OF SR 1152 (HOLLY SPRINGS ROAD) TO EAST OF US 401. CONSTRUCT FREEWAY ON NEW LOCATION.	5.37	Highway	STI (Prioritization)	5	Capital Area MPO	R-2721B	Statewide Mobility	NHP					2019	\$63,000,000			\$63,000,000	UNDER CONSTRUCTION
FRANKLIN, WAKE	US 401	NCDOT	NORTH OF SR 2044 (LIGON MILL ROAD) TO NC 39 IN LOUISBURG. WIDEN TO FOUR-LANE MEDIAN DIVIDED FACILITY, SOME NEW LOCATION.	18.5	Highway	STI (Prioritization)	5	Capital Area MPO, Kerr-Tar RPO	R-2814												GARVEE BONDS: SEE INDIVIDUAL SEGMENT FOR BOND AMOUNTS AND PAYBACK YEARS
FRANKLIN, WAKE	US 401	NCDOT	NC 96 TO SR 1103 (FLAT ROCK CHURCH ROAD / CLIFTON POND ROAD)	5.98	Highway	STI (Prioritization)	5	Capital Area MPO	R-2814C	Division 5	BGLT5					2018	\$36,803,000			\$36,803,000	UNDER CONSTRUCTION; GARVEE BOND FUNDING \$33 MILLION FOR CONSTRUCTION PAYBACK FY 2018 - FY 2032
FRANKLIN	US 401	NCDOT	SR 1103 (FLAT ROCK CHURCH ROAD / CLIFTON POND ROAD) TO SR 1700 (FOX PARK ROAD) SOUTH OF LOUISBURG	5.31	Highway	STI (Prioritization)	5	Capital Area MPO, Kerr-Tar RPO	R-2814D	Division 5	BGLT5	2028	\$3,049,000	2028	\$3,200,000	2031	\$48,701,000			\$54,950,000	
WAKE, JOHNSTON	NEW ROUTE (FUTURE NC 540)	NCDOT	SOUTHERN WAKE FREEWAY / TRIANGLE EXPRESSWAY SOUTHEAST EXTENSION (RALEIGH OUTER LOOP), EAST OI US 401 TO I-40. CONSTRUCT FREEWAY ON NEW LOCATION.	F 8.64	Highway	STI (Prioritization)	4, 5	Capital Area MPO	R-2828	Statewide Mobility	NHP					2019	\$135,750,000			\$135,750,000	UNDER CONSTRUCTION. COORDINATE WITH I-5111. NORTH CAROLINA TURNPIKE AUTHORITY DESIGN-BUILD PROJECT.
WAKE	NEW ROUTE (FUTURE NC 540)	NCDOT	EASTERN WAKE FREEWAY / TRIANGLE EXPRESSWAY SOUTHEAST EXTENSION (RALEIGH OUTER LOOP), I-40 TO 87 / US 64 / US 264 BYPASS. CONSTRUCT FREEWAY ON NEW LOCATION.	10.8	Highway	STI (Prioritization)	5	Capital Area MPO	R-2829	Statewide Mobility											
WAKE	NEW ROUTE (FUTURE NC 540)	NCDOT	I-40 TO SOUTH OF ROCK QUARRY ROAD. CONSTRUCT FREEWAY ON NEW LOCATION.	6.42	Highway	STI (Prioritization)	5	Capital Area MPO	R-2829A	Statewide Mobility	BOND R, NHP, S(M)	2025	\$41,809,000	2025	\$3,544,000	2026	\$383,450,000			\$428,803,000	NORTH CAROLINA TURNPIKE AUTHORITY DESIGN-BUILD PROJECT; GARVEE BONDS: \$150 MILLION FOR CONSTRUCTION - PAYBACK 2026-2040
WAKE	NEW ROUTE (FUTURE NC 540)	NCDOT	SOUTH OF ROCK QUARRY ROAD TO I-87 / US 64 / US 264 BYPASS. CONSTRUCT FREEWAY ON NEW LOCATION.	3.82	Highway	STI (Prioritization)	5	Capital Area MPO	R-2829B	Statewide Mobility	BOND R, NHP, S(M)	2025	\$33,806,000	2025	\$500,000	2026	\$473,952,000			\$508,258,000	NORTH CAROLINA TURNPIKE AUTHORITY DESIGN-BUILD PROJECT; GARVEE BONDS: \$150 MILLION FOR CONSTRUCTION - PAYBACK 2026-2040
FRANKLIN	US 401 / NC 39	NCDOT	NC 56 / NC 581 (NASH STREET) TO SR 1229 (MAIN STREET). WIDEN TO MULTI-LANES.	1.36	Highway	STI (Prioritization)	5	Kerr-Tar RPO	R-3608	Region C	Т	FUNDED FOR PRELIMINARY ENGINEERING ONLY	\$3,800,000	FUNDED FOR PRELIMINARY ENGINEERING ONL	\$2,000,000 Y	FUNDED FOR PRELIMINARY ENGINEERING ONL	\$15,299,000 Y			\$21,099,000	COORDINATE WITH U-6024
HARNETT, WAKE	NC 55	NCDOT	JUST SOUTH OF SR 1532 (OAK GROVE CHURCH ROAD) TO NC 42 IN FUQUAY-VARINA. WIDEN TO MULTI-LANES. PART ON NEW LOCATION.	10	Highway	STI (Prioritization)	5, 6	Capital Area MPO	R-5705												
WAKE, HARNETT	NC 55	NCDOT	NC 210 TO SR 4809 (JICARILLA LANE). PART ON NEW LOCATION.	4.99	Highway	STI (Prioritization)	5, 6	Capital Area MPO	R-5705B	Region C	T	2021	\$35,171,000	2021	\$1,300,000	2023	\$70,722,000	1		\$107,193,000	UNDER CONSTRUCTION.
WAKE	NC 55	NCDOT	SR 4809 (JICARILLA LANE) TO NC 42 IN FUQUAY-VARINA.		Highway	STI (Prioritization)	5	Capital Area MPO	R-5705C	Not Funded	Т	NOT FUNDED	\$8,170,000	NOT FUNDED	\$1,386,000	NOT FUNDED	\$17,900,000	NOT FUNDED		\$27,456,000	
GRANVILLE	NC 56	NCDOT	US 15 AND NC 50 IN CREEDMOOR. REALIGN INTERSECTIONS.	0.5	Highway	STI (Prioritization)	5	Capital Area MPO	R-5707	Region C	Т					2019	\$4,988,000	2021	\$989,000	\$5,977,000	UNDER CONSTRUCTION; BUILD NC BONDS: \$2.681 MILLION FOR CONSTRUCTION - PAYBACK 2020-2033 (FY 2019 / YR 1 SALE), \$768,000 FOR PRELIMINARY ENGINEERING AND \$784,000 FOR CONSTRUCTION - PAYBACK 2021-2035 (FY 2021 / YR 2&3 SALI
CRAVEN, JOHNSTON, WAYNE, LENOIR, CARTERET, WAKE	US 70	NCDOT	INSTALL BROADBAND FIBER ALONG US 70 FROM I-40 TO PORT OF MOREHEAD CITY.	138.47	Highway	STI (Prioritization)	2, 4, 5	Down East RPO, Eastern Carolina RPO, New Bern Area MPO, Upper Coastal Plain RPO, Goldsboro Urban Area MPO, Capital Area MPO	R-5777D	Statewide Mobility	DP, T					2021	\$33,500,000			\$33,500,000	UNDER CONSTRUCTION. LETTING TO BE COMBINED WITH I-5986C, HO-0002A, HO-0002B, AND HO-0002C. DP FUNDS REPRESENT FEDERAL INFRA GRANT FUNDS.
CHATHAM, WAKE	US 64	NCDOT	NC 751. CONVERT AT-GRADE INTERSECTION TO INTERCHANGE.	1	Highway	STI (Prioritization)	5, 8	Central Pines RPO, Capital Area MPO	R-5887	Region C, E	NHP	2027	\$3,287,000	2027	\$1,513,000	2029	\$38,699,000			\$43,499,000	
FRANKLIN	NC 56	NCDOT	SR 1114 (PEACH ORCHARD ROAD) TO US 401 IN LOUISBURG. WIDEN TO 4 LANES.	2.28	Highway	STI (Prioritization)	5	Kerr-Tar RPO	R-5893	Not Funded	T	NOT FUNDED	\$5,900,000	NOT FUNDED	\$9,000,000	NOT FUNDED	\$21,899,000	NOT FUNDED		\$36,799,000	
WAKE	I-440/US-1	NCDOT	SOUTH OF SR 1313 (WALNUT STREET) TO NORTH OF SR 1728 (WADE AVENUE) IN RALEIGH. WIDEN FROM FOUR TO SIX LANES, IMPROVE STORAGE AT LAKE BOONE TRAIL INTERCHANGE AND INSTALL RAMP METERS.		Highway	STI (Prioritization)	5	Capital Area MPO	U-2719	Statewide Mobility	NHP	2019	\$34,749,000			2019	\$158,558,000			\$193,307,000	UNDER CONSTRUCTION; GARVEE BONDS: \$27 MILLION FOR RIGHT OF WAY AND \$125 MILLION FOR CONSTRUCTION - PAYBACK 2019-2033
WAKE	US 70	NCDOT	I-540 TO HILLBURN DRIVE IN RALEIGH. ADD LANES WITH REDUCED CONFLICT INTERSECTIONS.	4.07	Highway	STI (Prioritization)	5	Capital Area MPO	U-2823	Statewide Mobility	т	FUNDED FOR PRELIMINARY ENGINEERING ONLY	\$40,599,000 Y	FUNDED FOR PRELIMINARY ENGINEERING ONL	\$1,500,000 Y	FUNDED FOR PRELIMINARY ENGINEERING ONL	\$107,700,000			\$149,799,000	
WAKE	NC 55 (WILLIAMS STREET)	NCDOT	US 1 TO NORTH OF SR 1160 (OLIVE CHAPEL ROAD) IN APEX. WIDEN TO A MULTI-LANE CURB AND GUTTER FACILITY.	2.8	Highway	STI (Prioritization)	5	Capital Area MPO	U-2901												PROJECTS U-2901AA AND AB COMPLETE
WAKE	NC 55 (WILLIAMS STREET)	NCDOT	US 1 TO NORTH OF SR 1160 (OLIVE CHAPEL ROAD). CONVERT EXISTING MULTILANES TO MEDIAN DIVIDED SECTION AND WIDEN REMAINING 2-LANE SECTIONS TO MULTILANES.	1.73	Highway	STI (Prioritization)	5	Capital Area MPO	U-2901B	Region C	Т	2028	\$11,000,000	2028	\$3,650,000	2031	\$20,002,000			\$34,652,000	
WAKE	NC 55 (WILLIAMS STREET)	NCDOT	CSX RAILROAD BRIDGE OVER NC 55. REPLACE RAILROAD BRIDGE.		Highway	STI (Prioritization)	5	Capital Area MPO	U-2901BA	Region C	Т	2027	\$1,000,000	2027	\$250,000	2029	\$17,000,000			\$18,250,000	

			BASIC PROJECT INFORMATION	N										FIS	CAL YEAR PROJECT PH	ASE SCHEDULED TO	START		1		
COUNTY(S)	ROUTE/CITY	RESPONSIBLE AGENCY	DESCRIPTION	LENGTH (MILES)	MODE	FUNDING PROGRAM	DIVISION(S)	MPOs/RPOs	PROJECT ID	STI CATEGORY FUNDED	FUNDING SOURCE (SEE FUNDING SOURCES TAB FOR MORE INFO)	RIGHT-OF-WAY PROJECTED SCHEDULE	TOTAL REMAINING FUNDS NEEDED FOR RIGHT-OF-WAY	UTILITIES PROJECTED SCHEDULE	TOTAL REMAINING FUNDS NEEDED FOR UTILITIES	CONSTRUCTION PROJECTED SCHEDULE	TOTAL REMAINING FUNDS NEEDED FOR CONSTRUCTION	PROJECTED SCHEDULE FOR OTHER ACTIVITIES	TOTAL REMAINING FUNDS FOR OTHER ACTIVITIES	TOTAL REMAINING FUNDS NEEDED	COMMENT
WAKE	NC 54 (HILLSBOROUGH STREET)	NCDOT	SR 1664 / SR 3074 (BLUE RIDGE ROAD) IN VICINITY OF NO RAILROAD (CSX CORPORATION AND NORFOLK SOUTHERN) IN RALEIGH. CONSTRUCT GRADE SEPARATIONS AND ACCESS ROAD BETWEEN NC 54 AND SR 1664 / SR 3074.	3	Highway	STI (Prioritization)	5	Capital Area MPO	U-4437	Division 5											UNDER CONSTRUCTION; DESIGN-BUILD PROJECT - LET WITH U-2719; INCLUDES \$19.9 MILLION FEDERAL TIGER GRANT
DURHAM	SR 1978 (HOPSON ROAD)	NCDOT	SR 1978 (HOPSON ROAD), EAST OF SR 1999 (DAVIS DRIVE) TO NC 54, WIDEN TO MULTILANES		Highway	STI (Prioritization)	5	Durham-Chapel Hill-Carrboro MPO	U-4716D	Not Funded	0	NOT FUNDED	\$1,126,000	NOT FUNDED		NOT FUNDED	\$3,160,000	NOT FUNDED		\$4,286,000	
WAKE	US 64	NCDOT	WEST OF SR 1308 (LAURA DUNCAN ROAD) TO US 1 IN APEX AND CARY. CORRIDOR UPGRADE AND IMPROVEMENTS.	3.2	Highway	STI (Prioritization)	5	Capital Area MPO	U-5301	Statewide Mobility	T	2027	\$100,558,000	2027	\$4,012,000	2030	\$134,599,000			\$239,169,000	
WAKE	US 401	NCDOT	SOUTH OF SR 1006 (OLD STAGE ROAD) TO SOUTH OF SR 2538 (MECHANICAL BOULEVARD) / GARNER STATION BOULEVARD IN GARNER. CONVERT TO REDUCED CONFLICT INTERSECTIONS.	1.05	Highway	STI (Prioritization)	5	Capital Area MPO	U-5302	Region C	т	2019	\$9,931,000			2025	\$22,100,000	2019	\$1,801,000	\$33,832,000	RIGHT-OF-WAY IN PROGRESS; BUILD NC BOND: \$1.404 MILLION FOR PE - PAYBACK 2020-2033 AND \$3.207 MILLION FOR RIGHT OF-WAY - PAYBACK 2019-2033 (FY 2019 / YI 1 SALE)
ORANGE, DURHAM	US 15 / US 501 (FORDHAM BOULEVARD)	NCDOT	NC 86 (SOUTH COLUMBIA STREET) TO I-40 IN CHAPEL HILL. UPGRADE CORRIDOR.	6	Highway	STI (Prioritization)	5, 7	Durham-Chapel Hill-Carrboro MPO	U-5304												COORDINATE WITH EB-5998 AND U-5774
ORANGE, DURHAM	US 15 / US 501	NCDOT	SR 1742 (EPHESUS CHURCH ROAD) TO I-40. CORRIDOR CAPACITY IMPROVEMENTS.	1.75	Highway	STI (Prioritization)	5, 7	Durham-Chapel Hill-Carrboro MPO	U-5304F	Region C, D	Т	2028	\$3,700,000	2028	\$1,700,000	2030	\$49,300,000			\$54,700,000	
WAKE	US 1	NCDOT	I-540 IN RALEIGH TO SR 1909 (PURNELL ROAD) / SR 1931 (HARRIS ROAD) IN WAKE FOREST. UPGRADE ROADWAY TO CONTROLLED ACCESS FACILITY.	10	Highway	STI (Prioritization)	5	Capital Area MPO	U-5307												
WAKE	US 1	NCDOT	I-540 TO NORTH OF SR 2006 (DURANT ROAD) IN RALEIGH	1.63	Highway	STI (Prioritization)	5	Capital Area MPO	U-5307A	Statewide Mobility	T	2026	\$94,301,000	2026	\$12,200,000	2026	\$184,699,000			\$291,200,000	DESIGN-BUILD PROJECT
WAKE	US 1	NCDOT	NORTH OF SR 2006 (DURANT ROAD) IN RALEIGH TO NORTH OF SR 2045 (BURLINGTON MILLS ROAD) IN WAKE FOREST.	2.11	Highway	STI (Prioritization)	5	Capital Area MPO	U-5307B	Region C	Т	FUNDED FOR PRELIMINARY ENGINEERING ONL	\$80,053,000 Y	FUNDED FOR PRELIMINARY ENGINEERING ONL	\$6,700,000 Y	FUNDED FOR PRELIMINARY ENGINEERING ONLY	\$92,399,000			\$179,152,000	BUILD NC BONDS: \$19 MILLION FOR RIGHT OF WAY - PAYBACK 2027-2040 (FY 2026 / YF 8 SALE)
WAKE	US 1	NCDOT	NORTH OF SR 2045 (BURLINGTON MILLS ROAD) TO SOUTH OF NC 98 BUSINESS IN WAKE FOREST.	3.83	Highway	STI (Prioritization)	5	Capital Area MPO	U-5307C	Region C	Т	FUNDED FOR PRELIMINARY ENGINEERING ONL	\$28,199,000 Y	FUNDED FOR PRELIMINARY ENGINEERING ONL	\$5,100,000	FUNDED FOR PRELIMINARY ENGINEERING ONLY	\$108,799,000			\$142,098,000	
WAKE	US 1	NCDOT	SOUTH OF NC 98 BUSINESS TO SR1909 (PURNELL ROAD) , SR 1931 (HARRIS ROAD) IN WAKE FOREST.	/ 2.33	Highway	STI (Prioritization)	5	Capital Area MPO	U-5307D	Region C	Т	FUNDED FOR PRELIMINARY ENGINEERING ONL	\$48,900,000 Y	FUNDED FOR PRELIMINARY ENGINEERING ONL	\$8,300,000 Y	FUNDED FOR PRELIMINARY ENGINEERING ONLY	\$83,999,000			\$141,199,000	
WAKE	MORRISVILLE PARKWAY EXTENSION	NCDOT	SR 1600 / SR 1625 (GREEN LEVEL CHURCH ROAD) TO EAS OF NC 55 IN CARY. WIDEN TO 4 LANES WITH LANDSCAPED MEDIAN.	Т	Highway	STI (Prioritization)	5	Capital Area MPO	U-5315C	Not Funded	L	NOT FUNDED		NOT FUNDED		NOT FUNDED	\$7,900,000	NOT FUNDED		\$7,900,000	
WAKE	NORTH JUDD PARKWAY	NCDOT	NC 55 (NORTH BROAD STREET) TO NC 42 (WEST ACADEMY STREET) IN FUQUAY-VARINA, WAKE COUNTY. MULTI-LANE FACILITY ON NEW LOCATION.	1.72	Highway	STI (Prioritization)	5	Capital Area MPO	U-5317	Division 5											UNDER CONSTRUCTION BY TOWN OF FUQUAY-VARINA
DURHAM	US 501 (ROXBORO ROAD)	NCDOT	SR 1448 (LATTA ROAD) / SR 1639 (INFINITY ROAD) INTERSECTION IN DURHAM. INTERSECTION IMPROVEMENTS.	0.5	Highway	STI (Prioritization)	5	Durham-Chapel Hill-Carrboro MPO	U-5516	Region C	L, NHP	FUNDED FOR PRELIMINARY ENGINEERING ONL	\$4,700,000 Y	FUNDED FOR PRELIMINARY ENGINEERING ONL	\$2,800,000 Y	FUNDED FOR PRELIMINARY ENGINEERING ONLY	\$18,300,000			\$25,800,000	RIGHT-OF-WAY PARTICIPATION \$2 MILLION BY CITY OF DURHAM
WAKE, DURHAM	US 70 (GLENWOOD AVENUE)	NCDOT	WEST OF SR 3067 (T.W. ALEXANDER DRIVE) TO I-540 IN RALEIGH. UPGRADE ROADWAY TO IMPROVE CAPACITY, SAFETY AND TRAFFIC OPERATIONS INCLUDING INTERCHANGES AT VARIOUS LOCATIONS.	1.26	Highway	STI (Prioritization)	5	Capital Area MPO, Durham-Chapel Hill-Carrboro MPO	U-5518	Statewide Mobility	NHP	2028	\$153,208,000	2028	\$15,714,000	2028	\$168,497,000			\$337,419,000	COORDINATE WITH U-2823 AND U-5720; DESIGN BUILD PROJECT
DURHAM	US 15 / US 501	NCDOT	SR 1116 (GARRETT ROAD) IN DURHAM. CONVERT AT- GRADE INTERSECTION TO INTERCHANGE.	1	Highway	STI (Prioritization)	5	Durham-Chapel Hill-Carrboro MPO	U-5717	Statewide Mobility	NHP					2028	\$53,300,000			\$53,300,000	RIGHT-OF-WAY IN PROGRESS; COORDINATI WITH U-6067
DURHAM	US 70 (MIAMI BOULEVARD)	NCDOT	LYNN ROAD TO EAST OF SR 2095 (PAGE ROAD EXTENSION). UPGRADE TO CONTROLLED-ACCESS FACILIT AND CONVERT SR 1811 AT-GRADE INTERSECTION TO INTERCHANGE.	Y 5	Highway	STI (Prioritization)	5	Durham-Chapel Hill-Carrboro MPO	U-5720												
DURHAM	US 70 (MIAMI BOULEVARD)	NCDOT	LYNN ROAD TO SR 1959 (SOUTH MIAMI BOULEVARD) / SI 1811 (SHERRON ROAD).	R 1.56	Highway	STI (Prioritization)	5	Durham-Chapel Hill-Carrboro MPO	U-5720A	Statewide Mobility	Т	FUNDED FOR PRELIMINARY ENGINEERING ONL	\$46,401,000 Y	FUNDED FOR PRELIMINARY ENGINEERING ONL	\$1,306,000 Y	FUNDED FOR PRELIMINARY ENGINEERING ONLY	\$36,503,000			\$84,210,000	
DURHAM	US 70 (MIAMI BOULEVARD)	NCDOT	SR 1959 (SOUTH MIAMI BOULEVARD) / SR 1811 (SHERRON ROAD) TO EAST OF SR 2095 (PAGE ROAD EXTENSION).		Highway	STI (Prioritization)	5	Durham-Chapel Hill-Carrboro MPO	U-5720B	Statewide Mobility	Т	FUNDED FOR PRELIMINARY ENGINEERING ONL	\$140,500,000	FUNDED FOR PRELIMINARY ENGINEERING ONL	\$1,218,000 Y	FUNDED FOR PRELIMINARY ENGINEERING ONLY	\$81,699,000			\$223,417,000	INCLUDES INTERCHANGE AT SR 1811
DURHAM	US 70	NCDOT	SR 1959 (SOUTH MIAMI BOULEVARD) / SR 1811 (SHERRON ROAD) TO EAST OF SR 2095 (PAGE ROAD EXTENSION).		Highway	STI (Prioritization)	5	Durham-Chapel Hill-Carrboro MPO	U-5720C												PROJECT DELETED - WORK TO BE ACCOMPLISHED UNDER U-5720B
WAKE	US 70 / NC 50	NCDOT	SR 2026 (HAMMOND ROAD) / SR 2812 (TIMBER DRIVE) IN GARNER. CONVERT AT-GRADE INTERSECTION TO INTERCHANGE.	1	Highway	STI (Prioritization)	5	Capital Area MPO	U-5744	Region C	Т	FUNDED FOR PRELIMINARY ENGINEERING ONL	\$14,400,000 Y	FUNDED FOR PRELIMINARY ENGINEERING ONL	\$138,000 Y	FUNDED FOR PRELIMINARY ENGINEERING ONLY	\$13,998,000			\$28,536,000	
DURHAM	NC 751 (HOPE VALLEY ROAD)	NCDOT	SR 1183 (UNIVERSITY DRIVE) INTERSECTION IN DURHAM. CONSTRUCT ROUNDABOUT.	. 0.5	Highway	STI (Prioritization)	5	Durham-Chapel Hill-Carrboro MPO	U-5745	Region C	Т	2019	\$435,000			2019	\$1,313,000	2019	\$624,000	\$2,372,000	UNDER CONSTRUCTION; BUILD NC BONDS: \$457,000 FOR PE, \$338,000 FOR RIGHT OF WAY, AND \$1.02 MILLION FOR CONSTRUCTION - PAYBACK 2020-2033 (FY 2019 / YR 1 SALE)
WAKE	US 401	NCDOT	SR 1467 / SR 2839 (ALLEN STREET) TO SR 1010 (TEN-TEN ROAD). ADD LANES.	0.81	Highway	STI (Prioritization)	5	Capital Area MPO	U-5746	Region C	Т	2022	\$2,938,000	2022	\$610,000	2025	\$5,699,000			\$9,247,000	RIGHT-OF-WAY IN PROGRESS
WAKE	NC 54; SR 1635 (MCCRIMMON PARKWAY)	NCDOT	SR 1635 (MCCRIMMON PARKWAY) FROM WEST OF SR 1613 (DAVIS DRIVE) TO NORTH OF SR 1637 (CHURCH STREET); NC 54 AT SR 1635 (MCCRIMMON PARKWAY) IN MORRISVILLE. WIDEN SR 1635 AND CONVERT NC 54 ATGRADE INTERSECTION TO GRADE SEPARATION, INCLUDING GRADE SEPARATION	2	Highway	STI (Prioritization)	5	Capital Area MPO	U-5747		т							2019	\$3,001,000	\$3,001,000	COORDINATE WITH U-5750; BUILD NC BONDS: \$2.332M FOR PE - PAYBACK 2020- 2033 (FY 2019 / YR 1 SALE)

			BASIC PROJECT INFORMATION											FISC	CAL YEAR PROJECT PHA	ASE SCHEDULED TO S	START				
COUNTY(S)	ROUTE/CITY	RESPONSIBLE AGENCY	DESCRIPTION	LENGTH (MILES)	MODE	FUNDING PROGRAM	DIVISION(S)	MPOs/RPOs	PROJECT ID	STI CATEGORY FUNDED	FUNDING SOURCE (SEE FUNDING SOURCES TAB FOR MORE INFO)	RIGHT-OF-WAY PROJECTED SCHEDULE	TOTAL REMAINING FUNDS NEEDED FOR RIGHT-OF-WAY	UTILITIES PROJECTED SCHEDULE	TOTAL REMAINING FUNDS NEEDED FOR UTILITIES	CONSTRUCTION PROJECTED SCHEDULE	TOTAL REMAINING FUNDS NEEDED FOR CONSTRUCTION	PROJECTED SCHEDULE FOR OTHER ACTIVITIES	TOTAL REMAINING FUNDS FOR OTHER ACTIVITIES	TOTAL REMAINING FUNDS NEEDED	COMMENT
WAKE	SR 1635 (MCCRIMMON PARKWAY)	NCDOT	SR 1613 (DAVIS DRIVE) TO NORTH OF SR 1637 (CHURCH STREET) IN MORRISVILLE. WIDEN TO 4-LANE DIVIDED FACILITY.	1.07	Highway	STI (Prioritization)	5	Capital Area MPO	U-5747A	Division 5	Т	2021	\$5,000,000	2021	\$500,000	2025	\$19,600,000			\$25,100,000	RIGHT OF WAY IN PROGRESS; COORDINATE WITH U-5966
WAKE	NC 54	NCDOT	SR 1635 (MCCRIMMON PARKWAY) IN MORRISVILLE. CONVERT AT-GRADE INTERSECTION TO GRADE SEPARATION, INCLUDING GRADE SEPARATION OF NORTH CAROLINA RAILROAD.	0.5	Highway	STI (Prioritization)	5	Capital Area MPO	U-5747B	Region C	Т	2019	\$2,072,000	2024	\$620,000	2025	\$22,099,000			\$24,791,000	RIGHT OF WAY IN PROGRESS; BUILD NC BONDS: \$60,000 FOR RIGHT-OF-WAY - PAYBACK 2019-2033 (FY 2019 / YR 1 SALE)
WAKE	US 401	NCDOT	SR 2044 (LIGON MILL ROAD) / SR 2224 (MITCHELL MILL ROAD) AND SR 2006 (PERRY CREEK ROAD) IN RALEIGH. INTERSECTION IMPROVEMENTS.	1.5	Highway	STI (Prioritization)	5	Capital Area MPO	U-5748	Region C	Т	2019	\$6,840,000	2021	\$212,000	2024	\$22,500,000	2019	\$1,921,000	\$31,473,000	BUILD NC BONDS: \$1.497 MILLION FOR PE - PAYBACK 2020-2033, AND \$1.556 MILLION FOR RIGHT-OF-WAY - PAYBACK 2019-2033 (FY 2019 / YR 1 SALE). RIGHT-OF-WAY IN PROGRESS
WAKE	NC 54	NCDOT	NC 540 TO PERIMETER PARK DRIVE IN MORRISVILLE. ADD LANES.	1.29	Highway	STI (Prioritization)	5	Capital Area MPO	U-5750	Region C	Т	2019	\$3,468,000	2022	\$1,700,000	2026	\$29,390,000	2019	\$1,620,000	\$36,178,000	COORDINATE WITH U-5747; BUILD NC BONDS: \$1.574 MILLION PE AND \$3,371 FOR RIGHT OF WAY - PAYBACK 2020-2033 [FY 2019 / YRI SALE]; BUILD NC BONDS: \$8 MILLION CONSTRUCTION - PAYBACK 2024- 2038 (FY 2024 / YR6 SALE); RIGHT-OF-WAY IN PROGRESS
WAKE	US 401	NCDOT	NC 55 / NC 42 IN FUQUAY-VARINA. IMPROVE US 401 INTERSECTION WITH NC 55 / NC 42. PROJECT WILL INCLUDE IMPROVEMENTS TO NC 55 INTERSECTION WITH NC 42, AND CONSTRUCTION OF CONNECTOR FROM NC 55 TO SR 5056 (JUDD PARKWAY).	3	Highway	STI (Prioritization)	5	Capital Area MPO	U-5751	Region C	Т	2028	\$39,151,000	2028	\$3,300,000	2031	\$82,897,000			\$125,348,000	
DURHAM, ORANGE	NC 54	NCDOT	US 15 / US 501 IN CHAPEL HILL TO NC 55 IN DURHAM. UPGRADE ROADWAY CORRIDOR.	8.4	Highway	STI (Prioritization)	5, 7	Durham-Chapel Hill-Carrboro MPO	U-5774												PARTS A THROUGH F ON EXPANDED NHS
ORANGE, DURHAM	NC 54	NCDOT	WEST OF US 15 / US 501 IN ORANGE COUNTY TO EAST OF SR 1110 (BARBEE CHAPEL ROAD) IN DURHAM COUNTY. UPGRADE ROADWAY CORRIDOR.	1.22	Highway	STI (Prioritization)	5, 7	Durham-Chapel Hill-Carrboro MPO	U-5774B	Region C, D	т	FUNDED FOR PRELIMINARY ENGINEERING ONLY	\$43,001,000	FUNDED FOR PRELIMINARY ENGINEERING ONLY	\$74,000 Y	FUNDED FOR PRELIMINARY ENGINEERING ONLY	\$23,300,000			\$66,375,000	
DURHAM	NC 54	NCDOT	EAST OF SR1110 (BARBEE CHAPEL ROAD) TO EAST OF LITTLE CREEK. UPGRADE ROADWAY CORRIDOR.	1.64	Highway	STI (Prioritization)	5	Durham-Chapel Hill-Carrboro MPO	U-5774C	Region C	Т	FUNDED FOR PRELIMINARY ENGINEERING ONLY	\$934,000	FUNDED FOR PRELIMINARY ENGINEERING ONLY	\$267,000	FUNDED FOR PRELIMINARY ENGINEERING ONLY	\$11,599,000			\$12,800,000	
DURHAM	NC 54	NCDOT	FALCONBBRIDGE ROAD. CONVERT AT-GRADE INTERSECTION TO INTERCHANGE.	0.5	Highway	STI (Prioritization)	5	Durham-Chapel Hill-Carrboro MPO	U-5774D												SCOPE INCLUDED IN U-5774F
DURHAM	NC 54	NCDOT	SR 1110 (FARRINGTON ROAD). CONVERT AT-GRADE INTERSECTION TO GRADE SEPARATION.	0.5	Highway	STI (Prioritization)	5	Durham-Chapel Hill-Carrboro MPO	U-5774E												SCOPE INCLUDED IN U-5774F
DURHAM	1-40	NCDOT	NC 54 INTERCHANGE. CONSTRUCT INTERCHANGE IMPROVEMENTS, INCLUDING UPGRADE OF NC 54 FROM EAST OF LITTLE CREEK TO EAST OF I-40.	1	Highway	STI (Prioritization)	5	Durham-Chapel Hill-Carrboro MPO	U-5774F	Statewide Mobility	NHP	2028	\$91,470,000	2028	\$2,100,000	2031	\$88,399,000			\$181,969,000	
DURHAM	NC 54	NCDOT	EAST OF I-40 TO EAST OF NC 751. UPGRADE ROADWAY CORRIDOR.		Highway	STI (Prioritization)	5	Durham-Chapel Hill-Carrboro MPO	U-5774G	Not Funded	Т	NOT FUNDED	\$1,800,000	NOT FUNDED	\$800,000	NOT FUNDED	\$16,900,000	NOT FUNDED		\$19,500,000	,
DURHAM	NC 54	NCDOT	EAST OF NC 751 TO EAST OF SR 1118 (FAYETTEVILLE ROAD). UPGRADE ROADWAY CORRIDOR.		Highway	STI (Prioritization)	5	Durham-Chapel Hill-Carrboro MPO	U-5774H	Not Funded	Т	NOT FUNDED	\$5,900,000	NOT FUNDED	\$726,000	NOT FUNDED	\$18,000,000	NOT FUNDED		\$24,626,000	
DURHAM	NC 54	NCDOT	EAST OF SR 1118 (FAYETTEVILLE ROAD) TO EAST OF SR 1106 (BARBEE ROAD). UPGRADE ROADWAY CORRIDOR.		Highway	STI (Prioritization)	5	Durham-Chapel Hill-Carrboro MPO	U-5774I	Not Funded	Т	NOT FUNDED	\$2,500,000	NOT FUNDED	\$617,000	NOT FUNDED	\$12,300,000	NOT FUNDED		\$15,417,000	
DURHAM	NC 54	NCDOT	EAST OF SR 1106 (BARBEE ROAD) TO NC 55. UPGRADE ROADWAY CORRIDOR.		Highway	STI (Prioritization)	5	Durham-Chapel Hill-Carrboro MPO	U-5774J	Not Funded	Т	NOT FUNDED	\$3,200,000	NOT FUNDED	\$420,000	NOT FUNDED	\$17,100,000	NOT FUNDED		\$20,720,000	
WAKE	SR 1002 (AVIATION PARKWAY)	NCDOT	NC 54 TO I-40 IN MORRISVILLE. WIDEN TO MULTI-LANES	. 2.45	Highway	STI (Prioritization)	5	Capital Area MPO	U-5811	Division 5	Т	2026	\$8,420,000	2026	\$556,000	2028	\$31,402,000			\$40,378,000)
DURHAM	WOODCROFT PARKWAY EXTENSION	DURHAM	SR 1116 (GARRETT ROAD) TO NC 751 (HOPE VALLEY ROAD) IN DURHAM. CONSTRUCT ROADWAY ON NEW ALIGNMENT.	0.24	Highway	STI (Prioritization)	5	Durham-Chapel Hill-Carrboro MPO	U-5823	Division 5	BGANY, L	2025	\$900,000	2025	\$400,000	2026	\$3,750,000			\$5,050,000	NON-STATE SYSTEM FACILITY - LOCAL MATCH BY CITY OF DURHAM
WAKE	SR 1010 (TEN-TEN ROAD)	NCDOT	APEX PEAKWAY IN APEX TO SR 1300 (KILDARE FARM ROAD) IN CARY. WIDEN TO MULTI-LANES.	3.3	Highway	STI (Prioritization)	5	Capital Area MPO	U-5825	Division 5	Т	FUNDED FOR PRELIMINARY ENGINEERING ONLY	\$26,800,000	FUNDED FOR PRELIMINARY ENGINEERING ONLY	\$4,700,000	FUNDED FOR PRELIMINARY ENGINEERING ONLY	\$63,901,000			\$95,401,000	COORDINATE WITH U-6066
WAKE	SR 2000 (FALLS OF NEUSE ROAD)	NCDOT	I-540 TO SR 2006 (DURANT ROAD). ADD LANES.	0.89	Highway	STI (Prioritization)	5	Capital Area MPO	U-5826	Division 5	T					2023	\$13,501,000			\$13,501,000	UNDER CONSTRUCTION
WAKE	SR 1632 (LOUIS STEPHENS DRIVE)	NCDOT	POPLAR PIKE LANE IN MORRISVILLE TO SR 2153 (LITTLE DRIVE) IN RESEARCH TRIANGLE PARK. CONSTRUCT ROADWAY ON NEW LOCATION.	0.55	Highway	STI (Prioritization)	5	Capital Area MPO	U-5827	Division 5	Т	2020	\$1,340,000			2020	\$7,699,000	2019	\$1,231,000	\$10,270,000	UNDER CONSTRUCTION; BUILD NC BONDS: \$946,000 FOR PE, \$1.041 MILLION FOR RIGHT OF WAY, AND \$2.313 MILLION FOR CONSTR - PAYBACK 2019-2033 (FY 2019 / YR 1 SALE), \$12,000 FOR PE AND \$3.27 MILLION FOR CONSTR - PAYBACK 2021-2035 (FY 2021 / YR 2&3 SALE)
WAKE	MCCRIMMON PARKWAY	NCDOT	SR 3015 (AIRPORT BOULEVARD) TO SR 1002 (AVIATION PARKWAY) IN MORRISVILLE. WIDEN TO A FOUR LANE DIVIDED FACILITY, PART ON NEW LOCATION.	1.42	Highway	STI (Prioritization)	5	Capital Area MPO	U-5828	Division 5	т					2019	\$3,097,000			\$3,097,000	UNDER CONSTRUCTION; BUILD NC BONDS: \$2.406 MILLION FOR CONSTRUCTION - PAYBACK 2020-2033 (FY 2019 / YR 1 SALE)
WAKE	SR 1115 (AVENT FERRY ROAD)	HOLLY SPRINGS	SR 1116 (CASS HOLT ROAD) TO NC 55 BYPASS IN HOLLY SPRINGS. WIDEN TO MULTI-LANES, WITH INTERSECTION IMPROVEMENTS AT SR 1116 (CASS HOLT ROAD), SR 1101 (PINEY GROVE-WILBON ROAD) AND NC 55 BYPASS.		Highway	STI (Prioritization)	5	Capital Area MPO	U-5889	Division 5	Т	2026	\$1,200,000	2026	\$500,000	2028	\$7,300,000			\$9,000,000	
VANCE	SR 1162 (DABNEY DRIVE)	NCDOT	COBLE BOULEVARD TO US 158 BUSINESS IN HENDERSON. CORRIDOR UPGRADE.	0.65	Highway	STI (Prioritization)	5	Kerr-Tar RPO	U-5890	Division 5	Т	2026	\$25,000,000	2026	\$7,300,000	2028	\$24,400,000			\$56,700,000	,
WAKE	NC 50 (CREEDMOOR ROAD)	NCDOT	I-540 TO NORTH OF NC 98. WIDEN TO MULTI-LANE DIVIDED ROADWAY.	5.12	Highway	STI (Prioritization)	5	Capital Area MPO	U-5891	Region C	Т	FUNDED FOR PRELIMINARY ENGINEERING ONLY	\$56,401,000	FUNDED FOR PRELIMINARY ENGINEERING ONLY	\$1,700,000 Y	FUNDED FOR PRELIMINARY ENGINEERING ONLY	\$66,001,000			\$124,102,000	
DURHAM	I-885	NCDOT	I-40 TO NC 147 IN DURHAM. ADD LANES, REHABILITATE PAVEMENT, AND PRIORITIZE THE ADDITION OF TRANSIT ACCOMMODATIONS.	4.82	Highway	STI (Prioritization)	5	Durham-Chapel Hill-Carrboro MPO	U-5934	Statewide Mobility	NHP	2028	\$100,000	2028	\$300,000	2029	\$142,300,000			\$142,700,000	,

May 2024 5-14

			BASIC PROJECT INFORMATION	N										FIS	CAL YEAR PROJECT PH	ASE SCHEDULED TO S	TART				
COUNTY(S)	ROUTE/CITY	RESPONSIBLE AGENCY	DESCRIPTION	LENGTH (MILES)	MODE	FUNDING PROGRAM	DIVISION(S)	MPOs/RPOs	PROJECT ID	STI CATEGORY FUNDED	FUNDING SOURCE (SEE FUNDING SOURCES TAB FOR MORE INFO)	RIGHT-OF-WAY PROJECTED SCHEDULE	TOTAL REMAINING FUNDS NEEDED FOR RIGHT-OF-WAY	UTILITIES PROJECTED SCHEDULE	TOTAL REMAINING FUNDS NEEDED FOR UTILITIES	CONSTRUCTION PROJECTED SCHEDULE	TOTAL REMAINING FUNDS NEEDED FOR CONSTRUCTION		INDS FOR OTHER I	OTAL REMAINING FUNDS NEEDED	COMMENT
WAKE	SR 1728 (WADE AVENUE)	NCDOT	I-40 TO I-440 IN RALEIGH. ADD LANES.	3.08	Highway	STI (Prioritization)	5	Capital Area MPO	U-5936	Statewide Mobility	т	FUNDED FOR PRELIMINARY ENGINEERING ONLY	\$900,000	FUNDED FOR 0 PRELIMINARY ENGINEERING ONL	\$1,300,000	FUNDED FOR PRELIMINARY ENGINEERING ONLY	\$74,499,000			\$76,699,000	
DURHAM	NC 147 (DURHAM FREEWAY)	NCDOT	SR 1127 (WEST CHAPEL HILL STREET) TO BRIGGS AVENUE IN DURHAM. CONSTRUCT AUXILIARY LANES AND OPERATIONAL IMPROVEMENTS.	E 1.79	Highway	STI (Prioritization)	5	Durham-Chapel Hill-Carrboro MPO	U-5937	Statewide Mobility	Т	FUNDED FOR PRELIMINARY ENGINEERING ONLY	\$9,300,000	FUNDED FOR 0 PRELIMINARY ENGINEERING ONL	\$7,750,000	FUNDED FOR PRELIMINARY ENGINEERING ONLY	\$64,301,000	,		\$81,351,000	
WAKE	NEW ROUTE	NCDOT	SR 1613 (DAVIS DRIVE) TO NC 540 IN MORRISVILLE. CONSTRUCT MULTI-LANE FACILITY ON NEW LOCATION.	0.9	Highway	STI (Prioritization)	5	Capital Area MPO	U-5966	Region C	Т	FUNDED FOR PRELIMINARY ENGINEERING ONLY	\$12,900,000	FUNDED FOR 0 PRELIMINARY ENGINEERING ONL	\$2,398,000	FUNDED FOR PRELIMINARY ENGINEERING ONLY	\$93,701,000	,		\$108,999,000	NORTH CAROLINA TURNPIKE AUTHORITY PROJECT
WAKE	VARIOUS	NCDOT	TOWN OF MORRISVILLE. CONSTRUCT TOWNWIDE ITS / SIGNAL SYSTEM.		Highway	STI (Prioritization)	5	Capital Area MPO	U-5967	Region C	BGANY, T			2028	\$33,000	2029	\$953,000)		\$986,000	
DURHAM	VARIOUS	NCDOT	CITY OF DURHAM. UPGRADE ITS / SIGNAL SYSTEM.		Highway	STI (Prioritization)	5	Durham-Chapel Hill-Carrboro MPO	U-5968	Region C	т					2021	\$13,000,000	,			UNDER CONSTRUCTION; BUILD NC BONDS: \$13 MILLION FOR CONSTRUCTION - PAYBACK 2021-2035 (FY 2021 / YR 2&3 SALE)
PERSON	US 501	NCDOT	SOUTH OF US 158 TO SR 1601 (NORTH MAIN STREET) IN ROXBORO. CONVERT TO 4-LANE MEDIAN DIVIDED FACILITY, IMPROVE VARIOUS INTERSECTIONS WITH SOME CONSOLIDATION OF INTERSECTIONS, AND FILL IN SIDEWALK GAPS.	3	Highway	STI (Prioritization)	5	Kerr-Tar RPO	U-5969												
PERSON	US 501	NCDOT	SOUTH OF US 158 TO NC 157.	0.88	Highway	STI (Prioritization)	5	Kerr-Tar RPO	U-5969A	Division 5	T	2028	\$7,200,000	0 2028	\$1,288,000	2030	\$6,400,000			\$14,888,000	
PERSON	US 501	NCDOT	NC 157 TO SR 1596 (WEST MOREHEAD STREET)	1.03	Highway	STI (Prioritization)	5	Kerr-Tar RPO	U-5969B	Region C	Т	FUNDED FOR PRELIMINARY ENGINEERING ONLY	\$6,700,000	FUNDED FOR 0 PRELIMINARY ENGINEERING ONL	\$917,000	FUNDED FOR PRELIMINARY ENGINEERING ONLY	\$9,200,000			\$16,817,000	
PERSON	US 501 / NC 49	NCDOT	SR 1596 (WEST MOREHEAD STREET) TO SR 1601 (NORTH MAIN STREET)	1.11	Highway	STI (Prioritization)	5	Kerr-Tar RPO	U-5969C	Region C	Т	FUNDED FOR PRELIMINARY ENGINEERING ONLY	\$6,300,000	FUNDED FOR 0 PRELIMINARY ENGINEERING ONL	\$1,346,000 (FUNDED FOR PRELIMINARY ENGINEERING ONLY	\$6,600,000			\$14,246,000	
GRANVILLE	NC 56 (EAST C STREET)	NCDOT	SR 1215 (WEST LYON STATION ROAD) IN BUTNER. REALIGN INTERSECTION.	0.5	Highway	STI (Prioritization)	5	Kerr-Tar RPO	U-6020	Division 5	L, T	2024	\$100,000	0		2025	\$6,700,000				RIGHT-OF-WAY IN PROGRESS; "L" FUNDING REFLECTS PARTICIPATION BY TOWN OF BUTNER
DURHAM	SR 1118 (FAYETTEVILLE ROAD)	NCDOT	WOODCROFT PARKWAY TO BARBEE ROAD IN DURHAM. WIDEN TO 4-LANE DIVIDED FACILITY WITH BICYCLE / PEDESTRIAN ACCOMMODATIONS.	1.37	Highway	STI (Prioritization)	5	Durham-Chapel Hill-Carrboro MPO	U-6021	Division 5	Т	FUNDED FOR PRELIMINARY ENGINEERING ONLY	\$9,100,000	FUNDED FOR 0 PRELIMINARY ENGINEERING ONL	\$1,700,000	FUNDED FOR PRELIMINARY ENGINEERING ONLY	\$15,199,000)		\$25,999,000	
WAKE	VARIOUS	NCDOT	TOWN OF FUQUAY-VARINA. CONSTRUCT TOWNWIDE ITS / SIGNAL SYSTEM.	S	Highway	STI (Prioritization)	5	Capital Area MPO	U-6022	Region C	BGANY			2022	\$451,000	2023	\$2,744,000)		\$3,195,000	UNDER CONSTRUCTION
WAKE	VARIOUS	NCDOT	TOWN OF WAKE FOREST. CONSTRUCT TOWNWIDE ITS / SIGNAL SYSTEM.		Highway	STI (Prioritization)	5	Capital Area MPO	U-6023	Division 5	BGANY			2022	\$250,000	2023	\$3,796,000)		\$4,046,000	UNDER CONSTRUCTION
FRANKLIN	US 401 / NC 39 (BICKETT BOULEVARD)	NCDOT	BURKE BOULEVARD TO NC 56 / NC 581 (NASH STREET) IN LOUISBURG. CONVERT 5-LANE SECTION TO 4-LANE DIVIDED FACILITY WITH BICYCLE / PEDESTRIAN ACCOMMODATIONS.	1.38	Highway	STI (Prioritization)	5	Kerr-Tar RPO	U-6024	Division 5	Т	2028	\$3,200,000	0 2028	\$2,800,000	2031	\$15,998,000			\$21,998,000	COORDINATE WITH R-3608
WAKE	VARIOUS	NCDOT	TOWN OF KNIGHTDALE. CONSTRUCT TOWNWIDE ITS / SIGNAL SYSTEM.		Highway	STI (Prioritization)	5	Capital Area MPO	U-6026	Division 5	BGANY			2022	\$450,000	2023	\$2,201,000)		\$2,651,000	UNDER CONSTRUCTION. FINAL COST SHARE TO BE DETERMINED ON BASIS OF FUNCTIONAL CLASSIFICATION
WAKE	US 1	NCDOT	NC 55 IN APEX TO US 64 IN CARY. ADD LANES.	3.14	Highway	STI (Prioritization)	5	Capital Area MPO	U-6066	Statewide Mobility	Т	FUNDED FOR PRELIMINARY ENGINEERING ONLY	\$32,400,000	FUNDED FOR O PRELIMINARY ENGINEERING ONL	\$1,600,000	FUNDED FOR PRELIMINARY ENGINEERING ONLY	\$40,799,000			\$74,799,000	COORDINATE WITH U-5825
DURHAM	US 15 / US 501	NCDOT	I-40, SR (MOUNT MORIAH ROAD), AND SOUTHWEST DURHAM PARKWAY IN DURHAM. IMPROVE INTERCHANGE / INTERSECTION AREA.	2	Highway	STI (Prioritization)	5	Durham-Chapel Hill-Carrboro MPO	U-6067	Statewide Mobility	Т	FUNDED FOR PRELIMINARY ENGINEERING ONLY	\$58,701,000	FUNDED FOR O PRELIMINARY ENGINEERING ONL	\$1,100,000 (FUNDED FOR PRELIMINARY ENGINEERING ONLY	\$217,800,000			\$277,601,000	COORDINATE WITH U-5717
WAKE, JOHNSTON	I-40; I-87; I-440; US 1 / US 64	NCDOT	I-40 FROM SR 1728 (WADE AVENUE) TO NC 42, I-440, I-8 FROM I-40 TO I-540, US 1 FROM NC 540 TO I-40. CONVERT FACILITIES TO MANAGED FREEWAYS, TO INCLUDE RAMP METERING.	50.54	Highway	STI (Prioritization)	4, 5	Capital Area MPO	U-6101	Not Funded	NHP	NOT FUNDED	\$1,000,000	0 NOT FUNDED	\$500,000	NOT FUNDED	\$138,201,000	NOT FUNDED		\$139,701,000	
WAKE	US 401	NCDOT	SR 1010 (TEN-TEN ROAD). CONVERT EXISTING SIGNALIZED INTERSECTION TO SQUARE-LOOP INTERCHANGE.	1	Highway	STI (Prioritization)	5	Capital Area MPO	U-6112	Region C	Т	FUNDED FOR PRELIMINARY ENGINEERING ONLY	\$18,000,000	FUNDED FOR 0 PRELIMINARY ENGINEERING ONL	\$2,600,000	FUNDED FOR PRELIMINARY ENGINEERING ONLY	\$19,100,000			\$39,700,000	COORDINATE WITH R-2721 AND U-5746
JOHNSTON, WAKE	US 70 BUSINESS	NCDOT	GREENFIELD PARKWAY TO NC 42. UPGRADE ROADWAY TO REDUCED CONFLICT INTERSECTIONS.	7.08	Highway	STI (Prioritization)	4, 5	Capital Area MPO	U-6113	Not Funded	Т	NOT FUNDED	\$7,600,000	0 NOT FUNDED	\$1,500,000	NOT FUNDED	\$83,200,000	NOT FUNDED		\$92,300,000	
WAKE	US 401	NCDOT	SR 1375 (SIMPKINS ROAD) TO SR 2538 (MECHANICAL BOULEVARD) IN GARNER: WIDEN TO 6 LANES WITH REDUCED CONFLICT INTERSECTIONS.	1.99	Highway	STI (Prioritization)	5	Capital Area MPO	U-6116	Not Funded	Т	NOT FUNDED	\$2,200,000	0 NOT FUNDED	\$1,400,000	NOT FUNDED	\$4,500,000	NOT FUNDED		\$8,100,000	
WAKE	VARIOUS	NCDOT	APEX TOWNWIDE SIGNAL SYSTEM. UPGRADE EXISTING INFRASTRUCTURE AND INSTALL NEW FIBER, CONTROLLERS, SIGNALS, AND OTHER EQUIPMENT AS NECESSARY.		Highway	STI (Prioritization)	5	Capital Area MPO	U-6117	Division 5	BGANY	2027	\$100,000	0 2027	\$300,000	2028	\$3,800,000	,		\$4,200,000	
DURHAM	NC 55	NCDOT	MERIDIAN PARKWAY TO 1-40 INTERCHANGE IN DURHAM ADD THIRD SOUTHBOUND LANE, UPGRADE RAMP TERMINALS, AND INCLUDE BIKE-PED FACILITIES.	1. 2	Highway	STI (Prioritization)	5	Durham-Chapel Hill-Carrboro MPO	U-6118	Division 5	т	2028	\$300,000	0 2028	\$350,000	2029	\$4,799,000			\$5,449,000	
WAKE	VARIOUS	NCDOT	RALEIGH CITYWIDE SIGNAL SYSTEM. UPGRADE SOFTWARE FOR EXISTING ITS SYSTEM.		Highway	STI (Prioritization)	5	Capital Area MPO	U-6119	Division 5	BGANY	2027	\$100,000	0 2027	\$200,000	2028	\$4,300,000			\$4,600,000	
DURHAM	NC 98 (HOLLOWAY STREET)	NCDOT	SR 1938 (JUNCTION ROAD) TO SR 1919 (LYNN ROAD) IN DURHAM. CONSTRUCT SAFETY IMPROVEMENTS AND WIDEN TO ADD MEDIAN, BICYCLE LANES, SIDEWALKS, TRANSIT STOP IMPROVEMENTS, AND TRAFFIC SIGNALS WHERE NEEDED.	0.83	Highway	STI (Prioritization)	5	Durham-Chapel Hill-Carrboro MPO	U-6120	Division 5	Т	2028	\$7,000,000	0 2028	\$1,200,000	2030	\$9,998,000			\$18,198,000	
WAKE	SR 1664 (DURALEIGH ROAD)	NCDOT	SR 3009 (EDWARDS MILL ROAD) IN RALEIGH.	0.5	Highway	STI (Prioritization)	5	Capital Area MPO	U-6193	Not Funded	T	NOT FUNDED	\$5,300,000	0 NOT FUNDED	\$770,000	NOT FUNDED	\$16,500,000	NOT FUNDED		\$22,570,000	

			BASIC PROJECT INFORMATION	1										FIS	CAL YEAR PROJECT PH	ASE SCHEDULED TO S	TART				
COUNTY(S)	ROUTE/CITY	RESPONSIBLE AGENCY	DESCRIPTION	LENGTH (MILES)	MODE	FUNDING PROGRAM	DIVISION(S)	MPOs/RPOs	PROJECT ID	STI CATEGORY FUNDED	FUNDING SOURCE (SEE FUNDING SOURCES TAB FOR MORE INFO)	RIGHT-OF-WAY PROJECTED SCHEDULE	TOTAL REMAINING FUNDS NEEDED FOR RIGHT-OF-WAY	UTILITIES PROJECTED SCHEDULE	TOTAL REMAINING FUNDS NEEDED FOR UTILITIES	CONSTRUCTION PROJECTED SCHEDULE	TOTAL REMAINING FUNDS NEEDED FOR CONSTRUCTION	PROJECTED SCHEDULE FOR OTHER ACTIVITIES	TOTAL REMAINING FUNDS FOR OTHER ACTIVITIES	TOTAL REMAINING FUNDS NEEDED	COMMENT
WAKE	VARIOUS	NCDOT	GARNER CITYWIDE SIGNAL SYSTEM SR 1010 (TEN-TEN ROAD) TO SR 3977 (CARY PARKWAY).		Highway	STI (Prioritization)	5	Capital Area MPO	U-6194	Division 5	BGANY	2027	\$100,000	2027	\$360,000	2028	\$3,200,000			\$3,660,000	
WAKE	SR 1152 (HOLLY SPRINGS ROAD)	NCDOT	IMPROVE INTERSECTIONS AT SR 1010, SR 1379 (PENNY ROAD), AND SR 3977.	3.44	Highway	STI (Prioritization)	5	Capital Area MPO	U-6217	Division 5	Т	2028	\$13,401,000	2028	\$1,142,000	2031	\$27,100,000			\$41,643,000	
WAKE	SR 2703 (NEW BETHEL CHURCH ROAD)	NCDOT	REPLACE BRIDGE 910248 OVER MAHLER'S CREEK IN GARNER.	0.25	Highway	Transition	5	Capital Area MPO	B-5237	Division 5	T					2021	\$2,000,000			\$2,000,000	BUILD NC BONDS: \$2.0 MILLION FOR CONSTRUCTION - PAYBACK 2021-2035 (FY 2021 / YR 2&3 SALE)
DURHAM	SR 1317 (MORREENE ROAD)	DURHAM	NEAL ROAD TO SR 1320 (ERWIN ROAD) IN DURHAM. CONSTRUCT BIKE LANES AND SIDEWALKS.	1.52	Highway	Transition	5	Durham-Chapel Hill-Carrboro MPO	C-4928	Division 5	BGDA, CMAQ, L	2023	\$1,338,000			2024	\$11,857,000	2015	\$994,000	\$14,189,000	PLANNING / DESIGN / RIGHT-OF-WAY / CONSTRUCTION BY CITY OF DURHAM - IN PROGRESS
ORANGE, DURHAM	SR 1838 / SR 2220	NCDOT	US 15 / US 501 IN ORANGE COUNTY TO SR 1113 (POPE ROAD) IN DURHAM COUNTY	1	Highway	Transition	5, 7	Durham-Chapel Hill-Carrboro MPO	EB-4707A	Pre-STI (Transition)											UNDER CONSTRUCTION
DURHAM	SR 2220	NCDOT	SR 1113 (POPE ROAD) TO SR 1116 (GARRETT ROAD)	2.63	Highway	Transition	5	Durham-Chapel Hill-Carrboro MPO	EB-4707B	Pre-STI (Transition)											UNDER CONSTRUCTION
VANCE, WARREN	I-85	NCDOT	SOUTH OF US 158 IN VANCE COUNTY TO NORTH OF SR 1237 (MANSON DREWRY ROAD) IN WARREN COUNTY	5.81	Highway	Transition	5	Kerr-Tar RPO	I-0914BA	Pre-STI (Transition)											UNDER CONSTRUCTION
WARREN	I-85	NCDOT	NORTH OF SR 1237 (MANSON DREWRY ROAD) TO VIRGINIA STATE LINE	7.72	Highway	Transition	5	Kerr-Tar RPO	I-0914BB	Pre-STI (Transition)											UNDER CONSTRUCTION
DURHAM	NEW ROUTE	NCDOT	EAST END CONNECTOR, NC 147 (DURHAM FREEWAY) TO NORTH OF NC 98 IN DURHAM. FOUR-LANE DIVIDED FREEWAY WITH AUXILIARY LANES, PART ON NEW LOCATION.	2.52	Highway	Transition	5	Durham-Chapel Hill-Carrboro MPO	U-0071	Pre-STI (Transition)											UNDER CONSTRUCTION
DURHAM	NC 55 (ALSTON AVENUE)	NCDOT	INC 147 (DURHAM FREEWAY) TO US 70 BUSINESS / NC 98 (HOLLOWAY STREET) IN DURHAM. WIDEN TO FOUR-LANE DIVIDED FACILITY FROM NC 147 TO MAIN STREET AND REPLACE NORFOLK SOUTHERN RAILROAD BRIDGES. MODERNIZE FROM MAIN STREET TO US 70 BUSINESS / NC 98 (HOLLOWAY ST	0.9	Highway	Transition	5	Durham-Chapel Hill-Carrboro MPO	U-3308	Pre-STI (Transition)											under construction
VANCE	SR 1165 (BECKFORD DRIVE)	NCDOT	HARRISON STREET TO NORTH PARK DRIVE IN HENDERSON. WIDEN TO THREE LANES WITH CURB AND GUTTER, STORM DRAINAGE, AND SIDEWALKS.	0.49	Highway	Transition	5	Kerr-Tar RPO	U-4916	Pre-STI (Transition)											UNDER CONSTRUCTION BY CITY OF HENDERSON
WAKE	GOTRIANGLE	GOTRIANGLE	EXPANSION BUS	1	Public Fransportation (Transit)	Capital (Non-STI)	5	Capital Area MPO	TA-4818A	Public Transit	5307, 5339							2021	\$962,000	\$962,000	
DURHAM, ORANGE	GOTRIANGLE	GOTRIANGLE	REPLACEMENT BUS	1	Public Fransportation (Transit)	Capital (Non-STI)	5, 7	Durham-Chapel Hill-Carrboro MPO	TA-4818B	Public Transit	5307, L, S							2021	\$962,000	\$962,000	
WAKE	GORALEIGH	GORALEIGH	REPLACEMENT BUS AND BUS FACILITIES	1	Public Fransportation (Transit)	Capital (Non-STI)	5	Capital Area MPO	TA-4903	Public Transit	5339, L							2021	\$16,417,000	\$16,417,000	
WAKE	CAPITAL AREA TRANSIT	CAPITAL AREA TRANSIT	PURCHASE REPLACEMENT HYBRID BUSES	1	Public Fransportation (Transit)	Capital (Non-STI)	5	Capital Area MPO	TA-4903A	Public Transit	5307, CMAQ, L, S							2020	\$1,126,000	\$1,126,000	
DURHAM	GODURHAM	GODURHAM	REPLACEMENT BUS.	1	Public Fransportation (Transit)	Capital (Non-STI)	5	Durham-Chapel Hill-Carrboro MPO	TA-4923	Division 5	5307, 5339, L							2021	\$6,184,000	\$6,184,000	IN PROGRESS BY DURHAM AREA TRANSIT AUTHORITY
DURHAM	CHAPEL HILL TRANSIT	CHAPEL HILL TRANSIT	PARATRANSIT VEHICLES, BUS REFURBISHMENT, AND BUS SHELTERS.	5	Public Fransportation (Transit)	Capital (Non-STI)	5	Durham-Chapel Hill-Carrboro MPO	TA-5019A	Division 5											IN PROGRESS BY CHAPEL HILL TRANSIT
WAKE	GORALEIGH	GORALEIGH	GORALEIGH PARK AND RIDE AT POOLE ROAD.	1	Public Fransportation (Transit)	Capital (Non-STI)	5	Capital Area MPO	TA-5116	Public Transit	5307					2021	\$455,000			\$455,000	
WAKE	GOTRIANGLE	GOTRIANGLE	EXPANSION BUS	1	Public Fransportation (Transit)	Capital (Non-STI)	5	Capital Area MPO	TA-5123A	Public Transit	5307, L, S							2020	\$3,242,000	\$3,242,000	FUNDS AUTHORIZED IN PROGRESS
DURHAM, ORANGE	GOTRIANGLE	GOTRIANGLE	EXPANSION BUS	1	Public Fransportation (Transit)	Capital (Non-STI)	5, 7	Durham-Chapel Hill-Carrboro MPO	TA-5123B	Public Transit	5307, L, S							2020	\$3,242,000	\$3,242,000	FUNDS AUTHORIZED IN PROGRESS
WAKE	GORALEIGH	GORALEIGH	BUS REPLACEMENT	1	Public Fransportation (Transit)	Capital (Non-STI)	5	Capital Area MPO	TA-5140	Public Transit	5307, L, S							2021	\$4,500,000	\$4,500,000	FUNDS AUTHORIZED IN PROGRESS
WAKE	GO RALEIGH	GO RALEIGH	SIX EXPANSION BUSES FOR ADDING ROUTE EXPANSION SERVICE.	1	Public Fransportation (Transit)	Capital (Non-STI)	5	Capital Area MPO	TA-5186	Division 5											ACQUISITION IN PROGRESS BY GO RALEIGH
WAKE	CAPITAL AREA TRANSIT	CAPITAL AREA TRANSIT	ADA EXPANSION BUS		Public Fransportation (Transit)	Capital (Non-STI)	5	Capital Area MPO	TA-5202	Public Transit	5307, 5339, L							2020	\$1,184,000	\$1,184,000	FUNDS AUTHORIZED IN PROGRESS
WAKE, DURHAM	GOTRIANGLE	GOTRIANGLE	PURCHASE EXPANSION VEHICLES FOR DRX ROUTE.		Public Fransportation (Transit)	Capital (Non-STI)	5	Capital Area MPO, Durham-Chapel Hill-Carrboro MPO	TA-6668	Region C											IN ACQUISITION
WAKE, ORANGE	GOTRIANGLE	GOTRIANGLE	PURCHASE EXPANSION VEHICLES FOR CRX ROUTE.	-	Public Fransportation (Transit)	Capital (Non-STI)	5, 7	Capital Area MPO, Durham-Chapel Hill-Carrboro MPO	TA-6669	Region C, D											IN ACQUISITION
WAKE	GORALEIGH	GORALEIGH	GORALEIGH CAPITAL PROJECTS (PASSENGER AMENITIES, PEDESTRIAN CONNECTIONS, FACILITY MAINTENANCE, UPGRADE AND UPKEEPS ETC)	-	Public Fransportation (Transit)	Capital (Non-STI)	5	Capital Area MPO	TC-0015	Public Transit	5307, L							2021	\$10,922,000	\$10,922,000	
WAKE	GOTRIANGLE	GOTRIANGLE	GOTRIANGLE IMPROVEMENTS AT EXISTING BUS STOPS (AMENITIES).		Public Fransportation (Transit)	Capital (Non-STI)	5	Capital Area MPO	TC-0016	Public Transit	BGDA, L	2022	\$12,000			2022	\$550,000	2022	\$110,000	\$672,000	
WAKE	GOTRIANGLE	GOTRIANGLE	GOTRIANGLE IMPROVEMENTS AT EXISTING BUS STOPS (ACCESSIBILITY).		Public Fransportation (Transit)	Capital (Non-STI)	5	Capital Area MPO	TC-0017	Public Transit	BGDA, L	2022	\$14,000			2022	\$330,000	2022	\$130,000	\$474,000	

			BASIC PROJECT INFORMATION										FISC	CAL YEAR PROJECT PHA	ASE SCHEDULED TO	START				
COUNTY(S)	ROUTE/CITY	RESPONSIBLE AGENCY	DESCRIPTION	LENGTH MODE (MILES)	FUNDING PROGRAM	DIVISION(S)	MPOs/RPOs	PROJECT ID	STI CATEGORY FUNDED	FUNDING SOURCE (SEE FUNDING SOURCES TAB FOR MORE INFO)	RIGHT-OF-WAY PROJECTED SCHEDULE	TOTAL REMAINING FUNDS NEEDED FOR RIGHT-OF-WAY	UTILITIES PROJECTED SCHEDULE	TOTAL REMAINING FUNDS NEEDED FOR UTILITIES	CONSTRUCTION PROJECTED SCHEDULE	TOTAL REMAINING FUNDS NEEDED FOR CONSTRUCTION	PROJECTED SCHEDULE FOR OTHER ACTIVITIES	TOTAL REMAINING FUNDS FOR OTHER ACTIVITIES	TOTAL REMAINING FUNDS NEEDED	COMMENT
WILSON, LEE, ROWAN, BRUNSWICK, NEW HANOVER, PENDER, JOHNSTON, ALAMANCE, ROCKINGHAM, MCDOWELL, MONTGOMERY, EDGECOMBE, FRANKLIN, GRANVILLE, NASH, RANDOLPH, VANCE, WARREN	INTEGRATED MOBILITY DIVISION		THE PROJECT WILL EXPAND ON-DEMAND TRANSIT SERVICES FOR UP TO 11 RURAL COMMUNITIES ACROSS NORTH CAROLINA. THIS PROJECT WILL EMPLOY TWO PRIMARY ON-DEMAND SERVICE MODELS: SOFTWARE AS A SERVICE (SAAS) AND TURNKEY, ALSO REFERRED TO AS TRANSPORTATION AS A SERVICE (TAAS).	Public Transportatio (Transit)	n Capital (Non-STI)	3, 4, 5, 7, 8, 9,	Wilmington Urban Area MPO, Upper Coastal Plain RPO, Piedmont Triad RPO, Greensboro Urban Area MPO, Winston-Salem Urban Area MPO, Kerr-Tar RPO, Foothills RPO	TC-0031	Public Transit	L, RTAP, S							2024	\$25,000	\$25,000	
DURHAM	GOTRIANGLE	GOTRIANGLE	ROUGEMONT PARK-AND-RIDE. PROFESSIONAL SERVICES AND PROPERTY ACQUISITION.	Public Transportatio (Transit)	n Capital (Non-STI)	5	Durham-Chapel Hill-Carrboro MPO	TD-5273	Exempt	BGDA, L					2023	\$177,000			\$177,000	IN PROGRESS BY TRIANGLE TRANSIT
WAKE	GO TRIANGLE	GO TRIANGLE	EXPAND EXISTING GARAGE FACILITY IN MORRISVILLE.	Public Transportatio (Transit)	n Capital (Non-STI)	5	Capital Area MPO	TD-5285	Region C											IN PROGRESS
WAKE	GO TRIANGLE	GO TRIANGLE	PARK AND RIDE LOT AT SR 1774 (DISTRICT DRIVE). ADD SPACES, IMPROVE LIGHTING AND CONSTRUCT SHELTERS.	Public Transportatio (Transit)	n Capital (Non-STI)	5	Capital Area MPO	TD-5287	Region C											IN PROGRESS
WAKE	GO RALEIGH	GO RALEIGH	INTERSECTION OF SR 2298 (EDENTON STREET) AND NORTH SALISBURY STREET IN RALEIGH. CONSTRUCT BUS STOP SHELTER.	Public Transportatio (Transit)	n Capital (Non-STI)	5	Capital Area MPO	TD-5293	Region C											UNDER CONSTRUCTION BY GO TRIANGLE
DURHAM	GO TRIANGLE	GO TRIANGLE	NC 98 (HOLLOWAY STREET) TRANSIT CORRIDOR. CONSTRUCT ACCESS AND BUS STOP IMPROVEMENTS.	Public Transportatio (Transit)	n Capital (Non-STI)	5	Durham-Chapel Hill-Carrboro MPO	TD-5294	Region C											UNDER CONSTRUCTION BY GO TRIANGLE
WAKE	GORALEIGH	GORALEIGH	BUS STOP IMPROVEMENTS	Public Transportatio (Transit)	n Capital (Non-STI)	5	Capital Area MPO	TD-5304	Public Transit	L							2022	\$3,273,000	\$3,273,000	
WAKE	CARY TRANSIT/C-TRAN	CARY TRANSIT/C- TRAN	DOWNTOWN CARY MULTI-MODAL FACILITY.	Public Transportatio (Transit)	n Capital (Non-STI)	5	Capital Area MPO	TD-5305	Public Transit	L					2022	\$44,200,000			\$44,200,000	
WAKE	GORALEIGH	GORALEIGH	CONSTRUCT GORALEIGH COORDINATED ADA FACILITY.	Public Transportatio (Transit)	n Capital (Non-STI)	5	Capital Area MPO	TD-5308	Public Transit	L	2022	\$2,750,000			2023	\$13,800,000	2022	\$4,000,000	\$20,550,000	
WAKE	GOTRIANGLE	GOTRIANGLE	EXISTING PARK AND RIDE IMPROVEMENTS	Public Transportatio (Transit)	n Capital (Non-STI)	5	Capital Area MPO	TD-5314	Public Transit	L							2022	\$1,105,000	\$1,105,000	
WAKE	GOTRIANGLE	GOTRIANGLE	BUILD NEW PARK AND RIDE AT HILLSBOROUGH ST AND I- 440 IN RALEIGH.	Public Transportatio (Transit)	n Capital (Non-STI)	5	Capital Area MPO	TD-5315	Public Transit	L					2023	\$5,200,000	2022	\$2,220,000	\$7,420,000	
WAKE	GOTRIANGLE	GOTRIANGLE	BUILD NEW PARK AND RIDE AT CREEDMOOR AND I-540 OR AT FALLS OF NEUSE AND I-540 IN RALEIGH.	Public Transportatio (Transit)	n Capital (Non-STI)	5	Capital Area MPO	TD-5316	Public Transit	L					2024	\$1,500,000	2023	\$1,100,000	\$2,600,000	
WAKE	GORALEIGH	GORALEIGH	GORALEIGH CONSTRUCTION OF PARK AND RIDE IN ROLESVILLE.	Public Transportatio (Transit)	n Capital (Non-STI)	5	Capital Area MPO	TD-5317	Public Transit	L					2021	\$55,000			\$55,000	
WAKE	GORALEIGH	GORALEIGH	CONSTRUCT NEW TRANSIT CENTER AT MIDTOWN AREA OF RALEIGH	Public Transportatio (Transit)	n Capital (Non-STI)	5	Capital Area MPO	TD-5318	Public Transit	L	2024	\$2,249,000			2025	\$2,989,000	2024	\$547,000	\$5,785,000	
WAKE	GORALEIGH	GORALEIGH	GORALEIGH TRANSIT CENTER UPDATES AT CRABTREE VALLEY MALL	Public Transportatio (Transit)	n Capital (Non-STI)	5	Capital Area MPO	TD-5319	Public Transit	L					2022	\$324,000			\$324,000	
WAKE	GORALEIGH	GORALEIGH	GORALEIGH TRANSIT CENTER UPDATES AT TRIANGLE TOWNE CENTER	Public Transportatio (Transit)	n Capital (Non-STI)	5	Capital Area MPO	TD-5320	Public Transit	L					2022	\$324,000			\$324,000	
WAKE, DURHAM, ORANGE	GOTRIANGLE	GOTRIANGLE	FIXED GUIDEWAY - LIGHT RAIL SERVICE- CARY/RALEIGH	Public Transportatio (Transit)	n Capital (Non-STI)	5, 7	Capital Area MPO	TE-4903A	Public Transit	FED					2020	\$1,500,000,000			\$1,500,000,000	
WAKE	GOTRIANGLE	GOTRIANGLE	FIXED GUIDEWAY - COMMUTER RAIL SERVICE- DURHAM/RALEIGH	Public Transportatio (Transit)	n Capital (Non-STI)	5	Capital Area MPO	TE-4903B	Public Transit	FED					2020	\$222,000			\$222,000	
WAKE	GO RALEIGH	GO RALEIGH	PROJECT DEVELOPMENT AND FINAL DESIGN OF BUS RAPID TRANSIT IN WAKE TRANSIT WESTERN CORRIDOR (DOWNTOWN RALEIGH TO DOWNTOWN CARY).	Public Transportatio (Transit)	n Capital (Non-STI)	5	Capital Area MPO	TL-0006	Public Transit	L					2022	\$45,168,000	2022	\$1,500,000	\$46,668,000	
WAKE	GORALEIGH	GORALEIGH	PROJECT DEVELOPMENT AND FINAL DESIGN OF BUS RAPID TRANSIT IN WAKE TRANSIT SOUTHERN CORRIDOR (DOWNTOWN RALEIGH TO DOWNTOWN GARNER)	Public Transportatio (Transit)	n Capital (Non-STI)	5	Capital Area MPO	TL-0013	Public Transit	L					2022	\$27,777,000	2022	\$1,500,000	\$29,277,000	
WAKE	GOCARY	GOCARY	SEVERAL SIDEWALK IMPROVEMENT PROJECTS FROM (1) NORWELL BLVD BETWEEN BUXLEY BLUFF LN TO WESTON PKWAY (2) NORTHSIDE OF NOTTINGHAM DR FROM DONALDSON DR TO BUCK JONES ROAD AND (3) N. HARRISON AVE CONNECTING A BUS STOP AT W. JOHNSON ST TO ACADEMY ST.	Public Transportatio (Transit)	n Capital (Non-STI)	5	Capital Area MPO	TL-0019	Exempt	CMAQ, L	2022	\$167,000			2022	\$1,144,000	2022	\$51,000	\$1,362,000	
WAKE	GORALEIGH	GORALEIGH	BUILD PARK AND RIDE FACILITY AT GORMAN STREET AT I- 40 IN RALEIGH	Public Transportatio (Transit)	n Capital (Non-STI)	5	Capital Area MPO	TL-0023	Public Transit	L					2027	\$1,614,000	2025	\$1,432,000	\$3,046,000	
WAKE	GORALEIGH	GORALEIGH	EXPANSION OF OPERATIONS AND MAINTENANCE FACILITY (I.E. ADMINISTRATIVE OFFICE EXPANSION AND BUS GARAGE)	Public Transportatio (Transit)	n Capital (Non-STI)	5	Capital Area MPO	TM-0039	Public Transit	5307, L					2022	\$2,000,000			\$2,000,000	

		_	BASIC PROJECT INFORMATION	N .									FISC	CAL YEAR PROJECT PH	ASE SCHEDULED TO	TART				
COUNTY(S)	ROUTE/CITY	RESPONSIBLE AGENCY	DESCRIPTION	LENGTH MODE (MILES)	FUNDING PROGRAM	DIVISION(S)	MPOs/RPOs	PROJECT ID	STI CATEGORY FUNDED	FUNDING SOURCE (SEE FUNDING SOURCES TAB FOR MORE INFO)	RIGHT-OF-WAY PROJECTED SCHEDULE	TOTAL REMAINING FUNDS NEEDED FOR RIGHT-OF-WAY	UTILITIES PROJECTED SCHEDULE	TOTAL REMAINING FUNDS NEEDED FOR UTILITIES	CONSTRUCTION PROJECTED SCHEDULE	TOTAL REMAINING FUNDS NEEDED FOR CONSTRUCTION	PROJECTED SCHEDULE FOR OTHER ACTIVITIES		TOTAL REMAINING FUNDS NEEDED	COMMENT
DURHAM	GODURHAM	GODURHAM	PLANNING ASSISTANCE - 5303	Public Transportation (Transit)	Capital (Non-STI)	5	Durham-Chapel Hill-Carrboro MPO	TP-5108	Public Transit	5303, L, S							2020	\$560,000	\$560,000	FUNDS AUTHORIZED IN PROGRESS
DURHAM	GODURHAM	GODURHAM	PLANNING ASSISTANCE - 5307	Public Transportation (Transit)	Capital (Non-STI)	5	Durham-Chapel Hill-Carrboro MPO	TP-5109	Public Transit	5307, L, S							2020	\$1,920,000	\$1,920,000	FUNDS AUTHORIZED IN PROGRESS
WAKE	GO RALEIGH	GO RALEIGH	CONSTRUCT BUS RAPID TRANSIT ON NEW BERN CORRIDOR.	Public Transportation (Transit)	Capital (Non-STI)	5	Capital Area MPO	TP-5160	Public Transit											
WAKE	VARIOUS	GO RALEIGH	BUS RAPID TRANSIT NEW BERN CORRIDOR	Public 3.54 Transportation (Transit)	Capital (Non-STI)	5	Capital Area MPO	TP-5160A	Division 5	5309, ARP, FUZ, L	2021	\$3,086,000			2021	\$68,507,000	2020	\$20,841,000	\$92,434,000	
WAKE	VARIOUS	GO RALEIGH	BUS RAPID TRANSIT NEW BERN CORRIDOR, BETTERMEN FUNDING	3.54 Transportation (Transit)	Capital (Non-STI)	5	Capital Area MPO	TP-5160B	Division 5	L					2023	\$814,000			\$814,000	
WAKE	GORALEIGH	GORALEIGH	5310 CAPITAL AND ADMIN	Public Transportation (Transit)	Capital (Non-STI)	5	Capital Area MPO	TQ-9037	Public Transit	5310, L							2021	\$938,000	\$938,000	FUNDS AUTHORIZED IN PROGRESS
WAKE	CAPITAL AREA TRANSIT	CAPITAL AREA TRANSIT	SAFETY & SECURITY - MIN. 1% SET ASIDE	Public Transportation (Transit)	Capital (Non-STI)	5	Capital Area MPO	TS-5104	Public Transit	5307, L							2021	\$542,000	\$542,000	FUNDS AUTHORIZED IN PROGRESS
DURHAM	GODURHAM	GODURHAM	SAFETY & SECURITY - MIN. 1% SET ASIDE	Public Transportation (Transit)	Capital (Non-STI)	5	Durham-Chapel Hill-Carrboro MPO	TS-5108	Public Transit	5307, L							2020	\$172,000	\$172,000	FUNDS AUTHORIZED IN PROGRESS
DURHAM, ORANGE	GOTRIANGLE	GOTRIANGLE	SAFETY & SECURITY - MIN. 1% SET ASIDE	Public Transportation (Transit)	Capital (Non-STI)	5, 7	Durham-Chapel Hill-Carrboro MPO	TS-5119	Public Transit	5307, L							2020	\$76,000	\$76,000	FUNDS AUTHORIZED IN PROGRESS
WAKE	GO RALEIGH TRANSIT	GO RALEIGH TRANSIT	DESIGN, RIGHT OF WAY, AND CONSTRUCTION OF UP TO 100 NEW BUS STOP SITES IN THE CITY OF RALEIGH. SITE: WILL BE BUILT FOR ADA ACCESSIBILITY AS WELL AS PASSENGER AMENITIES WHEN APPROPRIATE. PHASE PE	Public Transportation (Transit)	Locally Selected	5	Capital Area MPO	TD-5309	Division 5	BGDA, L							2020	\$752,000	\$752,000	
WAKE	GO RALEIGH TRANSIT	GO RALEIGH TRANSIT	DESIGN, RIGHT OF WAY, AND CONSTRUCTION OF UP TO 100 NEW BUS STOPS IN THE CITY OF RALEIGH. SITES WIL BE BUILT FOR ADA ACCESSIBILITY AS WELL AS PASSENGE AMENITIES WHEN APPROPRIATE. PHASE ROW		Locally Selected	5	Capital Area MPO	TD-5309A	Division 5	BGDA, L	2020	\$250,000							\$250,000	
WAKE	GO RALEIGH TRANSIT	GO RALEIGH TRANSIT	DESIGN, RIGHT OF WAY, AND CONSTRUCTION OF UP TO 100 NEW BUS STOP SIGHTS IN THE CITY OF RALEIGH. SITES WILL BE BUILT FOR ADA ACCESSIBILITY AS WELL AS PASSENGER AMENITIES WHEN APPROPRIATE. PHASE CON	Public Transportation (Transit)	Locally Selected	5	Capital Area MPO	TD-5309B	Division 5	BGDA, L					2020	\$1,500,000			\$1,500,000	
DURHAM	GO TRIANGLE	GO TRIANGLE	SAFETY AND SECURITY - CAMERAS.	Public Transportation (Transit)	Locally Selected	5	Durham-Chapel Hill-Carrboro MPO	TG-5235	Division 5	BGDA, L										IN PROGRESS
WAKE	GOTRIANGLE	GOTRIANGLE	PURCHASE AND INSTALL SIGNAGE AT DESIGNATED LOCATIONS ALONG 1-540 AND 1-40 FOR BUS ON SHOULDER SYSTEM. (BOSS) UTILIZE EASTBOUND SHOULDER OF 1-540 BETWEEN NC-147 AND CAPITAL BLUD AND EASTBOUND ON 1-40 BETWEEN WADE AVENUAND S SAUNDERS STREET.	Public Transportation (Transit)	Locally Selected	5	Capital Area MPO	TG-6814	Exempt	BGDA, L							2021	\$454,000	\$454,000	
WAKE	GOTRIANGLE	GOTRIANGLE	DESIGN, PURCHASE, AND INSTALL NEW AMENITIES AT 1: BUS STOP LOCATIONS ALONG ROUTES IN WAKE COUNTY,UPGRADES INCLUDE SHELTERS, BENCH, PAD, O SOME COMBINATIONS	Transportation	Locally Selected	5	Capital Area MPO	TG-6815	Division 5	BGDA, L							2021	\$907,000	\$907,000	
WAKE	GORALEIGH	GORALEIGH	DEVELOPED ENHANCED TRANSFER POINTS THROUGHOL GO RALEIGH SYSTEM IN LOCATION WITH HIGH RIDERSHI (75 + BOARDINGS PER DAY)		Locally Selected	5	Capital Area MPO	TG-6816	Division 5	BGDA, L							2021	\$1,185,000	\$1,185,000	
WAKE	GOTRIANGLE	GOTRIANGLE	CONSTRUCT DOWNTOWN APEX TRANSFER POINTS.	Public Transportation (Transit)	Locally Selected	5	Capital Area MPO	TL-0011	Public Transit	BGDA, L	2022	\$18,000			2022	\$252,000	2022	\$64,000	\$334,000	
WAKE	GORALEIGH	GORALEIGH	RALEIGH UNION STATION BUS FACILITY INTER- CITY/COMMUTER RAIL PARK AND RIDE	Public Transportation (Transit)	Locally Selected	5	Capital Area MPO	TL-0020	Public Transit	CMAQ, L					2022	\$5,625,000			\$5,625,000	
WAKE	GOTRIANGLE	GOTRIANGLE	ADD A WAITING PAD AND LANDING PAD AT 5 STOPS ON THE 305. TRASH CAN PADS MAY BE INCLUDED AS WARRANTED.	Public Transportation (Transit)	Locally Selected	5	Capital Area MPO	TL-0046	Division 5	BGDA, L	2024	\$15,000			2024	\$250,000	2024	\$60,000	\$325,000	
DURHAM	GOTRIANGLE	GOTRIANGLE	THIS TRANSIT PROJECT WILL IMPROVE 13 STOPS ON THE GOTRIANGLE 805 CORRIDOR ON WOODCROFT PARKWA' PLUS TWO STOPS ON NC 54. 12 STOPS WILL ADD ADA-COMPLIANT LANDING PADS AND CONTINUOUS PEDESTRIAN CONNECTIVITY TO THE EXISTING SIDEWALK/SIDEPATH NETORK FROM EACH STOP WHERE NEEDED. STOP 1208 MEETS BOARDING WARRANTS FOR SEATING AND WILL ALSO INCLUDE SEATING.	Public Transportation (Transit)	Locally Selected	5	Durham-Chapel Hill-Carrboro MPO	TL-0052	Public Transit	BGDA, L					2024	\$167,000			\$167,000	
WAKE	GOTRIANGLE	GOTRIANGLE	ADD A LANDING PAD AT 24 STOPS BETWEEN EXISTING SIDEWALK AND BACK OF CURB. TRASH CAN PADS MAY B INCLUDED AS WARRANTED. ROUTE 305.	Public Transportation (Transit)	Locally Selected	5	Capital Area MPO	TL-0053	Division 5	BGDA, L					2024	\$240,000	2024	\$100,000	\$340,000	
WAKE	GOAPEX	GOAPEX	CONSTRUCT IMPROVEMENTS AT 41 PROPOSED BUS STOPS TO SERVE THE FIRST LOCAL BUS ROUTE IN THE TOWN OF APEX CALLED APEX ROUTE 1	Public Transportation (Transit)	Locally Selected	5	Capital Area MPO	TM-0026	Division 5	BGDA, L							2021	\$610,000	\$610,000	
WAKE	GORALEIGH	GORALEIGH	GORALEIGH ACCESS/ADA PARATRANSIT FACILITY	Public Transportation (Transit)	Miscellaneous/Other	5	Capital Area MPO	TO-0002	Public Transit	5307, L							2021	\$1,368,000	\$1,368,000	

			BASIC PROJECT INFORMATION										FISC	AL YEAR PROJECT PH	ASE SCHEDULED TO S	TART				
COUNTY(S)	ROUTE/CITY	RESPONSIBLE AGENCY		LENGTH MODE	FUNDING PROGRAM	DIVISION(S)	MPOs/RPOs	PROJECT ID	STI CATEGORY FUNDED	FUNDING SOURCE (SEE FUNDING SOURCES TAB FOR MORE INFO)	RIGHT-OF-WAY PROJECTED SCHEDULE	TOTAL REMAINING FUNDS NEEDED FOR RIGHT-OF-WAY	UTILITIES PROJECTED SCHEDULE	TOTAL REMAINING FUNDS NEEDED FOR UTILITIES	CONSTRUCTION PROJECTED SCHEDULE	TOTAL REMAINING FUNDS NEEDED FOR CONSTRUCTION	PROJECTED SCHEDULE FOR OTHER ACTIVITIES	TOTAL REMAINING FUNDS FOR OTHER ACTIVITIES	TOTAL REMAINING FUNDS NEEDED	COMMENT
WAKE	CAPITAL AREA TRANSIT	CAPITAL AREA TRANSIT	OPERATING ASSISTANCE	Public Transportation (Transit)	Miscellaneous/Other	5	Capital Area MPO	TO-5128	Public Transit	5307, L, SMAP							2021	\$152,980,000	\$152,980,000	FUNDS AUTHORIZED IN PROGRESS
WAKE	CARY TRANSIT/C-TRAN	CARY TRANSIT/C- TRAN	OPERATING ASSISTANCE	Public Transportation (Transit)	Miscellaneous/Other	5	Capital Area MPO	TO-5129	Public Transit	5307, L, SMAP							2021	\$19,401,000	\$19,401,000	FUNDS AUTHORIZED IN PROGRESS
DURHAM	GODURHAM	GODURHAM	OPERATING ASSISTANCE	Public Transportation (Transit)	Miscellaneous/Other	5	Durham-Chapel Hill-Carrboro MPO	TO-5130	Public Transit	SMAP							2020	\$11,224,000	\$11,224,000	FUNDS AUTHORIZED IN PROGRESS
WAKE	GOTRIANGLE	GOTRIANGLE	OPERATING ASSISTANCE	Public Transportation (Transit)	Miscellaneous/Other	5	Capital Area MPO	TO-5131	Public Transit	L, SMAP							2021	\$37,855,000	\$37,855,000	FUNDS AUTHORIZED IN PROGRESS
FRANKLIN, GRANVILLE, VANCE, WARREN	KERR AREA TRANSPORTATION	KERR AREA TRANSPORTATION	OPERATING ASSISTANCE	Public Transportation (Transit)	Miscellaneous/Other	5	Kerr-Tar RPO	TO-6103	Public Transit	5311, L							2020	\$480,000	\$480,000	FUNDS AUTHORIZED IN PROGRESS
WAKE	GORALEIGH	GORALEIGH	TOWN OF WAKE FOREST REVERSE CIRCULATOR OPERATING ASSISTANCE	Public Transportation (Transit)	Miscellaneous/Other	5	Capital Area MPO	TO-6168	Public Transit	L							2021	\$2,283,000	\$2,283,000	
WAKE	GORALEIGH	GORALEIGH	GORALEIGH ADA PARATRANSIT SERVICE.	Public Transportation (Transit)	Operations and Maintenance	5	Capital Area MPO	TG-4729B	Public Transit	5307, L							2021	\$5,000,000	\$5,000,000	
DURHAM	GODURHAM	GODURHAM	PREVENTIVE MAINTENANCE	Public Transportation (Transit)	Operations and Maintenance	5	Durham-Chapel Hill-Carrboro MPO	TG-4738A	Public Transit	5307, L							2023	\$22,500,000	\$22,500,000	FUNDS AUTHORIZED IN PROGRESS
WAKE	GORALEIGH	GORALEIGH	ADA PARATRANSIT SERVICE	Public Transportation (Transit)	Operations and Maintenance	5	Capital Area MPO	TG-4792B	Public Transit	5307, L							2021	\$10,000,000	\$10,000,000	FUNDS AUTHORIZED IN PROGRESS
WAKE	CARY TRANSIT/C-TRAN	CARY TRANSIT/C- TRAN	ROUTINE CAPITAL - COST OF CONTRACTING	Public Transportation (Transit)	Operations and Maintenance	5	Capital Area MPO	TG-4935A	Public Transit	5307, 5309, 5339, L							2023	\$17,955,000	\$17,955,000	FUNDS AUTHORIZED IN PROGRESS
BEAUFORT, PASQUOTANK, PITT, WILSON, BERTIE, CHOWAN, EDGECOMBE, FRANKLIN, MARTIN, NASH, PERQUIMANS, WAKE	GREYHOUND LINES	GREYHOUND LINES	INTERCITY BUS FROM RALEIGH TO NORFOLK, VA VIA ELIZABETH CITY ALONG US 64, US 301, US 264, AND US 17 WITH STOPS AT RALEIGH, ROCKY MOUNT, WILSON, GREENVILLE, WASHINGTON, WILLIAMSTON, EDENTON, AND ELIZABETH CITY	Public Transportation (Transit)	Operations and Maintenance	1, 2, 4, 5		TI-6104	Public Transit	5311, L							2020	\$9,248,000	\$9,248,000	FUNDS AUTHORIZED IN PROGRESS
DURHAM	DURHAM COUNTY ACCESS	DURHAM COUNTY ACCESS	ADMINISTRATION	Public Transportation (Transit)	Operations and Maintenance	5	Durham-Chapel Hill-Carrboro MPO	TK-6126	Public Transit	5311, L, S							2020	\$252,000	\$252,000	FUNDS AUTHORIZED IN PROGRESS
FRANKLIN, GRANVILLE, VANCE, WARREN	KERR AREA TRANSPORTATION	KERR AREA TRANSPORTATION	ADMINISTRATION	Public Transportation (Transit)	Operations and Maintenance	5	Kerr-Tar RPO	TK-6139	Public Transit	5311, L, S							2020	\$2,048,000	\$2,048,000	FUNDS AUTHORIZED IN PROGRESS
PERSON	PERSON COUNTY	PERSON COUNTY	ADMINISTRATION	Public Transportation (Transit)	Operations and Maintenance	5	Kerr-Tar RPO	TK-6153	Public Transit	5311, L, S							2020	\$664,000	\$664,000	FUNDS AUTHORIZED IN PROGRESS
WAKE	WAKE COORDINATED TRANSPORTATION SERVICE	WAKE COORDINATED TRANSPORTATION SERVICE	ADMINISTRATION	Public Transportation (Transit)	Operations and Maintenance	5	Capital Area MPO	TK-6170	Public Transit	5311, L, S							2020	\$1,580,000	\$1,580,000	FUNDS AUTHORIZED IN PROGRESS
WAKE	GOTRIANGLE	GOTRIANGLE	OPERATING ASSISTANCE FOR TOWN OF MORRISVILLE NODE BASED SMART SHUTTLE.	Public Transportation (Transit)	Operations and Maintenance	5	Capital Area MPO	TM-0035	Public Transit	L							2021	\$3,621,000	\$3,621,000	
DURHAM	GODURHAM	GODURHAM	ACQUISITION OF SIX (6) ELECTRIC TRANSIT BUSES.	Public Transportation (Transit)	Operations and Maintenance	5	Durham-Chapel Hill-Carrboro MPO	TM-0043	Public Transit	CMAQ, L							2023	\$1,729,000	\$1,729,000	
DURHAM, ORANGE	GODURHAM	GODURHAM	OPERATING ASSISTANCE - NEW FREEDOM - URBAN	Public Transportation (Transit)	Operations and Maintenance	5, 7	Durham-Chapel Hill-Carrboro MPO	TN-5102	Public Transit	5317, L							2020	\$504,000	\$504,000	FUNDS AUTHORIZED IN PROGRESS
	WAKE COORDINATED TRANSIT SERVICE		WAKE COORDINATED TRANSIT SERVICES OPERATING ASSISTANCE.	Public Transportation (Transit)	Operations and Maintenance	5	Capital Area MPO	TN-6116	Public Transit	L							2021	\$4,070,000	\$4,070,000	
WAKE	CAPITAL AREA TRANSIT	CAPITAL AREA TRANSIT	5310 OPERATING	Public Transportation (Transit)	Operations and Maintenance	5	Capital Area MPO	TQ-6953	Public Transit	5310, L							2021	\$1,200,000	\$1,200,000	FUNDS AUTHORIZED IN PROGRESS
WAKE	CAPITAL AREA TRANSIT	CAPITAL AREA TRANSIT	5310 ADMIN.	Public Transportation (Transit)	Operations and Maintenance	5	Capital Area MPO	TQ-7006	Public Transit	5310							2020	\$65,000	\$65,000	
WAKE	CAPITAL AREA TRANSIT	CAPITAL AREA TRANSIT	5310 ADMINISTRATION	Public Transportation (Transit)	Operations and Maintenance	5	Capital Area MPO	TQ9037	Public Transit	5310							2020	\$65,000	\$65,000	FUNDS AUTHORIZED IN PROGRESS
WAKE	GORALEIGH	GORALEIGH	PROJECT DEVELOPMENT AND FINAL DESIGN ON BUS RAPID TRANSIT IN WAKE TRANSIT PLAN NORTHERN CORRIDOR.	Public Transportation (Transit)	Planning	5	Capital Area MPO	TL-0007	Public Transit	L							2020	\$5,540,000	\$5,540,000	
WAKE	GOTRIANGLE	GOTRIANGLE	EARLY PROJECT DEVELOPMENT ACTIVITIES FOR COMMUTER RAIL FROM GARNER TO WESTERN DURHAM	Public Transportation (Transit)	Planning	5	Capital Area MPO	TL-0008	Public Transit	L							2021	\$9,200,000	\$9,200,000	
DURHAM, ORANGE	GOTRIANGLE	GOTRIANGLE	PLANNING ASSISTANCE	Public Transportation (Transit)	Planning	5, 7	Durham-Chapel Hill-Carrboro MPO	TP-4732A	Public Transit	5307, L, S							2020	\$2,952,000	\$2,952,000	FUNDS AUTHORIZED IN PROGRESS
WAKE	GOTRIANGLE	GOTRIANGLE	PLANNING ASSISTANCE	Public Transportation (Transit)	Planning	5	Capital Area MPO	TP-4732B	Public Transit	5307, L, S							2020	\$2,952,000	\$2,952,000	FUNDS AUTHORIZED IN PROGRESS
WAKE	CAPITAL AREA TRANSIT	CAPITAL AREA TRANSIT	PLANNING ASSISTANCE - 5303	Public Transportation (Transit)	Planning	5	Capital Area MPO	TP-5100A	Public Transit	5303, L, S							2020	\$1,872,000	\$1,872,000	FUNDS AUTHORIZED IN PROGRESS

			BASIC PROJECT INFORMATION										FIS	CAL YEAR PROJECT PH	ASE SCHEDULED TO S	START				
COUNTY(S)	ROUTE/CITY	RESPONSIBLE AGENCY	DESCRIPTION	LENGTH MODE (MILES)	FUNDING PROGRAM	DIVISION(S)	MPOs/RPOs	PROJECT ID	STI CATEGORY FUNDED	FUNDING SOURCE (SEE FUNDING SOURCES TAB FOR MORE INFO)	RIGHT-OF-WAY PROJECTED SCHEDULE	TOTAL REMAINING FUNDS NEEDED FOR RIGHT-OF-WAY	UTILITIES PROJECTED SCHEDULE	TOTAL REMAINING FUNDS NEEDED FOR UTILITIES	CONSTRUCTION PROJECTED SCHEDULE	TOTAL REMAINING FUNDS NEEDED FOR CONSTRUCTION	PROJECTED SCHEDULE FOR OTHER ACTIVITIES	TOTAL REMAINING FUNDS FOR OTHER ACTIVITIES	TOTAL REMAINING FUNDS NEEDED	COMMENT
WAKE	GORALEIGH	GORALEIGH	PLANNING ASSISTANCE - 5307	Public Transportation (Transit)	Planning	5	Capital Area MPO	TP-5100B	Public Transit	5307, L, S							2021	\$3,826,000	\$3,826,000	FUNDS AUTHORIZED IN PROGRESS
WAKE	CARY TRANSIT/C-TRAN	CARY TRANSIT/C- TRAN	PLANNING ASSISTANCE	Public Transportation (Transit)	Planning	5	Capital Area MPO	TP-5112	Public Transit	5307, 5311, L, S							2020	\$1,836,000	\$1,836,000	FUNDS AUTHORIZED IN PROGRESS
WAKE, LEE, VANCE	CSX S-LINE	CSX S-LINE	SANFORD TO HENDERSON. TRANSIT-ORIENTED- DEVELOPMENT PLANNING.	Public Transportation (Transit)	Planning	5, 8	Capital Area MPO, Kerr-Tar RPO, Central Pines RPO	TU-0004	Public Transit	FED, L, S							2021	\$1,505,000		"FED" FUNDING REFLECTS FEDERAL TRANSIT ADMINISTRATION (FTA) TRANSIT-ORIENTED- DEVELOPMENT (TOD) GRANT FUNDS
WAKE	GOTRIANGLE	GOTRIANGLE	GOTRIANGLE WAKE COUNTY BUS PLAN UPDATE.	Public Transportation (Transit)	Planning	5	Capital Area MPO	TU-0006	Public Transit	CMAQ, L							2021	\$740,000	\$740,000	
WAKE	GORALEIGH	GORALEIGH	MAJOR INVESTMENT STUDY/ALTERNATIVES ANALYSIS FOR BUS RAPID TRANSIT EXTENSION TO RESEARCH TRIANGLE PARK AND CLAYTON.	Public Transportation (Transit)	Planning	5	Capital Area MPO	TU-0007	Public Transit	L							2021	\$430,000	\$430,000	
DURHAM	GODURHAM	GODURHAM	GODURHAM IS PLANNING IMPROVEMENTS TO DURHAM STATION TO EXPAND EQUITABLE ACCESS TO TRANSIT, IMPROVE STATION AMENITIES, AND INCREASE CONNECTIONS TO EMPLOYMENT, HEALTHCARE AND EDUCATION OPPORTUNITIES AND CONSTRUCT 8 BUS BAYS, REDESIGNED BUS LANES, AND PLACE NEW PAVEMENT.		Planning	5	Durham-Chapel Hill-Carrboro MPO	TU-0013	Public Transit	5339(b), L							2023	\$13,500,000	\$13,500,000	
FRANKLIN, LEE, VANCE, WARREN, WAKE	INTEGRATED MOBILITY DIVISION	LINK TRANSIT	THIS PLANNING PROJECT WILL FUND THE PLANNING OF MOBILITY HUBS IN SEVEN COMMUNITIES ALONG THE S-LINE PASSENGER RAIL CORRIDOR. PARTICIPATING COMMUNITIES INCLUDE SANFORD, APEX, WAKE FOREST, YOUNGSVILLE, HENDERSON, FRANLINTON, AND NORLINA. PLANNING ACTIVITIES INCLUDE FEASIBILLITY AND SITE ASSESSMENTS FOR ALL PARTNER COMMUNITIES, AND NATIONAL ENVIRONMENT POLICY ACT (NEPA) COMPLIANCE AND PRELIMINARY ENGINEERING FOR THREE COMMUNITIES.	Public Transportation (Transit)	Planning	5, 8	STATEWIDE PROJECT	TU-0016	Public Transit	5307, DP, L							2023	\$5,170,000	\$5,170,000	DP FUNDING REPRESENTS RAISE GRANT FUNDS
WAKE	GORALEIGH	GORALEIGH	FIXED ROUTE PREVENTATIVE MAINTENANCE	Public Transportation (Transit)	Routine Capital and Preventive Maintenance	5	Capital Area MPO	TG-0013	Public Transit	5307, L							2021	\$9,600,000	\$9,600,000	
WAKE	GORALEIGH	GORALEIGH	GORALEIGH CAPITAL PROJECTS.	Public Transportation (Transit)	Routine Capital and Preventive Maintenance	5	Capital Area MPO	TG-0015	Public Transit	5307							2021	\$4,401,000	\$4,401,000	
DURHAM	GODURHAM	GODURHAM	ROUTINE CAPITAL - BUS STOP SHELTERS, BENCHES, SHOP EQUIPMENT, SPARE PARTS, ENGINES, SERVICE VEHICLES, ETC.		Routine Capital and Preventive Maintenance	5	Durham-Chapel Hill-Carrboro MPO	TG-4738	Public Transit	5307, 5339, CMAQ, L							2023	\$5,594,000	\$5,594,000	FUNDS AUTHORIZED IN PROGRESS
WAKE	CARY TRANSIT/C-TRAN	CARY TRANSIT/C- TRAN	PREVENTIVE MAINTENANCE, BUS FACILITIES, SUPPORT EQUIPMENT, AND SOFTWARE	Public Transportation (Transit)	Routine Capital and Preventive Maintenance	5	Capital Area MPO	TG-4806	Public Transit	5307, 5339, L							2020	\$615,000	\$615,000	FUNDS AUTHORIZED IN PROGRESS
WAKE, DURHAM, ORANGE	GOTRIANGLE	GOTRIANGLE	ROUTINE CAPITAL - BUS STOP SHELTERS, BENCHES, SHOP EQUIPMENT, SPARE PARTS, ENGINES, FAREBOX, SERVICE VEHICLES, ETC INCLUDES ADA, PM AND SERVICE VEHICLE	Transportation	Routine Capital and Preventive Maintenance	5, 7	Capital Area MPO, Durham-Chapel Hill-Carrboro MPO	TG-4821B	Public Transit	5307, L							2020	\$7,876,000	\$7,876,000	FUNDS AUTHORIZED IN PROGRESS
DURHAM	GO TRIANGLE	GO TRIANGLE	ESTABLISH NEIGHBORHOOD TRANSIT CENTERS IN DURHAM.	Public Transportation (Transit)	Routine Capital and Preventive Maintenance	5	Durham-Chapel Hill-Carrboro MPO	TG-5255	Region C											IN PROGRESS
DURHAM	VARIOUS	GODURHAM	NEIGHBORHOOD TRANSIT CENTER IN SOUTH DURHAM IN CONNECTION WITH SOUTHPOINT PARK-AND-RIDE FACILITY.	Public Transportation (Transit)	Routine Capital and Preventive Maintenance	5	Durham-Chapel Hill-Carrboro MPO	TG-5255B	Region C											
DURHAM	VARIOUS	GODURHAM	NEIGHBORHOOD TRANSIT CENTER IN SOUTHWEST DURHAM IN CONNECTION WITH PATTERSON PLACE T PARK-AND-RIDE FACILITY.	Public Transportation (Transit)	Routine Capital and Preventive Maintenance	5	Durham-Chapel Hill-Carrboro MPO	TG-5255E	Region C											
WAKE	GORALEIGH	GORALEIGH	CAPITAL COST OF CONTRACTING	Public Transportation (Transit)	Routine Capital and Preventive Maintenance	5	Capital Area MPO	TG-6791	Public Transit	5307, L							2021	\$5,000,000	\$5,000,000	
VANCE	KERR AREA TRANSPORTATION AUTHORITY	KERR AREA TRANSPORTATION AUTHORITY	PURCHASE ONE (1) EXPANSION VEHICLE.	Public Transportation (Transit)	STI (Prioritization)	5	Kerr-Tar RPO	TA-6711	Region C	FEDT, L, T							2020	\$56,000	\$56,000	
WAKE	GO RALEIGH TRANSIT	GO RALEIGH TRANSIT	US 64 BUSINESS (NEW HOPE ROAD) IN RALEIGH. CONSTRUCT TRANSFER FACILITY.	Public Transportation (Transit)	STI (Prioritization)	5	Capital Area MPO	TD-4912	Division 5											UNDER CONSTRUCTION BY GO RALEIGH
WAKE	CARY TRANSIT / C-TRAN	CARY TRANSIT / C- TRAN	CONSTRUCT BUS MAINTENANCE FACILITY AT TOWERVIEW COURT IN CARY.	Public Transportation (Transit)	STI (Prioritization)	5	Capital Area MPO	TD-5264B	Division 5	5339(b), DP, L, T					2023	\$74,442,000	2022	\$2,500,000	\$76,942,000	DP REPRESENTS THE FTA COMMUNITY PROJECT FUNDING PROGRAM GRANT 2023
WAKE	GO TRIANGLE	GO TRIANGLE	UNION STATION IN RALEIGH. CONSTRUCT BUS COMPONENT.	Public Transportation (Transit)	STI (Prioritization)	5	Capital Area MPO	TD-5269	Division 5	DP, O, T					2020	\$53,160,000			\$53,160,000	"O" FUNDING REFLECTS WAKE COUNTY TAX DISTRICT FUNDS AND GO TRIANGLE FUNDS; "DP" FUNDING REFLECTS "BUILDUIS DISCRETIONARY AWARD; "T" FUNDING REFLECTS REIMBURSEMENT TO CITY OF RALEIGH
WAKE	GO RALEIGH TRANSIT	GO RALEIGH TRANSIT	SOUTH WILMINGTON STREET AT PECAN ROAD IN RALEIGH. CONSTRUCT OFF-STREET TRANSFER FACILITY.	Public Transportation (Transit)	STI (Prioritization)	5	Capital Area MPO	TD-5272	Division 5											UNDER CONSTRUCTION BY GO RALEIGH
DURHAM	GO TRIANGLE	GO TRIANGLE	GOTRIANGLE TRANSIT CORRIDORS. IMPROVEMENT OF ROXBORO TRANSIT CORRIDOR FROM DEMFIELD STREET TO PETTIGREW STREET, DURHAM STATION ACCESS, STOP IMPROVEMENTS, AND BUS SHELTERS.	Public Transportation (Transit)	STI (Prioritization)	5	Durham-Chapel Hill-Carrboro MPO	TD-5286	Region C	5307, L, T					2021	\$1,590,000			\$1,590,000	
WAKE	VARIOUS	GO RALEIGH	TRIANGLE TOWN CENTER. CONSTRUCT TRANSIT CENTER AND PARK-AND-RIDE FACILITY.	Transportation	STI (Prioritization)	5	Capital Area MPO	TD-5307	Division 5	L, O, T	2027	\$1,500,000			2028	\$6,658,000			\$8,158,000	
WAKE	VARIOUS	GO RALEIGH			STI (Prioritization)	5	Capital Area MPO	TD-5307	Division 5	L, O, T	2027	\$1,500,000			2028	\$6,658,000			\$8,158,000	

May 2024 5-20

			BASIC PROJECT INFORMATION	l									FISC	CAL YEAR PROJECT PHA	SE SCHEDULED TO S	TART				
COUNTY(S)	ROUTE/CITY	RESPONSIBLE AGENCY	DESCRIPTION	LENGTH MODE	FUNDING PROGRAM	DIVISION(S)	MPOs/RPOs	PROJECT ID	STI CATEGORY FUNDED	FUNDING SOURCE (SEE FUNDING SOURCES TAB FOR MORE INFO)	RIGHT-OF-WAY PROJECTED SCHEDULE	TOTAL REMAINING FUNDS NEEDED FOR RIGHT-OF-WAY	UTILITIES PROJECTED SCHEDULE	TOTAL REMAINING FUNDS NEEDED FOR UTILITIES	CONSTRUCTION PROJECTED SCHEDULE	TOTAL REMAINING FUNDS NEEDED FOR CONSTRUCTION	PROJECTED SCHEDULE FOR OTHER ACTIVITIES	TOTAL REMAINING FUNDS FOR OTHER ACTIVITIES	TOTAL REMAINING FUNDS NEEDED	COMMENT
WAKE, JOHNSTON	VARIOUS	GO RALEIGH	BUS RAPID TRANSIT SERVICE, MORRISVILLE TO CLAYTON. CONSTRUCT INFRASTRUCTURE, PURCHASE VEHICLES, AND ESTABLISH SERVICE.	Public 33.93 Transportatio (Transit)	n STI (Prioritization)	4, 5	Capital Area MPO	TO-6166	Region A, C											
WAKE	VARIOUS	GO RALEIGH	BUS RAPID TRANSIT SERVICE, MORRISVILLE TO CARY. CONSTRUCT INFRASTRUCTURE, PURCHASE VEHICLES, AND ESTABLISH SERVICE.	Public 3.86 Transportatio (Transit)	n STI (Prioritization)	5	Capital Area MPO	TO-6166A	Region C	L, T	FUNDED FOR PRELIMINARY ENGINEERING ONLY	\$21,993,000	FUNDED FOR PRELIMINARY ENGINEERING ONLY	\$6,114,000	FUNDED FOR PRELIMINARY ENGINEERING ONLY	\$115,649,000	FUNDED FOR PRELIMINARY ENGINEERING ONLY	\$1,500,000	\$145,256,000	
WAKE	VARIOUS	GO RALEIGH	BUS RAPID TRANSIT SERVICE, CARY TO RALEIGH. CONSTRUCT INFRASTRUCTURE, PURCHASE VEHICLES, AND ESTABLISH SERVICE. BUS RAPID TRANSIT SERVICE, RALEIGH TO GARNER.	9.19 Public 9.19 Transportatio (Transit) Public	n STI (Prioritization)	5	Capital Area MPO	TO-6166B	Region C	L					2022	\$45,168,000	2022	\$1,500,000	\$46,668,000	
WAKE	VARIOUS	GO RALEIGH	CONSTRUCT INFRASTRUCTURE, PURCHASE VEHICLES, AND ESTABLISH SERVICE.	5.93 Transportatio (Transit)	n STI (Prioritization)	5	Capital Area MPO	TO-6166C	Region C	L					2022	\$27,777,000	2022	\$1,500,000	\$29,277,000	
JOHNSTON, WAKE	VARIOUS	GO RALEIGH	BUS RAPID TRANSIT SERVICE, GARNER TO CLAYTON. CONSTRUCT INFRASTRUCTURE, PURCHASE VEHICLES, AND ESTABLISH SERVICE.	Public 15.03 Transportatio (Transit)	n STI (Prioritization)	4, 5	Capital Area MPO	TO-6166D	Region A, C	L, T	FUNDED FOR PRELIMINARY ENGINEERING ONLY	\$21,993,000	FUNDED FOR PRELIMINARY ENGINEERING ONLY	\$6,114,000 (FUNDED FOR PRELIMINARY ENGINEERING ONLY	\$115,650,000	FUNDED FOR PRELIMINARY ENGINEERING ONLY	\$1,500,000	\$145,257,000	
GUILFORD, DAVIDSON, ROWAN, ALAMANCE, CABARRUS, ORANGE, WAKE, DURHAM, MECKLENBURG, RANDOLPH	PIEDMONT CORRIDOR	NCDOT	TRAIN 74 / 75 OPERATIONS BETWEEN CHARLOTTE AND RALEIGH, EQUIPMENT AND CAPITAL YARD MAINTENANCI FACILITY.	E Rail	Other	5, 7, 8, 9, 10	Cabarrus-Rowan MPO, High Point Urban Area MPO, Durham-Chapel Hill-Carrbor MPO, Burlington- Graham MPO, Greensboro Urban Area MPO, Capital Area MPO, Charlotte Regional TPO	P-2918	Exempt	CMAQ, S							2021	\$26,618,000	\$26,618,000	"S" FUNDING REFLECTS STATE RAIL FUNDS
GUILFORD, DAVIDSON, ROWAN, ALAMANCE, CABARRUS, ORANGE, WAKE, DURHAM, MECKLENBURG, RANDOLPH	PIEDMONT CORRIDOR	NCDOT	EQUIPMENT REBUILD - 2 F59PHI LOCOMOTIVES	Rail	Other	5, 7, 8, 9, 10	Cabarrus-Rowan MPO, High Point Urban Area MPO, Durham-Chapel Hill-Carrboro MPO, Burlington- Graham MPO, Greensboro Urban Area MPO, Capital Area MPO, Charlotte Regional TPO	P-2918A												IN PROGRESS
GUILFORD, DAVIDSON, ROWAN, ALAMANCE, CABARRUS, ORANGE, WAKE, DURHAM, MECKLENBURG, RANDOLPH	PIEDMONT CORRIDOR	NCDOT	PURCHASE 2 USED LOCOMOTIVES	Rail	Other	5, 7, 8, 9, 10	Cabarrus-Rowan MPO, High Point Urban Area MPO, Durham-Chapel Hill-Carrboro MPO, Burlington- Graham MPO, Greensboro Urban Area MPO, Capital Area MPO, Charlotte Regional TPO	P-2918B												COMPLETE
GUILFORD, DAVIDSON, ROWAN, ALAMANCE, CABARRUS, ORANGE, WAKE, DURHAM, MECKLENBURG, RANDOLPH	PIEDMONT CORRIDOR	NCDOT	EQUIPMENT REHABILITATION - 3 LOCOMOTIVES	Rail	Other	5, 7, 8, 9, 10	Cabarrus-Rowan MPO, High Point Urban Area MPO, Durham-Chapel Hill-Carrboro MPO, Burlington- Graham MPO, Greensboro Urban Area MPO, Capital Area MPO, Charlotte Regional TPO	P-2918C												IN PROGRESS
GUILFORD, DAVIDSON, ROWAN, ALAMANCE, CABARRUS, ORANGE, WAKE, DURHAM, MECKLENBURG, RANDOLPH	PIEDMONT CORRIDOR	NCDOT	EQUIPMENT REHABILITATION - 3 PASSENGER CARS	Rail	Other	5, 7, 8, 9, 10	Cabarrus-Rowan MPO, High Point Urban Area MPO, Durham-Chapel Hill-Carrboro MPO, Burlington- Graham MPO, Greensboro Urban Area MPO, Capital Area MPO, Charlotte Regional TPO	P-2918D												COMPLETE
GUILFORD, DAVIDSON, ROWAN, ALAMANCE, CABARRUS, ORANGE, WAKE, DURHAM, MECKLENBURG, RANDOLPH	PIEDMONT CORRIDOR	NCDOT	PASSENGER TRAIN SECURITY SYSTEM, CCTV DATA NETWORK AND GENERATORS	Rail	Other	5, 7, 8, 9, 10	Cabarrus-Rowan MPO, High Point Urban Area MPO, Durham-Chapel Hill-Carrboro MPO, Burlington- Graham MPO, Greensboro Urban Area MPO, Capital Area MPO, Charlotte Regional TPO	P-2918E												IN PROGRESS
GUILFORD, DAVIDSON, ROWAN, ALAMANCE, CABARRUS, ORANGE, WAKE, DURHAM, MECKLENBURG, RANDOLPH	PIEDMONT CORRIDOR	NCDOT	PURCHASE 4 USED PASSENGER CARS AND REHABILITATE 7 PASSENGER CARS	Rail	Other	5, 7, 8, 9, 10	Cabarrus-Rowan MPO, High Point Urban Area MPO, Durham-Chapel Hill-Carrboro MPO, Burlington- Graham MPO, Greensboro Urban Area MPO, Capital Area MPO, Charlotte Regional TPO	P-2918G												IN PROGRESS
WAKE	PIEDMONT CORRIDOR	NCDOT	CAPITAL YARD PHASE 1 IMPROVEMENTS - EXTEND TRACKS 1 AND 2, MAJOR WORK TRACK 3	Rail	Other	5	Capital Area MPO	P-2918H												IN PROGRESS

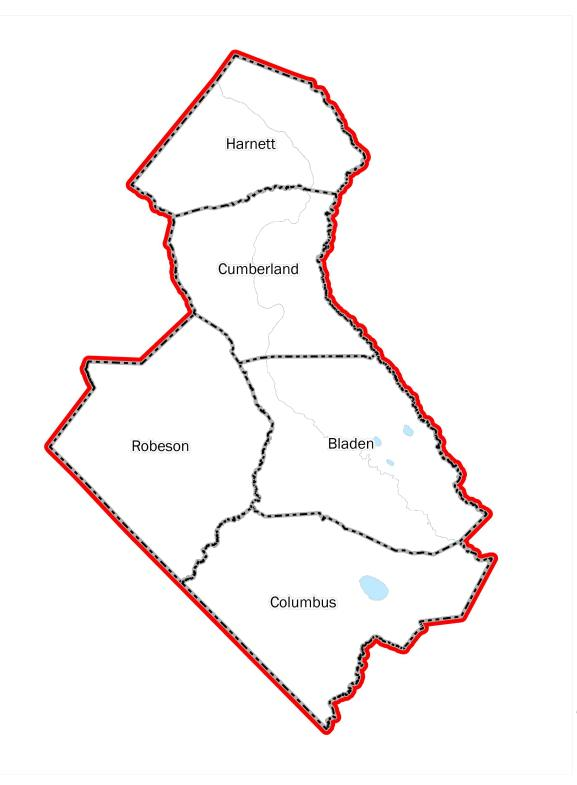
			BASIC PROJECT INFORMATION										_	FISC	CAL YEAR PROJECT PH	ASE SCHEDULED TO S	TART				
COUNTY(S)	ROUTE/CITY	RESPONSIBLE AGENCY	DESCRIPTION	LENGTH (MILES)	MODE	FUNDING PROGRAM	DIVISION(S)	MPOs/RPOs	PROJECT ID	STI CATEGORY FUNDED	FUNDING SOURCE (SEE FUNDING SOURCES TAB FOR MORE INFO)	RIGHT-OF-WAY PROJECTED SCHEDULE	TOTAL REMAINING FUNDS NEEDED FOR RIGHT-OF-WAY	UTILITIES PROJECTED SCHEDULE	TOTAL REMAINING FUNDS NEEDED FOR UTILITIES	CONSTRUCTION PROJECTED SCHEDULE	TOTAL REMAINING FUNDS NEEDED FOR CONSTRUCTION	PROJECTED SCHEDULE FOR OTHER ACTIVITIES	TOTAL REMAINING FUNDS FOR OTHER ACTIVITIES	TOTAL REMAINING FUNDS NEEDED	COMMENT
GUILFORD, DAVIDSON, ROWAN, ALAMANCE, CABARRUS, ORANGE, WAKE, DURHAM, MECKLENBURG, RANDOLPH	PIEDMONT CORRIDOR	NCDOT	EQUIP 9 STATIONS AND PLATFORMS WITH ADA/FRA PIDS		Rail	Other	5, 7, 8, 9, 10	Cabarrus-Rowan MPO, High Point Urban Area MPO, Durham-Chapel Hill-Carrboro MPO, Burlington- Graham MPO, Greensboro Urban Area MPO, Capital Area MPO, Charlotte Regional TPO	P-2918I												IN PROGRESS
HALIFAX, WAKE, NASH, EDGECOMBE	CSXT RR	CSXT RR	CONGESTION MITIGATION CROSSOVERS.		Rail	Other	4, 5	Peanut Belt RPO, Capital Area MPO, Rocky Mount Urban Area MPO	P-5005												IN PROGRESS.
FRANKLIN, VANCE, WAKE, WARREN	CSX S-LINE	NCDOT	CSX S-LINE FROM RALEIGH TO VIRGINIA STATE LINE AND CSX SA-LINE FROM RALEIGH TO WELDON. AQUIRE RIGHT OF WAY, UPGRADE EXISTING TRACK AND CONSTRUCT NEW TRACK.	50	Rail	Other	5	Capital Area MPO, Kerr-Tar RPO	P-5753												PROGRAMMED FOR PLANNING AND ENVIRONMENTAL STUDY ONLY
WAKE	CSX S-LINE, CSX SA-LINE.	NCDOT	RALEIGH TO NC 98.		Rail	Other	5	Capital Area MPO	P-5753A	Statewide Mobility											
WAKE	CSX S-LINE	NCDOT	RALEIGH UNION STATION TO NC 98 - S-LINE RAIL IMPROVEMENTS.	28.66	Rail	Other	5	Capital Area MPO	P-5753AA	Statewide Mobility											
WAKE	CSX S-LINE	NCDOT	HARGETT STREET, MORGAN STREET AND CAPITAL BOULEVARD ROADWAY IMPROVEMENTS AND PEDESTRIAN OVERPASS AT JONES STREET.		Rail	Other	5	Capital Area MPO	P-5753AE	Statewide Mobility											
WAKE	CSX S-LINE	NCDOT	WHITAKER MILL ROAD ROADWAY IMPROVEMENTS.		Rail	Other	5	Capital Area MPO	P-5753AF	Statewide Mobility											
WAKE	CSX S-LINE	NCDOT	HIGHWOODS BOULEVARD GRADE SEPERATION.		Rail	Other	5	Capital Area MPO	P-5753AG	Statewide Mobility											
	CSX S-LINE	NCDOT	GRESHAM LAKE AND LIGON MILL GRADE SEPERATIONS AND ROADWAY IMPROVEMENTS AT SEAWELL AND FRIENDSHIP CHAPEL ROAD.		Rail	Other	5	Capital Area MPO	P-5753AH	Statewide Mobility											
WAKE, FRANKLIN, VANCE	CSX S-LINE	NCDOT	NC 98 TO FRANKLINTON.		Rail	Other	5	Capital Area MPO, Kerr-Tar RPO	P-5753B	Statewide Mobility											
WAKE, FRANKLIN	CSX S-LINE	NCDOT	NC 98 TO FRANKLINTON - S-LINE RAIL IMPROVEMENTS.	16.88	Rail	Other	5	Capital Area MPO	P-5753BA	Statewide Mobility											
FRANKLIN (CSX S-LINE	NCDOT	HOLDING AVENUE GRADE SEPERATION, ELM AVENUE IMPROVEMNTS AND BRICK STREET PEDESTRIAN CROSSING.		Rail	Other	5	Capital Area MPO	P-5753BD	Statewide Mobility											
FRANKLIN (CSX S-LINE	NCDOT	MAIN STREET AND NC 96 BYPASS GRADE SEPERATION AND YOUNGSVILLE ROADWAY IMPROVEMENTS.		Rail	Other	5	Capital Area MPO	P-5753BE	Statewide Mobility											
VANCE (CSX S-LINE	NCDOT	BERT WINSTON ROAD AND CEDAR CREEK ROAD GRADE SEPERATION AND FRANKLINTON ROADWAY IMPROVEMENTS.		Rail	Other	5	Kerr-Tar RPO	P-5753BF	Statewide Mobility											
VANCE (CSX S-LINE	NCDOT	SOUTH KITRELL ROADWAY IMPROVEMENTS.		Rail	Other	5	Kerr-Tar RPO	P-5753BG	Statewide Mobility											
VANCE (CSX S-LINE	NCDOT	NORTH KITRELL ROADWAY IMPROVEMENTS INLCUDING MCCLANAHAN GRADE SEPERATION AND PETER GILL ROAD.		Rail	Other	5	Kerr-Tar RPO	P-5753BH	Statewide Mobility											
VANCE, WARREN	CSX S-LINE	NCDOT	FRANKLINTON TO RIDGEWAY.		Rail	Other	5	Kerr-Tar RPO	P-5753C	Statewide Mobility											
VANCE (CSX S-LINE	NCDOT	FRANKLINTON TO RIDGEWAY - S-LINE RAIL IMPROVEMENTS.	36.46	Rail	Other	5	Kerr-Tar RPO	P-5753CA	Statewide Mobility											
VANCE (CSX S-LINE	NCDOT	BEAR POND ROAD GRADE SEPERATION.		Rail	Other	5	Kerr-Tar RPO	P-5753CD	Statewide Mobility											
VANCE (CSX S-LINE	NCDOT	JP TAYLOR ROAD GRADE SEPERATION AND SOUTH HENDERSON ROADWAY IMPROVEMENTS.		Rail	Other	5	Kerr-Tar RPO	P-5753CE	Statewide Mobility											
VANCE (CSX S-LINE	NCDOT	ALEXANDER AVENUE GRADE SEPERATION AND DABNEY DRIVE ROADWAY IMPROVEMENTS.		Rail	Other	5	Kerr-Tar RPO	P-5753CF	Statewide Mobility											
VANCE (CSX S-LINE	NCDOT	ANDREWS GRADE SEPARATION AND DOWNTOWN ROADWAY IMPROVEMENTS.		Rail	Other	5	Kerr-Tar RPO	P-5753CG	Statewide Mobility											
VANCE (CSX S-LINE	NCDOT	WARRENTON ROAD IMPROVEMENTS AND GREYSTONE GRADE SEPERATION.		Rail	Other	5	Kerr-Tar RPO	P-5753CH	Statewide Mobility											
VANCE (CSX S-LINE	NCDOT	BROOKSTONE ROAD GRADE SEPERATION AND CARROLL STREET GRADE SEPARATION.		Rail	Other	5	Kerr-Tar RPO	P-5753CI	Statewide Mobility											
WARREN (CSX S-LINE	NCDOT	MANSON AXTELL ROAD GRADE SEPERATION.		Rail	Other	5	Kerr-Tar RPO	P-5753CJ	Statewide Mobility											
WARREN (CSX S-LINE	NCDOT	RIDGEWAY TO PASCHALL		Rail	Other	5	Kerr-Tar RPO	P-5753D	Statewide Mobility											
WARREN (CSX S-LINE	NCDOT	RIDGEWAY TO THE VA STATE LINE - S-LINE RAIL IMPROVEMENTS.	13.51	Rail	Other	5	Kerr-Tar RPO	P-5753DA	Statewide Mobility											
WARREN (CSX S-LINE	NCDOT	SOUL CITY BOULEVARD ROADWAY IMPROVEMENTS INCLUDING DREWRY GRADE SEPERATION.		Rail	Other	5	Kerr-Tar RPO	P-5753DC	Statewide Mobility											
WARREN (CSX S-LINE	NCDOT	NORLINA ROADWAY IMPROVEMENTS.		Rail	Other	5	Kerr-Tar RPO	P-5753DD	Statewide Mobility											
WARREN (CSX S-LINE	NCDOT	WISE ROADWAY IMPROVEMENTS INLUDING FELTS ROAD.		Rail	Other	5	Kerr-Tar RPO	P-5753DE	Statewide Mobility											
DURHAM, WAKE	VARIOUS PIEDMONT CORRIDOR	NCDOT	VARIOUS ROUTES AND NORFOLK SOUTHERN RAILROAD- NORTH CAROLINA RAILROAD IN DURHAM AND MORRISVILLE, SOUTH OF I-40 TO NORTH OF MCCRIMMON PARKWAY. CONSTRUCT A GRADE SEPARATION AT SR 1978 (HOPSON ROAD), EXTEND CHURCH STREET TO HOPSON ROAD, CLOSE CHURCH STREET C		Rail	Other	5	Durham-Chapel Hill-Carrboro MPO, Capital Area MPO	U-4716												
DURHAM S	SR 1978 (HOPSON ROAD)	NCDOT	NORFOLK SOUTHERN RAILROAD-NORTH CAROLINA RAILROAD. CONSTRUCT RAILROAD GRADE SEPARATION AND SHIFT RAIL LINE		Rail	Other	5	Durham-Chapel Hill-Carrboro MPO	U-4716A												PROJECT COMPLETE
	NORFOLK-SOUTHERN RAILROAD / NC RAILROAD	NCDOT	CLEGG TO NELSON. CONSTRUCT PASSING SIDING		Rail	Other	5	Capital Area MPO, Durham-Chapel Hill-Carrboro MPO	U-4716C												PROJECT COMPLETE

			BASIC PROJECT INFORMATION	N T										FISC	CAL YEAR PROJECT PH	ASE SCHEDULED TO S	START			
COUNTY(S)	ROUTE/CITY	RESPONSIBLE AGENCY	DESCRIPTION	LENGTH (MILES)	MODE	FUNDING PROGRAM	DIVISION(S)	MPOs/RPOs	PROJECT ID	STI CATEGORY FUNDED	FUNDING SOURCE (SEE FUNDING SOURCES TAB FOR MORE INFO)	RIGHT-OF-WAY PROJECTED SCHEDULE	TOTAL REMAINING FUNDS NEEDED FOR RIGHT-OF-WAY	UTILITIES PROJECTED SCHEDULE	TOTAL REMAINING FUNDS NEEDED FOR UTILITIES	CONSTRUCTION PROJECTED SCHEDULE	TOTAL REMAINING FUNDS NEEDED FOR CONSTRUCTION	OTAL REMAINING UNDS FOR OTHER ACTIVITIES	TOTAL REMAINING FUNDS NEEDED	COMMENT
WAKE	NCRR	NCDOT	RALEIGH UNION STATION PROJECT - PHASE I. CONSTRUCT RALEIGH TRAIN STATION AND ASSOCIATED RAIL TRACK AND SIDING IMPROVEMENTS TO INCREASE PASSENGER AND FREIGHT CAPACITY.		Rail	Pre-STI (Historic)	5	Capital Area MPO	P-5500	Pre-STI (Transition)										DP FUNDS - FEDERAL TIGER GRANT; O FUNDS - STATE LEGISLATIVE ALLOCATION FOR RAIL; PROJECT INCLUDES IN-KIND PROPERTY CONTRIBUTION BY TRIANGLE TRANSIT (CONTINGENT ON TT BOARD OF TRUSTEES APPROVAL) - 4 PARCELS TOTALING 3.5 ACRES WITH TAX VALUE OF \$2.9 MILLION
WAKE	NCRR	NCDOT	STATION SITE WORK		Rail	Pre-STI (Historic)	5	Capital Area MPO	P-5500B	Pre-STI (Transition)										UNDER CONSTRUCTION
WAKE	NCRR	NCDOT	TRACK IMPROVEMENTS		Rail	Pre-STI (Historic)	5	Capital Area MPO	P-5500C	Pre-STI (Transition)										UNDER CONSTRUCTION
DURHAM	SR 1980 (CHURCH STREET)	NCDOT	NORFOLK SOUTHERN RAILROAD / NC RAILROAD TO SR 1978 (HOPSON ROAD) REALIGN AND CLOSE CROSSING 734 748M OF THE NORFOLK SOUTHERN-NORTH CAROLINA RAILROAD		Rail	Pre-STI (Historic)	5	Durham-Chapel Hill-Carrboro MPO	U-4716B	Pre-STI (Transition)										PROJECT COMPLETE
DURHAM, WAKE, FRANKLIN, GRANVILLE, PERSON, VANCE, WARREN	VARIOUS	NCDOT	TRAFFIC SEPARATION STUDY IMPLEMENTATION AND CLOSURES IN DIVISION 5.		Rail	Rail-Highway Grade Crossing Closure	5	Kerr-Tar RPO, Capital Area MPO, Durham-Chapel Hill-Carrboro MPO	RC-2005	Division 5										PROGRAMMED FOR PRELIMINARY ENGINEERING ONLY. INDIVIDUAL PROJECTS AND FUNDING TO BE REQUESTED IN THE FUTURE AS NEEDED.
WAKE	FAYETTEVILLE STREET (SR 2513)	NCDOT	FAYETTEVILLE STREET AND THE CAROLINA COASTAL RAILWAY TRACKS CROSSING CLOSURE IN KNIGHTDALE.		Rail	Rail-Highway Grade Crossing Closure	5	Capital Area MPO	Y-4805F	Division 5	RR					2023	\$1,600,000		\$1,600,000	
DURHAM, WAKE, FRANKLIN, GRANVILLE, PERSON, VANCE, WARREN	VARIOUS	NCDOT	HIGHWAY-RAIL GRADE CROSSING SAFETY IMPROVEMENTS IN DIVISION 5.		Rail	Rail-Highway Grade Crossing Improvement	5	Kerr-Tar RPO, Capital Area MPO, Durham-Chapel Hill-Carrboro MPO	RX-2005	Division 5										PROGRAMMED FOR PRELIMINARY ENGINEERING ONLY. INDIVIDUAL PROJECTS AND FUNDING TO BE REQUESTED IN THE FUTURE AS NEEDED.
DURHAM, WAKE, FRANKLIN, GRANVILLE, PERSON, VANCE, WARREN	VARIOUS	NCDOT	HIGHWAY-RAIL GRADE CROSSING SAFETY IMPROVEMENTS IN DIVISION 5.		Rail	Rail-Highway Grade Crossing Improvement	5	Kerr-Tar RPO, Capital Area MPO, Durham-Chapel Hill-Carrboro MPO	RX-2405											PROGRAMMED FOR PRELIMINARY ENGINEERING ONLY. INDIVIDUAL PROJECTS AND FUNDING TO BE REQUESTED IN THE FUTURE AS NEEDED.
DURHAM	NORFOLK SOUTHERN H LINE	NCDOT	EAST DURHAM RAILROAD SAFETY PROJECT. PROJECT WILL STRAIGHTEN EXISTING RAILROAD CURVATURE BETWEEN CP NELSON AND CP EAST DURHAM AND INCLUDES A COMBINATION OF GRADE SEPARATIONS AND CLOSURES AT ELLIS ROAD SOUTH END (734737A), GLOVER ROAD (734735L), AND WRENN	D 6.9	Rail	STI (Prioritization)	5	Durham-Chapel Hill-Carrboro MPO	P-5706	Statewide Mobility	Т	2023	\$9,328,000			2028	\$66,000,000		\$75,328,000	"O" FUNDING REFLECTS PARTICIPATION BY NORFOLK SOUTHERN CORPORATION. RIGHT OF WAY IN PROGRESS.
WAKE	CSX S LINE	NCDOT	CONSTRUCT GRADE SEPARATION AT SR 2052 (ROGERS ROAD EXTENSION) CROSSING (633905Y) IN WAKE FOREST.		Rail	STI (Prioritization)	5	Capital Area MPO	P-5707	Region C	Т					2025	\$32,100,000		\$32,100,000	RIGHT-OF-WAY IN PROGRESS
WAKE	NORFOLK SOUTHERN H LINE	CARY	CONSTRUCT GRADE SEPARATION AT HARRISON AVENUE CROSSING (734755X) IN CARY.		Rail	STI (Prioritization)	5	Capital Area MPO	P-5708	Region C										PROJECT DELETED
WAKE	csx	NCDOT	CROSSING 630607N AT NEW HOPE CHURCH ROAD IN RALEIGH. CONSTRUCT GRADE SEPARATION.		Rail	STI (Prioritization)	5	Capital Area MPO	P-5715	Region C	DP, T					2025	\$19,001,000		\$19,001,000	RIGHT-OF-WAY IN PROGRESS; "DP" FUNDING REFLECTS CONSOLIDATED RAIL INFRASTRUCTURE AND SAFETY IMPROVEMENTS (CRISI) PROGRAM AWARD
DURHAM	NORFOLK SOUTHERN H LINE	NCDOT	CROSSING 734742W AT SR 1121 (CORNWALLIS ROAD) IN DURHAM. CONSTRUCT GRADE SEPARATION.	1	Rail	STI (Prioritization)	5	Durham-Chapel Hill-Carrboro MPO	P-5717	Region C	Т	2022	\$8,900,000	2022	\$1,878,000	2025	\$30,700,000		\$41,478,000	RIGHT-OF-WAY IN PROGRESS.
WAKE	CSX	NCDOT	CROSSING 643351A AT SR 1415 (NORTHEAST MAYNARD ROAD) IN CARY. CONSTRUCT GRADE SEPARATION.		Rail	STI (Prioritization)	5	Capital Area MPO	P-5718	Region C	0, Т	2028	\$29,344,000	2028	\$3,344,000	2031	\$23,798,000		\$56,486,000	"O"FUNDING REFLECTS PARTICIPATION BY CSX CORPORATION; TO BE LET WITH P-5734
GUILFORD, DAVIDSON, ROWAN, ALAMANCE, CABARRUS, ORANGE, WAKE, DURHAM, MECKLENBURG, RANDOLPH	PIEDMONT CORRIDOR	NCDOT	PURCHASE AND REFURBISH RAIL CARS FOR PIEDMONT SERVICE EXPANSION.		Rail	STI (Prioritization)	5, 7, 8, 9, 10	Cabarrus-Rowan MPO, High Point Urban Area MPO, Durham-Chapel Hill-Carrboro MPO, Burlington- Graham MPO, Greensboro Urban Area MPO, Capital Area MPO, Charlotte Regional TPO	P-5719											"DP" FUNDING REFLECTS FEDERAL-STATE PARTNERSHIP FOR STATE OF GOOD REPAIR GRANT
GUILFORD, WAKE, MECKLENBURG	PIEDMONT CORRIDOR	NCDOT	ACQUIRE AND REBUILD 2 ADDITIONAL LOCOMOTIVES.		Rail	STI (Prioritization)	5, 7, 10	Greensboro Urban Area MPO, Capital Area MPO, Charlotte Regional TPO	P-5719A	Exempt										COMPLETE
GUILFORD, WAKE, MECKLENBURG	PIEDMONT CORRIDOR	NCDOT	ACQUIRE AND REFURBISH 2 COACH AND 1 LOUNGE/BAGGAGE RAIL CARS.		Rail	STI (Prioritization)	5, 7, 10	Greensboro Urban Area MPO, Capital Area MPO, Charlotte Regional TPO	P-5719B	Exempt										IN PROGRESS
DAVIDSON, ALAMANCE, CABARRUS, DURHAM, GUILFORD, MECKLENBURG, ORANGE, ROWAN, WAKE	PIEDMONT CORRIDOR	NCDOT	NEW TRAINS AND MAINTENANCE FACILITY.		Rail	STI (Prioritization)	5, 7, 9, 10	Capital Area MPO, High Point Urban Area MPO, Burlington- Graham MPO, Cabarrus-Rowan MPO, Charlotte Regional TPO, Durham-Chapel Hill-Carrboro MPO, Greensboro Urban Area MPO	P-5719C	Region C, D, E	DP, T					2026	\$212,528,000		\$212,528,000	
WAKE	csx	NCDOT	CROSSING 630601X AT SR 2006 (DURANT ROAD) IN RALEIGH. CONSTRUCT GRADE SEPARATION.		Rail	STI (Prioritization)	5	Capital Area MPO	P-5720	Region C	T					2024	\$27,500,000		\$27,500,000	RIGHT-OF-WAY IN PROGRESS; COORDINATE WITH U-5307
WAKE	NORTH CAROLINA RAILROAD / NORFOLK SOUTHERN H LINE	NCDOT	SR 1655 (TRINITY ROAD) IN CARY. CONSTRUCT GRADE SEPARATION AND CLOSE CROSSING 6306575.		Rail	STI (Prioritization)	5	Capital Area MPO	P-5734	Statewide Mobility	О, Т	2027	\$23,400,000			2029	\$29,600,000			"O" FUNDING REFLECTS PARTICIPATION BY CSX CORPORATION; TO BE LET WITH P-5718
WAKE	NORTH CAROLINA RAILROAD; NORFOLK SOUTHERN H LINE;	NCDOT	BERYL ROAD CROSSING IN RALEIGH. EXTEND BERYL ROAD TO ROYAL AVENUE, AND CLOSE CROSSING 630647L.	D	Rail	STI (Prioritization)	5	Capital Area MPO	P-5736	Statewide Mobility	О, Т	2028	\$200,000			2029	\$4,900,000		\$5,100,000	"O" FUNDING REFLECTS PARTICIPATION BY NORFOLK SOUTHERN CORPORATION

May 2024 5-23

			BASIC PROJECT INFORMATION											FIS	CAL YEAR PROJECT PH	ASE SCHEDULED TO	START				
COUNTY(S)	ROUTE/CITY	RESPONSIBLE AGENCY	DESCRIPTION	LENGTH (MILES)	MODE	FUNDING PROGRAM	DIVISION(S)	MPOs/RPOs	PROJECT ID	STI CATEGORY FUNDED	FUNDING SOURCE (SEE FUNDING SOURCES TAB FOR MORE INFO)	RIGHT-OF-WAY PROJECTED SCHEDULE	TOTAL REMAINING FUNDS NEEDED FOR RIGHT-OF-WAY	UTILITIES PROJECTED SCHEDULE	TOTAL REMAINING FUNDS NEEDED FOR UTILITIES	CONSTRUCTION PROJECTED SCHEDULE	TOTAL REMAINING FUNDS NEEDED FOR CONSTRUCTION		TOTAL REMAINING FUNDS FOR OTHER ACTIVITIES	TOTAL REMAINING FUNDS NEEDED	COMMENT
WAKE	CSX S LINE		SR 2108 (MILLBROOK ROAD) IN RALEIGH. CONSTRUCT GRADE SEPARATION AND CLOSE CROSSING 630605A.		Rail	STI (Prioritization)	5	Capital Area MPO	P-5737	Statewide Mobility	DP, T	2022	\$6,111,000	2022	\$1,228,000	2025	\$24,800,000				RIGHT OF WAY IN PROGRESS; "DP" FUNDING REFLECTS FEDERAL-STATE PARTNERSHIP GRANT.
W/VKE	NORTH CAROLINA RAILROAD / NORFOLK SOUTHERN H LINE		SR 2713 (VANDORA SPRINGS ROAD) IN GARNER. CONSTRUCT GRADE SEPARATION AND CLOSE CROSSING 735324J.		Rail	STI (Prioritization)	5	Capital Area MPO	P-5738	Not Funded	О, Т	NOT FUNDED	\$1,800,000	NOT FUNDED		NOT FUNDED	\$11,498,000	NOT FUNDED		\$13,298,000	"O" FUNDING REFLECTS PARTICIPATION BY NORFOLK SOUTHERN CORPORATION
WAKE	CSX S LINE	NCDOT	SR 1415 (WEST MAYNARD ROAD) IN CARY. CONSTRUCT GRADE SEPARATION AND CLOSE CROSSING 643400U.		Rail	STI (Prioritization)	5	Capital Area MPO	P-5739	Not Funded	О, Т	NOT FUNDED	\$2,200,000	NOT FUNDED		NOT FUNDED	\$14,401,000	NOT FUNDED		\$16,601,000	"O" FUNDING REFLECTS PARTICIPATION BY CSX CORPORATION
WAKE	VARIOUS	NSR RR	BOYLAN CROSSOVER IN RALEIGH.	0.34	Rail	Transition	5	Capital Area MPO	P-5005D	Pre-STI (Transition)											UNDER CONSTRUCTION
WAKE	NCRR	NCDOT	CSXT S-LINE, TRACK AND SIGNAL IMPROVEMENTS - BOYLAN WYE CROSSOVER		Rail	Transition	5	Capital Area MPO	P-5500A												DELETED - WORK TO BE ACCOMPLISHED UNDER P-5005D.

May 2024 5-24





Division 6

Bladen Columbus Cumberland Harnett Robeson



			BASIC PROJECT INFORMATION	·									FISC	CAL YEAR PROJECT PHAS	SE SCHEDULED TO S	TART				
COUNTY(S)	ROUTE/CITY	RESPONSIBLE AGENCY	DESCRIPTION	LENGTH (MILES) MODE	FUNDING PROGRAM	DIVISION(S)	MPOs/RPOs	PROJECT ID	STI CATEGORY FUNDED	FUNDING SOURCE (SEE FUNDING SOURCES TAB FOR MORE INFO)	RIGHT-OF-WAY PROJECTED SCHEDULE	TOTAL REMAINING FUNDS NEEDED FOR RIGHT-OF-WAY	UTILITIES PROJECTED SCHEDULE	TOTAL REMAINING FUNDS NEEDED FOR UTILITIES	CONSTRUCTION PROJECTED SCHEDULE	TOTAL REMAINING FUNDS NEEDED FOR CONSTRUCTION	PROJECTED SCHEDULE FOR OTHER ACTIVITIES	TOTAL REMAINING FUNDS FOR OTHER ACTIVITIES	TOTAL REMAINING FUNDS NEEDED	COMMENT
CUMBERLAND	FAYETTEVILLE REGIONAL AIRPORT (FAY)	FAYETTEVILLE REGIONAL AIRPORT (FAY)	REPLACE PERIMETER FENCING AND ROAD.	Aviation	STI (Prioritization)	6	Fayetteville Area MPO	AV-5734	Region C	О, Т					2024	\$3,440,000			\$3,440,000	
ROBESON	LUMBERTON REGIONAL AIRPORT (LBT)	LUMBERTON REGIONAL AIRPORT (LBT)	PARTIAL PARALLEL TAXIWAY RUNWAY 5.	Aviation	STI (Prioritization)	6	Lumber River RPO	AV-5747	Division 6	Т					2022	\$2,600,000			\$2,600,000	UNDER CONSTRUCTION.
COLUMBUS	COLUMBUS COUNTY AIRPORT (CPC)	COLUMBUS COUNTY AIRPORT (CPC)	APRON EXPANSION.	Aviation	STI (Prioritization)	6	Cape Fear RPO	AV-5748	Division 6	Т					2024	\$3,000,000			\$3,000,000	
BLADEN	FIELD (EYF) CURTIS L BROWN JR	FIELD (EYF) CURTIS L BROWN JR	EXTEND RUNWAY TO 5500 FEET AND PARALLEL TAXIWAY	. Aviation	STI (Prioritization)	6	Mid-Carolina RPO	AV-5826	Division 6	Т				E	FUNDED FOR PRELIMINARY NGINEERING ONLY	\$7,200,000			\$7,200,000	
ROBESON	LUMBERTON REGIONAL AIRPORT (LBT)	LUMBERTON REGIONAL AIRPORT (LBT)	RUNWAY 13-31. CONSTRUCT TAXIWAYS.	Aviation	STI (Prioritization)	6	Lumber River RPO	AV-5901	Division 6	Т				E	FUNDED FOR PRELIMINARY NGINEERING ONLY	\$4,500,000			\$4,500,000	
HARNETT	EAST MCLVER STREET, SOUTH WILMA STREET	ANGIER	EAST MCLVER STREET TO SOUTH WILMA STREET IN ANGIER. CONSTRUCT SIDEWALK EXTENSIONS AND INSTALL A CROSSWALK.	0.37 Bike & Ped	Locally Selected	6	Capital Area MPO	BL-0090	Division 6	BGDA, L	2024	\$50,000			2024	\$898,000	2024	\$150,000	\$1,098,000	
HARNETT	NC 210		CONSTRUCT A MULTI-USE PATH FROM HARNETT CENTRAL ROAD TO NORTH HARNETT PRIMARY SCHOOL ROAD.	1.56 Bike & Ped	Locally Selected	6	Capital Area MPO	BL-0094	Division 6	BGDA, L	2024	\$10,000			2024	\$550,000	2024	\$40,000	\$600,000	
HARNETT	SR 1501 (JUNNY ROAD); NORTH WILLOW STREET; WEST LI	ANGIER	NORTH WILLOW STREET, EAST JULIA STREET TO JUNNY ROAD; JUNNY ROAD, EAST JULIA STREET TO GLEN MEADOW DRIVE; AND WEST LILLINGTON STREET, SOUTH PARK STREET TO NC 210, IN ANGIER. CONSTRUCT SIDEWALK EXTENSIONS.	I 0.73 Bike & Ped	Locally Selected	6	Capital Area MPO	EB-6020	Division 6	BGDA, L	2024	\$150,000			2025	\$1,457,000	2021	\$175,000	\$1,782,000	
CUMBERLAND	US 401 BYPASS (SKIBO ROAD)	FAYETTEVILLE	CONSTRUCT SIDEWALK FROM RICHWOOD COURT TO NC 24 (BRAGG BOULEVARD).	2.73 Bike & Ped	Locally Selected	6	Fayetteville Area MPO	EB-6030	Division 6	L, TADA	2024	\$100,000			2024	\$1,500,000	2022	\$75,000	\$1,675,000	
CUMBERLAND	US 401 (RAMSEY STREET)	FAYETTEVILLE	CONSTRUCT SIDEWALK FROM SUMMERCHASE DRIVE TO SR 1611 (ANDREWS ROAD).	0.17 Bike & Ped	Locally Selected	6	Fayetteville Area MPO	EB-6031	Division 6	L, TADA					2021	\$85,000			\$85,000	COMPLETED.
CUMBERLAND	NC 59 (HOPE MILLS ROAD)	FAYETTEVILLE	CONSTRUCT SIDEWALK FROM FAYETTEVILLE CITY LIMITS TO SUMAC CIRCLE.	1.32 Bike & Ped	Locally Selected	6	Fayetteville Area MPO	EB-6032	Division 6	L, TADA					2022	\$375,000			\$375,000	COMPLETED.
CUMBERLAND	SPRING LAKE	SPRING LAKE	CONSTRUCT GREENWAY TRAIL NEAR THE LITTLE RIVER IN THE TOWN OF SPRING LAKE.	5 Bike & Ped	Locally Selected	6	Fayetteville Area MPO	EB-6041	Division 6	L, TADA					2020	\$545,000			\$545,000	UNDER CONSTRUCTION.
CUMBERLAND, HARNETT, HOKE, ROBESON	VARIOUS		FAYETTEVILLE URBAN AREA MPO TRANSPORTATION ALTERNATIVES PROGRAM.	Bike & Ped	Locally Selected	6, 8	Fayetteville Area MPO	U-5528	Division 6, 8	TADA					2020	\$21,763,000			\$21,763,000	IN PROGRESS.
WAKE, JOHNSTON, FRANKLIN, GRANVILLE, HARNETT	VARIOUS	NCDOT	CAPITAL AREA MPO: BICYCLE, PEDESTRIAN, TRANSIT, ANI TRANSPORTATION ALTERNATIVES PROGRAM (TAP)- ELIGIBLE PROJECTS.	D Bike & Ped	Locally Selected	4, 5, 6	Capital Area MPO	U-5530	Division 4, 5, 6	BGDA, L, TADA					2020	\$3,500,000			\$3,500,000	
WAKE, JOHNSTON, FRANKLIN, GRANVILLE, HARNETT	VARIOUS	NCDOT	CAPITAL AREA METROPOLITAN PLANNING ORGANIZATION (CAMPO) TRANSPORTATION ALTERNATIVES DIRECT ATTRIBUTABLE (DA) FUNDS - RESERVED FOR FUTURE PROGRAMMING.	Bike & Ped	Locally Selected	4, 5, 6	Capital Area MPO	U-6218	Division 4, 5, 6	TADA					2022	\$21,180,000			\$21,180,000	
COLUMBUS	US 701 BUSINESS (E 5TH STREET)		FROM JESSIE STREET TO LYNWOOD NORRIS ROAD IN TABOR CITY. CONSTRUCT SIDEWALK.	0.62 Bike & Ped	NCDOT Selected (Other Selection Process)	6	Cape Fear RPO	BN-0006	Exempt	CRPLT5, S(M)					2024	\$250,000			\$250,000	S(M) FUNDING REPRESENT LEGISLATIVE CONTINGENCY FUNDS.
BLADEN, COLUMBUS CUMBERLAND, HARNETT, ROBESON	VARIOUS	NCDOT	DIVISION 6 PROGRAM TO UPGRADE INTERSECTIONS TO COMPLY WITH THE AMERICANS WITH DISABILITIES ACT (ADA) USING TRANSPORTATION ALTERNATIVES (TA) FUNDS.	Bike & Ped	Other	6	Mid-Carolina RPO, Fayetteville Area MPO, Cape Fear RPO, Lumber River RPO	BO-2406	Division 6	TA, TALT5	2024	\$250,000	2024	\$250,000	2024	\$5,000,000	2024	\$500,000	\$6,000,000	
LENOIR, WILSON, ROWAN, DAVIDSON, RICHMOND, ROBESON, GRANVILLE, HALIFAX, JOHNSTON, VANCE, BEAUFORT, CHATHAM	various		CONSTRUCT PEDESTRIAN COUNTDOWN SIGNAL HEADS, CROSSWALKS, AND ACCESSIBLE ROUTES AT SIGNALIZED INTERSECTIONS IN 15 MUNICIPALITIES.	Bike & Ped	Other	2, 4, 5, 6, 8, 5	Lumber River RPO, Upper Coastal Plain RPO, Kerr-Tar RPO, Peanut Belt RPO, Cabarrus-Rowan MPO, Central Pines RPO, Eastern Carolina RPO, High Point Urban Area MPO, Mid-East RPO	BO-2419	Division 2, 4, 5, 6 8, 9	DP, HSIP, S	2025	\$122,000	2025	\$122,000	2025	\$10,647,000	2024	\$1,409,000	\$12,300,000	WALK NC - CREATING SAFER CROSSINGS. DP FUNDS REPRESENT FEDERAL RAISE GRANT FUNDS. S FUNDS REPRESENT SPOT SAFETY PROGRAM FUNDS.
WAKE, JOHNSTON, FRANKLIN, GRANVILLE, HARNETT	VARIOUS	NCDOT	PEDESTRIAN, BICYCLE, AND TRANSIT PROJECTS IN THE CAPITAL AREA METROPOLITAN PLANNING ORGANIZATION (CAMPO).	Bike & Ped	Other	4, 5, 6	Capital Area MPO	EL-5100	Division 4, 5, 6											
BLADEN, COLUMBUS CUMBERLAND, HARNETT, ROBESON	VARIOUS	NCDOT	DIVISION 6 PROGRAM TO UPGRADE INTERSECTIONS TO COMPLY WITH THE AMERICANS WITH DISABILITIES ACT (ADA) USING TRANSPORTATION ALTERNATIVES (TA) FUNDS.	Bike & Ped	Other	6	Mid-Carolina RPO, Fayetteville Area MPO, Cape Fear RPO, Lumber River RPO	R-5786	Division 6	S, TA					2020	\$3,600,000			\$3,600,000	UNDER CONSTRUCTION, S FUNDS REFLECT STATE HIGHWAY FUNDS.
CUMBERLAND	FAYETTEVILLE	FAYETTEVILLE	CAPE FEAR RIVER GREENWAY, CLARK PARK SOUTH TO THE CAPE FEAR BOTANICAL GARDENS. CONSTRUCT SECOND PHASE OF AN OFF-ROAD MULTI-USE TRAIL.	Bike & Ped	Pre-STI (Historic)	6	Fayetteville Area MPO	EB-4539	Pre-STI (Transition)											
CUMBERLAND	FAYETTEVILLE	FAYETTEVILLE	I-95 BUSINESS/US 301 TO THE SOUTH SIDE OF CSX RAIL	1.23 Bike & Ped	Pre-STI (Historic)	6	Fayetteville Area MPO	EB-4539A	Pre-STI (Transition)											UNDER CONSTRUCTION.
CUMBERLAND	FAYETTEVILLE	FAYETTEVILLE	EXISTING TRAIL AT CLARK PARK TO NORTH SIDE OF CSX RAIL LINE.	1.26 Bike & Ped	Pre-STI (Historic)	6	Fayetteville Area MPO	EB-4539BB	Pre-STI (Transition)									1		UNDER CONSTRUCTION.
CUMBERLAND	FAYETTEVILLE	FAYETTEVILLE	NORTH OF CSX RAIL LINE TO SOUTH OF CSX RAIL LINE.	0.27 Bike & Ped	Pre-STI (Historic)	6	Fayetteville Area MPO	EB-4539BC	Pre-STI	L, TAANY					2020	\$951,000			\$951,000	UNDER CONSTRUCTION.
	LITTLE CROSS CREEK GREENWAY		FILTER PLANT DRIVE TO ROWAN STREET BRIDGE IN	0.75 Bike & Ped			Fayetteville Area MPO	EB-5540	(Transition) Division 6	L, TAANY	1	1		+	2024	\$750,000			\$750,000	

			BASIC PROJECT INFORMATION											FISC	CAL YEAR PROJECT PH	ASE SCHEDULED TO	START				
COUNTY(S)	ROUTE/CITY	RESPONSIBLE AGENCY	DESCRIPTION	LENGTH (MILES)	MODE	FUNDING PROGRAM	DIVISION(S)	MPOs/RPOs	PROJECT ID	STI CATEGORY FUNDED	FUNDING SOURCE (SEE FUNDING SOURCES TAB FOR MORE INFO)	RIGHT-OF-WAY PROJECTED SCHEDULE	TOTAL REMAINING FUNDS NEEDED FOR RIGHT-OF-WAY	UTILITIES PROJECTED SCHEDULE	TOTAL REMAINING FUNDS NEEDED FOR UTILITIES	CONSTRUCTION PROJECTED SCHEDULE	TOTAL REMAINING FUNDS NEEDED FOR CONSTRUCTION	PROJECTED SCHEDULE FOR OTHER ACTIVITIES	TOTAL REMAINING FUNDS FOR OTHER ACTIVITIES	TOTAL REMAINING FUNDS NEEDED	COMMENT
CUMBERLAND	BIG CROSS CREEK GREENWAY	FAYETTEVILLE	LITTLE CROSS CREEK TO SMITH LAKE IN FORT LIBERTY. CONSTRUCT MULTI-USE TRAIL.		Bike & Ped	STI (Prioritization)	6	Fayetteville Area MPO	EB-5541	Not Funded											PROGRAMMED FOR PLANNING AND ENVIRONMENTAL STUDY ONLY USING STBGDA FUNDS
CUMBERLAND	FAYETTEVILLE	FAYETTEVILLE	CROSS CREEK PARKS CONNECTOR TRAIL, NC 24 (BRAGG BOULEVARD) TO RAY AVENUE IN FAYETTEVILLE. CONSTRUCT GREENWAY.	0.94	Bike & Ped	STI (Prioritization)	6	Fayetteville Area MPO	EB-5907	Division 6	L, TAANY	2024	\$10,000			2026	\$842,000	2023	\$84,000	\$936,000	
ROBESON	NC 711 (THIRD STREET)	PEMBROKE	SR 1563 (UNION CHAPEL ROAD) TO WALMART SHOPPING CENTER/JOHNES ROAD IN PEMBROKE. CONSTRUCT SIDEWALKS.	1.52	Bike & Ped	STI (Prioritization)	6	Lumber River RPO	EB-6013	Division 6	L, TAANY	2028	\$168,000			2029	\$848,000	2027	\$170,000	\$1,186,000	
HARNETT	CAMPBELL UNIVERSITY SIDEWALK	BUIES CREEK	WADE STEWART CIRCLE TO PEARSON ROAD IN BUIES CREEK. CONSTRUCT SIDEWALK.	0.81	Bike & Ped	STI (Prioritization)	6	Mid-Carolina RPO	EB-6014	Division 6	L, TAANY	2021	\$35,000			2021	\$565,000			\$600,000	UNDER CONSTRUCTION.
CUMBERLAND	NC 24/NC 210	NCDOT	REPLACE BRIDGE 250116 OVER CSX RAILROAD, NORFOLK SOUTHERN RAILROAD, AND HILLSBORO STREET.	0.25	Highway	Bridges	6	Fayetteville Area MPO	B-4490	Statewide Mobility											COMPLETED.
CUMBERLAND	NC 59	NCDOT	REPLACE BRIDGE 250022 OVER I-95 BUSINESS/US 301.	0.25	Highway	Bridges	6	Fayetteville Area MPO	B-4491	Region C	NHPB					2018	\$3,533,000			\$3,533,000	COMPLETED.
ROBESON	SR 1924 (CURRIE ROAD)	NCDOT	REPLACE BRIDGE 770059 OVER BIG MARSH SWAMP.		Highway	Bridges	6	Lumber River RPO	B-5693	Division 6 Statewide					+						COMPLETED.
CUMBERLAND	NC 24	NCDOT	REPLACE BRIDGE 250144 OVER SOUTH RIVER.	0.25	Highway	Bridges	6	Mid-Carolina RPO	B-5708	Mobility	T	2026	\$520,000	2026	\$360,000	2029	\$5,000,000			\$5,880,000	
BLADEN	NC 87	NCDOT	REPLACE BRIDGE 080014 OVER HAMMOND CREEK.	0.25	Highway	Bridges	6	Mid-Carolina RPO	B-5945	Statewide Mobility	BFP	2027	\$700,000			2030	\$7,200,000			\$7,900,000	
ROBESON	NC 41/NC 72/SR 1600	NCDOT	REPLACE BRIDGE 770125 AND 770175 OVER LUMBER RIVER.	0.25	Highway	Bridges	6	Lumber River RPO	B-5985	Region C	NHPB	2022	\$395,000	2022	\$485,000					\$880,000	RIGHT-OF-WAY IN PROGRESS.
ROBESON	NC 41/NC 72/SR 1600	NCDOT	REPLACE BRIDGE 770125 OVER LUMBER RIVER.	0.25		Bridges	6	Lumber River RPO	B-5985A	Region C	BFP					2023	\$7,915,000				UNDER CONSTRUCTION.
ROBESON BLADEN	NC 41/NC 72/SR 1600 SR 1534 (OVER LYON ROAD)	NCDOT NCDOT	REPLACE BRIDGE 770175 OVER LUMBER RIVER. REPLACE BRIDGE 080197 OVER KELLY CANAL.	0.25 0.25		Bridges Bridges	6	Lumber River RPO Mid-Carolina RPO	B-5985B B-6004	Region C Division 6	BFP					2025	\$8,175,000			\$8,175,000	UNDER CONSTRUCTION.
HARNETT	SR 1210 (HOOVER ROAD)	NCDOT	REPLACE BRIDGE 420234 OVER BARBEQUE SWAMP.	0.25	,	Bridges	6	Mid-Carolina RPO	B-6005	Division 6											COMPLETED.
COLUMBUS	SR 1159 (OLD TRAM ROAD)	NCDOT	REPLACE BRIDGE 230313 OVER BOOGY BRANCH.	0.25	Highway	Bridges	6	Cape Fear RPO	B-6006	Division 6											COMPLETED.
ROBESON	SR 2269 (BLOOMINGDALE ROAD)	NCDOT	REPLACE BRIDGE 770108 OVER INDIAN SWAMP.	0.25	Highway	Bridges	6	Lumber River RPO	B-6007	Division 6											UNDER CONSTRUCTION.
BLADEN	SR 1536 (JAMES PORTER ROAD)	NCDOT	REPLACE BRIDGE 080198 OVER KELLY CANAL.	0.25	Highway	Bridges	6	Mid-Carolina RPO	B-6008	Division 6											UNDER CONSTRUCTION.
CUMBERLAND	SR 2030 (HOLLOW BRIDGE ROAD)	NCDOT	REPLACE BRIDGE 250044 OVER SANDY CREEK AND BRIDGE 250043 OVER SANDY CREEK OVERFLOW.	0.5	Highway	Bridges	6	Mid-Carolina RPO	B-6009	Division 6											COMPLETED.
ROBESON	CHURCH ROAD) SR 1529 (MOUNT OLIVE CHURCH ROAD) SR 1214 (MOUNT	NCDOT	REPLACE BRIDGE 770299 AND 770300 OVER SADDLE TREE SWAMP.	0.5	Highway	Bridges	6	Lumber River RPO	HB-0007	Division 6	BGOFF	2023	\$170,000	2023	\$170,000	2024	\$2,100,000			\$2,440,000	RIGHT-OF-WAY IN PROGRESS.
HARNETT	PISGAH	NCDOT	REPLACE BRIDGE 420034 OVER UPPER LITTLE RIVER.	0.25	Highway	Bridges	6	Mid-Carolina RPO	HB-0008	Division 6	BGOFF	2026	\$330,000			2028	\$1,900,000			\$2,230,000	
COLUMBUS CUMBERLAND	ROAD) SR 1800 (BLACKSMITH SR 1716 (JACKIE LEE ROAD)	NCDOT NCDOT	REPLACE BRIDGE 230250 OVER RICEFIELD BRANCH. REPLACE BRIDGE 250091 OVER WADE CANAL.		Highway	Bridges	6	Cape Fear RPO Fayetteville Area MPO	HB-0009 HB-0010	Division 6 Division 6	BGOFF BGOFF	2029	\$140,000 \$120,000	2029	\$110,000	2030 2030	\$1,400,000 \$850,000			\$1,650,000 \$970,000	
COMBERLAND	3K 1716 (JACKIE LEE KOAD)	NCDOT	CONSTRUCT NEW ACCESS ROAD WITH IMPROVEMENTS	0.25	Highway	Bridges		rayetteville Area IVIPO	HB-0010	DIVISION	ваогг	2028	\$120,000			2030				\$970,000	UNDER CONSTRUCTION. THIS IS AN
CUMBERLAND	FAYETTEVILLE	NCDOT	AT INTERSECTION WITH SR 1838 (DUNN ROAD) IN FAYETTEVILLE.	0.2	Highway	Economic Development	6	Fayetteville Area MPO	HE-0012	Division 6	Т	2023	\$20,000	2023	\$50,000	2023	\$1,100,000			\$1,170,000	ECONOMIC DEVELOPMENT PROJECT FOR NVR, INC. COMPLETED. THIS IS AN ECONOMIC
BLADEN	NC 87	NCDOT	IMPROVE ROADWAY FOR SMITHFIELD FOODS PROCESSING CENTER.	1.2	Highway	Economic Development	6	Mid-Carolina RPO	R-5866	Region C	Т					2018	\$1,042,000			\$1,042,000	DEVELOPMENT PROJECT FOR SMITHFIELD FOODS PROCESSING.
COLUMBUS	US 74 (FUTURE I-74)	NCDOT	US 74 (FUTURE 1-74) FROM EAST OF NC 214 TO WEST OF SR 1824 (WATER TANK ROAD). PAVEMENT REHABILITATION.	7	Highway	Interstate Maintenance	6	Cape Fear RPO	HI-0015	Statewide Mobility	BGLT5					2024	\$10,300,000			\$10,300,000	
ROBESON	US 74 (FUTURE I-74)	NCDOT	1 MILE EAST OF NC 41 TO 0.26 MILES EAST OF COLUMBUS COUNTY LINE. PAVEMENT REHABILITATION.	10.93	Highway	Interstate Maintenance	6	Lumber River RPO	HI-0016	Statewide Mobility	NHPIM					2024	\$10,000,000			\$10,000,000	
ROBESON	US 74 (FUTURE I-74)	NCDOT	US 74 (FUTURE I-74) FROM THE SCOTLAND COUNTY LINE TO I-74/US 74 BUSINESS. PAVEMENT REHABILITATION.	3.44	Highway	Interstate Maintenance	6	Lumber River RPO	HI-0017	Statewide Mobility	NHPIM					2024	\$6,800,000			\$6,800,000	
COLUMBUS	US 74 (FUTURE I-74)	NCDOT	US 74 (FUTURE I-74) FROM WEST OF US 701 BUSINESS TO WEST OF NC 214. PAVEMENT REHABILITATION.	17.59	Highway	Interstate Maintenance	6	Cape Fear RPO	HI-0018	Statewide Mobility	NHFP, NHPIM					2025	\$24,200,000			\$24,200,000	
COLUMBUS	US 74 (FUTURE I-74)	NCDOT	US 74 (FUTURE I-74) FROM WEST OF SR 1585 (UNION VALLEY ROAD) TO WEST OF US 701 BUSINESS. PAVEMENT REHABILITATION.	6.54	Highway	Interstate Maintenance	6	Cape Fear RPO	HI-0019	Statewide Mobility	NHPIM					2031	\$5,400,000			\$5,400,000	
COLUMBUS	US 74 (FUTURE I-74)	NCDOT	US 74 (FUTURE I-74) FROM THE ROBESON COUNTY LINE TO WEST OF SR 1585 (UNION VALLEY ROAD). PAVEMENT REHABILITATION.	13.86	Highway	Interstate Maintenance	6	Cape Fear RPO	HI-0020	Statewide Mobility	NHРIM					2031	\$15,000,000			\$15,000,000	
CUMBERLAND	I-95	NCDOT	I-95 FROM THE ROBESON COUNTY LINE TO NC 53/210. PAVEMENT REHABILITATION.	10.28	Highway	Interstate Maintenance	6	Fayetteville Area MPO	HI-0021	Statewide Mobility	NHPIM					2029	\$8,000,000			\$8,000,000	
CUMBERLAND	I-95	NCDOT	I-95 FROM NC 53 TO I-95 BUSINESS / US 301. PAVEMENT REHABILITATION.	8.92	Highway	Interstate Maintenance	6	Fayetteville Area MPO	HI-0022	Statewide Mobility	NHPIM					2029	\$5,800,000			\$5,800,000	
ROBESON	1-95	NCDOT	NORTH OF US 301 (MILE MARKER 22) TO CUMBERLAND COUNTY LINE (MILE MARKER 40). PAVEMENT	15.7	Highway	Interstate Maintenance	6	Lumber River RPO, Fayetteville Area MPO	I-5850	Statewide Mobility											
ROBESON	I-95	NCDOT	REHABILITATION. BRIDGE REHABILITATION, MEDIAN DRAINAGE, AND CONTROL OF ACCESS FENCE.	17.99	Highway	Interstate Maintenance	6	Lumber River RPO, Fayetteville Area MPO	I-5850A	Statewide Mobility											COMPLETED.
ROBESON	I-95	NCDOT	PAVEMENT REHABILITATION.	18.97	Highway	Interstate Maintenance	6	Lumber River RPO, Fayetteville Area MPO	I-5850B	Statewide Mobility											UNDER CONSTRUCTION.
ROBESON	I-74	NCDOT	NC 710 TO NC 41. PAVEMENT AND BRIDGE	6.2	Highway	Interstate Maintenance	6	Lumber River RPO	I-5938	Statewide											
ROBESON	1-74	NCDOT	REHABILITATION. BRIDGE REHABILITATION	13.27	Highway	Interstate Maintenance	6	Lumber River RPO	I-5938A	Mobility Statewide Mobility											COMPLETED.
ROBESON	I-74	NCDOT	PAVEMENT REHABILITATION	13.27	Highway	Interstate Maintenance	6	Lumber River RPO	I-5938B	Statewide			†		1						UNDER CONSTRUCTION.
ROBESON	I-95	NCDOT	SOUTH CAROLINA STATE LINE (MILE MARKER 0.0) TO 1-74		Highway	Interstate Maintenance	6	Lumber River RPO	I-5938B	Mobility Statewide	BGIM					2022	\$20,098,000			\$20,098,000	UNDER CONSTRUCTION.
ROBESON	1-95	NCDOT	(MILE MARKER 13). PAVEMENT REHABILITATION. MILE MARKER 13 TO MILE MARKER 22. PAVEMENT	0		Interstate Maintenance	6	Lumber River RPO	I-6064C	Mobility Statewide	NHPIM					2021	\$131,492,000				UNDER CONSTRUCTION.
WAKE, JOHNSTON,		MCDOI	REHABILITATION.	9	Highway	c.i state ivianitendince	U	Edition River RFO	1.00040	Mobility	iNITE IIVI		 		1	2021	131,492,000			ψ131,492,000	CHOCK CONSTRUCTION.
FRANKLIN, GRANVILLE, HARNETT	VARIOUS	NCDOT	INTERSECTION IMPROVEMENTS AT MULTIPLE LOCATIONS WITHIN THE CAPITAL AREA METROPOLITAN PLANNING ORGANIZATION (CAMPO) BOUNDARY.		Highway	Locally Selected	4, 5, 6	Capital Area MPO	HL-0008	Exempt											PROGRAMMED FOR PLANNING AND ENVIRONMENTAL STUDY ONLY

			BASIC PROJECT INFORMATION			1								FISC	CAL YEAR PROJECT PH	ASE SCHEDULED TO S	START				
COUNTY(S)	ROUTE/CITY	RESPONSIBLE AGENCY	DESCRIPTION	LENGTH (MILES)	MODE	FUNDING PROGRAM	DIVISION(S)	MPOs/RPOs	PROJECT ID	STI CATEGORY FUNDED	FUNDING SOURCE (SEE FUNDING SOURCES TAB FOR MORE INFO)	RIGHT-OF-WAY PROJECTED SCHEDULE	TOTAL REMAINING FUNDS NEEDED FOR RIGHT-OF-WAY	UTILITIES PROJECTED SCHEDULE	TOTAL REMAINING FUNDS NEEDED FOR UTILITIES	CONSTRUCTION PROJECTED SCHEDULE	TOTAL REMAINING FUNDS NEEDED FOR CONSTRUCTION	PROJECTED SCHEDULE FOR OTHER ACTIVITIES	TOTAL REMAINING FUNDS FOR OTHER ACTIVITIES	TOTAL REMAINING FUNDS NEEDED	COMMENT
ROBESON	PEMBROKE	PEMBROKE	CONSTRUCT IMPROVEMENTS TO CONNECT THE DOWNTOWN TO THE UNIVERSITY OF NORTH CAROLINA AT PEMBROKE TO THE WEST AND THE HEADQUARTERS OF THE LUMBEE TRIBE TO THE EAST IN PEMBROKE.	0.17	Highway	Locally Selected	6	Lumber River RPO	HL-0009	Exempt	DP, HF, L	2022	\$100,000	2022	\$930,000	2023	\$8,810,000	2021	\$350,000	\$10,190,000	UNDER CONSTRUCTION. DP FUNDS REPRESENT FEDERAL BUILD GRANT FUNDS. HF FUNDS REPRESENT STATE HIGHWAY FUNDS AND CONTINGENCY FUNDS.
CUMBERLAND, HARNETT, HOKE, ROBESON	VARIOUS	NCDOT	FAYETTEVILLE URBAN AREA METROPOLITAN PLANNING ORGANIZATION STBGDA RESERVE ACCOUNT.		Highway	Locally Selected	6, 8	Fayetteville Area MPO	HL-0026	Division 6, 8	BGDA					2022	\$73,943,000			\$73,943,000	
CUMBERLAND	NC 59 (NORTH MAIN STREET)	HOPE MILLS	REPLACE EXISTING SIDEWALK AND CONSTRUCT NEW MULTI-USE PATH ALONG NC 59 (NORTH MAIN STREET) IN HOPE MILLS.	1.5	Highway	Locally Selected	6	Fayetteville Area MPO	HL-0036	Division 6	L, TADA					2024	\$768,000	2021	\$50,000	\$818,000	
CUMBERLAND, HARNETT, HOKE, ROBESON	VARIOUS	NCDOT	UNALLOCATED CARBON REDUCTION PROGRAM FUNDS II THE FAYETTEVILLE PLANNING ORGANIZATION.	N	Highway	Locally Selected	6, 8	Fayetteville Area MPO	HL-0095	Exempt	CRPDA, L					2023	\$4,413,000			\$4,413,000	
WAKE, JOHNSTON, FRANKLIN, GRANVILLE, HARNETT	VARIOUS	NCDOT	UNALLOCATED CARBON REDUCTION PROGRAM FUNDS II THE CAPITAL AREA METROPOLITAN PLANNING ORGANIZATION.	7	Highway	Locally Selected	4, 5, 6	Capital Area MPO	HL-0105	Exempt	CRPDA, L					2023	\$12,588,000			\$12,588,000	
WAKE, JOHNSTON, FRANKLIN, GRANVILLE, HARNETT	VARIOUS	NCDOT	CAPITAL AREA METROPOLITAN PLANNING ORGANIZATION (CAMPO) SURFACE TRANSPORTATION BLOCK GRANT DIRECT ATTRIBUTABLE (DA) FUNDS - RESERVED FOR FUTURE PROGRAMMING.		Highway	Locally Selected	4, 5, 6	Capital Area MPO	U-4735	Division 4, 5, 6	BGDA					2028	\$77,938,000			\$77,938,000	
WAKE, JOHNSTON, FRANKLIN, GRANVILLE, HARNETT	VARIOUS	NCDOT	CAPITAL AREA METROPOLITAN PLANNING ORGANIZATION (CAMPO) PLANNING (PL) SUPPLEMENT.		Highway	Locally Selected	4, 5, 6	Capital Area MPO	U-4850	Division 4, 5, 6	BGDA, L							2022	\$19,000,000	\$19,000,000	FORMERLY U-9999B - IN PROGRESS
WAKE, JOHNSTON, FRANKLIN, GRANVILLE, HARNETT	VARIOUS	NCDOT	OPERATIONAL IMPROVEMENTS FOR SAFETY AND CONGESTION MITIGATION.		Highway	Locally Selected	4, 5, 6	Capital Area MPO	U-5118	Division 4, 5, 6	BGDA, L					2020	\$4,477,000			\$4,477,000	IN PROGRESS. PLANNING, DESIGN, RIGHT-O WAY AND CONSTRUCTION BY OTHERS.
CUMBERLAND, HARNETT, HOKE, ROBESON	VARIOUS	NCDOT	FAYETTEVILLE URBAN AREA PLANNING (PL) SUPPLEMENT	-	Highway	Locally Selected	6, 8	Fayetteville Area MPO	U-5207	Division 6, 8	BGDA, L							2020	\$3,250,000	\$3,250,000	IN PROGRESS.
ROBESON	NC 71		AT SR 1312 (OXENDINE SCHOOL ROAD/RED HILL ROAD). CONSTRUCT ROUNDABOUT.	0.5	Highway	NCDOT Selected (Other Selection Process)	6	Lumber River RPO	HN-0020	Region C	CRPLT5, S(M)	2025	\$150,000			2026	\$2,842,000	2024	\$408,000	\$3,400,000	
ROBESON	NC 71		AT SR 1001 (SHANNON ROAD). CONSTRUCT ROUNDABOUT.	0.5	Highway	NCDOT Selected (Other Selection Process)	6	Lumber River RPO	HN-0021	Region C	CRPLT5, S(M)	2025	\$150,000			2026	\$2,842,000	2024	\$408,000	\$3,400,000	
ROBESON	NC 130		AT NC 904. CONSTRUCT ROUNDABOUT.	0.5	Highway	NCDOT Selected (Other Selection Process)	6	Lumber River RPO	HN-0022	Region C	CRPLT5, S(M)	2025	\$150,000			2026	\$2,842,000	2024	\$408,000	\$3,400,000	
COLUMBUS	US 701 BUSINESS (MADISON STREET)		AT SR 1916 (LEE STREET), AND SR 1953 (FRANKLIN STREET). CONSTRUCT ROUNDABOUT TO REPLACE EXISTING TRAFFIC SIGNAL.	0.5	Highway	NCDOT Selected (Other Selection Process)	6	Cape Fear RPO	HN-0023	Region C	CRPLT5, S(M)	2025	\$100,000			2026	\$3,000,000	2024	\$400,000	\$3,500,000	
BLADEN	NC 410 / NC 131	DIVISION	AT NC 211 BYPASS IN BLADENBORO. REPLACE EXISTING TRAFFIC SIGNAL WITH ROUNDABOUT.	0.5	Highway	NCDOT Selected (Other Selection Process)	6	Mid-Carolina RPO	HN-0025	Exempt	CRPLT5, L					2025	\$2,375,000	2024	\$275,000	\$2,650,000	
COLUMBUS, ROBESON, CLEVELAND, ANSON, GASTON, POLK, SCOTLAND, HENDERSON, RICHMOND, RUTHERFORD, MECKLENBURG, SRUNSWICK, BUNCOMBE, UNION	US 74	NCDOT	I-40 IN ASHEVILLE TO I-140 IN WILMINGTON. IMPLEMEN BROADBAND, ITS, AND RESILIENCY IMPROVEMENTS.	T 279.24	Highway	Other		Lumber River RPO, Cape Fear RPO, Gaston-Cleveland-Lincoln MPO, Foothills RPO, French Broad River MPO, Rocky River RPO, Charlotte Regional TPO, Wilmington Urban Area MPO	HO-0002												DP REPRESENTS FEDERAL INFRA GRANT FUNDS.
ANSON, ROBESON, RICHMOND, SCOTLAND, UNION	US 74	NCDOT	EASTERN END OF MONROE BYPASS TO I-95 IN LUMBERTON. INSTALL BROADBAND AND ITS COMPONENTS INCLUDING CONNECTIONS TO SIGNAL SYSTEMS, DMS, AND CCTV.	86.48	Highway	Other	6, 8, 10	Lumber River RPO, Rocky River RPO, Charlotte Regional TPO	HO-0002B	Statewide Mobility	HSIP					2021	\$14,216,000			\$14,216,000	UNDER CONSTRUCTION. LETTING TO BE COMBINED WITH R-5777D, I-5986C, HO-0002A, AND HO-0002C. UNDER CONSTRUCTION.
COLUMBUS, ROBESON, BRUNSWICK	US 74	NCDOT	I-95 IN LUMBERTON TO I-140 IN WILMINGTON. INSTALL BROADBAND.	69.67	Highway	Other	3, 6	Cape Fear RPO, Lumber River RPO, Wilmington Urban Area MPO	HO-0002C	Statewide Mobility	HSIP					2021	\$10,456,000			\$10,456,000	UNDER CONSTRUCTION. LETTING TO BE COMBINED WITH R-5777D, I-5986C, HO-0002A, AND HO-0002B. UNDER CONSTRUCTION.
COLUMBUS, ROBESON, ANSON, SCOTLAND, RICHMOND, BRUNSWICK, UNION	US 74	NCDOT	EASTERN END OF MONROE BYPASS TO I-140 IN WILMINGTON. VULNERABILITY ASSESSMENTS, INSTALLATION OF FLOOD GAUGES, AND FLOOD MONITORING.	156.15	Highway	Other	3, 6, 8, 10	Lumber River RPO, Cape Fear RPO, Rocky River RPO, Charlotte Regional TPO, Wilmington Urban Area MPO	HO-0002D	Statewide Mobility	DP, T							2022	\$2,200,000	\$2,200,000	

			BASIC PROJECT INFORMATION	1										FIS	CAL YEAR PROJECT PH	ASE SCHEDULED TO S	START				
COUNTY(S)	ROUTE/CITY	RESPONSIBLE AGENCY	DESCRIPTION	LENGTH (MILES)	MODE	FUNDING PROGRAM	DIVISION(S)	MPOs/RPOs	PROJECT ID	STI CATEGORY FUNDED	FUNDING SOURCE (SEE FUNDING SOURCES TAB FOR MORE INFO)	RIGHT-OF-WAY PROJECTED SCHEDULE	TOTAL REMAINING FUNDS NEEDED FOR RIGHT-OF-WAY	UTILITIES PROJECTED SCHEDULE	TOTAL REMAINING FUNDS NEEDED FOR UTILITIES	CONSTRUCTION PROJECTED SCHEDULE	TOTAL REMAINING FUNDS NEEDED FOR CONSTRUCTION	PROJECTED SCHEDULE FOR OTHER ACTIVITIES	TOTAL REMAINING FUNDS FOR OTHER ACTIVITIES	TOTAL REMAINING FUNDS NEEDED	COMMENT
WAKE, IREDELL, MECKLENBURG, ROWAN, CLEVELAND, UNION, CABARRUS, GASTON, JOHNSTON, DURHAM, LINCOLN, FRANKLIN, ORANGE, CHATHAM, GRANVILLE, HARNETT	STATEWIDE TRAFFIC OPERATIONS	NCDOT	IMPLEMENT STATEWIDE TRAFFIC OPERATIONS ACTIVITIES SUCH AS TRAFFIC MANAGEMENT CENTERS, TRAVELER INFORMATION, INTELLIGENT TRANSPORTATION SYSTEMS (ITS), AND TRAFFIC INCIDENT AND EVENT MANAGEMENT IN THE TRIANGLE AND METROLINA AREAS.	,	Highway	Other	4, 5, 6, 7, 8, 9, 10, 12	Capital Area MPO, Charlotte Regional TPO, Gaston-Cleveland- Lincoln MPO, Carbarus-Rowan MPO, Durham-Chapel Hill- Carrboro MPO	HO-0010A	Statewide Mobility	CRPANY, S(M)							2023	\$4,000,000	\$4,000,000	
HAYWOOD, ROBESON	I-40 AND I-95	NCDOT	I-40 FROM TENNESSEE STATE LINE TO MM 20 AND I-95 FROM EXIT 13 TO SOUTH OF PROPOSED I-295. IMPLEMENT SYSTEM TO PROVIDE REAL TIME ALERTS IN VEHICLES WHEN DRIVERS ENCOUNTER A ROAD ANOMALY REQUIRING THEM TO TAKE DRIVING ACTION.	40 Y	Highway	Other	6, 14	Land-of-Sky RPO, Lumber River RPO	HO-0011	Statewide Mobility	DP, O							2024	\$1,972,000	\$1,972,000	DP FUNDS REPRESENT FEDERAL SMART GRANT FUNDS. O FUNDS REPRESENT IN KIND MATCH.
ROBESON	NC 72		FROM NC 41 TO NC 211 IN LUMBERTON. CONSTRUCT COMPLETE STREET IMPROVEMENTS.	2.06	Highway	Other	6	Lumber River RPO	HO-0014	Region C	DP, HSIP, S	2025	\$120,000	2025	\$110,000	2026	\$9,340,000	2024	\$1,430,000	\$11,000,000	SAFE LUMBERTON PROJECT. DP FUNDS REPRESENT FEDERAL RAISE GRANT FUNDS. S FUNDS REPRESENT SPOT SAFETY PROGRAM FUNDS FOR NON-FEDERAL MATCH.
ROBESON, CUMBERLAND, JOHNSTON, NASH, HALIFAX, WILSON, HARNETT, NORTHAMPTON	1-95	NCDOT	INSTALL BROADBAND FIBER ALONG I-95 FROM SOUTH CAROLINA LINE TO VIRGINIA STATE LINE.	181.34	Highway	Other	1, 4, 6	Upper Coastal Plain RPO, Lumber River RPO, Peanut Belt RPO, Fayetteville Area MPO, Mid- Carolina RPO, Rocky Mount Urban Area MPO	I-5986C	Statewide Mobility	DP, T					2021	\$34,667,000			\$34,667,000	UNDER CONSTRUCTION. LETTING COMBINED WITH R-5777D, HO-0002A, HO-0002B, AND HO-0002C. DP FUNDS REPRESENT FEDERAL INFRA GRANT FUNDS.
ROBESON	I-95	NCDOT	GAUGE INSTALLATION, MODELING / HYDRAULIC STUDIES, AND STRESS TESTING ALONG CORRIDOR.	9.01	Highway	Other	6	Lumber River RPO	I-6064D	Statewide Mobility	DP, T							2022	\$315,000	\$315,000	
ALAMANCE, CUMBERLAND, DURHAM, GUILFORD, WAKE, CASWELL, CHATHAM, GRANVILLE, HARNETT, HOKE, LEE, MONTGOMERY, MOORE, ORANGE, PERSON, RANDOLPH, RICHMOND, ROCKINGHAM, SCOTLAND	STATEWIDE	NCDOT	LIDAR DATA COLLECTION		Highway	Other	5, 6, 7, 8	Capital Area MPO, Durham-Chapel Hill-Carrboro MPO, Fayetteville Area MPO, Greensboro Urban Area MPO, Burlington-Graham MPO, Cabarrus-Rowan MPO, Central Pines RPO, High Point Urban Area MPO, Kerr-Tar RPO, Lumber River RPO, Mid-Carolina RPO, Northwest Piedm	M-0563D	Statewide Mobility	PROTCT							2024	\$1,285,000	\$1,285,000	
HARNETT	1-95	NCDOT	CUMBERLAND COUNTY LINE TO THE JOHNSTON COUNTY LINE. PAVEMENT REPAIR.	8.8	Highway	Pre-STI (Historic)	6	Mid-Carolina RPO	I-4906	Pre-STI (Transition)											COMPLETED. GARVEE BOND FUNDING \$3.15 MILLION; PAYBACK FY 2008 - FY 2019.
CUMBERLAND	NC 24	NCDOT	WEST OF SR 1006 (MAXWELL ROAD/CLINTON ROAD) IN CUMBERLAND COUNTY TO SR 1853 (JOHN NUNNERY ROAD).	6.15	Highway	Pre-STI (Historic)	6	Mid-Carolina RPO, Fayetteville Area MPO	R-2303A	Pre-STI (Transition)											COMPLETED.
SAMPSON, CUMBERLAND	NC 24	NCDOT	SR 1853 (JOHN NUNNERY ROAD) IN CUMBERLAND COUNTY TO SR 1404 (DOWDY ROAD) IN SAMPSON COUNTY.	6.95	Highway	Pre-STI (Historic)	3, 6	Mid-Carolina RPO	R-2303B	Pre-STI (Transition)											COMPLETED.
CUMBERLAND	I-295	NCDOT	EAST OF SR 1415 (YADKIN ROAD) TO WEST OF NC24/NC 87 (BRAGG BOULEVARD).		Highway	Pre-STI (Historic)	6	Fayetteville Area MPO	U-2519DA												COMPLETED.
CUMBERLAND, ROBESON	I-295	NCDOT	ITS FOR FAYETTEVILLE OUTER LOOP.	20.46	Highway	Pre-STI (Historic)	6	Fayetteville Area MPO, Lumber River RPO	U-2519F	Statewide Mobility	NHP					2025	\$6,000,000			\$6,000,000	
	SR 1003 (CAMDEN ROAD)	NCDOT	NC 59 (HOPE MILLS ROAD) TO SR 1007 (OWEN DRIVE) IN FAYETTEVILLE. WIDEN ROADWAY TO MULTI-LANES, PART ON NEW LOCATION.		Highway	Pre-STI (Historic)	6	Fayetteville Area MPO	U-2810	,											
CUMBERLAND	SR 1003 (CAMDEN ROAD)	NCDOT	NC 59 (HOPE MILLS ROAD) TO NC 162 (HOPE MILLS BYPASS).	1.243	Highway	Pre-STI (Historic)	6	Fayetteville Area MPO	U-2810A												COMPLETED.
CUMBERLAND	SR 1003 (CAMDEN ROAD)	NCDOT	NC 162 (HOPE MILLS BYPASS TO EAST OF CSX RAILROAD.	1.429	Highway	Pre-STI (Historic)	6	Fayetteville Area MPO	U-2810B	Pre-STI (Transition)											COMPLETED.
	SR 1340 (PROSPECT STREET/ NORTH ODUM ROAD)	NCDOT	SR 1566 (CORINTH ROAD) TO NC 711 (THIRD STREET). UPGRADE TO REDUCED CONFLICT INTERSECTIONS.	0.89	Highway	Pre-STI (Historic)	6	Lumber River RPO	U-5925	Division 6											UNDER CONSTRUCTION.
CUMBERLAND	I-295 (FAYETTEVILLE OUTER LOOP)	NCDOT	WEST OF NC 24/NC 87 (BRAGG BOULEVARD) TO I-95. FREEWAY ON NEW LOCATION WITH STRUCTURE OVER THE CAPE FEAR RIVER.	14.3	Highway	Pre-STI (Historic)	6	Fayetteville Area MPO	X-0002												
CUMBERLAND	I-295 FAYETTEVILLE OUTER LOOP	NCDOT	WEST OF NC 24/NC 87 (BRAGG BOULEVARD) TO NC 210 (MURCHISON ROAD) GRADING AND STRUCTURES	2.7	Highway	Pre-STI (Historic)	6	Fayetteville Area MPO	X-0002B												COMPLETED.
CUMBERLAND	I-295 FAYETTEVILLE OUTER LOOP	NCDOT	WEST OF NC 24/NC 87 (BRAGG BOULEVARD) TO NC 210 (MURCHISON ROAD). PAVING		Highway	Pre-STI (Historic)	6	Fayetteville Area MPO	X-0002BB												COMPLETED.
CUMBERLAND	I-295 FAYETTEVILLE OUTER LOOP	NCDOT	NC 210 (MURCHISON ROAD) TO 1.1 MILES EAST OF NC 210. GRADING AND STRUCTURES		Highway	Pre-STI (Historic)	6	Fayetteville Area MPO	X-0002BC												COMPLETED.
CUMBERLAND	I-295 FAYETTEVILLE OUTER LOOP	NCDOT	1.1 MILES EAST OF NC 210 (MURCHISON ROAD) TO EAST OF SR 1600 (MCARTHUR ROAD). GRADING AND STRUCTURES	2.6	Highway	Pre-STI (Historic)	6	Fayetteville Area MPO	X-0002CA												COMPLETED.
CUMBERLAND	I-295 FAYETTEVILLE OUTER LOOP	NCDOT	EAST OF SR 1600 (MCARTHUR ROAD) TO US 401 GRADING AND STRUCTURES		Highway	Pre-STI (Historic)	6	Fayetteville Area MPO	X-0002CB												COMPLETED.

			BASIC PROJECT INFORMATION	N										FIS	CAL YEAR PROJECT PH	ASE SCHEDULED TO	START			
											FUNDING SOURCE		TOTAL REMAINING				TOTAL REMAINING			
COUNTY(S)	ROUTE/CITY	RESPONSIBLE AGENCY	DESCRIPTION	LENGTH (MILES)	MODE	FUNDING PROGRAM	DIVISION(S)	MPOs/RPOs	PROJECT ID	STI CATEGORY FUNDED	(SEE FUNDING SOURCES TAB FOR MORE INFO)	RIGHT-OF-WAY PROJECTED SCHEDULE	FUNDS NEEDED FOR RIGHT-OF-WAY	UTILITIES PROJECTED SCHEDULE	TOTAL REMAINING FUNDS NEEDED FOR UTILITIES	CONSTRUCTION PROJECTED SCHEDULE	FUNDS NEEDED FOR CONSTRUCTION	SCHEDULE FOR FUNI	OTAL REMAINING FUNDS NEEDED	COMMENT
CUMBERLAND	I-295 FAYETTEVILLE OUTER LOOP	NCDOT	WEST OF US 401 TO EAST OF SR 1714 (RIVER ROAD).	2.928	Highway	Pre-STI (Historic)	6	Fayetteville Area MPO	X-0002DA											COMPLETED.
CUMBERLAND	I-295 FAYETTEVILLE OUTER LOOP	NCDOT	EAST OF SR 1714 (RIVER ROAD) TO WEST OF US 301.	3.474	Highway	Pre-STI (Historic)	6	Fayetteville Area MPO	X-0002DB											COMPLETED.
CUMBERLAND	I-295 FAYETTEVILLE OUTER LOOP	NCDOT	CONNECTOR FROM US 301 TO US 13.	0.843	Highway	Pre-STI (Historic)	6	Fayetteville Area MPO	X-0002DC											COMPLETED.
CUMBERLAND	I-295 FAYETTEVILLE OUTER LOOP	NCDOT	WEST OF US 301 TO EAST OF I-95.	0.97	Highway	Pre-STI (Historic)	6	Fayetteville Area MPO	X-0002DD											COMPLETED.
CUMBERLAND	I-295 FAYETTEVILLE OUTER LOOP	NCDOT	SR 1714 (RIVER ROAD) TO WEST OF US 301.	3.754	Highway	Pre-STI (Historic)	6	Fayetteville Area MPO	X-0002DF											COMPLETED.
CUMBERLAND	I-295 FAYETTEVILLE OUTER LOOP	NCDOT	EAST OF NORFOLK SOUTHERN RAILWAY TO SR 1714 (RIVER ROAD).	1.578	Highway	Pre-STI (Historic)	6	Fayetteville Area MPO	X-0002E											COMPLETED.
CUMBERLAND	I-295 FAYETTEVILLE OUTER LOOP	NCDOT	ITS FOR FAYETTEVILLE OUTER LOOP.	14.07	Highway	Pre-STI (Historic)	6	Fayetteville Area MPO	X-0002F	Pre-STI (Transition)										COMPLETED.
BLADEN, COLUMBUS CUMBERLAND, HARNETT, ROBESON	VARIOUS	NCDOT	SAFETY IMPROVEMENTS AT VARIOUS LOCATIONS IN DIVISION 6.		Highway	Safety	6	Mid-Carolina RPO, Cape Fear RPO, Lumber River RPO, Fayetteville Area MPO, Capital Area MPO	HS-2006											
CUMBERLAND	SR 1415 (YADKIN ROAD)	NCDOT	SR 1415 (YADKIN ROAD) AT US 401 (SKIBO ROAD), AT SR 1437 (SANTE FE DRIVE), AND AT SOUTHWICK DRIVE. ADI SIGNALIZED PEDESTRIAN CROSSINGS TO ALL THREE INTERSECTIONS AND UPGRADE SIGNAL AT SOUTHWICK DRIVE.		Highway	Safety	6	Fayetteville Area MPO	HS-2006A	Division 6	HSIP, TADA					2024	\$567,000		\$567,000	
ROBESON	SR 1340 (ODOM STREET / PROSPECT ROAD)	NCDOT	AT NC 711 (THIRD STREET) IN PEMBROKE. INSTALL CROSSWALKS WITH PEDISTRIAN SIGNAL HEADS AND PEDISTRIAN REFUGE ISLAND, AND UPGRADE TRAFFIC SIGNAL FROM NC 711 (THIRD STREET) TO SR 1566 (CORINTH ROAD). INSTALL RECTANGULAR RAPID FLASHING BEACONS.	0.89	Highway	Safety	6	Lumber River RPO	HS-2006AA	Region C	HSIP					2024	\$428,000		\$428,000	
CUMBERLAND, ROBESON, COLUMBUS	VARIOUS	NCDOT	I-95, US 74, US 301, NC 87, AND SR 1007. INSTALL PAVEMENT MARKING ARROWS AND RAISED PAVEMENT MARKERS ON FREEWAY/EXPRESSWAY RAMPS.		Highway	Safety	6	Lumber River RPO, Fayetteville Area MPO, Mid-Carolina RPO	HS-2006AB	Statewide Mobility	HSIP					2024	\$171,000		\$171,000	
CUMBERLAND, HARNETT	NC 210	NCDOT	FROM THE BLADEN COUNTY LINE TO NC 53 IN CUMBERLAND COUNTY AND FROM THE CUMBERLAND COUNTY LINE TO LILLINGTON CITY LIMITS IN HARNETT COUNTY, INSTALL RUMBLE STRIPS AND PAVEMENT MARKINGS.		Highway	Safety	6	Mid-Carolina RPO, Fayetteville Area MPO	HS-2006AC	Region C	HSIP					2024	\$1,170,000		\$1,170,000	
ROBESON	NC 71	NCDOT	FROM LUMBER BRIDGE CITY LIMITS TO PARKTON CITY LIMITS AND FROM PARKTON CITY LIMITS TO US 301. INSTALL RUMBLE STRIPS AND PAVEMENT MARKINGS.		Highway	Safety	6	Lumber River RPO, Fayetteville Area MPO	HS-2006AD	Region C	HSIP					2024	\$320,000		\$320,000	
ROBESON	SR 1561 (UNIVERSITY ROAD).	NCDOT	FROM NC 711 (UNIVERSITY ROAD) TO HAWK DRIVE IN PEMBROKE. INSTALL PEDESTRIAN SIGNALS AND CROSS WALKS AT VARIOUS LOCATIONS.	0.51	Highway	Safety	6	Lumber River RPO	HS-2006AE	Region C	HSIP					2024	\$250,000)	\$250,000	
CUMBERLAND	SR 1006 (PERSON STREET)	NCDOT	SR 1006 (PERSON STREET) FROM US 301 / I-95 BUSINESS (EASTERN BOULEVARD) TO JUST EAST OF WATER STREET CONVERT SECTION FROM FOUR LANES TO THREE LANES WITH INTERSECTION IMPROVEMENTS AT BROAD STREET AND EASTERN BOULEVARD IN FAYETTEVILLE.	Г. 0.34	Highway	Safety	6	Fayetteville Area MPO	HS-2006B	Division 6	HSIP					2022	\$651,000		\$651,000	UNDER CONSTRUCTION.
CUMBERLAND	NC 53 (CEDAR CREEK ROAD)	NCDOT	NC 53 (CEDAR CREEK ROAD) FROM JUST NORTH OF PLYMOUTH STREET TO JUST SOUTH OF TROY DRIVE. INSTALL MEDIAN WITH SOUTHBOUND U-TURN AND BUL OUT, SIDEWALK, AND RECTANGULAR RAPID FLASHING BEACON PEDESTRIAN CROSSING WITH REFUGE IN FAYETTEVILLE.	.B· 0.21	Highway	Safety	6	Fayetteville Area MPO	HS-2006C	Region C	HSIP	2023	\$210,000			2024	\$1,700,000		\$1,910,000	RIGHT-OF-WAY IN PROGRESS.
ROBESON	SR 1935 (HOWELL ROAD)	NCDOT	CONVERT INTERSECTION OF SR 1924 (BARKER TEN MILE ROAD) AND SR 1935 (HOWELL ROAD) TO AN ALL WAY STOP. REALIGN NORTH LEG OF SR 1005 (TOLARSVILLE ROAD) AT SR 1935 (HOWELL ROAD) AND REMOVE SOUTI LEG.	0.5	Highway	Safety	6	Lumber River RPO	HS-2006D	Division 6	HSIP	2022	\$25,000)		2023	\$428,000		\$453,000	UNDER CONSTRUCTION.
HARNETT, BLADEN, CUMBERLAND, COLUMBUS	VARIOUS	NCDOT	INSTALL LONG LIFE PAVEMENT MARKINGS AT VARIOUS LOCATIONS.		Highway	Safety	6	Mid-Carolina RPO, Fayetteville Area MPO, Cape Fear RPO	HS-2006E	Division 6	HSIP					2022	\$4,715,000		\$4,715,000	UNDER CONSTRUCTION.
COLUMBUS	NC 211	NCDOT	NC 211 FROM THE BRUNSWICK COUNTY LINE TO NC 214 INSTALL RUMBLE STRIPES.	9.48	Highway	Safety	6	Cape Fear RPO	HS-2006F	Region C	HSIP					2023	\$1,051,000)	\$1,051,000	UNDER CONSTRUCTION.
CUMBERLAND	SR 1835 (ROCK HILL ROAD)	NCDOT	SR 1835 (ROCK HILL ROAD) AT SR 1838 (DUNN ROAD) IN EASTOVER. REALIGN SR 1838 (DUNN ROAD) TO FORM A INTERSECTION WITH SR 1835 (ROCK HILL ROAD) AND REMOVE SLIP LANES.		Highway	Safety	6	Fayetteville Area MPO	HS-2006G	Division 6	HSIP					2023	\$282,000		\$282,000	UNDER CONSTRUCTION.
HARNETT	NC 27	NCDOT	NC 24/27 FROM THE MOORE COUNTY LINE AND THE NC 24/27 SPLIT, NC 27 FROM NC 24 TO LILLINGTON, NC 27 FROM US 421 TO COATS, AND NC 27 FROM COATS TO THE JOHNSTON COUNTY LINE. INSTALL RUMBLE STRIPES RUMBLE STRIPS, AND LONG-LIFE PAVEMENT MARKINGS.	i,	Highway	Safety	6	Mid-Carolina RPO	НЅ-2006Н	Region C	HSIP					2024	\$1,065,000		\$1,065,000	UNDER CONSTRUCTION.
ROBESON	NC 710	NCDOT	NC 710 AT SR 1340 (PROSPECT ROAD). CONSTRUCT ROUNDABOUT.	0.5	Highway	Safety	6	Lumber River RPO	HS-2006I	Region C	HSIP	2024	\$80,000)		2025	\$2,262,000)	\$2,342,000	
ROBESON	US 501/NC 130	NCDOT	US 501/NC 130 NEAR SR 1134 (KITCHEN ROAD). CURVE IMPROVEMENTS.	0.14	Highway	Safety	6	Lumber River RPO	HS-2006J	Region C	HSIP					2025	\$410,000)	\$410,000	
HARNETT	SR 1441 (CHALYBEATE SPRINGS ROAD)	NCDOT	FROM NC 55 TO US 401. CURVE AND PAVEMENT MARKING IMPROVEMENTS.	4.23	Highway	Safety	6	Capital Area MPO	HS-2006K	Division 6	HSIP					2025	\$822,000)	\$822,000	
BLADEN	NC 87	NCDOT	NC 87 AT SR 1004 (TAR HEEL ROAD) AND SR 1316 (TAR HEEL FERRY ROAD). REVISE TRAFFIC SIGNAL.	0.5	Highway	Safety	6	Mid-Carolina RPO	HS-2006L	Statewide Mobility	HSIP					2023	\$121,000		\$121,000	UNDER CONSTRUCTION.
BLADEN	SR 1325 (GUM SPRINGS ROAD)	NCDOT	SR 1325 (GUM SPRINGS ROAD) NEAR SR 1327. CURVE IMPROVEMENTS.	0.25	Highway	Safety	6	Mid-Carolina RPO	HS-2006M	Division 6	HSIP					2024	\$174,000		\$174,000	

			BASIC PROJECT INFORMATION	N										FISC	CAL YEAR PROJECT PH	ASE SCHEDULED TO	START			
COUNTY(S)	ROUTE/CITY	RESPONSIBLE AGENCY	DESCRIPTION	LENGTH (MILES)	MODE	FUNDING PROGRAM	DIVISION(S)	MPOs/RPOs	PROJECT ID	STI CATEGORY FUNDED	FUNDING SOURCE (SEE FUNDING SOURCES TAB FOR MORE INFO)	PROJECTED FL	REMAINING UNDS DED FOR I-OF-WAY	UTILITIES PROJECTED SCHEDULE	TOTAL REMAINING FUNDS NEEDED FOR UTILITIES	CONSTRUCTION PROJECTED SCHEDULE	TOTAL REMAINING FUNDS NEEDED FOR CONSTRUCTION	TOTAL REMAINING FUNDS FOR OTHER ACTIVITIES	TOTAL REMAINING FUNDS NEEDED	COMMENT
CUMBERLAND	SR 1596 (GLENSFORD DRIVE)	NCDOT	FROM US 401 (RAEFORD ROAD) AND SR 1400 (CLIFFDALE ROAD) IN FAYETTEVILLE. PAVEMENT MARKING AND SIGNING IMPROVEMENTS.	E 1.16	Highway	Safety	6	Fayetteville Area MPO	HS-2006N	Division 6	HSIP					2024	\$81,000		\$81,000	
CUMBERLAND	SR 1596 (GLENSFORD DRIVE)	NCDOT	SR 1596 (GLENSFORD DRIVE) AT BEREAN BAPTIST ACADEMY AND AT CHAMBERSURG ROAD IN FAYETTEVILLE. INSTALL RECTANGULAR RAPID FLASHING BEACONS WITH REFUGE ISLANDS.	0.5	Highway	Safety	6	Fayetteville Area MPO	HS-2006O	Division 6	HSIP					2024	\$250,000		\$250,000	
CUMBERLAND	SR 3950 (RAMSEY STREET)	NCDOT	SR 3950 (RAMSEY STREET) AT RAILROAD BRIDGE 250216 IN FAYETTEVILLE. INSTALL GUARDRAIL.	0.5	Highway	Safety	6	Fayetteville Area MPO	HS-2006P	Division 6	HSIP					2024	\$191,000		\$191,000	
HARNETT	SR 1532 (LANGDON ROAD)	NCDOT	SR 1532 (LANGDON ROAD) AT BRIDGE 420015. UPGRADE GUARDRAIL.	O.5	Highway	Safety	6	Mid-Carolina RPO	HS-2006Q	Division 6	HSIP	2023	\$40,000			2023	\$1,767,000		\$1,807,000	UNDER CONSTRUCTION.
ROBESON	I-95	NCDOT	I-95 FROM MILEMARKER 2.0 TO MILEMARKER 12.45. INSTALL CABLE MEDIAN BARRIER.	10.45	Highway	Safety	6	Lumber River RPO	HS-2006R	Statewide Mobility	HSIP					2024	\$815,000		\$815,000	
ROBESON	US 501	NCDOT	FROM NC 130 TO THE SCOTLAND COUNTY LINE. INSTALL RUMBLE STRIPES.	5.41	Highway	Safety	6	Lumber River RPO	HS-2006S	Region C	HSIP					2023	\$1,051,000		\$1,051,000	UNDER CONSTRUCTION.
ROBESON	NC 72	NCDOT	FROM US 74 TO NC 41 / NC 211. INSTALL RUMBLE STRIPES AND RAISED PAVEMENT MARKERS.	11.84	Highway	Safety	6	Lumber River RPO	HS-2006T	Region C	HSIP					2023	\$1,051,000		\$1,051,000	UNDER CONSTRUCTION.
ROBESON	NC 72	NCDOT	FROM NC 711 TO NC 710. INSTALL RUMBLE STRIPES AND RAISED PAVEMENT MARKERS.	14.42	Highway	Safety	6	Lumber River RPO	HS-2006U	Region C	HSIP					2023	\$1,051,000		\$1,051,000	UNDER CONSTRUCTION.
CUMBERLAND	SR 1600 (MCARTHUR ROAD)	NCDOT	SR 1600 (MCARTHUR ROAD) AT SR 1615 (ROSEHILL ROAD) STACY WEAVER ROAD) IN FAVETTEVILLE. CONSTRUCT SIGNALIZED PEDESTRIAN ACCOMMODATIONS.	0.5	Highway	Safety	6	Fayetteville Area MPO	HS-2006V	Division 6	HSIP					2024	\$190,000		\$190,000	
HARNETT, CUMBERLAND	US 401	NCDOT	BETWEEN FAYETTEVILLE AND HARNETT COUNTY (MILEPOST 20 - 27.7), BETWEEN CUMBERLAND COUNTY AND LILLINGTON (MILEPOST 0 - 9.5), AND BETWEEN LILLINGTON AND WAKE COUNTY (MILEPOST 12.5 - 22.1). INSTALL RUMBLE STRIPES WITH PAYEMENT MARKINGS AND RAISED PAYEMENT MARKERS.		Highway	Safety	6	Mid-Carolina RPO, Capital Area MPO, Fayetteville Area MPO	HS-2006W	Region C	HSIP					2024	\$975,000		\$975,000	UNDER CONSTRUCTION.
CUMBERLAND	US 401 (SKIBO ROAD)	NCDOT	AT SR 1007 (ALL AMERICAN FREEWAY) NORTHBOUND AND SOUTHBOUND RAMPS IN FAVETTEVILLE. INSTALL SIGNALIZED PEDESTRIAN ACCOMMODATIONS.	0.5	Highway	Safety	6	Fayetteville Area MPO	HS-2006X	Statewide Mobility	HSIP					2024	\$880,000		\$880,000	
HARNETT	SR 1115 (BUFFALO LAKE ROAD)	NCDOT	FROM NC 27 TO NC 87. INSTALL RUMBLE STRIPES WITH PAVEMENT MARKINGS AND RAISED PAVEMENT MARKERS.	4.57	Highway	Safety	6	Fayetteville Area MPO	HS-2006Y	Division 6	HSIP					2024	\$235,000		\$235,000	UNDER CONSTRUCTION.
CUMBERLAND	SR 1414 (BROADFOOT ROAD)	NCDOT	SR 1414 (RAEFORD ROAD/BROADFOOT AVENUE) AT ARSENAL AVENUE IN FAYETTEVILLE. INSTALL CROSSWALKS WITH PEDESTRIAN SIGNAL HEAD.		Highway	Safety	6	Fayetteville Area MPO	HS-2006Z	Division 6	HSIP					2024	\$390,000		\$390,000	
BLADEN, COLUMBUS CUMBERLAND, HARNETT, ROBESON	VARIOUS	NCDOT	VULNERABLE ROAD USER PEDESTRIAN / BICYCLE IMPROVEMENT PROGRAM IN DIVISION 6.		Highway	Safety	6	Mid-Carolina RPO, Cape Fear RPO, Lumber River RPO, Fayetteville Area MPO, Capital Area MPO	HS-2021											
BLADEN, COLUMBUS CUMBERLAND	, VARIOUS	NCDOT	VULNERABLE ROAD USER PEDESTRIAN / BICYCLE IMPROVEMENT PROGRAM.		Highway	Safety	6	Mid-Carolina RPO, Cape Fear RPO, Lumber River RPO	HS-2021DIV	Division 6	VRU					2023	\$300,000		\$300,000	
BLADEN, COLUMBUS CUMBERLAND	, VARIOUS	NCDOT	VULNERABLE ROAD USER PEDESTRIAN / BICYCLE IMPROVEMENT PROGRAM.		Highway	Safety	6	Mid-Carolina RPO, Cape Fear RPO, Lumber River RPO	HS-2021REG	Region C	VRU					2023	\$300,000		\$300,000	
BLADEN, COLUMBUS CUMBERLAND	, VARIOUS	NCDOT	VULNERABLE ROAD USER PEDESTRIAN / BICYCLE IMPROVEMENT PROGRAM.		Highway	Safety	6	Mid-Carolina RPO, Cape Fear RPO, Lumber River RPO	HS-2021SW	Statewide Mobility	VRU					2023	\$400,000		\$400,000	
BLADEN, COLUMBUS CUMBERLAND, HARNETT, ROBESON	VARIOUS	NCDOT	SAFETY IMPROVEMENTS AT VARIOUS LOCATIONS IN DIVISION 6.		Highway	Safety	6	Mid-Carolina RPO, Cape Fear RPO, Lumber River RPO, Fayetteville Area MPO, Capital Area MPO	HS-2406											PROGRAMMED FOR PRELIMINARY ENGINEERING ONLY. INDIVIDUAL PROJECTS AND FUNDING TO BE REQUESTED IN THE FUTURE AS NEEDED.
CUMBERLAND	NC 24 (BRAGG BOULEVARD)	NCDOT	US 401 (SKIBO ROAD) TO GLENVILLE AVENUE. MEDIAN AND GUARDRAIL REPLACEMENT, ADD PEDESTRIAN SIGNALS, RESURFACE PAVEMENT.	2.53	Highway	Safety	6	Fayetteville Area MPO	U-6229	Division 6	HSIP, T			2022	\$200,000	2023	\$6,500,000		\$6,700,000	UNDER CONSTRUCTION.
BLADEN, COLUMBUS CUMBERLAND, HARNETT, ROBESON	VARIOUS	NCDOT	DIVISION 6 RUMBLE STRIPS, GUARDRAIL, SAFETY AND LIGHTING IMPROVEMENTS AT SELECTED LOCATIONS.		Highway	Safety	6	Mid-Carolina RPO, Fayetteville Area MPO, Cape Fear RPO, Lumber River RPO	W-5206											DIVISION PURCHASE ORDER CONTRACT (DPOC). IN PROGRESS.
CUMBERLAND	VARIOUS	NCDOT	DIVISION 6 RUMBLE STRIPS, GUARDRAIL, SAFETY AND LIGHTING IMPROVEMENTS AT SELECTED LOCATIONS.		Highway	Safety	6	Fayetteville Area MPO	W-5206DIV	Division 6										
ROBESON, HARNETT	VARIOUS	NCDOT	DIVISION 6 RUMBLE STRIPS, GUARDRAIL, SAFETY AND LIGHTING IMPROVEMENTS AT SELECTED LOCATIONS.		Highway	Safety	6	Lumber River RPO, Mid-Carolina RPO	W-5206REG	Region C										
CUMBERLAND	VARIOUS	NCDOT	DIVISION 6 RUMBLE STRIPS, GUARDRAIL, SAFETY AND LIGHTING IMPROVEMENTS AT SELECTED LOCATIONS.		Highway	Safety	6	Fayetteville Area MPO	W-5206SW	Statewide Mobility										
CUMBERLAND	I-95 BUSINESS/US 301	NCDOT	NC 87 SOUTH TO NC 59. SAFETY IMPROVEMENTS.	7.29	Highway	Safety	6	Fayetteville Area MPO	W-5519	Region C										COMPLETED.
BLADEN, COLUMBUS CUMBERLAND, HARNETT, ROBESON	VARIOUS	NCDOT	SAFETY IMPROVEMENTS AT VARIOUS LOCATIONS IN DIVISION 6.		Highway	Safety	6	Mid-Carolina RPO, Fayetteville Area MPO, Cape Fear RPO, Lumber River RPO	W-5706											IN PROGRESS. "S" FUNDING REPRESENTS HIGH IMPACT / LOW COST (HILC) FUNDS.
BLADEN, COLUMBUS CUMBERLAND, HARNETT, ROBESON	VARIOUS	NCDOT	SAFETY IMPROVEMENTS AT VARIOUS LOCATIONS.		Highway	Safety	6	Mid-Carolina RPO, Fayetteville Area MPO, Cape Fear RPO, Lumber River RPO	W-5706DIV	Division 6	HSIP	2022	\$30,000			2020	\$375,000		\$405,000	
HARNETT	NC 27	NCDOT	CONSTRUCT ROUNDABOUT AT SR 2084 (LESLIE CAMPBELL AVENUE) INTERSECTION.	0.5	Highway	Safety	6	Mid-Carolina RPO	W-5706L	Region C	HF, HSIP			2024	\$278,000	2024	\$2,500,000		\$2,778,000	RIGHT-OF-WAY IN PROGRESS.

			BASIC PROJECT INFORMATION	N							1		I	FISC	CAL YEAR PROJECT PH	ASE SCHEDULED TO S	START				
COUNTY(S)	ROUTE/CITY	RESPONSIBLE AGENCY	DESCRIPTION	LENGTH (MILES)	MODE	FUNDING PROGRAM	DIVISION(S)	MPOs/RPOs	PROJECT ID	STI CATEGORY FUNDED	FUNDING SOURCE (SEE FUNDING SOURCES TAB FOR MORE INFO)	RIGHT-OF-WAY PROJECTED SCHEDULE	TOTAL REMAINING FUNDS NEEDED FOR RIGHT-OF-WAY	UTILITIES PROJECTED SCHEDULE	TOTAL REMAINING FUNDS NEEDED FOR UTILITIES	CONSTRUCTION PROJECTED SCHEDULE	TOTAL REMAINING FUNDS NEEDED FOR CONSTRUCTION		OTAL REMAINING JNDS FOR OTHER ACTIVITIES	TOTAL REMAINING FUNDS NEEDED	COMMENT
ROBESON	NC 710	NCDOT	AT SR 1339 (DEEP BRANCH ROAD) IN PEMBROKE. CONVERT SIGNALIZED INTERSECTION TO A ROUNDABOUT.	0.5	Highway	Safety	6	Lumber River RPO	W-5706N	Region C	CRPLT5, HF, L, T(M)					2024	\$4,221,000			\$4,221,000	RIGHT-OF-WAY IN PROGRESS.
BLADEN, COLUMBUS CUMBERLAND, HARNETT, ROBESON	VARIOUS	NCDOT	SAFETY IMPROVEMENTS AT VARIOUS LOCATIONS.		Highway	Safety	6	Mid-Carolina RPO, Fayetteville Area MPO, Cape Fear RPO, Lumber River RPO	W-5706REG	Region C	HSIP	2020	\$135,000			2020	\$519,000			\$654,000	
BLADEN, COLUMBUS CUMBERLAND, HARNETT, ROBESON	VARIOUS	NCDOT	SAFETY IMPROVEMENTS AT VARIOUS LOCATIONS.		Highway	Safety	6	Mid-Carolina RPO, Fayetteville Area MPO, Cape Fear RPO, Lumber River RPO	W-5706SW	Statewide Mobility	HSIP	2020	\$90,000			2020	\$500,000			\$590,000	
CUMBERLAND	SR 1404 (HAY STREET / MORGANTON ROAD)	NCDOT	AT THE SR 3578 (FORT BRAGG ROAD), OAKRIDGE AVENUE, AND HIGHLAND AVENUE INTERSECTION IN FAYETTEVILLE. UPGRADE TRAFFIC SIGNALS AND IMPROV PEDESTRIAN CROSSINGS.	/E 0.5	Highway	Safety	6	Fayetteville Area MPO	W-5706U	Division 6	HSIP					2025	\$100,000			\$100,000	
BLADEN, COLUMBUS CUMBERLAND, HARNETT, ROBESON	VARIOUS	NCDOT	SAFETY IMPROVEMENTS AT VARIOUS LOCATIONS IN DIVISION 6.		Highway	Safety	6	Mid-Carolina RPO, Fayetteville Area MPO, Cape Fear RPO, Lumber River RPO	W-5806												
COLUMBUS	NC 11	NCDOT	NC 11 AT SR 1740 (OLD LAKE ROAD). CONSTRUCT ROUNDABOUT.	0.5	Highway	Safety	6	Cape Fear RPO	W-5806A	Region C	HSIP	2024	\$85,000			2025	\$1,342,000			\$1,427,000	
HARNETT	SR 1117, SR 3242, SR 1615	NCDOT	SR 1117 (NURSERY ROAD) FROM NC 27 TO SR 3242 (OVERHILLS ROAD). SR 3242 (OVERHILLS ROAD) FROM N 24/87 TO SR 1117 (NURSERY ROAD). SR 1121 (RAY ROAD FROM SR 1117 (NURSERY ROAD) TO SR 3242 (OVERHILLS ROAD). WIDEN CURVES AND INSTALL RUMBLE STRIPS.	0) 11.01	Highway	Safety	6	Fayetteville Area MPO, Mid- Carolina RPO	W-5806B	Division 6	HSIP					2022	\$400,000			\$400,000	UNDER CONSTRUCTION.
CUMBERLAND	SR 1615 (ROSEHILL ROAD)	NCDOT	SR 1615 (ROSEHILL ROAD) AT TAMARACK DRIVE AND SR 1615 (ROSEHILL ROAD) AT LANDAU ROAD. CONSTRUCT MINI-ROUNDABOUTS.		Highway	Safety	6	Fayetteville Area MPO	W-5806C	Division 6	HSIP	2021	\$75,000			2023	\$3,205,000			\$3,280,000	UNDER CONSTRUCTION.
HARNETT	NC 27, SR 1581	NCDOT	NC 27 AT SR 1581 (BAILEY'S CROSSROADS) / SR 1705 (FAIRGROUND). REALIGNMENT / INTERSECTION IMPROVEMENTS.	0.5	Highway	Safety	6	Mid-Carolina RPO	W-5806D	Region C	HSIP	2021	\$100,000			2022	\$586,000			\$686,000	UNDER CONSTRUCTION.
ROBESON	NC 41 (MARTIN LUTHER KING JR DRIVE)	NCDOT	NC 41 (MARTIN LUTHER KING JR DRIVE) AT NC 72 (WEST SECOND STREET) AND SR 1599 (MARTIN LUTHER KING JR DRIVE). CONSTRUCT SIGNALIZED PEDESTRIAN CROSSINGS.		Highway	Safety	6	Lumber River RPO	W-5806E	Region C	HSIP					2022	\$315,000			\$315,000	UNDER CONSTRUCTION.
HARNETT	1-95	NCDOT	SR 1811 (BUD HAWKINS ROAD) (EXIT 70) AND SR 1001 (LONG BRANCH ROAD) (EXIT 71). IMPROVE INTERCHANGES.	1	Highway	STI (Prioritization)	6	Mid-Carolina RPO	I-5877	Statewide Mobility	Т	2023	\$3,304,000			2020	\$69,733,000			\$73,037,000	DESIGN BUILD. LETTING TO BE COMBINED WITH I-5986A. UNDER CONSTRUCTION.
HARNETT	1-95	NCDOT	US 421 (EXIT 73) AND SR 1793 (POPE ROAD) (EXIT 72). IMPROVE INTERCHANGES.	1	Highway	STI (Prioritization)	6	Mid-Carolina RPO	I-5878	Statewide Mobility	Ŧ					2022	\$78,860,000			\$78,860,000	LETTING TO BE COMBINED WITH I-5986B AND I-5883. UNDER CONSTRUCTION.
HARNETT	I-95	NCDOT	US 421 (EXIT 73) AND SR 1793 (POPE ROAD) (EXIT 72). CLEARING FOR UTILITIES.		Highway	STI (Prioritization)	6	Mid-Carolina RPO	I-5878A	Statewide Mobility	T					2020	\$139,000			\$139,000	COMPLETED.
ROBESON	I-95	NCDOT	SR 1536 (CARTHAGE ROAD/WEST CARTHAGE ROAD) (EX 19). IMPROVE INTERCHANGE.	1	Highway	STI (Prioritization)	6	Lumber River RPO	I-5879	Division 6	NHP					2021	\$15,028,000			\$15,028,000	UNDER CONSTRUCTION. PROJECT LET WITH F 6064 A, B AND C.
HARNETT	I-95	NCDOT	SR 1808 (JONESBORO ROAD) (EXIT 75) AND SR 1709 (HODGES CHAPEL ROAD) (EXIT 77). IMPROVE INTERCHANGES.	1	Highway	STI (Prioritization)	6	Mid-Carolina RPO	I-5883	Statewide Mobility	Т					2022	\$100,613,000			\$100,613,000	LETTING TO BE COMBINED WITH I-5986B AND I-5878. UNDER CONSTRUCTION.
CUMBERLAND, HARNETT, JOHNSTON	I-95	NCDOT	I-95 BUSINESS/US 301 (EXIT 56) TO I-40 (EXIT 81). WIDEN TO EIGHT LANES.	N 26	Highway	STI (Prioritization)	4, 6	Mid-Carolina RPO, Fayetteville Area MPO, Upper Coastal Plain RPO	I-5986												
CUMBERLAND, HARNETT	I-95	NCDOT	I-95 BUSINESS/US 301 (EXIT 56) TO SR 1001 (LONG BRANCH ROAD - EXIT 71). WIDEN TO EIGHT LANES.	15.76	Highway	STI (Prioritization)	6	Mid-Carolina RPO, Fayetteville Area MPO	I-5986A	Statewide Mobility	Т	2019	\$19,300,000	2023	\$2,000,000	2019	\$375,400,000			\$396,700,000	UNDER CONSTRUCTION. DESIGN BUILD PROJECT. LETTING TO BE COMBINED WITH I- 5877. DP FUNDS REPRESENT FEDERAL INFRA GRANT FUNDS.
HARNETT, JOHNSTON	I-95	NCDOT	SR 1002 (LONG BRANCH ROAD - EXIT 71) TO I-40 (EXIT 81). WIDEN TO EIGHT LANES.	10.72	Highway	STI (Prioritization)	4, 6	Mid-Carolina RPO, Upper Coastal Plain RPO	I-5986B	Statewide Mobility	T	2020	\$42,100,000	2020	\$700,000	2022	\$92,456,000			\$135,256,000	UNDER CONSTRUCTION. LETTING TO BE COMBINED WITH 1-5878 AND 1-5883.
HARNETT, JOHNSTON	I-95	NCDOT	SR 1001 (LONG BRANCH ROAD - EXIT 71) TO I-40 (EXIT 81). CLEARING FOR UTILITIES.	10.72	Highway	STI (Prioritization)	4, 6	Mid-Carolina RPO, Upper Coastal Plain RPO	I-5986BA	Statewide Mobility	Т					2020	\$144,000			\$144,000	UNDER CONSTRUCTION.
ROBESON	I-95	NCDOT	SOUTH OF US 301 TO SOUTH OF PROPOSED I-295. WIDE TO EIGHT LANES.	N 15.7	Highway	STI (Prioritization)	6	Lumber River RPO, Fayetteville Area MPO	I-5987	Region C											DP FUNDS REPRESENT FEDERAL BUILD GRANT FUNDING.
ROBESON	1-95	NCDOT	SOUTH OF US 301 TO SOUTH OF NC 20. WIDEN TO EIGH LANES.	T 10.24	Highway	STI (Prioritization)	6	Lumber River RPO	I-5987A	Region C	Т	2021	\$3,395,000	2022	\$3,075,000	2023	\$311,909,000				UNDER CONSTRUCTION. BUILD NC BOND FUNDING: \$59,000,000 FOR CONSTRUCTION PAYBACK 2023 - 2036 (FY 2022 / YR 4 SALE); \$38,000,000 FOR CONSTRUCTION PAYBACK 2025 - 2039 (FY 2025 / YR 5 SALE).
ROBESON	1-95	NCDOT	CONSTRUCT WEIGH IN MOTION STATION.	2	Highway	STI (Prioritization)	6	Lumber River RPO	I-5987AA	Region C	0					2025	\$4,300,000			\$4,300,000	O FUNDS REPRESENT STATE PRIMARY MAINTENANCE FUNDS FOR WEIGH STATIONS.
ROBESON	1-95	NCDOT	SOUTH OF NC 20 TO SOUTH OF PROPOSED I-295. WIDEN TO EIGHT LANES.	N 6.28	Highway	STI (Prioritization)	6	Lumber River RPO, Fayetteville Area MPO	I-5987B	Region C	Т	2021	\$3,581,000	2021	\$2,624,000	2023	\$357,511,000				UNDER CONSTRUCTION. BUILD NC BOND FUNDING: \$67,021,814 FOR CONSTRUCTION PAYBACK 2023 - 2036 (FY 2022 / YR 4 SALE); \$45,000,000 FOR CONSTRUCTION PAYBACK 2025 - 2039 (FY 2025 / YR 5 SALE).
ROBESON	I-95	NCDOT	GAUGE INSTALLATION, MODELING / HYDRAULIC STUDIE AND STRESS TESTING ALONG CORRIDOR.	S, 16.52	Highway	STI (Prioritization)	6	Lumber River RPO, Fayetteville Area MPO	I-5987C	Region C	DP, T							2022	\$315,000	\$315,000	
COLUMBUS, ROBESON	US 74	NCDOT	NC 41 NEAR LUMBERTON TO US 76 NEAR CHADBOURN. UPGRADE US 74 TO INTERSTATE STANDARDS.	22.71	Highway	STI (Prioritization)	6	Cape Fear RPO, Lumber River RPO	I-6011	Not Funded	Т	NOT FUNDED	\$179,000	NOT FUNDED	\$1,469,000	NOT FUNDED	\$169,100,000	NOT FUNDED	_	\$170,748,000	
ROBESON	US 74	NCDOT	CONVERT AT-GRADE INTERSECTION OF US 74 AND SR 2225 (CREEK ROAD) TO GRADE SEPARATION.	0.5	Highway	STI (Prioritization)	6	Lumber River RPO	I-6011A	Division 6	BGLT5	2025	\$70,000	2025	\$170,000	2027	\$7,700,000			\$7,940,000	

COUNTY(S)																				
	ROUTE/CITY	RESPONSIBLE AGENCY	DESCRIPTION	LENGTH (MILES)	MODE	FUNDING PROGRAM	DIVISION(S)	MPOs/RPOs	PROJECT ID	STI CATEGORY FUNDED	FUNDING SOURCE (SEE FUNDING SOURCES TAB FOR MORE INFO)	RIGHT-OF-WAY PROJECTED SCHEDULE	TOTAL REMAINING FUNDS NEEDED FOR RIGHT-OF-WAY	UTILITIES PROJECTED SCHEDULE	TOTAL REMAINING FUNDS NEEDED FOR UTILITIES	CONSTRUCTION PROJECTED SCHEDULE	TOTAL REMAINING FUNDS NEEDED FOR CONSTRUCTION	PROJECTED TOTAL REMAININ SCHEDULE FOR FUNDS FOR OTHE ACTIVITIES ACTIVITIES		G COMMENT
ROBESON I-95	5	NCDOT	MILE MARKER 13 TO MILE MARKER 22. WIDEN TO EIGHT LANES AND PAVEMENT REHABILITATION.	9	Highway	STI (Prioritization)	6	Lumber River RPO	I-6064											DP FUNDS REPRESENT FEDERAL BUILD GRANT FUNDING. PROJECT LET WITH I-5879.
ROBESON I-95	5	NCDOT	I-74 (EXIT 13) TO CARTHAGE ROAD (EXIT 19). WIDEN TO EIGHT LANES.	5.75	Highway	STI (Prioritization)	6	Lumber River RPO	I-6064A	Region C	DP, T	2021	\$3,087,000	2021	\$3,250,000	2021	\$218,371,000		\$224,708,000	0 UNDER CONSTRUCTION.
ROBESON I-95	5	NCDOT	CARTHAGE ROAD (EXIT 19) TO US 301 (FAYETTEVILLE ROAD, EXIT 22). WIDEN TO EIGHT LANES.	2.79	Highway	STI (Prioritization)	6	Lumber River RPO	I-6064B	Statewide Mobility	Т	2022	\$7,429,000	2022	\$2,025,000	2022	\$85,946,000		\$95,400,000	0 UNDER CONSTRUCTION.
SAMPSON, CUMBERLAND, NC 24 DUPLIN	24	NCDOT	WEST OF SR 1006 (MAXWELL ROAD/CLINTON ROAD) IN CUMBERLAND COUNTY TO I-40 IN DUPLIN COUNTY AT WARSAW. FOUR LANES DIVIDED, PART ON NEW LOCATION.	39.7	Highway	STI (Prioritization)	3, 6	Mid-Carolina RPO, Fayetteville Area MPO, Eastern Carolina RPO	R-2303											
BLADEN, COLUMBUS NC 87	87	NCDOT	ELIZABETHTOWN BYPASS IN BLADEN COUNTY TO US 74/US 76 IN COLUMBUS COUNTY. WIDEN TO MULTI- LANES.	30.2	Highway	STI (Prioritization)	6	Cape Fear RPO, Mid-Carolina RPO	R-2561											
BLADEN, COLUMBUS NC 87	87	NCDOT	ELIZABETHTOWN BYPASS TO SR 1730 (ELWELL FERRY ROAD) IN BLADEN COUNTY.		Highway	STI (Prioritization)	6	Mid-Carolina RPO	R-2561A	Not Funded	Т	NOT FUNDED	\$13,781,000	NOT FUNDED	\$1,654,000	NOT FUNDED	\$96,100,000	NOT FUNDED	\$111,535,000	ז
BLADEN NC 87	87	NCDOT	SR 1730 (ELWELL FERRY ROAD) IN BLADEN COUNTY TO NC 11 IN COLUMBUS COUNTY.		Highway	STI (Prioritization)	6	Cape Fear RPO, Mid-Carolina RPO	R-2561B	Not Funded	Т	NOT FUNDED	\$13,437,000	NOT FUNDED	\$1,612,000	NOT FUNDED	\$57,000,000	NOT FUNDED	\$72,049,000	٥
COLUMBUS NC 87	87	NCDOT	NC 11 TO US 74/US 76 IN COLUMBUS COUNTY.	5.99	Highway	STI (Prioritization)	6	Cape Fear RPO	R-2561C	Division 6	Т	FUNDED FOR PRELIMINARY ENGINEERING ONLY	\$26,512,000	FUNDED FOR PRELIMINARY ENGINEERING ONLY	\$4,488,000	FUNDED FOR PRELIMINARY ENGINEERING ONLY	\$85,800,000		\$116,800,000)
COLUMBUS NC 87		NCDOT NCDOT	NC 87 AT NC 11. CONSTRUCT INTERCHANGE. CONSTRUCT DETOUR ROUTE.	1	Highway Highway	STI (Prioritization) STI (Prioritization)	6 6	Cape Fear RPO Cape Fear RPO	R-2561CA R-2561CB	Region C Region C	BGLT5, T T	2020	\$3,304,000	2020	\$3,000,000	2023 2023	\$41,376,000 \$900,000			0 UNDER CONSTRUCTION. 0 UNDER CONSTRUCTION.
ROBESON NC 71		NCDOT	SR 1340 (ODOM STREET-PHILADELPHUS ROAD) IN PEMBROKE TO SR 1557 (REDMOND ROAD). WIDEN TO MULTI-LANES.	0.88	Highway	STI (Prioritization)	6	Lumber River RPO	R-4428	Region C	Т	FUNDED FOR PRELIMINARY ENGINEERING ONLY	\$9,263,000	FUNDED FOR PRELIMINARY ENGINEERING ONLY	\$1,220,000	FUNDED FOR PRELIMINARY ENGINEERING ONLY	\$11,601,000		\$22,084,000	
	701 BYPASS (MADISON STREET-	NCDOT	SOUTH OF SR 1166 (PLEASANT PLAINS ROAD) TO NORTH OF US 74/US 76 BYPASS IN WHITEVILLE. WIDEN TO MULTI-LANE FACILITY.	3.92	Highway	STI (Prioritization)	6	Cape Fear RPO	R-5020											
COLUMBUS US 70	701 BYPASS	NCDOT	SR 1166 (PLEASANT PLAINS CHURCH ROAD) TO SR 1437 (VIRGIL AVENUE).	2.18	Highway	STI (Prioritization)	6	Cape Fear RPO	R-5020A	Region C	NHP					2029	\$47,299,000		\$47,299,000	0 RIGHT-OF-WAY IN PROGRESS.
COLUMBUS US 70	701 BYPASS	NCDOT	SR 1437 (VIRGIL AVENUE) TO US 74/US 76.	1.74	Highway	STI (Prioritization)	6	Cape Fear RPO	R-5020B	Division 6	T					2022	\$32,485,000		\$32,485,000	0 UNDER CONSTRUCTION.
HARNETT, WAKE NC 55	2.55	NCDOT	JUST SOUTH OF SR 1532 (OAK GROVE CHURCH ROAD) TO NC 42 IN FUQUAY-VARINA. WIDEN TO MULTI-LANES. PART ON NEW LOCATION.	10	Highway	STI (Prioritization)	5, 6	Capital Area MPO	R-5705											
HARNETT NC 55	:55	NCDOT	JUST SOUTH OF SR 1532 (OAK GROVE CHURCH ROAD) TO NC 210. PART ON NEW LOCATION.	4.02	Highway	STI (Prioritization)	6	Capital Area MPO	R-5705A	Division 6	Т	2021	\$36,835,000	2021	\$3,100,000	2024	\$56,192,000		\$96,127,000	0 UNDER CONSTRUCTION.
WAKE, HARNETT NC 55	: 55	NCDOT	NC 210 TO SR 4809 (JICARILLA LANE). PART ON NEW LOCATION.	4.99	Highway	STI (Prioritization)	5, 6	Capital Area MPO	R-5705B	Region C	T	2021	\$35,171,000	2021	\$1,300,000	2023	\$70,722,000		\$107,193,000	0 UNDER CONSTRUCTION.
ROBESON US 74	74	NCDOT	NC 72/NC 130. UPGRADE AT-GRADE INTERSECTION TO INTERCHANGE.	1	Highway	STI (Prioritization)	6	Lumber River RPO	R-5751	Region C	Т	2021	\$325,000			2023	\$28,286,000		\$28,611,000	0 UNDER CONSTRUCTION.
COLUMBUS US 74	74	NCDOT	SR 1506 (BOARDMAN ROAD). UPGRADE AT-GRADE INTERSECTION TO AN INTERCHANGE.	1	Highway	STI (Prioritization)	6	Cape Fear RPO	R-5797	Region C	Т					2021	\$18,620,000		\$18,620,000	0 UNDER CONSTRUCTION.
COLUMBUS US 74	74/US 76	NCDOT	SR 1740 (OLD LAKE ROAD). CONVERT AT-GRADE INTERSECTION TO OVERPASS.	3	Highway	STI (Prioritization)	6	Cape Fear RPO	R-5819	Region C	Т	2021	\$346,000	2021	\$129,000	2022	\$11,665,000		\$12,140,000	COMBINE WITH R-5820. UNDER CONSTRUCTION.
COLUMBUS US 74	74 / 76	NCDOT	ADVANCED CONSTRUCTION OF TEMPORARY REDUCED CONFLICT INTERSECTIONS AT SR 1735 (CHAUNCEY TOWN ROAD) AND SR 1740 (OLD LAKE ROAD).	0.5	Highway	STI (Prioritization)	6	Cape Fear RPO	R-5819A	Region C	Т					2021	\$2,300,000		\$2,300,000	0 UNDER CONSTRUCTION.
COLUMBUS US 74	74/US 76	NCDOT	SR 1735 (CHAUNCEY TOWN ROAD). CONVERT AT-GRADE INTERSECTION TO INTERCHANGE.	1	Highway	STI (Prioritization)	6	Cape Fear RPO	R-5820	Region C	Т	2021	\$931,000	2021	\$1,297,000	2022	\$50,713,000		\$52,941,000	COMBINE WITH R-5819. UNDER CONSTRUCTION.
ROBESON NC 41	: 41 (EAST ELIZABETHTOWN PAD)	NCDOT	SR 2110 (SNAKE ROAD) TO SYCAMORE LANE. WIDEN EXISTING ROADWAY.	1.85	Highway	STI (Prioritization)	6	Lumber River RPO	R-5888	Region C	Т	FUNDED FOR PRELIMINARY ENGINEERING ONLY	\$900,000	FUNDED FOR PRELIMINARY ENGINEERING ONLY	\$300,000	FUNDED FOR PRELIMINARY ENGINEERING ONLY	\$5,800,000		\$7,000,000)
HARNETT US 40	401 (NORTH MAIN STREET)	NCDOT	PARKER LANE TO MCKINNEY PARKWAY. CONSTRUCT MEDIAN.	0.23	Highway	STI (Prioritization)	6	Mid-Carolina RPO	R-5890	Region C	Т	FUNDED FOR PRELIMINARY ENGINEERING ONLY	\$100,000	FUNDED FOR PRELIMINARY ENGINEERING ONLY	\$200,000	FUNDED FOR PRELIMINARY ENGINEERING ONLY	\$4,500,000		\$4,800,000	3
ROBESON NC 20	20	NCDOT	SR 1743 (COVINGTON FARM ROAD) TO I-95. WIDEN TO MULTI-LANES.	2.79	Highway	STI (Prioritization)	6	Lumber River RPO	R-5904	Not Funded	Т	NOT FUNDED	\$5,400,000	NOT FUNDED	\$3,400,000	NOT FUNDED	\$18,800,000	NOT FUNDED	\$27,600,000	د
ROBESON NC 41 DRIVI	41 (MARTIN LUTHER KING IVE)	NCDOT	US 74 TO MARION ROAD. WIDEN ROADWAY.	2.41	Highway	STI (Prioritization)	6	Lumber River RPO	R-5951	Not Funded	T	NOT FUNDED	\$10,500,000	NOT FUNDED	\$3,200,000	NOT FUNDED	\$18,600,000	NOT FUNDED	\$32,300,000)
HARNETT NC 55	55	NCDOT	NC 27 IN COATS TO SR 1006 (OLD STAGE ROAD (NORTH)). WIDEN ROADWAY.	3.36	Highway	STI (Prioritization)	6	Mid-Carolina RPO	R-5953	Not Funded	Т	NOT FUNDED	\$14,600,000	NOT FUNDED	\$4,600,000	NOT FUNDED	\$66,299,000	NOT FUNDED	\$85,499,000	ז
ROBESON SR 19	1945 (MEADOW ROAD)	NCDOT	SR 1984 (LINKHAW ROAD). IMPROVE INTERSECTION.	0.5	Highway	STI (Prioritization)	6	Lumber River RPO	R-5954	Not Funded	Т	NOT FUNDED	\$100,000	NOT FUNDED	\$300,000	NOT FUNDED	\$2,000,000	NOT FUNDED	\$2,400,000)
ROBESON SR 19	1997 (FAYETTEVILLE ROAD)	NCDOT	I-95 TO FARRINGTON STREET. WIDEN ROADWAY.	1.47	Highway	STI (Prioritization)	6	Lumber River RPO	R-5955	Not Funded	Т	NOT FUNDED	\$16,000,000	NOT FUNDED	\$6,900,000	NOT FUNDED	\$16,300,000	NOT FUNDED	\$39,200,000	J
CUMBERLAND, ROBESON	95 (FAYETTEVILLE OUTER LOOP)	NCDOT	I-95 SOUTH OF FAYETTEVILLE TO WEST OF NC 24/87 (BRAGG BOULEVARD). FREEWAY ON NEW LOCATION.	22.5	Highway	STI (Prioritization)	6	Fayetteville Area MPO, Lumber River RPO	U-2519											
ROBESON, CUMBERLAND	95	NCDOT	I-95 IN ROBESON COUNTY TO SOUTH OF SR 1118 (PARKTON ROAD) IN CUMBERLAND COUNTY.	1.88	Highway	STI (Prioritization)	6	Lumber River RPO	U-2519AA	Region C	NHP, S(M)					2018	\$260,442,000		\$260,442,000	DESIGN BUILD PROJECT. UNDER CONSTRUCTION. GARVEE BOND FUNDING: \$111M FOR CONSTRUCTION, PAYBACK 2018 - 2032.
CUMBERLAND I-295	95	NCDOT	SOUTH OF SR 1118 (PARKTON ROAD) TO SOUTH OF SR 1003 (CAMDEN ROAD).	4.88	Highway	STI (Prioritization)	6	Fayetteville Area MPO, Lumber River RPO	U-2519AB	Region C										DESIGN BUILD PROJECT. WORK BEING ACCOMPLISHED UNDER U-2519AA.
CUMBERLAND I-295	95	NCDOT	SOUTH OF SR 1003 (CAMDEN ROAD) TO SOUTH OF SR 1104 (STRICKLAND BRIDGE ROAD).	3.96	Highway	STI (Prioritization)	6	Fayetteville Area MPO	U-2519BA	Region C	NHP					2022	\$161,113,000		\$161,113,000	0 UNDER CONSTRUCTION.
CUMBERLAND I-295	95	NCDOT	SOUTH OF SR 1104 (STRICKLAND BRIDGE ROAD) TO SOUTH OF US 401.	0.79	Highway	STI (Prioritization)	6	Fayetteville Area MPO	U-2519BB	Region C	NHP					2022	\$55,880,000		\$55,880,000	0 UNDER CONSTRUCTION.
CUMBERLAND I-295	95	NCDOT	SOUTH OF US 401 TO SOUTH OF SR 1400 (CLIFFDALE ROAD).	2.63	Highway	STI (Prioritization)	6	Fayetteville Area MPO	U-2519CA	Statewide Mobility							_			UNDER CONSTRUCTION. DESIGN BUILD PROJECT.

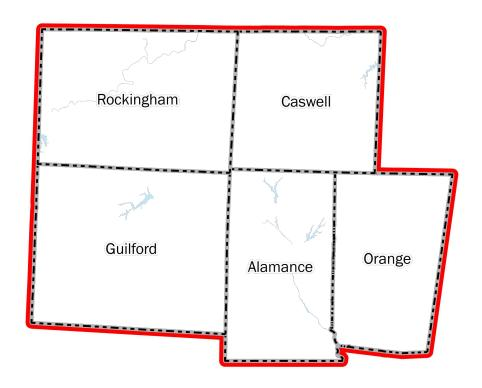
CUMBERLAND SR 1003 (CAMDEN ROAD) CUMBERLAND US 401 (RAMSEY STREET) CUMBERLAND US 401 BUSINESS NCDOT CUMBERLAND US 401 BUSINESS NCDOT CUMBERLAND US 401 BUSINESS NCDOT CUMBERLAND US 401 (RAEFORD ROAD) CUMBERLAND US 401 (RAEFORD ROAD) CUMBERLAND US 401 (RAEFORD ROAD) CUMBERLAND US 401 (RAEFORD ROAD) CUMBERLAND US 401 (RAEFORD ROAD) CUMBERLAND US 401 (RAEFORD ROAD) CUMBERLAND US 401 (RAEFORD ROAD) CUMBERLAND US 401 (RAEFORD ROAD) CUMBERLAND SR 1007 (ALL AMERICAN FREEWAY) CUMBERLAND SR 1112 (ROCKFISH ROAD) SR 1115 (GOLFVIEW ROAD) CUMBERLAND NCDOT CUMBERLAND SR 1112 (ROCKFISH ROAD) SR 1115 (GOLFVIEW ROAD) CUMBERLAND SR 1437 (SHAW ROAD) SR 1614 (SHAW MILL ROAD) SR 1614 (SHAW MILL ROAD) SR 1615 CUMBERLAND SR 1437 (SHAW ROAD) CUMBERLAND SR 1437 (SHAW ROAD) CUMBERLAND SR 1437 (SHAW ROAD) CUMBERLAND SR 1437 (SHAW ROAD) CUMBERLAND SR 1437 (SHAW ROAD) CUMBERLAND SR 1437 (SHAW ROAD) CUMBERLAND SR 1437 (SHAW ROAD) CUMBERLAND SR 1437 (SHAW ROAD) CUMBERLAND SR 1437 (SHAW ROAD) CUMBERLAND SR 1437 (SHAW ROAD) CUMBERLAND SR 1437 (SHAW ROAD) CUMBERLAND SR 1437 (SHAW ROAD) CUMBERLAND SR 1437 (SHAW ROAD) NCDOT SR 1614 (SHAW MILL RD)-SR 1615 (ROSEHILL RD-STACEY CUMBERLAND SR 1437 (SHAW ROAD) NCDOT SR 1614 (SHAW MILL RD)-SR 1615 CUMBERLAND SR 1614 (SHAW MILL RD)-SR 1615 CUMBERLAND SR 1614 (SHAW MILL RD)-SR 1615 CUMBERLAND SR 1614 (SHAW MILL RD)-SR 1615 CUMBERLAND SR 1614 (SHAW MILL RD)-SR 1615 CUMBERLAND SR 1614 (SHAW MILL RD)-SR 1615 CUMBERLAND NCDOT SR 1614 (SHAW MILL RD)-SR 1615 CUMBERLAND NCDOT SR 1614 (SHAW MILL RD)-SR 1615 CUMBERLAND NCDOT SR 1614 (SHAW MILL RDAD) NCDOT SR 1614 (SHAW MILL RD)-SR 1615 NCDOT SR 1614 (SHAW MILL RD)-SR 1615 NCDOT SR 1614 (SHAW MILL RD)-SR 1615 NCDOT SR 1614 (SHAW MILL RD)-SR 1615 NCDOT SR 1614 (SHAW MILL RD)-SR 1615 NCDOT SR 1614 (SHAW MILL RD)-SR 1615 NCDOT SR 1614 (SHAW MILL RD)-SR 1615 NCDOT SR 1614 (SHAW MILL RD)-SR 1615 NCDOT SR 1614 (SHAW MILL RD)-SR 1615 NCDOT SR 1614 (SHAW MILL RD		BASIC PROJECT INFORMATION	1										FISC	AL YEAR PROJECT PH	ASE SCHEDULED TO S	TART				
CUMBERLAND CUMBERLAND US 401 (RAMSEY STREET) CUMBERLAND US 401 BUSINESS NCDOT CUMBERLAND US 401 BUSINESS NCDOT CUMBERLAND US 401 BUSINESS NCDOT CUMBERLAND US 401 (CUFFDALE ROAD) CUMBERLAND US 401 (RAEFORD ROAD) CUMBERLAND US 401 (RAEFORD ROAD) CUMBERLAND US 401 (RAEFORD ROAD) CUMBERLAND US 401 (RAEFORD ROAD) CUMBERLAND US 401 (RAEFORD ROAD) CUMBERLAND US 401 (RAEFORD ROAD) CUMBERLAND US 401 (RAEFORD ROAD) CUMBERLAND SR 1007 (ALL AMERICAN FREEWAY) CUMBERLAND SR 1112 (ROCKFISH ROAD) SR 1115 (GOLFVIEW ROAD) CUMBERLAND NC 210 (MURCHISON ROAD) CUMBERLAND SR 1437 (SHAW ROAD) SR 1614 (SHAW MILL ROAD) SR 1614 (SHAW MILL ROAD) SR 165 CUMBERLAND SR 1614 (SHAW ROAD) CUMBERLAND SR 1614 (SHAW ROAD) CUMBERLAND SR 1614 (SHAW ROAD) CUMBERLAND SR 1614 (SHAW ROAD) CUMBERLAND SR 1614 (SHAW ROAD) CUMBERLAND SR 1614 (SHAW ROAD) CUMBERLAND SR 1614 (SHAW ROAD) CUMBERLAND SR 1614 (SHAW ROAD) CUMBERLAND SR 1614 (SHAW ROAD) CUMBERLAND SR 1614 (SHAW ROAD) NCDOT CUMBERLAND SR 1614 (SHAW ROAD) CUMBERLAND SR 1614 (SHAW ROAD) NCDOT CUMBERLAND SR 1614 (SHAW ROAD) NCDOT CUMBERLAND SR 1614 (SHAW ROAD) NCDOT CUMBERLAND SR 1614 (SHAW ROAD) NCDOT CUMBERLAND SR 1614 (SHAW ROAD) NCDOT CUMBERLAND SR 1614 (SHAW ROAD) NCDOT SR 1614 (SHAW ROAD) NCDOT CUMBERLAND SR 1614 (SHAW ROAD) NCDOT CUMBERLAND ROCOT CUMBERLAND ROCOT SR 1614 (SHAW ROAD) NCDOT NCDOT SR 1614 (SHAW ROAD) NCDOT SR 1614 (SHAW ROAD) NCDOT SR 1614 (SHAW ROAD) NCDOT SR 1614 (SHAW ROAD) NCDOT SR 1614		DESCRIPTION	LENGTH (MILES)	MODE	FUNDING PROGRAM	DIVISION(S)	MPOs/RPOs	PROJECT ID	STI CATEGORY FUNDED	FUNDING SOURCE (SEE FUNDING SOURCES TAB FOR MORE INFO)	RIGHT-OF-WAY PROJECTED SCHEDULE	TOTAL REMAINING FUNDS NEEDED FOR RIGHT-OF-WAY	UTILITIES PROJECTED SCHEDULE	TOTAL REMAINING FUNDS NEEDED FOR UTILITIES	CONSTRUCTION PROJECTED SCHEDULE	TOTAL REMAINING FUNDS NEEDED FOR CONSTRUCTION	PROJECTED SCHEDULE FOR OTHER ACTIVITIES	TOTAL REMAINING FUNDS FOR OTHER ACTIVITIES	TOTAL REMAINING FUNDS NEEDED	COMMENT
CUMBERLAND US 401 BUSINESS NCDOT TOUMBERLAND US 401 BUSINESS NCDOT L UMBERLAND US 401 (RAEFORD ROAD) CUMBERLAND SR 1007 (ALL AMERICAN FREEWAY) NCDOT CUMBERLAND SR 1112 (ROCKFISH ROAD) SR 1115 (GOLFVIEW ROAD) CUMBERLAND NC 210 (MURCHISON ROAD) CUMBERLAND SR 1437 (SHAW ROAD) SR 1614 (SHAW MILL ROAD) SR 1614 CUMBERLAND SR 1437 (SHAW ROAD) SR 1615 CUMBERLAND SR 1437 (SHAW ROAD) CUMBERLAND SR 1614 (SHAW MILL ROAD) CUMBERLAND SR 1614 (SHAW MILL ROAD) CUMBERLAND SR 1614 (SHAW MILL ROAD) CUMBERLAND SR 1614 (SHAW MILL ROAD) CUMBERLAND SR 1614 (SHAW MILL ROAD) CUMBERLAND SR 1614 (SHAW MILL ROAD) CUMBERLAND SR 1614 (SHAW MILL ROAD) CUMBERLAND SR 1614 (SHAW MILL ROAD) CUMBERLAND SR 1614 (SHAW MILL ROAD) CUMBERLAND SR 1614 (SHAW MILL ROAD) NCDOT CUMBERLAND ROESON SR 1997 (FAYETTEVILLE NCDOT CUMBERLAND NCDOT CUMBERLAND SR 1102 (GILLIS HILL ROAD) NCDOT CUMBERLAND NCDOT SR CUMBERLAND NCDOT	NCDOT :	PROPOSED FAYETTEVILLE OUTER LOOP (U-2519) TO SR 1596 (HOPE MILLS ROAD) IN FAYETTEVILLE. WIDEN TO FOUR LANES.	3.61	Highway	STI (Prioritization)	6	Fayetteville Area MPO	U-3422	Division 6	BGANY, T	2021	\$16,175,000	2021	\$2,825,000	2025	\$36,980,000			\$55,980,000	RIGHT-OF-WAY IN PROGRESS. BUILD NC BOND FUNDING: \$15,000,000 FOR CONSTRUCTION PAYBACK 2025 - 2039 (FY 2025 / YR 5 SALE).
CUMBERLAND US 401 BUSINESS NCDOT T CUMBERLAND US 401 INCDOT UMBERLAND US 401 (RAEFORD ROAD) CUMBERLAND SR 1007 (ALL AMERICAN FREEWAY) NCDOT CUMBERLAND CUMBERLAND SR 1112 (ROCKFISH ROAD) SR 1115 GOLFVIEW ROAD) CUMBERLAND NC 210 (MURCHISON ROAD) CUMBERLAND CUMBERLAND NC 210 (MURCHISON ROAD) CUMBERLAND SR 1437 (SHAW ROAD) SR 1614 (SHAW MILL ROAD) SR 16 CUMBERLAND SR 1437 (SHAW ROAD) CUMBERLAND SR 1437 (SHAW ROAD) CUMBERLAND SR 1437 (SHAW ROAD) CUMBERLAND SR 1437 (SHAW ROAD) CUMBERLAND SR 1437 (SHAW ROAD) CUMBERLAND SR 1437 (SHAW ROAD) CUMBERLAND SR 1437 (SHAW ROAD) CUMBERLAND SR 1437 (SHAW ROAD) NCDOT R CUMBERLAND SR 1614 (SHAW MILL ROAD) NCDOT SR CUMBERLAND SR 1614 (SHAW MILL ROAD) NCDOT CUMBERLAND SR 1614 (SHAW MILL ROAD) NCDOT CUMBERLAND SR 1614 (SHAW MILL ROAD) NCDOT CUMBERLAND SR 1614 (SHAW MILL ROAD) NCDOT CUMBERLAND SR 1614 (SHAW MILL ROAD) NCDOT CUMBERLAND NC 24 (NC 87 NCDOT SR CUMBERLAND NC 24 / NC 87 NCDOT SR CUMBERLAND NC 24 / NC 87 NCDOT SR CUMBERLAND NC 24 (NORTH BRAGG BOULEVARD) NCDOT SR SR CUMBERLAND NC 24 (NORTH BRAGG BOULEVARD) NCDOT SR SR SR SR SR SR SR SR SR S	NCDOT	US 401 BUSINESS (MARTIN LUTHER KING, JR. FREEWAY) TO NORTH OF SLOCUMB ROAD. WIDEN TO MULTI-LANES	8.5	Highway	STI (Prioritization)	6	Fayetteville Area MPO	U-4403												Lots, maskey.
CUMBERLAND US 401 (CUIFFDALE ROAD) CUMBERLAND SR 1400 (CUIFFDALE ROAD) CUMBERLAND CUMBERLAND US 401 (RAEFORD ROAD) CUMBERLAND US 401 (RAEFORD ROAD) CUMBERLAND US 401 (RAEFORD ROAD) CUMBERLAND US 401 (RAEFORD ROAD) CUMBERLAND CUMBERLAND SR 1007 (ALL AMERICAN FREEWAY) CUMBERLAND SR 1112 (ROCKFISH ROAD) SR 1115 CUMBERLAND CUMBERLAND CUMBERLAND SR 1112 (ROCKFISH ROAD) SR 1115 CUMBERLAND CUMBERLAND CUMBERLAND CUMBERLAND NC 210 (MURCHISON ROAD) CUMBERLAND SR 1437 (SHAW ROAD) SR 1614 CUMBERLAND CUMBERLAND SR 1437 (SHAW ROAD) SR 1614 CUMBERLAND SR 1437 (SHAW ROAD) CUMBERLAND SR 1614 (SHAW MILL ROAD) CUMBERLAND SR 1614 (SHAW MILL ROAD) CUMBERLAND SR 1614 (SHAW MILL ROAD) CUMBERLAND SR 1614 (SHAW MILL ROAD) CUMBERLAND CUMBERLAND SR 1615 (ROSEHILL RO-STACEY) CUMBERLAND CUMBERLAND SR 1997 (FAYETTEVILLE NCDOT CUMBERLAND CUMBERLAND SR 1102 (GILLIS HILL ROAD) CUMBERLAND CUMBERLAND NC 24 (NORTH BRAGG BOULEVARD) NCDOT SR CUMBERLAND NC 27/24 NCDOT SR CUMBERLAND NC 87/24 NCDOT SR CUMBERLAND NC 96 (SOUTH MAIN STREET) NCDOT SR CUMBERLAND NC 96 (SOUTH MAIN STREET) NCDOT SR CUMBERLAND NC 97/24		NC 24/210 (GROVE STREET) TO US 401 BUSINESS (MARTIN LUTHER KING, JR. FREEWAY).		Highway	STI (Prioritization)	6	Fayetteville Area MPO	U-4403A	Not Funded	Т	NOT FUNDED	\$3,121,000	NOT FUNDED		NOT FUNDED	\$7,400,000	NOT FUNDED		\$10,521,000	
CUMBERLAND SR 1400 (CLIFFDALE ROAD) NCDOT R CUMBERLAND US 401 (RAEFORD ROAD) NCDOT CUMBERLAND US 401 (RAEFORD ROAD) NCDOT CUMBERLAND US 401 (RAEFORD ROAD) NCDOT CUMBERLAND US 401 (RAEFORD ROAD) NCDOT E R CUMBERLAND SR 1007 (ALL AMERICAN FREEWAY) NCDOT CUMBERLAND SR 1112 (ROCKFISH ROAD) SR 1115 (GOLFVIEW ROAD) CUMBERLAND NC 210 (MURCHISON ROAD) NCDOT CUMBERLAND SR 1437 (SHAW ROAD) SR 1614 (SHAW MILL ROAD) SR 1614 (SHAW MILL ROAD) SR 1615 CUMBERLAND SR 1437 (SHAW ROAD) CUMBERLAND SR 1437 (SHAW ROAD) CUMBERLAND SR 1437 (SHAW ROAD) SR 1437 (SHAW ROAD) CUMBERLAND SR 1437 (SHAW ROAD) CUMBERLAND SR 1437 (SHAW ROAD) CUMBERLAND SR 1437 (SHAW ROAD) CUMBERLAND SR 1437 (SHAW ROAD) CUMBERLAND SR 1437 (SHAW ROAD) NCDOT R CUMBERLAND SR 1614 (SHAW MILL RO)-SR 1615 (ROSEHILL RD-STACEY CUMBERLAND SR 1997 (FAYETTEVILLE ROAD) NCDOT CUMBERLAND SR 1997 (FAYETTEVILLE ROAD) NCDOT CUMBERLAND SR 1102 (GILLIS HILL ROAD) NCDOT CUMBERLAND NCDOT CUMBERLAND NCDOT A SR 102 (GILLIS HILL ROAD) NCDOT CUMBERLAND NCDOT A SR 102 (GILLIS HILL ROAD) NCDOT CUMBERLAND NCDOT A SR 102 (GILLIS HILL ROAD) NCDOT CUMBERLAND NCDOT A SR 102 (GILLIS HILL ROAD) NCDOT A SR 102 (GILLIS HILL ROAD) NCDOT A SR 102 (GILLIS HILL ROAD) NCDOT SR 102 (GI	NCDOT	US 401 BUSINESS (MARTIN LUTHER KING, JR. FREEWAY) TO US 401 BYPASS.	2.5	Highway	STI (Prioritization)	6	Fayetteville Area MPO	U-4403B	Region C	NHP	FUNDED FOR PRELIMINARY ENGINEERING ONLY	\$10,123,000	FUNDED FOR PRELIMINARY ENGINEERING ONLY	\$12,020,000	FUNDED FOR PRELIMINARY ENGINEERING ONLY	\$33,003,000			\$55,146,000	
CUMBERLAND SR 1400 (CLIFFDALE ROAD) RODOT CUMBERLAND US 401 (RAEFORD ROAD) CUMBERLAND US 401 (RAEFORD ROAD) CUMBERLAND US 401 (RAEFORD ROAD) CUMBERLAND US 401 (RAEFORD ROAD) CUMBERLAND SR 1007 (ALL AMERICAN FREEWAY) CUMBERLAND SR 1112 (ROCKFISH ROAD) SR 1115 (GOLFVIEW ROAD) CUMBERLAND NCDOT CUMBERLAND NCDOT CUMBERLAND NCDOT CUMBERLAND NCDOT CUMBERLAND NC 210 (MURCHISON ROAD) NCDOT CUMBERLAND SR 1437 (SHAW ROAD) SR 1614 (SHAW MILL ROAD) SR 1615 CUMBERLAND SR 1614 (SHAW MILL RD)-SR 1615 RODOT CUMBERLAND SR 1614 (SHAW MILL RD)-SR 1615 RODOT CUMBERLAND SR 1614 (SHAW MILL RD)-SR 1615 CUMBERLAND SR 1614 (SHAW MILL RD)-SR 1615 CUMBERLAND SR 1614 (SHAW MILL RD)-SR 1615 CUMBERLAND SR 1614 (SHAW MILL RD)-SR 1615 CUMBERLAND SR 1614 (SHAW MILL RD)-SR 1615 CUMBERLAND SR 1614 (SHAW MILL RD)-SR 1615 CUMBERLAND SR 1614 (SHAW MILL RD)-SR 1615 CUMBERLAND SR 1614 (SHAW MILL RD)-SR 1615 CUMBERLAND SR 1614 (SHAW MILL RD)-SR 1615 CUMBERLAND SR 1614 (SHAW MILL RD)-SR 1615 CUMBERLAND SR 1614 (SHAW MILL RD)-SR 1615 CUMBERLAND SR 1614 (SHAW MILL RD)-SR 1615 CUMBERLAND SR 1614 (SHAW MILL RD)-SR 1615 CUMBERLAND SR 1614 (SHAW MILL RD)-SR 1615 NCDOT SR 1614 (SHAW MILL RD)-SR 1615 CUMBERLAND SR 1614 (SHAW MILL RD)-SR 1615 NCDOT SR 1614 (SHAW MILL	NCDOT	US 401 BYPASS TO NORTH OF SLOCUMB ROAD.	5.08	Highway	STI (Prioritization)	6	Fayetteville Area MPO	U-4403C	Division 6	Т	2026	\$27,002,000	2026	\$25,315,000	2029	\$34,699,000			\$87,016,000	BUILD NC BOND FUNDING: \$17,000,000 FO RIGHT-OF-WAY AND \$16,000,000 FOR UTILITIES PAYBACK 2026 - 2040 (FY 2026 / 6 SALE).
CUMBERLAND US 401 (RAEFORD ROAD) CUMBERLAND US 401 (RAEFORD ROAD) CUMBERLAND US 401 (RAEFORD ROAD) CUMBERLAND US 401 (RAEFORD ROAD) CUMBERLAND US 401 (RAEFORD ROAD) CUMBERLAND US 401 (RAEFORD ROAD) NCDOT R CUMBERLAND SR 1007 (ALL AMERICAN FREEWAY) NCDOT SR SR 1112 (ROCKFISH ROAD) SR 1115 (GOLFVIEW ROAD) CUMBERLAND NC 210 (MURCHISON ROAD) CUMBERLAND NC 210 (MURCHISON ROAD) CUMBERLAND SR 1437 (SHAW ROAD) SR 1614 (SHAW MILL ROAD) SR 1614 (SHAW MILL ROAD) SR 1615 CUMBERLAND SR 1614 (SHAW MILL RD)-SR 1615 (ROSEHILL RD-STACEY) CUMBERLAND FAYETTEVILLE NCDOT CUMBERLAND SR 1997 (FAYETTEVILLE ROAD) CUMBERLAND SR 1102 (GILLIS HILL ROAD) CUMBERLAND NCDOT CUMBERLAND NCDOT CUMBERLAND NCDOT FOR AMERICAND SR 1102 (GILLIS HILL ROAD) NCDOT CUMBERLAND NCDOT ARE CUMBERLAND NCDOT FOR AMERICAND NCDOT ARE CUMBERLAND NCDOT ARE CUMBERLAND NCDOT ARE SR 1102 (GILLIS HILL ROAD) NCDOT CUMBERLAND NCDOT ARE CUMBERLAND NCDOT ARE SR 1102 (GILLIS HILL ROAD) NCDOT CUMBERLAND NCDOT ARE SR 1102 (GILLIS HILL ROAD) NCDOT ARE CUMBERLAND NC 24 / NC 87 NCDOT CUMBERLAND NC 24 (NORTH BRAGG BOULEVARD) NCDOT SR 1997 (FAYETTEVILE NCDOT SR 1997 (FAYETTEVILE NCDOT SR 1997 (FAYETTEVILE NCDOT SR 1997 (FAYETTEVILE NCDOT SR 1997 (FAYETTEVILE ROAD) NCDOT ARE SR 1102 (GILLIS HILL ROAD) NCDOT SR 1997 (FAYETTEVILE ROAD)		MCPHERSON CHURCH ROAD TO SR 1404 (MORGANTON ROAD). WIDEN TO MULTI-LANES.	0.94	Highway	STI (Prioritization)	6	Fayetteville Area MPO	U-4404	Division 6	T	2028	\$4,391,000	2028	\$1,020,000	2030	\$10,400,000			\$15,811,000	
CUMBERLAND US 401 (RAEFORD ROAD) CUMBERLAND US 401 (RAEFORD ROAD) CUMBERLAND US 401 (RAEFORD ROAD) NCDOT E R CUMBERLAND US 401 (RAEFORD ROAD) NCDOT E R CUMBERLAND SR 1007 (ALL AMERICAN FREEWAY) NCDOT CUMBERLAND SR 1112 (ROCKFISH ROAD) SR 1115 (GOLFVIEW ROAD) CUMBERLAND NC 210 (MURCHISON ROAD) NCDOT CUMBERLAND NC 210 (MURCHISON ROAD) NCDOT CUMBERLAND SR 1437 (SHAW ROAD) SR 1614 (SHAW MILL ROAD) SR 1614 (SHAW MILL ROAD) SR 1615 (ROSEHILL RO-STACEY) CUMBERLAND SR 1614 (SHAW MILL ROAD) CUMBERLAND FAYETTEVILLE NCDOT CUMBERLAND SR 1102 (GILLIS HILL ROAD) NCDOT CUMBERLAND NCDOT CUMBERLAND NCDOT SR 1102 (GILLIS HILL ROAD) NCDOT CUMBERLAND NCDOT HARNETT NC 24 / NC 87 NCDOT SUMBERLAND NC 24 (NORTH BRAGG BOULEVARD) NCDOT SUMBERLAND NC 59 (SOUTH MAIN STREET) NCDOT SUMBERLAND NC 59 (SOUTH MAIN STREET) NCDOT SUMBERLAND NC 59 (SOUTH MAIN STREET) NCDOT SUMBERLAND NCDOT SUMBERLAND NCDOT SUMBERLAND NCDOT SUMBERLAND NC 59 (SOUTH MAIN STREET) NCDOT SUMBERLAND NCDOT NCDOT NCDOT NCDOT NCDOT NCDOT NCDOT NCDOT NCDOT NCDOT NCDOT NCDOT NCDOT NCDO	NCDOT	SR 3569 (OLD RAEFORD ROAD) TO EAST OF SR 3828 (ROBESON STREET) IN FAYETTEVILLE. CONSTRUCT	6	Highway	STI (Prioritization)	6	Fayetteville Area MPO	U-4405	Division 6											RIGHT OF WAY IN PROGRESS.
CUMBERLAND SR 1007 (ALL AMERICAN FREEWAY) SR 1007 (ALL AMERICAN FREEWAY) NCDOT SR 1112 (ROCKFISH ROAD) SR 1115 CUMBERLAND SR 1112 (ROCKFISH ROAD) SR 1115 NCDOT CUMBERLAND NC 210 (MURCHISON ROAD) NCDOT L CUMBERLAND NC 210 (MURCHISON ROAD) NCDOT SR 1437 (SHAW ROAD) SR 1614 (SHAW MILL ROAD) SR 1614 CUMBERLAND SR 1437 (SHAW ROAD) SR 1614 CUMBERLAND SR 1437 (SHAW ROAD) CUMBERLAND SR 1614 (SHAW MILL RD)-SR 1615 (ROSEHILL RD-STACEY) CUMBERLAND FAYETTEVILLE NCDOT CUMBERLAND SR 1997 (FAYETTEVILLE ROAD) NCDOT CUMBERLAND SR 1102 (GILLIS HILL ROAD) NCDOT CUMBERLAND NCDOT CUMBERLAND NCDOT SR 1102 (GILLIS HILL ROAD) NCDOT CUMBERLAND NCDOT SR 1102 (GILLIS HILL ROAD) NCDOT SUMBERLAND NCDOT SUMBERLAND NC 24 / NC 87 NCDOT SUMBERLAND NC 24 / NC 87 NCDOT SUMBERLAND NC 24 (NORTH BRAGG BOULEVARD) NC 59 (SOUTH MAIN STREET) NCDOT SUMBERLAND NC 59 (SOUTH MAIN STREET) NCDOT SUMBERLAND NC 59 (SOUTH MAIN STREET)		ACCESS MANAGEMENT IMPROVEMENTS. OLD RAEFORD ROAD TO EAST OF BUNCE ROAD.	2.22	Highway	STI (Prioritization)	6	Fayetteville Area MPO	U-4405A	Division 6	BGANY					2022	\$35,403,000			\$35,403,000	UNDER CONSTRUCTION.
CUMBERLAND SR 1007 (ALL AMERICAN FREEWAY) NCDOT SR 1112 (ROCKFISH ROAD) SR 1115 NCDOT CUMBERLAND SR 1112 (ROCKFISH ROAD) SR 1115 NCDOT (GOLFVIEW ROAD) CUMBERLAND NC 210 (MURCHISON ROAD) NCDOT L CUMBERLAND SR 1437 (SHAW ROAD) SR 1614 (SHAW MILL ROAD) SR 164 CUMBERLAND SR 1437 (SHAW ROAD) SR 1651 CUMBERLAND SR 1437 (SHAW ROAD) SR 1614 CUMBERLAND SR 1437 (SHAW ROAD) CUMBERLAND SR 1614 (SHAW MILL RD)-SR 1615 NCDOT R CUMBERLAND SR 1614 (SHAW MILL RD)-SR 1615 NCDOT SR CUMBERLAND SR 1614 (SHAW MILL RD)-SR 1615 NCDOT SR CUMBERLAND SR 1614 (SHAW MILL RD)-SR 1615 NCDOT SR CUMBERLAND SR 1614 (SHAW MILL RD)-SR 1615 NCDOT SR CUMBERLAND SR 1614 (SHAW MILL RD)-SR 1615 NCDOT SR CUMBERLAND SR 1614 (SHAW MILL RD)-SR 1615 NCDOT SR CUMBERLAND SR 1614 (SHAW MILL RD)-SR 1615 NCDOT SR CUMBERLAND SR 1614 (SHAW MILL RD)-SR 1615 NCDOT SR CUMBERLAND SR 1614 (SHAW MILL RD)-SR 1615 NCDOT SR CUMBERLAND NCDOT SR CUMBERLAND NCDOT SR SR SR SR SR SR SR SR SR S	NCDOT	EAST OF BUNCE ROAD TO EAST OF GLENSFORD DRIVE.	1.61	Highway	STI (Prioritization)	6	Fayetteville Area MPO	U-4405B	Division 6	BGANY					2025	\$23,098,000			\$23,098,000	
CUMBERLAND SR 1007 (ALL AMERICAN FREEWAY) SR 1007 (ALL AMERICAN FREEWAY) CUMBERLAND SR 1112 (ROCKFISH ROAD) SR 1115 RODOT (GOLFVIEW ROAD) NCDOT L CUMBERLAND NC 210 (MURCHISON ROAD) NCDOT L CUMBERLAND SR 1437 (SHAW ROAD) SR 1614 (SHAW MILL ROAD) SR 164 CUMBERLAND SR 1437 (SHAW ROAD) SR 165 CUMBERLAND SR 1437 (SHAW ROAD) SR 164 (SHAW MILL RD)-SR 1615 RODOT CUMBERLAND SR 1614 (SHAW MILL RD)-SR 1615 RODOT CUMBERLAND FAYETTEVILLE NCDOT FROBESON SR 1997 (FAYETTEVILLE ROAD) NCDOT CUMBERLAND SR 1102 (GILLIS HILL ROAD) NCDOT CUMBERLAND SR 1102 (GILLIS HILL ROAD) NCDOT CUMBERLAND NCDOT FROBESON CUMBERLAND NCDOT FROBESON CUMBERLAND SR 1102 (GILLIS HILL ROAD) NCDOT FROBESON CUMBERLAND NCDOT FROBESON CUMBERLAND NCDOT FROBESON CUMBERLAND NCDOT FROBESON CUMBERLAND NCDOT FROBESON CUMBERLAND NCDOT FROBESON SR 102 (GILLIS HILL ROAD) NCDOT FROBESON CUMBERLAND NCDOT FROBESON CUMBERLAND NCDOT FROBESON SR 102 (GILLIS HILL ROAD) NCDOT FROBESON CUMBERLAND NCDOT SR 102 (GILLIS HILL ROAD) NCDOT FROBESON SR 102 (GILLIS HILL ROAD) NCDOT FROBESON SR 102 (GILLIS HILL ROAD) NCDOT FROBESON SR 102 (GILLIS HILL ROAD) NCDOT FROBESON SR 102 (GILLIS HILL ROAD) NCDOT FROBESON SR 102 (GILLIS HILL ROAD) NCDOT SR 102 (GILLIS H		EAST OF SR 1596 (GLENSFORD DRIVE) TO EAST OF ROBESON STREET.	2.38	Highway	STI (Prioritization)	6	Fayetteville Area MPO	U-4405C	Division 6	BGANY					2026	\$41,401,000			\$41,401,000	
CUMBERLAND SR 1112 (ROCKFISH ROAD) SR 1115 (GOLFVIEW ROAD) REAL (GOLFVIEW ROAD) CUMBERLAND NC 210 (MURCHISON ROAD) NC DOT L CUMBERLAND SR 1437 (SHAW ROAD) SR 1614 (SHAW MILL ROAD) SR 1614 CUMBERLAND SR 1437 (SHAW ROAD) SR 1614 CUMBERLAND SR 1437 (SHAW ROAD) CUMBERLAND SR 1614 (SHAW MILL RD)-SR 1615 (ROSEHILL RD-STACEY) CUMBERLAND FAYETTEVILLE NCDOT ROBESON SR 1997 (FAYETTEVILLE ROAD) NCDOT CUMBERLAND SR 1102 (GILLIS HILL ROAD) NCDOT CUMBERLAND CUMBERLAND NCDOT CUMBERLAND NCDOT CUMBERLAND NCDOT AR CUMBERLAND NCDOT AR CUMBERLAND NCDOT AR CUMBERLAND NCDOT AR CUMBERLAND NCDOT AR CUMBERLAND NCDOT AR CUMBERLAND NCDOT AR CUMBERLAND NCDOT AR CUMBERLAND NCDOT AR CUMBERLAND NCDOT AR CUMBERLAND NCDOT AR CUMBERLAND NC 24 / NC 87 NCDOT NCDOT NCDOT AR CUMBERLAND NC 24 (NORTH BRAGG BOULEVARD) NCDOT		SR 1151 (OWEN DRIVE) TO NORTH OF SR 1437 (SANTA FE DRIVE). ADD ADDITIONAL LANES.	4.66	Highway	STI (Prioritization)	6	Fayetteville Area MPO	U-4414	Region C	NHP	FUNDED FOR PRELIMINARY ENGINEERING ONLY	\$1,548,000	FUNDED FOR PRELIMINARY ENGINEERING ONLY	\$919,000	FUNDED FOR PRELIMINARY ENGINEERING ONLY	\$67,101,000			\$69,568,000	
CUMBERLAND NC 210 (MURCHISON ROAD) CUMBERLAND NC 210 (MURCHISON ROAD) NCDOT R SR 1437 (SHAW ROAD) SR 1614 (SHAW MILL ROAD) SR 1614 (CHAW MILL ROAD) SR 1615 CUMBERLAND SR 1437 (SHAW ROAD) CUMBERLAND SR 1614 (SHAW MILL RD)-SR 1615 (ROSEHILL RD-STACEY CUMBERLAND FAYETTEVILLE NCDOT R ROBESON SR 1997 (FAYETTEVILLE ROAD) NCDOT CUMBERLAND SR 1102 (GILLIS HILL ROAD) NCDOT CUMBERLAND SR 1102 (GILLIS HILL ROAD) NCDOT CUMBERLAND NCDOT FOR STATE OF THE ST	NCDOT	SR 1112 (ROCKFISH ROAD) FROM SR 1115 (GOLFVIEW ROAD) TO SR 1596 (MAIN STREET) AND SR 1115 (GOLFVIEW ROAD) FROM SR 1112 (ROCKFISH ROAD) TO SR 1596 (MAIN STREET). WIDEN TO FOUR LANES.	1.05	Highway	STI (Prioritization)	6	Fayetteville Area MPO	U-4709	Division 6	Т	2022	\$9,556,000	2022	\$1,575,000	2024	\$22,251,000			\$33,382,000	RIGHT-OF-WAY IN PROGRESS.
CUMBERLAND SR 1437 (SHAW ROAD) SR 1614 (SHAW MILL ROAD) SR 1614 CUMBERLAND SR 1437 (SHAW ROAD) SR 1614 CUMBERLAND SR 1437 (SHAW ROAD) SR 1614 (SHAW MILL ROAD) SR 1615 CUMBERLAND SR 1614 (SHAW MILL RD)-SR 1615 (ROSEHILL RD-STACEY CUMBERLAND FAYETTEVILLE NCDOT FROBESON SR 1997 (FAYETTEVILLE ROAD) CUMBERLAND, HOKE SR 1102 (GILLIS HILL ROAD) NCDOT CUMBERLAND SR 1102 (GILLIS HILL ROAD) NCDOT CUMBERLAND NCDOT FROBESON SR 1102 (GILLIS HILL ROAD) NCDOT CUMBERLAND NCDOT FROBESON SR 1102 (GILLIS HILL ROAD) NCDOT CUMBERLAND NCDOT SR 1102 (GILLIS HILL ROAD) NCDOT SR 1102 (GILLIS HIL	NCDOL	I-295 TO SOUTH OF US 401 BYPASS. ADD ADDITIONAL LANES.	2.33	Highway	STI (Prioritization)	6	Fayetteville Area MPO	U-4900	Exempt	BGDA, S(M)	2023	\$10,600,000	2023	\$15,000,000	2026	\$23,300,000			\$48,900,000	RIGHT-OF-WAY IN PROGRESS. PROJECT IS II EXEMPT CATEGORY BECAUSE STP-DA FUND ARE BEING USED ON REGIONAL CATEGORY PROJECT.
CUMBERLAND SR 1437 (SHAW ROAD) SR 1614 (SHAW MILL ROAD) SR 16 CUMBERLAND SR 1437 (SHAW ROAD) CUMBERLAND SR 1614 (SHAW MILL RD)-SR 1615 (ROSEHILL RD)-STACEY CUMBERLAND FAYETTEVILLE NCDOT FROBESON SR 1997 (FAYETTEVILLE ROAD) CUMBERLAND, HOKE SR 1102 (GILLIS HILL ROAD) CUMBERLAND SR 1102 (GILLIS HILL ROAD) CUMBERLAND, HOKE SR 1102 (GILLIS HILL ROAD) CUMBERLAND CUMBERLAND NCDOT FROBESON CUMBERLAND SR 1102 (GILLIS HILL ROAD) CUMBERLAND NCDOT FROBESON CUMBERLAND NCDOT FROBESON CUMBERLAND NCDOT FROBESON CUMBERLAND NCDOT FROBESON CUMBERLAND NCDOT SS NCDOT HARNETT NC 24 (NORTH BRAGG BOULEVARD) NCDOT SS NCDO	NCDOT	LANGDON STREET TO US 401 BYPASS. MODERNIZE ROADWAY.	1.79	Highway	STI (Prioritization)	6	Fayetteville Area MPO	U-5015	Not Funded	Т	NOT FUNDED	\$14,900,000	NOT FUNDED	\$2,200,000	NOT FUNDED	\$8,300,000	NOT FUNDED		\$25,400,000	
CUMBERLAND SR 1437 (SHAW RUAD) R 1437 (SHAW RUAD) R 1614 (SHAW MILL RD)-SR 1615 (ROSEHILL RD-STACEY CUMBERLAND FAYETTEVILLE NCDOT FAVETTEVILLE NCDOT FAYETTEVILLE NCDOT SR 1997 (FAYETTEVILLE ROAD) NCDOT CUMBERLAND, HOKE SR 1102 (GILLIS HILL ROAD) NCDOT CUMBERLAND SR 1102 (GILLIS HILL ROAD) NCDOT CUMBERLAND NCDOT FAYETTEVILLE NCDOT FAYETTEVILLE NCDOT FAYETTEVILLE NCDOT FAYETTEVILLE NCDOT FAYETTEVILLE NCDOT FAYETTEVILLE NCDOT FAYETTEVILLE NCDOT FAYETTEVILLE NCDOT FAYETTEVILLE NCDOT STATEMENT	NCDOT	NC 24 (BRAGG BOULEVARD) TO US 401 (RAMSEY STREET) WIDEN ROADWAY AND CONSTRUCT PART ON NEW LOCATION.	3.6	Highway	STI (Prioritization)	6	Fayetteville Area MPO	U-5101	Division 6											
CUMBERLAND ROBESON SR 1997 (FAYETTEVILLE ROBESON SR 1997 (FAYETTEVILLE ROAD) CUMBERLAND, HOKE SR 1102 (GILLIS HILL ROAD) CUMBERLAND SR 1102 (GILLIS HILL ROAD) CUMBERLAND CUMBERLAND NCDOT CUMBERLAND NCDOT CUMBERLAND NCDOT CUMBERLAND NCDOT SR NCDOT SR NCDOT A CUMBERLAND NC 24 / NC 87 NCDOT CUMBERLAND NC 24 (NORTH BRAGG BOULEVARD) NCDOT SR NCDOT NCDOT SR NCDOT SR NCDOT SR NCDOT SR NCDOT SR NCDOT SR NCDOT SR NCDOT SR NCDOT SR NCDOT SR NCDOT SR NCDOT SR NCDOT NCDOT SR NCDOT NCDOT SR NCDOT NCDOT SR NCDOT SR NCDOT SR NCDOT SR NCDOT NCDOT SR NCDOT NCDOT SR NCDOT SR NCDOT SR NCDOT NCDOT SR NCDOT NCDOT SR NCDOT NCDOT SR NCDOT NCDOT SR NCDOT NCD		NC 24 (BRAGG BOULEVARD) TO NC 210 (MURCHISON ROAD). INTERCONNECT AND WIDEN TO MULTI-LANES.	1.89	Highway	STI (Prioritization)	6	Fayetteville Area MPO	U-5101A	Division 6	Т	2026	\$22,090,000	2026	\$9,167,000	2028	\$36,601,000			\$67,858,000	BUILD NC BOND FUNDING: \$15,000,000 FO RIGHT-OF-WAY AND \$5,000,000 FOR UTILITIES PAYBACK 2026-2040 (FY 2026 / YI 6 SALE).
ROBESON SR 1997 (FAYETTEVILLE ROAD) NCDOT SF CUMBERLAND, HOKE SR 1102 (GILLIS HILL ROAD) NCDOT U CUMBERLAND SR 1102 (GILLIS HILL ROAD) NCDOT SR CUMBERLAND, HOKE SR 1102 (GILLIS HILL ROAD) NCDOT SR CUMBERLAND NC 24 / NC 87 NCDOT SR CUMBERLAND NC 24 (NORTH BRAGG BOULEVARD) NCDOT SR HARNETT NC 87/24 NCDOT SR CUMBERLAND NC 59 (SOUTH MAIN STREET) NCDOT SR CUMBERLAND NC 59 (SOUTH MAIN STREET) NCDOT SR CUMBERLAND NC 59 (SOUTH MAIN STREET) NCDOT SR CUMBERLAND NC 59 (SOUTH MAIN STREET)		NC 210 (MURCHISON ROAD) TO US 401 (RAMSEY STREET). INTERCONNECT AND WIDEN TO MULTI-LANES.		Highway	STI (Prioritization)	6	Fayetteville Area MPO	U-5101B	Not Funded	Т	NOT FUNDED	\$38,500,000	NOT FUNDED	\$21,445,000	NOT FUNDED	\$36,300,000	NOT FUNDED		\$96,245,000	
ROBESON SR 1997 (FAYETTEVILLE ROAD) NCDOT CUMBERLAND, HOKE SR 1102 (GILLIS HILL ROAD) NCDOT CUMBERLAND SR 1102 (GILLIS HILL ROAD) NCDOT CUMBERLAND, HOKE SR 1102 (GILLIS HILL ROAD) NCDOT CUMBERLAND NC 24 / NC 87 NCDOT CUMBERLAND NC 24 (NORTH BRAGG BOULEVARD) NCDOT HARNETT NC 87/24 NCDOT CUMBERLAND NC 59 (SOUTH MAIN STREET) NCDOT SOUTHWARD NC 59 (SOUTH MAIN STREET)	NCDOT	FAYETTEVILLE COMPUTERIZED TRAFFIC SIGNAL SYSTEM.	0	Highway	STI (Prioritization)	6	Fayetteville Area MPO	U-5742	Region C	Т					2019	\$735,000			\$735,000	COMPLETED. BUILD NC BOND FUNDING: \$574,684 FOR CON PAYBACK 2019 - 2033 (I 2019 / YR 1 SALE).
CUMBERLAND, HOKE SR 1102 (GILLIS HILL ROAD) CUMBERLAND SR 1102 (GILLIS HILL ROAD) CUMBERLAND, HOKE SR 1102 (GILLIS HILL ROAD) CUMBERLAND NC 24 / NC 87 NC DOT CUMBERLAND NC 24 (NORTH BRAGG BOULEVARD) HARNETT NC 87/24 NC DOT SUMBERLAND NC 59 (SOUTH MAIN STREET) NC DOT SUMBERLAND NC 59 (SOUTH MAIN STREET)	NCDOL	FARRINGTON STREET TO EAST 22ND STREET. WIDEN TO SIX LANES AND MODERNIZE ROADWAY.	1.26	Highway	STI (Prioritization)	6	Lumber River RPO	U-5797	Division 6	T	2023	\$8,200,000	2023	\$2,600,000	2025	\$33,799,000			\$44,599,000	RIGHT-OF-WAY IN PROGRESS.
CUMBERLAND SR 1102 (GILLIS HILL ROAD) NCDOT F CUMBERLAND, HOKE SR 1102 (GILLIS HILL ROAD) NCDOT F CUMBERLAND NC 24 / NC 87 NCDOT S GUMBERLAND NC 24 (NORTH BRAGG BOULEVARD) HARNETT NC 87/24 NCDOT S CUMBERLAND NC 59 (SOUTH MAIN STREET) NCDOT S CUMBERLAND NC 59 (SOUTH MAIN STREET)	NCDOT	US 401 (RAEFORD ROAD) TO SR 1418 (LINDSAY ROAD). WIDEN TO FOUR LANES.	2.4	Highway	STI (Prioritization)	6, 8	Fayetteville Area MPO	U-5798	Division 6, 8											COORDINATE WITH U-5753, U-5857, AND U
CUMBERLAND NC 24 / NC 87 NCDOT CUMBERLAND NC 24 / NC 87 NCDOT CUMBERLAND NC 24 (NORTH BRAGG BOULEVARD) HARNETT NC 87/24 NCDOT CUMBERLAND NC 59 (SOUTH MAIN STREET) CUMBERLAND NC 59 (SOUTH MAIN STREET)	NCDOT 4	RFOM NORTH OF SR 1112 (STONEY POINT ROAD) TO US 401 (RAEFORD ROAD). WIDEN TO FOUR LANES AND REPLACE BRIDGE 250075 OVER LITTLE ROCKFISH CREEK.	1.07	Highway	STI (Prioritization)	6	Fayetteville Area MPO	U-5798A	Division 6	Т	2020	\$9,322,000	2020	\$475,000	2022	\$26,036,000			\$35,833,000	under construction.
CUMBERLAND NC 24 / NC 87 NCDOT II CUMBERLAND NC 24 (NORTH BRAGG BOULEVARD) NCDOT S HARNETT NC 87/24 NCDOT S CUMBERLAND NC 59 (SOUTH MAIN STREET) NCDOT S V		FROM SR 1418 (LINDSAY ROAD) TO NORTH OF SR 1112 (STONEY POINT ROAD). WIDEN TO FOUR LANES.	1.21	Highway	STI (Prioritization)	6, 8	Fayetteville Area MPO	U-5798B	Division 6, 8	Т	2024	\$3,700,000	2024	\$710,000	2026	\$15,500,000			\$19,910,000	RIGHT-OF-WAY IN PROGRESS.
HARNETT NC 87/24 NCDOT II CUMBERLAND NC 59 (SOUTH MAIN STREET) NCDOT S V	NCDOT	SR 1451 (MANCHESTER ROAD) TO NC 210 (LILLINGTON HIGHWAY). IMPROVE EXISTING MULTI-LANE FACILITY BY ADDING ACCESS MANAGEMENT AND OTHER IMPROVEMENTS.	1.21	Highway	STI (Prioritization)	6	Fayetteville Area MPO	U-5802	Division 6	Т	FUNDED FOR PRELIMINARY ENGINEERING ONLY	\$33,200,000	FUNDED FOR PRELIMINARY ENGINEERING ONLY	\$4,800,000	FUNDED FOR PRELIMINARY ENGINEERING ONLY	\$25,100,000			\$63,100,000	
CUMBERLAND NC 59 (SOUTH MAIN STREET) NCDOT S	NCDOT	SR 1451 (MANCHESTER ROAD). CONSTRUCT INTERCHANGE.	1	Highway	STI (Prioritization)	6	Fayetteville Area MPO	U-5930	Statewide Mobility	Т	FUNDED FOR PRELIMINARY ENGINEERING ONLY	\$22,400,000	FUNDED FOR PRELIMINARY ENGINEERING ONLY	\$7,500,000 '	FUNDED FOR PRELIMINARY ENGINEERING ONLY	\$67,500,000			\$97,400,000	
UUMBERLAND INC 59 (SOUTH MAIN STREET) NCDOT V		SR 1117 (NURSERY ROAD). INTERSECTION IMPROVEMENTS.	0.5	Highway	STI (Prioritization)	6	Fayetteville Area MPO	U-5933	Statewide Mobility	BGDA, S(M), T	2023	\$17,000	2023	\$23,000	2023	\$3,345,000			\$3,385,000	UNDER CONSTRUCTION.
		SR 1243 (SHIPMAN ROAD) TO SR 1118 (PARKTON ROAD). WIDEN TO MULTI-LANES.	1.19	Highway	STI (Prioritization)	6	Fayetteville Area MPO	U-6001	Region C	Т	FUNDED FOR PRELIMINARY ENGINEERING ONLY	\$700,000	FUNDED FOR PRELIMINARY ENGINEERING ONLY	\$1,028,000	FUNDED FOR PRELIMINARY ENGINEERING ONLY	\$10,699,000			\$12,427,000	
		STRICKLAND BRIDGE ROAD TO GOLFVIEW ROAD. WIDEN TO MULTI-LANES.	5.8	Highway	STI (Prioritization)	6	Fayetteville Area MPO	U-6072												
CUMBERLAND SR 1112 (ROCKFISH ROAD) NCDOT S	NCDOT 5	SR 1102 (GILLIS HILL ROAD) TO CAMDEN ROAD. CAMDEN ROAD TO GOLFVIEW ROAD.	4.8	Highway	STI (Prioritization) STI (Prioritization)	6	Fayetteville Area MPO Fayetteville Area MPO	U-6072A U-6072B	Not Funded Not Funded	T T	NOT FUNDED NOT FUNDED	\$13,600,000 \$10,400,000		\$4,960,000 \$1,100,000	NOT FUNDED	\$24,500,000 \$4,300,000			\$43,060,000 \$15,800,000	
CLIMBERLAND FISHER ROAD NCDOT S	NCDOT	SR 1104 (STRICKLAND BRIDGE ROAD) TO NC 162 (BINGHAM DRIVE). WIDEN TO MULTI-LANES.	2.1	Highway Highway	STI (Prioritization)	6	Fayetteville Area MPO	U-6073	Division 6	BGANY	2026	\$10,400,000		\$1,100,000	2028	\$25,100,000	INOTTONDED		\$15,800,000	

			BASIC PROJECT INFORMATION	N				-					-	FISC	CAL YEAR PROJECT PH	ASE SCHEDULED TO	START				
COUNTY(S)	ROUTE/CITY	RESPONSIBLE AGENCY	DESCRIPTION	LENGTH (MILES)	MODE	FUNDING PROGRAM	DIVISION(S)	MPOs/RPOs	PROJECT ID	STI CATEGORY FUNDED	FUNDING SOURCE (SEE FUNDING SOURCES TAB FOR MORE INFO)	RIGHT-OF-WAY PROJECTED SCHEDULE	TOTAL REMAINING FUNDS NEEDED FOR RIGHT-OF-WAY	UTILITIES PROJECTED SCHEDULE	TOTAL REMAINING FUNDS NEEDED FOR UTILITIES	CONSTRUCTION PROJECTED SCHEDULE	TOTAL REMAINING FUNDS NEEDED FOR CONSTRUCTION	PROJECTED SCHEDULE FOR OTHER ACTIVITIES	TOTAL REMAINING FUNDS FOR OTHER ACTIVITIES	TOTAL REMAINING FUNDS NEEDED	COMMENT
CUMBERLAND	US 401 BUSINESS (SKIBO ROAD)	NCDOT	SR 1400 (CLIFFDALE ROAD). IMPROVE INTERSECTION	0.5	Highway	STI (Prioritization)	6	Fayetteville Area MPO	U-6133	Region C	Т	FUNDED FOR PRELIMINARY ENGINEERING ONLY	\$7,900,000 Y	FUNDED FOR PRELIMINARY ENGINEERING ONLY	\$1,100,000	FUNDED FOR PRELIMINARY ENGINEERING ONLY	\$6,900,000			\$15,900,000	
CUMBERLAND	US 401 (ROBESON STREET)	NCDOT	US 401 (RAEFORD ROAD) TO WALTER STREET. ACCESS MANAGEMENT.	2.09	Highway	STI (Prioritization)	6	Fayetteville Area MPO	U-6152	Not Funded	NHP	NOT FUNDED	\$17,500,000	NOT FUNDED	\$19,700,000	NOT FUNDED	\$19,900,000	NOT FUNDED		\$57,100,000	
CUMBERLAND	SR 1400 (CLIFFDALE ROAD)	NCDOT	SR 1411 (BUNCE ROAD) TO MCPHERSON CHURCH ROAD. ACCESS MANAGEMENT.	. 3.12	Highway	STI (Prioritization)	6	Fayetteville Area MPO	U-6209	Division 6	Т	FUNDED FOR PRELIMINARY ENGINEERING ONLY	\$32,300,000 Y	FUNDED FOR PRELIMINARY ENGINEERING ONLY	\$17,300,000	FUNDED FOR PRELIMINARY ENGINEERING ONLY	\$36,400,000			\$86,000,000	
CUMBERLAND	SR 1104 (STRICKLAND BRIDGE ROAD)	NCDOT	US 401 TO FISHER ROAD. WIDEN ROADWAY.	1.89	Highway	STI (Prioritization)	6	Fayetteville Area MPO	U-6210	Not Funded	T	NOT FUNDED	\$15,000,000	NOT FUNDED	\$7,900,000	NOT FUNDED	\$22,800,000	NOT FUNDED		\$45,700,000	
CUMBERLAND	SR 1219 (IRELAND DRIVE)	NCDOT	SR 1141 (CUMBERLAND ROAD) TO US 401 (RAEFORD ROAD). WIDEN ROADWAY.	2.2	Highway	STI (Prioritization)	6	Fayetteville Area MPO	U-6213	Not Funded	Т	NOT FUNDED	\$16,600,000	NOT FUNDED	\$19,750,000	NOT FUNDED	\$22,500,000	NOT FUNDED		\$58,850,000	
CUMBERLAND	I-295	NCDOT	SOUTH OF SR 1400 (CLIFFDALE ROAD) TO EAST OF SR 1415 (YADKIN ROAD).	4.69	Highway	Transition	6	Fayetteville Area MPO	U-2519CB	Pre-STI (Transition)											COMPLETED.
CUMBERLAND	SR 1003 (CAMDEN ROAD)	NCDOT	EAST OF CSX RAILROAD TO SR 1007 (OWEN DRIVE).	1.62	Highway	Transition	6	Fayetteville Area MPO	U-2810C	Pre-STI (Transition)											COMPLETED.
HARNETT	SR 1121 (RAY ROAD)	NCDOT	NC 210 TO SR 1120 (OVERHILLS ROAD). WIDEN TO MULT LANES, PART ON NEW LOCATION.	TI- 3.48	Highway	Transition	6	Fayetteville Area MPO	U-3465	Pre-STI (Transition)											UNDER CONSTRUCTION.
CUMBERLAND	I-295 FAYETTEVILLE OUTER LOOP	NCDOT	EAST OF SR 1007 (ALL AMERICAN FREEWAY) TO EAST OF US 401 (RAMSEY STREET). PAVING	7.37	Highway	Transition	6	Fayetteville Area MPO	X-0002CC	Pre-STI (Transition)											COMPLETED.
CUMBERLAND	FAYETTEVILLE AREA SYSTEM TRANSIT	FAYETTEVILLE AREA SYSTEM TRANSIT	REPLACEMENT - LIGHT TRANSIT VEHICLE		Public Transportation (Transit)	Capital (Non-STI)	6	Fayetteville Area MPO	TA-4743A	Public Transit	5307, L, S							2021	\$225,000	\$225,000	FUNDS AUTHORIZED IN PROGRESS
CUMBERLAND	FAYETTEVILLE AREA SYSTEM TRANSIT	FAYETTEVILLE AREA SYSTEM TRANSIT	REPLACEMENT - PARATRANSIT VAN	-	Public Transportation (Transit)	Capital (Non-STI)	6	Fayetteville Area MPO	TA-4743B	Public Transit	5307, 5339, L, S							2021	\$1,850,000	\$1,850,000	FUNDS AUTHORIZED IN PROGRESS
CUMBERLAND	FAYETTEVILLE AREA SYSTEM TRANSIT	FAYETTEVILLE AREA SYSTEM TRANSIT	REPLACEMENT BUS	-	Public Transportation (Transit)	Capital (Non-STI)	6	Fayetteville Area MPO	TA-4948A	Public Transit	5307, L, S							2020	\$2,750,000	\$2,750,000	FUNDS AUTHORIZED IN PROGRESS
CUMBERLAND	FAYETTEVILLE AREA SYSTEM TRANSIT	FAYETTEVILLE AREA SYSTEM TRANSIT	ELDERLY AND DISABLED PROJECTS (NON-TRADITIONAL)	-	Public Transportation (Transit)	Capital (Non-STI)	6	Fayetteville Area MPO	TA-5139	Public Transit	5310, L							2020	\$500,000	\$500,000	FUNDS AUTHORIZED IN PROGRESS
CUMBERLAND	FAYETTEVILLE AREA SYSTEM TRANSIT	FAYETTEVILLE AREA SYSTEM TRANSIT	PLANNING ASSISTANCE - 5303	-	Public Transportation (Transit)	Capital (Non-STI)	6	Fayetteville Area MPO	TP-5103	Public Transit	5303, L, S							2020	\$264,000	\$264,000	FUNDS AUTHORIZED IN PROGRESS
CUMBERLAND	FAYETTEVILLE AREA SYSTEM TRANSIT	FAYETTEVILLE AREA SYSTEM TRANSIT	SAFETY & SECURITY - MIN. 1% SET ASIDE	-	Public Transportation (Transit) Public	Capital (Non-STI)	6	Fayetteville Area MPO	TS-5109	Public Transit	5307, L							2020	\$120,000	\$120,000	FUNDS AUTHORIZED IN PROGRESS
CUMBERLAND	FAYETTEVILLE AREA SYSTEM TRANSIT	FAYETTEVILLE AREA SYSTEM TRANSIT	TECHNOLOGY - REPLACEMENT UPGRADES	-	Transportation (Transit) Public	Capital (Non-STI)	6	Fayetteville Area MPO	TT-5204	Public Transit	5307, L, S							2022	\$50,000	\$50,000	FUNDS AUTHORIZED IN PROGRESS
CUMBERLAND	FAYETTEVILLE AREA SYSTEM TRANSIT	FAYETTEVILLE AREA SYSTEM TRANSIT	OPERATING ASSISTANCE	-	Transportation (Transit) Public	Miscellaneous/Other	6	Fayetteville Area MPO	TO-5132	Public Transit	SMAP							2020	\$2,136,000	\$2,136,000	FUNDS AUTHORIZED IN PROGRESS
CUMBERLAND	FAYETTEVILLE AREA SYSTEM TRANSIT SYSTEM TRANSIT FAYETTEVILLE	SYSTEM TRANSIT	OPERATING ASSISTANCE (LESS THAN 75 BUSES) MAP 21	-	Transportation (Transit) Public	Miscellaneous/Other	6	Fayetteville Area MPO	TO-5144	Public Transit	5307, L							2020	\$1,600,000	\$1,600,000	FUNDS AUTHORIZED IN PROGRESS
CUMBERLAND,	AREA	SYSTEM TRANSIT FAYETTEVILLE AREA	PREVENTIVE MAINTENANCE		Transportation (Transit) Public	Operations and Maintenance	6	Fayetteville Area MPO	TG-5224A	Public Transit	5307, L							2020	\$6,000,000	\$6,000,000	FUNDS AUTHORIZED IN PROGRESS
MOORE, ANSON, HOKE, RICHMOND, UNION	COACH AMERICA	COACH AMERICA	INTERCITY BUS - CHARLOTTE TO WILMINGTON	-	Transportation (Transit)	Operations and Maintenance	6, 8, 10		TI-6102	Public Transit	5311, L, S							2020	\$2,584,000	\$2,584,000	FUNDS AUTHORIZED IN PROGRESS
BLADEN	BLADEN COUNTY	BLADEN COUNTY	ADMINISTRATION	-	Public Transportation (Transit)	Operations and Maintenance	6	Mid-Carolina RPO	TK-6111	Public Transit	5311, L, S							2020	\$484,000	\$484,000	FUNDS AUTHORIZED IN PROGRESS
COLUMBUS	COLUMBUS COUNTY	COLUMBUS COUNTY	ADMINISTRATION	-	Public Transportation (Transit)	Operations and Maintenance	6	Cape Fear RPO	TK-6121	Public Transit	5311, L, S							2020	\$688,000	\$688,000	FUNDS AUTHORIZED IN PROGRESS
CUMBERLAND	CUMBERLAND COUNTY	CUMBERLAND COUNTY	ADMINISTRATION		Public Transportation (Transit) Public	Operations and Maintenance	6	Mid-Carolina RPO	TK-6123	Public Transit	5311, L, S							2020	\$320,000	\$320,000	FUNDS AUTHORIZED IN PROGRESS
HARNETT	HARNETT COUNTY	HARNETT COUNTY	ADMINISTRATION	-	Transportation (Transit) Public	Operations and Maintenance	6	Mid-Carolina RPO	TK-6133	Public Transit	5311, L, S							2020	\$880,000	\$880,000	FUNDS AUTHORIZED IN PROGRESS
ROBESON	ROBESON COUNTY	ROBESON COUNTY		-	Transportation (Transit) Public	Operations and Maintenance	6	Lumber River RPO	TK-6158	Public Transit	5311, L, S							2020	\$800,000	\$800,000	FUNDS AUTHORIZED IN PROGRESS
CUMBERLAND	FAYETTEVILLE AREA SYSTEM TRANSIT	FAYETTEVILLE AREA SYSTEM TRANSIT	PLANNING ASSISTANCE - 5307	-	Transportation (Transit) Public	Operations and Maintenance	6	Fayetteville Area MPO	TP-5103B	Public Transit	5307, L, S							2020	\$1,800,000	\$1,800,000	FUNDS AUTHORIZED IN PROGRESS
CUMBERLAND	FAYETTEVILLE AREA SYSTEM TRANSIT SYSTEM TRANSIT FAYETTEVILLE	FAYETTEVILLE AREA SYSTEM TRANSIT SYSTEM TRANSIT	ELDERLY AND DISABLED PROJECTS (TRADITIONAL)	-	Transportation (Transit) Public	Operations and Maintenance Routine Capital and	6	Fayetteville Area MPO	TQ-6514	Public Transit	5310, L							2020	\$624,000	\$624,000	FUNDS AUTHORIZED IN PROGRESS
CUMBERLAND	AREA SYSTEM TRANSIT FAYETTEVILLE SYSTEM TRANSIT FAYETTEVILLE	FAYETTEVILLE AREA SYSTEM TRANSIT		-	Transportation (Transit) Public	Preventive Maintenance Routine Capital and	6	Fayetteville Area MPO	TG-5224C	Public Transit	5307, L, S							2020	\$840,000		FUNDS AUTHORIZED IN PROGRESS
CUMBERLAND	AREA SYSTEM TRANSIT FAYETTEVILLE SYSTEM TRANSIT FAYETTEVILLE	FAYETTEVILLE AREA SYSTEM TRANSIT			Transportation (Transit) Public	Preventive Maintenance Routine Capital and	6	Fayetteville Area MPO	TG-5224D	Public Transit	5307, L							2022	\$100,000	\$100,000	
CUMBERLAND	AREA	FAYETTEVILLE AREA	ROUTINE CAPITAL - ADA SERVICES		Transportation (Transit)	Preventive Maintenance	6	Fayetteville Area MPO	TG-5224E	Public Transit	5307, L							2020	\$363,000	\$363,000	FUNDS AUTHORIZED IN PROGRESS

May 2024 6-10

		_	BASIC PROJECT INFORMATION											FIS	CAL YEAR PROJECT PH	ASE SCHEDULED TO	START				
COUNTY(S)	ROUTE/CITY	RESPONSIBLE AGENCY	DESCRIPTION	LENGTH (MILES)	MODE	FUNDING PROGRAM	DIVISION(S)	MPOs/RPOs	PROJECT ID	STI CATEGORY FUNDED	FUNDING SOURCE (SEE FUNDING SOURCES TAB FOR MORE INFO)	RIGHT-OF-WAY PROJECTED SCHEDULE	TOTAL REMAINING FUNDS NEEDED FOR RIGHT-OF-WAY	UTILITIES PROJECTED SCHEDULE	TOTAL REMAINING FUNDS NEEDED FOR UTILITIES	CONSTRUCTION PROJECTED SCHEDULE	TOTAL REMAINING FUNDS NEEDED FOR CONSTRUCTION	PROJECTED SCHEDULE FOR OTHER ACTIVITIES	TOTAL REMAINING FUNDS FOR OTHER ACTIVITIES	TOTAL REMAINING FUNDS NEEDED	COMMENT
MECKLENBURG, ALAMANCE, CABARRUS, CUMBERLAND, DAVIDSON, GUILFORD, HARNETT, HOKE, IREDELL, ORANGE, UNION	STATEWIDE	NCDOT	URBANIZED FORMULA PROGRAM FUNDS MANAGED BY NCDOT FOR ORANGE, ALAMANCE, DAVIDSON, GUILFORD, CABARRUS, IREDELL, HOKE, CUMBERLAND, HARNETT, UNION, MECKLENBURG TRANSPORTATION SYSTEMS – CAPITAL PROGRAM	т	Public Transportation (Transit)	Routine Capital and Preventive Maintenance	6, 7, 8, 9, 10, 12	Charlotte Regional TPO, Cabarrus- Rowan MPO, Burlington-Graham MPO, Fayetteville Area MPO, High Point Urban Area MPO, Winston- Salem Urban Area MPO	TG-6187	Public Transit	5307, L							2020	\$2,438,000	\$2,438,000	
CUMBERLAND	FAYETTEVILLE AREA SYSTEM TRANSIT	FAYETTEVILLE AREA SYSTEM TRANSIT	EXPANSION BUS.	Т	Public Transportation (Transit)	STI (Prioritization)	6	Fayetteville Area MPO	TA-6685	Division 6	FEDT, L, T					2026	\$490,000			\$490,000	
BLADEN, COLUMBUS, CUMBERLAND, HARNETT, ROBESON	VARIOUS	NCDOT	TRAFFIC SEPARATION STUDY IMPLEMENTATION AND CLOSURES IN DIVISION 6.		Rail	Rail-Highway Grade Crossing Closure	6	Mid-Carolina RPO, Fayetteville Area MPO, Cape Fear RPO, Lumber River RPO	RC-2006	Division 6											PROGRAMMED FOR PRELIMINARY ENGINEERING ONLY. INDIVIDUAL PROJECTS AND FUNDING TO BE REQUESTED IN THE FUTURE AS NEEDED.
BLADEN, COLUMBUS, CUMBERLAND, HARNETT, ROBESON	VARIOUS	NCDOT	HIGHWAY-RAIL GRADE CROSSING SAFETY IMPROVEMENTS IN DIVISION 6.		Rail	Rail-Highway Grade Crossing Improvement	6	Mid-Carolina RPO, Fayetteville Area MPO, Cape Fear RPO, Lumber River RPO	RX-2006	Division 6											
CUMBERLAND	SR 1714 (CHURCH STREET)	NCDOT	CSX CROSSING 629869Y IN WADE. INSTALL ACTIVE WARNING DEVICES.		Rail	Rail-Highway Grade Crossing Improvement	6	Mid-Carolina RPO	RX-2006A	Division 6	RR					2024	\$1,600,000			\$1,600,000	UNDER CONSTRUCTION.
ROBESON	SR 1154 (UNION SCHOOL ROAD)	NCDOT	CSX CROSSING 629606K NEAR PEMBROKE. INSTALL ACTIVE WARNING DEVICES.		Rail	Rail-Highway Grade Crossing Improvement	6	Lumber River RPO	RX-2006B	Division 6	RR					2024	\$1,450,000			\$1,450,000	UNDER CONSTRUCTION.
HARNETT	HARNETT STREET	NCDOT	CSX CROSSING 629751J IN DUNN. CONSTRUCT SAFETY IMPROVEMENTS.		Rail	Rail-Highway Grade Crossing Improvement	6	Mid-Carolina RPO	RX-2006C	Division 6	RR					2025	\$446,000			\$446,000	
HARNETT	EDGERTON STREET	NCDOT	CSX CROSSING 629752R IN DUNN. CONSTRUCT SAFETY IMPROVEMENTS.		Rail	Rail-Highway Grade Crossing Improvement	6	Mid-Carolina RPO	RX-2006D	Division 6	RR					2025	\$446,000			\$446,000	
ROBESON	NC 41 (MARTIN LUTHER KING JR. DRIVE)	NCDOT	CSX CROSSING 631029P IN LUMBERTON. CONSTRUCT SAFFTY IMPROVEMENTS.		Rail	Rail-Highway Grade Crossing Improvement	6	Lumber River RPO	RX-2006E	Division 6	RR					2026	\$446,000			\$446,000	
HARNETT	US 401 (MAIN STREET)	NCDOT	RFR CROSSING 465860F IN LILLINGTON. CONSTRUCT SAFETY IMPROVEMENTS.		Rail	Rail-Highway Grade Crossing Improvement	6	Mid-Carolina RPO	RX-2006F	Division 6	RR					2026	\$345,000			\$345,000	
ROBESON	SR 1748 (CRENSHAW ROAD)	NCDOT	CSX CROSSING 629581S IN REX. CONSTRUCT SAFETY		Rail	Rail-Highway Grade Crossing Improvement	6	Lumber River RPO	RX-2006G	Division 6	RR					2027	\$417,000			\$417,000	
BLADEN, COLUMBUS, CUMBERLAND, HARNETT, ROBESON	VARIOUS	NCDOT	HIGHWAY-RAIL GRADE CROSSING SAFETY IMPROVEMENTS IN DIVISION 6.		Rail	Rail-Highway Grade Crossing Improvement	6	Mid-Carolina RPO, Fayetteville Area MPO, Cape Fear RPO, Lumber River RPO	RX-2406												PROGRAMMED FOR PRELIMINARY ENGINEERING ONLY, INDIVIDUAL PROJECT: AND FUNDING TO BE REQUESTED IN THE FUTURE AS NEEDED.
COLUMBUS	SR 1305 (SANDY BLUFF ROAD)	NCDOT	RJCS CROSSING 629312A IN TABOR CITY. IMPROVE HIGHWAY-RAIL GRADE CROSSING SAFETY.	0.5	Rail	Rail-Highway Grade Crossing Improvement	6	Cape Fear RPO	RX-2406A	Division 6	RR					2026	\$425,000			\$425,000	
CUMBERLAND	SR 2311 (GILLESPIE STREET)	NCDOT	AR CROSSING 847218L IN FAYETTEVILLE. IMPROVE HIGHWAY-RAIL GRADE CROSSING SAFETY.	0.5	Rail	Rail-Highway Grade Crossing Improvement	6	Fayetteville Area MPO	RX-2406C	Division 6	RR					2027	\$400,000			\$400,000	
CUMBERLAND	WINSLOW	NCDOT	AR CROSSING 847215R IN FAYETTEVILLE. IMPROVE HIGHWAY-RAIL GRADE CROSSING SAFETY.	0.5	Rail	Rail-Highway Grade Crossing Improvement	6	Fayetteville Area MPO	RX-2406D	Division 6	RR					2027	\$400,000	ı		\$400,000	

May 2024 6-11





			BASIC PROJECT INFORMATION										risc	AL YEAR PROJECT PHA	OF SCHEDOLED IO 3					
COUNTY(S)	ROUTE/CITY	RESPONSIBLE AGENCY	DESCRIPTION	LENGTH MODE	FUNDING PROGRAM	DIVISION(S)	MPOs/RPOs	PROJECT ID	STI CATEGORY FUNDED	FUNDING SOURCE (SEE FUNDING SOURCES TAB FOR MORE INFO)	PROJECTED	OTAL REMAINING FUNDS NEEDED FOR RIGHT-OF-WAY	UTILITIES PROJECTED SCHEDULE	TOTAL REMAINING FUNDS NEEDED FOR UTILITIES	CONSTRUCTION PROJECTED SCHEDULE	TOTAL REMAINING FUNDS NEEDED FOR CONSTRUCTION	PROJECTED SCHEDULE FOR OTHER ACTIVITIES	TOTAL REMAINING FUNDS FOR OTHER ACTIVITIES	TOTAL REMAINING FUNDS NEEDED	COMMENT
GUILFORD	PIEDMONT TRIAD INTERNATIONAL AIRPORT (GSO)	PIEDMONT TRIAD INTERNATIONAL AIRPORT (GSO)	RUNWAY 5R-23L EXTENSION PROGRAM	Aviation	STI (Prioritization)	7	Greensboro Urban Area MPO	AV-5701	Statewide Mobility	О, Т					2025	\$21,000,000			\$21,000,000	
GUILFORD	PIEDMONT TRIAD INTERNATIONAL AIRPORT (GSO)	PIEDMONT TRIAD INTERNATIONAL AIRPORT (GSO)	CONSTRUCT TAXIWAY G.	Aviation	STI (Prioritization)	7	Greensboro Urban Area MPO	AV-5707	Statewide Mobility	О, Т					2025	\$16,900,000			\$16,900,000	IN PROGRESS BY PIEDMONT TRIAD AIRPORT AUTHORITY
GUILFORD	PIEDMONT TRIAD INTERNATIONAL AIRPORT (GSO)	PIEDMONT TRIAD INTERNATIONAL AIRPORT (GSO)	CONSTRUCT TAXIWAY OVER FUTURE I-73 EAST OF SR 2085 (BRYAN BOULEVARD).	Aviation	STI (Prioritization)	7	Greensboro Urban Area MPO	AV-5708	Statewide Mobility	Т					2020	\$1,500,000			\$1,500,000	IN PROGRESS BY PIEDMONT TRIAD AIRPORT AUTHORITY
GUILFORD	PIEDMONT TRIAD INTERNATIONAL AIRPORT (GSO)	PIEDMONT TRIAD INTERNATIONAL AIRPORT (GSO)	SURFACE MOVEMENT GUIDANCE AND CONTROL SYSTEM (SMGCS) UPDATE.	1 Aviation	STI (Prioritization)	7	Greensboro Urban Area MPO	AV-5711	Statewide Mobility	О, Т					2026	\$9,000,000			\$9,000,000	WORK PERFORMED BY PIEDMONT TRIAD AIRPORT AUTHORITY
GUILFORD	PIEDMONT TRIAD INTERNATIONAL AIRPORT (GSO)	PIEDMONT TRIAD INTERNATIONAL AIRPORT (GSO)	RUNWAY 5R-23L GROUP VI UPGRADE.	Aviation	STI (Prioritization)	7	Greensboro Urban Area MPO	AV-5715	Statewide Mobility	О, Т					2028	\$11,000,000			\$11,000,000	
GUILFORD	PIEDMONT TRIAD INTERNATIONAL AIRPORT (GSO)	PIEDMONT TRIAD INTERNATIONAL AIRPORT (GSO)	HIGH SPEED TAXIWAY TO RUNWAY 5R-23L.	Aviation	STI (Prioritization)	7	Greensboro Urban Area MPO	AV-5718	Statewide Mobility	О, Т					2027	\$4,000,000			\$4,000,000	
ALAMANCE	BURLINGTON- ALAMANCE REGIONAL AIRPORT (BUY)	BURLINGTON- ALAMANCE REGIONAL AIRPORT (BUY)	OBTAIN NAVIGATION EASEMENTS AND CLEAR OBSTRUCTIONS IN THE RUNWAY 24 APPROACH.	Aviation	STI (Prioritization)	7	Burlington-Graham MPO	AV-5737	Division 7	L, T	2027	\$1,200,000							\$1,200,000	
GUILFORD	PIEDMONT TRIAD INTERNATIONAL AIRPORT (GSO)	PIEDMONT TRIAD INTERNATIONAL AIRPORT (GSO)	TAXIWAY J EXTENSION, TAXIWAY D TO TAXIWAY J2.	Aviation	STI (Prioritization)	7	Greensboro Urban Area MPO	AV-5800	Statewide Mobility	О, Т					2026	\$7,000,000			\$7,000,000	
GUILFORD	PIEDMONT TRIAD INTERNATIONAL AIRPORT (GSO)	PIEDMONT TRIAD INTERNATIONAL AIRPORT (GSO)	CONSTRUCT NORTHWEST APRON TO INCREASE CAPACITY FOR FUTURE EXPANSION.	Y Aviation	STI (Prioritization)	7	Greensboro Urban Area MPO	AV-5802	Statewide Mobility	О, Т					2028	\$11,000,000			\$11,000,000	
GUILFORD	PIEDMONT TRIAD INTERNATIONAL AIRPORT (GSO)	PIEDMONT TRIAD INTERNATIONAL AIRPORT (GSO)	TAXIWAY F. CONSTRUCT TAXIWAY INCLUDING BRIDGE OVER TED JOHNSON PARKWAY.	Aviation	STI (Prioritization)	7	Greensboro Urban Area MPO	AV-5803	Statewide Mobility	О, Т					2028	\$28,000,000			\$28,000,000	
ALAMANCE	BURLINGTON- ALAMANCE REGIONAL AIRPORT (BUY)	BURLINGTON- ALAMANCE REGIONAL AIRPORT (BUY)	CONSTRUCT 100 FT PAVED OVERRUN AND MAKE SAFETY ENHANCEMENTS.	Aviation	STI (Prioritization)	7	Burlington-Graham MPO	AV-5851	Division 7	Т					2027	\$2,080,000			\$2,080,000	
ROCKINGHAM	(SIF) ROCKINGHAM COUNTY AIRPORT	ROCKINGHAM COUNTY AIRPORT (SIF)	EXTEND RUNWAY TO 5500 FT.	Aviation	STI (Prioritization)	7	Piedmont Triad RPO	AV-5852	Division 7	Т					FUNDED FOR PRELIMINARY ENGINEERING ONLY	\$2,600,000			\$2,600,000	
ROCKINGHAM	ROCKINGHAM COUNTY / NC SHILOH AIRPORT (SIF)	ROCKINGHAM COUNTY / NC SHILOH AIRPORT (SIF)	CONSTRUCT T-HANGAR TAXILANES FOR ADDITION OF T-HANGARS.	Aviation	STI (Prioritization)	7	Piedmont Triad RPO	AV-5898	Division 7	Т					2024	\$770,000			\$770,000	
GUILFORD	LATHAM PARK GREENWAY LAKE DANIEL GREENWAY;	GREENSBORO	LAKE DANIEL GREENWAY, FRIENDLY AVENUE TO JOSEPHINE BOYD STREET, AND LATHAM PARK GREENWAY AT TENNIS COURTS NEAR WENDOVER AVENUE IN GREENSBORO. REPAIR SURFACES.	Y 1.33 Bike & Ped	Locally Selected	7	Greensboro Urban Area MPO	BL-0041	Division 7	L, TAANY					2024	\$500,000			\$500,000	
GUILFORD	VANCE ARLINGTON GREENWAY	GREENSBORO	NORTH OF FLORIDA STREET TO BRAGG STREET IN GREENSBORO. CONSTRUCT GREENWAY AND SIDEPATH.	0.81 Bike & Ped	Locally Selected	7	Greensboro Urban Area MPO	BL-0042	Division 7	L, TAANY					2024	\$1,200,000			\$1,200,000	
DRANGE	NC 54	NCDOT	WESTBROOK DRIVE IN CARRBORO TO WEST OF US 15 / US 501 / NC 86 (SOUTH COLUMBIA STREET) INTERCHANGE IN CHAPEL HILL. CONSTRUCT SIDEWALK AND INSTALL PEDESTRIAN SIGNALS, CROSSWALKS, AND REFUGE ISLANDS AT SELECTED LOCATIONS.	1.55 Bike & Ped	Locally Selected	7	Durham-Chapel Hill-Carrboro MPO	BL-0044	Division 7	BGDA, L, S					2023	\$1,311,000	2022	\$175,000	\$1,486,000	"S" FUNDING REFLECTS SPOT SAFETY ALLOCATION.
GUILFORD	HIGH POINT	HIGH POINT	SUNSET DRIVE FROM HARVELL PARK AND GOLDSTON PARK. CONSTRUCT PEDESTRIAN, BICYCLE, ROADWAY, AND STREETSCAPE IMPROVEMENTS.	4.3 Bike & Ped	Locally Selected	7	High Point Urban Area MPO	BL-0071	Exempt	DP	2023	\$2,000,000					2023	\$5,000,000		"DP" FUNDING REFLECTS REBUILDING AMERICAN INFRASTRUCTURE WITH SUSTAINABILITY AND EQUITY (RAISE) GRAN' "S" FUNDING REFLECTS SPOT SAFETY HIGHWAY FUNDS. "O" FUNDING REFLECTS HUD COMMUNITY PROJECT FUNDING.
GUILFORD	SOUTHWEST HERITAGE GREENWAY	HIGH POINT	CONSTRUCT GREENWAY ON NEW LOCATION CONNECTING HARVELL PARK AND GOLDSTON PARK.	0.72 Bike & Ped	Locally Selected	7	High Point Urban Area MPO	BL-0071A	Exempt	DP, L, S					2024	\$7,826,000			\$7,826,000	
GUILFORD	ELM STREET	HIGH POINT	CONSTRUCT PEDESTRIAN, BICYCLE, ROADWAY, AND STREETSCAPE IMPROVEMENTS FROM SUNSET DRIVE TO COMMERCE AVENUE.	Bike & Ped	Locally Selected	7	High Point Urban Area MPO	BL-0071B	Exempt	DP, L, O					2024	\$13,864,000	2024	\$10,000	\$13,874,000	
DRANGE	CAMERON AVENUE		SOUTH MERRITT MILL ROAD TO NC 86 (SOUTH COLUMBIA STREET) IN CHAPEL HILL. CONSTRUCT BIKE LANES AND CYCLE PATH.	Bike & Ped	Locally Selected	7	Durham-Chapel Hill-Carrboro MPO	BL-0101	Division 7	BGDA, L	2025	\$175,000			2026	\$725,000			\$900,000	
GUILFORD	A & Y GREENWAY	GREENSBORO	HILL STREET TO ROLLINS ROAD. EXTEND GREENWAY.	Bike & Ped	Locally Selected	7	Greensboro Urban Area MPO	BL-0116	Division 7	BGANY, L							2024	\$2,100,000	\$2,100,000	
GUILFORD	A & Y GREENWAY	GREENSBORO	A & Y GREENWAY AT LAKE BRANDT. REPLACE BRIDGE, IMPROVE GREENWAY, AND IMPROVE CROSSING AT STRAWBERRY ROAD.	0.5 Bike & Ped	Locally Selected	7	Greensboro Urban Area MPO	BL-0117	Division 7	BGANY, L					2025	\$2,428,000	2024	\$110,000	\$2,538,000	
DRANGE	SR 1750 (NORTH ESTES DRIVE)	CHAPEL HILL	STRAWBERRY ROAD. NC 86 (MARTIN LUTHER KING, JR. BOULEVARD) TO CASWELL DRIVE IN CHAPEL HILL. CONSTRUCT FIVE FOOT SIDEWALKS AND FIVE FOOT BIKE LANES. NC 86 (MARTIN LUTHER KING, JR. BOULEVARD) TO ELLIOTT ROAD IN CHAPEL HILL. CONSTRUCT TEN FOOT MULTI-USE PATH.	0.73 Bike & Ped	Locally Selected	7	Durham-Chapel Hill-Carrboro MPO	C-5179	Exempt	BGDA, BGDACV, CMAQ, L					2020	\$5,058,000			\$5,058,000	UNDER CONSTRUCTION BY TOWN OF CHAPEL HILL
GUILFORD	VARIOUS	GREENSBORO	SR 1546 (COLLEGE ROAD) AND SR 2179 (NEW GARDEN ROAD) IN GREENSBORO. CONSTRUCT SIDEWALKS.	0.86 Bike & Ped	Locally Selected	7	Greensboro Urban Area MPO	C-5555E	Exempt	BGDA, CMAQ, L					2022	\$1,153,000			\$1,153,000	RIGHT-OF-WAY IN PROGRESS
DRANGE	SR 1919 (SMITH LEVEL ROAD / SOUTH GREENSBORO STRE	CARRBORO	PUBLIC WORKS DRIVE TO EAST/WEST MAIN STREET IN CARRBORO. CONSTRUCT SIDEWALK ON ONE SIDE.	0.24 Bike & Ped	Locally Selected	7	Durham-Chapel Hill-Carrboro MPO	C-5650	Division 7	BGANY, CMAQ, L	2024	\$125,000			2026	\$2,676,000	2023	\$10,000	\$2,811,000	

			BASIC PROJECT INFORMATION	N						1			FIS	CAL YEAR PROJECT PH	ASE SCHEDULED TO	START		1		
COUNTY(S)	ROUTE/CITY	RESPONSIBLE AGENCY	DESCRIPTION	LENGTH (MILES)	MODE FUNDING PROC	RAM DIVISIO	I(S) MPOs/RPOs	PROJECT ID	STI CATEGORY FUNDED	FUNDING SOURCE (SEE FUNDING SOURCES TAB FOR MORE INFO)	RIGHT-OF-WAY PROJECTED SCHEDULE	TOTAL REMAINING FUNDS NEEDED FOR RIGHT-OF-WAY	UTILITIES PROJECTED SCHEDULE	TOTAL REMAINING FUNDS NEEDED FOR UTILITIES	CONSTRUCTION PROJECTED SCHEDULE	TOTAL REMAINING FUNDS NEEDED FOR CONSTRUCTION	PROJECTED SCHEDULE FOR OTHER ACTIVITIES		TOTAL REMAINING FUNDS NEEDED	COMMENT
GUILFORD	OAKDALE ROAD	JAMESTOWN	EXISTING SIDEWALK EAST OF EAST MAIN STREET TO CHIMNEY COURT IN JAMESTOWN. EXTEND SIDEWALK.	0.53 Bik	e & Ped Locally Selec	ed 7	High Point Urban Area MPO	C-5700	Exempt	CMAQ, L					2024	\$170,000	2024	\$10,000	\$180,000	
GUILFORD	A&Y GREENWAY	GREENSBORO	SPRING GARDEN STREET TO SOUTH OF ROLLINS ROAD IN GREENSBORO. CONSTRUCT MULTIUSE PATH.	3.08 Bik	e & Ped Locally Selec	ed 7	Greensboro Urban Area MPO	EB-6037C	Division 7	BGANY, L, TAANY					2023	\$8,936,000			\$8,936,000	
DURHAM, ORANGE, CHATHAM	VARIOUS	NCDOT	DURHAM-CHAPEL HILL-CARRBORO (DCHC) MPO. BICYCLI PEDESTRIAN, AND TRANSPORTATION ALTERNATIVES PROGRAM (TAP)-ELIGIBLE PROJECTS.		e & Ped Locally Selec	ed 5, 7,	B Durham-Chapel Hill-Carrboro MP	D U-4726	Division 5, 7, 8	BGANY, BGDA, L	2021	\$1,909,000			2021	\$11,766,000			\$13,675,000	IN PROGRESS
ORANGE	VARIOUS	DURHAM	BICYCLE DETECTION AT SIGNALIZED INTERSECTIONS.	Bik	e & Ped Locally Selec	ed 7	Durham-Chapel Hill-Carrboro MP	U-4726DF	Exempt	BGDA, CMAQ, L					2024	\$156,000			\$156,000	
ORANGE	SR 1777 (HOMESTEAD ROAD)	DURHAM	SR 1843 (SEAWELL SCHOOL ROAD) TO SR 1733 (WEAVER DAIRY ROAD EXTENSION).	Bik	e & Ped Locally Selec	ed 7	Durham-Chapel Hill-Carrboro MP	U-4726IK	Division 7	BGDA, L					2023	\$2,000,000			\$2,000,000	
GUILFORD	VARIOUS	GREENSBORO	GREENSBORO URBAN AREA MPO: BICYCLE, PEDESTRIAN, AND TRANSPORTATION ALTERNATIVES PROGRAM (TAP)—ELIGIBLE PROJECTS		e & Ped Locally Selec	ed 7	Greensboro Urban Area MPO	U-5532	Division 7	BGANY, BGDA, L, TAANY, TADA	2021	\$748,000			2021	\$16,154,000	2023	\$100,000	\$17,002,000	RIGHT-OF-WAY IN PROGRESS
GUILFORD	VARIOUS	GREENSBORO	BIG TREE WAY-WENDOVER AVENUE TO ELKHOUND TRAIL; SHELBY DRIVE-BIG TREE WAY TO EDITH LANE; HEWITT STREET-NORWOLK STREET TO MERRITT DRIVE; BRIDFORD PARKWAY AND HORNADAY ROAD-WENDOVE AVENUE TO EXISTING WEST OF NICHOLAS ROAD.		e & Ped Locally Selec	ed 7	Greensboro Urban Area MPO	U-5532E	Division 7	L, TADA					2023	\$2,436,000			\$2,436,000	
GUILFORD	VARIOUS	GREENSBORO	HOLDEN ROAD SIDEWALK (1) HOLDEN ROAD FROM WALKER AVENUE TO SPRING GARDEN STREET - BOTH SIDES, 2) HOLDEN ROAD FROM DARDEN ROAD TO VANDALIA ROAD - WEST SIDE, 3) HOLDEN ROAD FROM MADISON AVENUE TO WALKER AVENUE - BOTH SIDES, 4 RANKIN ROAD / MARTIN AVENUE SOUTH SIDE OF RANKI ROAD FROM SUMMIT AVENUE TO MARTIN AVENUE.)	e & Ped Locally Selec	ed 7	Greensboro Urban Area MPO	U-5532F	Division 7	L, TADA					2024	\$1,898,000			\$1,898,000	
GUILFORD	VARIOUS	GREENSBORO	SIDEWALK IMPROVEMENTS AT VARIOUS LOCATIONS IN GREENSBORO.	Bik	e & Ped Locally Selec	ed 7	Greensboro Urban Area MPO	U-5532G	Division 7	L, TADA	2022	\$70,000	2022	\$5,000	2024	\$1,150,000			\$1,225,000	RIGHT-OF-WAY IN PROGRESS
GUILFORD	VARIOUS	GREENSBORO	NORTH SIDE OF SEMINOLE DRIVE FROM JOSEPHINE BOY STREET; NORTH SIDE OF WHIPPOORWILL DRIVE FROM PENNYDALE DRIVE TO JANE STREET; AND NORTH SIDE OI WEST BESSEMER AVENUE FROM GRECADE STREET TO HILL STREET		e & Ped Locally Selec	ed 7	Greensboro Urban Area MPO	U-5532H	Division 7	L, TADA					2024	\$670,000			\$670,000	
GUILFORD	VARIOUS	GREENSBORO	CONSTRUCT SIDEWALKS ON HOLDEN ROAD FROM MADISON AVENUE TO FRIENDLY AVENUE; COTSWOLD AVENUE FOR COTSWOLD TERRACE (NORTH SIDE); GREENBRIAR ROAD FROM CHURCH STREET TO ELM STREET (NORTH SIDE); AND SWING ROAD FROM MARKET STREET TO BURNT POPLAR ROAD; HILLTOP ROAD FROM FAIRFAX ROAD TO GATE CIT BLVD; AND ON MCCONNELL ROAD FROM ARBOR DRIVE TO BEAUMONT AVE.	Bik	e & Ped Locally Selec	ed 7	Greensboro Urban Area MPO	U-5532I	Division 7	L, TADA	2024	\$400,000			2024	\$1,168,000	2024	\$81,000	\$1,649,000	
DURHAM, ORANGE, CHATHAM	VARIOUS	NCDOT	DURHAM-CHAPEL HILL-CARRBORO METROPOLITAN PLANNING ORGANIZATION (DCHCMPO) TRANSPORTATION ALTERNATIVES DIRECT ATTRIBUTABLE (DA) FUNDS - RESERVED FOR FUTURE PROGRAMMING.	Bik	e & Ped Locally Selec	ed 5, 7, 1	Durham-Chapel Hill-Carrboro MP	O U-6219	Division 5, 7, 8	TADA					2023	\$9,449,000			\$9,449,000	
GUILFORD	VARIOUS	NCDOT	GREENSBORO URBAN AREA METROPOLITAN PLANNING ORGANIZATION (GUAMPO) TRANSPORTATION ALTERNATIVES DIRECT ATTRIBUTABLE (DA) FUNDS - RESERVED FOR FUTURE PROGRAMMING.		e & Ped Locally Selec	ed 7	Greensboro Urban Area MPO	U-6220	Division 7	TADA					2022	\$11,164,000			\$11,164,000	
ALAMANCE, CASWELL, GUILFORD, DRANGE, ROCKINGHAM	VARIOUS	NCDOT	DIVISION 7 PROGRAM TO UPGRADE INTERSECTIONS TO COMPLY WITH THE AMERICANS WITH DISABILITIES ACT (ADA) USING TRANSPORTATION ALTERNATIVES (TA) FUNDS.	Bik	e & Ped Other	7	Piedmont Triad RPO, Burlington- Graham MPO, Central Pines RPO, Durham-Chapel Hill-Carrboro MPO, Greensboro Urban Area MPO, High Point Urban Area MPO	BO-2407	Division 7	HF(M), TA, TALT5					2024	\$5,000,000	2024	\$500,000	\$5,500,000	
DRANGE	MORGAN CREEK GREENWAY	CHAPEL HILL	EXISITING MORGAN CREEK GREENWAY IN CHAPEL HILL T SR 1919 SMITH LEVEL ROAD. CONSTRUCT GREENWAY AND CONNECTIONS.		e & Ped Other	7	Durham-Chapel Hill-Carrboro MP	D BO-2415	Division 7	BGDA, L, TADA	2023	\$1,173,000			2024	\$1,197,000			\$2,370,000	
GUILFORD	VARIOUS	GREENSBORO	PEDESTRIAN AND BICYCLE PROJECTS IN THE GREENSBOR URBAN AREA METROPOLITAN PLANNING ORGANIZATION (GUAMPO).		e & Ped Other	7	Greensboro Urban Area MPO	EL-5101	Division 7											PLANNING, DESIGN, RIGHT-OF-WAY AND CONSTRUCTION BY OTHERS - IN PROGRESS
GUILFORD	MURROW BLVD	GREENSBORO	MURROW BOULEVARD BRIDGE OVER CHURCH STREET. REPAIR BRIDGE DECK AND COMPLETE GREENWAY ACROSS STRUCTURE.	Bik	e & Ped Other	7	Greensboro Urban Area MPO	EL-5101DR	Division 7	BGDA, L					2023	\$1,800,000			\$1,800,000	UNDER CONSTRUCTION
ALAMANCE, CASWELL, GUILFORD, DRANGE, ROCKINGHAM	VARIOUS	NCDOT	DIVISION 7 PROGRAM TO UPGRADE INTERSECTIONS TO COMPLY WITH THE AMERICANS WITH DISABILITIES ACT (ADA) USING TRANSPORTATION ALTERNATIVES (TA) FUNDS.	Bik	e & Ped Other	7	Piedmont Triad RPO, Burlington- Graham MPO, Durham-Chapel Hi Carrboro MPO, Greensboro Urba Area MPO, High Point Urban Area MPO, Central Pines RPO	n R-5787	Division 7	S, TA					2020	\$4,500,000			\$4,500,000	IN PROGRESS; "S" FUNDS REFLECT STATE HIGHWAY FUNDS
GUILFORD	VARIOUS	GREENSBORO	SIDEWALK PROJECTS AT SELECTED LOCATIONS IN GREENSBORO.	Bik	e & Ped Pre-STI (Histo	ric) 7	Greensboro Urban Area MPO	C-5555	Exempt											PLANNING / DESIGN / RIGHT-OF-WAY / CONSTRUCTION BY CITY OF GREENSBORO
DURHAM, ORANGE	SR 2220 (OLD CHAPEL HILL ROAD) SR 1838 (OLD DURHAM	DURHAM	US 15 / US 501 IN ORANGE COUNTY TO SR 1116 (GARRETT ROAD) IN DURHAM COUNTY. BICYCLE, PEDESTRIAN, AND TRANSIT IMPROVEMENTS; AND CONSTRUCTION OF ROUNDABOUT.	2.7 Bik	e & Ped Pre-STI (Histo	ric) 5, 7	Durham-Chapel Hill-Carrboro MP	D EB-4707	Pre-STI (Transition)											

			BASIC PROJECT INFORMATION	1										FISC	CAL YEAR PROJECT PHA	ASE SCHEDULED TO S	START				
COUNTY(S)	ROUTE/CITY	RESPONSIBLE AGENCY	DESCRIPTION	LENGTH (MILES)	MODE	FUNDING PROGRAM	DIVISION(S)	MPOs/RPOs	PROJECT ID	STI CATEGORY FUNDED	FUNDING SOURCE (SEE FUNDING SOURCES TAB FOR MORE INFO)	RIGHT-OF-WAY PROJECTED SCHEDULE	TOTAL REMAINING FUNDS NEEDED FOR RIGHT-OF-WAY	UTILITIES PROJECTED SCHEDULE	TOTAL REMAINING FUNDS NEEDED FOR UTILITIES	CONSTRUCTION PROJECTED SCHEDULE	TOTAL REMAINING FUNDS NEEDED FOR CONSTRUCTION	PROJECTED SCHEDULE FOR OTHER ACTIVITIES	TOTAL REMAINING FUNDS FOR OTHER ACTIVITIES	TOTAL REMAINING FUNDS NEEDED	COMMENT
ORANGE	MORGAN CREEK GREENWAY (CARRBORO)	CARRBORO	PHASE 1 - ABBEY LANE TO SR 1919 (SMITH LEVEL ROAD) IN CARRBORO AND PIEDMONT EMC UTILITY EASEMENT TO SR 1919 (SMITH LEVEL ROAD) IN CARRBORO. CONSTRUCT GREENWAY AND CONNECTIONS.	0.29	Bike & Ped	Pre-STI (Historic)	7	Durham-Chapel Hill-Carrboro MPO	EL-4828A	Pre-STI (Transition)	BGDA, L, TADA					2024	\$1,992,000			\$1,992,000	
GUILFORD	HOLDEN ROAD; EAST LINDSAY STREET	GREENSBORO	HOLDEN ROAD, SOUTH OF MEADOWVIEW ROAD TO SPRING GARDEN ROAD IN GREENSBORO. CONSTRUCT SIDEWALK ON WEST SIDE. EAST LINDSAY STREET, MURROW BOULEVARD TO BESSEMER AVENUE IN GREENSBORO. CONSTRUCT SIDEWALK ON NORTH SIDE.	0.89	Bike & Ped	STI (Prioritization)	7	Greensboro Urban Area MPO	EB-5716	Division 7											under construction
ORANGE	ORANGE COUNTY BICYCLE ROUTE 1	CHAPEL HILL	CLELAND DRIVE TO WILLOW DRIVE IN CHAPEL HILL. UPGRADE EXISTING OFF-ROAD PATH AND CONSTRUCT NEW SECTION OF PATH.	0.67	Bike & Ped	STI (Prioritization)	7	Durham-Chapel Hill-Carrboro MPO	EB-5721	Division 7	BGDA, L, TADA					2023	\$2,142,000			\$2,142,000	
GUILFORD	SR 1278 (UNIVERSITY PARKWAY)	HIGH POINT	SR 1300 (EAST GREEN DRIVE) TO SR 1113 (EAST MARTIN LUTHER KING JUNIOR DRIVE) IN HIGH POINT. CONSTRUCT SIDEWALK.	Т 0.6	Bike & Ped	STI (Prioritization)	7	High Point Urban Area MPO	EB-5873	Division 7	L, TA50200					2024	\$360,000			\$360,000	
GUILFORD	NC 68 (EASTCHESTER DRIVE)	HIGH POINT	JOHNSON STREET TO SR 1278 (UNIVERSITY PARKWAY) IN HIGH POINT. CONSTRUCT SIDEWALK.	0.65	Bike & Ped	STI (Prioritization)	7	High Point Urban Area MPO	EB-5874	Division 7	L, TA50200					2024	\$630,000			\$630,000	
GUILFORD	HOLDEN ROAD	GREENSBORO	SR 4121 (WEST GATE CITY BOULEVARD) TO NORTH OF SR 4121 (WEST GATE CITY BOULEVARD) IN GREENSBORO. CONSTRUCT SIDEWALKS.		Bike & Ped	STI (Prioritization)	7	Greensboro Urban Area MPO	EB-5876	Division 7											UNDER CONSTRUCTION BY CITY OF GREENSBORO
GUILFORD	FARMINGTON DRIVE	GREENSBORO	HOLDEN ROAD TO SR 4121 (WEST GATE CITY BOULEVARD) IN GREENSBORO. CONSTRUCT SIDEWALKS.	0.97	Bike & Ped	STI (Prioritization)	7	Greensboro Urban Area MPO	EB-5877	Division 7	L, TAANY	2022	\$25,000			2024	\$1,200,000			\$1,225,000	RIGHT-OF-WAY IN PROGRESS
GUILFORD	WEST MEADOWVIEW ROAD	GREENSBORO	SR 1007 (RANDLEMAN ROAD) TO SOUTH ELM-EUGENE STREET IN GREENSBORO. CONSTRUCT SIDEWALKS.	0.47	Bike & Ped	STI (Prioritization)	7	Greensboro Urban Area MPO	EB-5878	Division 7	L, TAANY	2022	\$50,000			2024	\$950,000			\$1,000,000	RIGHT-OF-WAY IN PROGRESS
ALAMANCE	US 70 (NORTH CHURCH STREET)	BURLINGTON	SR 1716 (GRAHAM-HOPEDALE ROAD) TO SR 1719 (SELLARS MILL ROAD) IN BURLINGTON. CONSTRUCT SIDEWALK.	0.41	Bike & Ped	STI (Prioritization)	7	Burlington-Graham MPO	EB-5879	Division 7	L, TA50200	2024	\$28,000			2024	\$66,000	2022	\$16,000	\$110,000	
ORANGE	SR 1005 (JONES FERRY ROAD)	CARRBORO	DAVIE ROAD TO SR 1010 (WEST MAIN STREET) IN CARRBORO. CONSTRUCT SIDEWALK ON NORTH SIDE.	0.51	Bike & Ped	STI (Prioritization)	7	Durham-Chapel Hill-Carrboro MPO	EB-5880	Division 7	L, TAANY	2026	\$31,000			2027	\$441,000	2023	\$89,000	\$561,000	
GUILFORD	US 220 (WENDOVER AVENUE)	GREENSBORO	GRECADE STREET TO SR 1001 (NORTH CHURCH STREET) AND SR 2526 (SUMMIT AVENUE) TO US 29 (NORTH O'HENRY BOULEVARD) IN GREENSBORO. CONSTRUCT SIDEWALKS.	2.21	Bike & Ped	STI (Prioritization)	7	Greensboro Urban Area MPO	EB-5883	Division 7	L, TAANY	2024	\$296,000			2025	\$2,811,000			\$3,107,000	
ALAMANCE	US 70 (NORTH CHURCH STREET)	BURLINGTON	BEAUMONT AVENUE TO SR 1716 (GRAHAM-HOPEDALE ROAD) IN BURLINGTON. CONSTRUCT SIDEWALK.	0.47	Bike & Ped	STI (Prioritization)	7	Burlington-Graham MPO	EB-5885	Division 7	L, TA50200					2024	\$120,000			\$120,000	
ORANGE	SR 1780 (ESTES DRIVE)	CHAPEL HILL	SR 1772 (NORTH GREENSBORO STREET) IN CARRBORO TO NC 86 (MARTIN LUTHER KING, JR. BOULEVARD) IN CHAPE HILL. BICYCLE AND PEDESTRIAN IMPROVEMENTS.		Bike & Ped	STI (Prioritization)	7	Durham-Chapel Hill-Carrboro MPO	EB-5886	Division 7											
ORANGE	SR 1780 (ESTES DRIVE)	CHAPEL HILL	SR 1772 (NORTH GREENSBORO STREET) TO SOUTH OF NORFOLK-SOUTHERN RR TRACKS IN CARRBORO	0.43	Bike & Ped	STI (Prioritization)	7	Durham-Chapel Hill-Carrboro MPO	EB-5886A	Division 7	L, TAANY	2024	\$46,000			2026	\$848,000	2022	\$170,000	\$1,064,000	PLANNING / DESIGN / RIGHT-OF-WAY BY TOWN OF CARRBORO. CONSTRUCTION ADMINISTRATION BY DIV. 7.
ORANGE	SR 1780 (ESTES DRIVE)	CHAPEL HILL	SOUTH OF NORFOLK-SOUTHERN RR TRACKS TO NC 86 (MARTIN LUTHER KING, JR. BLVD) IN CHAPEL HILL	1.29	Bike & Ped	STI (Prioritization)	7	Durham-Chapel Hill-Carrboro MPO	EB-5886B	Division 7	L, TAANY	2025	\$864,000			2026	\$3,104,000	2022	\$534,000	\$4,502,000	PLANNING / DESIGN / RIGHT-OF-WAY BY TOWN OF CHAPEL HILL. CONSTRUCTION ADMINISTRATION BY DIV. 7.
ROCKINGHAM	SR 1747 (EAST STADIUM DRIVE)	NCDOT	SR 1962 (NORTH PIERCE STREET) TO FREEDOM PARK IN EDEN. CONSTRUCT SIDEWALK.	0.57	Bike & Ped	STI (Prioritization)	7	Piedmont Triad RPO	EB-5888	Division 7	L, TA5T50					2024	\$443,000			\$443,000	
GUILFORD	SR 1486 (WEST MAIN STREET); SR 1539 (PENNY ROAD)	JAMESTOWN	EXISTING SIDEWALK ON SR 1486 (WEST MAIN STREET) TO PARK ACCESS ON SR 1539 (PENNY ROAD) IN JAMESTOWN. CONSTRUCT SIDEWALK WITH CURB AND GUTTER.		Bike & Ped	STI (Prioritization)	7	High Point Urban Area MPO	EB-5889	Division 7	L, TA50200					2024	\$500,000			\$500,000	
ORANGE	BARNES STREET	CARRBORO	KING STREET TO SR 1005 (JONES FERRY ROAD) IN CARRBORO. CONSTRUCT SIDEWALK.	0.25	Bike & Ped	STI (Prioritization)	7	Durham-Chapel Hill-Carrboro MPO	EB-5890	Division 7	L, TAANY	2026	\$16,000			2027	\$230,000	2023	\$46,000	\$292,000	
ROCKINGHAM	US 220 BUSINESS	MAYODAN	EAST JACKSON STREET IN MAYODAN TO MAYO RIVER STATE PARK. CONSTRUCT MULTI-USE PATH.	1.37	Bike & Ped	STI (Prioritization)	7	Piedmont Triad RPO	EB-5891	Division 7	L, TALT5					2025	\$652,000			\$652,000	
GUILFORD	SUMMERFIELD SOUTH GREENWAY	SUMMERFIELD	US 220 TO CENTERFIELD ROAD IN SUMMERFIELD. CONSTRUCT MULTI-USE PATH.	2.58	Bike & Ped	STI (Prioritization)	7	Greensboro Urban Area MPO	EB-5900	Division 7	L, TAANY	2024	\$390,000			2024	\$3,900,000			\$4,290,000	
GUILFORD	NC 68 (EASTCHESTER DRIVE)	HIGH POINT	CENTENNIAL STREET TO LASSITER DRIVE IN HIGH POINT. CONSTRUCT SIDEWALK.	0.41	Bike & Ped	STI (Prioritization)	7	High Point Urban Area MPO	EB-5922	Division 7	L, TA50200					2025	\$135,000			\$135,000	
GUILFORD	CONE BOULEVARD	GREENSBORO	US 29 (O'HENRY BOULEVARD) TO ST. REGIS ROAD IN	3.08	Bike & Ped	STI (Prioritization)	7	Greensboro Urban Area MPO	EB-5985	Division 7	L, TAANY	2024	\$78,000			2024	\$471,000	2022	\$150,000	\$699,000	
GUILFORD	BENJAMIN PARKWAY; WESTOVER TERRACE		GREENSBORO. CONSTRUCT SIDEWALK. BENJAMIN PARKWAY SIDEPATH FROM ELAM AVENUE TO BATTLEGROUND AVENUE, AND WESTOVER TERRACE FROM BENJAMIN PARKWAY TO SEMINOLE DRIVE IN GREENSBORO. CONSTRUCT SIDEWALK ON BENJAMIN PARKWAY FROM ELAM AVENUE TO AYCOCK STREET, CONSTRUCT SIDEPATH ON BENJAMIN PARKWAY FROM AYC		Bike & Ped	STI (Prioritization)	7	Greensboro Urban Area MPO	EB-5986	Division 7	L, TAANY	2024	\$70,000			2025	\$1,200,000		\$40,000		
GUILFORD	OLD BATTLEGROUND ROAD	GREENSBORO	LAKE BRANDT ROAD TO BICENTENNIAL GREENWAY IN GREENSBORO. CONSTRUCT MULTI-USE PATH.	0.6	Bike & Ped	STI (Prioritization)	7	Greensboro Urban Area MPO	EB-5987	Division 7	L, TAANY	2024	\$11,000			2025	\$990,000	2022	\$99,000	\$1,100,000	
ALAMANCE	LEE AVENUE	ELON	WEST LEBANON AVENUE TO SR 1454 (WEST HAGGARD AVENUE) IN ELON. CONSTRUCT SIDEWALK.	0.15	Bike & Ped	STI (Prioritization)	7	Burlington-Graham MPO	EB-5988	Division 7	L, TA50200	2025	\$5,000			2026	\$272,000	2024	\$30,000	\$307,000	
GUILFORD	CEDROW DRIVE	HIGH POINT	WEST OF I-74 TO EAST OF I-74 IN HIGH POINT. CONSTRUCT MULTI-USE FACILITY ACROSS I-74.	0.08	Bike & Ped	STI (Prioritization)	7	High Point Urban Area MPO	EB-5989	Division 7	L, TA50200	2026	\$160,000	2026	\$180,000	2027	\$2,800,000	2025	\$120,000	\$3,260,000	
GUILFORD	HIGH POINT RAILROAD ESPLANADE	HIGH POINT	LIINDSAY STREET TO CENTENNIAL STREET IN HIGH POINT. CONSTRUCT GREENWAY.	1.02	Bike & Ped	STI (Prioritization)	7	High Point Urban Area MPO	EB-5990	Division 7	L, TA50200					FUNDED FOR PRELIMINARY ENGINEERING ONLY	\$8,000,000	FUNDED FOR PRELIMINARY ENGINEERING ONLY	\$800,000	\$8,800,000	

			BASIC PROJECT INFORMATION											FISC	AL YEAR PROJECT PH	ASE SCHEDULED TO S	START				
COUNTY(S)	ROUTE/CITY	RESPONSIBLE AGENCY	DESCRIPTION	LENGTH (MILES)	MODE	FUNDING PROGRAM	DIVISION(S)	MPOs/RPOs	PROJECT ID	STI CATEGORY FUNDED	FUNDING SOURCE (SEE FUNDING SOURCES TAB FOR MORE INFO)	RIGHT-OF-WAY PROJECTED SCHEDULE	TOTAL REMAINING FUNDS NEEDED FOR RIGHT-OF-WAY	UTILITIES PROJECTED SCHEDULE	TOTAL REMAINING FUNDS NEEDED FOR UTILITIES	CONSTRUCTION PROJECTED SCHEDULE	TOTAL REMAINING FUNDS NEEDED FOR CONSTRUCTION	PROJECTED SCHEDULE FOR OTHER ACTIVITIES	TOTAL REMAINING FUNDS FOR OTHER ACTIVITIES	TOTAL REMAINING FUNDS NEEDED	COMMENT
GUILFORD	SPRING GARDEN STREET	GREENSBORO	MERRITT DRIVE TO EXISTING SIDEWALK WEST OF HOLDEN ROAD IN GREENSBORO. CONSTRUCT SIDEWALK.	0.87	Bike & Ped	STI (Prioritization)	7	Greensboro Urban Area MPO	EB-5992	Division 7	L, TAANY	FUNDED FOR PRELIMINARY ENGINEERING ONLY	\$1,100,000	FUNDED FOR PRELIMINARY ENGINEERING ONLY	\$250,000	FUNDED FOR PRELIMINARY ENGINEERING ONLY	\$2,000,000	FUNDED FOR PRELIMINARY ENGINEERING ONL	\$35,000 Y	\$3,385,000	
ORANGE	NC 54	CARRBORO	ANDERSON PARK TO JAMES STREET IN CARRBORO. CONSTRUCT MULTI-USE PATH ON NORTH SIDE OF NC 54.	0.74	Bike & Ped	STI (Prioritization)	7	Durham-Chapel Hill-Carrboro MPO	EB-5994	Division 7	L, TAANY	FUNDED FOR PRELIMINARY ENGINEERING ONLY	\$43,000			FUNDED FOR PRELIMINARY ENGINEERING ONLY	\$1,188,000	FUNDED FOR PRELIMINARY ENGINEERING ONL	\$238,000	\$1,469,000	
GUILFORD	LAWNDALE DRIVE	GREENSBORO	PISGAH CHURCH ROAD TO LAKE BRANDT ROAD IN GREENSBORO. CONSTRUCT SIDEWALK.	2.54	Bike & Ped	STI (Prioritization)	7	Greensboro Urban Area MPO	EB-5995	Division 7	L, TAANY	2025	\$48,000	2025	\$40,000	2026	\$381,000	2024	\$60,000	\$529,000	
GUILFORD	SR 1001 (NORTH CHURCH STREET)	GREENSBORO	HENRY STREET / ELECTRA DRIVE TO LEES CHAPEL ROAD IN GREENSBORO. CONSTRUCT SIDEWALK.	N 1.2	Bike & Ped	STI (Prioritization)	7	Greensboro Urban Area MPO	EB-5996	Division 7	L, TAANY	2024	\$100,000			2025	\$830,000)		\$930,000	
GUILFORD	GREEN VALLEY ROAD	GREENSBORO	MARKET STREET TO BATTLEGROUND AVENUE IN GREENSBORO. CONSTRUCT SIDEWALKS.	1.29	Bike & Ped	STI (Prioritization)	7	Greensboro Urban Area MPO	EB-5997	Division 7	L, TAANY	2024	\$45,000			2025	\$288,000	2023	\$70,000	\$403,000	
ORANGE	US 15 / US 501	CHAPEL HILL	WILLOW DRIVE TO SR 1741 / SR 1838 (OLD DURHAM- CHAPEL HILL ROAD) IN CHAPEL HILL. CONSTRUCT MULTI- USE PATHS.	1.24	Bike & Ped	STI (Prioritization)	7	Durham-Chapel Hill-Carrboro MPO	EB-5998	Division 7	L, TAANY					2026	\$3,500,000	2023	\$204,000	\$3,704,000	COORDINATE WITH U-5304
GUILFORD	JOHNSON STREET	HIGH POINT	PARRIS AVENUE TO SR 1896 (EAST HARTLEY DRIVE) IN HIGH POINT. CONSTRUCT SIDEWALK.	0.5	Bike & Ped	STI (Prioritization)	7	High Point Urban Area MPO	EB-5999	Division 7	L, TA50200	FUNDED FOR PRELIMINARY ENGINEERING ONLY	\$760,000	FUNDED FOR PRELIMINARY ENGINEERING ONLY	\$30,000	FUNDED FOR PRELIMINARY ENGINEERING ONLY	\$630,000)		\$1,420,000	
GUILFORD	SR 1536 (PENNY ROAD)	HIGH POINT	CITY LAKE PARK TO PIEDMONT ENVIRONMENTAL CENTER IN HIGH POINT. CONSTRUCT MULTI-USE PATH.	0.09	Bike & Ped	STI (Prioritization)	7	High Point Urban Area MPO	EB-6000	Division 7	L, TA50200					FUNDED FOR PRELIMINARY ENGINEERING ONLY	\$1,500,000	FUNDED FOR PRELIMINARY ENGINEERING ONL	\$150,000 Y	\$1,650,000	
GUILFORD	SR 2526 (SUMMIT AVENUE)	GREENSBORO	SULLIVAN STREET TO FOURTH STREET IN GREENSBORO. CONSTRUCT BICYCLE, PEDESTRIAN AND SAFETY IMPROVEMENTS.	0.53	Bike & Ped	STI (Prioritization)	7	Greensboro Urban Area MPO	EB-6009	Division 7	L, TAANY					FUNDED FOR PRELIMINARY ENGINEERING ONLY	\$3,719,000	FUNDED FOR PRELIMINARY ENGINEERING ONL	\$656,000 Y	\$4,375,000	
GUILFORD	US 70 (WEST WENDOVER AVENUE)	HIGH POINT	NC 68 (EASTCHESTER DRIVE) TO GIBSON PARK ENTRANCE IN HIGH POINT. CONSTRUCT SIDEWALK.	1.09	Bike & Ped	STI (Prioritization)	7	High Point Urban Area MPO	EB-6010	Division 7	L, TA50200					FUNDED FOR PRELIMINARY ENGINEERING ONLY	\$220,000			\$220,000	COORDINATE WITH U-6121
GUILFORD	NEW PEDESTRIAN BRIDGE AND APPROACHES	HIGH POINT	EXISTING SIDEWALK TO PIEDMONT ENVIRONMENTAL CENTER ENTRANCE IN HIGH POINT AND JAMESTOWN. CONSTRUCT PEDESTRIAN BRIDGE OVER EAST FORK OF DEEP RIVER.	0.5	Bike & Ped	Transition	7	High Point Urban Area MPO	EB-5517	Pre-STI (Transition)											UNDER CONSTRUCTION BY TOWN OF JAMESTOWN
GUILFORD	LATHAM PARK GREENWAY	GREENSBORO	BATTLEGROUND AVENUE TO MENDENHALL STREET IN GREENSBORO. REMOVE THROUGH LANE ON HILL STREET AND CONSTRUCT MULTI-USE PATH.	0.11	Bike & Ped	Transition	7	Greensboro Urban Area MPO	EB-5518	Pre-STI (Transition)											UNDER CONSTRUCTION BY CITY OF GREENSBORO
GUILFORD	SR 4121 (EAST MAIN STREET)	JAMESTOWN	EXISTING SIDEWALK NEAR JAMESTOWN MUNICIPAL BUILDING TO YORKLEIGH LANE NEAR GUILFORD TECHNICAL COMMUNITY COLLEGE JAMESTOWN CAMPUS/RAGSDALE HIGH SCHOOL COMPLEX IN JAMESTOWN. CONSTRUCT SIDEWALK.	0.57	Bike & Ped	Transition	7	High Point Urban Area MPO	EB-5519	Pre-STI (Transition)											UNDER CONSTRUCTION BY TOWN OF JAMESTOWN
ORANGE	MORGAN CREEK GREENWAY	CARRBORO	WESTERN SECTION, SR 1919 (SMITH LEVEL ROAD) TO UNIVERSITY LAKE IN CARRBORO. CONSTRUCT GREENWA' AND CONNECTIONS.	Y 1.7	Bike & Ped	Transition	7	Durham-Chapel Hill-Carrboro MPO	EL-4828	Pre-STI (Transition)											PLANNING, DESIGN, RIGHT-OF-WAY AND CONSTRUCTION BY TOWN OF CARRBORO
GUILFORD	SR 2128 (BUNCH ROAD)	NCDOT	REPLACE BRIDGE 400106 OVER REEDY FORK CREEK IN OAK RIDGE.	0.25	Highway	Bridges	7	Greensboro Urban Area MPO	B-4958	Division 7											UNDER CONSTRUCTION
ROCKINGHAM	SR 2600 (MIZPAH CHURCH ROAD)	NCDOT	REPLACE BRIDGE 780085 OVER SOUTHERN RAILROAD.	0.25	Highway	Bridges	7	Piedmont Triad RPO	B-4964	Division 7											UNDER CONSTRUCTION
GUILFORD	SR 2821 (HARVEST ROAD)	NCDOT	REPLACE BRIDGE 400161 OVER SOUTH BUFFALO CREEK.	0.25	Highway	Bridges	7	Greensboro Urban Area MPO	B-5344	Division 7											UNDER CONSTRUCTION
ALAMANCE	SR 1212 (POND ROAD)	NCDOT	REPLACE BRIDGE 000170 OVER PRONG OF ALAMANCE CREEK IN ALAMANCE.	0.25	Highway	Bridges	7	Burlington-Graham MPO	B-5347	Highway Fund											UNDER CONSTRUCTION
ORANGE	SR 1005 (OLD GREENSBORO ROAD)	NCDOT	REPLACE BRIDGE 670085 OVER PHIL'S CREEK.	0.25	Highway	Bridges	7	Durham-Chapel Hill-Carrboro MPO	B-5348	Highway Fund											UNDER CONSTRUCTION
ROCKINGHAM	US 220 (NORTHBOUND)	NCDOT	REPLACE BRIDGE 780131 OVER NORFOLK SOUTHERN RAILROAD.	0.25	Highway	Bridges	7	Piedmont Triad RPO	B-5352	Statewide Mobility											UNDER CONSTRUCTION
GUILFORD	I-40 / BUSINESS 85 / US 29 / US 70 / US 220	NCDOT	REPLACE BRIDGE 400299 OVER SOUTH BUFFALO CREEK IN GREENSBORO.	O.25	Highway	Bridges	7	Greensboro Urban Area MPO	B-5356	Statewide Mobility	BFP					2029	\$11,700,000)		\$11,700,000	RIGHT-OF-WAY IN PROGRESS - COORDINATE WITH I-5965
GUILFORD	WILLOW ROAD	NCDOT	REPLACE BRIDGE 400352 OVER I-40 / BUSINESS 85 IN GREENSBORO.	0.25	Highway	Bridges	7	Greensboro Urban Area MPO	B-5713	Division 7	BFP	2028	\$1,000,000			2030	\$8,000,000)		\$9,000,000	"S" FUNDS REFLECT STATE BRIDGE PROGRAI FUNDING
ROCKINGHAM	SR 2351 (WITTY ROAD)	NCDOT	REPLACE BRIDGE 780017 OVER HAW RIVER.	0.25	Highway	Bridges	7	Greensboro Urban Area MPO, Piedmont Triad RPO	B-5715	Division 7											UNDER CONSTRUCTION
ROCKINGHAM	SR 1138 (LINDSEY BRIDGE ROAD)	NCDOT	REPLACE BRIDGE 780140 OVER DAN RIVER	0.25	Highway	Bridges	7	Piedmont Triad RPO	B-5716	Division 7	BGOFF	2023	\$610,000			2025	\$12,300,000)		\$12,910,000	RIGHT-OF-WAY IN PROGRESS
GUILFORD	SR 4240 (GATE CITY BOULEVARD)	NCDOT	REPLACE BRIDGE 400109 AND BRIDGE 400121 OVER SOUTH BUFFALO CREEK IN GREENSBORO.	0.25	Highway	Bridges	7	Greensboro Urban Area MPO	B-5717	Division 7	BFP, S	2021	\$710,000	2021	\$165,000	2022	\$8,957,000)		\$9,832,000	UNDER CONSTRUCTION. "S" FUNDS REFLECT STATE BRIDGE PROGRAM FUNDING
GUILFORD	PATTON AVENUE	NCDOT	REPLACE BRIDGE 400329 OVER I-40 / BUSINESS 85 / US 29 / US 70 / US 220 IN GREENSBORO.	0.25	Highway	Bridges	7	Greensboro Urban Area MPO	B-5718	Division 7	BFP	2027	\$218,000	2027	\$74,000	2028	\$3,350,000)		\$3,642,000	COORDINATEWITH I-5965
ROCKINGHAM	SR 2177 (DAN VALLEY ROAD)	NCDOT	REPLACE BRIDGE 780124 OVER MAYO RIVER IN MADISON.	0.25	Highway	Bridges	7	Piedmont Triad RPO	B-5721	Division 7	BGLT5	2022	\$188,000	2022	\$336,000	2023	\$4,853,000			\$5,377,000	UNDER CONSTRUCTION
ROCKINGHAM	SR 1169 (ISLAND DRIVE)	NCDOT	REPLACE BRIDGE 780277 OVER BEAVER CREEK REPLACE BRIDGE 400054 OVER RICHLAND CREEK IN HIGH	0.25	. ,	Bridges	7	Piedmont Triad RPO	B-5722	Division 7	BGOFF	2023	\$200,000			2024	\$2,000,000			\$2,200,000	
GUILFORD	SR 1158 (JACKSON LAKE ROAD)	NCDOT	POINT.	0.25	Highway	Bridges	7	High Point Urban Area MPO	B-5723	Division 7	BGOFF	2030	\$30,000	2030	\$570,000	2031	\$2,100,000			\$2,700,000	
CASWELL	SR 1710 (GRIERS CHURCH ROAD)	NCDOT	REPLACE BRIDGE 160007 OVER HYCO CREEK. REPLACE BRIDGE 670049 OVER NORTH CAROLINA	0.25	Highway	Bridges	7	Piedmont Triad RPO	B-5725	Division 7	BGOFF	2030	\$30,000			2031	\$1,700,000			\$1,730,000	
ORANGE	NC 86	NCDOT	RAILROAD / NORFOLK SOUTHERN RAILROAD.	0.25	Highway	Bridges	7	Durham-Chapel Hill-Carrboro MPO	B-6037	Region D	BFP	2024	\$250,000			2025	\$2,500,000)		\$2,750,000	
ROCKINGHAM	NC 14 / NC 87	NCDOT	REPLACE BRIDGE 780155 OVER NORFOLK SOUTHERN RAILROAD.	0.25	Highway	Bridges	7	Piedmont Triad RPO	B-6038	Region D	BFP, NHPB	2027	\$390,000	2027	\$163,000	2028	\$3,900,000)		\$4,453,000	
ROCKINGHAM	SR 1535 (PRICE ROAD)	NCDOT	REPLACE BRIDGE 780177 OVER MATRIMONY CREEK IN EDEN.	0.25	Highway	Bridges	7	Piedmont Triad RPO	HB-0035	Division 7	BGOFF	2025	\$180,000	2025	\$180,000	2026	\$3,600,000			\$3,960,000	

			BASIC PROJECT INFORMATION	N I										FISC	CAL YEAR PROJECT PH	ASE SCHEDULED TO S	TART				
COUNTY(S)	ROUTE/CITY	RESPONSIBLE AGENCY	DESCRIPTION	LENGTH (MILES)	MODE	FUNDING PROGRAM	DIVISION(S)	MPOs/RPOs	PROJECT ID	STI CATEGORY FUNDED	FUNDING SOURCE (SEE FUNDING SOURCES TAB FOR MORE INFO)	RIGHT-OF-WAY PROJECTED SCHEDULE	TOTAL REMAINING FUNDS NEEDED FOR RIGHT-OF-WAY	UTILITIES PROJECTED SCHEDULE	TOTAL REMAINING FUNDS NEEDED FOR UTILITIES	CONSTRUCTION PROJECTED SCHEDULE	TOTAL REMAINING FUNDS NEEDED FOR CONSTRUCTION	PROJECTED SCHEDULE FOR OTHER ACTIVITIES	TOTAL REMAINING FUNDS FOR OTHER ACTIVITIES	TOTAL REMAINING FUNDS NEEDED	COMMENT
GUILFORD	VARIOUS	NCDOT	CONSTUCT ROAD IMPROVEMENTS AND WETLANDS MITIGATION AT THE PIEDMONT TRIAD INTERNATIONAL AIRPORT MANUFACTURING SITE IN GREENSBORO.		Highway	Economic Development	7	Greensboro Urban Area MPO	HE-0005	Exempt	S	2022	\$1,000,000	2022	\$500,000	2023	\$30,000,000			\$31,500,000	THIS IS AN ECONOMIC DEVELOPMENT PROJECT FOR BOOM SUPERSONIC. "S" FUNDS REFLECT STATE LEGISLATIVE ALLOCATION. UNDER CONSTRUCTION
ORANGE	SR 1146 (WEST TEN ROAD)	NCDOT	SR 1114 (BUCKHORN ROAD) TO WEST OF SR 1137 (BUSHY COOK ROAD). CONSTRUCT OVERLAY, PAVED SHOULDERS AND TURN LANES.		Highway	Economic Development	7	Durham-Chapel Hill-Carrboro MPO	U-6245	Division 7	Т					2021	\$829,000	2020	\$109,000	\$938,000	UNDER CONSTRUCTION; THIS IS AN ECONOMIC DEVELOPMENT PROJECT FOR MEDLINE.
ALAMANCE	I-40 /I-85	NCDOT	EAST OF GUILFORD COUNTY LINE TO EAST OF NC 49. PAVEMENT REHABILITATION.	5.8	Highway	Interstate Maintenance	7	Burlington-Graham MPO	I-5309	Statewide Mobility											CONSTRUCTION COMPLETED - PROJECT COS INCLUDES I-5836 CONSTRUCTION
GUILFORD	I-40	NCDOT	1.3 MILES EAST OF SR 1850 (SANDY RIDGE ROAD) TO 1.1 MILES EAST OF SR 1556 (GALLIMORE DAIRY ROAD) IN GREENSBORO. PAVEMENT REHABILITATION.	3	Highway	Interstate Maintenance	7	Greensboro Urban Area MPO	I-5734	Statewide Mobility											UNDER CONSTRUCTION - PRIOR YEAR COST IS FOR BRIDGE PRESERVATION; PAVEMENT REHABILITATION COST INCLUDED IN I-5762
GUILFORD	I-74 / US 311	NCDOT	FORSYTH COUNTY LINE TO SR 1300 (GREEN ROAD) IN HIGH POINT. PAVEMENT REHABILITATION.	7.1	Highway	Interstate Maintenance	7	High Point Urban Area MPO	I-5736	Statewide Mobility											UNDER CONSTRUCTION - AMOUNT INCLUDES 1-5767 CONSTRUCTION
GUILFORD	I-40	NCDOT	FORSYTH COUNTY LINE TO 1.3 MILES EAST OF SR 1850 (SANDY RIDGE ROAD). PAVEMENT REHABILITATION.	4	Highway	Interstate Maintenance	7	Greensboro Urban Area MPO, High Point Urban Area MPO	1-5762	Statewide Mobility											UNDER CONSTRUCTION - INCLUDES CONSTRUCTION COST FOR I-5734
GUILFORD	I-85	NCDOT	SR 1113 (KIVETT DRIVE) TO 0.4 MILE NORTH OF I-85 BUSINESS IN HIGH POINT. PAVEMENT REHABILITATION.	2	Highway	Interstate Maintenance	7	High Point Urban Area MPO	I-5789	Statewide Mobility											UNDER CONSTRUCTION - CONSTRUCTION COST INCLUDES I-5738 AND I-5821
GUILFORD	I-85	NCDOT	0.2 MILE NORTH OF SR 3039 (NELSON FARM ROAD) TO 1.3 MILES NORTH OF SR 3029 (YOUNGS MILL ROAD) IN GREENSBORO. PAVEMENT REHABILITATION.	2.4	Highway	Interstate Maintenance	7	Greensboro Urban Area MPO	I-5790	Statewide Mobility											UNDER CONSTRUCTION - AMOUNT INCLUDES I-5855 CONSTRUCTION
GUILFORD	1-40	NCDOT	WEST OF I-73 / US 421 TO HOLDEN ROAD IN GREENSBORO. PAVEMENT REHABILITATION.	1.62	Highway	Interstate Maintenance	7	Greensboro Urban Area MPO	I-5811	Statewide Mobility											UNDER CONSTRUCTION
GUILFORD	I-40 / BUSINESS 85 I-40 / I-85 I-85	NCDOT	I-40 / BUSINESS 85, EAST OF SR 3037 / SR 4240 (EAST GATE CITY BOULEVARD) TO I-85; I-85 NORTH OF SR 3000 (MCCONNELL ROAD) TO I-40; I-40 / I-85, WEST OF SR 3048 (MOUNT HOPE CHURCH ROAD) TO EAST OF SR 3056 (ROCK CREEK DAIRY ROAD). PAVEMENT REHABILITATION.	2 96	Highway	Interstate Maintenance	7	Greensboro Urban Area MPO	I-5812	Statewide Mobility											UNDER CONSTRUCTION
GUILFORD	I-85	NCDOT	RANDOLPH COUNTY LINE TO SR 1113 (KIVETT DRIVE). PAVEMENT REHABILITATION.	4.5	Highway	Interstate Maintenance	7	High Point Urban Area MPO	I-5821	Statewide Mobility											UNDER CONSTRUCTION - CONSTRUCTION COST INCLUDED UNDER I-5789
ALAMANCE	I-40 / I-85	NCDOT	0.2 MILE EAST OF NC 49 TO 0.2 MILE EAST OF NC 54 IN GRAHAM. PAVEMENT REHABILITATION.	2.7	Highway	Interstate Maintenance	7	Burlington-Graham MPO	I-5836	Statewide Mobility											UNDER CONSTRUCTION - CONSTRUCTION FUNDED UNDER I-5309
GUILFORD	I-73	NCDOT	I-85 TO SR 2085 (BRYAN BOULEVARD) IN GREENSBORO. PAVEMENT AND BRIDGE REHABILITATION.	10.7	Highway	Interstate Maintenance	7	Greensboro Urban Area MPO	I-5852												
GUILFORD	I-73 / US 421	NCDOT	I-85 TO I-40	6.62	Highway	Interstate Maintenance	7	Greensboro Urban Area MPO	I-5852A	Statewide Mobility											UNDER CONSTRUCTION
GUILFORD	I-73 / I-840	NCDOT	I-40 TO SR 2085 (BRYAN BOULEVARD)	3.26	Highway	Interstate Maintenance	7	Greensboro Urban Area MPO	I-5852B	Statewide Mobility											UNDER CONSTRUCTION
GUILFORD	I-85 / US 29 / US 70	NCDOT	1 MILE SOUTH OF SR 1129 (GROOMETOWN ROAD) TO 0.3 MILE NORTH OF SR 1129 (GROOMETOWN ROAD) IN GREENSBORO. PAVEMENT REHABILITATION.	1.59	Highway	Interstate Maintenance	7	Greensboro Urban Area MPO	I-5853	Statewide Mobility											UNDER CONSTRUCTION
GUILFORD	I-85	NCDOT	NORTH OF I-73 / US 421 INTERCHANGE TO SR 3300 (SOUTH ELM-EUGENE STREET). PAVEMENT REHABILITATION.	3.3	Highway	Interstate Maintenance	7	Greensboro Urban Area MPO	I-5854	Statewide Mobility											UNDER CONSTRUCTION
GUILFORD	1-85	NCDOT	SR 3300 (SOUTH ELM-EUGENE STREET) TO 0.2 MILE NORTH OF SR 3039 (NELSON FARM ROAD) IN GREENSBORO. PAVEMENT REHABILITATION.	5.5	Highway	Interstate Maintenance	7	Greensboro Urban Area MPO	I-5855	Statewide Mobility											UNDER CONSTRUCTION - CONSTRUCTION COST INCLUDED IN I-5790
GUILFORD	I-785 / I-840	NCDOT	I-85 TO US 70. PAVEMENT REHABILITATION.	2.14	Highway	Interstate Maintenance	7	Greensboro Urban Area MPO	I-5953	Statewide Mobility											UNDER CONSTRUCTION
ALAMANCE, ORANGE	I-40 / I-85	NCDOT	EAST OF NC 54 IN GRAHAM IN ALAMANCE COUNTY TO WEST OF SR 1114 (BUCKHORN ROAD) IN ORANGE COUINTY, PAVEMENT REHABILITATION.	8.73	Highway	Interstate Maintenance	7	Burlington-Graham MPO	I-5954	Statewide Mobility											COMPLETED
GUILFORD	1-40	NCDOT	SOUTH BUFFALO CREEK BRIDGE EAST OF US 220 (FREEMAN MILL ROAD) TO EAST OF SR 3037 / SR 4240 (EAST GATE CITY BOULEVARD) IN GREENSBORO. PAVEMENT REHABILITATION.	5	Highway	Interstate Maintenance	7	Greensboro Urban Area MPO	I-5955	Statewide Mobility	NHPIM					2023	\$13,224,000			\$13,224,000	UNDER CONSTRUCTION. COORDINATE WITH I-5965 AND B-5356
GUILFORD	1-40	NCDOT	I-40, SOUTH BUFFALO CREEK BRIDGE EAST OF US 220 (FREEMAN MILL ROAD) TO EAST OF SR 3037 / SR 4240 (EAST GATE CITY BOULEVARD) IN GREENSBORD. REHABILITATE BRIDGES 400678, 400367, 400364, 400357 400349, 400348, 400340, 400339, 400336, 400329, 400327, 400299, 400291, AND 400285.	7, 5.01	Highway	Interstate Maintenance	7	Greensboro Urban Area MPO	I-5955A	Statewide Mobility	NHPIM					2024	\$10,099,000			\$10,099,000	
GUILFORD, ALAMANCE	I-40 / I-85	NCDOT	EAST OF SR 3056 (ROCK CREEK DAIRY ROAD) IN GUILFORE COUNTY TO WEST OF SR 1226 (UNIVERSITY DRIVE) IN ALAMANCE COUNTY. PAVEMENT REHABILITATION.	D 5.22	Highway	Interstate Maintenance	7	Burlington-Graham MPO, Greensboro Urban Area MPO	I-5956	Statewide Mobility											UNDER CONSTRUCTION
DRANGE	I-40 / I-85	NCDOT	WEST OF SR 1114 (BUCKHORN ROAD) TO WEST OF SR 1006 (ORANGE GROVE ROAD). PAVEMENT REHABILITATION.	6.74	Highway	Interstate Maintenance	7	Durham-Chapel Hill-Carrboro MPO, Burlington-Graham MPO	I-5958	Statewide Mobility	NHFP, NHPIM					2027	\$9,500,000			\$9,500,000	
DRANGE	EXCHANGE PARK LANE	HILLSBOROUGH	SOUTH CHURTON STREET TO FARIBAULT LANE IN HILLSBOROGH. REPAIR BRIDGE 670241 OVER ENO RIVER.	0.13	Highway	Locally Selected	7	Durham-Chapel Hill-Carrboro MPO	HL-0045	Division 7	BGDACV, L					2024	\$153,000	2021	\$20,000	\$173,000	
GUILFORD	BOULEVARD) SR 4240 (EAST GATE CITY	GREENSBORO	WILLOW ROAD TO FLORIDA STREET IN GREENSBORO. MODERNIZE ROADWAY, ADD CURB AND GUTTER, AND CONSTRUCT SIDEWALKS.	0.91	Highway	Locally Selected	7	Greensboro Urban Area MPO	HL-0046	Division 7	BGDA, L, T(DA)	2023	\$250,000			2024	\$3,560,000			\$3,810,000	

			BASIC PROJECT INFORMATION	N										FISC	AL YEAR PROJECT PHA	ASE SCHEDULED TO S	TART				
COUNTY(S)	ROUTE/CITY	RESPONSIBLE AGENCY	DESCRIPTION	LENGTH (MILES)	MODE	FUNDING PROGRAM	DIVISION(S)	MPOs/RPOs	PROJECT ID	STI CATEGORY FUNDED	FUNDING SOURCE (SEE FUNDING SOURCES TAB FOR MORE INFO)	RIGHT-OF-WAY	FOTAL REMAINING FUNDS NEEDED FOR RIGHT-OF-WAY	UTILITIES PROJECTED SCHEDULE	TOTAL REMAINING FUNDS NEEDED FOR UTILITIES	CONSTRUCTION PROJECTED SCHEDULE	TOTAL REMAINING FUNDS NEEDED FOR CONSTRUCTION	PROJECTED SCHEDULE FOR OTHER ACTIVITIES	TOTAL REMAINING FUNDS FOR OTHER ACTIVITIES	TOTAL REMAINING FUNDS NEEDED	COMMENT
GUILFORD	(YANCEYVILLE STREET); SR 2876 (SANDS DRIVE); OLD B	GREENSBORO	SR 2523, LEES CHAPEL ROAD TO FUTURE I-840 (GREENSBORO URBAN LOOP) IN GREENSBORO. WIDEN AND MODERNIZE ROADWAY, ADD CURB AND GUTTER, AND CONSTRUCT SIDEWALKS. SR 2876, EAST CONE BOULEVARD TO MCKNIGHT MILL ROAD IN GREENSBORO CONSTRUCT SIDEWALK. OLD BATTLEGROUND ROAD, US 220 (BATTLEGROUND AVENUE) TO BRITISH LAKE DRIVE II GREENSBORO. CONSTRUCT SIDEWALK.		Highway	Locally Selected	7	Greensboro Urban Area MPO	HL-0047	Division 7	BGDA, L	2024	\$70,000			2024	\$550,000	2024	\$10,000	\$630,000	
GUILFORD	VARIOUS	GREENSBORO	PEDESTRIAN SIGNAL INSTALLATION, ACCESSIBLE RAMP CONSTRUCTION, AND TRAFFIC SIGNAL REPLACEMENT AT VARIOUS INTERSECTIONS IN GREENSBORO.	Г 0.5	Highway	Locally Selected	7	Greensboro Urban Area MPO	HL-0048	Division 7	BGDA, BGDACV, L	2024	\$10,000			2024	\$1,000,000	2022	\$255,000	\$1,265,000	
GUILFORD	HIGH POINT	HIGH POINT	HIGH POINT SIGNAL SYSTEM RETIMING STUDY		Highway	Locally Selected	7	High Point Urban Area MPO	HL-0060	Exempt	CMAQ, L							2023	\$1,523,000	\$1,523,000	
ALAMANCE, GUILFORD, ORANGE	VARIOUS	NCDOT	UNALLOCATED CARBON REDUCTION PROGRAM FUNDS I THE BURLINGON PLANNING ORGANIZATION.	N	Highway	Locally Selected	7	Burlington-Graham MPO	HL-0091	Exempt	CRPDA, L					2023	\$1,708,000			\$1,708,000	
DURHAM, ORANGE, CHATHAM	VARIOUS	NCDOT	UNALLOCATED CARBON REDUCTION PROGRAM FUNDS IN THE DURHAM PLANNING ORGANIZATION.	N	Highway	Locally Selected	5, 7, 8	Durham-Chapel Hill-Carrboro MPO	HL-0094	Exempt	CRPDA, L					2023	\$4,945,000			\$4,945,000	
GUILFORD	VARIOUS	NCDOT	UNALLOCATED CARBON REDUCTION PROGRAM FUNDS I THE GREENSBORO PLANNING ORGANIZATION.	N	Highway	Locally Selected	7	Greensboro Urban Area MPO	HL-0098	Exempt	CRPDA, L					2023	\$4,434,000			\$4,434,000	
DAVIDSON, GUILFORD, RANDOLPH, FORSYTH	VARIOUS	NCDOT	UNALLOCATED CARBON REDUCTION PROGRAM FUNDS I THE HIGH POINT PLANNING ORGANIZATION.	N	Highway	Locally Selected	7, 8, 9	High Point Urban Area MPO	HL-0101	Exempt	CRPDA, L					2023	\$2,366,000			\$2,366,000	
GUILFORD	LINDLEY ROAD	GREENSBORO	LINDLEY ROAD MODERNIZATION.		Highway	Locally Selected	7	Greensboro Urban Area MPO	HL-0126	Division 7	BGANY, L(M)			2024	\$10,000	2024	\$2,294,000	2024	\$10,000	\$2,314,000	
DURHAM, ORANGE, CHATHAM	VARIOUS	NCDOT	DURHAM-CHAPEL HILL-CARRBORO METROPOLITAN PLANNING ORGANIZATION (DCHCMPO) PLANNING ALLOCATION AND UNIFIED WORK PROGRAM.		Highway	Locally Selected	5, 7, 8	Durham-Chapel Hill-Carrboro MPO	U-4727	Division 5, 7, 8	BGDA, L							2024	\$25,394,000	\$25,394,000	PRIOR YEAR AMOUNT INCLUDES \$223K FEDERAL TIGER GRANT
GUILFORD	VARIOUS	NCDOT	GREENSBORO URBAN AREA METROPOLITAN PLANNING ORGANIZATION (GUAMPO) SURFACE TRANSPORTATION BLOCK GRANT DIRECT ATTRIBUTABLE (DA) FUNDS - RESERVED FOR FUTURE PROGRAMMING.		Highway	Locally Selected	7	Greensboro Urban Area MPO	U-5021	Division 7	BGDA					2023	\$71,646,000			\$71,646,000	
DURHAM, ORANGE, CHATHAM	VARIOUS	NCDOT	DURHAM-CHAPEL HILL-CARRBORO METROPOLITAN PLANNING ORGANIZATION (DCHCMPO) SURFACE TRANSPORTATION BLOCK GRANT DIRECT ATTRIBUTABLE (DA) FUNDS - RESERVED FOR FUTURE PROGRAMMING.		Highway	Locally Selected	5, 7, 8	Durham-Chapel Hill-Carrboro MPO	U-5023	Division 5, 7, 8	BGDA					2023	\$48,984,000			\$48,984,000	INCLUDES \$137K TO BE ALLOCATED TO TG- 5235; \$1548K ALLOCATED TO U-4726.
ORANGE, DURHAM	VARIOUS	CHAPEL HILL	VARIABLE MESSAGE SIGNS FOR TRAFFIC MANAGEMENT ON MAJOR CORRIDORS IN CHAPEL HILL.		Highway	Locally Selected	5, 7	Durham-Chapel Hill-Carrboro MPO	U-5543	Exempt											UNDER CONSTRUCTION BY TOWN OF CHAPEL HILL
GUILFORD	VARIOUS	NCDOT	SUPPLEMENTAL FUNDING FOR GREENSBORO URBAN AREA MPO UNIFIED PLANNING WORK PROGRAM.		Highway	Locally Selected	7	Greensboro Urban Area MPO	U-6085	Division 7	BGDA, L							2022	\$8,700,000	\$8,700,000	IN PROGRESS
GUILFORD	BALLINGER ROAD	GREENSBORO	REPLACE BRIDGE 400098 OVER A TRIBUTARY OF HORSEPEN CREEK IN GREENSBORO.	0.25	Highway	Municipal Bridge	7	Greensboro Urban Area MPO	B-5553	Division 7											UNDER CONSTRUCTION BY CITY OF GREENSBORO; MUNICIPAL BRIDGE PROJECT
WAKE, DURHAM, ORANGE	TRIANGLE J COUNCIL OF GOVERNMENTS	TRIANGLE J COUNCIL OF GOVERNMENTS (COG)	TRIANGLE J COUNCIL OF GOVERNMENTS (COG). TRANSPORTATION DEMAND MANAGEMENT PROGRAM FOR ORGANIZATIONS IN TRIANGLE OZONE NON- ATTAINMENT AREA.		Highway	Other	5, 7	Capital Area MPO, Durham-Chapel Hill-Carrboro MPO	C-4924	Exempt											
WAKE, DURHAM, ORANGE	TRIANGLE J COUNCIL OF GOVERNMENTS	NCDOT	TRANSPORTATION DEMAND MANAGEMENT PROGRAM FOR ORGANIZATIONS IN CAPITAL AREA MPO (CAMPO)		Highway	Other	5, 7	Capital Area MPO, Durham-Chapel Hill-Carrboro MPO	C-4924A	Exempt											IN PROGRESS
WAKE, DURHAM, ORANGE	TRIANGLE J COUNCIL OF GOVERNMENTS	NCDOT	TRANSPORTATION DEMAND MANAGEMENT PROGRAM FOR ORGANIZATIONS IN DURHAM-CHAPEL HILL- CARRBORO (DCHC)		Highway	Other	5, 7	Capital Area MPO, Durham-Chapel Hill-Carrboro MPO	C-4924B	Exempt	CMAQ, L							2022	\$714,000	\$714,000	IN PROGRESS
GUILFORD, FORSYTH, CASWELL, DAVIDSON, MONTGOMERY, RANDOLPH, ROCKINGHAM	VARIOUS	PIEDMONT AUTHORITY FOR REGIONAL TRANSPORTATION (PART)	PIEDMONT AUTHORITY FOR REGIONAL TRANSPORTATIO (PART). IMPLEMENT A REGIONAL AIR QUALITY AWARENESS PROGRAM.	N	Highway	Other	7, 8, 9	Greensboro Urban Area MPO, Northwest Piedmont RPO, Winston- Salem Urban Area MPO	C-4936	Exempt											IN PROGRESS BY PIEDMONT AUTHORITY FOR REGIONAL TRANSPORTATION
GUILFORD	VARIOUS	HIGH POINT	CITY OF HIGH POINT SIGNAL SYSTEM EXPANSION AND UPGRADE.	1	Highway	Other	7	High Point Urban Area MPO	C-5558	Exempt											UNDER CONSTRUCTION
GUILFORD	I-85	NCDOT	GUILDFORD COUNTY EXTENSION OF TRAFFIC	+ +	Highway	Other	7	Greensboro Urban Area MPO	C-5600E	Exempt	CMAQ, L, S(M)					2023	\$1,891,000			\$1,891,000	
GUILFORD	1-85		MANAGEMENT SYSTEMS TRIAD TMC UPDGRADE. (TRIANGLE AND TRIAD	1	Highway	Other	7	Greensboro Urban Area MPO	C-5600U	Exempt	CMAQ, S(M)	+			+	2024	\$1,648,000		1	\$1,648,000	
GUILFORD, ORANGE		BURLINGTON	PROJECTS TO IMPROVE CONGESTION AND AIR QUALITY	+ +	Highway	Other	7	Burlington-Graham MPO	C-5602	Exempt	CMAQ, L	2020	\$18,000			2020	\$99,000	2020	\$54,000		
DURHAM ORANGE	VARIOUS	NCDOT	IN THE BURLINGTON-GRAHAM MPO. PROJECTS TO IMPROVE CONGESTION AND AIR QUALITY IN THE DURHAM / CHAPEL HILL / CARRBORO MPO.		Highway	Other	5, 7, 8	Durham-Chapel Hill-Carrboro MPO	C-5605	Exempt	CMAQ, L	2020	\$447,000			2020	\$6,095,000		\$2,051,000		IN PROGRESS
	VARIOUS	GREENSBORO	PROJECTS TO IMPROVE CONGESTION AND AIR QUALITY IN THE GREENSBORO URBAN AREA MPO.		Highway	Other	7	Greensboro Urban Area MPO	C-5607	Exempt	CMAQ, L	2020	\$360,000			2020	\$2,154,000	2020	\$1,080,000	\$3,594,000	
DAVIDSON, GUILFORD, FORSYTH	VARIOUS	HIGH POINT	PROJECTS TO IMPROVE CONGESTION AND AIR QUALITY IN THE HIGH POINT MPO.		Highway	Other	7, 9	High Point Urban Area MPO	C-5609	Exempt	CMAQ, L	2020	\$243,000			2020	\$1,455,000	2020	\$729,000	\$2,427,000	IN PROGRESS
GUILFORD	VARIOUS	JAMESTOWN	CHIMNEY COURT AND JAMESTOWN OAKS DRIVE IN JAMESTOWN. OAKDALE PEDESTRIAN IMPROVEMENTS		Highway	Other	7	High Point Urban Area MPO	C-5609F	Exempt	CMAQ, L	2023	\$40,000			2023	\$550,000			\$590,000	
1	1		CONSTRUCT SIDEWALKS.			Other	7	High Point Urban Area MPO	C-5609L		CMAQ, L					2024	\$1,860,000		1	\$1,860,000	

			BASIC PROJECT INFORMATION										FIS	CAL YEAR PROJECT PHA	ASE SCHEDULED TO S	TART	l			
COUNTY(S)	ROUTE/CITY	RESPONSIBLE AGENCY	DESCRIPTION	LENGTH (MILES) MODE	FUNDING PROGRAM	DIVISION(S)	MPOs/RPOs	PROJECT ID	STI CATEGORY FUNDED	FUNDING SOURCE (SEE FUNDING SOURCES TAB FOR MORE INFO)	RIGHT-OF-WAY PROJECTED SCHEDULE	TOTAL REMAINING FUNDS NEEDED FOR RIGHT-OF-WAY	UTILITIES PROJECTED SCHEDULE	TOTAL REMAINING FUNDS NEEDED FOR UTILITIES	CONSTRUCTION PROJECTED SCHEDULE	TOTAL REMAINING FUNDS NEEDED FOR CONSTRUCTION	PROJECTED SCHEDULE FOR OTHER ACTIVITIES		TOTAL REMAINING FUNDS NEEDED	COMMENT
CHATHAM, ORANGE	VARIOUS	NCDOT	PROJECTS TO IMPROVE CONGESTION AND AIR QUALITY IN THE TRIANGLE AREA RPO.	Highway	Other	7, 8	Central Pines RPO	C-5618	Exempt	CMAQ, L	2020	\$45,000			2020	\$255,000	2020	\$135,000	\$435,000	
MECKLENBURG, WAKE, GUILFORD, FORSYTH, DURHAM, CABARRUS, GASTON, JOHNSTON, UNION, CATAWBA, DAVIDSON, IREDELL, ORANGE, ROWAN, NASH, DAVIE, EDGECOMBE, GRANVILLE, HAYWOOD	VARIOUS	NCDOT	NCDOT TRAFFIC SYSTEMS OPERATIONS. INSTALL STATEWIDE ITS DEVICE OPERATIONS.	Highway	Other	4, 5, 7, 9, 10, 12, 14	Charlotte Regional TPO, Capital Area MPO, Durham-Chapel Hill- Carrboro MPO, Winston-Salem Urban Area MPO, Greensboro Urban Area MPO, Cabarrus-Rowan MPO, High Point Urban Area MPO, Gaston-Cleveland-Lincoln MPO, Greater Hickory MPO, Rocky Mount Urban Area MP	HO-0005	Exempt	CMAQ, S(M)					2022	\$21,605,000			\$21,605,000	UNDER CONSTRUCTION.
MECKLENBURG, WAKE, GUILFORD, FORSYTH, DURHAM, CABARRUS, GASTON, JOHNSTON, UNION, CATAWBA, DAVIDSON, IREDELL, ORANGE, ROWAN, LINCOLN, NASH, CHATHAM, DAVIE, EGGECOMBE, FRANKLIN, GRANVILLE, HAYWOOD, PERSON, SWAIN	NORTH CAROLINA DEPARTMENT OF ENVIRONMENT AND NATUR	NCDOT	NORTH CAROLINA AIR AWARENESS OUTREACH PROGRAN TO PROVIDE EDUCATION AND PRODUCE DAILY AIR QUALITY FORECAST.	A Highway	Other	4, 5, 7, 8, 9, 10 12, 14	Charlotte Regional TPO, Capital Area MPO, Durham-Chapel Hill-Carrboro MPO, Cabarrus-Rowan MPO, Winston-Salem Urban Area MPO, Gaston-Cleveland-Lincoln MPO, Greensboro Urban Area MPO, High Point Urban Area MPO, Greater Hickory MPO, Kerr-Tar RPO, Rocky Mount	но-0009	Exempt	CMAQ, L, S							2022	\$1,604,000	\$1,604,000	"S" FUNDING REFLECTS PARTICIPATION BY DAQ - IN PROGRESS
WAKE, IREDELL, MECKLENBURG, ROWAN, CLEVELAND, UNION, CABARRUS, GASTON, JOHNSTON, DURHAM, LINCOLN, FRANKLIN, ORANGE, CHATHAM, GRANVILLE, HARNETT	STATEWIDE TRAFFIC OPERATIONS	NCDOT	IMPLEMENT STATEWIDE TRAFFIC OPERATIONS ACTIVITIE SUCH AS TRAFFIC MANAGEMENT CENTERS, TRAVELER INFORMATION, INTELLIGENT TRANSPORTATION SYSTEMS (ITS), AND TRAFFIC INCIDENT AND EVENT MANAGEMENT IN THE TRIANGLE AND METROLINA AREAS.	Highway	Other	4, 5, 6, 7, 8, 9, 10, 12	Capital Area MPO, Charlotte Regional TPO, Gaston-Cleveland- Lincoln MPO, Cabarrus-Rowan MPO, Durham-Chapel Hill- Carrboro MPO	HO-0010A	Statewide Mobility	CRPANY, S(M)							2023	\$4,000,000	\$4,000,000	
ORANGE	CHAPEL HILL		FRANKLIN STREET AND ROSEMARY STREET, AND THE STREETS IN BETWEEN FROM MERRITT MILL ROAD TO HENDERSON STREET IN DOWNTOWN CHAPEL HILL. INSTALL NEW MAST ARM AND CURB AND SIDEWALK IMPROVEMENTS.	2 Highway	Other	7	Durham-Chapel Hill-Carrboro MPO	HO-0013	Exempt	DP, L	2025	\$250,000	2026	\$550,000	2026	\$1,300,000	2024	\$400,000	\$2,500,000	DP FUNDS REPRESENTS 2023 FEDERAL APPROPRIATIONS EARMARK FUNDS OF \$2M
ALAMANCE, CUMBERLAND, DURHAM, GUILFORD, WAKE, CASWELL, CHATHAM, GRANVILLE, HARNETT, HOKE, LEE, MONTGOMERY, MOORE, ORANGE, PERSON, RANDOLPH, RICHMOND, ROCKINGHAM, SCOTLAND		NCDOT	LIDAR DATA COLLECTION	Highway	Other	5, 6, 7, 8	Capital Area MPO, Durham-Chapel Hill-Carrboro MPO, Fayetteville Area MPO, Greensboro Urban Area MPO, Burlington-Graham MPO, Cabarrus-Rowan MPO, Central Pines RPO, High Point Urban Area MPO, Kerr-Tar RPO, Lumber River RPO, Mid-Carolina RPO, Northwest Piedm	M-0563D	Statewide Mobility	PROTCT							2024	\$1,285,000	\$1,285,000	
GUILFORD	US 220	NCDOT	SR 2182 (HORSEPEN CREEK ROAD) TO US 220-NC 68 CONNECTOR (R-2413) IN GREENSBORO AND SUMMERFIELD. WIDEN TO MULTI-LANES.	6.3 Highway	Pre-STI (Historic)	7	Greensboro Urban Area MPO	R-2309												
GUILFORD	US 220	NCDOT	COTSWALD TERRACE NORTH OF GREENSBORO TO SR 2182 (HORSEPEN CREEK ROAD)	0.895 Highway	Pre-STI (Historic)	7	Greensboro Urban Area MPO	R-2309AA												COMPLETE
GUILFORD	US 220	NCDOT	SR 2182 (HORSEPEN CREEK ROAD) TO NORTH OF SR 2313 (WINFREE ROAD) IN GREENSBORO	5.4 Highway	Pre-STI (Historic)	7	Greensboro Urban Area MPO	R-2309AB												UNDER CONSTRUCTION
GUILFORD, ROCKINGHAM	FUTURE I-73	NCDOT	NC 68 AT SR 2011 (EDGEFIELD ROAD) IN GUILFORD COUNTY TO US 220-NC 68 INTERSECTION IN ROCKINGHAM COUNTY. FOUR-LANE FREEWAY, ON NEW LOCATION, NC 68 TO US 220 AND FOUR LANES ALONG US 220 TO NC 68 IN ROCKINGHAM COUNTY.		Pre-STI (Historic)	7	Greensboro Urban Area MPO, Piedmont Triad RPO	R-2413	Pre-STI (Transition)											
ROCKINGHAM,	US 220 / FUTURE I-73	NCDOT	HAW RIVER TO NC 68-US 220 INTERSECTION	5.071 Highway	Pre-STI (Historic)	7	Piedmont Triad RPO, Greensboro Urban Area MPO	R-2413C												UNDER CONSTRUCTION

			BASIC PROJECT INFORMATION	N										FIS	CAL YEAR PROJECT PH	ASE SCHEDULED TO	START				
COUNTY(S)	ROUTE/CITY	RESPONSIBLE AGENCY	DESCRIPTION	LENGTH (MILES)	MODE	FUNDING PROGRAM	DIVISION(S)	MPOs/RPOs	PROJECT ID	STI CATEGORY FUNDED	FUNDING SOURCE (SEE FUNDING SOURCES TAB FOR MORE INFO)	RIGHT-OF-WAY PROJECTED SCHEDULE	TOTAL REMAINING FUNDS NEEDED FOR RIGHT-OF-WAY	UTILITIES PROJECTED SCHEDULE	TOTAL REMAINING FUNDS NEEDED FOR UTILITIES	CONSTRUCTION PROJECTED SCHEDULE	TOTAL REMAINING FUNDS NEEDED FOR CONSTRUCTION		OTAL REMAINING UNDS FOR OTHER ACTIVITIES	TOTAL REMAINING FUNDS NEEDED	COMMENT
ROCKINGHAM	US 220 / FUTURE I-73	NCDOT	NC 68 INTERSECTION - CONVERT AT-GRADE INTERSECTION TO INTERCHANGE	1	Highway	Pre-STI (Historic)	7	Piedmont Triad RPO	R-2413CA	Pre-STI (Transition)											IN PROGRESS
GUILFORD	US 421	NCDOT	SR 3389 (WOODY MILL ROAD) AND SR 3418 (NEELLEY ROAD) SOUTH OF GREENSBORO. CONVERT AT-GRADE INTERSECTIONS TO INTERCHANGES.	2	Highway	Pre-STI (Historic)	7	Greensboro Urban Area MPO	R-2612	Exempt											
GUILFORD	US 421	NCDOT	SR 3389 (WOODY MILL ROAD) INTERSECTION SOUTH OF GREENSBORO	0.702	Highway	Pre-STI (Historic)	7	Greensboro Urban Area MPO	R-2612A												COMPLETE
GUILFORD	SR 1486 (GREENSBORO RD) / SR 4121 (HIGH POINT RD)	NCDOT	SR 4228 (VICKREY CHAPEL ROAD) TO SR 1424 (HILLTOP ROAD)	4.35	Highway	Pre-STI (Historic)	7	Greensboro Urban Area MPO, High Point Urban Area MPO	U-2412B	Pre-STI (Transition)											UNDER CONSTRUCTION
GUILFORD	SR 1546 (GUILFORD COLLEGE ROAD)	NCDOT	SOUTH OF SR 1541 (WENDOVER AVENUE) TO NORTH OF SR 1560 (SAPP ROAD)	1.244	Highway	Pre-STI (Historic)	7	Greensboro Urban Area MPO	U-2524AA												COMPLETE
GUILFORD	I-73 / US 421	NCDOT	GREENSBORO WESTERN LOOP, NORTH OF I-85 NEAR SR 1129 (GROOMETOWN ROAD) TO NORTH OF SR 4121 (HIGH POINT ROAD)	4.207	Highway	Pre-STI (Historic)	7	Greensboro Urban Area MPO	U-2524AB												COMPLETE
GUILFORD	I-73 / US 421	NCDOT	GREENSBORO WESTERN LOOP, NORTH OF SR 4121 (HIGH POINT ROAD) TO SOUTH OF I-40	H 3.471	Highway	Pre-STI (Historic)	7	Greensboro Urban Area MPO	U-2524AC												COMPLETE
GUILFORD	I-73 / US 421	NCDOT	GREENSBORO WESTERN LOOP, INTERCHANGE AT PROPOSED HIGH POINT ROAD RELOCATION	1	Highway	Pre-STI (Historic)	7	Greensboro Urban Area MPO	U-2524AE												UNDER CONSTRUCTION
GUILFORD	I-73 / I-840	NCDOT	GREENSBORO WESTERN LOOP, SOUTH OF I-40 TO NORTH OF SR 2147 (WEST FRIENDLY AVENUE)	2.429	Highway	Pre-STI (Historic)	7	Greensboro Urban Area MPO	U-2524BA												COMPLETE
GUILFORD	I-73 / I-840	NCDOT	GREENSBORO WESTERN LOOP, NORTH OF SR 2147 (WESTERIENDLY AVENUE) TO NORTH OF SR 2176 (BRYAN BOULEVARD)	1.872	Highway	Pre-STI (Historic)	7	Greensboro Urban Area MPO	U-2524BB												COMPLETE
GUILFORD	FUTURE I-840	NCDOT	GREENSBORO WESTERN LOOP, NORTH OF SR 2176 (BRYAN BOULEVARD) TO US 220 (BATTLEGROUND AVENUE)	3.54	Highway	Pre-STI (Historic)	7	Greensboro Urban Area MPO	U-2524C	Pre-STI (Transition)	NHP					2013	\$54,285,000				UNDER CONSTRUCTION; GARVEE BOND FUNDING \$105.9 MILLION; PAYBACK FY 2013- 2024
GUILFORD	I-73 / I-840	NCDOT	GREENSBORO WESTERN LOOP, ITS INSTALLATION GREENSBORO EASTERN LOOP, SOUTH OF SR 3041 (CLAPP	P 1.000	Highway	Pre-STI (Historic)	7	Greensboro Urban Area MPO	U-2524E												COMPLETE
GUILFORD ALAMANCE	I-785 / I-840 NEW ROUTE	NCDOT	FARMS ROAD) TO US 70 RELOCATION NEW ROUTE, US 70 TO NC 100 IN ELON. CONSTRUCT MULTI-LANE FACILITY. PART ON NEW LOCATION.	2.1	Highway Highway	Pre-STI (Historic) Pre-STI (Historic)	7	Greensboro Urban Area MPO Burlington-Graham MPO	U-2525A U-3110												COMPLETE GARVEE BONDS: SEE INDIVIDUAL SEGMENTS FOR BOND AMOUNTS AND PAYBACK YEARS
ALAMANCE	NEW ROUTE	NCDOT	US 70 TO NORTH OF SR 1309 (WESTBROOK AVENUE)	0.87	Highway	Pre-STI (Historic)	7	Burlington-Graham MPO	U-3110A												COMPLETE
ALAMANCE	NEW ROUTE	NCDOT	IMPROVEMENTS ON SR 1311 (COOK ROAD), SR 1309 (WESTBROOK AVENUE) TO NC 100, PART ON NEW LOCATION	0.9	Highway	Pre-STI (Historic)	7	Burlington-Graham MPO	U-3110B	Pre-STI (Transition)	BG5200					2011	\$3,444,000)		\$3,444,000	COMPLETE; GARVEE BOND FUNDING \$10.5 MILLION; PAYBACK FY 2011 - FY 2022
ROCKINGHAM	US 29 BUSINESS/US 158 (FREEWAY DRIVE)	NCDOT	SOUTH SCALES STREET TO NC 14 IN REIDSVILLE. WIDEN TO MULTI-LANES.	5.6	Highway	Pre-STI (Historic)	7	Piedmont Triad RPO	U-3326												
ROCKINGHAM	US 29 BUSINESS (FREEWAY DRIVE)	NCDOT	SOUTH SCALES STREET TO SR 2686 (RICHARDSON DRIVE)	1.86	Highway	Pre-STI (Historic)	7	Piedmont Triad RPO	U-3326A												COMPLETE
ROCKINGHAM	US 29 BUSINESS / US 158 (FREEWAY DRIVE)	NCDOT	SR 2686 (RICHARDSON DRIVE) TO NC 14	3.98	Highway	Pre-STI (Historic)	7	Piedmont Triad RPO	U-3326B												UNDER CONSTRUCTION
GUILFORD	SR 1556 (GALLIMORE DAIRY ROAD)	NCDOT	AIRPARK ROAD TO SR 1008 (WEST MARKET STREET) IN GREENSBORO. WIDEN TO MULTILANES.		Highway	Pre-STI (Historic)	7	Greensboro Urban Area MPO	U-4015B												COMPLETE
ORANGE	US 15 / US 501	NCDOT	SR 1742 (EPHESUS CHURCH ROAD). INTERSECTION IMPROVEMENTS.	0.5	Highway	Pre-STI (Historic)	7	Durham-Chapel Hill-Carrboro MPO	U-5304C												WORK COMPLETED UNDER U-5550.
GUILFORD	US 220 (BATTLEGROUND AVENUE)	NCDOT	INTERSECTION WITH BRASSFIELD ROAD AND APPROACHES	0.5	Highway	Pre-STI (Historic)	7	Greensboro Urban Area MPO	U-5306D												PROJECT COMPLETE
ALAMANCE, CASWELL, GUILFORD, ORANGE, ROCKINGHAM	VARIOUS	NCDOT	SAFETY IMPROVEMENTS AT VARIOUS LOCATIONS IN DIVISION 7.		Highway	Safety	7	Piedmont Triad RPO, Burlington- Graham MPO, Durham-Chapel Hill- Carrboro MPO, Greensboro Urban Area MPO, High Point Urban Area MPO, Central Pines RPO	HS-2007												
GUILFORD	I-85 BUSINESS/US29/70	NCDOT	I-85 BUSINESS/US 29/70 SOUTHBOUND AND NORTHBOUND FROM RANDOLPH COUNTY LINE TO NORTH OF SR 1145 (RIVERDALE DRIVE) IN HIGH POINT. INSTALL GUARDRAIL.	6.52	Highway	Safety	7	Greensboro Urban Area MPO	HS-2007A	Region D	HSIP					2021	\$540,000			\$540,000	UNDER CONSTRUCTION
GUILFORD	I-85 BUSINESS/US29/70	NCDOT	I-85 BUSINESS/US 29/70 NORTHBOUND FROM NORTH OF SR 1145 (RIVERDALE DRIVE) TO I-85 IN HIGH POINT. INSTALL GUARDRAIL.	3.13	Highway	Safety	7	Greensboro Urban Area MPO	HS-2007B	Region D	HSIP					2021	\$270,000			\$270,000	UNDER CONSTRUCTION
ALAMANCE, CASWELL, GUILFORD, ORANGE, ROCKINGHAM	VARIOUS	NCDOT	VARIOUS SECONDARY ROUTES. INSTALL LONG-LIFE PAVEMENT MARKINGS.		Highway	Safety	7	Burlington-Graham MPO, Central Pines RPO, Greensboro Urban Area MPO, Piedmont Triad RPO	HS-2007C	Division 7	HSIP					2021	\$1,717,000			\$1,717,000	UNDER CONSTRUCTION
GUILFORD	I-74 AND US 29/70	NCDOT	I-74 AND US 29/70 (I-85 BUSINESS INTERCHANGE). UPGRADE SIGNALS, PAVEMENT MARKINGS, AND SIGNING.	1	Highway	Safety	7	High Point Urban Area MPO	HS-2007D	Statewide Mobility	HSIP					2024	\$400,000			\$400,000	UNDER CONSTRUCTION
GUILFORD	NC 62	NCDOT	NC 62 FROM WEST OF SR 1138 (TOM BALL ROAD) TO WEST OF THE ALAMANCE COUNTY LINE. INSTALL PAVEMENT MARKINGS.	20.69	Highway	Safety	7	Greensboro Urban Area MPO	HS-2007E	Division 7	HSIP					2023	\$802,000			\$802,000	UNDER CONSTRUCTION
ALAMANCE	NC 87	NCDOT	NC 87 AT I-40 EASTBOUND ON-RAMP. INSTALL PEDESTRIAN ACCOMMODATIONS.	0.5	Highway	Safety	7	Burlington-Graham MPO	HS-2007F	Region D	HSIP					2024	\$87,000)		\$87,000	
GUILFORD	US 29	NCDOT	US 29 AT LAKEVIEW MEMORIAL PARK CEMETERY ENTRANCE. CONSTRUCT DIRECTIONAL CROSSOVER.	0.5	Highway	Safety	7	Greensboro Urban Area MPO	HS-2007G	Statewide Mobility	HSIP					2024	\$410,000			\$410,000	
ORANGE	SR 1009 (OLD NC 86)	NCDOT	SR 1727 (EUBANKS ROAD) NEAR CHAPEL HILL. MODIFY RIGHT TURN LANE.	0.5	Highway	Safety	7	Durham-Chapel Hill-Carrboro MPO	HS-2007H	Division 7	HSIP	2024	\$10,000	2024	\$5,000	2025	\$137,000)		\$152,000	
GUILFORD	SR 4240 (EAST GATE CITY BOULEVARD / LEE STREET)	NCDOT	SR 4240 (EAST GATE CITY BOULEVARD / LEE STREET) AT I- 40 WESTBOUND RAMPS. INTERSECTION AND TURN LANE IMPROVEMENTS, AND TRAFFIC SIGNAL INSTALLATION.		Highway	Safety	7	Greensboro Urban Area MPO	HS-2007I	Statewide Mobility	HSIP			2025	\$5,000	2026	\$752,000			\$757,000	
ORANGE	NC 86	NCDOT	NC 86 (MARTIN LUTHER KING BOULEVARD) AT CRITZ DRIVE. INSTALL PEDISTRIAN IMPROVEMENTS.	0.5	Highway	Safety	7	Durham-Chapel Hill-Carrboro MPO	HS-2007J	Region D	HSIP					2025	\$175,000			\$175,000	

			BASIC PROJECT INFORMATION	N										FISC	CAL YEAR PROJECT PH	ASE SCHEDULED TO	START				
COUNTY(S)	ROUTE/CITY	RESPONSIBLE AGENCY	DESCRIPTION	LENGTH (MILES)	MODE	FUNDING PROGRAM	DIVISION(S)	MPOs/RPOs	PROJECT ID	STI CATEGORY FUNDED	FUNDING SOURCE (SEE FUNDING SOURCES TAB FOR MORE INFO)	RIGHT-OF-WAY PROJECTED SCHEDULE	TOTAL REMAINING FUNDS NEEDED FOR RIGHT-OF-WAY	UTILITIES PROJECTED SCHEDULE	TOTAL REMAINING FUNDS NEEDED FOR UTILITIES	CONSTRUCTION PROJECTED SCHEDULE	TOTAL REMAINING FUNDS NEEDED FOR CONSTRUCTION	PROJECTED SCHEDULE FOR OTHER ACTIVITIES	TOTAL REMAINING FUNDS FOR OTHER ACTIVITIES	TOTAL REMAINING FUNDS NEEDED	COMMENT
GUILFORD	1-40	NCDOT	I-40 WEST MEDIAN FROM BUFFALO CREEK BRIDGE EAST FOR 1550 FEET AND I-40 EAST EXIT 219 TO US 29 SOUTH. INSTALL GUARDRAIL.	. 0.4	Highway	Safety	7	Greensboro Urban Area MPO	HS-2007K	Statewide Mobility	HSIP					2024	\$265,000)		\$265,000	
ALAMANCE, CASWELL, GUILFORD, ORANGE, ROCKINGHAM	VARIOUS	NCDOT	SAFETY IMPROVEMENTS AT VARIOUS LOCATIONS IN DIVISION 7.		Highway	Safety	7	Piedmont Triad RPO, Burlington- Graham MPO, Durham-Chapel Hill- Carrboro MPO, Greensboro Urban Area MPO, High Point Urban Area MPO, Central Pines RPO	HS-2407												PROGRAMMED FOR PRELIMINARY ENGINEERING ONLY. INDIVIDUAL PROJECTS AND FUNDING TO BE REQUESTED IN THE FUTURE AS NEEDED.
GUILFORD	SR 2526 (SUMMIT AVENUE)		TEXTILE DRIVE INTERSECTION. INSTALL PEDESTRIAN SIGNAL HEADS, CROSSWALK, AND OTHER INSTERSECTION IMPROVEMENTS.	N 0.5	Highway	Safety	7	Greensboro Urban Area MPO	HS-2407A	Division 7	HSIP			2024	\$5,000	2025	\$70,000)		\$75,000	
ALAMANCE, CASWELL, GUILFORD, ORANGE, ROCKINGHAM	VARIOUS	NCDOT	DIVISION 7 RUMBLE STRIPS, GUARDRAIL, SAFETY AND LIGHTING IMPROVEMENTS AT SELECTED LOCATIONS.		Highway	Safety	7	Piedmont Triad RPO, Burlington- Graham MPO, Durham-Chapel Hill- Carrboro MPO, Greensboro Urban Area MPO, High Point Urban Area MPO, Central Pines RPO	W-5207												COMPLETED
ALAMANCE, CASWELL, GUILFORD, ORANGE, ROCKINGHAM	VARIOUS	NCDOT	SAFETY IMPROVEMENTS AT VARIOUS LOCATIONS IN DIVISION 7.		Highway	Safety	7	Piedmont Triad RPO, Burlington- Graham MPO, Durham-Chapel Hill- Carrboro MPO, Greensboro Urban Area MPO, High Point Urban Area MPO, Central Pines RPO	W-5707												IN PROGRESS
ALAMANCE, CASWELL, GUILFORD, ORANGE, ROCKINGHAM	VARIOUS	NCDOT	SAFETY IMPROVEMENTS AT VARIOUS LOCATIONS.		Highway	Safety	7	Piedmont Triad RPO, Burlington- Graham MPO, Durham-Chapel Hill- Carrboro MPO, Greensboro Urban Area MPO, High Point Urban Area MPO, Central Pines RPO	W-5707DIV	Division 7	HSIP	2020	\$90,000			2020	\$555,000			\$645,000	
ALAMANCE, CASWELL, GUILFOR D, ORANGE, ROCKINGHAM	VARIOUS	NCDOT	SAFETY IMPROVEMENTS AT VARIOUS LOCATIONS.		Highway	Safety	7	Piedmont Triad RPO, Burlington- Graham MPO, Durham-Chapel Hill- Carrboro MPO, Greensboro Urban Area MPO, High Point Urban Area MPO, Central Pines RPO	W-5707REG	Region D	HSIP	2020	\$90,000			2020	\$555,000			\$645,000	
ALAMANCE, CASWELL, GUILFORD, ORANGE, ROCKINGHAM	VARIOUS	NCDOT	SAFETY IMPROVEMENTS AT VARIOUS LOCATIONS.		Highway	Safety	7	Piedmont Triad RPO, Burlington- Graham MPO, Durham-Chapel Hill- Carrboro MPO, Greensboro Urban Area MPO, High Point Urban Area MPO, Central Pines RPO	W-5707SW	Statewide Mobility	HSIP	2020	\$120,000			2020	\$740,000)		\$860,000	
ALAMANCE, CASWELL, GUILFORD, ORANGE, ROCKINGHAM	VARIOUS	NCDOT	SAFETY IMPROVEMENTS AT VARIOUS LOCATIONS IN DIVISION 7.		Highway	Safety	7	Piedmont Triad RPO, Burlington- Graham MPO, Durham-Chapel Hill- Carrboro MPO, Greensboro Urban Area MPO, High Point Urban Area MPO, Central Pines RPO	W-5807												
GUILFORD	US 220 EASTBOUND	NCDOT	SR 2526 (SUMMIT AVENUE) RAMP TERMINALS IN GREENSBORO. MODIFY CHANNELIZATION ISLAND AND INSTALL TRAFFIC SIGNAL, PEDESTRIAN HEADS, AND CROSSWALKS.	0.5	Highway	Safety	7	Greensboro Urban Area MPO	W-5807A	Region D	HSIP, VRU	2023	\$150,000			2024	\$450,000)		\$600,000	RIGHT-OF-WAY IN PROGRESS
ALAMANCE	SR 1301 (BOONE STATION DRIVE)	NCDOT	SR 1301 (ST. MARKS CHURCH ROAD) / JAVA LANE AND GLIDWELL DRIVE / TIKI LANE IN BURLINGTON. INSTALL PEDESTRIAN SIGNALS AND CURB RAMPS, AND REVISE PAVEMENT MARKINGS.	0.5	Highway	Safety	7	Burlington-Graham MPO	W-5807B	Division 7	HSIP					2023	\$75,000)		\$75,000	
ORANGE, DURHAM	I-85	NCDOT	WEST OF SR 1006 (ORANGE GROVE ROAD) IN ORANGE COUNTY TO WEST OF SR 1400 (SPARGER ROAD) IN DURHAM COUNTY. ADD LANES.	7.8	Highway	STI (Prioritization)	5, 7	Durham-Chapel Hill-Carrboro MPO	I-0305	Statewide Mobility											COORDINATE WITH U-5845
ORANGE, DURHAM	I-85	NCDOT	WEST OF SR 1006 (ORANGE GROVE ROAD) IN ORANGE COUNTY TO WEST OF SR 1400 (SPARGER ROAD) IN DURHAM COUNTY. ADD LANES.	7.81	Highway	STI (Prioritization)	5, 7	Durham-Chapel Hill-Carrboro MPO	I-0305A	Statewide Mobility	NHP	FUNDED FOR PRELIMINARY ENGINEERING ONLY	\$17,900,000	FUNDED FOR PRELIMINARY ENGINEERING ONL	\$1,200,000 Y	FUNDED FOR PRELIMINARY ENGINEERING ONLY	\$120,898,000 Y)		\$139,998,000	PROJECT FUNDED FOR PRELIMINARY ENGINEERING ONLY.
ORANGE	I-85	NCDOT	SR 1009 (SOUTH CHURTON STREET) IN HILLSBOROUGH. INTERCHANGE IMPROVEMENTS.	1	Highway	STI (Prioritization)	7	Durham-Chapel Hill-Carrboro MPO	I-0305B	Statewide Mobility	NHP	2028	\$52,800,000	2028	\$1,200,000	2031	\$57,200,000)		\$111,200,000	SCOPE PREVIOUSLY INCLUDED UNDER I-
ORANGE	I-85	NCDOT	NC 86 IN HILLSBOROUGH. UPGRADE INTERCHANGE.	1	Highway	STI (Prioritization)	7	Durham-Chapel Hill-Carrboro MPO	I-0305C	Statewide Mobility	NHP	FUNDED FOR PRELIMINARY ENGINEERING ONLY	\$11,800,000	FUNDED FOR PRELIMINARY ENGINEERING ONL	\$3,100,000	FUNDED FOR PRELIMINARY ENGINEERING ONLY	\$56,500,000			\$71,400,000	SCOPE PREVIOUSLY INCLUDED UNDER I- 5984. PROJECT FUNDED FOR PRELIMINARY ENGINEERING ONLY.
ORANGE, DURHAM	I-40	NCDOT	I-85 IN ORANGE COUNTY TO NC 147 (DURHAM FREEWAY / TRIANGLE EXPRESSWAY) IN DURHAM COUNTY. WIDEN TO SIX LANES AND INSTALL ITS.		Highway	STI (Prioritization)	5, 7	Durham-Chapel Hill-Carrboro MPO	I-3306												
ORANGE	I-40	NCDOT	1-85 IN ORANGE COUNTY TO DURHAM COUNTY. WIDEN TO SIX LANES, IMPROVE NC 86 INTERCHANGE, AND INSTALL ITS.	11.73	Highway	STI (Prioritization)	7	Durham-Chapel Hill-Carrboro MPO	I-3306A	Statewide Mobility	NHP, S(M)	2021	\$10,724,000	2021	\$628,000	2021	\$303,565,000)		\$314,917,000	UNDER CONSTRUCTION; DESIGN-BUILD PROJECT; \$51 MILLION FOR CONSTRUCTION - PAYBACK 2021-2035
ORANGE	1-40	NCDOT	NC 86 INTERSECTION. UPGRADE TO A REDUCED CONFLICT INTERSECTIONS FROM NORTHWOOD DRIVE TO RAMP C/D AT I-40 INTERCHANGE.	0.47	Highway	STI (Prioritization)	7	Durham-Chapel Hill-Carrboro MPO	I-3306AC	Region D	NHP	2024	\$550,000	2024	\$450,000	2026	\$4,350,000)		\$5,350,000	
ORANGE	1-40	NCDOT	I-85 IN ORANGE COUNTY TO DURHAM COUNTY. TOWING CONTRACT FOR I-3306A CONSTRUCTION.	G	Highway	STI (Prioritization)	7	Durham-Chapel Hill-Carrboro MPO	I-3306AD	Statewide Mobility	Т					2023	\$2,280,000)		\$2,280,000	UNDER CONSTRUCTION
ALAMANCE	I-40 / I-85	NCDOT	SR 1007 (MEBANE-OAKS ROAD) IN MEBANE. INTERCHANGE IMPROVEMENTS.	1	Highway	STI (Prioritization)	7	Burlington-Graham MPO	I-5711	Statewide Mobility	NHP					2020	\$9,830,000)		\$9,830,000	UNDER CONSTRUCTION;
GUILFORD	I-40 / US 421	NCDOT	SR 1850 (SANDY RIDGE ROAD) IN GREENSBORO. INTERCHANGE IMPROVEMENTS.	1	Highway	STI (Prioritization)	7	Greensboro Urban Area MPO	I-5712	Statewide Mobility	NHP	2026	\$12,700,000	2026	\$800,000	2028	\$18,600,000)		\$32,100,000	
ROCKINGHAM	FUTURE I-73 / US 220	NCDOT	US 311 / NC 135 INTERCHANGE. REPLACE BRIDGE 780074 AND UPGRADE INTERCHANGE.	1	Highway	STI (Prioritization)	7	Piedmont Triad RPO	I-5898	Region D	Т	2022	\$1,500,000	2022	\$1,600,000	2025	\$19,200,000			\$22,300,000	RIGHT-OF-WAY IN PROGRESS
GUILFORD	I-40 / BUSINESS 85 / US 29 / US 70 / US 220	NCDOT	ELM-EUGENE STREET IN GREENSBORO. INTERCHANGE IMPROVEMENTS.	1	Highway	STI (Prioritization)	7	Greensboro Urban Area MPO	I-5964	Statewide Mobility	NHP					2023	\$575,000)		\$575,000	

			BASIC PROJECT INFORMATION	ı										FIS	CAL YEAR PROJECT PH	ASE SCHEDULED TO S	START				
COUNTY(S)	ROUTE/CITY	RESPONSIBLE AGENCY	DESCRIPTION	LENGTH (MILES)	MODE	FUNDING PROGRAM	DIVISION(S)	MPOs/RPOs	PROJECT ID	STI CATEGORY FUNDED	FUNDING SOURCE (SEE FUNDING SOURCES TAB FOR MORE INFO)	RIGHT-OF-WAY PROJECTED SCHEDULE	TOTAL REMAINING FUNDS NEEDED FOR RIGHT-OF-WAY	UTILITIES PROJECTED SCHEDULE	TOTAL REMAINING FUNDS NEEDED FOR UTILITIES	CONSTRUCTION PROJECTED SCHEDULE	TOTAL REMAINING FUNDS NEEDED FOR CONSTRUCTION	PROJECTED SCHEDULE FOR OTHER ACTIVITIES	TOTAL REMAINING FUNDS FOR OTHER ACTIVITIES	TOTAL REMAINING FUNDS NEEDED	COMMENT
GUILFORD	I-40 / BUSINESS 85 / US 29 / US 70 / US 220	NCDOT	US 220 / SR 1398 (FREEMAN MILL ROAD) TO US 29 / US 70 / US 220 IN GREENSBORO. ADD LANES, IMPROVE SR 1007 (RANDLEMAN ROAD) AND ELM-EUGENE STREET INTERCHANGES, AND REPLACE NORFOLK-SOUTHERN RAILROAD BRIDGE OVERPASS EAST OF ELM-EUGENE STREET.	2.87	Highway	STI (Prioritization)	7	Greensboro Urban Area MPO	I-5965	Statewide Mobility	NHP	FUNDED FOR PRELIMINARY ENGINEERING ONLY	\$11,000,000	FUNDED FOR D PRELIMINARY ENGINEERING ONL	\$3,732,000 Y	FUNDED FOR PRELIMINARY ENGINEERING ONLY	\$109,200,000			\$123,932,000	COORDINATE WITH B-5356 AND B-5718
GUILFORD	1-40	NCDOT	SR 1860 (MACY GROVE ROAD). CONVERT GRADE SEPARATION TO INTERCHANGE.	1	Highway	STI (Prioritization)	7	High Point Urban Area MPO	I-5980	Region D	Т	FUNDED FOR PRELIMINARY ENGINEERING ONLY	\$5,200,000	FUNDED FOR D PRELIMINARY ENGINEERING ONL	\$3,300,000 Y	FUNDED FOR PRELIMINARY ENGINEERING ONLY	\$43,700,000			\$52,200,000	
FORSYTH, GUILFORD	I-40	NCDOT	I-74 US 311 IN WINSTON-SALEM TO US 421 / BUSINESS 40 IN GUILFORD COUNTY. WIDEN TO 6 LANES.	10.1	Highway	STI (Prioritization)	7, 9	Winston-Salem Urban Area MPO, High Point Urban Area MPO	I-5981												
GUILFORD, FORSYTH	1-40	NCDOT	NC 66 TO US 421 / BUSINESS 40.	2.83	Highway	STI (Prioritization)	7, 9	High Point Urban Area MPO, Winston-Salem Urban Area MPO	I-5981C	Statewide Mobility	NHP	FUNDED FOR PRELIMINARY ENGINEERING ONLY	\$4,900,000	FUNDED FOR D PRELIMINARY ENGINEERING ONL	\$200,000	FUNDED FOR PRELIMINARY ENGINEERING ONLY	\$83,100,000			\$88,200,000	
GUILFORD	I-40 / I-85	NCDOT	SR 3056 (ROCK CREEK DAIRY ROAD) INTERCHANGE. UPGRADE INTERCHANGE AREA.	1	Highway	STI (Prioritization)	7	Greensboro Urban Area MPO	I-6004	Division 7	NHP	2026	\$1,829,000	2026	\$20,000	2027	\$10,900,000			\$12,749,000	
ALAMANCE	I-40 / I-85	NCDOT	SR 1158 (HUFFMAN MILL ROAD) INTERCHANGE. CONSTRUCT ADDITIONAL LEFT TURN LANE ON 1-40 WESTBOUND RAMP AND IMPROVE OPERATIONS AT SR 1308 (GARDEN ROAD) INTERSECTION.	0.5	Highway	STI (Prioritization)	7	Burlington-Graham MPO	I-6009	Statewide Mobility	Т	FUNDED FOR PRELIMINARY ENGINEERING ONLY	\$700,000	FUNDED FOR D PRELIMINARY ENGINEERING ONL	\$100,000 Y	FUNDED FOR PRELIMINARY ENGINEERING ONLY	\$1,000,000			\$1,800,000	
ALAMANCE	I-40 / I-85	NCDOT	SR 1981 (TROLLINGWOOD-HAWFIELDS ROAD) IN MEBANE. UPGRADE INTERCHANGE.	1	Highway	STI (Prioritization)	7	Burlington-Graham MPO	I-6059	Division 7	NHP	FUNDED FOR PRELIMINARY ENGINEERING ONLY	\$600,000	FUNDED FOR D PRELIMINARY ENGINEERING ONL	\$200,000 Y	FUNDED FOR PRELIMINARY ENGINEERING ONLY	\$7,100,000			\$7,900,000	
FORSYTH, GUILFORD	US 158	NCDOT	MULTLANES NORTH OF US 421 / I-40 BUSINESS IN WINSTON-SALEM TO US 220 IN STOKESDALE. WIDEN TO A FOUR LANE DIVIDED FACILITY	18.8	Highway	STI (Prioritization)	7, 9	Winston-Salem Urban Area MPO, Greensboro Urban Area MPO	R-2577												
FORSYTH, GUILFORD	US 158	NCDOT	SR 1965 (BELEWS CREEK ROAD) TO NORTH OF SR 1969 (PINEY GROVE ROAD)/SR 1962 (KERNERSVILLE ROAD). WIDEN TO MULTI-LANES.	7.53	Highway	STI (Prioritization)	7, 9	Winston-Salem Urban Area MPO, Greensboro Urban Area MPO	R-2577B	Region D	Т	FUNDED FOR PRELIMINARY ENGINEERING ONLY	\$38,800,000	FUNDED FOR PRELIMINARY ENGINEERING ONL	\$9,700,000	FUNDED FOR PRELIMINARY ENGINEERING ONLY	\$60,300,000			\$108,800,000	
GUILFORD	US 158	NCDOT	NORTH OF SR 2034 (ANTHONY ROAD) TO US 220. WIDEN TO MULTI-LANES.	5.89	Highway	STI (Prioritization)	7	Greensboro Urban Area MPO	R-2577C	Not Funded	T	NOT FUNDED	\$74,608,000	NOT FUNDED	\$625,000	NOT FUNDED	\$48,400,000	NOT FUNDED		\$123,633,000	
GUILFORD	US 29; SR 4771 (REEDY FORK PARKWAY)	NCDOT	US 29 / SR 4771 (REEDY FORK PARKWAY) INTERCHANGE IMPROVEMENTS IN GREENSBORO. IMPROVE ROADWAY, MODIFY INTERCHANGE, AND REPLACE BRIDGE 400360	1	Highway	STI (Prioritization)	7	Greensboro Urban Area MPO	R-4707	Region D	Ţ	2019	\$5,824,000)		2021	\$57,534,000	2019	\$4,019,000	\$67,377,000	UNDER CONSTRUCTION; BUILD NC BONDS: \$3.119 MILLION FOR PE AND \$4.854 MILLION FOR RIGHT-OF-WAY - PAYBACK 2019-2033 (FY 2019 / YR 1 SALE), AND \$11.262 MILLION FOR CONSTRUCTION - PAYBACK 2022-2036 (FY 2022 / YR 4 SALE)
ROCKINGHAM	NC 87	NCDOT	SR 1998 (WENTWORTH STREET) / SR 1001 (SANDY CROSS ROAD), INTERSECTION REALIGNMENT.	0.5	Highway	STI (Prioritization)	7	Piedmont Triad RPO	R-5704	Region D											UNDER CONSTRUCTION
GUILFORD	NC 68; NC 150	NCDOT	ALONG NC 68 AND NC 150 IN OAK RIDGE. INTERSECTION IMPROVEMENTS.	0.5	Highway	STI (Prioritization)	7	Greensboro Urban Area MPO	R-5725	Region D	Т	2022	\$1,287,000	2022	\$500,000	2023	\$7,320,000			\$9,107,000	COORDINATE WITH U-6127. RIGHT OF WAY
ROCKINGHAM	NC 65 / NC 87	NCDOT	WEST OF SR 2371 (OLD COUNTY HOME ROAD) IN WENTWORTH TO US 158 / US 29 BUSINESS (FREEWAY DRIVE) IN REIDSVILLE. UPGRADE ROADWAY.		Highway	STI (Prioritization)	7	Piedmont Triad RPO	R-5766												
ROCKINGHAM	NC 65 / NC 87	NCDOT	WEST OF SR 2371 (OLD COUNTY HOME ROAD) IN WENTWORTH TO SR 1001 (SANDY CROSS ROAD) / SR 1998 (WENTWORTH STREET)	1.57	Highway	STI (Prioritization)	7	Piedmont Triad RPO	R-5766A	Division 7	T	2024	\$8,700,000	2024	\$2,200,000	2026	\$13,101,000			\$24,001,000	
ROCKINGHAM	NC 65 / NC 87	NCDOT	SR 1001 (SANDY CROSS ROAD) / SR 1998 (WENTWORTH STREET) TO SR 2413 (VANCE STREET EXTENSION)	0.77	Highway	STI (Prioritization)	7	Piedmont Triad RPO	R-5766B	Division 7	T	2024	\$4,000,000	2024	\$900,000	2026	\$8,800,000			\$13,700,000	
ROCKINGHAM	NC 65 / NC 87	NCDOT	SR 2413 (VANCE STREET EXTENSION) TO US 158 / US 29 BUSINESS IN REIDSVILLE	1.95	Highway	STI (Prioritization)	7	Piedmont Triad RPO	R-5766C	Division 7	Т	2024	\$5,900,000	2024	\$1,700,000	2026	\$14,900,000			\$22,500,000	
ORANGE	NC 54	NCDOT	SR 1006 (ORANGE GROVE ROAD) TO SR 1107 / SR 1937 (OLD FAYETTEVILLE ROAD). CONSTRUCT OPERATIONAL IMPROVEMENTS, INCLUDING BICYCLE/PEDESTRIAN ACCOMMODATIONS, AND IMPROVE SR 1006 INTERSECTION.	6.1	Highway	STI (Prioritization)	7	Durham-Chapel Hill-Carrboro MPO, Central Pines RPO	R-5821												
ORANGE	NC 54	NCDOT	SR 1006 (ORANGE GROVE ROAD) TO SR 1107 / SR 1937 (OLD FAYETTEVILLE ROAD). CONSTRUCT OPERATIONAL IMPROVEMENTS, INCLUDING BICYCLE/PEDESTRIAN ACCOMMODATIONS	6.07	Highway	STI (Prioritization)	7	Durham-Chapel Hill-Carrboro MPO	R-5821A	Region D	Т	FUNDED FOR PRELIMINARY ENGINEERING ONLY	\$11,600,000	FUNDED FOR D PRELIMINARY ENGINEERING ONL	\$350,000 Y	FUNDED FOR PRELIMINARY ENGINEERING ONLY	\$9,700,000			\$21,650,000	
ORANGE	NC 54	NCDOT	SR 1006 (ORANGE GROVE ROAD). INTERSECTION IMPROVEMENTS.	0.5	Highway	STI (Prioritization)	7	Durham-Chapel Hill-Carrboro MPO	R-5821B	Division 7											UNDER CONSTRUCTION
CASWELL	NC 86	NCDOT	US 158 TO VIRGINIA STATE LINE. CONSTRUCT PASSING LANES AND SHOULDER IMPROVEMENTS AT VARIOUS LOCATIONS, AND CONSTRUCT TURN LANES FROM SR 1300 (PARK SPRINGS ROAD) TO SOLID WASTE CONVENIENCE CENTER.	8.95	Highway	STI (Prioritization)	7	Piedmont Triad RPO	R-5822	Region D	BGANY	FUNDED FOR PRELIMINARY ENGINEERING ONLY	\$300,000	FUNDED FOR PRELIMINARY ENGINEERING ONL	\$183,000 Y	FUNDED FOR PRELIMINARY ENGINEERING ONLY	\$14,199,000			\$14,682,000	SCOPE INCLUDES SPOT ID H170625
ROCKINGHAM, GUILFORD	NC 65 / NC 68	NCDOT	US 158 IN STOKESDALE IN GUILFORD COUNTY TO 1-73 / US 220 IN ROCKINGHAM COUNTY. MULTIPLE INTERSECTION IMPROVEMENTS ALONG CORRIDOR.	3.61	Highway	STI (Prioritization)	7	Piedmont Triad RPO, Greensboro Urban Area MPO	R-5823	Division 7	BGLT5	2024	\$10,500,000	2024	\$424,000	2026	\$28,200,000			\$39,124,000	
ROCKINGHAM, GUILFORD	US 29 (FUTURE I-785)	NCDOT	NORTH OF I-785 IN GREENSBORO TO US 158 / NC 14 IN REIDSVILLE. UPGRADE CORRIDOR TO INTERSTATE STANDARDS.	15.59	Highway	STI (Prioritization)	7	Piedmont Triad RPO, Greensboro Urban Area MPO	R-5889	Region D											
GUILFORD	US 29 (FUTURE I-785)	NCDOT	NORTH OF I-785 TO NC 150. UPGRADE CORRIDOR TO INTERSTATE STANDARDS.	4.48	Highway	STI (Prioritization)	7	Greensboro Urban Area MPO	R-5889A	Region D	Т	2028	\$17,066,000	2028	\$1,876,000	2031	\$69,700,000			\$88,642,000	
ROCKINGHAM, GUILFORD	US 29 (FUTURE I-785)	NCDOT	NC 150 TO US 158 / NC 14 IN REIDSVILLE. UPGRADE TO INTERSTATE STANDARDS.	11.12	Highway	STI (Prioritization)	7	Piedmont Triad RPO, Greensboro Urban Area MPO	R-5889B	Region D	Т	FUNDED FOR PRELIMINARY ENGINEERING ONLY	\$9,364,000	FUNDED FOR D PRELIMINARY ENGINEERING ONL	\$5,430,000	FUNDED FOR PRELIMINARY ENGINEERING ONLY	\$116,450,000			\$131,244,000	

			BASIC PROJECT INFORMATION	N .										FIS	AL YEAR PROJECT PH	ASE SCHEDULED TO	START	1			
COUNTY(S)	ROUTE/CITY	RESPONSIBLE AGENCY	DESCRIPTION	LENGTH (MILES)	MODE	FUNDING PROGRAM	DIVISION(S)	MPOs/RPOs	PROJECT ID	STI CATEGORY FUNDED	FUNDING SOURCE (SEE FUNDING SOURCES TAB FOR MORE INFO)	RIGHT-OF-WAY PROJECTED SCHEDULE	TOTAL REMAINING FUNDS NEEDED FOR RIGHT-OF-WAY	UTILITIES PROJECTED SCHEDULE	TOTAL REMAINING FUNDS NEEDED FOR UTILITIES	CONSTRUCTION PROJECTED SCHEDULE	TOTAL REMAINING FUNDS NEEDED FOR CONSTRUCTION	PROJECTED SCHEDULE FOR OTHER ACTIVITIES	TOTAL REMAINING FUNDS FOR OTHER ACTIVITIES	TOTAL REMAINING FUNDS NEEDED	COMMENT
CASWELL	US 158 / NC 86	NCDOT	SR 1572 (COUNTY HOME ROAD) TO SR 1734 (RP FUQUAY ROAD). CONSTRUCT PASSING LANES.	5.27	Highway	STI (Prioritization)	7	Piedmont Triad RPO	R-5926	Division 7	Т	FUNDED FOR PRELIMINARY ENGINEERING ONL	\$269,000	FUNDED FOR PRELIMINARY ENGINEERING ONL	\$83,000	FUNDED FOR PRELIMINARY ENGINEERING ONLY	\$3,649,000			\$4,001,000)
GUILFORD	SR 1486 (GREENSBORO ROAD) / SR 4121 (HIGH POINT RO	NCDOT	PROPOSED US 311 BYPASS IN HIGH POINT TO SR 1424 (HILLTOP ROAD) IN GREENSBORO. WIDEN TO MULTI- LANES, PART ON NEW LOCATION.	7.8	Highway	STI (Prioritization)	7	High Point Urban Area MPO, Greensboro Urban Area MPO	U-2412												
GUILFORD	SR 1486 (GREENSBORO RD) / SR 4121 (HIGH POINT RD)	NCDOT	US 311 BYPASS TO SR 4228 (VICKREY CHAPEL ROAD)	3.61	Highway	STI (Prioritization)	7	High Point Urban Area MPO	U-2412A	Division 7	т					2018	\$80,599,000			\$80,599,000	UNDER CONSTRUCTION; BUILD NC BONDS: \$21.508 MILLION FOR CONSTRUCTION - PAYBACK 2020-2033 (FY 2019 / YR 1 SALE), \$28.573 MILLION FOR CONSTRCTION - PAYBACK 2021-2035 (FY 2021 / YR 2&3 SALE)
GUILFORD	I-73 / I-840 / FUTURE I-840 / US 421	NCDOT	GREENSBORO WESTERN LOOP, NORTH OF I-85 TO LAWNDALE DRIVE IN GREENSBORO. CONSTRUCT FREEWAY ON NEW LOCATION.	15	Highway	STI (Prioritization)	7	Greensboro Urban Area MPO	U-2524												GARVEE BONDS: SEE INDIVIDUAL SEGMENTS FOR BOND AMOUNTS AND PAYBACK YEARS
GUILFORD	FUTURE I-840	NCDOT	GREENSBORO WESTERN LOOP, US 220 (BATTLEGROUND AVENUE) TO SR 2303 (LAWNDALE DRIVE)	1.64	Highway	STI (Prioritization)	7	Greensboro Urban Area MPO	U-2524D	Statewide Mobility											UNDER CONSTRUCTION
GUILFORD	I-785 / I-840; FUTURE I-785; FUTURE I-840	NCDOT	GREENSBORO EASTERN LOOP, LAWNDALE DRIVE TO NORTH OF I-40 / I-85 IN GREENSBORO. CONSTRUCT FREEWAY ON NEW LOCATION.	12.6	Highway	STI (Prioritization)	7	Greensboro Urban Area MPO	U-2525												
GUILFORD	FUTURE I-840	NCDOT	GREENSBORO EASTERN LOOP, US 29 NORTH OF GREENSBORO TO SR 2303 (LAWNDALE DRIVE)	1.89	Highway	STI (Prioritization)	7	Greensboro Urban Area MPO	U-2525C	Statewide Mobility	Т					2018	\$94,831,000	2021	\$8,340,000	\$103,171,000	UNDER CONSTRUCTION; BUILD NC BONDS: \$6.485 MILLION FOR PRELIMINARY ENGINEERING AND \$29.3 MILLION FOR CONSTRUCTION - PAYBACK 2021-2035 (FY 2021 / YR 2&3 SALE)
GUILFORD	US 70 WENDOVER AVENUE	NCDOT	US 70 (WENDOVER AVENUE) AT US 29 INTERCHANGE. REPLACE AND UPGRADE OVERHEAD SIGNS.	1	Highway	STI (Prioritization)	7	Greensboro Urban Area MPO	U-2525CA		Т					2024	\$900,000	2024	\$100,000	\$1,000,000	
GUILFORD	FUTURE I-840	NCDOT	INTERCHANGE AT PROPOSED CONE BOULEVARD EXTENSION	15.4	Highway	STI (Prioritization)	7	Greensboro Urban Area MPO	U-2525D	Not Funded	Т	NOT FUNDED		NOT FUNDED		NOT FUNDED	\$15,000,000	NOT FUNDED		\$15,000,000	0
GUILFORD	US 70	NCDOT	SR 3045 (MOUNT HOPE CHURCH ROAD) TO SR 3056 (ROCK CREEK DAIRY ROAD). WIDEN TO MULTI-LANES, PART ON NEW LOCATION.	4.5	Highway	STI (Prioritization)	7	Greensboro Urban Area MPO	U-2581												
GUILFORD	US 70	NCDOT	SR 2851 (PENRY ROAD) TO SR 2828 (WILLOWLAKE ROAD))	Highway	STI (Prioritization)	7	Greensboro Urban Area MPO	U-2581A												PROJECT COMPLETE
GUILFORD	US 70	NCDOT	SR 3045 (MOUNT HOPE CHURCH ROAD) TO SR 2826 (BIRCH CREEK ROAD)	1.15	Highway	STI (Prioritization)	7	Greensboro Urban Area MPO	U-2581BA	Division 7	Т	2020	\$2,618,000			2020	\$15,535,000	2020	\$1,609,000	\$19,762,000	UNDER CONSTRUCTION; BUILD NC BONDS: \$1.172 MILLION FOR PE, \$2.184 MILLION FOI RIGHT-OF-WAY, AND \$7,298 FOR CONSTR - PAYBACK 2019-2033 (FY 2019 / YR 1 SALE) \$150,209 FOR PE AND \$9.255 MILLION FOR CONSTR - PAYBACK 2021-2035 (FY 2021 / YR 2&3 SALE)
GUILFORD	US 70	NCDOT	SR 2826 (BIRCH CREEK ROAD) TO SR 3051 (KNOX ROAD)		Highway	STI (Prioritization)	7	Greensboro Urban Area MPO	U-2581BB	Not Funded	Т	NOT FUNDED	\$2,113,000	NOT FUNDED	\$626,000	NOT FUNDED	\$8,200,000	NOT FUNDED		\$10,939,000)
GUILFORD	US 70	NCDOT	SR 3051 (KNOX ROAD) TO SR 3056 (ROCK CREEK DAIRY ROAD)		Highway	STI (Prioritization)	7	Greensboro Urban Area MPO	U-2581BC	Not Funded	Т	NOT FUNDED	\$3,040,000	NOT FUNDED	\$901,000	NOT FUNDED	\$11,800,000	NOT FUNDED		\$15,741,000	0
ALAMANCE	NC 119	NCDOT	NC 119 RELOCATION, I-85 TO SOUTH OF SR 1918 (MRS. WHITE ROAD) IN MEBANE. FOUR-TO-SIX-LANE FACILITY ON NEW LOCATION.	4.2	Highway	STI (Prioritization)	7	Burlington-Graham MPO	U-3109												
ALAMANCE	NC 119	NCDOT	NC 119 RELOCATION, I-40 / I-85 TO NORTH OF SR 1921 (MEBANE ROGERS ROAD).	3.01	Highway	STI (Prioritization)	7	Burlington-Graham MPO	U-3109A	Region D	Т					2019	\$42,967,000	2021	\$360,000	\$43,327,000	UNDER CONSTRUCTION; BUILD NC BONDS: \$14.14 MILLION FOR CONSTRUCTION - PAYBACK 2020-2033 (FY 2019 / YR 1 SALE), \$282,000 FOR PRELIMINARY ENGINEERING AND \$19.247 MILLION FOR CONSTRUCTION- PAYBACK 2021-2035 (FY 2021 / YR 2&3 SALE)
ALAMANCE	NC 119	NCDOT	NC 119 RELOCATION, NORTH OF SR 1921 (MEBANE ROGERS ROAD) TO SOUTH OF SR 1918 (MRS. WHITE ROAD)	1.49	Highway	STI (Prioritization)	7	Burlington-Graham MPO	U-3109B	Region D	Т					2021	\$5,835,000			\$5,835,000	UNDER CONSTRUCTION; BUILD NC BONDS: \$4.533 MILLION FOR CONSTRUCTION - PAYBACK 2021-2035 (FY 2021 / YR 2&3 SALE)
RANDOLPH, GUILFORD	SR 1577 / SR 1004 (ARCHDALE ROAD)	NCDOT	US 311 (MAIN STREET) TO EAST OF SPRINGWOOD LANE IN ARCHDALE. WIDEN TO MULTI-LANES.	3.09	Highway	STI (Prioritization)	7, 8	High Point Urban Area MPO	U-3400	Division 7, 8	T	2024	\$7,901,000	2026	\$12,126,000	2029	\$34,555,000			\$54,582,000)
GUILFORD	SR 1820 (SKEET CLUB ROAD)	NCDOT	US 311 TO NC 68 (EASTCHESTER DRIVE) IN HIGH POINT. WIDEN TO FOUR- AND FIVE-LANE DIVIDED FACILITY.	5.7	Highway	STI (Prioritization)	7	High Point Urban Area MPO	U-3615												
GUILFORD	SR 1820 (SKEET CLUB ROAD)	NCDOT	US 311 TO EAST OF SR 1818 (JOHNSON STREET). WIDEN TO FIVE-LANE FACILITY FROM US 311 TO NORTH OF US 311 AND TO FOUR-LANE MEDIAN DIVIDED FACILITY FROM NORTH OF US 311 TO EAST OF SR1818 (JOHNSON STREET).	3.2	Highway	STI (Prioritization)	7	High Point Urban Area MPO	U-3615A	Not Funded	Т	NOT FUNDED	\$5,700,000	NOT FUNDED		NOT FUNDED	\$15,500,000	NOT FUNDED		\$21,200,000	
GUILFORD	SR 1556 (GALLIMORE DAIRY ROAD)	NCDOT	NC 68 TO SR 1008 (WEST MARKET STREET) IN GREENSBORO. WIDEN TO MULTI-LANES.	1.6	Highway	STI (Prioritization)	7	Greensboro Urban Area MPO	U-4015												
GUILFORD	SR 1556 (GALLIMORE DAIRY ROAD)	NCDOT	NC 68 TO AIRPARK ROAD IN GREENSBORO. WIDEN TO MULTILANES	1.17	Highway	STI (Prioritization)	7	Greensboro Urban Area MPO	U-4015A	Division 7	Т					2025	\$11,500,000			\$11,500,000	RIGHT OF WAY IN PROGRESS
GUILFORD	SR 1818 (JOHNSON STREET) / SR 1850 (SANDY RIDGE RO	NCDOT	SR 1820 (SKEET CLUB ROAD) TO SOUTH OF I-40 IN HIGH POINT. WIDEN TO FOUR LANES.	4.45	Highway	STI (Prioritization)	7	High Point Urban Area MPO	U-4758	Division 7	BGANY, HP, S(M)	2022	\$13,221,000	2022	\$7,200,000	2025	\$48,400,000			\$68,821,000	RIGHT-OF-WAY IN PROGRESS
GUILFORD	I-74 / US 311	NCDOT	NC 68 (EASTCHESTER DRIVE) IN HIGH POINT. RECONSTRUCT INTERCHANGE AND APPROACHES.	1	Highway	STI (Prioritization)	7	High Point Urban Area MPO	U-5169	Region D											UNDER CONSTRUCTION
ORANGE, DURHAM	US 15 / US 501 (FORDHAM BOULEVARD)	NCDOT	NC 86 (SOUTH COLUMBIA STREET) TO I-40 IN CHAPEL HILL. UPGRADE CORRIDOR.	6	Highway	STI (Prioritization)	5, 7	Durham-Chapel Hill-Carrboro MPO	U-5304												COORDINATE WITH EB-5998 AND U-5774
ORANGE	US 15 / US 501	NCDOT	NC 86 (SOUTH COLUMBIA STREET). INTERCHANGE IMPROVEMENTS.	1	Highway	STI (Prioritization)	7	Durham-Chapel Hill-Carrboro MPO	U-5304A	Not Funded	Т	NOT FUNDED	\$10,000,000	NOT FUNDED	\$1,040,000	NOT FUNDED	\$22,001,000	NOT FUNDED		\$33,041,000	

			BASIC PROJECT INFORMATION	ON .						_	1			FISC	CAL YEAR PROJECT PH	ASE SCHEDULED TO	START				
COUNTY(S)	ROUTE/CITY	RESPONSIBLE AGENCY	DESCRIPTION	LENGTH (MILES)	MODE	FUNDING PROGRAM	DIVISION(S)	MPOs/RPOs	PROJECT ID	STI CATEGORY FUNDED	FUNDING SOURCE (SEE FUNDING SOURCES TAB FOR MORE INFO)	RIGHT-OF-WAY PROJECTED SCHEDULE	TOTAL REMAINING FUNDS NEEDED FOR RIGHT-OF-WAY	UTILITIES PROJECTED SCHEDULE	TOTAL REMAINING FUNDS NEEDED FOR UTILITIES	CONSTRUCTION PROJECTED SCHEDULE	TOTAL REMAINING FUNDS NEEDED FOR CONSTRUCTION	PROJECTED SCHEDULE FOR OTHER ACTIVITIES	TOTAL REMAINING FUNDS FOR OTHER ACTIVITIES	TOTAL REMAINING FUNDS NEEDED	COMMENT
ORANGE	US 15 / US 501	NCDOT	NC 86 (SOUTH COLUMBIA STREET) TO NC 54 (RALEIGH ROAD). CAPACITY IMPROVEMENTS , WITH SIDEWALKS, WIDE OUTSIDE LANES AND TRANSIT ACCOMMODATION:		Highway	STI (Prioritization)	7	Durham-Chapel Hill-Carrboro MPO	U-5304B	Not Funded	Т	NOT FUNDED	\$6,000,000	NOT FUNDED	\$285,000	NOT FUNDED	\$22,001,000	NOT FUNDED		\$28,286,000	
ORANGE	US 15 / US 501	NCDOT	NC 54 (RALEIGH ROAD). TO SR 1742 (EPHESUS CHURCH ROAD). CAPACITY IMPROVEMENTS , WITH SIDEWALKS, WIDE OUTSIDE LANES AND TRANSIT ACCOMMODATION:		Highway	STI (Prioritization)	7	Durham-Chapel Hill-Carrboro MPO	U-5304D	Not Funded	Т	NOT FUNDED	\$5,000,000	NOT FUNDED	\$344,000	NOT FUNDED	\$30,001,000	NOT FUNDED		\$35,345,000	
ORANGE	US 15 / US 501	NCDOT	SR 1902 (MANNING DRIVE). CONVERT AT-GRADE INTERSECTION TO INTERCHANGE.	1	Highway	STI (Prioritization)	7	Durham-Chapel Hill-Carrboro MPO	U-5304E	Not Funded	T	NOT FUNDED	\$12,000,000	NOT FUNDED	\$446,000	NOT FUNDED	\$25,000,000	NOT FUNDED		\$37,446,000	
ORANGE, DURHAM	US 15 / US 501	NCDOT	SR 1742 (EPHESUS CHURCH ROAD) TO I-40. CORRIDOR CAPACITY IMPROVEMENTS.	1.75	Highway	STI (Prioritization)	5, 7	Durham-Chapel Hill-Carrboro MPO	U-5304F	Region C, D	Т	2028	\$3,700,000	2028	\$1,700,000	2030	\$49,300,000			\$54,700,000	
GUILFORD	US 220 (BATTLEGROUND AVENUE)	NCDOT	INTERSECTION AND SIDEWALK IMPROVEMENTS AT CON BOULEVARD-BENJAMIN PARKWAY, WESTRIDGE ROAD, NEW GARDEN ROAD, AND BRASSFIELD ROAD INTERSECTIONS IN GREENSBORO.		Highway	STI (Prioritization)	7	Greensboro Urban Area MPO	U-5306												
GUILFORD	US 220 (BATTLEGROUND AVENUE)	NCDOT	INTERSECTION WITH WESTRIDGE ROAD AND APPROACHES	0.5	Highway	STI (Prioritization)	7	Greensboro Urban Area MPO	U-5306B	Region D											UNDER CONSTRUCTION
GUILFORD	SR 1008 (MARKET STREET)	NCDOT	SR 1546 (COLLEGE ROAD) IN GREENSBORO. INTERSECTION IMPROVEMENTS.	0.5	Highway	STI (Prioritization)	7	Greensboro Urban Area MPO	U-5326	Division 7	T(DA)					2024	\$363,000			\$363,000	UNDER CONSTRUCTION BY CITY OF GREENSBORO
ORANGE	US 15 / US 501 (FORDHAM BOULEVARD)	NCDOT	SR 1742 (EPHESUS CHURCH ROAD) IN CHAPEL HILL. INTERSECTION IMPROVEMENTS.	0.5	Highway	STI (Prioritization)	7	Durham-Chapel Hill-Carrboro MPO	U-5550	Statewide Mobility											UNDER CONSTRUCTION BY TOWN OF CHAPEL HILL
GUILFORD	US 29 / US 70 / US 220 (O'HENRY BOULEVARD)	NCDOT	I-40 / BUSINESS 85 TO SOUTH OF FLORIDA STREET IN GREENSBORO. ADD LANE ON I-40 / BUSINESS 85 EASTBOUND RAMP ONTO NORTHBOUND US 29 / US 70 , US 220 AND EXTEND US 29 / US 70 / US 220 SOUTHBOUND RAMP ONTO SR 3762 (MARTIN LUTHER KING, JR. DRIVE)	0.69	Highway	STI (Prioritization)	7	Greensboro Urban Area MPO	U-5754	Region D	Т					2022	\$6,750,000			\$6,750,000	under construction
DURHAM, ORANGE	NC 54	NCDOT	US 15 / US 501 IN CHAPEL HILL TO NC 55 IN DURHAM. UPGRADE ROADWAY CORRIDOR.	8.4	Highway	STI (Prioritization)	5, 7	Durham-Chapel Hill-Carrboro MPO	U-5774												PARTS A THROUGH F ON EXPANDED NHS
ORANGE	NC 54	NCDOT	US 15 / US 501. UPGRADE INTERCHANGE.	1	Highway	STI (Prioritization)	7	Durham-Chapel Hill-Carrboro MPO	U-5774A	Not Funded	Т	NOT FUNDED	\$2,800,000	NOT FUNDED	\$140,000	NOT FUNDED	\$16,100,000	NOT FUNDED		\$19,040,000	
ORANGE, DURHAM	NC 54	NCDOT	WEST OF US 15 / US 501 IN ORANGE COUNTY TO EAST O SR 1110 (BARBEE CHAPEL ROAD) IN DURHAM COUNTY. UPGRADE ROADWAY CORRIDOR.		Highway	STI (Prioritization)	5, 7	Durham-Chapel Hill-Carrboro MPO	U-5774B	Region C, D	Т	FUNDED FOR PRELIMINARY ENGINEERING ONL	\$43,001,000 Y	FUNDED FOR PRELIMINARY ENGINEERING ONL	\$74,000 Y	FUNDED FOR PRELIMINARY ENGINEERING ONLY	\$23,300,000			\$66,375,000	
GUILFORD	VARIOUS	GREENSBORO	LAWNDALE DRIVE AND PISGAH CHURCH ROAD IN GREENSBORO. INTERSECTION IMPROVEMENTS AT LAWNDALE ROAD AND PISGAH CHURCH ROAD, AT LAWNDALE ROAD AND MARTINSVILLE ROAD, AND AT MARTINSVILLE ROAD, AND AT MARTINSVILLE ROAD AND PISGAH CHURCH ROAD	1	Highway	STI (Prioritization)	7	Greensboro Urban Area MPO	U-5812	Division 7	BGANY, L	FUNDED FOR PRELIMINARY ENGINEERING ONL	\$180,000 Y			FUNDED FOR PRELIMINARY ENGINEERING ONLY	\$750,000 Y			\$930,000	NON-STATE-SYSTEM FACILITY- LOCAL MATCH BY CITY OF GREENSBORO
GUILFORD	FRIENDLY AVENUE	NCDOT	WEST OF GREEN VALLEY ROAD TO LINDELL ROAD IN GREENSBORO. WIDENING AND INTERSECTION IMPROVEMENTS.	0.5	Highway	STI (Prioritization)	7	Greensboro Urban Area MPO	U-5841	Division 7	Т					2024	\$1,400,000			\$1,400,000	UNDER CONSTRUCTION
GUILFORD	PISGAH CHURCH ROAD	GREENSBORO	NORTH ELM STREET IN GREENSBORO. INTERSECTION IMPROVEMENTS.	0.5	Highway	STI (Prioritization)	7	Greensboro Urban Area MPO	U-5842	Division 7	BGANY, L	2025	\$180,000)		2026	\$750,000	2024	\$750,000	\$1,680,000	NON-STATE-SYSTEM FACILITY- LOCAL MATCH BY CITY OF GREENSBORO
ALAMANCE	US 70 (NORTH CHURCH STREET)	NCDOT	SR 1817 (GRAHAM-HOPEDALE ROAD) IN BURLINGTON. INTERSECTION IMPROVEMENTS.	0.5	Highway	STI (Prioritization)	7	Burlington-Graham MPO	U-5843	Division 7	Т					2019	\$2,167,000	2021	\$810,000	\$2,977,000	UNDER CONSTRUCTION; BUILD NC BONDS: \$654,000 FOR CONSTRUCTION - PAYBACK 2019-2033 (FY 2019 / YR 1 SALE), \$627,000 FOR PRELIMINARY ENGINEERING AND \$1.15. MILLION FOR CONSTRUCTION - PAYBACK 2021-2035 (FY 2021 / YR 2&3 SALE)
ALAMANCE	NC 62	NCDOT	SR 1430 (RAMADA ROAD) TO US 70 (CHURCH STREET) IN BURLINGTON. WIDEN TO A THREE LANE FACILITY.	N 1.13	Highway	STI (Prioritization)	7	Burlington-Graham MPO	U-5844	Division 7	Т	2024	\$13,300,000	2024	\$3,400,000	2025	\$8,700,000			\$25,400,000	
ORANGE	SR 1009 (SOUTH CHURTON STREET)	NCDOT	I-40 TO ENO RIVER IN HILLSBOROUGH. WIDEN TO MULTI	ΓI- 2.22	Highway	STI (Prioritization)	7	Durham-Chapel Hill-Carrboro MPO	U-5845	Division 7	Т	2028	\$10,200,000	2028	\$1,200,000	2031	\$24,001,000			\$35,401,000	
ORANGE	SR 1772 (GREENSBORO STREET)	NCDOT	SR 1780 (ESTES DRIVE) IN CARRBORO. CONSTRUCT ROUNDABOUT.	1 1	Highway	STI (Prioritization)	7	Durham-Chapel Hill-Carrboro MPO	U-5846	Division 7			1								UNDER CONSTRUCTION
GUILFORD	SR 1007 (RANDLEMAN ROAD)	NCDOT	ELMSLEY DRIVE TO GLENDALE DRIVE IN GREENSBORO. WIDEN TO MULTLANES.	0.36	Highway	STI (Prioritization)	7	Greensboro Urban Area MPO	U-5850	Division 7	Т	2022	\$600,000	2022	\$400,000	2026	\$3,703,000			\$4,703,000	RIGHT-OF-WAY IN PROGRESS
GUILFORD	SR 1001 (CHURCH STREET)	NCDOT	US 220 (WENDOVER AVENUE) TO EAST CONE BOULEVARD IN GREENSBORO. ADD LANES.	1.65	Highway	STI (Prioritization)	7	Greensboro Urban Area MPO	U-5851	Division 7	Т	2028	\$9,400,000	2028	\$997,000	2030	\$11,999,000			\$22,396,000	
GUILFORD	SR 2085 (BENJAMIN PARKWAY / BRYAN BOULEVARD)	NCDOT	US 70 (WENDOVER AVENUE) TO HOLDEN ROAD IN GREENSBORO. ADD LANES.	1.28	Highway	STI (Prioritization)	7	Greensboro Urban Area MPO	U-5852	Division 7	т	FUNDED FOR PRELIMINARY ENGINEERING ONL	\$855,000 Y	FUNDED FOR PRELIMINARY ENGINEERING ONL	\$600,000 Y	FUNDED FOR PRELIMINARY ENGINEERING ONLY	\$11,600,000			\$13,055,000	
ORANGE	SR 1008 (MT. CARMEL CHURCH ROAD)	NCDOT	SR 1913 (BENNETT ROAD) IN CHAPEL HILL. CONSTRUCT ROUNDABOUT AND RELATED SAFETY IMPROVEMENTS.	-	Highway	STI (Prioritization)	7	Durham-Chapel Hill-Carrboro MPO	U-5854	Division 7											UNDER CONSTRUCTION
RANDOLPH, GUILFORD	SR 1595 / SR 4053 (SURRETT DRIVE)	NCDOT	I-85 IN TRINITY TO SR 1300 (WEST FAIRFIELD ROAD) IN HIGH POINT. WIDEN TO MULTI-LANES.	3.22	Highway	STI (Prioritization)	7, 8	High Point Urban Area MPO	U-5864	Division 7, 8	BGANY	2026	\$5,063,000	2026	\$5,100,000	2029	\$23,700,000			\$33,863,000	
GUILFORD	US 220 (BATTLEGROUND AVENUE)	NCDOT	WESTRIDGE ROAD TO COTSWOLD AVENUE IN GREENSBORO. ADD LANES.	1.42	Highway	STI (Prioritization)	7	Greensboro Urban Area MPO	U-5892	Region D	NHP	2023	\$7,531,000	2023	\$1,472,000	2027	\$12,400,000			\$21,403,000	
ROCKINGHAM	US 311 / NC 14 (SOUTH VAN BUREN ROAD)	NCDOT	SR 2066 (KINGS HIGHWAY) IN EDEN. CONVERT AT-GRAD INTERSECTION TO INTERCHANGE.	DE 1	Highway	STI (Prioritization)	7	Piedmont Triad RPO	U-5893	Region D	BG5T50	2024	\$1,643,000	2024	\$717,000	2026	\$12,199,000			\$14,559,000	
GUILFORD	US 29 / US 70 / BUSINESS 85	NCDOT	SR 1009 (SOUTH MAIN STREET) IN HIGH POINT. RECONSTRUCT INTERCHANGE.	1	Highway	STI (Prioritization)	7	High Point Urban Area MPO	U-5896	Division 7	Т	2019	\$8,834,000			2022	\$15,400,000	2019	\$1,820,000	\$26,054,000	UNDER CONSTRUCTION; COORDINATE WITH B-5353; BUILD NC BONDS: \$1.51 MILLION FOR PE AND \$7.353 MILLION FOR RIGHT-OF- WAY - PAYBACK 2019-2033 (FY 2019 / YR 1 SALF)
GUILFORD	NC 68	NCDOT	SR 1523 (HICKSWOOD ROAD) TO SR 1823 (WILLIARD DAIRY ROAD) IN HIGH POINT. UPGRADE TO REDUCED CONFLICT INTERSECTIONS.	2.92	Highway	STI (Prioritization)	7	High Point Urban Area MPO	U-5974	Region D	Т	2027	\$10,200,000	2027	\$6,600,000	2029	\$27,301,000			\$44,101,000	COORDINATE WITH U-6122

			BASIC PROJECT INFORMATION	ı										FIS	CAL YEAR PROJECT PHA	ASE SCHEDULED TO	START				
COUNTY(S)	ROUTE/CITY	RESPONSIBLE AGENCY	DESCRIPTION	LENGTH (MILES)	MODE	FUNDING PROGRAM	DIVISION(S)	MPOs/RPOs	PROJECT ID	STI CATEGORY FUNDED	FUNDING SOURCE (SEE FUNDING SOURCES TAB FOR MORE INFO)	RIGHT-OF-WAY PROJECTED SCHEDULE	TOTAL REMAINING FUNDS NEEDED FOR RIGHT-OF-WAY	UTILITIES PROJECTED SCHEDULE	TOTAL REMAINING FUNDS NEEDED FOR UTILITIES	CONSTRUCTION PROJECTED SCHEDULE	TOTAL REMAINING FUNDS NEEDED FOR CONSTRUCTION	PROJECTED SCHEDULE FOR OTHER ACTIVITIES	TOTAL REMAINING FUNDS FOR OTHER ACTIVITIES	TOTAL REMAINING FUNDS NEEDED	COMMENT
GUILFORD	SR 2085 (BRYAN BOULEVARD)	NCDOT	NEW GARDEN ROAD AT HORSEPEN CREEK ROAD IN GREENSBORD. INTERCHANGE IMPROVEMENTS, INCLUDING NEW RAMP FROM WESTBOUND NEW GARDEN ROAD TO WESTBOUND S 2085.	1	Highway	STI (Prioritization)	7	Greensboro Urban Area MPO	U-6008	Division 7	Т	2027	\$1,600,000	2027	\$300,000	2029	\$4,600,000			\$6,500,000	
ALAMANCE	US 70 (SOUTH CHURCH STREET)	NCDOT	TARLETON AVENUE TO FIFTH STREET IN BURLINGTON. WIDEN AND CONSTRUCT CENTER TURN LANE.	0.93	Highway	STI (Prioritization)	7	Burlington-Graham MPO	U-6009	Region D	Т	2028	\$26,600,000	2028	\$5,100,000	2030	\$11,700,000			\$43,400,000	
ALAMANCE	US 70 (SOUTH CHURCH STREET)	NCDOT	SR 1226 / SR 1311 (UNIVERSITY DRIVE) IN BURLINGTON. INTERSECTION IMPROVEMENTS, TO INCLUDE WIDENING OF US 70 TO MAINTAIN CONSISTENT CROSS-SECTION WITH PROJECT U-5752 IMPROVEMENTS.	5	Highway	STI (Prioritization)	7	Burlington-Graham MPO	U-6010	Region D	Т	2020	\$6,000,000			2022	\$16,100,000			\$22,100,000	under construction
ALAMANCE	US 70 (SOUTH CHURCH STREET)	NCDOT	SR 1158 (HUFFMAN MILL ROAD) IN BURLINGTON. INTERSECTION IMPROVEMENTS.	0.5	Highway	STI (Prioritization)	7	Burlington-Graham MPO	U-6011	Region D	Т	2022	\$3,000,000	2022	\$630,000	2024	\$3,000,000			\$6,630,000	RIGHT-OF-WAY IN PROGRESS
ALAMANCE	NC 119	NCDOT	SR 1981 (TROLLINGWOOD-HAWFIELDS ROAD) / SR 2126 (OLD HILLSBOROUGH ROAD TO LOWES BOULEVARD IN MEBANE. WIDEN TO A FOUR LANE DIVIDED FACILITY.	0.52	Highway	STI (Prioritization)	7	Burlington-Graham MPO	U-6013	Division 7	Т	2023	\$5,500,000	2023	\$900,000	2025	\$7,300,000			\$13,700,000	RIGHT-OF-WAY IN PROGRESS
ALAMANCE	SR 1716 (GRAHAM- HOPEDALE ROAD)	NCDOT	SR 1720 (WEST HANOVER ROAD) TO MORNINGSIDE DRIVE IN BURLINGTON. WIDEN TO A THREE LANE FACILITY WITH BIKE-PED ACCOMMODATIONS.	1.38	Highway	STI (Prioritization)	7	Burlington-Graham MPO	U-6014	Division 7	Т	2024	\$1,500,000	2024	\$1,200,000	2025	\$10,300,000			\$13,000,000	RIGHT-OF-WAY IN PROGRESS
ALAMANCE	VARIOUS	NCDOT	UPGRADE BURLINGTON-GRAHAM SIGNAL SYSTEM.		Highway	STI (Prioritization)	7	Burlington-Graham MPO	U-6015	Division 7	Т					2021	\$6,125,000			\$6,125,000	UNDER CONSTRUCTION; BUILD NC BONDS: \$4.759 MILLION FOR CONSTRUCTION - PAYBACK 2021-2035 (FY 2021 / YR 2&3 SALE)
GUILFORD	SR 2124 (LEWISTON ROAD)	NCDOT	SR 2136 (FLEMING ROAD). INTERSECTION IMPROVEMENTS.	0.5	Highway	STI (Prioritization)	7	Greensboro Urban Area MPO	U-6016	Division 7	Т	2022	\$836,000	2022	\$302,000	2024	\$2,050,000			\$3,188,000	RIGHT-OF-WAY IN PROGRESS
ALAMANCE	NC 54 (EAST HARDEN STREET)	NCDOT	NC 49 (EAST ELM STREET) IN GRAHAM. INTERSECTION IMPROVEMENTS.	0.5	Highway	STI (Prioritization)	7	Burlington-Graham MPO	U-6017	Division 7	T	2022	\$2,000,000	2022	\$550,000	2024	\$2,100,000			\$4,650,000	RIGHT-OF-WAY IN PROGRESS
GUILFORD	NC 62	NCDOT	SR 1154 (KERSEY VALLEY ROAD) TO SR 1162 (WEANT ROAD) IN ARCHDALE. IMPROVE INTERCHANGE AREA AND REALIGN SR 1154 AND SR 1162 INTERSECTIONS.	D 1	Highway	STI (Prioritization)	7	High Point Urban Area MPO	U-6018	Division 7	Т	2021	\$2,600,000	2021	\$1,311,000	2025	\$14,200,000			\$18,111,000	RIGHT-OF-WAY IN PROGRESS
GUILFORD	SR 2334 (AIR HARBOR ROAD)	NCDOT	SR 2347 (LAKE BRANDT ROAD). CONSTRUCT TURN LANES AND SIDEWALKS.		Highway	STI (Prioritization)	7	Greensboro Urban Area MPO	U-6019	Division 7	T					2022	\$1,300,000			\$1,300,000	UNDER CONSTRUCTION
GUILFORD	SR 1850 (SANDY RIDGE ROAD)	NCDOT	I-40 TO SR 1008 (WEST MARKET STREET) IN GREENSBORO. WIDEN TO MULTI-LANES.	0.69	Highway	STI (Prioritization)	7	Greensboro Urban Area MPO	U-6045	Division 7	T	2027	\$6,800,000	2027	\$1,200,000	2030	\$23,101,000			\$31,101,000	
FORSYTH, GUILFORD	US 421 (SALEM PARKWAY)	NCDOT	FUTURE I-74 IN KERNERSVILLE TO I-40 IN GUILFORD COUNTY. WIDEN TO 6 LANES.	6.69	Highway	STI (Prioritization)	7, 9	Winston-Salem Urban Area MPO, Greensboro Urban Area MPO	U-6068	Not Funded	т	NOT FUNDED	\$15,956,000	NOT FUNDED	\$1,600,000	NOT FUNDED	\$110,500,000	NOT FUNDED		\$128,056,000	COORDINATE WITH U-6059B
GUILFORD	US 29; US 70; US 220	NCDOT	SR 4240 (GATE CITY BOULEVARD) TO SOUTH OF I-785 IN GREENSBORO. CONSTRUCT ACCESS MANAGEMENT IMPROVEMENTS AND SAFETY ENHANCEMENTS, INCLUDING RAMP CLOSURES AND CONSOLIDATIONS, RECONFIGURE SR 2526 (SUMMIT AVENUE) / PHILLIPS AVENUE INTERCHANGE, AND REPLACE BRIDGES 400283 AND 400342.	5.09	Highway	STI (Prioritization)	7	Greensboro Urban Area MPO	U-6100	Not Funded	Т	NOT FUNDED	\$4,400,000	NOT FUNDED	\$2,200,000	NOT FUNDED	\$24,000,000	NOT FUNDED		\$30,600,000	
GUILFORD	US 70 / US 220 (WENDOVER AVENUE)	GREENSBORO	US 220 (BATTLEGROUND AVENUE) IN GREENSBORO. RECONFIGURE BATTLEGROUND AVENUE, LAWNDALE DRIVE, AND WESTOVER TERRACE BETWEEN FERNWOOD DRIVE AND WENDOVER AVENUE. IMPROVE TRAFFIC FLOW AND SAFETY. IMPROVE WENDOVER AVENUE CONNECTIONS AT WESTOVER TERRACE, BATTLEGROUND COURT AND WINSTEAD PLACE. ACCOMMODATE PEDESTRIANS, BICYCLES AND THE A&Y GREENWAY. MAY INCLUDE ROADWAY BRIDGES, PEDESTRIAN GRADE SEPARATIONS, AND MODIFICATIONS TO INTERSECTING STREETS WITHIN THE CORRIDOR.	1.97	Highway	STI (Prioritization)	7	Greensboro Urban Area MPO	U-6108	Region D	Т	FUNDED FOR PRELIMINARY ENGINEERING ONLY	\$44,600,000	FUNDED FOR PRELIMINARY ENGINEERING ONL	\$1,600,000 Y	FUNDED FOR PRELIMINARY ENGINEERING ONLY	\$12,500,000			\$58,700,000	
ALAMANCE	NC 62 (ALAMANCE ROAD)	NCDOT	SR 1155 (HATCHERY ROAD) / BONNIE LANE INTERSECTION IN BURLINGTON. INSTALL TRAFFIC SIGNAL AND ADD TURN LANES.	. 0.5	Highway	STI (Prioritization)	7	Burlington-Graham MPO	U-6114	Region D	Т	FUNDED FOR PRELIMINARY ENGINEERING ONLY	\$840,000	FUNDED FOR PRELIMINARY ENGINEERING ONL	\$270,000 Y	FUNDED FOR PRELIMINARY ENGINEERING ONLY	\$1,100,000			\$2,210,000	
ALAMANCE	NC 54	NCDOT	SR 1945 (RIVERBEND ROAD) / SR 2431 (JOHNSON STREET) TO SOUTH OF SR 2107 (WHITTEMORE ROAD) IN GRAHAM. IMPROVE SR 1945 (RIVERBEND ROAD) / SR 2431 (JOHNSON STREET) INTERSECTION, UPGRADE RAMP INTERSECTIONS AT I-40 / I-85, IMPROVE SR 2106 (WOOD) ROAD) INTERSECTION.	0.5	Highway	STI (Prioritization)	7	Burlington-Graham MPO	U-6115	Region D											
ALAMANCE	NC 54 (EAST HARDEN STREET)	NCDOT	SR 1945 (RIVERBEND ROAD) / SR 2431 (JOHNSON STREET) INTERSECTIONIN GRAHAM. INTERSECTION IMPROVEMENTS.	0.5	Highway	STI (Prioritization)	7	Burlington-Graham MPO	U-6115A	Division 7	Т	FUNDED FOR PRELIMINARY ENGINEERING ONLY	\$1,300,000 Y	FUNDED FOR PRELIMINARY ENGINEERING ONL	\$300,000 Y	FUNDED FOR PRELIMINARY ENGINEERING ONLY	\$3,501,000			\$5,101,000	
ALAMANCE	NC 54 (EAST HARDEN STREET)	NCDOT	I-40 / I-85 INTERCHANGE IN GRAHAM. UPGRADE RAMP INTERSECTIONS.	1	Highway	STI (Prioritization)	7	Burlington-Graham MPO	U-6115B	Region D	Т	FUNDED FOR PRELIMINARY ENGINEERING ONLY	\$1,100,000 Y	FUNDED FOR PRELIMINARY ENGINEERING ONL	\$400,000 Y	FUNDED FOR PRELIMINARY ENGINEERING ONLY	\$8,001,000			\$9,501,000	
ALAMANCE	NC 54 (EAST HARDEN STREET)	NCDOT	SR 2106 (WOODY DRIVE) IN GRAHAM. INTERSECTION IMPROVEMENTS.	0.5	Highway	STI (Prioritization)	7	Burlington-Graham MPO	U-6115C	Region D	Т	FUNDED FOR PRELIMINARY ENGINEERING ONLY	\$2,700,000	FUNDED FOR PRELIMINARY ENGINEERING ONL	\$250,000 Y	FUNDED FOR PRELIMINARY ENGINEERING ONLY	\$3,200,000			\$6,150,000	
ALAMANCE	NC 54 (EAST HARDEN STREET)	NCDOT	SR 2106 (WOODY DRIVE) AND SR 2107 (WHITTEMORE ROAD) INTERSECTIONS IN GRAHAM. UPGRADE PIPE CULVERTS 000271 AND 000297.		Highway	STI (Prioritization)	7	Burlington-Graham MPO	U-6115D	Region D	Т	FUNDED FOR PRELIMINARY ENGINEERING ONLY	\$490,000	FUNDED FOR PRELIMINARY ENGINEERING ONL	\$120,000 Y	FUNDED FOR PRELIMINARY ENGINEERING ONLY	\$2,100,000			\$2,710,000	

			BASIC PROJECT INFORMATION											FISC	CAL YEAR PROJECT PH	ASE SCHEDULED TO S	TART				
COUNTY(S)	ROUTE/CITY	RESPONSIBLE AGENCY	DESCRIPTION	LENGTH (MILES)	MODE	FUNDING PROGRAM	DIVISION(S)	MPOs/RPOs	PROJECT ID	STI CATEGORY FUNDED	FUNDING SOURCE (SEE FUNDING SOURCES TAB FOR MORE INFO)	RIGHT-OF-WAY PROJECTED SCHEDULE	TOTAL REMAINING FUNDS NEEDED FOR RIGHT-OF-WAY	UTILITIES PROJECTED SCHEDULE	TOTAL REMAINING FUNDS NEEDED FOR UTILITIES	CONSTRUCTION PROJECTED SCHEDULE	TOTAL REMAINING FUNDS NEEDED FOR CONSTRUCTION	PROJECTED SCHEDULE FOR OTHER ACTIVITIES	TOTAL REMAINING FUNDS FOR OTHER ACTIVITIES	TOTAL REMAINING FUNDS NEEDED	COMMENT
GUILFORD	US 70 (WENDOVER AVENUE)	NCDOT	NC 68 (EASTCHESTER DRIVE) IN HIGH POINT TO SR 1541 (GUILFORD COLLEGE ROAD) IN GREENSBORO. WIDEN TO 6 LANES AND CONSTRUCT SIDEWALKS.	3.06	Highway	STI (Prioritization)	7	High Point Urban Area MPO, Greensboro Urban Area MPO	U-6121	Division 7	т	FUNDED FOR PRELIMINARY ENGINEERING ONLY	\$13,000,000	FUNDED FOR D PRELIMINARY ENGINEERING ONLY	\$1,000,000	FUNDED FOR PRELIMINARY ENGINEERING ONLY	\$39,499,000			\$53,499,000	COORDINATE WITH EB-6010
GUILFORD	NC 68	NCDOT	SR 1556 (GALLIMORE DAIRY ROAD) TO TRIAD CENTER DRIVE IN GREENSBORO. UPGRADE CORRIDOR TO REDUCED CONFLICT INTERSECTIONS.	2.12	Highway	STI (Prioritization)	7	Greensboro Urban Area MPO, High Point Urban Area MPO	U-6122	Region D	т	FUNDED FOR PRELIMINARY ENGINEERING ONLY	\$5,000,000	FUNDED FOR D PRELIMINARY ENGINEERING ONLY	\$3,500,000	FUNDED FOR PRELIMINARY ENGINEERING ONLY	\$14,199,000			\$22,699,000	COORDINATE WITH U-5974
GUILFORD	NC 68	NCDOT	SR 2129 (FOGLEMAN ROAD) TO SR 2017 / SR 2269 (ALCORN ROAD) IN OAK RIDGE. ACCESS MANAGEMENT IMPROVEMENTS.	0.89	Highway	STI (Prioritization)	7	Greensboro Urban Area MPO	U-6127	Region D	Т	FUNDED FOR PRELIMINARY ENGINEERING ONLY	\$1,500,000	FUNDED FOR D PRELIMINARY ENGINEERING ONLY	\$1,000,000	FUNDED FOR PRELIMINARY ENGINEERING ONLY	\$9,800,000			\$12,300,000	COORDINATE WITH R-5725
GUILFORD	WEST FRIENDLY AVENUE	GREENSBORO	PEMBROKE ROAD INTERSECTION AND GREEN VALLEY ROAD INTERSECTION IN GREENSBORO. CONSTRUCT INTERSECTION AND PEDESTRIAN IMPROVEMENTS. FROM PEMBROKE ROAD TO GREEN VALLEY ROAD, CONSTRUCT ROADWAY AND ACCESS MANAGEMENT IMPROVEMENTS.	0.19	Highway	STI (Prioritization)	7	Greensboro Urban Area MPO	U-6129	Division 7	BGANY, L	FUNDED FOR PRELIMINARY ENGINEERING ONLY	\$150,000	FUNDED FOR PRELIMINARY ENGINEERING ONLY	\$52,000	FUNDED FOR PRELIMINARY ENGINEERING ONLY	\$550,000			\$752,000	NON-STATE-SYSTEM FACILITY - LOCAL MATCH BY CITY OF GREENSBORO
ALAMANCE	NC 54 (WEST HARDEN STREET)	NCDOT	NC 49 (MAPLE AVENUE) IN BURLINGTON. INSTALL DUAL LEFT TURN LANES IN WESTBOUND DIRECTION.	0.5	Highway	STI (Prioritization)	7	Burlington-Graham MPO	U-6131	Region D	BG50200	2025	\$4,100,000	2025	\$1,100,000	2026	\$3,500,000			\$8,700,000	
ALAMANCE	SR 1716 (NORTH MAIN STREET)	NCDOT	SR 2396 (WEST PARKER STREET) IN GRAHAM. IMPROVE INTERSECTION.	0.5	Highway	STI (Prioritization)	7	Burlington-Graham MPO	U-6132	Division 7	Т	FUNDED FOR PRELIMINARY ENGINEERING ONLY	\$300,000	FUNDED FOR D PRELIMINARY ENGINEERING ONLY	\$400,000	FUNDED FOR PRELIMINARY ENGINEERING ONLY	\$1,500,000			\$2,200,000	
GUILFORD	SR 2835 (MCKNIGHT MILL ROAD)	NCDOT	SR 2842 (MINORWOOD ROAD). UPGRADE INTERSECTION.	. 0.5	Highway	STI (Prioritization)	7	Greensboro Urban Area MPO	U-6181	Division 7	т	FUNDED FOR PRELIMINARY ENGINEERING ONLY	\$216,000	FUNDED FOR D PRELIMINARY ENGINEERING ONLY	\$300,000	FUNDED FOR PRELIMINARY ENGINEERING ONLY	\$1,400,000			\$1,916,000	
ALAMANCE	NC 87 (WEBB AVENUE)	NCDOT	SR 1515 (FLORA AVENUE). INSTALL TRAFFIC SIGNAL AND ADD TURN LANES.	0.5	Highway	STI (Prioritization)	7	Burlington-Graham MPO	U-6182	Division 7	Т	FUNDED FOR PRELIMINARY ENGINEERING ONLY	\$1,200,000	FUNDED FOR D PRELIMINARY ENGINEERING ONLY	\$180,000	FUNDED FOR PRELIMINARY ENGINEERING ONLY	\$1,100,000			\$2,480,000	
ALAMANCE	NC 49 (ROXBORO ROAD)	NCDOT	SR 1928 (WILKINS ROAD) AND SR 1927 (BASON ROAD). UPGRADE K-TYPE INTERSECTION.	0.5	Highway	STI (Prioritization)	7	Burlington-Graham MPO	U-6183	Division 7	Т	FUNDED FOR PRELIMINARY ENGINEERING ONLY	\$400,000	FUNDED FOR D PRELIMINARY ENGINEERING ONLY	\$1,200,000	FUNDED FOR PRELIMINARY ENGINEERING ONLY	\$2,900,000			\$4,500,000	
ALAMANCE	NC 54 (CHAPEL HILL ROAD)	NCDOT	SR 1445 (SOUTH O'NEAL STREET) IN BURLINGTON. RECONFIGURE INTERSECTION TO MAKE O'NEAL STREET THE THROUGH MOVEMENT WITH NC 54 EAST OF THE INTERSECTION.	0.5	Highway	STI (Prioritization)	7	Burlington-Graham MPO	U-6184	Division 7	т	FUNDED FOR PRELIMINARY ENGINEERING ONLY	\$5,800,000	FUNDED FOR D PRELIMINARY ENGINEERING ONLY	\$400,000	FUNDED FOR PRELIMINARY ENGINEERING ONLY	\$8,399,000			\$14,599,000	
GUILFORD	MCCONNELL ROAD	GREENSBORO	GORRELL STREET AND WILLOW HOPE STREET IN GREENSBORO. CONSTRUCT ROUNDABOUT.	0.5	Highway	STI (Prioritization)	7	Greensboro Urban Area MPO	U-6185	Division 7	BGANY, L	FUNDED FOR PRELIMINARY ENGINEERING ONLY	\$600,000	FUNDED FOR D PRELIMINARY ENGINEERING ONLY	\$200,000	FUNDED FOR PRELIMINARY ENGINEERING ONLY	\$1,300,000			\$2,100,000	NON-SYSTEM FACILITY - LOCAL MATCH BY CITY OF GREENSBORO
GUILFORD	SR 1001 (NORTH CHURCH STREET)	NCDOT	SR 2516 (ARCHERGATE ROAD) AND SR 2329 (SPENCER- DIXON ROAD) IN GREENSBORO. REALIGN INTERSECTION.	0.5	Highway	STI (Prioritization)	7	Greensboro Urban Area MPO	U-6186	Division 7	Т	FUNDED FOR PRELIMINARY ENGINEERING ONLY	\$530,000	FUNDED FOR D PRELIMINARY ENGINEERING ONLY	\$890,000	FUNDED FOR PRELIMINARY ENGINEERING ONLY	\$4,100,000			\$5,520,000	
CHATHAM, ORANGE	US 15 / US 501	NCDOT	US 64 BYPASS TO SR 1919 (SMITH LEVEL ROAD). CONVERT REMAINING NON-SYNCHRONIZED SECTIONS OF FACILITY TO SYNCHRONIZED STREET.	10.46	Highway	STI (Prioritization)	7,8	Central Pines RPO, Durham-Chapel Hill-Carrboro MPO	U-6192	Division 7, 8	Т	2028	\$9,299,000	2028	\$30,000,000	2031	\$78,400,000			\$117,699,000	
GUILFORD	SR 2133 (PLEASANT RIDGE ROAD)	NCDOT	SR 2136 (FLEMING ROAD) IN SUMMERFIELD. CONSTRUCT TURN LANES.	0.5	Highway	STI (Prioritization)	7	Greensboro Urban Area MPO	U-6211	Division 7	т	FUNDED FOR PRELIMINARY ENGINEERING ONLY	\$1,100,000	FUNDED FOR D PRELIMINARY ENGINEERING ONLY	\$300,000	FUNDED FOR PRELIMINARY ENGINEERING ONLY	\$2,100,000			\$3,500,000	
GUILFORD	NC 62	NCDOT	SR 1007 (RANDLEMAN ROAD). CONSTRUCT TURN LANES.	. 0.5	Highway	STI (Prioritization)	7	Greensboro Urban Area MPO	U-6212	Division 7	Т	FUNDED FOR PRELIMINARY ENGINEERING ONLY	\$200,000	FUNDED FOR PRELIMINARY ENGINEERING ONLY	\$100,000	FUNDED FOR PRELIMINARY ENGINEERING ONLY	\$1,500,000			\$1,800,000	
ALAMANCE	SR 1455 (EAST HAGGARD AVENUE)	NCDOT	NC 87 (WEST WEBB AVENUE) / NC 100 (UNIVERSITY DRIVE) IN ELON. IMPROVE INTERSECTION.	0.5	Highway	STI (Prioritization)	7	Burlington-Graham MPO	U-6214	Division 7	Т	FUNDED FOR PRELIMINARY ENGINEERING ONLY	\$3,401,000	FUNDED FOR D PRELIMINARY ENGINEERING ONLY	\$2,400,000	FUNDED FOR PRELIMINARY ENGINEERING ONLY	\$5,600,000			\$11,401,000	
ROCKINGHAM	SR 1925 (WORSHAM MILL ROAD)	NCDOT	REPLACE BRIDGE 780097 OVER WOLF ISLAND CREEK.	0.25	Highway	Transition	7	Piedmont Triad RPO	B-4803	Division 7											UNDER CONSTRUCTION
GUILFORD	SR 3058 (JUDGE ADAMS ROAD)	NCDOT	REPLACE BRIDGE 400214 OVER LITTLE ALAMANCE CREEK.	0.25	Highway	Transition	7	Burlington-Graham MPO, Greensboro Urban Area MPO	B-4960	Division 7											UNDER CONSTRUCTION
GUILFORD	I-40 / BUSINESS 85 (WESTBOUND)	NCDOT	REPLACE BRIDGE 400291 AND BRIDGE 400349 OVER US 29 / US 70 / US 220 IN GREENSBORO.	0.25	Highway	Transition	7	Greensboro Urban Area MPO	B-5119	Statewide Mobility											UNDER CONSTRUCTION
ORANGE	JONES CREEK GREENWAY	CARRBORO	CONSTRUCT A 100 FOOT BRIDGE AND 650 FOOT PAVED TRAIL IN CARRBORO TO FILL GAP BETWEEN THE UPPER BOLIN TRAIL AND TWIN CREEKS GREENWAY AND IMPLEMENT PROGRAM TO SUPPORT NON-VEHICLE TRIPS TO MORRIS GROVE ELEMENTARY SCHOOL.		Highway	Transition	7	Durham-Chapel Hill-Carrboro MPO	C-5181	Exempt	BGDA, CMAQ, L					2024	\$910,000	2022	\$12,000	\$922,000	
ORANGE	RIVERWALK TRAIL	HILLSBOROUGH	RIVERWALK TRAIL, PHASE III IN HILLSBOROUGH. CONSTRUCT A PAVED OFF-ROAD TAIL ALONG ENO RIVER CONNECTING RIVER PARK, GOLD PARK AND THE OCCONEECHEE MOUNTAIN STATE NATURAL AREA, AND CONSTRUCT SIDEWALK TO PROVIDE PEDESTRIAN AND BICYCLE CONNECTIONS TO THE GREE	2.17	Highway	Transition	7	Durham-Chapel Hill-Carrboro MPO	C-5184	Exempt											UNDER CONSTRUCTION BY TOWN OF HILLSBOROUGH
ORANGE, DURHAM	SR 1838 / SR 2220	NCDOT	US 15 / US 501 IN ORANGE COUNTY TO SR 1113 (POPE ROAD) IN DURHAM COUNTY	1	Highway	Transition	5, 7	Durham-Chapel Hill-Carrboro MPO	EB-4707A	Pre-STI (Transition)											UNDER CONSTRUCTION
GUILFORD	FUTURE I-73	NCDOT	NC 68 TO GREENSBORO WESTERN LOOP. SIX-LANE FREEWAY ON NEW LOCATION.	3	Highway	Transition	7	Greensboro Urban Area MPO	I-5110	Pre-STI (Transition)											COMBINED WITH R-2413A AND R-2413B FO DESIGN-BUILD LET - UNDER CONSTRUCTION

May 2024 7-14

			BASIC PROJECT INFORMATION											FIS	CAL YEAR PROJECT PH	ASE SCHEDULED TO S	TART				
COUNTY(S)	ROUTE/CITY	RESPONSIBLE AGENCY	DESCRIPTION	LENGTH (MILES)	MODE	FUNDING PROGRAM	DIVISION(S)	MPOs/RPOs	PROJECT ID	STI CATEGORY FUNDED	FUNDING SOURCE (SEE FUNDING SOURCES TAB FOR MORE INFO)	RIGHT-OF-WAY PROJECTED SCHEDULE	TOTAL REMAINING FUNDS NEEDED FOR RIGHT-OF-WAY	UTILITIES PROJECTED SCHEDULE	TOTAL REMAINING FUNDS NEEDED FOR UTILITIES	CONSTRUCTION PROJECTED SCHEDULE	TOTAL REMAINING FUNDS NEEDED FOR CONSTRUCTION	PROJECTED SCHEDULE FOR OTHER ACTIVITIES	TOTAL REMAINING FUNDS FOR OTHER ACTIVITIES	TOTAL REMAINING FUNDS NEEDED	COMMENT
GUILFORD	FUTURE I-73	NCDOT	FOUR LANES AT SR 2011 (EDGEFIELD ROAD) TO SR 2127 (BROOK BANK ROAD)	4	1 Highway	Transition	7	Greensboro Urban Area MPO	R-2413A		Т					2024	\$55,000			\$55,000	COMBINED WITH I-5110 AND R-2413B FOR DESIGN-BUILD LET - UNDER CONSTRUCTION
GUILFORD	FUTURE I-73	NCDOT	SR 2127 (BROOK BANK ROAD) TO HAW RIVER	4.4	1 Highway	Transition	7	Greensboro Urban Area MPO	R-2413B												COMBINED WITH I-5110 AND R-2413A FOR DESIGN-BUILD LET - UNDER CONSTRUCTION
GUILFORD	US 421	NCDOT	SR 3418 (NEELLEY ROAD) INTERSECTION SOUTH OF GREENSBORO	0.901	l Highway	Transition	7	Greensboro Urban Area MPO	R-2612B	Pre-STI (Transition)											UNDER CONSTRUCTION
GUILFORD	I-73 / I-840	NCDOT	SR 2085 (BRYAN BOULEVARD) INTERCHANGE MODIFICATIONS, INCLUDING AUXILIARY LANES, ITS, AND INMAN ROAD BRIDGE REPLACEMENT.		2 Highway	Transition	7	Greensboro Urban Area MPO	U-2524BC	Pre-STI (Transition)											COMPLETE
GUILFORD	FUTURE I-785 / FUTURE I-840	NCDOT	GREENSBORO EASTERN LOOP, US 70 RELOCATION TO US 29 NORTH OF GREENSBORO	4.59	Highway	Transition	7	Greensboro Urban Area MPO	U-2525B	Pre-STI (Transition)											UNDER CONSTRUCTION
GUILFORD	SR 1820 (SKEET CLUB ROAD)	NCDOT	EAST OF SR 1818 (JOHNSON STREET) TO WEST OF NC 68 (EASTCHESTER DRIVE). WIDEN TO FOUR-LANE MEDIAN DIVIDED FACILITY.	3.18	B Highway	Transition	7	High Point Urban Area MPO	U-3615B	Pre-STI (Transition)											UNDER CONSTRUCTION
GUILFORD	US 220 (BATTLEGROUND AVENUE)	NCDOT	INTERSECTION WITH BENJAMIN PARKWAY / CONE BOULEVARD AND APPROACHES	0.5	Highway	Transition	7	Greensboro Urban Area MPO	U-5306A	Pre-STI (Transition)											PROJECT COMPLETE
GUILFORD	US 220 (BATTLEGROUND AVENUE)	NCDOT	INTERSECTION WITH NEW GARDEN ROAD AND APPROACHES	0.5	Highway	Transition	7	Greensboro Urban Area MPO	U-5306C	Pre-STI (Transition)											PROJECT COMPLETE
GUILFORD	NC 68	NCDOT	SOUTH OF SR 2111 (EAST HARRELL ROAD) TO SR 4831 (BARTONSHIRE DRIVE) IN OAK RIDGE AND SUMMERFIELD CONSTRUCT TURN LANES, CLOSE ACCESS TO SR 2029 (WEST HARRELL ROAD), AND RELOCATE SR 2111 INTERSECTION AND PORTION OF SR 2111.	0.29	Highway	Transition	7	Greensboro Urban Area MPO	W-5114												under construction
ORANGE	SR 1004 (EFLAND-CEDAR GROVE ROAD)	NCDOT	NORTH OF INTERSECTION WITH SR 1332 (HIGHLAND FARM ROAD). IMPROVE HORIZONTAL ALIGNMENT OF CURVE TO PROVIDE A MINIMUM OF 60 MPH DESIGN SPEED.	0.25	5 Highway	Transition	7	Central Pines RPO	W-5143	Pre-STI (Transition)											UNDER CONSTRUCTION
GUILFORD	NC 62; SR 1129 (GROOMETOWN ROAD)	NCDOT	SR 1129 AT SR 4019 (GROOMETOWN ROAD); NC 62 AT SR 1129 (GROOMETOWN ROAD). REALIGN BOTH INTERSECTIONS AND REMOVE ACCESS BETWEEN SR 4019 AND NC 62.		Highway	Transition	7	High Point Urban Area MPO, Greensboro Urban Area MPO	W-5305	Region D											UNDER CONSTRUCTION
ORANGE	CHAPEL HILL TRANSIT	CHAPEL HILL TRANSIT	REPLACEMENT BUSES		Public Transportation (Transit)	Capital (Non-STI)	7	Durham-Chapel Hill-Carrboro MPO	TA-4726	Public Transit	5307, 5339, L, S							2020	\$9,692,000	\$9,692,000	FUNDS AUTHORIZED IN PROGRESS
ORANGE	CHAPEL HILL TRANSIT	CHAPEL HILL TRANSIT	3 REPLACEMENT BUSES.		Public Transportation (Transit)	Capital (Non-STI)	7	Durham-Chapel Hill-Carrboro MPO	TA-4726A	Division 7											IN PROGRESS BY CHAPEL HILL TRANSIT
ORANGE	CHAPEL HILL TRANSIT	CHAPEL HILL TRANSIT	REPLACEMENT - PARATRANSIT VEHICLE		Public Transportation (Transit)	Capital (Non-STI)	7	Durham-Chapel Hill-Carrboro MPO	TA-4748	Public Transit	5307							2020	\$788,000	\$788,000	FUNDS AUTHORIZED IN PROGRESS
GUILFORD	GTA	GTA	REPLACEMENT PARATRANSIT BUSES		Public Transportation (Transit)	Capital (Non-STI)	7	Greensboro Urban Area MPO	TA-4767	Public Transit	5309, L							2022	\$4,844,000	\$4,844,000	FUNDING ADDED TO FY 20, FY 21, FY22, FY23 AT THE REQUEST OF GREENSBORO MPO
GUILFORD	GTA	GTA	CLEAN DIESEL REPLACEMENT BUSES		Public Transportation (Transit) Public	Capital (Non-STI)	7	Greensboro Urban Area MPO	TA-4771	Public Transit	5307, CMAQ, L							2022	\$4,457,000	\$4,457,000	
DURHAM, ORANGE	GOTRIANGLE	GOTRIANGLE	REPLACEMENT BUS		Transportation (Transit)	Capital (Non-STI)	5, 7	Durham-Chapel Hill-Carrboro MPO	TA-4818B	Public Transit	5307, L, S							2021	\$962,000	\$962,000	
ORANGE	CHAPEL HILL TRANSIT	CHAPEL HILL TRANSIT	REPLACEMENT VAN		Transportation (Transit)	Capital (Non-STI)	7	Durham-Chapel Hill-Carrboro MPO	TA-4979	Public Transit	5307							2023	\$792,000	\$792,000	FUNDS AUTHORIZED IN PROGRESS
DURHAM, ORANGE	GOTRIANGLE	GOTRIANGLE	EXPANSION BUS		Public Transportation (Transit)	Capital (Non-STI)	5, 7	Durham-Chapel Hill-Carrboro MPO	TA-5123B	Public Transit	5307, L, S							2020	\$3,242,000	\$3,242,000	FUNDS AUTHORIZED IN PROGRESS
ALAMANCE	LINK TRANSIT	LINK TRANSIT	IMPROVEMENTS, BUS SHELTERS, CONSTRUCTION, ENGINEERING AND DESIGN.		Public Transportation (Transit)	Capital (Non-STI)	7	Burlington-Graham MPO	TA-6322	Public Transit	5307, L							2023	\$1,081,000	\$1,081,000	
WAKE, ORANGE	GOTRIANGLE	GOTRIANGLE	PURCHASE EXPANSION VEHICLES FOR CRX ROUTE.		Public Transportation (Transit)	Capital (Non-STI)	5, 7	Capital Area MPO, Durham-Chapel Hill-Carrboro MPO	TA-6669	Region C, D											IN ACQUISITION
GUILFORD	PIEDMONT AUTHORITY FOR REGIONAL TRANSPORTATION (PA	PIEDMONT AUTHORITY FOR REGIONAL TRANSPORTATION (PA	PURCHASE ONE EXPANSION 40-FT BUS.		Public Transportation (Transit)	Capital (Non-STI)	7	Greensboro Urban Area MPO	TA-6679	Region D											IN ACQUISITION
GUILFORD	REGIONAL TRANS. PIEDMONT AUTHORITY FOR	REGIONAL TRANS. PIEDMONT AUTHORITY FOR	REPLACEMENT VEHICLES		Public Transportation (Transit)	Capital (Non-STI)	7	Greensboro Urban Area MPO	TA-6690	Public Transit	5339, L							2022	\$315,000	\$315,000	
GUILFORD	GTA	GTA	ELECTRIC VEHICLE AND CHARGING INFRASTRUCTURE		Public Transportation (Transit)	Capital (Non-STI)	7	Greensboro Urban Area MPO	TA-6714	Public Transit	5339, CMAQ, L							2023	\$4,685,000	\$4,685,000	"O" FUNDS REFLECT PROCEEDS FROM VOLKSWAGEN SETTLEMENT
GUILFORD	SYSTEM / HI-TRAN HIGH POINT TRANSIT	SYSTEM / HI-TRAN HIGH POINT TRANSIT	PURCHASE REPLACEMENT BUSES		Public Transportation (Transit)	Capital (Non-STI)	7	High Point Urban Area MPO	TA-6729	Public Transit	5307, CMAQ, L							2022	\$500,000	\$500,000	
ORANGE	ORANGE PUBLIC TRANSIT	ORANGE PUBLIC TRANSIT	PURCHASE NEW BUS < 30'.		Public Transportation (Transit)	Capital (Non-STI)	7	Durham-Chapel Hill-Carrboro MPO	TA-6731	Public Transit	FED, L							2020	\$56,000	\$56,000	
GUILFORD	PIEDMONT AUTHORITY FOR REGIONAL TRANSPORTATION (P	PIEDMONT AUTHORITY FOR REGIONAL TRANSPORTATION (F	VEHICLE REPLACEMENT AND EXPANSION		Public Transportation (Transit)	Capital (Non-STI)	7	Greensboro Urban Area MPO	TA-6732	Public Transit	5339, L					2020	\$8,480,000			\$8,480,000	PROJECT ADDED AT THE REQUEST OF GREENSBORO MPO

			BASIC PROJECT INFORMATION	ĺ									FISC	AL YEAR PROJECT PHA	SE SCHEDULED TO S	TART				
COUNTY(S)	ROUTE/CITY	RESPONSIBLE AGENCY	DESCRIPTION	LENGTH MOE	E FUNDING PROGRAM	DIVISION(S)	MPOs/RPOs	PROJECT ID	STI CATEGORY FUNDED	FUNDING SOURCE (SEE FUNDING SOURCES TAB FOR MORE INFO)	PROJECTED	OTAL REMAINING FUNDS NEEDED FOR RIGHT-OF-WAY	UTILITIES PROJECTED SCHEDULE	TOTAL REMAINING FUNDS NEEDED FOR UTILITIES	CONSTRUCTION PROJECTED SCHEDULE	TOTAL REMAINING FUNDS NEEDED FOR CONSTRUCTION	PROJECTED SCHEDULE FOR OTHER ACTIVITIES	TOTAL REMAINING FUNDS FOR OTHER ACTIVITIES	TOTAL REMAINING FUNDS NEEDED	COMMENT
ALAMANCE	LINK TRANSIT	LINK TRANSIT	PLANNING FOR TRANSIT FACILITY FEASIBILITY STUDY AND SHORT RANGE TRANSIT PLAN.	Publ Transpor (Trans	cation Capital (Non-STI)	7	Burlington-Graham MPO	TA-6733	Public Transit	5307, 5309, L, S							2023	\$865,000	\$865,000	ADD PROJECT TA-6733 TO STIP FOR FFY2019. NEW PROJECT DEVELOPED FOR FEDERAL FUNDING AWARD. PROJECT ADDED AT REQUEST OF BGMPO.
WILSON, LEE, ROWAN, BRUNSWICK, NEW HANOVER, PENDER, JOHNSTON, ALAMANCE, ROCKINGHAM, MCDOWELL, MONTGOMERY, EDGECOMBE, FRANKLIN, GRANKUILE, NASH, RANDOLPH, VANCE, WARREN	INTEGRATED MOBILITY DIVISION		THE PROJECT WILL EXPAND ON-DEMAND TRANSIT SERVICES FOR UP TO 11 RURAL COMMUNITIES ACROSS NORTH CAROLINA. THIS PROJECT WILL EMPLOY TWO PRIMARY ON-DEMAND SERVICE MODELS: SOFTWARE AS A SERVICE (SAAS) AND TURNKEY, ALSO REFERRED TO AS TRANSPORTATION AS A SERVICE (TAAS).	Publ Transpor (Tran:	cation Capital (Non-STI)	3, 4, 5, 7, 8, S 13	Wilmington Urban Area MPO, Upper Coastal Plain RPO, Piedmont Triad RPO, Greensboro Urban Area MPO, Winston-Salem Urban Area MPO, Kerr-Tar RPO, Foothills RPO	TC-0031	Public Transit	L, RTAP, S							2024	\$25,000	\$25,000	
ALAMANCE	LINK TRANSIT		THIS FUNDING PROVIDES FOR THE DESIGN, ENGINEERING AND CONSTRUCTION OF TRANSIT MAINTENANCE FACILITY AND TRANSIT TRANSFER HUB TO SUPPORT THE LINK TRANSIT SYSTEM.	Transpor (Trans	cation Capital (Non-STI) it)	7	Burlington-Graham MPO	TC-0034	Public Transit	5307, L, S							2024	\$1,920,000	\$1,920,000	
GUILFORD	GREENSBORO TRANSIT AUTHORITY	GREENSBORO TRANSIT AUTHORITY	RENOVATION OF J. DOUGLAS GAYLON DEPOT	Publ Transpor (Trans	cation Capital (Non-STI) it)	7	Greensboro Urban Area MPO	TD-5279	Public Transit	5339, L, S							2020	\$2,284,000	\$2,284,000	IN PROGRESS; FUNDING ADDED TO FY 20 AT THE REQUEST OF GREENSBORO MPO
GUILFORD	SYSTEM / HI-TRAN HIGH POINT TRANSIT		BUILDING / FACILITY RENOVATION AND UPGRADE FOR PARATRANSIT ADMINISTRATION.	Publ Transpor (Tran:	cation Capital (Non-STI) it)	7	High Point Urban Area MPO	TD-5283	Region D											N PROGRESS
ORANGE	GO TRIANGLE	GO TRIANGLE	TOWN OF HILLSBOROUGH. CONSTRUCT PARK-AND-RIDE LOT.	Publ Transpor (Trans	cation Capital (Non-STI)	7	Durham-Chapel Hill-Carrboro MPO	TD-5295	Region D	L, S					2023	\$920,000			\$920,000	UNDER CONSTRUCTION BY GO TRIANGLE
ALAMANCE	BURLINGTON	BURLINGTON	CAPITAL FOR PEDESTRIAN IMPROVEMENTS FOR FIXED ROUTR SERVICES	Publ Transpor (Trans	cation Capital (Non-STI)	7	Burlington-Graham MPO	TD-6322	Public Transit	5307, L							2020	\$60,000	\$60,000	ADD PROJECT TD-6322 TO STIP FOR FFY2019. NEW PROJECT DEVELOPED FOR FEDERAL FUNDING AWARD. PROJECT ADDED AT REQUEST OF BGMPO.
WAKE, DURHAM, ORANGE	GOTRIANGLE	GOTRIANGLE	FIXED GUIDEWAY - LIGHT RAIL SERVICE- CARY/RALEIGH	Publ Transpor (Tran:	cation Capital (Non-STI)	5, 7	Capital Area MPO	TE-4903A	Public Transit	FED					2020	\$1,500,000,000			\$1,500,000,000	
ORANGE	GOTRIANGLE	GOTRIANGLE	GO TRIANGLE ACCESS IMPROVEMENTS AT THE INTERSEACTION OF US 15 -501 AND EASTOWNEDRIVE	Publ Transpor (Tran:	cation Capital (Non-STI)	7	Durham-Chapel Hill-Carrboro MPO	TL-0018	Public Transit	CMAQ, L					2023	\$400,000			\$400,000	
GUILFORD	HIGH POINT TRANSIT SYSTEM / HI- TRAN	HIGH POINT TRANSIT SYSTEM / HI-TRAN	PLANNING ASSISTANCE - 5303	Publ Transpor (Tran:	cation Capital (Non-STI)	7	High Point Urban Area MPO	TP-5104	Public Transit	5303, L, S							2020	\$176,000	\$176,000	FUNDS AUTHORIZED IN PROGRESS
GUILFORD	GREENSBORO TRANSIT AUTHORITY	GREENSBORO TRANSIT AUTHORITY	SECTION 5310 CAPITAL PROJECT	Publ Transpor (Trans	cation Capital (Non-STI)	7	Greensboro Urban Area MPO	TQ-6783	Public Transit	5310, L							2022	\$1,677,000	\$1,677,000	
GUILFORD	GREENSBORO TRANSIT AUTHORITY	GREENSBORO TRANSIT AUTHORITY		Publ Transpor (Trans	cation Capital (Non-STI)	7	Greensboro Urban Area MPO	TS-4758	Public Transit	5307, L							2022	\$567,000	\$567,000	FUNDING ADDED TO FY 20, FY 21, FY22, FY23 AT THE REQUEST OF GREENSBORO MPO
DAVIDSON, GUILFORD, RANDOLPH	HIGH POINT TRANSIT SYSTEM / HI- TRAN	HIGH POINT TRANSIT SYSTEM / HI-TRAN	SAFETY & SECURITY - MIN. 1% SET ASIDE	Publ Transpor (Tran:	cation Capital (Non-STI)	7, 8, 9	High Point Urban Area MPO	TS-5113	Public Transit	5307, L							2020	\$64,000	\$64,000	FUNDS AUTHORIZED IN PROGRESS
GUILFORD, ALAMANCE, FORSYTH	PIEDMONT AUTHORITY FOR REGIONAL TRANS.	PIEDMONT AUTHORITY FOR REGIONAL TRANS.	SAFETY & SECURITY - MIN. 1% SET ASIDE	Publ Transpor (Trans	cation Capital (Non-STI)	7,9	Winston-Salem Urban Area MPO	TS-5115	Public Transit	5307							2020	\$8,000	\$8,000	FUNDS AUTHORIZED IN PROGRESS
DURHAM, ORANGE	GOTRIANGLE	GOTRIANGLE	SAFETY & SECURITY - MIN. 1% SET ASIDE	Publ Transpor (Tran:	cation Capital (Non-STI) it)	5, 7	Durham-Chapel Hill-Carrboro MPO	TS-5119	Public Transit	5307, L							2020	\$76,000	\$76,000	FUNDS AUTHORIZED IN PROGRESS
ORANGE	ORANGE PUBLIC TRANSIT	ORANGE PUBLIC TRANSIT	1 REPLACEMENT LTV (25') AND RADIO, VEHICLE LETTERING AND LOGOS, AND ON-BOARD CAMERA.	Publ Transpor (Trans	tation Locally Selected it)	7	Durham-Chapel Hill-Carrboro MPO	TD-5155	Division 7	BGDA, L							2022	\$77,000	\$77,000	IN PROGRESS BY ORANGE PUBLIC TRANSIT
ORANGE	ORANGE COUNTY		UPDATE THREE BUS SHELTERS IN ORANGE COUNTY ON GOVERNMENT PROPERTY.	Publ Transpor (Trans	ation Locally Selected it)	7	Durham-Chapel Hill-Carrboro MPO	TL-0026	Public Transit	BGDA, L					2023	\$125,000			\$125,000	
ALAMANCE	LINK TRANSIT	LINK TRANSIT	CAPITAL IMPROVEMENTS FOR TRANSIT VEHICLES.	Publ Transpor (Trans	tation Locally Selected it)	7	Burlington-Graham MPO	TL-0029	Public Transit	5307, L							2022	\$1,550,000	\$1,550,000	
ORANGE	VARIOUS		MOBILITY ON-DEMAND - 2 ADA ACCESSIBLE MINIVANS.	Publ Transpor (Tran	tation Locally Selected it)	7	Durham-Chapel Hill-Carrboro MPO	TL-0049	Exempt	CMAQ, L							2024	\$187,000	\$187,000	
GUILFORD	GTA		GTA NEW CROSSTOWN NEW ROUTE.	Publ Transpor (Tran	tation Locally Selected it)	7	Greensboro Urban Area MPO	TL-0050	Public Transit	CMAQ, L							2024	\$7,680,000	\$7,680,000	
ORANGE	GOTRIANGLE	GOTRIANGLE	IMPROVE (3) BUS STOPS IN ORANGE COUNTY AT SITES 701, 705, AND 706.	Publ Transpor (Trans	ation Locally Selected it)	7	Durham-Chapel Hill-Carrboro MPO	TL-0051	Public Transit	CMAQ, L					2024	\$250,000			\$250,000	
GUILFORD	GTA	GREENSBORO TRANSIT AUTHORITY		Publ Transpor (Trans	ation Locally Selected it)	7	Greensboro Urban Area MPO	TL-0055	Public Transit	BGDA, L					2024	\$2,000,000			\$2,000,000	
ORANGE	ORANGE COUNTY TRANSIT		ORANGE COUNTY MOBILITY ON DEMAND - PURCHASE 2 ADA ACCESSIBLE MINI-VANS. EXPAND MICRO-TRANSIT ZONES.	Publ Transpor (Trans	ation Locally Selected it)	7	Central Pines RPO	TN-6126	Exempt	CMAQ, L							2024	\$188,000	\$188,000	
RANDOLPH, DAVIDSON, GUILFORD	HIGH POINT TRANSIT SYSTEM / HI- TRAN	HIGH POINT TRANSIT SYSTEM / HI-TRAN	OPERATING ASSISTANCE	Publ Transpor (Tran:	ation Miscellaneous/Other	7, 8, 9	High Point Urban Area MPO	TO-4790	Public Transit	5307, L, SMAP							2020	\$11,516,000	\$11,516,000	FUNDS AUTHORIZED IN PROGRESS

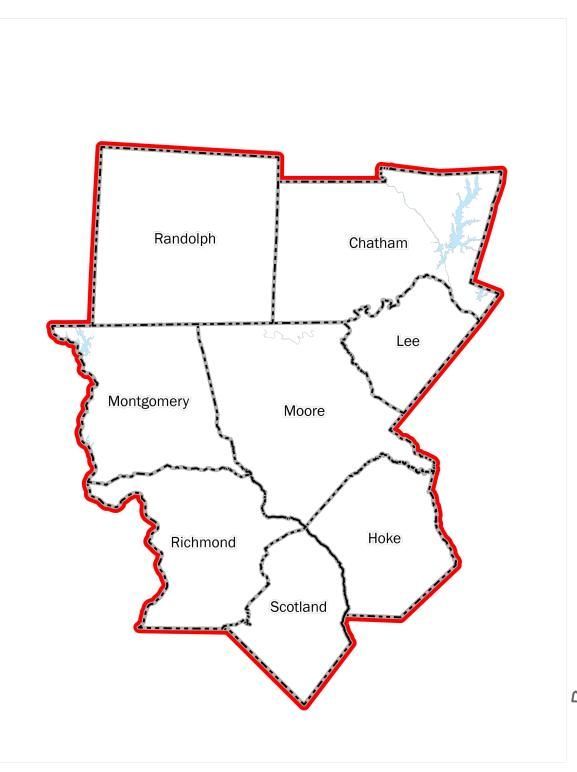
May 2024 7-16


			BASIC PROJECT INFORMATION	N T									FISC	AL YEAR PROJECT PH	ASE SCHEDULED TO S	TART				
COUNTY(S)	ROUTE/CITY	RESPONSIBLE AGENCY	DESCRIPTION	LENGTH (MILES)	FUNDING PROGRAM	DIVISION(S)	MPOs/RPOs	PROJECT ID	STI CATEGORY FUNDED	FUNDING SOURCE (SEE FUNDING SOURCES TAB FOR MORE INFO)	RIGHT-OF-WAY PROJECTED SCHEDULE	TOTAL REMAINING FUNDS NEEDED FOR RIGHT-OF-WAY	UTILITIES PROJECTED SCHEDULE	TOTAL REMAINING FUNDS NEEDED FOR UTILITIES	CONSTRUCTION PROJECTED SCHEDULE	TOTAL REMAINING FUNDS NEEDED FOR CONSTRUCTION	PROJECTED SCHEDULE FOR OTHER ACTIVITIES	TOTAL REMAINING FUNDS FOR OTHER ACTIVITIES	TOTAL REMAINING FUNDS NEEDED	COMMENT
GUILFORD	GREENSBORO TRANSIT AUTHORITY	GREENSBORO TRANSIT AUTHORITY	OPERATING- FIXED ROUTE	Public Transportatio (Transit)	n Miscellaneous/Other	7	Greensboro Urban Area MPO	TO-4971	Public Transit	5307, L, SMAP							2022	\$54,460,000	\$54,460,000	FUNDS AUTHORIZED IN PROGRESS
ORANGE	CHAPEL HILL TRANSIT	CHAPEL HILL TRANSIT	OPERATING ASSISTANCE	Public Transportatio (Transit)	n Miscellaneous/Other	7	Durham-Chapel Hill-Carrboro MPO	TO-5133	Public Transit	SMAP							2020	\$14,280,000	\$14,280,000	FUNDS AUTHORIZED IN PROGRESS
ALAMANCE	PIEDMONT AUTHORITY FOR REGIONAL TRANS.	REGIONAL TRANS.	OPERATING	Public Transportatio (Transit)	n Miscellaneous/Other	7	Burlington-Graham MPO	TO-5134	Public Transit	5307, L							2023	\$5,500,000	\$5,500,000	FUNDS AUTHORIZED IN PROGRESS
GUILFORD	PIEDMONT AUTHORITY FOR REGIONAL TRANS.	REGIONAL TRANS.	OPERATING ASSISTANCE	Public Transportatio (Transit)	n Miscellaneous/Other	7	High Point Urban Area MPO	TO-5134C	Public Transit	5307, L							2023	\$9,600,000	\$9,600,000	
ALAMANCE, GUILFORD	PIEDMONT AUTHORITY FOR REGIONAL TRANS.	PIEDMONT AUTHORITY FOR REGIONAL TRANS.	OPERATING ASSISTANCE	Public Transportatio (Transit)	n Miscellaneous/Other	7	Burlington-Graham MPO	TO-5136	Public Transit	SMAP							2020	\$3,268,000	\$3,268,000	FUNDS AUTHORIZED IN PROGRESS
ORANGE	DURHAM	DURHAM	5307 OPERATING FUNDS NC 2019-060-01-P11	Public Transportatio (Transit)	n Miscellaneous/Other	7	Durham-Chapel Hill-Carrboro MPO	TO-5206	Public Transit	5307							2020	\$311,000	\$311,000	MODIFYING THE FEDERAL FUNDS RECEIVED FROM FTA ADMINISTERED BY PTD BASED ON SFY21 GRANTS
	PIEDMONT AUTHORITY FOR REGIONAL TRANS.	PIEDMONT AUTHORITY FOR REGIONAL TRANS.	OPERATING- FIXED ROUTE	Public Transportatio (Transit)	n Miscellaneous/Other	7	Greensboro Urban Area MPO	TO-5209	Public Transit	5307, L, SMAP							2022	\$11,580,000	\$11,580,000	AMEND STIP TO-5209 WITH UPDATED FY 20 SECTION 5307 FUNDS ALLOCATED TO PART WITH NEW FEDERAL APPROPRIATIONS FOR ELIGIBLE OPERATING SUBSIDY
ALAMANCE	ALAMANACE COUNTY TRANSPORTATION		OPERATING FOR ALAMANCE COUNTY TRANSPORTATION IN THE BURLINGTON URBAN AREA - THROUGH NCDOT	(Transit)	n Miscellaneous/Other	7	Burlington-Graham MPO	TO-5214	Public Transit	5307, L							2023	\$9,070,000	\$9,070,000	FUNDS AUTHORIZED IN PROGRESS
GUILFORD	GUILFORD COUNTY TRANSPORTATION	GUILFORD COUNTY TRANSPORTATION	OPERATING FUNDING FOR GUILFORD COUNTY THROUGH HIGH-POINT MPO	H Public Transportatio (Transit)	n Miscellaneous/Other	7	High Point Urban Area MPO	TO-5216	Public Transit	5307, L							2020	\$1,330,000	\$1,330,000	FUNDS AUTHORIZED IN PROGRESS
ORANGE	BURLINGTON -GRAHAM	BURLINGTON - GRAHAM	5307 OPERATING FUNDS NC-2019-060-01-P10	Public Transportatio (Transit)	n Miscellaneous/Other	7	Burlington-Graham MPO	TO-5220	Public Transit	5307							2020	\$282,000	\$282,000	MODIFYING THE FEDERAL FUNDS RECEIVED FROM FTA ADMINISTERED BY PTD BASED ON SFY 2020 GRANTS
GUILFORD	GUILFORD COUNTY TRANSPORTATION	GUILFORD COUNTY TRANSPORTATION	OPERATING- RURAL TRANSIT	Public Transportatio (Transit)	n Miscellaneous/Other	7	Greensboro Urban Area MPO	TO-5221	Public Transit	5307, L							2022	\$490,000	\$490,000	REDUCING FUNDS IN FY 20, FY 21, FY 22, FY 23 AT THE REQUEST OF GREENSBRO MPO
GUILFORD	GREENSBORO TRANSIT AUTHORITY	TRANSIT AUTHURITY	SECTION 5310 OPERATING	Public Transportatio (Transit)	n Miscellaneous/Other	7	Greensboro Urban Area MPO	TO-6139	Public Transit	5310, L							2022	\$384,000	\$384,000	REDUCING FUNDS IN FY 20, FY 21, FY 22, FY 23 AT THE REQUEST OF GREENSBRO MPO
GUILFORD	BURLINGTON/GIBSONVILLE FIXED ROUTE SYSTEM	BURLINGTON/GIBSO NVILLE FIXED ROUTE SYSTEM		Public Transportatio (Transit)	n Miscellaneous/Other	7	Burlington-Graham MPO	TO-6151	Public Transit	5307, L							2020	\$2,016,000	\$2,016,000	MOVE ELINDING EDOM DDE VOUS VEADS TO
ALAMANCE	LINK TRANSIT	LINK TRANSIT	OPERATING ASSISTANCE TO MAINTAIN CURRENT LEVEL OF SERVICE IN ADDITION TO SERVICE EXPANSION FOR WEEKEND SERVICE.	Public Transportatio (Transit)	n Miscellaneous/Other	7	Burlington-Graham MPO	TO-6170	Public Transit	5307, L							2023	\$9,840,000	\$9,840,000	MOVE FUNDING FROM PREVIOUS YEARS TO FY 2021 AND FY 2022 AT THE REQUEST OF BGMPO.
ALAMANCE	LINK TRANSIT	LINK TRANSIT	ADA SERVICE.	Public Transportatio (Transit) Public	n Miscellaneous/Other	7	Burlington-Graham MPO	TO-6812A	Public Transit	5307, L							2023	\$1,356,000	\$1,356,000	
ORANGE	CHAPEL HILL TRANSIT	CHAPEL HILL TRANSIT AUTHORITY	PREVENTIVE MAINTENANCE	Transportatio (Transit)	n Operations and Maintenance	7	Durham-Chapel Hill-Carrboro MPO	TG-4731B	Public Transit	5307, L							2020	\$5,372,000	\$5,372,000	FUNDS AUTHORIZED IN PROGRESS
GUILFORD	AUTHORITY GREENSBORO TRANSIT		OPERATING-ADA PARATRANSIT SERVICE	Transportatio (Transit)	n Operations and Maintenance	7	Greensboro Urban Area MPO	TG-4957	Public Transit	5307, L							2022	\$5,761,000		FUNDS AUTHORIZED IN PROGRESS
ALAMANCE	BURLINGTON	BURLINGTON	ADA SERVICES	Public Transportatio (Transit)	n Operations and Maintenance	7	Burlington-Graham MPO	TG-6812A	Public Transit	5307, L							2020	\$211,000	\$211,000	ADD PROJECT TG-6812A TO STIP FOR FFY2019. NEW PROJECT DEVELOPED FOR FEDERAL FUNDING AWARD. PROJECT ADDED AT REQUEST OF BGMPO.
FORSYTH, GUILFORD, WATAUGA, WILKES, YADKIN	COACH AMERICA	COACH AMERICA	INTERCITY BUS - GREENSBORO TO BOONE	Public Transportatio (Transit)	n Operations and Maintenance	7, 9, 11		TI-6103	Public Transit	5311, L, S							2020	\$3,520,000	\$3,520,000	FUNDS AUTHORIZED IN PROGRESS
ALAMANCE	ALAMANACE COUNTY TRANSPORTATION	ALAMANACE COUNTY TRANSPORTATION	ADMINISTRATION	Public Transportatio (Transit)	n Operations and Maintenance	7	Burlington-Graham MPO	TK-6103	Public Transit	5311, L, S							2020	\$1,424,000	\$1,424,000	FUNDS AUTHORIZED IN PROGRESS
CASWELL	CASWELL COUNTY	CASWELL COUNTY	ADMINISTRATION	Public Transportatio (Transit)	n Operations and Maintenance	7	Piedmont Triad RPO	TK-6116	Public Transit	5311, L, S							2020	\$448,000	\$448,000	FUNDS AUTHORIZED IN PROGRESS
GUILFORD	GUILFORD COUNTY TRANSPORTATION	GUILFORD COUNTY TRANSPORTATION	ADMINISTRATION	Public Transportatio (Transit)	n Operations and Maintenance	7	Greensboro Urban Area MPO	TK-6132	Public Transit	5311, L, S							2020	\$908,000	\$908,000	FUNDS AUTHORIZED IN PROGRESS
ORANGE	ORANGE PUBLIC TRANSIT	TRANSII	ADMINISTRATION	Public Transportatio (Transit)	n Operations and Maintenance	7	Central Pines RPO	TK-6151	Public Transit	5311, L, S							2020	\$744,000	\$744,000	
ROCKINGHAM	ROCKINGHAM COUNTY COUNCIL ON AGING, INC.	ROCKINGHAM COUNTY COUNCIL ON AGING, INC.	ADMINISTRATION	Public Transportatio (Transit)	n Operations and Maintenance	7	Piedmont Triad RPO	TK-6159	Public Transit	5311, L, S							2020	\$708,000	\$708,000	FUNDS AUTHORIZED IN PROGRESS
GUILFORD	GTA		EXPANDED SUNDAY SERVICE, NEW SERVICE OPERATIONAL FUNDING	Public Transportatio (Transit)	n Operations and Maintenance	7	Greensboro Urban Area MPO	TL-0012	Public Transit	CMAQ, L							2021	\$2,705,000	\$2,705,000	
ALAMANCE	LINK TRANSIT	LINK TRANSIT	PREVENTATIVE MAINTENANCE.	Public Transportatio (Transit)	n Operations and Maintenance	7	Burlington-Graham MPO	TM-0046	Public Transit	5307, L							2023	\$3,072,000	\$3,072,000	
	ALAMANCE COUNTY TRANSPORTATION AUTHORITY	ALAMANCE COUNTY TRANSPORTATION AUTHORITY	ROLLING STOCK-SHOP SERVICE VEHICLE (5307).	Public Transportatio (Transit)	n Operations and Maintenance	7	Burlington-Graham MPO	TM-0051	Public Transit	5307, L							2024	\$865,000	\$865,000	

			BASIC PROJECT INFORMATION	1										FISC	AL YEAR PROJECT PH	ASE SCHEDULED TO S	TART				
COUNTY(S)	ROUTE/CITY	RESPONSIBLE AGENCY	DESCRIPTION	LENGTH (MILES)	MODE	FUNDING PROGRAM	DIVISION(S)	MPOs/RPOs	PROJECT ID	STI CATEGORY FUNDED	FUNDING SOURCE (SEE FUNDING SOURCES TAB FOR MORE INFO)	RIGHT-OF-WAY PROJECTED SCHEDULE	TOTAL REMAINING FUNDS NEEDED FOR RIGHT-OF-WAY	UTILITIES PROJECTED SCHEDULE	TOTAL REMAINING FUNDS NEEDED FOR UTILITIES	CONSTRUCTION PROJECTED SCHEDULE	TOTAL REMAINING FUNDS NEEDED FOR CONSTRUCTION	PROJECTED SCHEDULE FOR OTHER ACTIVITIES	TOTAL REMAINING FUNDS FOR OTHER ACTIVITIES	TOTAL REMAINING FUNDS NEEDED	COMMENT
DURHAM, ORANGE	GODURHAM	GODURHAM	OPERATING ASSISTANCE - NEW FREEDOM - URBAN		Public Transportation (Transit)	Operations and Maintenance	5, 7	Durham-Chapel Hill-Carrboro MPO	TN-5102	Public Transit	5317, L							2020	\$504,000	\$504,000 I	FUNDS AUTHORIZED IN PROGRESS
GUILFORD	GREENSBORO TRANSIT AUTHORITY	GREENSBORO TRANSIT AUTHORITY	, SECTION 5310 PROGRAM ADMINISTRATION		Public Transportation (Transit)	Operations and Maintenance	7	Greensboro Urban Area MPO	TQ-7000	Public Transit	5310							2022	\$166,000	\$166,000	
GUILFORD	GTA	GTA	TRANSIT SAFETY INNOVATIONS		Public Transportation (Transit)	Operations and Maintenance	7	Greensboro Urban Area MPO	TT-5207		5312, L							2020	\$86,000	\$86 000	FUNDING ADDED TO FY20, FY21, FY22 AT THE REQUEST OF GREENSBORO MPO
DURHAM, ORANGE	GOTRIANGLE	GOTRIANGLE	PLANNING ASSISTANCE		Public Transportation (Transit)	Planning	5, 7	Durham-Chapel Hill-Carrboro MPO	TP-4732A	Public Transit	5307, L, S							2020	\$2,952,000	\$2,952,000 I	FUNDS AUTHORIZED IN PROGRESS
GUILFORD	GREENSBORO TRANSIT AUTHORITY	GREENSBORO TRANSIT AUTHORITY	PLANNING ASSISTANCE-5303		Public Transportation (Transit)	Planning	7	Greensboro Urban Area MPO	TP-5101	Public Transit	5303, L, SMAP							2021	\$1,458,000	\$1,458,000	FUNDS AUTHORIZED IN PROGRESS
ALAMANCE	BURLINGTON	BURLINGTON	PLANNING FOR FIXED ROUTE SERVICE EXPANSION		Public Transportation (Transit)	Planning	7	Burlington-Graham MPO	TP-5161	Public Transit	5307, L							2020	\$5,000	\$5,000	ADD PROJECT TP-5161 TO STIP FOR FFY2019. NEW PROJECT DEVELOPED FOR FEDERAL FUNDING AWARD. PROJECT ADDED AT REQUEST OF BGMPO.
ALAMANCE	BURLINGTON	BURLINGTON	PLANNING FOR PLANNING FACILITY FEASIBILITY STUDY		Public Transportation (Transit)	Planning	7	Burlington-Graham MPO	TP-5162	Public Transit	5307, L							2020	\$95,000	\$95,000	ADD PROJECT TP-5162 TO STIP FOR FFY2019. NEW PROJECT DEVELOPED FOR FEDERAL FUNDING AWARD. PROJECT ADDED AT REQUEST OF BGMPO.
GUILFORD	GTA	GTA	THE CITY OF GREENSBORO WILL RECEIVE FUNDING TO PREPARE A TECHNICAL PLAN TO ESTABLISH WHAT WILL BE REQUIRED TO PROVIDE FREE BROADBAND INTERNET ACCESS IN LOW - INCOME AREAS USING TRANSIT, TRANSPORTATION AND OTHER PUBLIC INFRASTRUCTURE	i.	Public Transportation (Transit)	Planning	7	Greensboro Urban Area MPO	TU-0002	Public Transit	5305, L							2021	\$260,000	\$260,000	
ALAMANCE	ALAMANCE COUNTY TRANSPORTATION AUTHORITY	ALAMANCE COUNTY TRANSPORTATION AUTHORITY	ACTA PLANNING AND FEASIBILITY STUDY (5307).		Public Transportation (Transit)	Planning	7	Burlington-Graham MPO	TU-0017	Public Transit	5307, L							2024	\$150,000	\$150,000	
ORANGE	CHAPEL HILL TRANSIT	CHAPEL HILL TRANSIT	T ALTERNATIVE ANALYSIS - ENVIRONMENTAL ASSESSMENT DESIGN, AND ENGINEERING	-,	Public Transportation (Transit)	Planning	7	Durham-Chapel Hill-Carrboro MPO	U-5119A	Public Transit	FED, L							2020	\$200,000	\$200,000 I	FUNDS AUTHORIZED IN PROGRESS
ALAMANCE	PIEDMONT AUTHORITY FOR REGIONAL TRANSPORTATION	PIEDMONT AUTHORITY FOR REGIONAL TRANSPORTATION	ROUTINE CAPITAL/PREVENTATIVE, MAINTENANCE/PASSENGER AMENITITES/MOBILITY MANAGEMENT		Public Transportation (Transit)	Routine Capital and Preventive Maintenance	7	Burlington-Graham MPO	TG-0012	Public Transit	5307, L							2023	\$875,000	\$875,000	
ORANGE	CHAPEL HILL TRANSIT	CHAPEL HILL TRANSIT	ROUTINE CAPITAL - BUS STOP SHELTERS, BENCHES, SHOP T EQUIPMENT, SPARE PARTS, ENGINES, FAREBOX, SERVICE VEHICLES, ETC		Public Transportation (Transit)	Routine Capital and Preventive Maintenance	7	Durham-Chapel Hill-Carrboro MPO	TG-4732A	Public Transit	5307, S							2020	\$1,080,000	\$1,080,000	FUNDS AUTHORIZED IN PROGRESS
ORANGE	CHAPEL HILL TRANSIT	CHAPEL HILL TRANSIT	T ROUTINE CAPITAL - SERVICE VEHICLE		Public Transportation (Transit)	Routine Capital and Preventive Maintenance	7	Durham-Chapel Hill-Carrboro MPO	TG-4732B	Public Transit	5307, L							2023	\$196,000	\$196,000	FUNDS AUTHORIZED IN PROGRESS
GUILFORD	GREENSBORO TRANSIT AGENCY	GREENSBORO TRANSIT AGENCY	PREVENTIVE MAINTENANCE		Public Transportation (Transit)	Routine Capital and Preventive Maintenance	7	Greensboro Urban Area MPO	TG-4759	Public Transit	5307, L							2022	\$27,153,000	\$27,153,000	
GUILFORD, DAVIDSON, RANDOLPH	SYSTEM / HI-TRAN HIGH POINT TRANSIT	SYSTEM / HI-TRAN HIGH POINT TRANSIT	ROUTINE CAPITAL - BUS STOP SHELTERS, BENCHES, SHOP EQUIPMENT, SPARE PARTS, ENGINES, FAREBOX, SERVICE VEHICLES, ETC (\$40K CAPITAL COST OF CONTRACTING)		Public Transportation (Transit)	Routine Capital and Preventive Maintenance	7, 8, 9	High Point Urban Area MPO	TG-4814	Public Transit	5307, L							2020	\$916,000	\$916,000	FUNDS AUTHORIZED IN PROGRESS
WAKE, DURHAM, ORANGE	GOTRIANGLE	GOTRIANGLE	ROUTINE CAPITAL - BUS STOP SHELTERS, BENCHES, SHOP EQUIPMENT, SPARE PARTS, ENGINES, FAREBOX, SERVICE VEHICLES, ETC INCLUDES ADA, PM AND SERVICE VEHICLE:	s	Public Transportation (Transit)	Routine Capital and Preventive Maintenance	5, 7	Capital Area MPO, Durham-Chapel Hill-Carrboro MPO	TG-4821B	Public Transit	5307, L							2020	\$7,876,000	\$7,876,000	FUNDS AUTHORIZED IN PROGRESS
GUILFORD	AUTHORITY GREENSBORO TRANSIT	AUTHORITY GREENSBORO TRANSIT	ROUTINE CAPITAL		Public Transportation (Transit)	Routine Capital and Preventive Maintenance	7	Greensboro Urban Area MPO	TG-5105	Public Transit	5307, 5339, L							2022	\$1,967,000	\$1,967,000	FUNDS AUTHORIZED IN PROGRESS
ALAMANCE	REGIONAL TRANS. PIEDMONT AUTHORITY FOR	REGIONAL TRANS. PIEDMONT AUTHORITY FOR	ROUTINE CAPITAL, PASSENGER AMENITIES, PARTS, EQUIPMENT, PREVENTIVE MAINTENANCE, AND CAPITAL COST OF CONTRACTING.		Public Transportation (Transit)	Routine Capital and Preventive Maintenance	7	Burlington-Graham MPO	TG-6137B	Public Transit	5307, L							2020	\$750,000	\$750,000	
GUILFORD	PIEDMONT AUTHORITY FOR PIEDMONT AUTHORITY FOR	PIEDMONT AUTHORITY FOR PIEDMONT AUTHORITY FOR	ROUTINE CAPITAL, PREVENTIVE MAINTENANCE, SECURIT AND PESSENGER AMENITIES.	Y	Public Transportation (Transit)	Routine Capital and Preventive Maintenance	7	High Point Urban Area MPO	TG-6173B	Public Transit	5307, L							2023	\$858,000	\$858,000	
GUILFORD	PIEDMONT AUTHORITY FOR REGIONAL TRANS.	PIEDMONT AUTHORITY FOR REGIONAL TRANS.	ROUTINE CAPITAL		Public Transportation (Transit)	Routine Capital and Preventive Maintenance	7	Greensboro Urban Area MPO	TG-6185	Public Transit	5307, L							2022	\$1,222,000	\$1,222,000	FUNDS AUTHORIZED IN PROGRESS
MECKLENBURG, ALAMANCE, CABARRUS, CUMBERLAND, DAVIDSON, GUILFORD, HARNETT, HOKE, IREDELL, ORANGE, UNION	STATEWIDE	NCDOT	URBANIZED FORMULA PROGRAM FUNDS MANAGED BY NCDOT FOR ORANGE, ALAMANCE, DAVIDSON, GUILFORD, CABARRUS, IREDELL, HOKE, CUMBERLAND, HARNETT, UNION, MECKLENBURG TRANSPORTATION SYSTEMS – CAPITAL PROGRAM	,	Public Transportation (Transit)	Routine Capital and Preventive Maintenance	6, 7, 8, 9, 10,	Charlotte Regional TPO, Cabarrus- Rowan MPO, Burlington-Graham MPO, Fayetteville Area MPO, High Point Urban Area MPO, Winston- Salem Urban Area MPO	TG-6187	Public Transit	5307, L							2020	\$2,438,000	\$2,438,000	
ALAMANCE	ALAMANACE COUNTY TRANSPORTATION	ALAMANACE COUNT' TRANSPORTATION	Y FUNDING FOR PREVENTIVE MAINTENANCE.		Public Transportation (Transit)	Routine Capital and Preventive Maintenance	7	Burlington-Graham MPO	TG-6811B	Public Transit	5307, FED, L							2024	\$250,000	\$250,000	
ORANGE	ORANGE PUBLIC TRANSIT	ORANGE PUBLIC TRANSIT	PURCHASE TWO (2) LIGHT TRANSIT VEHICLES		Public Transportation (Transit)	STI (Prioritization)	7	Central Pines RPO, Durham-Chapel Hill-Carrboro MPO	TA-6721	Division 7	L, T							2022	\$109,000	\$109,000	

			BASIC PROJECT INFORMATION	N		_				T			FIS	CAL YEAR PROJECT PH	ASE SCHEDULED TO	START		1		
COUNTY(S)	ROUTE/CITY	RESPONSIBLE AGENCY	DESCRIPTION	LENGTH MODE	FUNDING PROGRAM	DIVISION(S)	MPOs/RPOs	PROJECT ID	STI CATEGORY FUNDED	FUNDING SOURCE (SEE FUNDING SOURCES TAB FOR MORE INFO)	RIGHT-OF-WAY PROJECTED SCHEDULE	TOTAL REMAINING FUNDS NEEDED FOR RIGHT-OF-WAY	UTILITIES PROJECTED SCHEDULE	TOTAL REMAINING FUNDS NEEDED FOR UTILITIES	CONSTRUCTION PROJECTED SCHEDULE	TOTAL REMAINING FUNDS NEEDED FOR CONSTRUCTION	PROJECTED SCHEDULE FOR OTHER ACTIVITIES	TOTAL REMAINING FUNDS FOR OTHER ACTIVITIES	TOTAL REMAINING FUNDS NEEDED	COMMENT
	PIEDMONT AUTHORITY FOR REGIONAL TRANSPORTATION	PIEDMONT AUTHORITY FOR REGIONAL TRANSPORTATION	PURCHASE VEHICLES FOR VANPOOL FLEET EXPANSION.	Public Transportati (Transit)	on STI (Prioritization)	7, 8, 9	Winston-Salem Urban Area MPO, Greensboro Urban Area MPO, High Point Urban Area MPO	TA-6722	Division 7, 8, 9	L, T					2021	\$100,000			\$100,000	
ORANGE	GO TRIANGLE	GO TRIANGLE	UNC HOSPITALS AREA IN CHAPEL HILL. CONSTRUCT NEIGHBORHOOD TRANSIT CENTER TRANSFER STATION. 400; 405; 420; 800; 805; CRX; FCX	Public Transportati (Transit)		7	Durham-Chapel Hill-Carrboro MPO	TD-5284	Region D	5307, L, T					2024	\$360,000			\$360,000	
GUILFORD, DAVIDSON, ROWAN, ALAMANCE, CABARRUS, ORANGE, WAKE, DURHAM, MECKLENBURG, RANDOLPH	PIEDMONT CORRIDOR	NCDOT	TRAIN 74 / 75 OPERATIONS BETWEEN CHARLOTTE AND RALEIGH, EQUIPMENT AND CAPITAL YARD MAINTENANG FACILITY.	CE Rail	Other	5, 7, 8, 9, 10	Cabarrus-Rowan MPO, High Point Urban Area MPO, Durham-Chapel Hill-Carrboro MPO, Burlington- Graham MPO, Greensboro Urban Area MPO, Capital Area MPO, Charlotte Regional TPO	P-2918	Exempt	CMAQ, S							2021	\$26,618,000	\$26,618,000	"S" FUNDING REFLECTS STATE RAIL FUNDS
GUILFORD, DAVIDSON, ROWAN, ALAMANCE, CABARRUS, ORANGE, WAKE, DURHAM, MECKLENBURG, RANDOLPH	PIEDMONT CORRIDOR	NCDOT	EQUIPMENT REBUILD - 2 F59PHI LOCOMOTIVES	Rail	Other	5, 7, 8, 9, 10	Cabarrus-Rowan MPO, High Point Urban Area MPO, Durham-Chapel Hill-Carrboro MPO, Burlington- Graham MPO, Greensboro Urban Area MPO, Capital Area MPO, Charlotte Regional TPO	P-2918A												IN PROGRESS
GUILFORD, DAVIDSON, ROWAN, ALAMANCE, CABARRUS, ORANGE, WAKE, DURHAM, MECKLENBURG, RANDOLPH	PIEDMONT CORRIDOR	NCDOT	PURCHASE 2 USED LOCOMOTIVES	Rail	Other	5, 7, 8, 9, 10	Cabarrus-Rowan MPO, High Point Urban Area MPO, Durham-Chapel Hill-Carrboro MPO, Burlington- Graham MPO, Grensboro Urban Area MPO, Capital Area MPO, Charlotte Regional TPO	P-2918B												COMPLETE
GUILFORD, DAVIDSON, ROWAN, ALAMANCE, CABARRUS, ORANGE, WAKE, DURHAM, MECKLENBURG, RANDOLPH	PIEDMONT CORRIDOR	NCDOT	EQUIPMENT REHABILITATION - 3 LOCOMOTIVES	Rail	Other	5, 7, 8, 9, 10	Cabarrus-Rowan MPO, High Point Urban Area MPO, Durham-Chapel Hill-Carrboro MPO, Burlington- Graham MPO, Grensboro Urban Area MPO, Capital Area MPO, Charlotte Regional TPO	P-2918C												IN PROGRESS
GUILFORD, DAVIDSON, ROWAN, ALAMANCE, CABARRUS, ORANGE, WAKE, DURHAM, MECKLENBURG, RANDOLPH	PIEDMONT CORRIDOR	NCDOT	EQUIPMENT REHABILITATION - 3 PASSENGER CARS	Rail	Other	5, 7, 8, 9, 10	Cabarrus-Rowan MPO, High Point Urban Area MPO, Durham-Chapel Hill-Carrboro MPO, Burlington- Graham MPO, Greensboro Urban Area MPO, Capital Area MPO, Charlotte Regional TPO	P-2918D												COMPLETE
GUILFORD, DAVIDSON, ROWAN, ALAMANCE, CABARRUS, ORANGE, WAKE, DURHAM, MECKLENBURG, RANDOLPH	PIEDMONT CORRIDOR	NCDOT	PASSENGER TRAIN SECURITY SYSTEM, CCTV DATA NETWORK AND GENERATORS	Rail	Other	5, 7, 8, 9, 10	Cabarrus-Rowan MPO, High Point Urban Area MPO, Durham-Chapel Hill-Carrboro MPO, Burlington- Graham MPO, Greensboro Urban Area MPO, Capital Area MPO, Charlotte Regional TPO	P-2918E												IN PROGRESS
GUILFORD, DAVIDSON, ROWAN, ALAMANCE, CABARRUS, ORANGE, WAKE, DURHAM, MECKLENBURG, RANDOLPH	PIEDMONT CORRIDOR	NCDOT	PURCHASE 4 USED PASSENGER CARS AND REHABILITATE 7 PASSENGER CARS	E Rail	Other	5, 7, 8, 9, 10	Cabarrus-Rowan MPO, High Point Urban Area MPO, Durham-Chapel Hill-Carrboro MPO, Burlington- Graham MPO, Greensboro Urban Area MPO, Capital Area MPO, Charlotte Regional TPO	P-2918G												IN PROGRESS
GUILFORD, DAVIDSON, ROWAN, ALAMANCE, CABARRUS, ORANGE, WAKE, DURHAM, MECKLENBURG, RANDOLPH	PIEDMONT CORRIDOR	NCDOT	EQUIP 9 STATIONS AND PLATFORMS WITH ADA/FRA PID	DS Rail	Other	5, 7, 8, 9, 10	Cabarrus-Rowan MPO, High Point Urban Area MPO, Durham-Chapel Hill-Carrboro MPO, Burlington- Graham MPO, Grensboro Urban Area MPO, Capital Area MPO, Charlotte Regional TPO	P-2918I												IN PROGRESS
ALAMANCE	PIEDMONT CORRIDOR	PIEDMONT CORRIDOR	GRAHAM TO HAW RIVER. SIDING AND CURVE REALIGNMENT.	Rail	Pre-STI (Historic)	7	Burlington-Graham MPO	P-5205	Pre-STI (Transition)											COMPLETED
ALAMANCE, CASWELL, GUILFORD, ORANGE, ROCKINGHAM	VARIOUS	NCDOT	TRAFFIC SEPARATION STUDY IMPLEMENTATION AND CLOSURES IN DIVISION 7.	Rail	Rail-Highway Grade Crossing Closure	7	Piedmont Triad RPO, Burlington- Graham MPO, Durham-Chapel Hill- Carrboro MPO, Greensboro Urban Area MPO, High Point Urban Area MPO, Central Pines RPO	RC-2007	Division 7											PROGRAMMED FOR PRELIMINARY ENGINEERING ONLY. INDIVIDUAL PROJECTS AND FUNDING TO BE REQUESTED IN THE FUTURE AS NEEDED.

			BASIC PROJECT INFORMATION	N										FIS	CAL YEAR PROJECT PHA	ASE SCHEDULED TO S	TART			
COUNTY(S)	ROUTE/CITY	RESPONSIBLE AGENCY	DESCRIPTION	LENGTH (MILES)	MODE	FUNDING PROGRAM	DIVISION(S)	MPOs/RPOs	PROJECT ID	STI CATEGORY FUNDED	FUNDING SOURCE (SEE FUNDING SOURCES TAB FOR MORE INFO)	RIGHT-OF-WAY PROJECTED SCHEDULE	TOTAL REMAINING FUNDS NEEDED FOR RIGHT-OF-WAY	UTILITIES PROJECTED SCHEDULE	TOTAL REMAINING FUNDS NEEDED FOR UTILITIES	CONSTRUCTION PROJECTED SCHEDULE	TOTAL REMAINING FUNDS NEEDED FOR CONSTRUCTION	SCHEDULE FOR FUND	REMAINING S FOR OTHER CTIVITIES	
GUILFORD	LOWDERMILK STREET SYKES AVENUE	NCDOT	PINE STREET CROSSING CLOSURE (722957L) AND LOWDERMILK STREET / SYKES AVENUE (722958T) REALIGNMENT IN GREENSBORO.		Rail	Rail-Highway Grade Crossing Closure	7	Greensboro Urban Area MPO	Y-4807B	Division 7	RR					2024	\$5,000,000		\$5,000,	000
ALAMANCE, CASWELL, GUILFORD, ORANGE, ROCKINGHAM	VARIOUS	NCDOT	HIGHWAY-RAIL GRADE CROSSING SAFETY IMPROVEMENTS IN DIVISION 7.		Rail	Rail-Highway Grade Crossing Improvement	7	Piedmont Triad RPO, Burlington- Graham MPO, Durham-Chapel Hill- Carrboro MPO, Greensboro Urban Area MPO, High Point Urban Area MPO, Central Pines RPO	RX-2007	Division 7										
GUILFORD	SR 2748 (SPRINGWOOD AVENUE)	GIBSONVILLE	NORFOLK SOUTHERN RAILROAD CROSSING 722990L IN GIBSONVILLE. INSTALL ACTIVE WARNING DEVICES.		Rail	Rail-Highway Grade Crossing Improvement	7	Burlington-Graham MPO	RX-2007A	Division 7	RR					2023	\$500,000		\$500,	000 UNDER CONSTRUCTION
ORANGE	SR 1120 (MOUNT WILLING ROAD)	NCDOT	NORFOLK SOUTHERN RAILROAD CROSSING 735145T NEAR EFLAND. INSTALL ACTIVE WARNING DEVICES.		Rail	Rail-Highway Grade Crossing Improvement	7	Durham-Chapel Hill-Carrboro MPO	RX-2007B	Division 7	RR					2024	\$800,000		\$800,	000
GUILFORD	SR 2531 (HILLCROFT ROAD)	GREENSBORO	NORFOLK SOUTHERN RAILROAD CROSSING 722545Y NEAR GREENSBORO. INSTALL ACTIVE WARNING DEVICES	S.	Rail	Rail-Highway Grade Crossing Improvement	7	Greensboro Urban Area MPO	RX-2007C	Division 7	RR					2024	\$800,000		\$800,	000
ALAMANCE, CASWELL, GUILFORD, ORANGE, ROCKINGHAM	VARIOUS	NCDOT	HIGHWAY-RAIL GRADE CROSSING SAFETY IMPROVEMENTS IN DIVISION 7.		Rail	Rail-Highway Grade Crossing Improvement	7	Piedmont Triad RPO, Burlington- Graham MPO, Durham-Chapel Hill- Carrboro MPO, Greensboro Urban Area MPO, High Point Urban Area MPO, Central Pines RPO	RX-2407											PROGRAMMED FOR PRELIMINARY ENGINEERING ONLY. INDIVIDUAL PROJECTS AND FUNDING TO BE REQUESTED IN THE FUTURE AS NEEDED.
GUILFORD	NORFOLK SOUTHERN MAINLINE	NSR RR	NORFOLK SOUTHERN "ROUNDHOUSE" PROPERTY. CONSTRUCT PARKING LOT WITH SPACE FOR INTERNATIONAL CONTAINERS, INCLUDING SECURITY FENCE, POLE-MOUNTED LIGHTING, AND PAVED ENTRANCE.		Rail	STI (Prioritization)	7	Greensboro Urban Area MPO	P-5700	Division 7	О, Т					2026	\$1,700,000		\$1,700,	"OTHER" FUNDS REFLECT NORFOLK SOUTHERN CORPORATION PARTICIPATION
ORANGE	NORFOLK SOUTHERN H LINE	NCDOT	MILEPOST 41.7 IN HILLSBOROUGH. CONSTRUCT PLATFORM, PASSENGER RAIL STATION BUILDING, SITE ACCESS, UTILITIES AND PARKING.		Rail	STI (Prioritization)	7	Durham-Chapel Hill-Carrboro MPO	P-5701	Division 7										UNDER CONSTRUCTION. "OTHER" FUNDING REFLECTS PARTICIPATION BY TRIANGLE TRANSIT.
ORANGE	NORFOLK SOUTHERN H LINE	NCDOT	NORFOLK SOUTHERN H LINE, MILEPOST 41.7 IN HILLSBOROUGH. CONSTRUCT PASSENGER RAIL STATION BUILDING, SITE ACCESS, UTILITIES AND PARKING.	N	Rail	STI (Prioritization)	7	Durham-Chapel Hill-Carrboro MPO	P-5701A	Division 7	О, Т					2022	\$6,860,000		\$6,860,	000
ORANGE	NORFOLK SOUTHERN H LINE	NCDOT	NORFOLK SOUTHERN H LINE, MILEPOST 41.7 IN HILLSBOROUGH. CONSTRUCT STATION PLATFORM AND REALIGN CURVE AT MILEPOST 41.4.	,	Rail	STI (Prioritization)	7	Durham-Chapel Hill-Carrboro MPO	P-5701B	Division 7	Т					2023	\$1,000,000		\$1,000,	000
GUILFORD	NORFOLK SOUTHERN H LINE	NCDOT	CONSTRUCT GRADE SEPARATION AT FRANKLIN BOULEVARD CROSSING (722959A) IN GREENSBORO, AND CLOSE O'FERRELL STREET CROSSING (722961B).	D	Rail	STI (Prioritization)	7	Greensboro Urban Area MPO	P-5709	Region D	О, Т	2022	\$3,484,000	2022	\$1,566,000	2026	\$26,605,000		\$31,655,	"O" FUNDING REFLECTS PARTICIPATION BY NORFOLK SOUTHERN CORPORATION
GUILFORD	NORTH CAROLINA RAILROAD (NCRR) / NORFOLK SOUTHERN	NCDOT	SR 1424 (HILLTOP ROAD) IN GREENSBORO. CONVERT AT- GRADE CROSSING TO GRADE SEPARATION.		Rail	STI (Prioritization)	7	Greensboro Urban Area MPO	P-5713	Statewide Mobility	О, Т	2025	\$3,431,000	2025	\$952,000	2026	\$8,901,000		\$13,284,	000 "O" FUNDING REFLECTS NORFOLK SOUTHERN RAILROAD PARTICIPATION
GUILFORD	NCRR NORFOLK SOUTHERN	NCDOT	POMONA YARD. EXTEND AUXILIARY TRACK AND ADD POWER TURNOUTS.		Rail	STI (Prioritization)	7	Greensboro Urban Area MPO	P-5714	Region D	О, Т					2025	\$3,100,000		\$3,100,	"O" FUNDING REFLECTS CONTRIBUTION BY NORFOLK SOUTHERN CORPORATION
GUILFORD, DAVIDSON, ROWAN, ALAMANCE, CABARRUS, ORANGE, WAKE, DURHAM, MECKLENBURG, RANDOLPH	PIEDMONT CORRIDOR	NCDOT	PURCHASE AND REFURBISH RAIL CARS FOR PIEDMONT SERVICE EXPANSION.		Rail	STI (Prioritization)	5, 7, 8, 9, 10	Cabarrus-Rowan MPO, High Point Urban Area MPO, Durham-Chapel Hill-Carrboro MPO, Burlington- Graham MPO, Greensboro Urban Area MPO, Capital Area MPO, Charlotte Regional TPO	P-5719											"DP" FUNDING REFLECTS FEDERAL-STATE PARTNERSHIP FOR STATE OF GOOD REPAIR GRANT
GUILFORD, WAKE, MECKLENBURG	PIEDMONT CORRIDOR	NCDOT	ACQUIRE AND REBUILD 2 ADDITIONAL LOCOMOTIVES.		Rail	STI (Prioritization)	5, 7, 10	Greensboro Urban Area MPO, Capital Area MPO, Charlotte Regional TPO	P-5719A	Exempt										COMPLETE
GUILFORD, WAKE, MECKLENBURG	PIEDMONT CORRIDOR	NCDOT	ACQUIRE AND REFURBISH 2 COACH AND 1 LOUNGE/BAGGAGE RAIL CARS.		Rail	STI (Prioritization)	5, 7, 10	Greensboro Urban Area MPO, Capital Area MPO, Charlotte Regional TPO	P-5719B	Exempt										IN PROGRESS
DAVIDSON, ALAMANCE, CABARRUS, DURHAM, GUILFORD, MECKLENBURG, ORANGE, ROWAN, WAKE	PIEDMONT CORRIDOR	NCDOT	NEW TRAINS AND MAINTENANCE FACILITY.		Rail	STI (Prioritization)	5, 7, 9, 10	Capital Area MPO, High Point Urban Area MPO, Burlington- Graham MPO, Cabarrus-Rowan MPO, Charlotte Regional TPO, Durham-Chapel Hill-Carrboro MPO, Greensboro Urban Area MPO	P-5719C	Region C, D, E	DP, T					2026	\$212,528,000		\$212,528,	000
GUILFORD	NORFOLK SOUTHERN	JAMESTOWN	JAMESTOWN SIDING IN JAMESTOWN. CONSTRUCT EXTENSION.		Rail	STI (Prioritization)	7	High Point Urban Area MPO	P-5721	Statewide Mobility	О, Т					2026	\$4,070,000		\$4,070,	"O" FUNDING REFLECTS PARTICIPATION BY NORFOLK SOUTHERN CORPORATION
GUILFORD	NORFOLK SOUTHERN MAIN LINE	NCDOT	SR 1584 (YANCEYVILLE STREET) IN GREENSBORO. CONSTRUCT GRADE SEPARATION AND CLOSE CROSSING 722542D.		Rail	STI (Prioritization)	7	Greensboro Urban Area MPO	P-5735	Statewide Mobility	О, Т	FUNDED FOR PRELIMINARY ENGINEERING ONLY	\$3,500,000			FUNDED FOR PRELIMINARY ENGINEERING ONLY	\$12,700,000		\$16,200,	"O" FUNDING REFLECTS PARTICIPATION BY NORFOLK SOUTHERN RAILROAD
GUILFORD	NCRR NORFOLK SOUTHERN H LINE	NCDOT	SOUTH ENGLISH STREET IN GREENSBORO. CONSTRUCT GRADE SEPARATION AND CLOSE CROSSING 722955X.		Rail	STI (Prioritization)	7	Greensboro Urban Area MPO	P-5747	Region D	О, Т	2025	\$2,300,000			2026	\$14,900,000		\$17,200,	"O" FUNDING REFLECTS PARTICIPATION BY NORFOLK SOUTHERN CORPORATION
GUILFORD	NCRR / NORFOLK SOUTHERN MAIN LINE	NCDOT	HOSKINS STREET IN HIGH POINT. CONSTRUCT GRADE SEPARATION AND CLOSE CROSSING 722351T.		Rail	STI (Prioritization)	7	High Point Urban Area MPO	P-5752	Division 7	О, Т	FUNDED FOR PRELIMINARY ENGINEERING ONLY	\$2,900,000			FUNDED FOR PRELIMINARY ENGINEERING ONLY	\$19,000,000		\$21,900,	





Division 8

Hoke Lee Montgomery Moore Randolph

Scotland

Richmond

Chatham

			BASIC PROJECT INFORMATION	N									FISC	AL YEAR PROJECT PHASE SCHEDULED TO	START				
COUNTY(S)	ROUTE/CITY	RESPONSIBLE AGENCY	DESCRIPTION	LENGTH MODE (MILES)	FUNDING PROGRAM	DIVISION(S)	MPOs/RPOs	PROJECT ID	STI CATEGORY FUNDED	FUNDING SOURCE (SEE FUNDING SOURCES TAB FOR MORE INFO)	RIGHT-OF-WAY PROJECTED SCHEDULE	TOTAL REMAINING FUNDS NEEDED FOR RIGHT-OF-WAY	UTILITIES PROJECTED SCHEDULE	TOTAL REMAINING CONSTRUCTION FUNDS NEEDED PROJECTED FOR UTILITIES SCHEDULE	TOTAL REMAINING FUNDS NEEDED FOR CONSTRUCTION	PROJECTED SCHEDULE FOR OTHER ACTIVITIES	TOTAL REMAINING FUNDS FOR OTHER ACTIVITIES	TOTAL REMAINING FUNDS NEEDED	COMMENT
CHATHAM	SILER CITY MUNICIPAL AIRPORT (SCR)	SILER CITY MUNICIPAL AIRPORT (SCR)	ACQUIRE NAVIGATION EASEMENTS IN RUNWAY 4 AND RUNWAY 22 APPROACHES, AND REMOVE OBSTRUCTION IN EASEMENTS.	NS Aviation	STI (Prioritization)	8	Central Pines RPO	AV-5736	Division 8	Т	2024	\$365,000						\$365,000	
RICHMOND	RICHMOND COUNTY AIRPORT (RCZ)	RICHMOND COUNTY AIRPORT (RCZ)	CLEAR OBSTRUCTIONS IN RUNWAY 14 APPROACH.	Aviation	STI (Prioritization)	8	Lumber River RPO	AV-5761	Division 8	T				2026	\$570,000			\$570,000	
LEE	RALEIGH EXECUTIVE SANFORD - LEE COUNTY AIRPORT (TT	RALEIGH EXECUTIVE SANFORD - LEE COUNTY AIRPORT (TT	CONSTRUCT CORPORATE AREA APRON PHASE I.	Aviation	STI (Prioritization)	8	Central Pines RPO	AV-5762	Division 8										UNDER CONSTRUCTION; INCLUDES \$1.5 M IN ECONOMIC DEVELOPMENT FUNDING
RICHMOND	RICHMOND COUNTY AIRPORT (RCZ)	RICHMOND COUNTY AIRPORT (RCZ)	EXTEND RUNWAY 14-32 TO 5500 FEET.	Aviation	STI (Prioritization)	8	Lumber River RPO	AV-5763	Division 8	Т				FUNDED FOR PRELIMINARY ENGINEERING ON	\$5,065,000 LY			\$5,065,000	
CHATHAM	SILER CITY MUNICIPAL AIRPORT (SCR)	SILER CITY MUNICIPAL AIRPORT (SCR)	EXTEND RUNWAY 22 AND PARALLEL TAXIWAY BY 500 FT INCLUDING RELOCATION OF AIRPORT ROAD	Γ, Aviation	STI (Prioritization)	8	Central Pines RPO	AV-5816	Division 8	Т	FUNDED FOR PRELIMINARY ENGINEERING ONLY	\$2,000,000	FUNDED FOR PRELIMINARY ENGINEERING ONLY	FUNDED FOR \$80,000 PRELIMINARY ENGINEERING ON	\$5,700,000 LY			\$7,780,000	
RICHMOND	RICHMOND COUNTY AIRPORT (RCZ)	RICHMOND COUNTY AIRPORT (RCZ)	CONSTRUCT EAST RAMP EXPANSION.	Aviation	STI (Prioritization)	8	Lumber River RPO	AV-5853	Division 8	Т				2025	\$2,000,000			\$2,000,000	
SCOTLAND	LAURINBURG- MAXTON AIRPORT (MEB)	LAURINBURG- MAXTON AIRPORT (MEB)	CONSTRUCT 1500 FT RUNWAY EXTENSION.	Aviation	STI (Prioritization)	8	Lumber River RPO	AV-5854	Division 8	Т				FUNDED FOR PRELIMINARY ENGINEERING ON	\$6,390,000 LY			\$6,390,000	
MOORE	AIRPORT (SOP) MOORE COUNTY	MOORE COUNTY AIRPORT (SOP)	CONSTRUCT HANGAR TAXIWAYS AND INTERNAL AIRFIEL SERVICE ROAD.	.D Aviation	STI (Prioritization)	8	Central Pines RPO	AV-5855	Division 8	Т				2021	\$2,900,000			\$2,900,000	UNDER CONSTRUCTION
RANDOLPH	REGIONAL AIRPORT (HBI) ASHEBORO		CONSTRUCT TAXILANE EXTENSION, EXTEND ACCESS ROAD, AND CONSTRUCT NEW ACCESS ROAD.	Aviation	STI (Prioritization)	8	Piedmont Triad RPO	AV-5858	Division 8	Т				FUNDED FOR PRELIMINARY ENGINEERING ON	\$5,500,000 LY			\$5,500,000	
LEE	RALEIGH EXECUTIVE JETPORT (TTA)	RALEIGH EXECUTIVE JETPORT (TTA)	RUNWAY 21 AND RUNWAY 3 BYPASS TAXIWAY. CONSTRUCT AIRPLANE RUN-UP LANE AT EACH END OF TAXIWAY.	Aviation	STI (Prioritization)	8	Central Pines RPO	AV-5899	Division 8	Т				2024	\$2,600,000			\$2,600,000	
СНАТНАМ	CHATHAM BUSINESS DR	PITTSBORO	SOUTH OF US 64 BUSINESS (EAST STREET) TO 900 FEET SOUTH OF US 64 BUSINESS (EAST STREET) IN PITTSBORO CONSTRUCT SIDEWALK SEGMENT TO CONNECT EXISTING SIDEWALK		Locally Selected	8	Central Pines RPO	BL-0035	Exempt	CMAQ, L	2022	\$10,000		2023	\$160,000	2022	\$40,000	\$210,000	
СНАТНАМ	PITTSBORO ELEMENTARY SCHOOL ROAD	PITTSBORO	FARRELL STREET TO MCCLEHANAN STREET. DESIGN AND CONSTRUCT 0.6 MILE GAP BETWEEN FARRELL STREET AND MCCLENAHAN STREET.	0.11 Bike & Ped	Locally Selected	8	Central Pines RPO	BL-0062	Exempt	CMAQ, L				2024	\$220,000	2023	\$59,000	\$279,000	
CHATHAM	VARIOUS	NCDOT	NORTH SIDE OF GOVERNORS DRIVE TO EXISTING SIDEWALK ON MOUNT CARMEL CHURCH DRIVE. CONSTRUCT SIDEWALK. INTERSECTION OF MORNING DRIVE AND VILLAGE PARK DRIVE, AND INTERSECTION OF US 15 / US 501 AND OLD LYSTRA ROAD. INSTALL PEDESTRIAN SIGNALS AND CROSSWALKS.	F Bike & Ped	Locally Selected	8	Durham-Chapel Hill-Carrboro MPO	BL-0070	Division 8	BGDA, BGDACV, L, S				2023	\$175,000	2023	\$5,000	\$180,000	"S" FUNDING REFLECTS HIGH IMPACT / LOW COST (HILC) FUNDS.
SCOTLAND	SR 1108 (WEST BOULEVARD)	LAURINBURG	SR 1105 (TURNPIKE ROAD) TO SUNSET DRIVE IN LAURINBURG. CONSTRUCT SIDEWALK ON WEST SIDE, AND PROVIDE PEDESTRIAN ACCOMMODATIONS AT US 1 / US 401 / US 501 INTERSECTION AND ACROSS US 74.	1.2 Bike & Ped	Locally Selected	8	Lumber River RPO	EB-5872	Division 8										PROJECT LENGTH REFLECTS PARTS A ONLY- PART B IS NON-STI PROJECT; EB 5872C PROJECT BREAK DELETED WORK TO BE ACCOMPLISHED UNDER EB-5872A.
SCOTLAND	SR 1108 (WEST BOULEVARD)	NCDOT	SR 1105 (TURNPIKE ROAD) TO GLASGOW DRIVE AND EAST OF US 15 / US 401 / US 501 TO SUNSET DRIVE IN LAURINBURG. CONSTRUCT SIDEWALK ON WEST SIDE.	1.27 Bike & Ped	Locally Selected	8	Lumber River RPO	EB-5872A	Division 8	L, TA5T50	2025	\$166,000		2025	\$436,000	2024	\$87,000	\$689,000	
SCOTLAND	SR 1108 (WEST BOULEVARD)	LAURINBURG	GLASGOW DRIVE TO EAST OF US 15 / US 401 / US 501 (MCCOLL ROAD) IN LAURINBURG. PROVIDE PEDESTRIAN ACCOMMODATIONS AT US 15 / US 401 / US 501 INTERSECTION AND ACROSS US 74.	Bike & Ped	Locally Selected	8	Lumber River RPO	EB-5872B	Exempt										
DURHAM, ORANGE, CHATHAM	VARIOUS	NCDOT	DURHAM-CHAPEL HILL-CARRBORO (DCHC) MPO. BICYCL PEDESTRIAN, AND TRANSPORTATION ALTERNATIVES PROGRAM (TAP)–ELIGIBLE PROJECTS.	.E, Bike & Ped	Locally Selected	5, 7, 8	Durham-Chapel Hill-Carrboro MPO	U-4726	Division 5, 7, 8	BGANY, BGDA, L	2021	\$1,909,000		2021	\$11,766,000			\$13,675,000	IN PROGRESS
CUMBERLAND, HARNETT, HOKE, ROBESON	VARIOUS	NCDOT	FAYETTEVILLE URBAN AREA MPO TRANSPORTATION ALTERNATIVES PROGRAM.	Bike & Ped	Locally Selected	6, 8	Fayetteville Area MPO	U-5528	Division 6, 8	TADA				2020	\$21,763,000			\$21,763,000	IN PROGRESS.
DURHAM, ORANGE, CHATHAM	VARIOUS	NCDOT	DURHAM-CHAPEL HILL-CARRBORO METROPOLITAN PLANNING ORGANIZATION (DCHCMPO) TRANSPORTATION ALTERNATIVES DIRECT ATTRIBUTABLI (DA) FUNDS - RESERVED FOR FUTURE PROGRAMMING.	E Bike & Ped	Locally Selected	5, 7, 8	Durham-Chapel Hill-Carrboro MPO	U-6219	Division 5, 7, 8	TADA				2023	\$9,449,000			\$9,449,000	
СНАТНАМ	TOWN LAKE PARK	PITTSBORO	TOWN LAKE PARK INSTALL SIDEWALK.	0.33 Bike & Ped	NCDOT Selected (Other Selection Process)	8	Central Pines RPO	BN-0012	Exempt	CRP550, L	2025	\$31,000		2026	\$455,000	2024	\$146,000	\$632,000	
CHATHAM, MONTGOMERY, MOORE, RANDOLPH, HOKE, LEE, RICHMOND, SCOTLAND	VARIOUS	NCDOT	DIVISION 8 PROGRAM TO UPGRADE INTERSECTIONS TO COMPLY WITH THE AMERICANS WITH DISABILITIES ACT (ADA) USING TRANSPORTATION ALTERNATIVES (TA) FUNDS.		Other	8	Lumber River RPO, Central Pines RPO, Piedmont Triad RPO, High Point Urban Area MPO, Durham- Chapel Hill-Carrboro MPO	BO-2408	Division 8	HF(M), TA, TALT5				2024	\$5,000,000	2024	\$500,000	\$5,500,000	

			BASIC PROJECT INFORMATION										FIS	CAL YEAR PROJECT PHA	ASE SCHEDULED TO	START	_	_		
COUNTY(S)	ROUTE/CITY	RESPONSIBLE AGENCY	DESCRIPTION	LENGTH MODE (MILES)	FUNDING PROGRAM	DIVISION(S)	MPOs/RPOs	PROJECT ID	STI CATEGORY FUNDED	FUNDING SOURCE (SEE FUNDING SOURCES TAB FOR MORE INFO)	RIGHT-OF-WAY PROJECTED SCHEDULE	TOTAL REMAINING FUNDS NEEDED FOR RIGHT-OF-WAY	UTILITIES PROJECTED SCHEDULE	TOTAL REMAINING FUNDS NEEDED FOR UTILITIES	CONSTRUCTION PROJECTED SCHEDULE	TOTAL REMAINING FUNDS NEEDED FOR CONSTRUCTION	PROJECTED SCHEDULE FOR OTHER ACTIVITIES	TOTAL REMAINING FUNDS FOR OTHER ACTIVITIES	TOTAL REMAINING FUNDS NEEDED	COMMENT
LENOIR, WILSON, ROWAN, DAVIDSON, RICHMOND, ROBESON, GRANVILLE, HALIFAX JOHNSTON, VANCE, BEAUFORT, CHATHAM	VARIOUS		CONSTRUCT PEDESTRIAN COUNTDOWN SIGNAL HEADS, CROSSWALKS, AND ACCESSIBLE ROUTES AT SIGNALIZED INTERSECTIONS IN 15 MUNICIPALITIES.	Bike & Ped	Other	2, 4, 5, 6, 8, 9	Lumber River RPO, Upper Coastal Plain RPO, Kerr-Tar RPO, Peanut Belt RPO, Cabarrus-Rowan MPO, Central Pines RPO, Eastern Carolina RPO, High Point Urban Area MPO, Mid-East RPO	BO-2419	Division 2, 4, 5, 6, 8, 9	DP, HSIP, S	2025	\$122,000	2025	\$122,000	2025	\$10,647,000	2024	\$1,409,000	\$12,300,000	WALK NC - CREATING SAFER CROSSINGS. DP FUNDS REPRESENT FEDERAL RAISE GRANT FUNDS. S FUNDS REPRESENT SPOT SAFETY PROGRAM FUNDS.
CHATHAM, MONTGOMERY, MOORE, RANDOLPH, HOKE, LEE, RICHMOND, SCOTLAND	VARIOUS	NCDOT	DIVISION 8 PROGRAM TO UPGRADE INTERSECTIONS TO COMPLY WITH THE AMERICANS WITH DISABILITIES ACT (ADA) USING TRANSPORTATION ALTERNATIVES (TA) FUNDS.	Bike & Ped	Other	8	Lumber River RPO, Central Pines RPO, Piedmont Triad RPO, High Point Urban Area MPO, Durham- Chapel Hill-Carrboro MPO	R-5788	Division 8	S, TA					2020	\$3,600,000			\$3,600,000	UNDER CONSTRUCTION; "S" FUNDS REFLECT STATE HIGHWAY FUNDS
СНАТНАМ	SR 2103 (EAST RALEIGH STREET)	SILER CITY	6TH AVENUE TO US 64 (EAST 11TH STREET) IN SILER CITY. CONSTRUCT SIDEWALK ON SOUTH SIDE.	1.1 Bike & Ped	STI (Prioritization)	8	Central Pines RPO	EB-5734	Division 8	L, TA5T50	2024	\$205,000	2024	\$143,000	2024	\$1,500,000			\$1,848,000	
MOORE	US 1 / US 15 / US 501 (SANDHILLS BOULEVARD)	NCDOT	MAPLE AVENUE IN ABERDEEN. CONSTRUCT MID-BLOCK CROSSWALK, MEDIAN REFUGE ISLAND, AND INSTALL PEDESTRIAN SIGNAL.	0.26 Bike & Ped	STI (Prioritization)	8	Central Pines RPO	EB-5741	Division 8	L, TA50200					2023	\$280,000			\$280,000	
LEE	NC 42 (WICKER STREET)	SANFORD	LEGION DRIVE TO NORTH OF HIGH RIDGE DRIVE AT KIWANIS FAMILY PARK IN SANFORD. CONSTRUCT MULTI-USE PATH.	0.42 Bike & Ped	STI (Prioritization)	8	Central Pines RPO	EB-5742	Division 8	L, TA5T50					2025	\$1,011,000	2022	\$77,000	\$1,088,000	PLANNING / DESIGN / RIGHT OF WAY / CONSTRUCTION BY CITY OF SANFORD - IN PROGRESS
RANDOLPH	SR 1950 (WEST ACADEMY STREET)	RANDLEMAN	SR 1952 (HIGH POINT STREET) TO HILLARY STREET IN RANDLEMAN. CONSTRUCT SIDEWALK ON NORTH SIDE.	1.04 Bike & Ped	STI (Prioritization)	8	Piedmont Triad RPO	EB-5744	Division 8	L, TA5T50					2025	\$800,000			\$800,000	
RANDOLPH	INDUSTRIAL PARK AVENUE	ASHEBORO	RANDOLPH COMMUNITY COLLEGE ENTRANCE TO CONTINUING EDUCATION AND INDUSTRIAL CENTER IN ASHEBORO. CONSTRUCT SIDEWALK ON SOUTH SIDE.	0.26 Bike & Ped	STI (Prioritization)	8	Piedmont Triad RPO	EB-5862	Division 8	L, TA5T50					2022	\$147,000			\$147,000	
LEE	US 1 BUSINESS (CARTHAGE STREET)	SANFORD	NC 42 (WICKER STREET) TO CHATHAM STREET IN SANFORD. REDUCE NUMBER OF LANES AND CONSTRUCT BICYCLE / PEDESTRIAN ACCOMMODATIONS.	0.85 Bike & Ped	STI (Prioritization)	8	Central Pines RPO	EB-5863	Division 8	L, TA5T50	2025	\$150,000			2025	\$1,469,000	2021	\$295,000	\$1,914,000	
MOORE	KNOLL ROAD	SOUTHERN PINES	NC 2 (MIDLAND ROAD) TO SR 1843 (AIRPORT ROAD). CONSTRUCT MULTI-USE PATH ALONG KNOLL ROAD TO CONNECT WITH EXISTING SOUTHERN PINES GREENWAY ON MIDLAND ROAD.	1.44 Bike & Ped	STI (Prioritization)	8	Central Pines RPO	EB-5864	Division 8	L, TA50200					2025	\$1,900,000	2023	\$190,000	\$2,090,000	
SCOTLAND	SR 1107 (ATKINSON STREET)	NCDOT	US 401 BUSINESS (SOUTH MAIN STREET) TO WEST VANCE STREET IN LAURINBURG. CONSTRUCT SIDEWALKS.	0.96 Bike & Ped	STI (Prioritization)	8	Lumber River RPO	EB-5865	Division 8	L, TA5T50	2024	\$100,000	2024	\$90,000	2025	\$930,000	2022	\$76,000	\$1,196,000	
LEE	SR 1107 (FIELDS DRIVE)	SANFORD	SR 1237 (CARTHAGE STREET) TO US 421 BUSINESS (HORNER BOULEVARD) IN SANFORD. CONSTRUCT SIDEWALK.	0.99 Bike & Ped	STI (Prioritization)	8	Central Pines RPO	EB-5867	Division 8	L, TA5T50	2025	\$102,000	2025	\$90,000	2025	\$1,015,000	2024	\$149,000	\$1,356,000	
LEE	WOODLAND STREET	SANFORD	EVERGREEN LANE TO GLOBE STREET IN SANFORD. CONSTRUCT SIDEWALK.	1.25 Bike & Ped	STI (Prioritization)	8	Central Pines RPO	EB-5868	Division 8	L, TA5T50	2025	\$111,000	2025	\$100,000	2025	\$1,105,000	2023	\$116,000	\$1,432,000	
MOORE	SR 1203 (JOHNSON STREET)	ABERDEEN	US 15 / US 501 TO MIKE PLACE IN ABERDEEN. CONSTRUCT SIDEWALKS.	0.39 Bike & Ped	STI (Prioritization)	8	Central Pines RPO	EB-5869	Division 8	L, TA50200	2023	\$30,000			2025	\$300,000			\$330,000	
LEE	SR 1579 (SOUTH MAIN STREET)	BROADWAY	SR 1531 (MANSFIELD DRIVE) TO END OF EXISTING SIDEWALK IN BROADWAY. CONSTRUCT SIDEWALK.	0.29 Bike & Ped	STI (Prioritization)	8	Central Pines RPO	EB-5870	Division 8	L, TALT5					2023	\$86,000			\$86,000	
RANDOLPH	SR 1950 (WEST NAOMI STREET)	RANDLEMAN	WEST ACADEMY STREET TO US 220 BUSINESS (SOUTH MAIN STREET) IN RANDLEMAN. CONSTRUCT SIDEWALK, IMPLEMENT ROAD DIET, AND INSTALL RAISED CROSSWALK AND MEDIAN.	Bike & Ped	STI (Prioritization)	8	Piedmont Triad RPO	EB-5898	Division 8	L, TA5T50	2025	\$25,000			2025	\$258,000			\$283,000	
MONTGOMERY	NC 731 (EAST ALLENTON STREET)	MOUNT GILEAD	EXISTING SIDEWALK ON NC 731 TO STANBECK PARK IN MT. GILEAD. CONSTRUCT SIDEWALK.	0.19 Bike & Ped	STI (Prioritization)	8	Piedmont Triad RPO	EB-5899	Division 8	L, TALT5					2023	\$277,000			\$277,000	
MOORE	SR 2055 (NORTH POPLAR STREET)	ABERDEEN	JOHNSON STREET TO US 1 (SANDHILLS BOULEVARD) IN ABERDEEN. CONSTRUCT SIDEWALK.	0.36 Bike & Ped	STI (Prioritization)	8	Central Pines RPO	EB-6001	Division 8	L, TA50200	2024	\$34,000			2025	\$340,000	2023	\$26,000	\$400,000	COORDINATE WITH U-5815
LEE	SR 1002 (CHARLOTTE AVENUE)	SANFORD	CHATHAM STREET TO SR 1002 (11TH STREET) IN SANFORD. CONSTRUCT SIDEWALKS AND IMPLEMENT ROAD DIET WITH BICYCLE LANES.	0.95 Bike & Ped	STI (Prioritization)	8	Central Pines RPO	EB-6002	Division 8	L, TA5T50					2025	\$1,400,000	2023	\$191,000	\$1,591,000	
LEE	MCIVER STREET	SANFORD	MOORE STREET TO OAKWOOD AVENUE IN SANFORD. CONSTRUCT SIDEWALKS.	0.9 Bike & Ped	STI (Prioritization)	8	Central Pines RPO	EB-6003	Not Funded	L, TA5T50	NOT FUNDED		NOT FUNDED		NOT FUNDED	\$864,000	NOT FUNDED	\$128,000	\$992,000	
RANDOLPH	US 64 / NC 49 (EAST DIXIE DRIVE)	ASHEBORO	EXECUTIVE WAY TO CENTERPOINT PLAZA SHOPPING CENTER IN ASHEBORO. CONSTRUCT SIDEWALK.	0.15 Bike & Ped	STI (Prioritization)	8	Piedmont Triad RPO	EB-6004	Division 8	L, TA5T50	2024	\$340,000	2024	\$90,000	2024	\$2,100,000			\$2,530,000	
MOORE	VARIOUS	ABERDEEN	CONSTRUCT PEDESTRIAN IMPROVEMENTS AT 5 INTERSECTIONS AND ONE MID-BLOCK LOCATION IN THE CENTRAL BUSINESS DISTRICT OF ABERDEEN.	Bike & Ped	STI (Prioritization)	8	Central Pines RPO	EB-6005	Not Funded	L, TA50200	NOT FUNDED		NOT FUNDED		NOT FUNDED	\$184,000	NOT FUNDED	\$29,000	\$213,000	
СНАТНАМ	SR 1107 (WEST 3RD STREET)	SILER CITY	NORTH GARDEN AVENUE TO SR 1108 (NORTH CHATHAM AVENUE) IN SILER CITY. CONSTRUCT SIDEWALK.	0.45 Bike & Ped	STI (Prioritization)	8	Central Pines RPO	EB-6006	Division 8	L, TA5T50	2025	\$220,000	2025	\$160,000	2026	\$2,000,000	2025	\$333,000	\$2,713,000	
СНАТНАМ	SR 2106 (EAST CARDINAL STREET); SOUTH 10TH AVENUE	SILER CITY	SR 2016 (EAST CARDINAL STREET) FROM SR 2223 (MATTHEWS STREET) TO SOUTH 10TH AVENUE, AND SOUTH 10TH AVENUE FROM EAST CARDINAL STREET TO SR 2103 (EAST RALEIGH STREET) IN SILER CITY. CONSTRUCT SIDEWALK.	0.63 Bike & Ped	STI (Prioritization)	8	Central Pines RPO	EB-6007	Not Funded	L, TA5T50	NOT FUNDED	\$70,000	NOT FUNDED		NOT FUNDED	\$920,000	NOT FUNDED	\$127,000	\$1,117,000	
SCOTLAND	US 401 BUSINESS (SOUTH MAIN STREET)	NCDOT	SR 1674 (LAUCHWOOD DRIVE) TO CREPE MYRTLE AVENUE IN LAURINBURG. CONSTRUCT SIDEWALKS.	1 Bike & Ped	STI (Prioritization)	8	Lumber River RPO	EB-6015												
SCOTLAND	US 401 BUSINESS (SOUTH MAIN STREET)	NCDOT	SR 1674 (LAUCHWOOD DRIVE) TO PLAZA ROAD IN LAURINBURG. CONSTRUCT SIDEWALKS	0.52 Bike & Ped	STI (Prioritization)	8	Lumber River RPO	EB-6015A	Division 8	L, TA5T50	2025	\$76,000			2025	\$660,000	2022	\$66,000	\$802,000	
SCOTLAND	US 401 BUSINESS (SOUTH MAIN STREET)	NCDOT	PLAZA ROAD TO CREPE MYRTLE AVENUE IN LAURINBURG. CONSTRUCT SIDEWALKS	. 0.45 Bike & Ped	STI (Prioritization)	8	Lumber River RPO	EB-6015B	Division 8	L, TA5T50	2024	\$52,000			2025	\$460,000	2023	\$55,000	\$567,000	

			BASIC PROJECT INFORMATION	N I		1								FIS	CAL YEAR PROJECT PHA	ASE SCHEDULED TO	START				
COUNTY(S)	ROUTE/CITY	RESPONSIBLE AGENCY	DESCRIPTION	LENGTH (MILES)	MODE	FUNDING PROGRAM	DIVISION(S)	MPOs/RPOs	PROJECT ID	STI CATEGORY FUNDED	FUNDING SOURCE (SEE FUNDING SOURCES TAB FOR MORE INFO)	RIGHT-OF-WAY PROJECTED SCHEDULE	TOTAL REMAINING FUNDS NEEDED FOR RIGHT-OF-WAY	UTILITIES PROJECTED SCHEDULE	TOTAL REMAINING FUNDS NEEDED FOR UTILITIES	CONSTRUCTION PROJECTED SCHEDULE	TOTAL REMAINING FUNDS NEEDED FOR CONSTRUCTION	PROJECTED SCHEDULE FOR OTHER ACTIVITIES	TOTAL REMAINING FUNDS FOR OTHER ACTIVITIES	TOTAL REMAINING FUNDS NEEDED	COMMENT
RICHMOND	SR 1639 (SPRING STREET); SR 1615 (SOUTH MAIN STREE	HAMLET	SPRING STREET FROM SR 1640 (WIREGRASS ROAD) TO NI 177 AND MAIN STREET FROM BRIDGES STREET TO NC 38 IN HAMLET. CONSTRUCT SIDEWALKS.	-	Bike & Ped	STI (Prioritization)	8	Lumber River RPO	EB-6018	Division 8	L, TA5T50	2025	\$72,000	2025	\$55,000	2026	\$720,000	2024	\$28,000	\$875,000	
MONTGOMERY	NC 134 (NORTH MAIN STREET); SR 1005 (SOUTH MAIN ST	TROY	SR 1323 (OKEEWEMEE ROAD) TO BARNHILL STREET IN TROY. CONSTRUCT SIDEWALKS.	2.37	Bike & Ped	Transition	8	Piedmont Triad RPO	EB-5521	Pre-STI (Transition)											UNDER CONSTRUCTION BY TOWN OF TROY
CHATHAM HOKE	SR 1916 (CORINTH ROAD) SR 1203 (TURNPIKE ROAD)	NCDOT NCDOT	REPLACE BRIDGE 180010 OVER SHADDOX CREEK. REPLACE BRIDGE 460008 OVER LUMBER RIVER.	0.25 0.25	Highway	Bridges	8	Central Pines RPO Lumber River RPO	B-4461 B-4967	Highway Fund Division 8											COMPLETE UNDER CONSTRUCTION
RANDOLPH	SR 2481 (LOW BRIDGE ROAD)		REPLACE BRIDGE 750374 OVER SANDY CREEK.	0.25	Highway	Bridges Bridges	8	Piedmont Triad RPO	B-5360	Highway Fund											UNDER CONSTRUCTION - LET WITH B-5546; PRIOR YEARS COST INCLUDES B-5546 CONSTRUCTION
RANDOLPH	SR 2481 (LOW BRIDGE ROAD)	NCDOT	REPLACE BRIDGE 750307 OVER MOUNT PLEASANT CREEK	K. 0.25	Highway	Bridges	8	Piedmont Triad RPO	B-5546	Highway Fund											UNDER CONSTRUCTION - LET WITH B-5360; CONSTRUCTION COST IS INCLUDED IN THAT PROJECT
RANDOLPH	SR 2621 (FOUSHEE ROAD)	NCDOT	REPLACE BRIDGE 750170 OVER REED CREEK.	0.25	Highway	Bridges	8	Piedmont Triad RPO	B-5739	Division 8											UNDER CONSTRUCTION
RANDOLPH	SR 1406 (ROCKFISH ROAD)	NCDOT NCDOT	REPLACE BRIDGE 460057 OVER PUPPY CREEK. REPLACE BRIDGE 750129 OVER BRANCH OF SANDY	0.25		Bridges	8	Fayetteville Area MPO	B-5755	Division 8											UNDER CONSTRUCTION
KANDOLPH	SR 2407 (STARMOUNT ROAD)		CREEK. REPLACE BRIDGE 520069 AND BRIDGE 520070 OVER		Highway	Bridges		Piedmont Triad RPO	B-5763	Division 8											UNDER CONSTRUCTION
LEE	SR 1400 (CUMNOCK ROAD)	NCDOT	NORFOLK SOUTHERN RAILROAD.	0.25	Highway	Bridges	8	Central Pines RPO	B-5976	Division 8	BGOFF	2030	\$600,000			2031	\$6,200,000			\$6,800,000	DROJECT WILL BE COMPLETED LINDER THE
MOORE	NC 22	NCDOT	REPLACE BRIDGE 620062 OVER NICKS CREEK IN CARTHAGE.	0.25	Highway	Bridges	8	Central Pines RPO	BR-0035	Region E	NHPB					2022	\$4,100,000			\$4,100,000	PROJECT WILL BE COMPLETED UNDER THE STATE BRIDGE PROGRAM. PROJECT TO NO LONGER UTILIZE BUILD NC BONDS. UNDER CONSTRUCTION
CHATHAM, LEE	SR 1007 (PLANK ROAD)	NCDOT	REPLACE BRIDGE 180169 OVER DEEP RIVER.	0.25	Highway	Bridges	8	Central Pines RPO	HB-0034	Division 8	BGOFF	2030	\$325,000	2031	\$325,000	2032	\$6,500,000			\$7,150,000	CONSTRUCTION
RANDOLPH	VARIOUS	NCDOT	CONSTRUCT ROAD ENHANCEMENTS AND WETLANDS MITIGATION AT THE RANDOLPH COUNTY MEGASITE NEA LIBERTY.	AR 3.18	Highway	Economic Development	8	Piedmont Triad RPO	HE-0004	Division 8	S, T	2022	\$5,000,000	2022	\$2,000,000	2023	\$37,000,000	2023	\$1,000,000	\$45,000,000	THIS IS AN ECONOMIC DEVELOPMENT PROJECT FOR TOYOTA BATTERY. "S" FUNDS REFLECT STATE LEGISLATIVE ALLOCATION.
CHATHAM	VARIOUS	NCDOT	CONSTRUC ROADWAY IMPROVEMENTS NEAR THE TRIANGLE INNOVATION POINT MEGASITE.		Highway	Economic Development	8	Central Pines RPO	HE-0006	Highway Fund											THIS IS AN ECONOMIC DEVELOPMENT PROJECT FOR VINFAST. "S" FUNDS REFLECT STATE LEGISLATIVE ALLOCATION.
CHATHAM	VARIOUS	NCDOT	CONSTRUCTION OF SITE DESIGN 1A. RESURFACING AND STRENGTHENING OF SURROUNDING ROADWAYS NEAR TRIANGLE INNOVATION POINT MEGASITE.		Highway	Economic Development	8	Central Pines RPO	HE-0006A	Highway Fund	S					2023	\$7,000,000			\$7,000,000	THIS IS AN ECONOMIC DEVELOPMENT PROJECT FOR VINFAST. "S" FUNDS REFLECT STATE LEGISLATIVE ALLOCATION.
СНАТНАМ	VARIOUS	NCDOT	CONTRUCTION OF SITE DESIGN 1B AND 1C. ROADWAY IMPROVEMENTS INCLUDING CONSTRUCTION OF MULTIPLE INDUSTRIAL ACCESS ROADS AND NEW INTERCHANGES ALONG US 1.		Highway	Economic Development	8	Central Pines RPO	HE-0006B	Highway Fund	S	2023	\$10,000,000	2023	\$5,000,000	2024	\$175,000,000	2023	\$3,000,000	\$193,000,000	THIS IS AN ECONOMIC DEVELOPMENT PROJECT FOR VINFAST. "S" FUNDS REFLECT STATE LEGISLATIVE ALLOCATION.
СНАТНАМ	VARIOUS	NCDOT	CONSTRUCTION OF SITE DESIGN 2A AND 2B. ROADWAY IMPROVEMENTS INCLUDING CONSTRUCTION OF MULTIPLE INDUSTRIAL ACCESS ROADS AND NEW INTERCHANGES ALONG US 1.		Highway	Economic Development	8	Central Pines RPO	HE-0006C	Highway Fund	S					2025	\$50,000,000			\$50,000,000	THIS IS AN ECONOMIC DEVELOPMENT PROJECT FOR VINFAST. "S" FUNDS REFLECT STATE LEGISLATIVE ALLOCATION.
СНАТНАМ	VARIOUS	NCDOT	CONSTRUCT ROADWAY IMPROVEMENTS ALONG US 64 JUST WEST OF SILER CITY AND CONSTRUCTION OF AN INDUSTRIAL ACCESS ROAD.		Highway	Economic Development	8	Central Pines RPO	HE-0011	Division 8	Т	2024	\$250,000	2024	\$250,000	2024	\$8,500,000	2023	\$1,000,000	\$10,000,000	THIS IS AN ECONOMIC DEVELOPMENT PROJECT FOR WOLFSPEED.
SCOTLAND	US 15/501 (ABERDEEN ROAD)	NCDOT	CONSTRUCT AN INDUSTRIAL ACCESS ROAD AND ROADWAY IMPROVEMENTS ALONG US 15/501 (ABERDEEN ROAD) AT THE LAURINBURG/SCOTLAND INDUSTRIAL SITE		Highway	Economic Development	8	Lumber River RPO	HE-0013	Division 8	HF, T	2024	\$150,000	2024	\$470,000	2025	\$1,500,000	2023	\$750,000	\$2,870,000	THIS IS AN ECONOMIC DEVELOPMENT PROJECT FOR SO-PACK-CO.
SCOTLAND	SCOTLAND COUNTY INDUSTRIAL PARK ACCESS ROAD	NCDOT	IMPROVE THE EXISTING ACCESS ROAD INTO THE SCOTLAND COUNTY INDUSTRIAL PARK.		Highway	Economic Development	8	Lumber River RPO	HE-0013A	Division 8	Т					2023	\$333,000			\$333,000	THIS IS AN ECONOMIC DEVELOPMENT PROJECT FOR SO-PACK-CO.
RANDOLPH, DAVIDSON	I-85	NCDOT	NC 109 IN THOMASVILLE TO SR 1009 (SOUTH MAIN STREET) IN ARCHDALE. PAVEMENT REHABILITATION.	7.61	Highway	Interstate Maintenance	8, 9	High Point Urban Area MPO	HI-0002	Statewide Mobility	NHPIM					2022	\$15,672,000			\$15,672,000	
RANDOLPH	I-73 / US 220	NCDOT	SR 1009 (OLD US HIGHWAY 311) TO GUILFORD COUNTY LINE. PAVEMENT REHABILITATION.	7.69	Highway	Interstate Maintenance	8	Piedmont Triad RPO, High Point Urban Area MPO	HI-0003	Statewide Mobility	NHPIM					2029	\$8,120,000			\$8,120,000	
RANDOLPH	1-74	NCDOT	SR 1928 (CEDAR SQUARE ROAD) TO I-73 / US 220. PAVEMENT REHABILITATION.	7.58	Highway	Interstate Maintenance	8	High Point Urban Area MPO, Piedmont Triad RPO	HI-0004	Statewide Mobility	NHPIM					2031	\$8,140,000			\$8,140,000	
RANDOLPH	1-73	NCDOT	SOUTH OF SR 2269 (VISION DRIVE) TO NORTH OF SR 1712 (PINEVIEW STREET). PAVEMENT REHABILITATION.	2.2	Highway	Interstate Maintenance	8	Piedmont Triad RPO	I-5737	Statewide Mobility											UNDER CONSTRUCTION
RANDOLPH	I-85	NCDOT	SOUTH OF SR 1009 (MAIN STREET) TO NORTH OF SR 1912 (LUNAR DRIVE) IN ARCHDALE. PAVEMENT REHABILITATION.	2	Highway	Interstate Maintenance	8	High Point Urban Area MPO	I-5738	Statewide Mobility											UNDER CONSTRUCTION - CONSTRUCTION COST INCLUDED UNDER I-5789
RANDOLPH	I-73	NCDOT	US 311 TO 0.6 MILE NORTH OF SR 1938 (HOCKETT DAIRY ROAD). PAVEMENT REHABILITATION.	7.7	Highway	Interstate Maintenance	8	Piedmont Triad RPO, High Point Urban Area MPO	I-5763	Statewide Mobility											UNDER CONSTRUCTION
RICHMOND	I-73 / I-74	NCDOT	ROAD) TAKEMENT REPORTATION. SOUTH OF US 220 / SR 1446 (HAYWOOD CEMETERY ROAD) TO MONTGOMERY COUNTY LINE. PAVEMENT REHABILITATION.	10.5	Highway	Interstate Maintenance	8	Lumber River RPO	I-5946												
RICHMOND	I-73/I-74	NCDOT	SOUTH OF US 220 / SR 1446 (HAYWOOD CEMETERY ROAD) TO SR 1455 (FIRE TOWER ROAD). PAVEMENT REHABILITATION.	3.23	Highway	Interstate Maintenance	8	Lumber River RPO	I-5946A	Statewide Mobility											UNDER CONSTRUCTION - LET WITH I-5947B
RICHMOND	I-73/I-74	NCDOT	SR 1455 (FIRE TOWER ROAD) TO MONTGOMERY COUNTY LINE. PAVEMENT REHABILITATION.	Y 6.86	Highway	Interstate Maintenance	8	Lumber River RPO	I-5946B	Statewide Mobility	BGIM					2022	\$6,812,000			\$6,812,000	UNDER CONSTRUCTION
MONTGOMERY	I-73 / I-74 / US 220	NCDOT	MONTGOMERY COUNTY LINE TO RANDOLPH COUNTY	24.5	Highway	Interstate Maintenance	8	Piedmont Triad RPO	1-5947	ounty											
MONTGOMERY	I-73/74	NCDOT	LINE. PAVEMENT REHABILITATION. MONTGOMERY COUNTY LINE TO NC 211. PAVEMENT	8.92	Highway	Interstate Maintenance	8	Piedmont Triad RPO	I-5947A	Statewide	BGIM					2027	\$19,300,000			\$19,300,000	
MONTGOMERY	I-73/74	NCDOT	REHABILITATION. NC 211 TO NC 24/27. PAVEMENT REHABILITATION.	5.05	Highway	Interstate Maintenance	8	Piedmont Triad RPO	I-5947B	Mobility Statewide	BGIM					2023	\$6,900,000				UNDER CONSTRUCTION - LET WITH I-5946A
MONTGOMERY	I-73/74	NCDOT	NC 24/27 TO RANDOLPH COUNTY LINE. PAVEMENT	10.51	Highway	Interstate Maintenance	8	Piedmont Triad RPO	I-5947C	Mobility Statewide	BGIM					2028	\$13,600,000			\$13,600,000	
RANDOLPH	I-73 / I-74 / US 220	NCDOT	REHABILITATION. MONTGOMERY COUNTY LINE TO NORTH OF SR 1462 (PARK DRIVE) IN ASHEBORO. PAVEMENT REHABILITATION.	15.72	Highway	Interstate Maintenance	8	Piedmont Triad RPO	I-5948	Mobility Statewide Mobility	NHPIM					2028	\$17,002,000			\$17,002,000	

- 1			BASIC PROJECT INFORMATION	N T									1	FISC	CAL YEAR PROJECT PHASE SCH	HEDULED TO START	T		1		
COUNTY(S)	ROUTE/CITY	RESPONSIBLE AGENCY	DESCRIPTION	LENGTH (MILES)	MODE F	FUNDING PROGRAM	DIVISION(S)	MPOs/RPOs	PROJECT ID	STI CATEGORY FUNDED	FUNDING SOURCE (SEE FUNDING SOURCES TAB FOR MORE INFO)	RIGHT-OF-WAY PROJECTED SCHEDULE	TOTAL REMAINING FUNDS NEEDED FOR RIGHT-OF-WAY	UTILITIES PROJECTED SCHEDULE	FUNDS NEEDED PR	ROJECTED	TAL REMAINING UNDS NEEDED FOR DNSTRUCTION	PROJECTED SCHEDULE FOR OTHER ACTIVITIES	TOTAL REMAINING FUNDS FOR OTHER ACTIVITIES	TOTAL REMAINING FUNDS NEEDED	COMMENT
CUMBERLAND, HARNETT, HOKE, VA	ARIOUS	NCDOT	FAYETTEVILLE URBAN AREA METROPOLITAN PLANNING ORGANIZATION STBGDA RESERVE ACCOUNT.	ŀ	ighway	Locally Selected	6, 8	Fayetteville Area MPO	HL-0026	Division 6, 8	BGDA					2022	\$73,943,000			\$73,943,000	
DURHAM ORANGE	ARIOUS	NCDOT	UNALLOCATED CARBON REDUCTION PROGRAM FUNDS I THE DURHAM PLANNING ORGANIZATION.	IN F	ighway	Locally Selected	5, 7, 8	Durham-Chapel Hill-Carrboro MPO	HL-0094	Exempt	CRPDA, L					2023	\$4,945,000			\$4,945,000	
CUMBERLAND, HARNETT, HOKE, VA ROBESON	ARIOUS	NCDOT	UNALLOCATED CARBON REDUCTION PROGRAM FUNDS I THE FAYETTEVILLE PLANNING ORGANIZATION.	IN F	ighway	Locally Selected	6, 8	Fayetteville Area MPO	HL-0095	Exempt	CRPDA, L					2023	\$4,413,000			\$4,413,000	
DAVIDSON, GUILFORD, RANDOLPH, FORSYTH	ARIOUS	NCDOT	UNALLOCATED CARBON REDUCTION PROGRAM FUNDS I THE HIGH POINT PLANNING ORGANIZATION.	IN	ighway	Locally Selected	7, 8, 9	High Point Urban Area MPO	HL-0101	Exempt	CRPDA, L					2023	\$2,366,000			\$2,366,000	
DURHAM, ORANGE, CHATHAM	ARIOUS	NCDOT	DURHAM-CHAPEL HILL-CARRBORO METROPOLITAN PLANNING ORGANIZATION (DCHCMPO) PLANNING ALLOCATION AND UNIFIED WORK PROGRAM.	H	ighway	Locally Selected	5, 7, 8	Durham-Chapel Hill-Carrboro MPO	U-4727	Division 5, 7, 8	BGDA, L							2024	\$25,394,000	\$25,394,000	PRIOR YEAR AMOUNT INCLUDES \$223K FEDERAL TIGER GRANT
DURHAM, ORANGE, CHATHAM	ARIOUS	NCDOT	DURHAM-CHAPEL HILL-CARRBORO METROPOLITAN PLANNING ORGANIZATION (DCHCMPO) SURFACE TRANSPORTATION BLOCK GRANT DIRECT ATTRIBUTABLE (DA) FUNDS - RESERVED FOR FUTURE PROGRAMMING.	E	ighway	Locally Selected	5, 7, 8	Durham-Chapel Hill-Carrboro MPO	U-5023	Division 5, 7, 8	BGDA					2023	\$48,984,000			\$48,984,000	INCLUDES \$137K TO BE ALLOCATED TO TG- 5235; \$1548K ALLOCATED TO U-4726.
CUMBERLAND, HARNETT, HOKE, VA ROBESON	ARIOUS	NCDOT	FAYETTEVILLE URBAN AREA PLANNING (PL) SUPPLEMEN	IT. F	ighway	Locally Selected	6, 8	Fayetteville Area MPO	U-5207	Division 6, 8	BGDA, L							2020	\$3,250,000	\$3,250,000	IN PROGRESS.
GUILFORD, FORSYTH, CASWELL, DAVIDSON, MONTGOMERY, RANDOLPH, ROCKINGHAM	ARIOUS	PIEDMONT AUTHORITY FOR REGIONAL TRANSPORTATION (PART)	PIEDMONT AUTHORITY FOR REGIONAL TRANSPORTATIO (PART). IMPLEMENT A REGIONAL AIR QUALITY AWARENESS PROGRAM.	1 1	ighway	Other	7, 8, 9	Greensboro Urban Area MPO, Northwest Piedmont RPO, Winston- Salem Urban Area MPO	C-4936	Exempt											IN PROGRESS BY PIEDMONT AUTHORITY FOR REGIONAL TRANSPORTATION
DURHAM, ORANGE, CHATHAM	ARIOUS	NCDOT	PROJECTS TO IMPROVE CONGESTION AND AIR QUALITY IN THE DURHAM / CHAPEL HILL / CARRBORO MPO.	ŀ	ighway	Other	5, 7, 8	Durham-Chapel Hill-Carrboro MPO	C-5605	Exempt	CMAQ, L	2020	\$447,000			2020	\$6,095,000	2020	\$2,051,000	\$8,593,000	IN PROGRESS
CHATHAM, ORANGE VA	ARIOUS	NCDOT	PROJECTS TO IMPROVE CONGESTION AND AIR QUALITY IN THE TRIANGLE AREA RPO.	Н	ighway	Other	7, 8	Central Pines RPO	C-5618	Exempt	CMAQ, L	2020	\$45,000			2020	\$255,000	2020	\$135,000	\$435,000	
COLUMBUS, ROBESON, CLEVELAND, ANSON, GASTON, POLK, SCOTLAND, HENDERSON, RICHMOND, RUTHERFORD, MECKLENBURG, BRUNSWICK, BUNCOMBE, UNION	S 74	NCDOT	I-40 IN ASHEVILLE TO I-140 IN WILMINGTON. IMPLEMEN BROADBAND, ITS, AND RESILIENCY IMPROVEMENTS.	NT 279.24 F	ighway	Other		Lumber River RPO, Cape Fear RPO, Gaston-Cleveland-Lincoln MPO, Foothills RPO, French Broad River MPO, Rocky River RPO, Charlotte Regional TPO, Wilmington Urban Area MPO	но-0002												DP REPRESENTS FEDERAL INFRA GRANT FUNDS.
ANSON, ROBESON, RICHMOND, SCOTLAND, UNION	S 74	NCDOT	EASTERN END OF MONROE BYPASS TO I-95 IN LUMBERTON. INSTALL BROADBAND AND ITS COMPONENTS INCLUDING CONNECTIONS TO SIGNAL SYSTEMS, DMS, AND CCTV.	86.48 H	ighway	Other	6, 8, 10	Lumber River RPO, Rocky River RPO, Charlotte Regional TPO	HO-0002B	Statewide Mobility	HSIP					2021	\$14,216,000			\$14,216,000	UNDER CONSTRUCTION. LETTING TO BE COMBINED WITH R-5777D, I-5986C, HO-0002A, AND HO-0002C. UNDER CONSTRUCTION.
COLUMBUS, ROBESON, ANSON, SCOTLAND, RICHMOND, BRUNSWICK, UNION	S 74	NCDOT	EASTERN END OF MONROE BYPASS TO I-140 IN WILMINGTON. VULNERABILITY ASSESSMENTS, INSTALLATION OF FLOOD GAUGES, AND FLOOD MONITORING.	156.15 F	ighway	Other	3, 6, 8, 10	Lumber River RPO, Cape Fear RPO, Rocky River RPO, Charlotte Regional TPO, Wilmington Urban Area MPO	HO-0002D	Statewide Mobility	DP, T							2022	\$2,200,000	\$2,200,000	
ODVINCE DUMAN	ORTH CAROLINA DEPARTMENT F ENVIRONMENT AND NATUR	NCDOT	NORTH CAROLINA AIR AWARENESS OUTREACH PROGRA TO PROVIDE EDUCATION AND PRODUCE DAILY AIR QUALITY FORECAST.		ighway	Other	4, 5, 7, 8, 9, 10 12, 14	Charlotte Regional TPO, Capital Area MPO, Durham-Chapel Hill- Carrboro MPO, Cabarrus-Rowan MPO, Winston-Salem Urban Area MPO, Gaston-Cleveland-Lincoln MPO, Greensboro Urban Area MPO, High Point Urban Area MPO, Greater Hickory MPO, Kerr-Tar RPO, Rocky Mount	HO-0009	Exempt	CMAQ, L, S							2022	\$1,604,000	\$1,604,000	"S" FUNDING REFLECTS PARTICIPATION BY DAQ - IN PROGRESS

			BASIC PROJECT INFORMATION										FIS	CAL YEAR PROJECT PH	ASE SCHEDULED TO S	START I				
COUNTY(S)	ROUTE/CITY	RESPONSIBLE AGENCY	DESCRIPTION	LENGTH MODE (MILES)	FUNDING PROGRAM	DIVISION(S)	MPOs/RPOs	PROJECT ID	STI CATEGORY FUNDED	FUNDING SOURCE (SEE FUNDING SOURCES TAB FOR MORE INFO)	RIGHT-OF-WAY PROJECTED SCHEDULE	TOTAL REMAINING FUNDS NEEDED FOR RIGHT-OF-WAY	UTILITIES PROJECTED SCHEDULE	TOTAL REMAINING FUNDS NEEDED FOR UTILITIES	CONSTRUCTION PROJECTED SCHEDULE	TOTAL REMAINING FUNDS NEEDED FOR CONSTRUCTION	PROJECTED SCHEDULE FOR OTHER ACTIVITIES	TOTAL REMAINING FUNDS FOR OTHER ACTIVITIES	TOTAL REMAINING FUNDS NEEDED	COMMENT
WAKE, IREDELL, MECKLENBURG, ROWAN, CLEVELAND, UNION, CABARRUS, GASTON, JOHNSTON, DURHAM, LINCOLN, FRANKLIN, ORANGE, CHATHAM, GRANVILLE, HARNETT	TATEWIDE TRAFFIC OPERATIONS	NCDOT	IMPLEMENT STATEWIDE TRAFFIC OPERATIONS ACTIVITIE SUCH AS TRAFFIC MANAGEMENT CENTERS, TRAVELER INFORMATION, INTELLIGENT TRANSPORTATION SYSTEMS (ITS), AND TRAFFIC INCIDENT AND EVENT MANAGEMENT IN THE TRIANGLE AND METROLINA AREAS.	S Highway	Other	4, 5, 6, 7, 8, 9 10, 12	Capital Area MPO, Charlotte Regional TPO, Gaston-Cleveland- Lincoln MPO, Cabarrus-Rowan MPO, Durham-Chapel Hill- Carrboro MPO	HO-0010A	Statewide Mobility	CRPANY, S(M)							2023	\$4,000,000	\$4,000,000	
ALAMANCE, CUMBERLAND, DURHAM, GUILFORD, WAKE, CASWELL, CHATHAM, GRANVILLE, HARNETT, HOKE, LEE, S MONTGOMERY, MOORE, ORANGE, PERSON, RANDOLPH, RICHMOND, ROCKINGHAM, SCOTLAND	TATEWIDE	NCDOT	LIDAR DATA COLLECTION	Highway	Other	5, 6, 7, 8	Capital Area MPO, Durham-Chapel Hill-Carrboro MPO, Fayetteville Area MPO, Greensboro Urban Area MPO, Burlington-Graham MPO, Cabarrus-Rowan MPO, Central Pines RPO, High Point Urban Area MPO, Kerr-Tar RPO, Lumber River RPO, Mid-Carolina RPO, Northwest Piedm		Statewide Mobility	PROTCT							2024	\$1,285,000	\$1,285,000	
RANDOLPH U	JS 64	NCDOT	ASHEBORO SOUTHERN BYPASS, US 64 WEST TO US 64 EAST. FOUR-LANE FREEWAY ON NEW LOCATION WITH INTERCHANGES AT US 220, NC 49 AND ZOO ACCESS AT NC 159.	12.76 Highway	Pre-STI (Historic)	8	Piedmont Triad RPO	R-2536	Pre-STI (Transition)											COMPLETE.
CHATHAM, MONTGOMERY, MOORE, RANDOLPH, HOKE, LEE, RICHMOND, SCOTLAND	/ARIOUS	NCDOT	SAFETY IMPROVEMENTS AT VARIOUS LOCATIONS IN DIVISION 8.	Highway	Safety	8	Lumber River RPO, Central Pines RPO, Piedmont Triad RPO, High Point Urban Area MPO, Durham- Chapel Hill-Carrboro MPO	HS-2008												
SCOTLAND U	JS 74	NCDOT	RICHMOND COUNTY LINE TO SR 1363. UPGRADE GUARDRAIL.	4.33 Highway	Safety	8	Lumber River RPO	HS-2008A	Statewide Mobility	HSIP					2021	\$360,000			\$360,000	UNDER CONSTRUCTION
MOORE, HOKE, LEE V	/ARIOUS	NCDOT	VARIOUS NHS AND PRIMARY ROUTES IN DIVISION 8, DISTRICT 2. UPGRADE GUARDRAIL.	Highway	Safety	8	Central Pines RPO, Lumber River RPO	HS-2008B	Region E	HSIP					2021	\$250,000			\$250,000	UNDER CONSTRUCTION
CHATHAM, HOKE, LEE, RANDOLPH, SCOTLAND	/ARIOUS	NCDOT	VARIOUS SECONDARY ROUTES IN CHATHAM, LEE, HOKE, RANDOLPH AND SCOTLAND COUNTIES. INSTALL LONG LIFE PAVEMENT MARKINGS.	Highway	Safety	8	Central Pines RPO, Lumber River RPO, Piedmont Triad RPO, High Point Urban Area MPO, Fayetteville Area MPO, Durham-Chapel Hill- Carrboro MPO	HS-2008C	Region E	HSIP					2022	\$1,580,000			\$1,580,000	
RANDOLPH U	JS 421	NCDOT	CHATHAM COUNTY LINE TO THE GUILFORD COUNTY LINE INSTALL 1 MILE AND .5 MILE MARKERS AND REVISE EXIT NUMBER SIGNS.		Safety	8	Piedmont Triad RPO	HS-2008D	Statewide Mobility	HSIP					2023	\$50,000			\$50,000	
SCOTLAND	JS 74	NCDOT	AT NC 144 (MORGAN STREET) / SR 1148 (SAINT JOHNS CHURCH ROAD). CONVERT TO A SIGNALIZED RCI.	0.5 Highway	Safety	8	Lumber River RPO	HS-2008E	Statewide Mobility	HSIP, T	2024	\$100,000	2024	\$50,000	2025	\$620,000	ı		\$770,000	
MOORE N	NC 5	NCDOT	AT SR 1205 (MORGANTON ROAD). REALIGN INTERSECTION AND ADD TURN LANES.	0.5 Highway	Safety	8	Central Pines RPO	HS-2008F	Region E	HSIP, T	2025	\$500,000	2025	\$250,000	2025	\$900,000			\$1,650,000	
RICHMOND, SCOTLAND	/ARIOUS	NCDOT	SAFETY IMPROVEMENTS AT VARIOUS LOCATIONS IN DIVISION 8.	Highway	Safety	8	Lumber River RPO, Central Pines RPO, Piedmont Triad RPO, High Point Urban Area MPO, Durham- Chapel Hill-Carrboro MPO	HS-2408												PROGRAMMED FOR PRELIMINARY ENGINEERING ONLY. INDIVIDUAL PROJECTS AND FUNDING TO BE REQUESTED IN THE FUTURE AS NEEDED.
CHATHAM, MONTGOMERY, MOORE, RANDOLPH, HOKE, LEE, RICHMOND, SCOTLAND	/ARIOUS	NCDOT	DIVISION 8 RUMBLE STRIPS, GUARDRAIL, SAFETY AND LIGHTING IMPROVEMENTS AT SELECTED LOCATIONS.	Highway	Safety	8	Lumber River RPO, Central Pines RPO, Piedmont Triad RPO, High Point Urban Area MPO, Durham- Chapel Hill-Carrboro MPO	W-5208												under construction
	JS 15 / US 501	NCDOT	NC 144 INTERSECTION. CONSTRUCT ROUNDABOUT	0.5 Highway	Safety	8	Lumber River RPO	W-5208MA	Region E											UNDER CONSTRUCTION
MONTGOMERY, MOORE, RANDOLPH, HOKE, LEE, RICHMOND, SCOTLAND	/ARIOUS	NCDOT	SAFETY IMPROVEMENTS AT VARIOUS LOCATIONS IN DIVISION 8.	Highway	Safety	8	Lumber River RPO, Central Pines RPO, Piedmont Triad RPO, High Point Urban Area MPO, Durham- Chapel Hill-Carrboro MPO	W-5708												IN PROGRESS
CHATHAM, MONTGOMERY, MOORE, RANDOLPH, HOKE, LEE, RICHMOND, SCOTLAND	/ARIOUS	NCDOT	SAFETY IMPROVEMENTS AT VARIOUS LOCATIONS.	Highway	Safety	8	Lumber River RPO, Central Pines RPO, Piedmont Triad RPO, High Point Urban Area MPO, Durham- Chapel Hill-Carrboro MPO	W-5708DIV	Division 8	HSIP	2020	\$90,000			2020	\$540,000			\$630,000	
RANDOLPH	JS 220 BUSINESS (NORTH AYETTEVILLE STREET)	NCDOT	US 220 BUSINESS (NORTH FAYETTEVILLE STREET) FROM BEASLEY STREET TO BALFOUR AVENUE IN ASHEBORO. CONSTRUCT TWO-WAY LEFT TURN LANE.	0.37 Highway	Safety	8	Piedmont Triad RPO	W-5708L	Region E	HSIP					2026	\$320,000			\$320,000	

			BASIC PROJECT INFORMATION	N .		_							FISC	AL YEAR PROJECT PHA	SE SCHEDULED TO S	TART				
COUNTY(S)	ROUTE/CITY	RESPONSIBLE AGENCY	DESCRIPTION	LENGTH (MILES)	10DE FUNDING PROGRAM	DIVISION(S	MPOs/RPOs	PROJECT ID	STI CATEGORY FUNDED	FUNDING SOURCE (SEE FUNDING SOURCES TAB FOR MORE INFO)	RIGHT-OF-WAY PROJECTED SCHEDULE	TOTAL REMAINING FUNDS NEEDED FOR RIGHT-OF-WAY	UTILITIES PROJECTED SCHEDULE	TOTAL REMAINING FUNDS NEEDED FOR UTILITIES	CONSTRUCTION PROJECTED SCHEDULE	TOTAL REMAINING FUNDS NEEDED FOR CONSTRUCTION	PROJECTED SCHEDULE FOR OTHER ACTIVITIES	TOTAL REMAINING FUNDS FOR OTHER ACTIVITIES	TOTAL REMAINING FUNDS NEEDED	COMMENT
CHATHAM, MONTGOMERY, MOORE, RANDOLPH, HOKE, LEE, RICHMOND, SCOTLAND	^{1,} VARIOUS	NCDOT	SAFETY IMPROVEMENTS AT VARIOUS LOCATIONS.	Н	ghway Safety	8	Lumber River RPO, Central Pines RPO, Piedmont Triad RPO, High Point Urban Area MPO, Durham- Chapel Hill-Carrboro MPO	W-5708REG	Region E	HSIP	2020	\$90,000			2020	\$540,000			\$630,000	
CHATHAM, MONTGOMERY, MOORE, RANDOLPH, HOKE, LEE, RICHMOND, SCOTLAND	^{1,} VARIOUS	NCDOT	SAFETY IMPROVEMENTS AT VARIOUS LOCATIONS.	Н	ghway Safety	8	Lumber River RPO, Central Pines RPO, Piedmont Triad RPO, High Point Urban Area MPO, Durham- Chapel Hill-Carrboro MPO	W-5708SW	Statewide Mobility	HSIP	2020	\$120,000			2020	\$720,000			\$840,000	
CHATHAM, MONTGOMERY, MOORE, RANDOLPH, HOKE, LEE, RICHMOND, SCOTLAND	¹ , VARIOUS	NCDOT	SAFETY IMPROVEMENTS AT VARIOUS LOCATIONS IN DIVISION 8.	Н	ghway Safety	8	Lumber River RPO, Central Pines RPO, Piedmont Triad RPO, High Point Urban Area MPO, Durham- Chapel Hill-Carrboro MPO	W-5808												
SCOTLAND	US 74 / FUTURE I-74 WESTBOUND	NCDOT	EXITS 183 AND 184 IN LAURINBURG. UPGRADE SIGNING AND PAVEMENT MARKINGS.	Н	ghway Safety	8	Lumber River RPO	W-5808A	Statewide Mobility											PROJECT DELETED AT REQUEST OF TRANSPORTATION MOBILITY AND SAFETY DIVISION. PROJECT WILL UTILZE NON-STIP FUNDS.
СНАТНАМ	US 421	NCDOT	NC 902 INTERSECTION. CONVERT EXISTING SIGNALIZED INTERSECTION TO A REDUCED CONFLICT INTERSECTION.	0.5 H	ghway Safety	8	Central Pines RPO	W-5808B	Statewide Mobility	HSIP	2024	\$100,000			2025	\$736,000			\$836,000	RIGHT-OF-WAY IN PROGRESS
MOORE	SR 2055 (NORTH POPLAR STREET)	NCDOT	WEST MAPLE AVENUE INTERSECTION IN ABERDEEN. INSTALL ALL-WAY STOP.	0.5 H	ghway Safety	8	Central Pines RPO	W-5808C	Division 8	HSIP	2021	\$2,000			2021	\$15,000			\$17,000	UNDER CONSTRUCTION.
RICHMOND	US 74 / FUTURE I-74	NCDOT	US 1 (EXIT 311). INTERCHANGE IMPROVEMENTS.	1 H	ghway STI (Prioritization)	8	Lumber River RPO	I-5979	Division 8	NHP	2022	\$500,000	2022	\$210,000	2024	\$8,800,000			\$9,510,000	RIGHT-OF-WAY IN PROGRESS
SCOTLAND, RICHMOND	US 74 / FUTURE I-74	NCDOT	US 74 BUSINESS EAST OF HAMLET TO US 74 BUSINESS WEST OF LAURINBURG. UPGRADE CORRIDOR TO INTERSTATE STANDARDS.	9.84 H	ghway STI (Prioritization)	8	Lumber River RPO	I-6055	Region E	Т	2028	\$8,499,000	2028	\$8,500,000	2031	\$224,100,000			\$241,099,000	
DAVIDSON, RANDOLPH	US 64	NCDOT	US 64, EAST OF I-85 BUSINESS IN LEXINGTON TO ASHEBORO BYPASS. WIDEN TO MULTI-LANES.	н	ghway STI (Prioritization)	8, 9	High Point Urban Area MPO, Piedmont Triad RPO	R-2220											,	
RANDOLPH, DAVIDSON	US 64	NCDOT	NC 109 TO SR 1409 (LAKE PARK ROAD)	Н	ghway STI (Prioritization)	8, 9	High Point Urban Area MPO	R-2220C	Not Funded	Т	NOT FUNDED	\$13,746,000	NOT FUNDED	\$1,650,000	NOT FUNDED	\$56,452,000	NOT FUNDED		\$71,848,000	
RANDOLPH	US 64	NCDOT	SR 1409 (LAKE PARK ROAD) TO ASHEBORO BYPASS	6.56 H	ghway STI (Prioritization)	8	Piedmont Triad RPO	R-2220DA	Region E	NHP	2028	\$11,100,000	2028	\$6,300,000	2031	\$67,200,000			\$84,600,000	
RICHMOND	US 1	NCDOT	SOUTH CAROLINA STATE LINE TO SR 1001 (MARSTON ROAD). WIDEN TO FOUR LANES WITH VARIABLE WIDTH MEDIAN WITH BYPASS OF ROCKINGHAM ON NEW LOCATION.	24.1 H	ghway STI (Prioritization)	8	Lumber River RPO	R-2501												
RICHMOND	US 1	NCDOT	SOUTH CAROLINA STATE LINE TO SR 1104 (OSBORNE ROAD)	5.089 H	ghway STI (Prioritization)	8	Lumber River RPO	R-2501A	Not Funded	Т	NOT FUNDED	\$4,500,000	NOT FUNDED		NOT FUNDED	\$25,700,000	NOT FUNDED		\$30,200,000	SCHEDULED FOR REPRIORITIZATION
RICHMOND RICHMOND	US 1	NCDOT NCDOT	SR 1104 (OSBORNE ROAD) TO US 74 BYPASS US 74 BYPASS TO US 74 BUSINESS		ghway STI (Prioritization)	8	Lumber River RPO	R-2501BA R-2501BB	Not Funded Not Funded	T	NOT FUNDED NOT FUNDED	\$5,519,000 \$13,300,000	NOT FUNDED	\$908,000 \$2,523,000	NOT FUNDED NOT FUNDED	\$40,500,000 \$67,700,000	NOT FUNDED NOT FUNDED			SCHEDULED FOR REPRIORITIZATION SCHEDULED FOR REPRIORITIZATION
RICHMOND	US 1 US 1	NCDOT	US 74 BUSINESS TO NORTH OF SR 1606 (FOX ROAD)		ghway STI (Prioritization) ghway STI (Prioritization)	8	Lumber River RPO	R-2501BB R-2501BC	Not Funded Not Funded	T	NOT FUNDED	\$13,300,000	NOT FUNDED	\$2,523,000 \$6,950,000	NOT FUNDED	\$101,101,000	NOT FUNDED		* / /	COORDINATE WITH R-5928
RICHMOND	US 1	NCDOT	NORTH OF SR 1606 (FOX ROAD) TO SOUTH OF SR 1001 (MARSTON ROAD)	3.43 H	ghway STI (Prioritization)	8	Lumber River RPO	R-2501C	Division 8	Т					2019	\$12,975,000	2021	\$217,000	\$13,192,000	UNDER CONSTRUCTION; BUILD NC BONDS: \$7.007 MILLION FOR CONSTRUCTION - PAYBACK 2020-2033 (FY 2019 / VR 1 SALE), \$169,000 FOR PRELIMINARY ENGINEERING AND \$3.551 MILLION FOR CONSTRUCTION - PAYBACK 2021-2035 (FY 2021 / VR 2&3 SALE)
MONTGOMERY	NC 24 / NC 27	NCDOT	NC 73 TO TROY BYPASS. WIDEN TO A FOUR LANE DIVIDED																·	
			FACILITY.	9.1 H	ghway STI (Prioritization)	8	Piedmont Triad RPO	R-2527	Region E	BGLT5, T	2019	\$854,000			2026	\$106,600,000	2019	\$7,802,000	\$115,256,000	RIGHT-OF-WAY IN PROGRESS; BUILD NC BONDS: \$6.062 MILLION FOR PE AND \$665,000 FOR RIGHT-OF-WAY - PAYBACK 2020-2033 (FY 2019 / YR 1 SALE)
HOKE, SCOTLAND	US 401	NCDOT		9.1	ghway STI (Prioritization) ghway STI (Prioritization)	8	Piedmont Triad RPO Lumber River RPO, Fayetteville Area MPO	R-2527 R-3333	Region E Not Funded	BGLT5, T NHP	2019 NOT FUNDED		NOT FUNDED	\$15,507,000	2026 NOT FUNDED	\$106,600,000 \$38,800,000		\$7,802,000	\$115,256,000	BONDS: \$6.062 MILLION FOR PE AND \$665,000 FOR RIGHT-OF-WAY - PAYBACK
HOKE, SCOTLAND	US 401 US 220 / FUTURE I-73 / FUTURE I-74	NCDOT	FACILITY. US 401 BUSINESS NORTH OF LAURINBURG TO US 401 BUSINESS EAST OF RAEFORD. CONSTRUCT PASSING	21.58 H			Lumber River RPO, Fayetteville							\$15,507,000				\$7,802,000	\$115,256,000 \$54,580,000	BONDS: \$6.062 MILLION FOR PE AND \$665,000 FOR RIGHT-OF-WAY - PAYBACK
			FACILITY. US 401 BUSINESS NORTH OF LAURINBURG TO US 401 BUSINESS EAST OF RAEFORD. CONSTRUCT PASSING LANES, TURN LANES, AND PAVED SHOULDERS. ROCKINGHAM BYPASS. FOUR LANES DIVIDED ON NEW	21.58 H	ghway STI (Prioritization)	8	Lumber River RPO, Fayetteville Area MPO	R-3333						\$15,507,000				\$7,802,000	\$115,256,000 \$54,580,000 \$112,352,000	BONDS: \$6.062 MILLION FOR PE AND \$665,000 FOR RIGHT-OF-WAY - PAYBACK 2020-2033 (FY 2019 / YR 1 SALE) BUILD NC BONDS: SEE INDIVIDUAL SEGMENTS FOR BOND AMOUNTS AND
RICHMOND	US 220 / FUTURE I-73 / FUTURE I-74 US 220 BYPASS / FUTURE I-73 /	NCDOT	FACILITY. US 401 BUSINESS NORTH OF LAURINBURG TO US 401 BUSINESS EAST OF RAEFORD. CONSTRUCT PASSING LANES, TURN LANES, AND PAVED SHOULDERS. ROCKINGHAM BYPASS. FOUR LANES DIVIDED ON NEW LOCATION. ROCKINGHAM BYPASS, US 74 BYPASS WEST OF ROCKINGHAM AT SR 1109 (ZION CHURCH ROAD) INTERCHANGE TO SOUTH OF SR 1140 (OLD CHARLOTTE	21.58 H	ghway STI (Prioritization) ghway STI (Prioritization)	8	Lumber River RPO, Fayetteville Area MPO Lumber River RPO	R-3333 R-3421	Not Funded		NOT FUNDED	\$273,000		\$15,507,000	NOT FUNDED	\$38,800,000		\$7,802,000	\$115,256,000 \$54,580,000 \$112,352,000 \$83,679,000	BONDS: \$6.062 MILLION FOR PE AND \$665,000 FOR RIGHT-OF-WAY - PAYBACK 2020-2033 (FY 2019 / YR 1 SALE) BUILD NC BONDS: SEE INDIVIDUAL SEGMENTS FOR BOND AMOUNTS AND PAYBACK YEARS UNDER CONSTRUCTION; BUILD NC BONDS: \$4.27 MILLION FOR RIGHT-OF-WAY AND \$6.531 MILLION FOR CONSTRUCTION - PAYBACK 2020-2033 (FY 2019 / YR 1 SALE), \$51.269 MILLION FOR CONSTRUCTION -
RICHMOND	US 220 / FUTURE I-73 / FUTURE I-74 US 220 BYPASS / FUTURE I-73 / FUTURE I-74 US 220 BYPASS / FUTURE I-73 /	NCDOT	FACILITY. US 401 BUSINESS NORTH OF LAURINBURG TO US 401 BUSINESS EAST OF RAEFORD. CONSTRUCT PASSING LANES, TURN LANES, AND PAVED SHOULDERS. ROCKINGHAM BYPASS. FOUR LANES DIVIDED ON NEW LOCATION. ROCKINGHAM BYPASS, US 74 BYPASS WEST OF ROCKINGHAM AT SR 1109 (ZION CHURCH ROAD) INTERCHANGE TO SOUTH OF SR 1140 (OLD CHARLOTTE HIGHWAY) ROCKINGHAM BYPASS, SOUTH OF SR 1140 (OLD CHARLOTTE HIGHWAY) TO SOUTHWEST OF SR 1304	21.58 H 10.5 H 2.61 H	ghway STI (Prioritization) ghway STI (Prioritization) ghway STI (Prioritization)	8 8	Lumber River RPO, Fayetteville Area MPO Lumber River RPO Lumber River RPO	R-3333 R-3421 R-3421A	Not Funded Region E Region E Statewide	NHP T	NOT FUNDED	\$273,000	NOT FUNDED	\$15,507,000 \$15,507,000 \$25,000	NOT FUNDED	\$38,800,000 \$106,857,000		\$7,802,000	\$115,256,000 \$54,580,000 \$112,352,000 \$83,679,000	BONDS: \$6.062 MILLION FOR PE AND \$665,000 FOR RIGHT-OF-WAY - PAYBACK 2020-2033 (FY 2019 / YR 1 SALE) BUILD NC BONDS: SEE INDIVIDUAL \$EGMENTS FOR BOND AMOUNTS AND PAYBACK YEARS UNDER CONSTRUCTION; BUILD NC BONDS: \$4.27 MILLION FOR RIGHT-OF-WAY AND \$6.531 MILLION FOR CONSTRUCTION - PAYBACK 2020-2033 (FY 2019 / YR 1 SALE), \$51.269 MILLION FOR CONSTRUCTION - PAYBACK 2021-2035 (FY 2021 / YR 2&3 SALE) UNDER CONSTRUCTION; BUILD NC BONDS: \$46.324 MILLION FOR CONSTRUCTION -
RICHMOND RICHMOND	US 220 / FUTURE I-73 / FUTURE I-74 US 220 BYPASS / FUTURE I-73 / FUTURE I-74 US 220 BYPASS / FUTURE I-73 / FUTURE I-74	NCDOT NCDOT	US 401 BUSINESS NORTH OF LAURINBURG TO US 401 BUSINESS EAST OF RAEFORD. CONSTRUCT PASSING LANES, TURN LANES, AND PAVED SHOULDERS. ROCKINGHAM BYPASS. FOUR LANES DIVIDED ON NEW LOCATION. ROCKINGHAM BYPASS, US 74 BYPASS WEST OF ROCKINGHAM AT SR 1109 (ZION CHURCH ROAD) INTERCHANGE TO SOUTH OF SR 1140 (OLD CHARLOTTE HIGHWAY) ROCKINGHAM BYPASS, SOUTH OF SR 1140 (OLD CHARLOTTE HIGHWAY) TO SOUTHWEST OF SR 1304 (HARRINGTON ROAD) SR 1336 (BILLY COVINGTON ROAD) NC 42, US 421 (HORNER BOULEVARD) IN SANFORD TO SR 1579 (BROADWAY ROAD) AND SR 1579 (BROADWAY ROAD / NORTH MAIN STREET), NC 42 (AVENTS FERRY ROAD) TO SR 1538 (EAST HARRINGTON AVENUE) IN BROADWAY. WIDEN TO A FOUR LANE DIVIDED FACILITY FROM US 421 TO NC 42 (AVENTS FERRY ROAD) AND WIDEN TO THREE LANES FROM NC 42 (AVENTS FERRY	21.58 H 10.5 H 2.61 H 9.25 H	ghway STI (Prioritization) ghway STI (Prioritization) ghway STI (Prioritization) ghway STI (Prioritization)	8 8 8	Lumber River RPO, Fayetteville Area MPO Lumber River RPO Lumber River RPO Lumber River RPO	R-3421 R-3421A R-3421B	Not Funded Region E Region E	NHP T	NOT FUNDED	\$273,000 \$5,495,000	NOT FUNDED		2020 2020	\$38,800,000 \$106,857,000 \$83,679,000		\$7,802,000	\$115,256,000 \$54,580,000 \$112,352,000 \$83,679,000 \$632,000	BONDS: \$6.062 MILLION FOR PE AND \$665,000 FOR RIGHT-OF-WAY - PAYBACK 2020-2033 (FY 2019 / YR 1 SALE) BUILD NC BONDS: SEE INDIVIDUAL SEGMENTS FOR BOND AMOUNTS AND PAYBACK YEARS UNDER CONSTRUCTION; BUILD NC BONDS: \$4.27 MILLION FOR RIGHT-OF-WAY AND \$6.531 MILLION FOR CONSTRUCTION - PAYBACK 2020-2033 (FY 2019 / YR 1 SALE), \$51.269 MILLION FOR CONSTRUCTION - PAYBACK 2021-2035 (FY 2021 / YR 2&3 SALE) UNDER CONSTRUCTION; BUILD NC BONDS: \$46.324 MILLION FOR CONSTRUCTION - PAYBACK 2021-2035 (FY 2021 / YR 2&3 SALE)
RICHMOND RICHMOND RICHMOND	US 220 / FUTURE I-73 / FUTURE I-74 US 220 BYPASS / FUTURE I-73 / FUTURE I-74 US 220 BYPASS / FUTURE I-73 / FUTURE I-74 US 220/I-73/I-74 NC 42; SR 1579 (BROADWAY ROAD	NCDOT NCDOT NCDOT	US 401 BUSINESS NORTH OF LAURINBURG TO US 401 BUSINESS EAST OF RAEFORD. CONSTRUCT PASSING LANES, TURN LANES, AND PAVED SHOULDERS. ROCKINGHAM BYPASS. FOUR LANES DIVIDED ON NEW LOCATION. ROCKINGHAM BYPASS, US 74 BYPASS WEST OF ROCKINGHAM AT SR 1109 (ZION CHURCH ROAD) INTERCHANGE TO SOUTH OF SR 1140 (OLD CHARLOTTE HIGHWAY) ROCKINGHAM BYPASS, SOUTH OF SR 1140 (OLD CHARLOTTE HIGHWAY) TO SOUTHWEST OF SR 1304 (HARRINGTON ROAD) SR 1336 (BILLY COVINGTON ROAD) NC 42, US 421 (HORNER BOULEVARD) IN SANFORD TO SR 1579 (BROADWAY ROAD) AND SR 1579 (BROADWAY ROAD / NORTH MAIN STREET), NC 42 (AVENTS FERRY ROAD) TO SR 1538 (EAST HARRINGTON AVENUE) IN BROADWAY. WIDEN TO A FOUR LANE DIVIDED FACILITY FROM US 421 TO NC 42 (AVENTS FERRY ROAD) AND	21.58 H 10.5 H 2.61 H 9.25 H	ghway STI (Prioritization) ghway STI (Prioritization) ghway STI (Prioritization) ghway STI (Prioritization) ghway STI (Prioritization)	8 8 8 8 8	Lumber River RPO, Fayetteville Area MPO Lumber River RPO Lumber River RPO Lumber River RPO Lumber River RPO	R-3421 R-3421A R-3421A R-3421CA	Not Funded Region E Region E Statewide Mobility	NHP T T	2020 2023	\$273,000 \$5,495,000 \$75,000	NOT FUNDED		2020 2020 2024	\$38,800,000 \$106,857,000 \$83,679,000 \$532,000	NOT FUNDED	\$7,802,000	\$115,256,000 \$54,580,000 \$112,352,000 \$83,679,000 \$632,000 \$62,751,000	BONDS: \$6.062 MILLION FOR PE AND \$665,000 FOR RIGHT-OF-WAY - PAYBACK 2020-2033 (FY 2019 / YR 1 SALE) BUILD NC BONDS: SEE INDIVIDUAL SEGMENTS FOR BOND AMOUNTS AND PAYBACK YEARS UNDER CONSTRUCTION; BUILD NC BONDS: \$4.27 MILLION FOR RIGHT-OF-WAY AND \$6.531 MILLION FOR CONSTRUCTION - PAYBACK 2020-2033 (FY 2019 / YR 1 SALE), \$51.269 MILLION FOR CONSTRUCTION - PAYBACK 2021-2035 (FY 2021 / YR 2&3 SALE) UNDER CONSTRUCTION; BUILD NC BONDS: \$46.324 MILLION FOR CONSTRUCTION - PAYBACK 2021-2035 (FY 2021 / YR 2&3 SALE) RIGHT-OF-WAY IN PROGRESS UNDER CONSTRUCTION; BUILD NC BONDS: \$7.947 MILLION RIGHT-OF-WAY AND UTILITIES - PAYBACK 2020-2033 (FY 2019 / YR 1 SALE), AND \$23.524 MILLION FOR CONSTRUCTION - PAYBACK 2023-2036 (FY

			BASIC PROJECT INFORMATION				1							FIS	CAL YEAR PROJECT PHA	ASE SCHEDULED TO	START				
COUNTY(S)	ROUTE/CITY	RESPONSIBLE AGENCY	DESCRIPTION	LENGTH (MILES)	MODE	FUNDING PROGRAM	DIVISION(S)	MPOs/RPOs	PROJECT ID	STI CATEGORY FUNDED	FUNDING SOURCE (SEE FUNDING SOURCES TAB FOR MORE INFO)	RIGHT-OF-WAY PROJECTED SCHEDULE	TOTAL REMAINING FUNDS NEEDED FOR RIGHT-OF-WAY	UTILITIES PROJECTED SCHEDULE	TOTAL REMAINING FUNDS NEEDED FOR UTILITIES	CONSTRUCTION PROJECTED SCHEDULE	TOTAL REMAINING FUNDS NEEDED FOR CONSTRUCTION	PROJECTED SCHEDULE FOR OTHER ACTIVITIES	TOTAL REMAINING FUNDS FOR OTHER ACTIVITIES	TOTAL REMAINING FUNDS NEEDED	COMMENT
HOKE, MOORE	NC 211	NCDOT	US 15 / US 501 IN ABERDEEN TO EAST OF SR 1244 (WEST PALMER STREET) / SR 1311 (MOCKINGBIRD HILL ROAD) IN RAEFORD. WIDEN TO A FOUR LANE DIVIDED FACILITY.	15.36	Highway	STI (Prioritization)	8	Lumber River RPO, Central Pines RPO	R-5709	Region E	Т	2021	\$59,423,000	2021	\$4,976,000	2025	\$166,298,000			\$230,697,000	RIGHT-OF-WAY IN PROGRESS
HOKE, MOORE	NC 211	NCDOT	US 15 / US 501 IN ABERDEEN TO EAST OF SR 1244 (WEST PALMER STREET) / SR 1311 (MOCKINGBIRD HILL ROAD) IN RAEFORD. CLEARING, GRUBBING, AND EROSION CONTROL.	15.36	Highway	STI (Prioritization)	8	Lumber River RPO, Central Pines RPO	R-5709A	Region E	Т					2022	\$17,625,000			\$17,625,000	UNDER CONSTRUCTION
CHATHAM	US 15 / US 501	NCDOT	SOUTH OF US 64 BUSINESS TO POWELL PLACE LANE IN PITTSBORO. WIDEN TO MULTI-LANES, MILL AND RESURFACE, AND CONSTRUCT ROADWAY AND STREETSCAPE IMPROVEMENTS AT TRAFFIC CIRCLE.	1.9	Highway	STI (Prioritization)	8	Central Pines RPO	R-5724												
CHATHAM	US 15 / US 501	NCDOT	US 15 / US 501, SOUTH OF US 64 BUSINESS TO NORTH OF US 64 BUSINESS. CONSTRUCT ROADWAY AND STREETSCAPE IMPROVEMENTS AT TRAFFIC CIRCLE.		Highway	STI (Prioritization)	8	Central Pines RPO	R-5724A	Division 8	Т					2021	\$4,000,000			\$4,000,000	UNDER CONSTRUCTION
CHATHAM	US 15 / US 501	NCDOT	US 15 / US 501, NORTH OF US 64 BUSINESS TO POWELL PLACE LANE. MILL AND RESURFACE FROM NORTH OF US 64 BUSINESS TO LAUNIS STREET AND WIDEN FROM LAUNIS STREET TO POWELL PLACE LANE.	1.79	Highway	STI (Prioritization)	8	Central Pines RPO	R-5724B	Division 8	Т	2023	\$3,900,000	2023	\$1,300,000	2026	\$10,199,000			\$15,399,000	RIGHT-OF-WAY IN PROGRESS
MOORE	NC 211	NCDOT	NC 73 IN WEST END TO WEST OF SR 1241 (HOLLY GROVE SCHOOL ROAD). WIDEN TO A FOUR LANE DIVIDED FACILITY.	4.09	Highway	STI (Prioritization)	8	Central Pines RPO	R-5726	Region E	Т					2025	\$32,499,000			\$32,499,000	RIGHT-OF-WAY IN PROGRESS
MOORE	NC 211	NCDOT	NC 73 IN WEST END TO WEST OF SR 1241 (HOLLY GROVE SCHOOL ROAD). CLEARING, GRUBBING, AND EROSION CONTROL.	4.09	Highway	STI (Prioritization)	8	Central Pines RPO	R-5726A	Region E	Т					2022	\$5,404,000			\$5,404,000	
MOORE	NC 690 (LOBELIA ROAD)	NCDOT	US 1 IN VASS TO CUMBERLAND COUNTY LINE. UPGRADE ROADWAY, TO INCLUDE TURN LANES AT VARIOUS LOCATIONS AND SOME REALIGNMENT.	11.75	Highway	STI (Prioritization)	8	Central Pines RPO	R-5824	Region E	BGLT5	2024	\$2,400,000	2024	\$1,100,000	2027	\$30,999,000			\$34,499,000	
СНАТНАМ	NC 751	NCDOT	SR 1731 (O'KELLY CHAPEL ROAD). UPGRADE AND REALIGN INTERSECTION. NC 73 (NORTH MAIN STREET) IN MT. GILEAD TO NC 24 /	0.5	Highway	STI (Prioritization)	8	Durham-Chapel Hill-Carrboro MPO	R-5825	Division 8	Т					2023	\$1,251,000			\$1,251,000	ROW in progress.
MONTGOMERY MONTGOMERY	NC 109	NCDOT	NC 27. UPGRADE ROADWAY, INCLUDING PAVED SHOULDERS, TURN LANES AND SIGNALS. NC 73 (NORTH MAIN STREET) IN MT. GILEAD TO SR 1127	8	Highway	STI (Prioritization) STI (Prioritization)	8	Piedmont Triad RPO Piedmont Triad RPO	R-5826 R-5826A	Not Funded	т	NOT FUNDED	\$3,700,000	NOT FUNDED	\$250,000	NOT FUNDED	\$9,200,000	NOT FUNDED		\$13,150,000	
	+		(HEARNE FARM ROAD). SR 1127 (HEARNE FARM ROAD) TO SR 1174 (PEE DEE		Highway	` '	•				_							NOT FONDED			
MONTGOMERY	NC 109 NC 109	NCDOT	ROAD). SR 1174 (PEE DEE ROAD) TO NC 24 / NC 27.	2.61	Highway	STI (Prioritization) STI (Prioritization)	8	Piedmont Triad RPO Piedmont Triad RPO	R-5826B R-5826C	Division 8 Not Funded	T	2023 NOT FUNDED	\$438,000	2023 NOT FUNDED	\$240,000 \$299,000	2026 NOT FUNDED	\$11,000,000 \$18,000,000	NOT FUNDED		\$11,678,000 \$21,299,000	RIGHT-OF-WAY IN PROGRESS
CHATHAM, WAKE	US 64	NCDOT	NC 751. CONVERT AT-GRADE INTERSECTION TO INTERCHANGE.	1	Highway	STI (Prioritization)	5, 8	Central Pines RPO, Capital Area	R-5887	Region C, E	NHP	2027	\$3,287,000	2027	\$1,513,000	2029	\$38,699,000	NOTTONISES		\$43,499,000	
MOORE	US 15 / US 501 / NC 211	NCDOT	SR 1205 / SR 1309 (MORGANTON ROAD) IN SOUTHERN PINES. CONVERT AT-GRADE INTERSECTION TO INTERCHANGE.	1	Highway	STI (Prioritization)	8	Central Pines RPO	R-5891	Region E	BG50200	2028	\$1,900,000	2028	\$870,000	2031	\$30,100,000			\$32,870,000	
MOORE	NC 5 (BEULAH HILL ROAD)	NCDOT	INTERSECTION OF TROTTER DRIVE / BLAKE BOULEVARD TO NC 211 IN PINEHURST. ADD TURN LANES, SIGNAL IMPROVEMENTS, AND OTHER OPERATIONAL IMPROVEMENTS ALONG CORRIDOR AS APPROPRIATE.	2.76	Highway	STI (Prioritization)	8	Central Pines RPO	R-5892	Region E	Т	2028	\$6,300,000	2028	\$1,892,000	2030	\$22,000,000			\$30,192,000	
MOORE	US 15 / US 501	NCDOT	NC 2 AND NC 211 TRAFFIC CIRCLE IN PINEHURST TO NC 73. WIDEN TO MULTI-LANES.	3.7	Highway	STI (Prioritization)	8	Central Pines RPO	R-5927	Division 8	T	2026	\$1,300,000	2026	\$3,900,000	2029	\$48,100,000			\$53,300,000	
RICHMOND	US 1	NCDOT	SR 1640 (WIREGRASS ROAD) TO LOCH LAURIN LANE. WIDEN TO MULTI-LANES.	3.62	Highway	STI (Prioritization)	8	Lumber River RPO	R-5928	Division 8	Т	FUNDED FOR PRELIMINARY ENGINEERING ONLY	\$5,000,000 Y	FUNDED FOR PRELIMINARY ENGINEERING ONL	\$2,900,000 Y	FUNDED FOR PRELIMINARY ENGINEERING ONLY	\$28,901,000			\$36,801,000	COORDINATE WITH R-2501BC
MOORE	NC 24 / NC 27	NCDOT	SR 1006 (GLENDON-CARTHAGE ROAD) IN CARTHAGE. IMPROVE INTERSECTION AND ADJACENT INTERSECTIONS OF EACH FACILITY WITH US 15 / US 501.	0.5	Highway	STI (Prioritization)	8	Central Pines RPO	R-5929	Division 8	Т	2026	\$280,000	2026	\$280,000	2028	\$3,500,000			\$4,060,000	COORDINATE WITH U-3628
CHATHAM	NEW ROUTE CHATHAM PARK WAY	NCDOT	US 64 BYPASS IN PITTSBORO TO US 15 / US 501. CONSTRUCT ROADWAY ON NEW LOCATION.	2.52	Highway	STI (Prioritization)	8	Central Pines RPO	R-5930	Division 8	O, T	2023	\$3,693,000	2023	\$360,000					\$4,053,000	"O" FUNDING REFLECTS LOCAL PARTICIPATION.
CHATHAM	NEW ROUTE - CHATHAM PARK WAY	NCDOT	NORTHERN TERMINUS OF EXISTING CHATHAM PARK WAY JUST NORTH OF US 64 TO NORTH OF PROPOSED GRANT DRIVE. CONSTRUCT ROADWAY ON NEW LOCATION.		Highway	STI (Prioritization)	8	Central Pines RPO	R-5930A	Division 8	О, Т					2024	\$19,801,000			\$19,801,000	
CHATHAM	NEW ROUTE - CHATHAM PARK	NCDOT	NORTH OF PROPOSED GRANT DRIVE TO US 15/ US 501.	1.41	Highway	STI (Prioritization)	8	Central Pines RPO	R-5930B	Division 8	Т					2025	\$27,700,000			\$27,700,000	
RANDOLPH	NC 49	NCDOT	CONSTRUCT ROADWAY ON NEW LOCATION. SR 1174 (WAYNICK MEADOW ROAD) TO SOUTH OF SR	8.9	Highway	STI (Prioritization)	8	Piedmont Triad RPO	R-5931	Not Funded	Т	NOT FUNDED	\$2,964,000	NOT FUNDED	\$5,766,000	NOT FUNDED	\$79,999,000	NOT FUNDED		\$88,729,000	
MOORE,	NC 24 / NC 27	NCDOT	1193 (OLD NC 49). WIDEN TO MULTI-LANES. I-73 / I-74 / US 220 TO SR 1644 (OLD GLENDON ROAD).	21.1	Highway	STI (Prioritization)	8	Central Pines RPO, Piedmont Triad	R-5932	Not Funded	Т	NOT FUNDED	\$5,800,000		\$14,400,000		\$50,200,000			\$70,400,000	
MONTGOMERY RANDOLPH	US 220 BUSINESS (NORTH	NCDOT	MODERNIZE ROADWAY. SR 2269 (VISION DRIVE) ITO SR 2123 (CAUDLE ROAD) IN	3.6	Highway	STI (Prioritization)	8	RPO Piedmont Triad RPO	R-5956	Division 8									1		COORDINATE WITH U-6006
RANDOLPH	FAYETTEVILLE STREET) US 220 BUSINESS (NORTH	NCDOT	ASHEBORO. WIDEN TO MULTI-LANES. SR 2269 (VISION DRIVE) TO SR 2149 (HUB MORRIS ROAD).	. 229	Highway	STI (Prioritization)	g g	Piedmont Triad RPO	R-5956A	Not Funded	т	NOT FUNDED	\$6,200,000	NOT FUNDED	\$5,300,000	NOT FUNDED	\$18,200,000	NOT FUNDED		\$29,700,000	
RANDOLPH	FAYETTEVILLE STREET) US 220 BUSINESS (NORTH	NCDOT	WIDEN TO MULTILANES. SR 2149 (HUB MORRIS ROAD) TO SR 2123 (CAUDLE	1.27	Highway	STI (Prioritization)	8	Piedmont Triad RPO	R-5956B	Not Funded	т	NOT FUNDED	\$3,200,000		\$6,005,000		\$9,399,000			\$18,604,000	
RANDOLPH	NC 42 (EAST SALISBURY STREET)	NCDOT	ROAD). WIDEN TO MULTILANES. SR 2139 (MARTIN LUTHER KING, JR. DRIVE) / NORTH RANDOLPH AVENUE TO SR 2237 (EAST SALISBURY STREET) IN ASHEBORO. IMPROVE CORRIDOR.	0.45	Highway	STI (Prioritization)	8	Piedmont Triad RPO	R-5957	Not Funded	т	NOT FUNDED	\$2,100,000		\$700,000		\$3,400,000			\$6,200,000	
RANDOLPH	NC 159 (ZOO PARKWAY)	NCDOT	RIDGE STREET IN ASHEBORO. IMPROVE INTERSECTION.	0.5	Highway	STI (Prioritization)	8	Piedmont Triad RPO	R-5958	Division 8	Т	2024	\$320,000	2024	\$265,000	2026	\$1,450,000			\$2,035,000	
LEE	SR 1521 (KELLY DRIVE)	NCDOT	SR 1519 (NASH STREET) TO NORTHEAST OF CENTRAL CAROLINA COMMUNITY COLLEGE. CONSTRUCT 3-LANE REALIGNMENT OF KELLY DRIVE.	0.5	Highway	STI (Prioritization)	8	Central Pines RPO	R-5959	Division 8	Т	2025	\$1,900,000		\$660,000		\$7,300,000			\$9,860,000	

			BASIC PROJECT INFORMATION	N .										FISC	CAL YEAR PROJECT PHA	ASE SCHEDULED TO	START				
COUNTY(S)	ROUTE/CITY	RESPONSIBLE AGENCY	DESCRIPTION	LENGTH (MILES)	MODE	FUNDING PROGRAM	DIVISION(S)	MPOs/RPOs	PROJECT ID	STI CATEGORY FUNDED	FUNDING SOURCE (SEE FUNDING SOURCES TAB FOR MORE INFO)	RIGHT-OF-WAY PROJECTED SCHEDULE	TOTAL REMAINING FUNDS NEEDED FOR RIGHT-OF-WAY	UTILITIES PROJECTED SCHEDULE	TOTAL REMAINING FUNDS NEEDED FOR UTILITIES	CONSTRUCTION PROJECTED SCHEDULE	TOTAL REMAINING FUNDS NEEDED FOR CONSTRUCTION	PROJECTED SCHEDULE FOR OTHER ACTIVITIES	TOTAL REMAINING FUNDS FOR OTHER ACTIVITIES	TOTAL REMAINING FUNDS NEEDED	COMMENT
LEE	NEW ROUTE	NCDOT	SR 1133 (LEE AVENUE) TO EXISTING COMMERCE DRIVE IN SANFORD. CONSTRUCT 2-LANE EXTENSION OF COMMERCE DRIVE.	N 0.51	Highway	STI (Prioritization)	8	Central Pines RPO	R-5960	Division 8	Т	FUNDED FOR PRELIMINARY ENGINEERING ONLY	\$2,100,000	FUNDED FOR PRELIMINARY ENGINEERING ONL	\$180,000	FUNDED FOR PRELIMINARY ENGINEERING ONLY	\$7,599,000 Y)		\$9,879,000	
CHATHAM	NC 87	NCDOT	NC 902 IN PITTSBORO TO US 64 BYPASS. WIDEN TO 12-F LANES AND 4-FT PAVED SHOULDERS.	2.83	Highway	STI (Prioritization)	8	Central Pines RPO	R-5961	Not Funded	Т	NOT FUNDED	\$3,000,000	NOT FUNDED	\$2,700,000	NOT FUNDED	\$16,600,000	NOT FUNDED		\$22,300,000	
СНАТНАМ	NEW ROUTE	NCDOT	US 15 / US 501 / NC 87 TO US 64 BUSINESS. CONSTRUCT LANE ROADWAY ON NEW LOCATION.	2 3.03	Highway	STI (Prioritization)	8	Central Pines RPO	R-5963												
СНАТНАМ	NEW ROUTE	NCDOT	US 15 / US 501 SOUTH OF PITTSBORD TO US 64 BUSINESS. CONSTRUCT 2-LANE ROADWAY ON NEW LOCATION.	1.33	Highway	STI (Prioritization)	8	Central Pines RPO	R-5963A	Division 8	Т	2024	\$6,259,000	2024	\$62,000	2025	\$65,595,000			\$71,916,000	TOWN OF PITTSBORO FUNDING AND DELIVERING PROJECT RIGHT-OF-WAY FY 23 AND CONSTRUCTION FY 23 SCHEDULE. FUNDS SHOWN REPRESENT FY PAYBACK BY NCDOT.
CHATHAM	NEW ROUTE	NCDOT	US 64 BUSINESS TO JUST NORTH OF US 64. WIDEN EXISTING 2-LANE ROADWAY TO 4-LANES.	1.22	Highway	STI (Prioritization)	8	Central Pines RPO	R-5963C	Division 8	T			POST YEAR	\$30,000	POST YEAR	\$9,771,000			\$9,801,000	
CHATHAM	CHATHAM PARK WAY	NCDOT	CONSTRUCTION OF NEW WESTBOUND ON-RAMP FROM CHATHAM PARK WAY TO US 64 AND REALIGNMENT OF SUTTLES ROAD TO NEW INTERSECTION WITH CHATHAM PARK WAY.	0.5	Highway	STI (Prioritization)	8	Central Pines RPO	R-5963D	Division 8	Т	2024	\$500,000			2024	\$6,700,000			\$7,200,000	TOWN OF PITTSBORO FUNDING AND DELIVERING PROJECT RIGHT-OF-WAY FY 23 AND CONSTRUCTION FY 23 SCHEDULE. FUNDS SHOWN REPRESENT FY PAYBACK BY NCDOT.
RANDOLPH, GUILFORD	SR 1577 / SR 1004 (ARCHDALE ROAD)	NCDOT	US 311 (MAIN STREET) TO EAST OF SPRINGWOOD LANE IN ARCHDALE. WIDEN TO MULTI-LANES.	3.09	Highway	STI (Prioritization)	7, 8	High Point Urban Area MPO	U-3400	Division 7, 8	T	2024	\$7,901,000	2026	\$12,126,000	2029	\$34,555,000			\$54,582,000	
MOORE	NC 24 / NC 27	NCDOT	COURTHOUSE WEST OF NC 22 (MCNEILL STREET) TO US 15 / US 501 IN CARTHAGE. WIDEN TO THREE LANES WITH CURB AND GUTTER AND BICYCLE / PEDESTRIAN ACCOMMODATIONS.		Highway	STI (Prioritization)	8	Central Pines RPO	U-3628	Region E	NHP, T	2023	\$2,276,000			2025	\$5,400,000			\$7,676,000	RIGHT-OF-WAY IN PROGRESS; COORDINATE WITH R-5929
RANDOLPH	SR 1547 (FINCH FARM ROAD)	NCDOT	SR 3106 (KENNEDY ROAD) TO I-85 IN TRINITY. WIDEN TO MULTI-LANES.	2.13	Highway	STI (Prioritization)	8	High Point Urban Area MPO	U-5308	Division 8	Т	2019	\$2,459,000	2019	\$3,500,000	2027	\$26,799,000	2020	\$2,703,000	\$35,461,000	RIGHT-OF-WAY IN PROGRESS; BUILD NC BONDS: \$2.1 MILLION FOR PE AND \$190,000 FOR RIGHT-OF-WAY - PAYBACK 2020-2033 (FY 2019 / YR 1 SALE)
RICHMOND	VARIOUS	NCDOT	US 74 BUSINESS TO SR 1426 (ABERDEEN ROAD). CONSTRUCT TWO LANE FACILITY UTILIZING SECTIONS OF SR 1641 (CLEMMER ROAD) AND SR 1645 (MT. OLIVE CHURCH ROAD), REMAINDER ON NEW LOCATION.	4.01	Highway	STI (Prioritization)	8	Lumber River RPO	U-5706	Division 8	Т	2026	\$8,600,000	2026	\$1,800,000	2029	\$31,070,000			\$41,470,000	BUILD NC BONDS: \$10 MILLION FOR CONSTRUCTION - PAYBACK 2026-2040 (FY 2026 / YR 8 SALE)
LEE	SR 1237 (CARTHAGE STREET)	NCDOT	SR 1152 (FIRE TOWER ROAD) TO NC 42 (WICKER STREET) IN SANFORD. WIDEN ROADWAY TO A TWO LANE DIVIDED FACILITY WITH BIKE-PED ACCOMMODATIONS.		Highway	STI (Prioritization)	8	Central Pines RPO	U-5709	Division 8	Т	2022	\$3,427,000	2022	\$1,700,000	2026	\$13,198,000			\$18,325,000	RIGHT-OF-WAY IN PROGRESS
RANDOLPH	SR 1712 (PINEVIEW STREET)	NCDOT	WEST OF SYLVAN STREET TO US 220 BUSINESS IN ASHEBORO. WIDEN TO A THREE LANE FACILITY.	0.61	Highway	STI (Prioritization)	8	Piedmont Triad RPO	U-5711	Division 8	T					2025	\$8,800,000)		\$8,800,000	RIGHT-OF-WAY IN PROGRESS
LEE	US 421 BUSINESS / NC 87	NCDOT	US 1 / US 15 / US 501 TO FORMER ATLANTIC COAST LINE RAILROAD CROSSING EAST OF WASHINGTON AVENUE IN SANFORD. RECONSTRUCT AS A "COMPLETE STREET" WITH IMPROVEMENTS SUCH AS MEDIANS, SIDEWALKS, BICYCLE FACILITIES, AND STREETSCAPING.		Highway	STI (Prioritization)	8	Central Pines RPO	U-5722	Region E	Т	2028	\$24,700,000	2028	\$7,564,000	2031	\$15,099,000			\$47,363,000	
LEE	US 1 / US 15 / US 501	NCDOT	SOUTH OF SR 1198 (BRYAN DRIVE) TO SR 1237 (CARTHAGE STREET) IN SANFORD. UPGRADE TO REDUCED CONFLICT INTERSECTION.	0.8	Highway	STI (Prioritization)	8	Central Pines RPO	U-5727	Region E	NHP, T	2023	\$12,300,000	2023	\$1,500,000	2026	\$18,400,000)		\$32,200,000	COORDINATE WITH U-5975. RIGHT-OF-WAY IN PROGRESS
СНАТНАМ	US 64 (EAST 11TH STREET)	NCDOT	NORTH GLENN AVENUE TO EAST OF US 421 IN SILER CITY UPGRADE ROADWAY TO INCLUDE MEDIAN FOR ACCESS CONTROL, SIDEWALKS, CROSSWALKS, BICYCLE LANES AND / OR MULTI-USE SIDEPATH.	2.64	Highway	STI (Prioritization)	8	Central Pines RPO	U-5737	Region E	Т	2025	\$4,931,000	2025	\$3,400,000	2028	\$20,501,000			\$28,832,000	
RANDOLPH	NC 42	NCDOT	SR 2237 (EAST SALISBURY STREET) TO NORTH OF US 64 / NC 49 (DIXIE DRIVE) IN ASHEBORO. WIDEN TO THREE LANES.	0.5	Highway	STI (Prioritization)	8	Piedmont Triad RPO	U-5743	Region E	т	2022	\$2,006,000	2022	\$900,000	2025	\$8,099,000			\$11,005,000	RIGHT-OF-WAY IN PROGRESS
HOKE	SR 1305 (WAYSIDE ROAD); SR 1418 (LINDSAY ROAD)	NCDOT	SR 1305, US 401 TO PLANK ROAD, AND SR 1418, US 401 TO SR 1406 (ROCKFISH ROAD). WIDEN TO MULTI-LANES.	4.5	Highway	STI (Prioritization)	8	Fayetteville Area MPO	U-5753	Division 8	BGANY, T	2022	\$42,100,000	2022	\$5,000,000	2026	\$48,270,000			\$95,370,000	INCLUDES H111245; COORDINATE WITH U- 5798 AND U-5857; BUILD NC BONDS: \$10 MILLION FOR CONSTRUCTION - PAYBACK 2024-2038 (FY 2024 / YR 6 SALE). RIGHT-OF- WAY IN PROGRESS
MOORE	NC 5	NCDOT	US 1 IN ABERDEEN TO THE INTERSECTION OF TROTTER DRIVE / BLAKE BOULEVARD IN PINEHURST. WIDEN TO FOUR LANE DIVIDED FACILITY FROM US 1 TO LINDEN ROAD AND A THREE LANE FACITILTY FROM LINDEN ROAD TO TROTTER DRIVE.		Highway	STI (Prioritization)	8	Central Pines RPO	U-5756	Region E	Т	2023	\$4,600,000	2023	\$8,200,000	2025	\$41,902,000			\$54,702,000	
RANDOLPH	US 220 BUSINESS (FAYETTEVILLE STREET)	NCDOT	INTERSECTION OF US 220 BUSINESS (FAYETTEVILLE STREET) AND PRESNELL STREET IN ASHEBORO. INTERSECTION IMPROVEMENTS.	0.5	Highway	STI (Prioritization)	8	Piedmont Triad RPO	U-5758	Region E											UNDER CONSTRUCTION
RANDOLPH	I-85	NCDOT	SR 1009 (SOUTH MAIN STREET) IN ARCHDALE. INTERCHANGE IMPROVEMENTS.	1	Highway	STI (Prioritization)	8	High Point Urban Area MPO	U-5770	Region E	Т	2022	\$6,358,000	2022	\$2,200,000					\$8,558,000	"S" FUNDING REFLECTS CONTRACT RESURFACING FUNDS.
RANDOLPH	SR 1009 (SOUTH MAIN STREET)	NCDOT	WEST OF COLUMBUS AVENUE TO SR 3182 (COMANCHE ROAD/TARHEEL ROAD). MILLING AND RESURFACING.	1.07	Highway	STI (Prioritization)	8	High Point Urban Area MPO	U-5770A	Region E	S, T					2023	\$1,693,000)		\$1,693,000	
RANDOLPH	SR 1009 (SOUTH MAIN STREET)	NCDOT	WEST OF COLUMBUS AVENUE TO SR 3182 (COMANCHE ROAD/TARHEEL ROAD). CONSTRUCT DDI AND RCI IMPROVEMENTS.	0.99	Highway	STI (Prioritization)	8	High Point Urban Area MPO	U-5770B	Region E	T					2026	\$17,500,000			\$17,500,000	
CUMBERLAND, HOK	SR 1102 (GILLIS HILL ROAD)	NCDOT	US 401 (RAEFORD ROAD) TO SR 1418 (LINDSAY ROAD). WIDEN TO FOUR LANES.	2.4	Highway	STI (Prioritization)	6, 8	Fayetteville Area MPO	U-5798	Division 6, 8											COORDINATE WITH U-5753, U-5857, AND U-5858.
CUMBERLAND, HOK	SR 1102 (GILLIS HILL ROAD)	NCDOT	FROM SR 1418 (LINDSAY ROAD) TO NORTH OF SR 1112 (STONEY POINT ROAD). WIDEN TO FOUR LANES.	1.21	Highway	STI (Prioritization)	6, 8	Fayetteville Area MPO	U-5798B	Division 6, 8	Т	2024	\$3,700,000	2024	\$710,000	2026	\$15,500,000			\$19,910,000	RIGHT-OF-WAY IN PROGRESS.

			BASIC PROJECT INFORMATION											FIS	CAL YEAR PROJECT PH	ASE SCHEDULED TO	START				
COUNTY(S)	ROUTE/CITY	RESPONSIBLE AGENCY	DESCRIPTION	LENGTH (MILES)	MODE	FUNDING PROGRAM	DIVISION(S)	MPOs/RPOs	PROJECT ID	STI CATEGORY FUNDED	FUNDING SOURCE (SEE FUNDING SOURCES TAB FOR MORE INFO)	RIGHT-OF-WAY PROJECTED SCHEDULE	TOTAL REMAINING FUNDS NEEDED FOR RIGHT-OF-WAY	UTILITIES PROJECTED SCHEDULE	TOTAL REMAINING FUNDS NEEDED FOR UTILITIES	CONSTRUCTION PROJECTED SCHEDULE	TOTAL REMAINING FUNDS NEEDED FOR CONSTRUCTION	PROJECTED SCHEDULE FOR OTHER ACTIVITIES	TOTAL REMAINING FUNDS FOR OTHER ACTIVITIES	TOTAL REMAINING FUNDS NEEDED	COMMENT
RANDOLPH	US 64	NCDOT	ASHEBORO BYPASS TO EAST OF 1-73 / 1-74 / US 220 IN ASHEBORO. WIDEN TO A FOUR LANE DIVIDED FACILITY, RECONSTRUCT INTERCHANGE AT INC 49, MODIFY INTERCHANGE AT 1-73 / 1-74 / US 220 AND REPLACE BRIDGE 750171 OVER US 64 AND NC 49.	2.31	Highway	STI (Prioritization)	8	Piedmont Triad RPO	U-5813	Region E	NHP	2021	\$7,967,000	2021	\$3,000,000	2024	\$62,200,000			\$73,167,000	RIGHT OF WAY IN PROGRESS.
MOORE	US 15 / US 501 / NC 211	NCDOT	US 1 (SANDHILLS BOULEVARD) IN ABERDEEN TO BRUCEWOOD ROAD IN SOUTHERN PINES. ACCESS MANAGEMENT IMPROVEMENTS.	1.24	Highway	STI (Prioritization)	8	Central Pines RPO	U-5814	Region E	Т	2023	\$11,500,000	2023	\$1,250,000	2025	\$24,000,000			\$36,750,000	RIGHT-OF-WAY IN PROGRESS; COORDINATE WITH U-5815
MOORE	US 1 (SANDHILLS BOULEVARD)	NCDOT	SR 1112 (ROSELAND ROAD) IN ABERDEEN TO OLD US 1 IN SOUTHERN PINES. ACCESS MANAGEMENT IMPROVEMENTS.	2.9	Highway	STI (Prioritization)	8	Central Pines RPO	U-5815	Region E											COORDINATE WITH U-5814
MOORE	US 1 (SANDHILLS BOULEVARD)	NCDOT	SR 1112 (ROSELAND ROAD) TO KNIGHT STREET IN ABERDEEN.	0.58	Highway	STI (Prioritization)	8	Central Pines RPO	U-5815A	Region E	T	2025	\$700,000	2025	\$1,600,000	2027	\$4,401,000			\$6,701,000	
MOORE	US 1 (SANDHILLS BOULEVARD)	NCDOT	KNIGHT STREET IN ABERDEEN TO OLD US 1 IN SOUTHERN PINES, TO INCLUDE SR 1112 (ROSELAND ROAD) REALIGNMENT AT US1 AND RADII IMPROVEMENT I AT US 15 / US 501 / NC 211.	2 36	Highway	STI (Prioritization)	8	Central Pines RPO	U-5815B	Region E	Т	2023	\$6,650,000			2025	\$37,601,000			\$44,251,000	RIGHT-OF-WAY IN PROGRESS
MOORE	US 1 (SANDHILLS BOULEVARD)	NCDOT	KNIGHT STREET IN ABERDEEN TO OLD US 1 IN SOUTHERN PINES. RELOCATE WATER TRANSMISSION LINE.	2.36	Highway	STI (Prioritization)	8	Central Pines RPO	U-5815BA	Region E	Т					2023	\$17,900,000	1		\$17,900,000	
HOKE	SR 1406 (ROCKFISH ROAD); NEW ROUTE (GILLIS HILL RO	NCDOT	SR 1406 (ROCKFISH ROAD) FROM SR 1003 (CAMDEN ROAD) TO NORTH OF WESTFIELD DRIVE AND GILLIS HILL ROAD EXTENSION FROM NORTH OF WESTFIELD DRIVE TO SR 1418 (INNDSAY ROAD), WIDEN TO MULTI-LANES, PART ON NEW LOCATION.		Highway	STI (Prioritization)	8	Fayetteville Area MPO	U-5857	Division 8	Т	2027	\$18,000,000	2027	\$5,700,000	2029	\$46,001,000			\$69,701,000	COORDINATE WITH U-5753 AND U-5798.
RANDOLPH, GUILFORD	SR 1595 / SR 4053 (SURRETT DRIVE)	NCDOT	I-85 IN TRINITY TO SR 1300 (WEST FAIRFIELD ROAD) IN HIGH POINT. WIDEN TO MULTI-LANES.	3.22	Highway	STI (Prioritization)	7, 8	High Point Urban Area MPO	U-5864	Division 7, 8	BGANY	2026	\$5,063,000	2026	\$5,100,000	2029	\$23,700,000			\$33,863,000	
LEE	US 1 / US 15 / US 501	NCDOT	US 15 / US 501 (WHITE HILL ROAD) / SR 1179 (ROCKY FORK CHURCH ROAD) TO SOUTH OF SR 1198 (BRYAN DRIVE). UPGRADE TO REDUCED CONFLICT INTERSECTIONS.	2.17	Highway	STI (Prioritization)	8	Central Pines RPO	U-5975	Region E	Т	2023	\$4,100,000	2023	\$3,300,000	2026	\$29,899,000			\$37,299,000	COORDINATE WITH U-5727. RIGHT-OF-WAY IN PROGRESS
MOORE	US 15 / US 501	NCDOT	SR 1905 (VOIT GILMORE LANE) IN SOUTHERN PINES TO ST 1208 PAGE ROAD IN PINEHURST. UPGRADE SR 1208 INTERSECTION AND CONSTRUCT IMPROVEMENTS TO PINEHURST TRAFFIC CIRCLE AND APPROACHES.	R 2.3	Highway	STI (Prioritization)	8	Central Pines RPO	U-5976	Division 8	Т	2028	\$25,800,000	2028	\$630,000	2030	\$30,971,000				BUILD NC BONDS: \$10 MILLION FOR CONSTRUCTION - PAYBACK 2030-2044 (FY 2026 / YR 8 SALE)
SCOTLAND	US 15 / US 401	NCDOT	SOUTH CAROLINA STATE LINE TO SOUTH OF SR 1105 (TURNPIKE ROAD) IN LAURINBURG. WIDEN TO MULTI- LANES.	3.44	Highway	STI (Prioritization)	8	Lumber River RPO	U-5977	Region E	Т	2028	\$7,700,000	2028	\$3,000,000	2030	\$22,000,000			\$32,700,000	
RANDOLPH	US 220 BUSINESS	NCDOT	SR 2123 (CAUDLE ROAD) TO SR 2270 (US 311 EXTENSION) IN RANDLEMAN. WIDEN TO 4-LANE DIVIDED FACILITY.	0.72	Highway	STI (Prioritization)	8	Piedmont Triad RPO	U-6006	Division 8	Т	2024	\$1,000,000	2024	\$2,748,000	2027	\$8,499,000			\$12,247,000	COORDINATE WITH R-5956
RANDOLPH	US 220 BUSINESS (SOUTH FAYETTEVILLE STREET)	NCDOT	SOUTH OF SR 2915 (RIDGE STREET) TO SOUTH OF SR 145: (WALKER AVENUE) IN ASHEBORO. CONSTRUCT RIGHT TURN LANE ON SR 2915, CONSTRUCT LEFT-OVERS AT SR 1154 (COUNTRY CLUB DRIVE) / SR 2800 (ATLANTIC AVENUE), AND REDUCE NUMBER OF LANES FROM SR 2800 TO SOUTH OF SR 1453.	0.47	Highway	STI (Prioritization)	8	Piedmont Triad RPO	U-6007	Division 8	Т			2022	\$300,000	2024	\$1,400,000			\$1,700,000	RIGHT-OF-WAY IN PROGRESS
RICHMOND	US 1 (PROPOSED) /SR 1516 (GREENE STREET)	NCDOT	US 220 TO US 1 IN ROCKINGHAM. WIDEN TO 3-LANE FACILITY AND RE-ROUTE US 1 ALONG PROJECT.	0.54	Highway	STI (Prioritization)	8	Lumber River RPO	U-6027	Division 8	T	2024	\$2,100,000	2024	\$2,000,000	2028	\$4,700,000			\$8,800,000	
RANDOLPH	NC 62	NCDOT	SR 3252 (SURRETT DRIVE) IN TRINITY TO SR 1009 (NORTH MAIN STREET) IN ARCHDALE. MODERNIZE ROADWAY.	3.18	Highway	STI (Prioritization)	8	High Point Urban Area MPO	U-6191	Division 8	Т	2028	\$5,701,000	2028	\$4,700,000	2030	\$12,400,000			\$22,801,000	
CHATHAM, ORANGE	US 15 / US 501	NCDOT	US 64 BYPASS TO SR 1919 (SMITH LEVEL ROAD). CONVERT REMAINING NON-SYNCHRONIZED SECTIONS OF FACILITY TO SYNCHRONIZED STREET.	F 10.46	Highway	STI (Prioritization)	7,8	Central Pines RPO, Durham-Chapel Hill-Carrboro MPO	U-6192	Division 7, 8	Т	2028	\$9,299,000	2028	\$30,000,000	2031	\$78,400,000	1		\$117,699,000	
SCOTLAND	COMMONWEALTH AVENUE	LAURINBURG	REPLACE BRIDGE 820081 OVER LEITH CREEK WITH CULVERT IN LAURINBURG.	0.25	Highway	Transition	8	Lumber River RPO	B-5003	Pre-STI (Transition)											UNDER CONSTRUCTION BY CITY OF LAURINBURG - MUNICIPAL BRIDGE
MONTGOMERY	NC 24 / NC 27	NCDOT	TROY BYPASS, WEST OF SR 1138 (DAIRY ROAD) TO EAST OF LITTLE RIVER. FOUR LANES, PART ON NEW LOCATION.	5.42	Highway	Transition	8	Piedmont Triad RPO	R-0623	Pre-STI (Transition)											UNDER CONSTRUCTION
RICHMOND	US 220 BYPASS / FUTURE I-73 / FUTURE I-74	NCDOT	ROCKINGHAM BYPASS, 0.2 MILES SOUTHWEST OF SR 1304 (HARRINGTON ROAD) TO I-73 / I-74 INTERCHANGE SOUTH OF ELLERBE	0.84	Highway	Transition	8	Lumber River RPO	R-3421C	Pre-STI (Transition)											UNDER CONSTRUCTION
RANDOLPH	RANDOLPH- MONTGOMERY RESTORE	RANDOLPH- MONTGOMERY RESTORE	PURCHASE ADDITIONAL 20-FOOT LIGHT TRANSIT VEHICLES.		Public Fransportation (Transit)	Capital (Non-STI)	8	Piedmont Triad RPO	TA-6670	Region E											IN ACQUISITION
MONTGOMERY	RANDOLPH- MONTGOMERY RESTORE	RANDOLPH- MONTGOMERY RESTORE	PURCHASE 20-FT LIGHT TRANSIT VEHICLES FOR SERVICE EXPANSION.	-	Public Fransportation (Transit)	Capital (Non-STI)	8	Piedmont Triad RPO	TA-6671	Region E											IN ACQUISITION
WILSON, LEE, ROWAN, BRUNSWICK, NEW HANOVER, PENDER, JOHNSTON, ALAMANCE, ROCKINGHAM, MCDOWELL, MONTGOMERY, EDGECOMBE, FRANKLIN, GRANVILLE, NASH, RANDOLPH, VANCE, WARREN	INTEGRATED MOBILITY DIVISION		THE PROJECT WILL EXPAND ON-DEMAND TRANSIT SERVICES FOR UP TO 11 RURAL COMMUNITIES ACROSS NORTH CAROLINA. THIS PROJECT WILL EMPLOY TWO PRIMARY ON-DEMAND SERVICE MODELS: SOFTWARE AS A SERVICE (SAAS) AND TURNKEY, ALSO REFERRED TO AS TRANSPORTATION AS A SERVICE (TAAS).		Public Fransportation (Transit)	Capital (Non-STI)	3, 4, 5, 7, 8, 9	Wilmington Urban Area MPO, Upper Coastal Plain RPO, Piedmont Triad RPO, Greensboro Urban Area MPO, Winston-Salem Urban Area MPO, Kerr-Tar RPO, Foothills RPO	TC-0031	Public Transit	L, RTAP, S							2024	\$25,000	\$25,000	

			BASIC PROJECT INFORMATIO	ON								1	FIS	CAL YEAR PROJECT PH	ASE SCHEDULED TO S	TART	1			
COUNTY(S)	ROUTE/CITY	RESPONSIBLE AGENCY	DESCRIPTION	LENGTH (MILES) MODE	FUNDING PROGRAM	DIVISION(S)	MPOs/RPOs	PROJECT ID	STI CATEGORY FUNDED	FUNDING SOURCE (SEE FUNDING SOURCES TAB FOR MORE INFO)	RIGHT-OF-WAY PROJECTED SCHEDULE	TOTAL REMAINING FUNDS NEEDED FOR RIGHT-OF-WAY	UTILITIES PROJECTED SCHEDULE	TOTAL REMAINING FUNDS NEEDED FOR UTILITIES	CONSTRUCTION PROJECTED SCHEDULE	TOTAL REMAINING FUNDS NEEDED FOR CONSTRUCTION	PROJECTED SCHEDULE FOR OTHER ACTIVITIES	TOTAL REMAINING FUNDS FOR OTHER ACTIVITIES	TOTAL REMAINING FUNDS NEEDED	COMMENT
DAVIDSON, GUILFORD, RANDOLPH	HIGH POINT TRANSIT SYSTEM / HI- TRAN	HIGH POINT TRANSIT SYSTEM / HI-TRAN	SAFETY & SECURITY - MIN. 1% SET ASIDE	Public Transportation (Transit)	n Capital (Non-STI)	7, 8, 9	High Point Urban Area MPO	TS-5113	Public Transit	5307, L							2020	\$64,000	\$64,000	FUNDS AUTHORIZED IN PROGRESS
RANDOLPH, DAVIDSON, GUILFORD	HIGH POINT TRANSIT SYSTEM / HITRAN	HIGH POINT TRANSIT SYSTEM / HI-TRAN	OPERATING ASSISTANCE	Public Transportation (Transit)	n Miscellaneous/Other	7, 8, 9	High Point Urban Area MPO	TO-4790	Public Transit	5307, L, SMAP							2020	\$11,516,000	\$11,516,000	FUNDS AUTHORIZED IN PROGRESS
HOKE	HOKE COUNTY	HOKE COUNTY	OPERATING ASSISTANCE FY20-21	Public Transportation (Transit)	n Miscellaneous/Other	8	Fayetteville Area MPO	TO-6157	Public Transit	5307, L							2020	\$932,000	\$932,000	
RANDOLPH	ON SYSTEM (RCATS)		ASHEBORO FLEXIBLE (DEVIATED) ROUTE TRANSIT LAUNCH.	Public Transportation (Transit)	NCDOT Selected (Other Selection Process	8	Piedmont Triad RPO	TN-0001	Exempt	FED							2024	\$733,000	\$733,000	
CUMBERLAND, MOORE, ANSON, HOKE, RICHMOND, UNION	COACH AMERICA	COACH AMERICA	INTERCITY BUS - CHARLOTTE TO WILMINGTON	Public Transportation (Transit)	Operations and Maintenance	6, 8, 10		TI-6102	Public Transit	5311, L, S							2020	\$2,584,000	\$2,584,000	FUNDS AUTHORIZED IN PROGRESS
CHATHAM	CHATHAM TRANSIT NETWORK	CHATHAM TRANSIT NETWORK	ADMINISTRATION	Public Transportation (Transit)	Operations and Maintenance	8	Central Pines RPO	TK-6117	Public Transit	5311, L, S							2020	\$944,000	\$944,000	FUNDS AUTHORIZED IN PROGRESS
LEE	LEE COUNTY	LEE COUNTY	ADMINISTRATION	Public Transportation (Transit)	Operations and Maintenance	8	Central Pines RPO	TK-6140	Public Transit	5311, L, S							2020	\$632,000	\$632,000	FUNDS AUTHORIZED IN PROGRESS
MOORE	MOORE COUNTY	MOORE COUNTY	ADMINISTRATION	Public Transportation (Transit)	Operations and Maintenance	8	Central Pines RPO	TK-6147	Public Transit	5311, L, S							2020	\$964,000	\$964,000	FUNDS AUTHORIZED IN PROGRESS
MONTGOMERY, RANDOLPH	REGIONAL COORDINATED AREA TRANSPORTION	REGIONAL COORDINATED AREA TRANSPORTION	ADMINISTRATION	Public Transportation (Transit)	Operations and Maintenance	8	Piedmont Triad RPO	TK-6156	Public Transit	5311, L, S							2020	\$1,392,000	\$1,392,000	FUNDS AUTHORIZED IN PROGRESS
SCOTLAND	SCOTLAND COUNTY	SCOTLAND COUNTY	ADMINISTRATION	Public Transportation (Transit)	Operations and Maintenance	8	Lumber River RPO	TK-6163	Public Transit	5311, L, S							2020	\$460,000	\$460,000	FUNDS AUTHORIZED IN PROGRESS
WAKE, LEE, VANCE	CSX S-LINE	CSX S-LINE	SANFORD TO HENDERSON. TRANSIT-ORIENTED- DEVELOPMENT PLANNING.	Public Transportation (Transit)	n Planning	5, 8	Capital Area MPO, Kerr-Tar RPO, Central Pines RPO	TU-0004	Public Transit	FED, L, S							2021	\$1,505,000		"FED" FUNDING REFLECTS FEDERAL TRANSIT ADMINISTRATION (FTA) TRANSIT-ORIENTED DEVELOPMENT (TOD) GRANT FUNDS
FRANKLIN, LEE, VANCE, WARREN, WAKE	INTEGRATED MOBILITY DIVISION	LINK TRANSIT	THIS PLANNING PROJECT WILL FUND THE PLANNING OF MOBILITY HUBS IN SEVEN COMMUNITIES ALONG THE S-LINE PASSENGER RAIL CORRIDOR. PARTICIPATING COMMUNITIES INCLUDE SANFORD, APEX, WAKE FORES YOUNGSVILLE, HENDERSON, FRANLINTON, AND NORLINA. PLANNING ACTIVITES INCLUDE FEASIBILLITY AND SITE ASSESSMENTS FOR ALL PARTNER COMMUNITIES, AND NATIONAL ENVIRONMENT POLICY ACT (NEPA) COMPLIANCE AND PRELIMINARY ENGINEERING FOR THREE COMMUNITIES.	T, Public Transportation (Transit)	n Planning	5, 8	STATEWIDE PROJECT	TU-0016	Public Transit	5307, DP, L							2023	\$5,170,000	\$5,170,000	DP FUNDING REPRESENTS RAISE GRANT FUNDS
GUILFORD, DAVIDSON, RANDOLPH	SYSTEM / HI-TRAN HIGH POINT TRANSIT	SYSTEM / HI-TRAN HIGH POINT TRANSIT	ROUTINE CAPITAL - BUS STOP SHELTERS, BENCHES, SHO EQUIPMENT, SPARE PARTS, ENGINES, FAREBOX, SERVIC VEHICLES, ETC (\$40K CAPITAL COST OF CONTRACTING)	E Transportation	Routine Capital and Preventive Maintenance	7, 8, 9	High Point Urban Area MPO	TG-4814	Public Transit	5307, L							2020	\$916,000	\$916,000	FUNDS AUTHORIZED IN PROGRESS
MECKLENBURG, ALAMANCE, CABARRUS, CUMBERLAND, DAVIDSON, GUILFORD, HARNETT HOKE, IREDELL, ORANGE, UNION	STATEWIDE	NCDOT	URBANIZED FORMULA PROGRAM FUNDS MANAGED BY NCDOT FOR ORANGE, ALAMANCE, DAVIDSON, GUILFORD, CABARRU IREDELL, HOKE, CUMBERLAND, HARNETT, UNION, MECKLENBURG TRANSPORTATION SYSTEMS – CAPITAL PROGRAM	(Transportation	Routine Capital and Preventive Maintenance		Charlotte Regional TPO, Cabarrus- Rowan MPO, Burlington-Graham MPO, Fayetteville Area MPO, High Point Urban Area MPO, Winston- Salem Urban Area MPO	TG-6187	Public Transit	5307, L							2020	\$2,438,000	\$2,438,000	
CHATHAM	VARIOUS	CHATHAM TRANSIT NETWORK	CHATHAM TRANSIT NETWORK. PURCHASE 3 NEW RAMI EQIPPED MINIVANS.	P- Public Transportation (Transit)	n STI (Prioritization)	8	Central Pines RPO, Durham-Chapel Hill-Carrboro MPO	TA-6719	Division 8	L, T							2021	\$141,000	\$141,000	
FORSYTH, GUILFORD, RANDOLPH	PIEDMONT AUTHORITY FOR REGIONAL TRANSPORTATION	PIEDMONT AUTHORITY FOR REGIONAL TRANSPORTATION	PURCHASE VEHICLES FOR VANPOOL FLEET EXPANSION.	Public Transportation (Transit)	n STI (Prioritization)	7, 8, 9	Winston-Salem Urban Area MPO, Greensboro Urban Area MPO, High Point Urban Area MPO	TA-6722	Division 7, 8, 9	L, T					2021	\$100,000			\$100,000	
SCOTLAND	CSX	CSXT RR	RAIL SPUR FOR INDUSTRIAL ACCESS. CONSTRUCT SPINE TRACK AND TURNOUTS, AND REHABILITATE EXISTING TRACK SECTIONS.	Rail	Economic Development	8	Lumber River RPO	P-5724	Division 8											UNDER CONSTRUCTION; THIS IS AN ECONOMIC DEVELOPMENT PROJECT FOR CSX; "O" FUNDING INCLUDES PARTICIPATIOI BY NORTH CAROLINA RAILROAD, LAURINBURG-MAXTON AIRPORT, RAIL INDUSTRIIAL ACCESS PROGRAM, AND COMMUNITY DEVELOPMENT BLOCK GRANT PROGRAM
GUILFORD, DAVIDSON, ROWAN, ALAMANCE, CABARRUS, ORANGE, WAKE, DURHAM, MECKLENBURG, RANDOLPH	PIEDMONT CORRIDOR	NCDOT	TRAIN 74 / 75 OPERATIONS BETWEEN CHARLOTTE AND RALEIGH, EQUIPMENT AND CAPITAL YARD MAINTENAN FACILITY.		Other	5, 7, 8, 9, 10	Cabarrus-Rowan MPO, High Point Urban Area MPO, Durham-Chapel Hill-Carrboro MPO, Burlington- Graham MPO, Greensboro Urban Area MPO, Capital Area MPO, Charlotte Regional TPO	P-2918	Exempt	CMAQ, S							2021	\$26,618,000	\$26,618,000	"S" FUNDING REFLECTS STATE RAIL FUNDS

			BASIC PROJECT INFORMATIO	N .						1			FISC	AL YEAR PROJECT PH	ASE SCHEDULED TO S	TART				
COUNTY(S)	ROUTE/CITY	RESPONSIBLE AGENCY	DESCRIPTION	LENGTH (MILES) MODE	FUNDING PROGRAM	DIVISION(S)	MPOs/RPOs	PROJECT ID	STI CATEGORY FUNDED	FUNDING SOURCE (SEE FUNDING SOURCES TAB FOR MORE INFO)	RIGHT-OF-WAY PROJECTED SCHEDULE	TOTAL REMAINING FUNDS NEEDED FOR RIGHT-OF-WAY	UTILITIES PROJECTED SCHEDULE	TOTAL REMAINING FUNDS NEEDED FOR UTILITIES	CONSTRUCTION PROJECTED SCHEDULE	TOTAL REMAINING FUNDS NEEDED FOR CONSTRUCTION		TOTAL REMAINING FUNDS FOR OTHER ACTIVITIES	TOTAL REMAINING FUNDS NEEDED	COMMENT
UILFORD, AVIDSON, ROWAN, LAMANCE, ABARRUS, ORANGE, PIEI IAKE, DURHAM, IECKLENBURG, ANDOLPH	EDMONT CORRIDOR	NCDOT	EQUIPMENT REBUILD - 2 F59PHI LOCOMOTIVES	Rail	Other	5, 7, 8, 9, 10	Cabarrus-Rowan MPO, High Point Urban Area MPO, Durham-Chapel Hill-Carrboro MPO, Burlington- Graham MPO, Greensboro Urban Area MPO, Capital Area MPO, Charlotte Regional TPO	P-2918A												IN PROGRESS
LFORD, //IDSON, ROWAN, .MANCE, siarrus, Orange, KE, DURHAM, CKLENBURG, NDOLPH	EDMONT CORRIDOR	NCDOT	PURCHASE 2 USED LOCOMOTIVES	Rail	Other	5, 7, 8, 9, 10	Cabarrus-Rowan MPO, High Point Urban Area MPO, Durham-Chapel Hill-Carrboro MPO, Burlington- Graham MPO, Greensboro Urban Area MPO, Capital Area MPO, Charlotte Regional TPO	P-2918B												COMPLETE
LFORD, I/IDSON, ROWAN, IMANCE, SARRUS, ORANGE, KE, DURHAM, CKLENBURG, NDOLPH	EDMONT CORRIDOR	NCDOT	EQUIPMENT REHABILITATION - 3 LOCOMOTIVES	Rail	Other	5, 7, 8, 9, 10	Cabarrus-Rowan MPO, High Point Urban Area MPO, Durham-Chapel Hill-Carrboro MPO, Burlington- Graham MPO, Greensboro Urban Area MPO, Capital Area MPO, Charlotte Regional TPO	P-2918C												IN PROGRESS
LFORD, //IDSON, ROWAN, MANCE, :ARRUS, ORANGE, KE, DURHAM, CKLENBURG, IDOLPH	EDMONT CORRIDOR	NCDOT	EQUIPMENT REHABILITATION - 3 PASSENGER CARS	Rail	Other	5, 7, 8, 9, 10	Cabarrus-Rowan MPO, High Point Urban Area MPO, Durham-Chapel Hill-Carrboro MPO, Burlington- Graham MPO, Greensboro Urban Area MPO, Capital Area MPO, Charlotte Regional TPO	P-2918D												COMPLETE
LFORD, //IDSON, ROWAN, .MANCE, BARRUS, ORANGE, KE, DURHAM, CKLENBURG, NDOLPH	EDMONT CORRIDOR	NCDOT	PASSENGER TRAIN SECURITY SYSTEM, CCTV DATA NETWORK AND GENERATORS	Rail	Other	5, 7, 8, 9, 10	Cabarrus-Rowan MPO, High Point Urban Area MPO, Durham-Chapel Hill-Carrboro MPO, Burlington- Graham MPO, Greensboro Urban Area MPO, Capital Area MPO, Charlotte Regional TPO	P-2918E												IN PROGRESS
ILFORD, VIDSON, ROWAN, IMANCE, SARRUS, ORANGE, PIEI IKE, DURHAM, CKLENBURG, NDOLPH	EDMONT CORRIDOR	NCDOT	PURCHASE 4 USED PASSENGER CARS AND REHABILITATE 7 PASSENGER CARS	E Rail	Other	5, 7, 8, 9, 10	Cabarrus-Rowan MPO, High Point Urban Area MPO, Durham-Chapel Hill-Carrboro MPO, Burlington- Graham MPO, Greensboro Urban Area MPO, Capital Area MPO, Charlotte Regional TPO	P-2918G												IN PROGRESS
LFORD, PIDSON, ROWAN, MANCE, ARRUS, ORANGE, PIEI KE, DURHAM, CKLENBURG, IDOLPH	EDMONT CORRIDOR	NCDOT	EQUIP 9 STATIONS AND PLATFORMS WITH ADA/FRA PID	DS Rail	Other	5, 7, 8, 9, 10	Cabarrus-Rowan MPO, High Point Urban Area MPO, Durham-Chapel Hill-Carrbor MPO, Burlington- Graham MPO, Greensboro Urban Area MPO, Capital Area MPO, Charlotte Regional TPO	P-2918I												IN PROGRESS
ATHAM, NTGOMERY, ORE, RANDOLPH, KE, LEE, HMOND, DTLAND	RIOUS	NCDOT	TRAFFIC SEPARATION STUDY IMPLEMENTATION AND CLOSURES IN DIVISION 8.	Rail	Rail-Highway Grade Crossing Closure	8	Lumber River RPO, Central Pines RPO, Piedmont Triad RPO, High Point Urban Area MPO, Durham- Chapel Hill-Carrboro MPO	RC-2008	Division 8											PROGRAMMED FOR PRELIMINARY ENGINEERING ONLY. INDIVIDUAL PRO AND FUNDING TO BE REQUESTED IN T FUTURE AS NEEDED.
THAM, NTGOMERY, DRE, RANDOLPH, IE, LEE, IMOND, TLAND	RIOUS	NCDOT	HIGHWAY-RAIL GRADE CROSSING SAFETY IMPROVEMENTS IN DIVISION 8.	Rail	Rail-Highway Grade Crossing Improvement	8	Lumber River RPO, Central Pines RPO, Piedmont Triad RPO, High Point Urban Area MPO, Durham- Chapel Hill-Carrboro MPO	RX-2008	Division 8											
THAM SR :	1916 (CORINTH ROAD)	NCDOT	CSX CROSSING 630723C NEAR HAYWOOD. INSTALL ACTIVE WARNING DEVICES.	Rail	Rail-Highway Grade Crossing Improvement	8	Central Pines RPO	RX-2008A	Division 8	RR					2024	\$800,000			\$800,000	
OORE LS ((SOUTH STREET)	NCDOT	ACWR CROSSING 722526U IN ABERDEEN. CONSTRUCT SAFETY IMPROVEMENTS.	Rail	Rail-Highway Grade Crossing Improvement	8	Central Pines RPO	RX-2008B	Division 8	RR					2024	\$1,832,000			\$1,832,000	
HMOND SR :	1925 (BILTMORE DRIVE)	NCDOT	CSX CROSSING 630856U IN ROCKINGHAM. CONSTRUCT SAFETY IMPROVEMENTS.	Rail	Rail-Highway Grade	8	Lumber River RPO	RX-2008C	Division 8	RR					2024	\$446,000			\$446,000	
KE SR:	1003 (ARABIA ROAD)	NCDOT	AR CROSSING 847348H IN DUNDARRACH. CONSTRUCT	Rail	Rail-Highway Grade	8	Lumber River RPO	RX-2008D	Division 8	RR					2024	\$345,000			\$345,000	
	1 BUSINESS (CARTHAGE STREE		SAFETY IMPROVEMENTS. ATW CROSSING 721059F IN SANFORD. CONSTRUCT	Rail	Crossing Improvement Rail-Highway Grade	8	Central Pines RPO	RX-2008E	Division 8	RR					2025	\$450,000			\$450,000	
	HARLOTTE AVENUE)		SAFETY IMPROVEMENTS.		Crossing Improvement	1 -	1	1	1	1	1	1	1	1	1	÷ .55,566	1		÷ .00,000	İ

			BASIC PROJECT INFORMATION											FISC	CAL YEAR PROJECT PH	ASE SCHEDULED TO S	TART			
COUNTY(S)	ROUTE/CITY	RESPONSIBLE AGENCY	DESCRIPTION	LENGTH (MILES)	MODE	FUNDING PROGRAM	DIVISION(S)	MPOs/RPOs	PROJECT ID	STI CATEGORY FUNDED	FUNDING SOURCE (SEE FUNDING SOURCES TAB FOR MORE INFO)	RIGHT-OF-WAY PROJECTED SCHEDULE	TOTAL REMAINING FUNDS NEEDED FOR RIGHT-OF-WAY	UTILITIES PROJECTED SCHEDULE	TOTAL REMAINING FUNDS NEEDED FOR UTILITIES	CONSTRUCTION PROJECTED SCHEDULE	TOTAL REMAINING FUNDS NEEDED FOR CONSTRUCTION	TOTAL REMAINING FUNDS FOR OTHER ACTIVITIES	TOTAL REMAINING FUNDS NEEDED	COMMENT
CHATHAM, MONTGOMERY, MOORE, RANDOLPH, HOKE, LEE, RICHMOND, SCOTLAND	VARIOUS	NCDOT	HIGHWAY-RAIL GRADE CROSSING SAFETY IMPROVEMENTS IN DIVISION 8.		Rail	Rail-Highway Grade Crossing Improvement	8	Lumber River RPO, Central Pines RPO, Piedmont Triad RPO, High Point Urban Area MPO, Durham- Chapel Hill-Carrboro MPO	RX-2408											PROGRAMMED FOR PRELIMINARY ENGINEERING ONLY. INDIVIDUAL PROJECTS AND FUNDING TO BE REQUESTED IN THE FUTURE AS NEEDED.
MONTGOMERY	US 220 ALT (MAIN STREET)	NCDOT	IMPROVEMENTS TO ACWR CROSSING 466027X IN STAR.		Rail	Rail-Highway Grade Crossing Improvement	8	Piedmont Triad RPO	RX-2408A	Division 8	RR					2026	\$400,000		\$400,000	
MONTGOMERY	ELDORADO STREET	NCDOT	IMPROVEMENTS TO ACWR CROSSING 728934A IN TROY.		Rail	Rail-Highway Grade Crossing Improvement	8	Piedmont Triad RPO	RX-2408B	Division 8	RR					2027	\$400,000		\$400,000	
GUILFORD, DAVIDSON, ROWAN, ALAMANCE, CABARRUS, ORANGE, WAKE, DURHAM, MECKLENBURG, RANDOLPH	PIEDMONT CORRIDOR	NCDOT	PURCHASE AND REFURBISH RAIL CARS FOR PIEDMONT SERVICE EXPANSION.		Rail	STI (Prioritization)	5, 7, 8, 9, 10	Cabarrus-Rowan MPO, High Point Urban Area MPO, Durham-Chapel Hill-Carrboro MPO, Burlington- Graham MPO, Greensboro Urban Area MPO, Capital Area MPO, Charlotte Regional TPO	P-5719											"DP" FUNDING REFLECTS FEDERAL-STATE PARTNERSHIP FOR STATE OF GOOD REPAIR GRANT







Rowan Stokes

			BASIC PROJECT INFORMATION	ı										FIS	CAL YEAR PROJECT PHA	SE SCHEDULED TO S	TART				
COUNTY(S)	ROUTE/CITY	RESPONSIBLE AGENCY	DESCRIPTION	LENGTH (MILES)	MODE	FUNDING PROGRAM	DIVISION(S)	MPOs/RPOs	PROJECT ID	STI CATEGORY FUNDED	FUNDING SOURCE (SEE FUNDING SOURCES TAB FOR MORE INFO)	RIGHT-OF-WAY PROJECTED SCHEDULE	TOTAL REMAINING FUNDS NEEDED FOR RIGHT-OF-WAY	UTILITIES PROJECTED SCHEDULE	TOTAL REMAINING FUNDS NEEDED FOR UTILITIES	CONSTRUCTION PROJECTED SCHEDULE	TOTAL REMAINING FUNDS NEEDED FOR CONSTRUCTION	PROJECTED SCHEDULE FOR OTHER ACTIVITIE	TOTAL REMAINING FUNDS FOR OTHER ACTIVITIES	TOTAL REMAINING FUNDS NEEDED	COMMENT
FORSYTH	SMITH REYNOLDS AIRPORT (INT)	SMITH REYNOLDS AIRPORT (INT)	ACQUIRE LAND AND CLEAR TERRAIN OBSTRUCTIONS EAS' OF RUNWAY 15-33 TO DRAIN AND GRADE MATERIAL IN PLACE.	T	Aviation	STI (Prioritization)	9	Winston-Salem Urban Area MPO	AV-5738	Division 9	Т					2031	\$2,450,000			\$2,450,000	RIGHT-OF-WAY IN PROGRESS BY AIRPORT
DAVIDSON	DAVIDSON COUNTY AIRPORT (EXX)	DAVIDSON COUNTY AIRPORT (EXX)	UPGRADE AND STRENGTHEN RUNWAY TO ACCOMMODATE LARGER PRIVATE AIRCRAFT.		Aviation	STI (Prioritization)	9	High Point Urban Area MPO	AV-5831	Division 9	T					2022	\$14,551,000			\$14,551,000	UNDER CONSTRUCTION. TO BE LET WITH AV- 5900.
FORSYTH	AIRPORT (INT) SMITH REYNOLDS	SMITH REYNOLDS AIRPORT (INT)	CONSTRUCT NEW TAXILANE.		Aviation	STI (Prioritization)	9	Winston-Salem Urban Area MPO	AV-5832	Division 9	T					2025	\$15,700,000			\$15,700,000	
DAVIDSON	DAVIDSON COUNTY AIRPORT (EXX)	DAVIDSON COUNTY AIRPORT (EXX)	UPGRADE TAXIWAY AND APRON.		Aviation	STI (Prioritization)	9	High Point Urban Area MPO	AV-5900	Division 9											UNDER CONSTRUCTION, LET WITH AV-5831. FUNDING SHOWN UNDER PROJECT AV-5831
FORSYTH	SR 4278 (SOUTH CHERRY STREET)	KERNERSVILLE	OAKHURST STREET TO HOLY CROSS CHURCH IN KERNERSVILLE. CONSTRUCT FIVE-FOOT SIDEWALK.	0.4	Bike & Ped	Locally Selected	9	Winston-Salem Urban Area MPO	BL-0014	Division 9	BGANY, BGDA, L	2024	\$145,000			2025	\$2,257,000	2022	\$361,000	\$2,763,000	CON FUND SWAP FROM BGDA TO BGANY ON 10-3-2022
FORSYTH	BROAD STREET	KERNERSVILLE	SR 4309 (EAST MOUNTAIN STREET) TO HARMON LANE IN KERNERSVILLE. CONSTRUCT FIVE-FOOT SIDEWALK	0.17	Bike & Ped	Locally Selected	9	Winston-Salem Urban Area MPO	BL-0015	Division 9	BGDA, L	2025	\$99,000			2026	\$964,000	2025	\$47,000	\$1,110,000	
FORSYTH	HARMON LANE	KERNERSVILLE	SR 4315 (SOUTH MAIN STREET) TO BROAD STREET IN KERNERSVILLE. CONSTRUCT FIVE-FOOT SIDEWALK.	0.25	Bike & Ped	Locally Selected	9	Winston-Salem Urban Area MPO	BL-0016	Division 9	BGDA, L	2024	\$79,000	2024	\$19,000	2025	\$346,000	2024	\$10,000	\$454,000	
FORSYTH	SOUTHERN STREET GREENWAY	KERNERSVILLE	SOUTHERN STREET TO KERNERS MILL CREEK GREENWAY IN KERNERSVILLE. CONSTRUCT MULTI-USE PAVED PATH.	0.13	Bike & Ped	Locally Selected	9	Winston-Salem Urban Area MPO	BL-0017	Division 9	BGDA, L	2025	\$50,000			2026	\$851,000	2023	\$146,000	\$1,047,000	
FORSYTH	BREWER ROAD	WINSTON-SALEM	BUCHANAN STREET TO CLEMMONSVILLE ROAD IN WINSTON-SALEM. CONSTRUCT FIVE-FOOT SIDEWALK.	0.76	Bike & Ped	Locally Selected	9	Winston-Salem Urban Area MPO	BL-0018	Division 9	BGANY, BGDA, L	2025	\$513,000			2026	\$2,326,000	2023	\$205,000	\$3,044,000	CON FUND SWAP FROM BGDA TO BGANY ON 10-3-2022
FORSYTH	LONG BRANCH TRAIL PHASE II	WINSTON-SALEM	SR 2516 (MARTIN LUTHER KING, JR. DRIVE) TO 25TH STREET IN WINSTON-SALEM. CONSTRUCT GREENWAY.	1.28	Bike & Ped	Locally Selected	9	Winston-Salem Urban Area MPO	BL-0019	Division 9	BGDA, DP, L	2025	\$100,000			2025	\$7,500,000	2024	\$1,000,000	\$8,600,000	DP REPRESENT RAISE GRANT FUNDS
FORSYTH	DEPOT STREET	WALKERTOWN	US 311 (MAIN STREET) TO SR 1992 (SULLIVANTOWN ROAD) IN WALKERTOWN. CONSTRUCT SIDEWALK.	0.22	Bike & Ped	Locally Selected	9	Winston-Salem Urban Area MPO	BL-0020	Division 9	BGDA, L					2024	\$786,000			\$786,000	
ROWAN	US 70 / US 601 (JAKE ALEXANDER BOULEVARD)	SALISBURY	WEST OF KELSEY SCOTT PARK GREENWAY TO END OF SALISBURY MALL GREENWAY/CAROLINA THREAD TRAIL. CONSTRUCT SIDEWALK.	1.22	Bike & Ped	Locally Selected	9	Cabarrus-Rowan MPO	BL-0034	Exempt	CMAQ, L	2025	\$90,000			2025	\$604,000	2022	\$151,000	\$845,000	
FORSYTH	SALEM CREEK GREENWAY BRIDGE	WINSTON-SALEM	WEST OF SALEM LAKE. CONSTRUCT GREENWAY TRAIL.		Bike & Ped	Locally Selected	9	Winston-Salem Urban Area MPO	BL-0072	Division 9	BGDA, L	2025	\$115,000			2025	\$575,000	2023	\$322,000	\$1,012,000	
ROWAN	GRANITE QUARRY VARIOUS	GRANITE QUARRY	KERNS STREET FROM NORTH MAIN STREET TO US 52. NORTH OAK STREET FROM CROOK STREET TO GRANITE CIVIC PARK. CROOK STREET FROM NORTH MAIN STREET TO NORTH OAK STREET. CONSTRUCT SIDEWALKS.		Bike & Ped	Locally Selected	9	Cabarrus-Rowan MPO	BL-0088	Region D	L, TADA	2024	\$90,000	2024	\$10,000	2025	\$380,000	2024	\$70,000	\$550,000	
FORSYTH	SHALLOWFORD ROAD		LOWES FOODS DRIVE TO SHALLOWFORD RESERVE DRIVE IN LEWISVILLE. CONSTRUCT SIDEWALK.		Bike & Ped	Locally Selected	9	Winston-Salem Urban Area MPO	BL-0114	Exempt	CMAQ, CRPDA, L	2025	\$159,000			2025	\$948,000	2024	\$209,000	\$1,316,000	
ROWAN	VARIOUS	SALISBURY	CONSTRUCT SIDEWALKS AT SELECTED LOCATIONS IN SALISBURY.		Bike & Ped	Locally Selected	9	Cabarrus-Rowan MPO	C-4908	Exempt											
ROWAN	ARLINGTON AVENUE	SALISBURY	ARLINGTON AVENUE TO WALMART PARKING LOT SR 1002 (BRINGLE FERRY ROAD) TO SR 1004 (STOKES		Bike & Ped	Locally Selected	9	Cabarrus-Rowan MPO	C-4908D	Exempt											COMPLETE
ROWAN	NEWSOME ROAD	SALISBURY	FERRY ROAD)		Bike & Ped	Locally Selected	9	Cabarrus-Rowan MPO	C-4908F	Exempt											PROJECT DELETED AT MPO REQUEST
ROWAN FORSYTH	MAIN STREET LEWISVILLE	SALISBURY	"D" AVENUE TO SUNSET DRIVE LEWISVILLE-VIENNA ROAD. EXTEND SIDEWALK.		Bike & Ped Bike & Ped	Locally Selected Locally Selected	9	Cabarrus-Rowan MPO Winston-Salem Urban Area MPO	C-4908H C-5705	Exempt Exempt	CMAQ, L	2027	\$100,000			2028	\$1,512,000	2023	\$155,000	\$1,767,000	UNDER CONSTRUCTION
FORSYTH	BRUSHY FORK GREENWAY	WINSTON-SALEM	WATERWORKS ROAD TO REYNOLDS PARK ROAD IN		Bike & Ped	Locally Selected	9	Winston-Salem Urban Area MPO	EB-4020	Pre-STI			7-23,333				* 1,10 1 = ,1000		*****	***************************************	
FORSYTH	BRUSHY FORK GREENWAY	WINSTON-SALEM	WINSTON-SALEM. PAVED MULTI-USE TRAIL. WATERWORKS ROAD TO OLD GREENSBORO ROAD		Bike & Ped	Locally Selected	9	Winston-Salem Urban Area MPO	EB-4020A	(Transition)											COMPLETE
							9														
ROWAN	GRANTS CREEK GREENWAY	SALISBURY	OLD GREENSBORO ROAD TO LOWERY STREET VICINITY OF FORESTDALE DRIVE TO CATAWBA COLLEGE IN SALISBURY. CONSTRUCT LOW-WATER BRIDGE		Bike & Ped Bike & Ped	Locally Selected Locally Selected	9	Winston-Salem Urban Area MPO Cabarrus-Rowan MPO	EB-4020B EB-5619A	Division 9											COMPLETE
ROWAN	GRANTS CREEK GREENWAY	SALISBURY	GREENWAY CONNECTION. CATAWBA COLLEGE AND MEADOWBROOK NEIGHBORHOOD TO WILTSHIRE VILLAGE. CONSTRUCT	0.61	Bike & Ped	Locally Selected	9	Cabarrus-Rowan MPO	EB-5619B	Division 9	BGDA, L	2020	\$825,000			2024	\$1,439,000			\$2,264,000	RIGHT OF WAY IN PROGRESS
ROWAN	GRANTS CREEK GREENWAY	SALISBURY	MULTIUSE PATH. WILTSHIRE VILLAGE TO KELSEY SCOTT PARK. CONSTRUCT	0.31	Bike & Ped	Locally Selected	9	Cabarrus-Rowan MPO	EB-5619C	Division 9	BGDA, L, TADA					2024	\$2,352,000	2024	\$368,000	\$2,720,000	
FORSYTH	FAIRLAWN DRIVE	WINSTON-SALEM	MULTIUSE PATH. NC 67 (REYNOLDA ROAD) TO SR 1528 (SILAS CREEK PKWY IN WINSTON-SALEM. CONSTRUCT SIDEWALK.	200	Bike & Ped	Locally Selected	9	Winston-Salem Urban Area MPO	EB-5952	Division 9	BGANY, BGDA, L	2022	\$248,000			2024	\$741,000				RIGHT-OF-WAY IN PROGRESS
FORSYTH	SR 4000 (UNIVERSITY PARKWAY)	WINSTON-SALEM	SR-1686 (SHATTALON DRIVE) TO ROBIN WOOD LANE IN WINSTON-SALEM. CONSTRUCT SIDEWALK.	0.3	Bike & Ped	Locally Selected	9	Winston-Salem Urban Area MPO	EB-5953	Division 9	BGDA, L					2024	\$635,000			\$635,000	PLANNING / DESIGN / RIGHT-OF-WAY / CONSTRUCTION BY CITY OF WINSTON-SALEM
FORSYTH	GRIFFITH ROAD	WINSTON-SALEM	KIMWELL DRIVE TO BURKE MILL ROAD IN WINSTON- SALEM. CONSTRUCT SIDEWALK.	1.07	Bike & Ped	Locally Selected	9	Winston-Salem Urban Area MPO	EB-5954	Division 9	BGANY, L	2024	\$42,000			2025	\$1,620,000			\$1,662,000	RIGHT-OF-WAY IN PROGRESS
FORSYTH	SR 1348 (ROBINHOOD ROAD)	WINSTON-SALEM	SPEAKS FARM ROAD TO MUDDY CREEK GREENWAY IN	0.34	Bike & Ped	Locally Selected	9	Winston-Salem Urban Area MPO	EB-5955	Division 9	BGANY, L	2022	\$66,000			2024	\$470,000			\$536,000	RIGHT-OF-WAY IN PROGRESS
FORSYTH	SR 1992 (SULLIVANTOWN ROAD)	WALKERTOWN	WINSTON-SALEM. CONSTRUCT SIDEWALK. US 311 AT HARLEY DRIVE TO WALKERTOWN HIGH/MIDDLE SCHOOL IN WALKERTOWN. INSTALL BICYCLE AND PEDESTRIAN FACILITIES AND CONSTRUCT SIDEWALK.	0.44	Bike & Ped	Locally Selected	9	Winston-Salem Urban Area MPO	EB-5956	Division 9	BGDA, L					2024	\$868,000			\$868,000	
DAVIE	BLUE HERON TRAIL	BERMUDA RUN	TWINS WAY (NEAR INTERSECTION WITH US-158) WEST TO PEDESTRIAN TUNNEL UNDER I-40 IN BERMUDA RUN. CONSTRUCT SECTION OF MULTI-USE PATH.	1	Bike & Ped	Locally Selected	9	Winston-Salem Urban Area MPO	EB-5958	Division 9	BGANY, BGDA, L					2022	\$3,693,000			\$3,693,000	under construction
FORSYTH	SR 3000 (IDOLS ROAD)	CLEMMONS	SR 1103 (MIDDLEBROOK DRIVE) TO TANGLEWOOD PARK ROAD IN CLEMMONS. CONSTRUCT SIDEWALK.	0.92	Bike & Ped	Locally Selected	9	Winston-Salem Urban Area MPO	EB-5959	Division 9	BGANY, BGDA, L					2025	\$897,000	2021	\$110,000	\$1,007,000	IN PROGRESS

			BASIC PROJECT INFORMATION										FIS	CAL YEAR PROJECT PH	ASE SCHEDULED TO	START				
COUNTY(S)	ROUTE/CITY	RESPONSIBLE AGENCY	DESCRIPTION	LENGTH (MILES) MODE	FUNDING PROGRAM	DIVISION(S)	MPOs/RPOs	PROJECT ID	STI CATEGORY FUNDED	FUNDING SOURCE (SEE FUNDING SOURCES TAB FOR MORE INFO)	RIGHT-OF-WAY PROJECTED SCHEDULE	TOTAL REMAINING FUNDS NEEDED FOR RIGHT-OF-WAY	UTILITIES PROJECTED SCHEDULE	TOTAL REMAINING FUNDS NEEDED FOR UTILITIES	CONSTRUCTION PROJECTED SCHEDULE	TOTAL REMAINING FUNDS NEEDED FOR CONSTRUCTION	PROJECTED SCHEDULE FOR OTHER ACTIVITIES	TOTAL REMAINING FUNDS FOR OTHER ACTIVITIES	TOTAL REMAINING FUNDS NEEDED	COMMENT
FORSYTH	SR 1101 (HARPER ROAD)	CLEMMONS	CONSTRUCT SIDEWALK AND CROSSWALKS WHERE GAPS EXIST BETWEEN JERRY LONG YMCA ON PEACEHAVEN ROAD TO ROUNDABOUT WEST OF FRANK MORGAN ELEMENTARY SCHOOL IN CLEMMONS.	1.01 Bike & Pe	Locally Selected	9	Winston-Salem Urban Area MPO	EB-5960	Division 9	BGANY, BGDA, L					2024	\$3,129,000	2021	\$125,000	\$3,254,000	IN PROGRESS
FORSYTH	SR 1101 (HARPER ROAD)	CLEMMONS	NORTH OF FAIR OAKS DRIVE TO MORGAN ELEMENTARY SCHOOL WESTERN ENTRANCE IN CLEMMONS. CONSTRUCT PEDESTRIAN IMPROVEMENTS, INCLUDING SIDEWALK.	0.62 Bike & Pe	d Locally Selected	9	Winston-Salem Urban Area MPO	EB-6040	Division 9	BGDA, L					2024	\$1,587,000	2022	\$66,000	\$1,653,000	
FORSYTH, DAVIDSON, STOKES, DAVIE	VARIOUS	NCDOT	BICYCLE, PEDESTRIAN, AND TRANSPORTATION ALTERNATIVES PROGRAM (TAP)-ELIGIBLE PROJECTS IN THE WINSTON-SALEM URBAN AREA METROPOLITAN PLANNING ORGANIZATION (MPO) AREA	Bike & Pe	Locally Selected	9	Winston-Salem Urban Area MPO	U-4741	Division 9	BGANY, BGDA, L, TADA	2022	\$788,000			2020	\$2,953,000			\$3,741,000	
FORSYTH	PIEDMONT REGIONAL GREENWAY	WINSTON-SALEM	WINSTON-SALEM - PIEDMONT REGIONAL GREENWAY	Bike & Pe	Locally Selected	9	Winston-Salem Urban Area MPO	U-47410K	Division 9	L, TADA	2025	\$900,000							\$900,000	
CABARRUS, ROWAN	VARIOUS	NCDOT	CABARRUS ROWAN MPO TRANSPORTATION ALTERNATIVES (TAP) PROGRAM.	Bike & Pe	Locally Selected	9, 10	Cabarrus-Rowan MPO	U-5545	Division 9, 10	L, TADA					2023	\$5,969,000			\$5,969,000	
FORSYTH, DAVIDSON, STOKES, DAVIE	VARIOUS	NCDOT	WINSTON-SALEM URBAN AREA METROPOLITAN PLANNING ORGANIZATION (WSUAMPO) TRANSPORTATION ALTERNATIVES DIRECT ATTRIBUTABLE (DA) FUNDS - RESERVED FOR FUTURE PROGRAMMING.	Bike & Pe	d Locally Selected	9	Winston-Salem Urban Area MPO	U-6221	Division 9	TADA					2022	\$12,941,000			\$12,941,000	
DAVIDSON, DAVIE, FORSYTH, ROWAN, STOKES	VARIOUS	NCDOT	DIVISION 9 PROGRAM TO UPGRADE INTERSECTIONS TO COMPLY WITH THE AMERICANS WITH DISABILITIES ACT (ADA) USING TRANSPORTATION ALTERNATIVES (TA) FUNDS.	Bike & Pe	d Other	9	Northwest Piedmont RPO, Winston- Salem Urban Area MPO, High Point Urban Area MPO, Cabarrus-Rowan MPO	BO-2409	Division 9	HF(M), TA, TALT5					2024	\$5,000,000	2024	\$500,000	\$5,500,000	
LENOIR, WILSON, ROWAN, DAVIDSON, RICHMOND, ROBESON, GRANVILLE, HALIFAX, JOHNSTON, VANCE, BEAUFORT, CHATHAM	VARIOUS		CONSTRUCT PEDESTRIAN COUNTDOWN SIGNAL HEADS, CROSSWALKS, AND ACCESSIBLE ROUTES AT SIGNALIZED INTERSECTIONS IN 15 MUNICIPALITIES.	Bike & Pe	d Other	2, 4, 5, 6, 8, 9	Lumber River RPO, Upper Coastal Plain RPO, Kerr-Tar RPO, Peanut Belt RPO, Cabarrus-Rowan MPO, Central Pines RPO, Eastern Carolina RPO, High Point Urban Area MPO, Mid-East RPO	BO-2419	Division 2, 4, 5, 6, 8, 9	DP, HSIP, S	2025	\$122,000	2025	\$122,000	2025	\$10,647,000	2024	\$1,409,000		WALK NC - CREATING SAFER CROSSINGS. DP FUNDS REPRESENT FEDERAL RAISE GRANT FUNDS. S FUNDS REPRESENT SPOT SAFETY PROGRAM FUNDS.
STATEWIDE	VARIOUS	NCDOT	ROADWAY IMPROVEMENTS FOR BICYCLE SAFETY ON STATE AND LOCAL DESIGNATED BIKE ROUTES.	Bike & Pe	l Other	99	STATEWIDE PROJECT	EB-4411												IN PROGRESS
ROWAN	GRANTS CREEK GREENWAY	SALISBURY	KELSEY SCOTT PARK TO CATAWBA COLLEGE IN SALISBURY. CONSTRUCT MULTI-USE PATH.	Bike & Pe	i Other	9	Cabarrus-Rowan MPO	EB-5619	Division 9											PLANNING / DESIGN / RIGHT OF WAY /
STATEWIDE	VARIOUS	NCDOT	SAFE ROUTES TO SCHOOL EDUCATION.	Bike & Pe	d Other	99	STATEWIDE PROJECT	EB-6033	Division 99											CONSTRUCTION BY CITY OF SALISBURY IN PROGRESS
STATEWIDE	VARIOUS	NCDOT	RAILS TO TRAILS PROGRAM	Bike & Pe	d Other	99	STATEWIDE PROJECT	EB-6037	Division 99											LOCAL FUNDS REPRESENT LOCAL MATCH FOR RIGHT-OF-WAY AND CONSTRUCTION OF TRAILS BY LOCAL GOVERNMENTS.
	VARIOUS		NATIONAL RECREATIONAL TRAILS. DIVISION 9 PROGRAM TO UPGRADE INTERSECTIONS TO	Bike & Pe	l Other	99	STATEWIDE PROJECT Northwest Piedmont RPO, Winston-	M-0510	Division 99	TA					2020	\$19,200,000			\$19,200,000	IN PROGRESS
DAVIDSON, DAVIE, FORSYTH, ROWAN, STOKES	VARIOUS	NCDOT	COMPLY WITH THE AMERICANS WITH DISABILITIES ACT (ADA) USING TRANSPORTATION ALTERNATIVES (TA) FUNDS.	Bike & Pe	d Other	9	Salem Urban Area MPO, High Point Urban Area MPO, Cabarrus-Rowan MPO	R-5789	Division 9	S, TA					2020	\$3,600,000			\$3,600,000	IN PROGRESS; "S" FUNDS REFLECT STATE HIGHWAY FUNDS
STATEWIDE	VARIOUS	NCDOT	SAFE ROUTES TO SCHOOL PROGRAM. EDUCATIONAL,TRAINING AND OTHER NON- INFRASTRUCTURE NEEDS.	Bike & Pe	d Other	99	STATEWIDE PROJECT	SR-5000	Division 99											IN PROGRESS
STATEWIDE	VARIOUS	NCDOT	SAFE ROUTES TO SCHOOL PROGRAM. PROJECTS TO IMPROVE SAFETY, REDUCE TRAFFIC, FUEL CONSUMPTION AND AIR POLLUTION IN VICINITY OF SCHOOLS.	Bike & Pe	d Other	99	STATEWIDE PROJECT	SR-5001	Division 99											IN PROGRESS - \$200,800 IN STPDA FUNDS ALLOCATED TO SR-5001C
ROWAN	VARIOUS	SALISBURY	SPORTS COMPLEX, RYAN STREET TO CELEBRATION DRIVE AND SOUTH BOUNDARY STREET, HILLBORO STREET TO HILLS STREET	Bike & Pe	Pre-STI (Historic)	9	Cabarrus-Rowan MPO	C-4908B	Exempt											COMPLETE
ROWAN	VARIOUS	SALISBURY	SALISBURY HIGH SCHOOL, ON VARIOUS STREETS AROUNE HIGH SCHOOL	Bike & Pe	Pre-STI (Historic)	9	Cabarrus-Rowan MPO	C-4908C	Exempt											COMPLETE
STATEWIDE	VARIOUS	NCDOT	STATEWIDE PEDESTRIAN FACILITIES PROGRAM.	Bike & Pe	Pre-STI (Historic)	99	STATEWIDE PROJECT	EB-3314	Pre-STI (Transition)											UNDER CONSTRUCTION
STATEWIDE	VARIOUS	NCDOT	SIDEWALK PROGRAM IN ALL FOURTEEN HIGHWAY DIVISIONS.	Bike & Pe	Pre-STI (Historic)	99	STATEWIDE PROJECT	ER-2971	Pre-STI (Transition)											IN PROGRESS - \$182,000 IN STPDA FUNDS ALLOCATED TO ER-2971E
FORSYTH	NC 67 (SILAS CREEK PARKWAY)	WINSTON-SALEM	DRUMCLIFFE ROAD TO LOCKLAND AVENUE IN WINSTON- SALEM. CONSTRUCT SIDEWALK ON NORTH SIDE AND SOUTH SIDE OF SILAS CREEK PARKWAY TO CONNECT EXISTING SECTIONS.	2.28 Bike & Pe	STI (Prioritization)	9	Winston-Salem Urban Area MPO	EB-5722	Division 9	BGANY, BGDA, L, TAANY	2022	\$910,000			2024	\$4,038,000			\$4,948,000	RIGHT-OF-WAY IN PROGRESS
FORSYTH	BARBARA JANE AVENUE	WINSTON-SALEM	OLD GREENSBORO ROAD TO WOODROW POWELL DRIVE IN WINSTON-SALEM. CONSTRUCT SIDEWALK.	0.96 Bike & Pe	STI (Prioritization)	9	Winston-Salem Urban Area MPO	EB-5810	Division 9	BGDA, L, TAANY					2024	\$226,000			\$226,000	RIGHT-OF-WAY IN PROGRESS
FORSYTH	SALEM CREEK GREENWAY	WINSTON-SALEM	FORSYTH TECHNICAL COMMUNITY COLLEGE TO EXISTING GREENWAY AT MARKETPLACE MALL IN WINSTON-SALEM CONSTRUCT GREENWAY.		STI (Prioritization)	9	Winston-Salem Urban Area MPO	EB-5812	Division 9	L, TAANY					2026	\$1,500,000	2020	\$150,000	\$1,650,000	
FORSYTH	US 158 / US 421 / NC 150 (SALEM PARKWAY)	WINSTON-SALEM	NC 150 (PETERS CREEK PARKWAY) TO THE STROLLWAY IN WINSTON-SALEM. CONSTRUCT MULTI-USE PATH.	0.52 Bike & Pe	STI (Prioritization)	9	Winston-Salem Urban Area MPO	EB-5840	Division 9	BGDA, L, TAANY, TADA					2024	\$3,730,000			\$3,730,000	COORDINATE WITH U-2827B DESIGN-BUILD PROJECT
ROWAN	THIRD STREET GREENWAY	SPENCER	WEST OF OLD MOCKSVILLE ROAD NEAR GRANTS CREEK AT EXISTING SALISBURY GREENWAY TO FIELDCREST CANNON LANE IN SPENCER. CONSTRUCT GREENWAY AND SIDEWALK.	5.77 Bike & Pe	STI (Prioritization)	9	Cabarrus-Rowan MPO	EB-5861	Division 9	L, TAANY					2024	\$4,287,000	2023	\$185,000	\$4,472,000	
FORSYTH	SR 1122 (JONESTOWN ROAD)	WINSTON-SALEM	EAST OF US 421 TO SR 1001 (COUNTRY CLUB ROAD) IN WINSTON-SALEM. CONSTRUCT SIDEWALK ON EAST SIDE AND WEST SIDE OF JONESTOWN RD.	0.64 Bike & Pe	STI (Prioritization)	9	Winston-Salem Urban Area MPO	EB-5920	Division 9	L, TAANY	2025	\$80,000	2025	\$85,000	2026	\$585,000	2021	\$50,000	\$800,000	

COUNTY(S)	ROUTE/CITY																			
		RESPONSIBLE AGENCY	DESCRIPTION	LENGTH (MILES) MODE	FUNDING PROGRAM	DIVISION(S)	MPOs/RPOs	PROJECT ID	STI CATEGORY FUNDED	FUNDING SOURCE (SEE FUNDING SOURCES TAB FOR MORE INFO)	RIGHT-OF-WAY PROJECTED SCHEDULE	TOTAL REMAINING FUNDS NEEDED FOR RIGHT-OF-WAY	UTILITIES PROJECTED SCHEDULE	TOTAL REMAINING FUNDS NEEDED FOR UTILITIES	CONSTRUCTION PROJECTED SCHEDULE	TOTAL REMAINING FUNDS NEEDED FOR CONSTRUCTION	PROJECTED SCHEDULE FOR OTHER ACTIVITIES	TOTAL REMAINING FUNDS FOR OTHER ACTIVITIES	TOTAL REMAINING FUNDS NEEDED	COMMENT
ROWAN	SR 2739 (NORTH MAIN STREET)	KANNAPOLIS	12TH STREET TO 22ND STREET IN KANNAPOLIS. CONSTRUCT SIDEWALK.	0.92 Bike & P	ed STI (Prioritization)	9	Cabarrus-Rowan MPO	EB-5921	Division 9	L, TAANY	2028	\$1,600,000			2031	\$2,600,000	2027	\$450,000	\$4,650,000	COORDINATE WITH U-6062
FORSYTH	US 158 / US 421 (SALEM PARKWAY)	WINSTON-SALEM	LOCKLAND AVENUE TO NC 150 (PETERS CREEK PARKWAY) IN WINSTON-SALEM. CONSTRUCT MULTI-USE PATH.	0.35 Bike & P	ed STI (Prioritization)	9	Winston-Salem Urban Area MPO	EB-6008	Division 9	CMAQ, L, TAANY	2025	\$408,000			2025	\$3,444,000	2020	\$339,000	\$4,191,000	
FORSYTH	BRUSHY FORK GREENWAY		LOWERY STREET TO REYNOLDS PARK ROAD	0.53 Bike & P	ed Transition	9	Winston-Salem Urban Area MPO	EB-4020C	Pre-STI (Transition)	BGANY, L					2024	\$2,158,000			\$2,158,000	RIGHT-OF-WAY IN PROGRESS, CON FUND SWAP FROM BGDA TO BGANY ON 10-3-2022
ROWAN	SR 1986 (MT. VERNON ROAD)	NCDOT	REPLACE BRIDGE 790050 OVER NAILS BRANCH. REPLACE BRIDGE 790021 AND BRIDGE 790034 OVER	0.25 Highwa	y Bridges	9	Cabarrus-Rowan MPO	B-5160	Division 9											UNDER CONSTRUCTION
ROWAN	US 29; NC 152		NORFOLK SOUTHERN RAILROAD AND US 29 IN CHINA GROVE.	0.25 Highwa	y Bridges	9	Cabarrus-Rowan MPO	B-5365												INCLUDED IN I-3802
ROWAN	SR 2539 (PEACH ORCHARD ROAD)		REPLACE BRIDGE 790200 OVER TOWN CREEK.	0.25 Highwa	y Bridges	9	Cabarrus-Rowan MPO	B-5769	Division 9											UNDER CONSTRUCTION
FORSYTH	SALISBURY RIDGE ROAD	NCDOT	REPLACE BRIDGE 330243 OVER NC 150 IN WINSTON- SALEM.	0.25 Highwa	y Bridges	9	Winston-Salem Urban Area MPO	B-5770	Division 9	BGOFF					2022	\$6,001,000			\$6,001,000	RIGHT-OF-WAY IN PROGRESS
ROWAN	SR 1724 (HURLEY SCHOOL ROAD)	NCDOT	REPLACE BRIDGE 790066 OVER NORFOLK SOUTHERN RAILROAD.	0.25 Highwa	y Bridges	9	Cabarrus-Rowan MPO	B-5772	Division 9	BGOFF	2021	\$77,000	2021	\$31,000	2022	\$1,950,000			\$2,058,000	UNDER CONSTRUCTION
	NC 801 US 29 NB / US 64 EB / US 70 EB /		REPLACE BRIDGE 790061 OVER FOURTH CREEK. REPLACE BRIDGE 280118 OVER SR 3346 (NORTH MAIN	0.25 Highwa		9	Cabarrus-Rowan MPO	B-5778	Highway Fund											UNDER CONSTRUCTION
DAVIDSON DAVIDSON	BUSINESS 85 NB NC 47	NCDOT NCDOT	STREET) IN LEXINGTON. REPLACE BRIDGE 280017 OVER SWEARING CREEK.	0.25 Highwa 0.25 Highwa		9	High Point Urban Area MPO	B-5779	Region D	BFP	2028	\$130,000	2028	\$290,000	2029	\$7,700,000			\$8,120,000	COMPLETE
DAVIDSON	US 29 / US 70 / BUSINESS 85	NCDOT	REPLACE BRIDGE 280117 OVER SWEARING CREEK. REPLACE BRIDGE 280164 AND BRIDGE 280168 OVER NORFOLK SOUTHERN BALLROAD.	0.25 Highwa 0.25 Highwa		9	High Point Urban Area MPO High Point Urban Area MPO	B-5780 B-5783	Highway Fund Region D	BFP					2023	\$5,778,000			\$5,778,000	UNDER CONSTRUCTION
FORSYTH	NC 67 (WESTBOUND) (SILAS CREEK	NCDOT	REPLACE BRIDGES 330007 AND 330295 OVER SALEM	0.25 Highwa	y Bridges	9	Winston-Salem Urban Area MPO	B-5950	Region D	BFP	2026	\$800,000	2026	\$3,100,000	2027	\$8,500,000			\$12,400,000	
STATEWIDE	PARKWAY) VARIOUS	NCDOT	CREEK IN WINSTON-SALEM. BRIDGE REPLACEMENT PROGRAM - UNPROGRAMMED	Highwa		99	STATEWIDE PROJECT	B-8888	Division 99	BGOFF					2022	\$0				
STATEWIDE	VARIOUS	NCDOT	BALANCE BRIDGE REPLACEMENT PROGRAM - UNPROGRAMMED BALANCE	Highwa		99	STATEWIDE PROJECT	B-8888DIV	Division 99	BFP					2022	\$0				
STATEWIDE	VARIOUS	NCDOT	BRIDGE REPLACEMENT PROGRAM - UNPROGRAMMED BALANCE	Highwa		99	STATEWIDE PROJECT	B-8888REG	Region SW	BFP					2022	\$0				
STATEWIDE	VARIOUS	NCDOT	BRIDGE REPLACEMENT PROGRAM - UNPROGRAMMED BALANCE	Highwa	y Bridges	99	STATEWIDE PROJECT	B-8888SW	Statewide Mobility	BFP					2022	\$0				
	VARIOUS		BRIDGE INSPECTION PROGRAM.	Highwa		99	STATEWIDE PROJECT	B-9999	Division 00	D.C.							2020	\$7,200,000	\$7 200 000	IN PROGRESS
	VARIOUS VARIOUS	NCDOT NCDOT	BRIDGE INSPECTION PROGRAM. BRIDGE INSPECTION PROGRAM.	Highwa Highwa		99 99	STATEWIDE PROJECT STATEWIDE PROJECT	B-9999DIV B-9999REG	Division 99 Region SW	BG BG							2020 2020	\$7,200,000 \$7,200,000	\$7,200,000 \$7,200,000	
STATEWIDE	VARIOUS	NCDOT	BRIDGE INSPECTION PROGRAM.	Highwa	y Bridges	99	STATEWIDE PROJECT	B-9999SW	Statewide Mobility	BG							2020	\$9,600,000	\$9,600,000	
	VARIOUS VARIOUS	NCDOT NCDOT	ESTABLISH BRIDGE MANAGEMENT SYSTEM. DECK PRESERVATION AT 15 SELECTED LOCATIONS.	Highwa Highwa		99 99	STATEWIDE PROJECT STATEWIDE PROJECT	BK-5100 BK-5101	Division 99 Division 99											IN PROGRESS UNDER CONSTRUCTION
STATEWIDE	VARIOUS	NCDOT	BRIDGE PAINTING AT 19 SELECTED LOCATIONS.	Highwa	y Bridges	99	STATEWIDE PROJECT	BK-5102	Division 99											IN PROGRESS
	VARIOUS VARIOUS	NCDOT NCDOT	BRIDGE PRESERVATION ISSUES AT SELECTED SITES. BRIDGE PRESERVATION ISSUES AT SELECTED SITES.	Highwa Highwa		99	STATEWIDE PROJECT STATEWIDE PROJECT	BP-5500 BP-5500DIV	Division 99											
STATEWIDE	VARIOUS	NCDOT	BRIDGE PRESERVATION ISSUES AT SELECTED SITES.	Highwa	/ Bridges	99	STATEWIDE PROJECT	BP-5500REG	Region SW Statewide											
STATEWIDE	VARIOUS		BRIDGE PRESERVATION ISSUES AT SELECTED SITES.	Highwa	y Bridges	99	STATEWIDE PROJECT	BP-5500SW	Mobility											
FORSYTH	THIRD STREET	NCDOT	REPLACE BRIDGES 330185, 330191, AND 330203 OVER US 52 / US 311 IN DOWNTOWN WINSTON-SALEM. REPLACE BRIDGE 330284 OVER SR 4000 (UNIVERSITY	0.5 Highwa	y Bridges	9	Winston-Salem Urban Area MPO	HB-0031	Division 9	BGOFF	2025	\$950,000	2025	\$50,000	2026	\$9,500,000			\$10,500,000	
FORSYTH	POLO ROAD	NCDOT	PARKWAY) IN WINSTON-SALEM.	0.25 Highwa	y Bridges	9	Winston-Salem Urban Area MPO	HB-0033	Division 9	BFP	2027	\$300,000	2027	\$300,000	2028	\$6,000,000			\$6,600,000	
FORSYTH	SIXTEENTH STREET	NCDOT	REPLACE BRIDGE 330244 OVER US 52 / NC 8 IN WINSTON- SALEM.	0.5 Highwa	y Bridges	9	Winston-Salem Urban Area MPO	HB-0036	Division 9	BGOFF	2026	\$210,000	2026	\$210,000	2027	\$4,200,000			\$4,620,000	
STATEWIDE	VARIOUS	NCDOT	BRIDGE REPLACEMENT PROGRAM - UNPROGRAMMED BALANCE	Highwa	y Bridges	99	STATEWIDE PROJECT	HB-8888	Division 99	BGOFF					2024	\$353,413,000			\$353,413,000	
STATEWIDE	VARIOUS		BRIDGE REPLACEMENT PROGRAM - UNPROGRAMMED BALANCE	Highwa	y Bridges	99	STATEWIDE PROJECT	HB-8888DIV	Division 99	BFP					2024	\$155,544,000			\$155,544,000	
STATEWIDE	VARIOUS	NCDOT	BRIDGE REPLACEMENT PROGRAM - UNPROGRAMMED BALANCE	Highwa	y Bridges	99	STATEWIDE PROJECT	HB-8888REG	Region SW	BFP					2024	\$155,544,000			\$155,544,000	
STATEWIDE	VARIOUS	NCDOT	BRIDGE REPLACEMENT PROGRAM - UNPROGRAMMED BALANCE	Highwa	y Bridges	99	STATEWIDE PROJECT	HB-8888SW	Statewide Mobility	BFP					2024	\$207,391,000			\$207,391,000	
	VARIOUS VARIOUS	NCDOT NCDOT	BRIDGE INSPECTION PROGRAM INSPECTIONS. BRIDGE INSPECTION PROGRAM INSPECTIONS.	Highwa Highwa		99 99	STATEWIDE PROJECT STATEWIDE PROJECT	HB-9999A HB-9999ADIV	Division 99	т							2021	\$117,000,000	\$117,000,000	
STATEWIDE	VARIOUS		BRIDGE INSPECTION PROGRAM INSPECTIONS. BRIDGE INSPECTION PROGRAM INSPECTIONS.	Highwa Highwa		99	STATEWIDE PROJECT	HB-9999ADIV	Region SW	Т							2021	\$117,000,000		
STATEWIDE	VARIOUS	NCDOT	BRIDGE INSPECTION PROGRAM INSPECTIONS.	Highwa	y Bridges	99	STATEWIDE PROJECT	HB-9999ASW	Statewide Mobility	Т							2021	\$156,000,000	\$156,000,000	
STATEWIDE	VARIOUS	NCDOT	BRIDGE INSPECTION PROGRAM STRUCTURE INVENTORY AND APPRAISAL.	Highwa	y Bridges	99	STATEWIDE PROJECT	нв-9999в	, , , , ,											
STATEWIDE	VARIOUS	NCDOT	BRIDGE INSPECTION PROGRAM STRUCTURE INVENTORY AND APPRAISAL.	Highwa	y Bridges	99	STATEWIDE PROJECT	HB-9999BDIV	Division 99	Т							2021	\$9,000,000	\$9,000,000	
	VARIOUS VARIOUS	NCDOT NCDOT	BRIDGE INSPECTION PROGRAM ANALYSIS.	Highwa		99 99	STATEWIDE PROJECT	HB-9999C HB-9999CDIV	Divisio- 00	т				1			2024	\$11,700,000	\$11,700,000	
	VARIOUS VARIOUS	NCDOT NCDOT	BRIDGE INSPECTION PROGRAM ANALYSIS. BRIDGE INSPECTION PROGRAM ANALYSIS.	Highwa Highwa		99	STATEWIDE PROJECT STATEWIDE PROJECT	HB-9999CDIV HB-9999CREG	Division 99 Region SW	T							2021 2021	\$11,700,000		
STATEWIDE	VARIOUS	NCDOT	BRIDGE INSPECTION PROGRAM ANALYSIS.	Highwa		99	STATEWIDE PROJECT	HB-9999CSW	Statewide Mobility	Т							2021	\$15,600,000	\$15,600,000	
	VARIOUS		MUNICIPAL BRIDGE INSPECTION PROGRAM.	Highwa	y Bridges	99	STATEWIDE PROJECT	HM-9999	Exempt	BGOFF							2024	\$14,000,000	\$14,000,000	
DAVIDSON	I-85	NCDOT	REHABILITATE BRIDGE 280181 AND BRIDGE 280182.	0.25 Highwa	/ Bridges	9	High Point Urban Area MPO	I-5740A	Statewide Mobility											COMPLETE
STATEWIDE	VARIOUS	NCDOT	SCOUR EVALUATION PROGRAM OF EXISTING BRIDGES.	Highwa	y Bridges	99	STATEWIDE PROJECT	M-0379	Division 99											IN PROGRESS
STATEWIDE	VARIOUS VARIOUS	NCDOT	MUNICIPAL BRIDGE INSPECTION PROGRAM. STORM WATER RUNOFF. RESEARCH, DESIGN, CONSTRUCT, MAINTAIN AND MONITOR STORM WATER DRAINAGE FROM 50 BRIDGES OVER WATERWAYS. (HB 2346, SECTION 25.18)	Highwa Highwa		99	STATEWIDE PROJECT STATEWIDE PROJECT	M-0414 M-0418	Division 99											UNDER CONSTRUCTION

		BASIC PROJECT INFORMATION	I										FISC	CAL YEAR PROJECT PHA	SE SCHEDULED TO	TART				
ROUTE/CITY	RESPONSIBLE AGENCY	DESCRIPTION	LENGTH (MILES)	MODE	FUNDING PROGRAM	DIVISION(S)	MPOs/RPOs	PROJECT ID	STI CATEGORY FUNDED	FUNDING SOURCE (SEE FUNDING SOURCES TAB FOR MORE INFO)	RIGHT-OF-WAY PROJECTED SCHEDULE	TOTAL REMAINING FUNDS NEEDED FOR RIGHT-OF-WAY	UTILITIES PROJECTED SCHEDULE	TOTAL REMAINING FUNDS NEEDED FOR UTILITIES	CONSTRUCTION PROJECTED SCHEDULE	TOTAL REMAINING FUNDS NEEDED FOR CONSTRUCTION	PROJECTED SCHEDULE FOR OTHER ACTIVITIES	TOTAL REMAINING FUNDS FOR OTHER ACTIVITIES	TOTAL REMAINING FUNDS NEEDED	COMMENT
US 421 (SALEM PARKWAY)	NCDOT	INTERCHANGE AND REPLACE BRIDGE 330211 ON SR 2377 (OLD GREENSBORO ROAD NE) OVER NORFOLK SOUTHERI	1 5	Highway	Bridges	9	Winston-Salem Urban Area MPO	U-6059												
SR 2377 (OLD GREENSBORO ROAD	NCDOT	REPLACE BRIDGE 330211 OVER NORFOLK SOUTHERN	0.25	Highway	Bridges	9	Winston-Salem Urban Area MPO	U-6059A	Division 9	BGOFF	2025	\$4,229,000	2025	\$1,100,000	2027	\$6,800,000			\$12,129,000	
US 64	NCDOT	EXTEND LEFT TURN LANE AND CONSTRUCT RIGHT TURN LANE AT PROPOSED NEW ACCESS ROAD ACROSS FROM SR 2112 (DECKER ROAD) AND WIDEN RAIL CROSSING	0.09	Highway	Economic Development	9	High Point Urban Area MPO	HE-0008	Division 9	Т					2023	\$1,500,000	2022	\$300,000	\$1,800,000	UNDER CONSTRUCTION. THIS IS AN ECONOMIC DEVELOPMENT PROJECT FOR NUCOR.
NC 152	NCDOT	WIDEN PAVEMENT AND CONSTRUCT ROUNDABOUT AT		Highway	Economic Development	9	Cabarrus-Rowan MPO	HE-0009	Division 9	Т					2024	\$5,411,000	2022	\$1,489,000	\$6,900,000	THIS IS AN ECONOMIC DEVELOPMENT PROJECT FOR MACYS.
NC 152	NCDOT	NC 152, INTERSECTION WITH PROPOSED ACCESS ROAD EAST OF I-85 / US 601 IN CHINA GROVE. INTERMEDIATE INTERSECTION IMPROVEMENTS. WIDEN PAVEMENT AND CONSTRUCT TURN LANES FOR PHASE I OF ROADWAY IMPROVEMENTS.	0.4	Highway	Economic Development	9	Cabarrus-Rowan MPO	HE-0009A	Division 9	Т					2023	\$1,000,000				UNDER CONSTRUCTION. CONSTRUCTION BY STATE FORCES. THIS IS AN ECONOMIC DEVELOPMENT PROJECT FOR MACYS.
SR 1104 OLD LINWOOD ROAD	NCDOT	CONSTRUCT NEW ACCESS ROAD NORTH OF SR 1254 (BROWN STREET) AND IMPROVEMENTS TO SR 1104 (OLD LINWOOD ROAD).		Highway	Economic Development	9	High Point Urban Area MPO	HE-0014	Division 9	Т			2024	\$10,000	2024	\$8,590,000	2023	\$400,000	\$9,000,000	THIS IS AN ECONOMIC DEVELOPMENT PROJECT FOR SIEMENS MOBILITY.
NEW ROUTE	NCDOT	SR 4001 (REYNOLDS BOULEVARD) TO SR 2264 (AKRON DRIVE) AT INTERSECTION OF SR 1763 (INDIANA AVENUE) IN WINSTON-SALEM. CONSTRUCT ACCESS ROAD.	0.34	Highway	Economic Development	9	Winston-Salem Urban Area MPO	U-6231	Division 9	L, T					2021	\$4,000,000			\$4,000,000	UNDER CONSTRUCTION; THIS IS AN ECONOMIC DEVELOPMENT PROJECT FOR COOK MEDICAL.
SR 2120 (LONG FERRY ROAD)	NCDOT	SR 2182 (I-85 SERVICE ROAD) NEAR SPENCER. CONSTRUCT RIGHT-TURN LANE ON SR 2120, AND CONSTRUCT CUL-DE-SAC, REMOVE RESIDUAL PAVEMENT AND STRENGTHEN REMAINING PAVEMENT ON SR 2182.	. 0.6	Highway	Economic Development	9	Cabarrus-Rowan MPO	U-6237	Division 9	Т			2021	\$50,000	2021	\$365,000			\$415,000	UNDER CONSTRUCTION; THIS IS AN ECONOMIC DEVELOPMENT PROJECT FOR CHEWY.COM
I-85	NCDOT	NC 109 IN THOMASVILLE TO SR 1009 (SOUTH MAIN STREET) IN ARCHDALE. PAVEMENT REHABILITATION.	7.61	Highway	Interstate Maintenance	8, 9	High Point Urban Area MPO	HI-0002	Statewide Mobility	NHPIM					2022	\$15,672,000			\$15,672,000	
I-285 / US 52 / NC 8	NCDOT	I-40 IN FORSYTH COUNTY TO SR 3010 (OLD US 52) IN DAVIDSON COUNTY. PAVEMENT REHABILITATION.	18.55	Highway	Interstate Maintenance	9	Winston-Salem Urban Area MPO	HI-0005	Statewide Mobility	NHPIM					2025	\$27,000,000			\$27,000,000	
VARIOUS	NCDOT	UNPROGRAMMED BALANCE		Highway	Interstate Maintenance	99	STATEWIDE PROJECT	НІ-9999	Mobility	NHPIM					2028	\$760,210,000			\$760,210,000	
I-85	NCDOT	SR 2205 (OLD US 64) TO 0.4 MILES NORTH OF US 64. PAVEMENT REHABILITATION.	2.6	Highway	Interstate Maintenance	9	High Point Urban Area MPO	I-5740	Statewide Mobility											COMPLETE
I-40	NCDOT	(FARMINGTON ROAD). PAVEMENT REHABILITATION.	6.46	Highway	Interstate Maintenance	9	Northwest Piedmont RPO	I-5765	Statewide Mobility											COMPLETE
1-40	NCDOT	1.3 MILES EAST OF NC 150 (PETERS CREEK PARKWAY) TO NC 109 (THOMASVILLE ROAD) IN WINSTON-SALEM. PAVEMENT REHABILITATION.	1.87	Highway	Interstate Maintenance	9	Winston-Salem Urban Area MPO	I-5766	Statewide Mobility											UNDER CONSTRUCTION - COORDINATE WITH I-5857
I-74 / US 311	NCDOT	I-40 TO GUILFORD COUNTY LINE. PAVEMENT REHABILITATION.	8.9	Highway	Interstate Maintenance	9	Winston-Salem Urban Area MPO, High Point Urban Area MPO	I-5767	Statewide Mobility											UNDER CONSTRUCTION - CONSTRUCTION COST INCLUDED IN 1-5736
1-40	NCDOT	0.3 MILE WEST OF NC 801 IN DAVIE COUNTY TO SR 1101 (HARPER ROAD) IN FORSYTH COUNTY. PAVEMENT REHABILITATION.	2.6	Highway	Interstate Maintenance	9	Winston-Salem Urban Area MPO	I-5794	Statewide Mobility											COMPLETE
I-40	NCDOT	0.9 MILE EAST OF NC 150 (PETERS CREEK PARKWAY) IN		Highway	Interstate Maintenance	9	Winston-Salem Urban Area MPO	I-5795	Statewide Mobility	NHFP, NHPIM					2020	\$23,814,000			\$23,814,000	UNDER CONSTRUCTION
1-40	NCDOT	IREDELL COUNTY LINE TO 0.5 MILE WEST OF US 601. PAVEMENT REHABILITATION.	7.01	Highway	Interstate Maintenance	9	Northwest Piedmont RPO	I-5823	Statewide Mobility											UNDER CONSTRUCTION
1-85	NCDOT	US 29 / US 601 IN CHINA GROVE TO US 601 (JAKE ALEXANDER BOULEVARD) IN SALISBURY AND FROM SOUTH OF US 52 IN SALISBURY TO NORTH OF SR 2120 (LONG FERRY ROAD) IN SPENCER. PAVEMENT REHABILITATION.	1.08	Highway	Interstate Maintenance	9	Cabarrus-Rowan MPO	I-5858	Statewide Mobility	NHPIM					2019	\$12,012,000				UNDER CONSTRUCTION; GARVEE BOND FUNDING: \$10 MILLION FOR CONSTRUCTION PAYBACK 2019-2033
I-85	NCDOT	I-285 / US 29 / US 52 / US 70 TO NORTH OF US 64. PAVEMENT REHABILITATION.	9.58	Highway	Interstate Maintenance	9	High Point Urban Area MPO	1-5950	Statewide Mobility	NHPIM					2022	\$28,542,000			\$28,542,000	
I-40	NCDOT	SR 1101 (HARPER ROAD) IN CLEMMONS TO EAST OF US 421 / BUSINESS 40 IN WINSTON-SALEM. PAVEMENT REHABILITATION.	5.97	Highway	Interstate Maintenance	9	Winston-Salem Urban Area MPO	I-5952	Statewide Mobility											UNDER CONSTRUCTION. DELETE I-5952A. WORK ACCOMPLISHED UNDER I-5795.
I-40	NCDOT	SR 1436 (PINEBROOK SCHOOL ROAD) TO WEST OF NC 801. PAVEMENT REHABILITATION.	4.76	Highway	Interstate Maintenance	9	Northwest Piedmont RPO, Winston- Salem Urban Area MPO	I-6003	Statewide Mobility	NHPIM					2021				\$7,677,000	UNDER CONSTRUCTION
VARIOUS	SALISBURY	CITY OF SALISBURY SIGNAL SYSTEM UPGRADE. BEAUCREST STREET TO ASBURY DRIVE IN KERNERSVILLE.	+	Highway	Locally Selected	9	Cabarrus-Rowan MPO	HL-0005	Division 9	BGDA, L					2022	\$429,000			\$429,000	
NC 66 / SR 4309 (WEST MOUNTAIN STREET)	KERNERSVILLE			Highway	Locally Selected	9	Winston-Salem Urban Area MPO	HL-0015	Exempt	BGANY, BGDA, L, L(M)	2024	\$282,000			2025	\$3,413,000	2022	\$821,000	\$4,516,000	CON FUND SWAP FROM BGDA TO BGANY ON 10-3-2022
US 311 (MAIN STREET)	WALKERTOWN	SR 1977 (PINE HALL ROAD) IN WALKERTOWN. REALIGN INTERSECTION AND ADD AUXILIARY TURN LANES.	0.5	Highway	Locally Selected	9	Winston-Salem Urban Area MPO	HL-0016	Exempt	BGDA, L	2024	\$90,000			2024	\$515,000	2024	\$10,000	\$615,000	
BRENNER AVENUE	SALISBURY	US 70 / US 601 (JAKE ALEXANDER BOULEVARD) TO MILFORD HILLS ROAD IN SALISBURY. CONSTRUCT MEDIAN; CONSTRUCT ROUNDABOUT AT MILFORD HILLS ROAD.	0.21	Highway	Locally Selected	9	Cabarrus-Rowan MPO	HL-0049	Division 9	BGDA, L	2025	\$14,000			2025	\$791,000	2023	\$220,000	\$1,025,000	
	US 421 (SALEM PARKWAY) SR 2377 (OLD GREENSBORO ROAD NE) US 64 NC 152 SR 1104 OLD LINWOOD ROAD NEW ROUTE SR 2120 (LONG FERRY ROAD) 1-85 1-285 / US 52 / NC 8 VARIOUS 1-85 1-40 1-40 1-40 1-40 1-40 1-40 1-40 1-40 1-40 1-40 1-40 1-40 1-40 1-40 1-40 1-85 1-86 1-87	NOUTE/CITY AGENCY	ROUTE/CITY RESPONSIBLE AGENCY SIZES (INVILLE ROLD) IN WINSTON-SALEM UPGRADE INTERCHANCE AND REPLACE BRIDGE 330211 ON SIZES. OLD DIRECTION PROOF DIVERS CONTINUE SIZES 2277 (DLD GREENSBORD ROAD INS) SIZES 2277 (DLD GREENSBORD ROAD INS) SIZES 2277 (DLD GREENSBORD ROAD INS) SIZES 2277 (DLD GREENSBORD ROAD INS) SIZES 2277 (DLD GREENSBORD ROAD INS) SIZES 2277 (DLD GREENSBORD ROAD INS) SIZES 2277 (DLD GREENSBORD ROAD INS) SIZES 2277 (DLD GREENSBORD ROAD INS) SIZES 2277 (DLD GREENSBORD ROAD INS) SIZES 2277 (DLD GREENSBORD ROAD INS) SIZES 2277 (DLD GREENSBORD ROAD INS) SIZES 2277 (DLD GREENSBORD ROAD INS) SIZES 2277 (DLD GREENSBORD ROAD INS SIZES 2277 (DLD GREENSBORD ROAD INS SIZES 2277 (DLD GREENSBORD ROAD INS SIZES 2277 (DLD GREENSBORD ROAD INS SIZES 2277 (DLD GREENSBORD ROAD INS SIZES 2277 (DLD GREENSBORD ROAD AROOS FROM INS SIZES 2277 (DLD GREENSBORD	STATE STAT	ROUTE/CITY	ROUTL/CITY	### ROUTFYCHY ### AGENCY ### AGEN	## MOUTE MADE	## 1800/00/17 ## 1800/00/18	## PROPERTY NAME	March Marc	March Marc	March Marc	Married Marr		Part Part	Marchen Marc	Part	Part	

FORSYTH NC 8 (GERMANTON DAVIDSON NC 109 ROWAN US 29 MAIN STREE CABARRUS, ROWAN VARIOUS DAVIDSON, GUILFORD, RANDOLPH, FORSYTH FORSYTH, DAVIDSON, STOKES, DAVIE FORSYTH NEW ROUTE FORSYTH, DAVIDSON, STOKES, DAVIE FORSYTH, DAVIDSON, STOKES, DAVIE FORSYTH, DAVIDSON, STOKES, DAVIE FORSYTH, DAVIDSON, STOKES, DAVIE FORSYTH, DAVIDSON, STOKES, DAVIE FORSYTH, DAVIDSON, STOKES, DAVIE FORSYTH, DAVIDSON, STOKES, DAVIE FORSYTH, DAVIDSON, STOKES, DAVIE FORSYTH, DAVIDSON, STOKES, DAVIE FORSYTH, DAVIDSON, STOKES, DAVIE	VISVILLE-CLEMMONS V 394 (MARTIN LUTHER	RESPONSIBLE AGENCY NCDOT NCDOT NCDOT NCDOT NCDOT WINSTON-SALEM NCDOT NCDOT	DESCRIPTION SR 1686 (OAK SUMMIT ROAD). CONSTRUCT LEFT TURN LANES AND SIGNAL IMPROVEMENTS. RAY LANNING ROAD TO WALLBURG ROAD. CONSTRUCT TURN LANE AND TRAFFIC SIGNAL. KERR STREET TO HORAH STREET IN SALISBURY. SAFETY IMPROVEMENTS. UNALLOCATED CARBON REDUCTION PROGRAM FUNDS IN THE CABARRUS-ROWAN PLANNING ORGANIZATION. UNALLOCATED CARBON REDUCTION PROGRAM FUNDS IN THE HIGH POINT PLANNING ORGANIZATION. UNALLOCATED CARBON REDUCTION PROGRAM FUNDS IN THE WINSTON-SALEM PLANNING ORGANIZATION. LEWISVILLE-CLEMMONS ROAD INTERSECTION AT HOLDER ROAD IN CLEMMONS. INSTALL TRAFFIC SIGNAL. SALEM CREEK CONNECTOR, SR 4326 (RAMS DRIVE TO SR 4325 (MARTIN LUTHER KING, JR DRIVE). LANDSCAPING AND LIGHTING. INTERSECTION IMPROVEMENT PROJECTS IN THE WINSTON-SALEM URBAN AREA METROPOLITAN PLANNING ORGANIZATION (WSUAMPO) AREA. WINSTON-SALEM URBAN AREA METROPOLITAN PLANNING ORGANIZATION PLANNING (PL) SUPPLEMENT.	0.21	ghway Locally Selected ghway Locally Selected ghway Locally Selected ghway Locally Selected ghway Locally Selected ghway Locally Selected ghway Locally Selected ghway Locally Selected ghway Locally Selected ghway Locally Selected ghway Locally Selected	9 9 9 9,10 7,8,9 9	Winston-Salem Urban Area MPO High Point Urban Area MPO, Winston-Salem Urban Area MPO Cabarrus-Rowan MPO Cabarrus-Rowan MPO	HL-0059 HL-0061 HL-0064 HL-0101 HL-0101 HL-0108	STI CATEGORY FUNDED Region D Division 9 Division 9 Exempt Exempt Exempt	FUNDING SOURCE (SEE FUNDING SOURCES TAB FOR MORE INFO) BGDA, CMAQ, S BGDA, CMAQ, CRPDA, L(M) BGDA, L CRPDA, L CRPDA, L		PROJECT	FUNDS NEE FOR UTILIT \$57	DED PROJECTED SCHEDULE SCHEDULE 20,000 2025 8,000 2027	TOTAL REMAINING FUNDS NEEDED FOR CONSTRUCTION \$2,200,000 \$2,007,000 \$6,011,000 \$270,000 \$2,366,000	PROJECTED SCHEDULE FOR OTHER ACTIVITIES 2023 2025 2024	FUNDS FOR OTHER	\$4,907,000 \$9,282,000 \$270,000 \$2,366,000	0N 10-3-2022
DAVIDSON NC 109 ROWAN US 29 MAIN STREE CABARRUS, ROWAN VARIOUS DAVIDSON, GUILFORD, RANDOLPH, FORSYTH FORSYTH, DAVIDSON, STOKES, DAVIE FORSYTH PORSYTH DAVIDSON, STOKES, DAVIE FORSYTH, DAVIDSON, STOKES, DAVIE FORSYTH, DAVIDSON, STOKES, DAVIE FORSYTH, DAVIDSON, STOKES, DAVIE FORSYTH, DAVIDSON, STOKES, DAVIE FORSYTH, DAVIDSON, STOKES, DAVIE FORSYTH CABARRUS, ROWAN NEW ROUTE CABARRUS, ROWAN FORSYTH CABARRUS, ROWAN SR 1173 (WILLIAMS FORSYTH SR 1173 (WILLIAMS FORSYTH SR 1173 (WILLIAMS	VISVILLE-CLEMMONS V 394 (MARTIN LUTHER	NCDOT SALISBURY NCDOT NCDOT NCDOT WINSTON-SALEM NCDOT	LANES AND SIGNAL IMPROVEMENTS. RAY LANNING ROAD TO WALLBURG ROAD. CONSTRUCT TURN LANE AND TRAFFIC SIGNAL. KERR STREET TO HORAH STREET IN SALISBURY. SAFETY IMPROVEMENTS. UNALLOCATED CARBON REDUCTION PROGRAM FUNDS IN THE CABARRUS-ROWAN PLANNING ORGANIZATION. UNALLOCATED CARBON REDUCTION PROGRAM FUNDS IN THE HIGH POINT PLANNING ORGANIZATION. UNALLOCATED CARBON REDUCTION PROGRAM FUNDS IN THE WINSTON-SALEM PLANNING ORGANIZATION. LEWISVILLE-CLEMMONS ROAD INTERSECTION AT HOLDER ROAD IN CLEMMONS. INSTALL TRAFFIC SIGNAL. SALEM CREEK CONNECTOR, SR 4326 (RAMS DRIVE TO SR 4325 (MARTIN LUTHER KING, JR DRIVE). LANDSCAPING AND LIGHTING. INTERSECTION IMPROVEMENT PROJECTS IN THE WINSTON-SALEM URBAN AREA METROPOLITAN PLANNING ORGANIZATION (WSUAMPO) AREA. WINSTON-SALEM URBAN AREA METROPOLITAN PLANNING ORGANIZATION PLANNING (PL) SUPPLEMENT. WINSTON-SALEM URBAN AREA METROPOLITAN PLANNING ORGANIZATION (WSUAMPO) SURFACE	0.21	ghway Locally Selected ghway Locally Selected ghway Locally Selected ghway Locally Selected ghway Locally Selected ghway Locally Selected ghway Locally Selected ghway Locally Selected	9 9 9,10 7,8,9 9	High Point Urban Area MPO, Winston-Salem Urban Area MPO Cabarrus-Rowan MPO Cabarrus-Rowan MPO High Point Urban Area MPO Winston-Salem Urban Area MPO Winston-Salem Urban Area MPO	HL-0061 HL-0064 HL-0093 HL-0101	Division 9 Division 9 Exempt Exempt Exempt	BGDA, CMAQ, CRPDA, L(M) BGDA, L CRPDA, L		.982,000 2026	\$5	8,000 2027 51,000 2025 2023	\$2,007,000 \$6,011,000 \$270,000	2025	\$400,000	\$4,907,000 \$9,282,000 \$270,000 \$2,366,000	ROW FUND SWAP FROM BGDA TO BGANY ON 10-3-2022
ROWAN US 29 MAIN STREE CABARRUS, ROWAN VARIOUS DAVIDSON, GUILFORD, RANDOLPH, FORSYTH FORSYTH, DAVIDSON, STOKES, DAVIE FORSYTH, DAVIDSON, STOKES, DAVIE FORSYTH, DAVIDSON, STOKES, DAVIE FORSYTH, DAVIDSON, STOKES, DAVIE FORSYTH, DAVIDSON, STOKES, DAVIE FORSYTH, DAVIDSON, STOKES, DAVIE FORSYTH, DAVIDSON, STOKES, DAVIE FORSYTH CANDALLE FORSYTH CANDALLE FORSYTH CANDALLE FORSYTH CANDALLE FORSYTH CANDALLE FORSYTH CANDALLE FORSYTH SR 1173 (WILLIAMS FORSYTH SR 1308 (LEWISVILLIAMS	VISVILLE-CLEMMONS V 394 (MARTIN LUTHER	SALISBURY NCDOT NCDOT NCDOT WINSTON-SALEM NCDOT	TURN LANE AND TRAFFIC SIGNAL. KERR STREET TO HORAH STREET IN SALISBURY. SAFETY IMPROVEMENTS. UNALLOCATED CARBON REDUCTION PROGRAM FUNDS IN THE CABARRUS-ROWAN PLANNING ORGANIZATION. UNALLOCATED CARBON REDUCTION PROGRAM FUNDS IN THE HIGH POINT PLANNING ORGANIZATION. UNALLOCATED CARBON REDUCTION PROGRAM FUNDS IN THE HIGH POINT PLANNING ORGANIZATION. LEWISTON-SALEM PLANNING ORGANIZATION. LEWISTILLE-CLEMMONS ROAD INTERSECTION AT HOLDER ROAD IN CLEMMONS. INSTALL TRAFFIC SIGNAL. SALEM CREEK CONNECTOR, SR 4326 (RAMS DRIVE TO SR 4325 (MARTIN LUTHER KING, JR DRIVE). LANDSCAPING AND LIGHTING. INTERSECTION IMPROVEMENT PROJECTS IN THE WINSTON-SALEM URBAN AREA METROPOLITAN PLANNING ORGANIZATION (WSUAMPO) AREA. WINSTON-SALEM URBAN AREA METROPOLITAN PLANNING ORGANIZATION PLANNING (PL) SUPPLEMENT. WINSTON-SALEM URBAN AREA METROPOLITAN PLANNING ORGANIZATION (WSUAMPO) SURFACE	0.52	ghway Locally Selected ghway Locally Selected ghway Locally Selected ghway Locally Selected ghway Locally Selected ghway Locally Selected ghway Locally Selected	9, 10	Winston-Salem Urban Area MPO Cabarrus-Rowan MPO Cabarrus-Rowan MPO High Point Urban Area MPO Winston-Salem Urban Area MPO Winston-Salem Urban Area MPO	HL-0064 HL-0093 HL-0101 HL-0108	Division 9 Exempt Exempt Exempt	CRPDA, L(M) BGDA, L CRPDA, L CRPDA, L	2025 \$1			2025	\$6,011,000 \$270,000			\$9,282,000 \$270,000 \$2,366,000	ON 10-3-2022
CABARRUS, ROWAN VARIOUS DAVIDSON, GUILFORD, RANDOLPH, FORSYTH FORSYTH, DAVIDSON, STOKES, DAVIE FORSYTH FORSYTH FORSYTH, DAVIDSON, STOKES, DAVIE FORSYTH, DAVIDSON, STOKES, DAVIE FORSYTH, DAVIDSON, STOKES, DAVIE FORSYTH, DAVIDSON, STOKES, DAVIE FORSYTH, DAVIDSON, STOKES, DAVIE FORSYTH CABARRUS, ROWAN NEW ROUTE CABARRUS, ROWAN NEW ROUTE CABARRUS, ROWAN SR 1173 (WILLIAMS FORSYTH SR 1173 (WILLIAMS	VISVILLE-CLEMMONS V 394 (MARTIN LUTHER	NCDOT NCDOT WINSTON-SALEM NCDOT	IMPROVEMENTS. UNALLOCATED CARBON REDUCTION PROGRAM FUNDS IN THE CABARRUS-ROWAN PLANNING ORGANIZATION. UNALLOCATED CARBON REDUCTION PROGRAM FUNDS IN THE HIGH POINT PLANNING ORGANIZATION. UNALLOCATED CARBON REDUCTION PROGRAM FUNDS IN THE WINSTON-SALEM PLANNING ORGANIZATION. LEWISVILLE-CLEMMONS ROAD INTERSECTION AT HOLDER ROAD IN CLEMMONS. INSTALL TRAFFIC SIGNAL. SALEM CREEK CONNECTOR, SR 4326 (RAMS DRIVE TO SR 4325 (MARTIN LUTHER KING, JR DRIVE). LANDSCAPING AND LIGHTING. INTERSECTION IMPROVEMENT PROJECTS IN THE WINSTON-SALEM URBAN AREA METROPOLITAN PLANNING ORGANIZATION (WSUAMPO) AREA. WINSTON-SALEM URBAN AREA METROPOLITAN PLANNING ORGANIZATION PLANNING (PL) SUPPLEMENT. WINSTON-SALEM URBAN AREA METROPOLITAN PLANNING ORGANIZATION (WSUAMPO) SURFACE	4	ghway Locally Selected ghway Locally Selected ghway Locally Selected ghway Locally Selected ghway Locally Selected	9, 10	Cabarrus-Rowan MPO High Point Urban Area MPO Winston-Salem Urban Area MPO Winston-Salem Urban Area MPO	HL-0093 HL-0101 HL-0108	Exempt Exempt Exempt	CRPDA, L		2024	\$3,26	2023	\$270,000	2024	\$10,000	\$270,000 \$2,366,000	
DAVIDSON, GUILFORD, RANDOLPH, FORSYTH FORSYTH, DAVIDSON, STOKES, DAVIE FORSYTH FORSYTH PORSYTH SR 1103 (LEWISVILI ROAD) FORSYTH NEW ROUTE FORSYTH, DAVIDSON, STOKES, DAVIE FORSYTH, DAVIDSON, STOKES, DAVIE FORSYTH, DAVIDSON, STOKES, DAVIE FORSYTH US 311; SR 4394 (N KING, JR. BOULEVA ROWAN NEW ROUTE CABARRUS, ROWAN VARIOUS FORSYTH SR 1173 (WILLIAMS	v V	NCDOT NCDOT WINSTON-SALEM NCDOT	THE CABARRUS-ROWAN PLANNING ORGANIZATION. UNALLOCATED CARBON REDUCTION PROGRAM FUNDS IN THE HIGH POINT PLANNING ORGANIZATION. UNALLOCATED CARBON REDUCTION PROGRAM FUNDS IN THE WINSTON-SALEM PLANNING ORGANIZATION. LEWISVILLE-CLEMMONS ROAD INTERSECTION AT HOLDER ROAD IN CLEMMONS. INSTALL TRAFFIC SIGNAL. SALEM CREEK CONNECTOR, SR 4326 (RAMS DRIVE TO SR 4325 (MARTIN LUTHER KING, JR DRIVE). LANDSCAPING AND LIGHTING. INTERSECTION IMPROVEMENT PROJECTS IN THE WINSTON-SALEM URBAN AREA METROPOLITAN PLANNING ORGANIZATION (WSUAMPO) AREA. WINSTON-SALEM URBAN AREA METROPOLITAN PLANNING ORGANIZATION PLANNING (PL) SUPPLEMENT. WINSTON-SALEM URBAN AREA METROPOLITAN PLANNING ORGANIZATION (WSUAMPO) SURFACE	4 F	ghway Locally Selected ghway Locally Selected ghway Locally Selected ghway Locally Selected	7, 8, 9	High Point Urban Area MPO Winston-Salem Urban Area MPO Winston-Salem Urban Area MPO	HL-0101 HL-0108	Exempt Exempt	CRPDA, L								\$2,366,000	,
GUILFORD, RANDOLPH, FORSYTH FORSYTH, DAVIDSON, STOKES, DAVIE FORSYTH FORSYTH FORSYTH FORSYTH FORSYTH, DAVIDSON, STOKES, DAVIE FORSYTH, DAVIDSON, STOKES, DAVIE FORSYTH, DAVIDSON, STOKES, DAVIE FORSYTH, DAVIDSON, STOKES, DAVIE FORSYTH, DAVIDSON, STOKES, DAVIE FORSYTH CABARRUS, ROWAN NEW ROUTE CABARRUS, ROWAN VARIOUS FORSYTH CABARRUS, ROWAN VARIOUS FORSYTH CABARRUS, ROWAN SR 1173 (WILLIAMS FORSYTH SR 1308 (LEWISVILIAMS)	v V	NCDOT WINSTON-SALEM NCDOT	THE HIGH POINT PLANNING ORGANIZATION. UNALLOCATED CARBON REDUCTION PROGRAM FUNDS IN THE WINSTON-SALEM PLANNING ORGANIZATION. LEWISVILLE-CLEMMONS ROAD INTERSECTION AT HOLDER ROAD IN CLEMMONS. INSTALL TRAFFIC SIGNAL. SALEM CREEK CONNECTOR, SR 4326 (RAMS DRIVE TO SR 4325 (MARTIN LUTHER KING, JR DRIVE). LANDSCAPING AND LIGHTING. INTERSECTION IMPROVEMENT PROJECTS IN THE WINSTON-SALEM URBAN AREA METROPOLITAN PLANNING ORGANIZATION (WSUAMPO) AREA. WINSTON-SALEM URBAN AREA METROPOLITAN PLANNING ORGANIZATION PLANNING (PL) SUPPLEMENT. WINSTON-SALEM URBAN AREA METROPOLITAN PLANNING ORGANIZATION PLANNING (PL) SUPPLEMENT.	1.09 F	ghway Locally Selected Locally Selected Locally Selected Locally Selected	9	Winston-Salem Urban Area MPO Winston-Salem Urban Area MPO	HL-0108	Exempt					2023	\$2,366,000				,
DAVIDSON, STOKES, DAVIE FORSYTH FORSYTH FORSYTH, DAVIDSON, STOKES, DAVIE FORSYTH, DAVIDSON, STOKES, DAVIE FORSYTH, DAVIDSON, STOKES, DAVIE FORSYTH DAVIDSON, STOKES, DAVIE FORSYTH CABARRUS, ROWAN NEW ROUTE CABARRUS, ROWAN VARIOUS FORSYTH SR 1173 (WILLIAMS FORSYTH SR 1308 (LEWISVILLIAMS)	v V	WINSTON-SALEM NCDOT NCDOT	THE WINSTON-SALEM PLANNING ORGANIZATION. LEWISVILLE-CLEMMONS ROAD INTERSECTION AT HOLDER ROAD IN CLEMMONS. INSTALL TRAFFIC SIGNAL. SALEM CREEK CONNECTOR, SR 4326 (RAMS DRIVE TO SR 4325 (MARTIN LUTHER KING, JR DRIVE). LANDSCAPING AND LIGHTING. INTERSECTION IMPROVEMENT PROJECTS IN THE WINSTON-SALEM URBAN AREA METROPOLITAN PLANNING ORGANIZATION (WSUAMPO) AREA. WINSTON-SALEM URBAN AREA METROPOLITAN PLANNING ORGANIZATION PLANNING (PL) SUPPLEMENT. WINSTON-SALEM URBAN AREA METROPOLITAN PLANNING ORGANIZATION (WSUAMPO) SURFACE	0.5 F	ghway Locally Selected Cocally Selected Cocally Selected	9	Winston-Salem Urban Area MPO			CRPDA, L									
FORSYTH ROAD) FORSYTH NEW ROUTE FORSYTH, DAVIDSON, STOKES, DAVIE FORSYTH, DAVIDSON, STOKES, DAVIE FORSYTH, DAVIDSON, STOKES, VARIOUS FORSYTH LOAD 311; SR 4394 (M KING, JR. BOULEVA ROWAN NEW ROUTE CABARRUS, ROWAN FORSYTH SR 1173 (WILLIAM!	v V	NCDOT	ROAD IN CLEMMONS. INSTALL TRAFFIC SIGNAL. SALEM CREEK CONNECTOR, SR 4326 (RAMS DRIVE TO SR 4325 (MARTIN LUTHER KING, JR DRIVE). LANDSCAPING AND LIGHTING. INTERSECTION IMPROVEMENT PROJECTS IN THE WINSTON-SALEM URBAN AREA METROPOLITAN PLANNING ORGANIZATION (WSUAMPO) AREA. WINSTON-SALEM URBAN AREA METROPOLITAN PLANNING ORGANIZATION PLANNING (PL) SUPPLEMENT. WINSTON-SALEM URBAN AREA METROPOLITAN PLANNING ORGANIZATION (WSUAMPO) SURFACE	1.09 F	ghway Locally Selected			HL-0125	Exempt					2023	\$5,559,000			\$5,559,000	,
FORSYTH, DAVIDSON, STOKES, DAVIE FORSYTH, DAVIDSON, STOKES, DAVIE FORSYTH, DAVIDSON, STOKES, DAVIE FORSYTH WARIOUS FORSYTH US 311; SR 4394 (N KING, JR. BOULEVA ROWAN NEW ROUTE CABARRUS, ROWAN VARIOUS FORSYTH SR 1173 (WILLIAMS FORSYTH SR 1308 (LEWISVILL	394 (MARTIN LUTHER	NCDOT	4325 (MARTIN LUTHER KING, JR DRIVE). LANDSCAPING AND LIGHTING. INTERSECTION IMPROVEMENT PROJECTS IN THE WINSTON-SALEM URBAN AREA METROPOLITAN PLANNING ORGANIZATION (WSUAMPO) AREA. WINSTON-SALEM URBAN AREA METROPOLITAN PLANNING ORGANIZATION PLANNING (PL) SUPPLEMENT. WINSTON-SALEM URBAN AREA METROPOLITAN PLANNING ORGANIZATION (WSUAMPO) SURFACE	ŀ		9	Winston-Salem Urban Area MPO			CRPDA, L				2024	\$236,000	2024	\$15,000	\$251,000	,
DAVIDSON, STOKES, DAVIE FORSYTH, DAVIDSON, STOKES, DAVIE FORSYTH, DAVIDSON, STOKES, DAVIE FORSYTH FORSYTH FORSYTH US 311; SR 4394 (N KING, JR. BOULEVA ROWAN NEW ROUTE CABARRUS, ROWAN VARIOUS FORSYTH SR 1173 (WILLIAM!	· · · · · · · · · · · · · · · · · · ·	NCDOT	WINSTON-SALEM URBAN AREA METROPOLITAN PLANNING ORGANIZATION (WSUAMPO) AREA. WINSTON-SALEM URBAN AREA METROPOLITAN PLANNING ORGANIZATION PLANNING (PL) SUPPLEMENT. WINSTON-SALEM URBAN AREA METROPOLITAN PLANNING ORGANIZATION (WSUAMPO) SURFACE		ghway Locally Selected			U-2925C	Division 9	BGANY, BGDA, L				2024	\$1,358,000	2021	\$453,000	\$1,811,000	UNDER CONSTRUCTION, CON FUND SWAP FROM BGDA TO BGANY ON 10-3-2022
DAVIDSON, STOKES, DAVIE FORSYTH, DAVIDSON, STOKES, DAVIE FORSYTH US 311; SR 4394 (N KING, JR. BOULEVA ROWAN NEW ROUTE CABARRUS, ROWAN VARIOUS FORSYTH SR 1173 (WILLIAMS	· · · · · · · · · · · · · · · · · · ·		PLANNING ORGANIZATION PLANNING (PL) SUPPLEMENT. WINSTON-SALEM URBAN AREA METROPOLITAN PLANNING ORGANIZATION (WSUAMPO) SURFACE	H		9	Winston-Salem Urban Area MPO	U-4742	Division 9	BGDA, L				2020	\$875,000			\$875,000)
DAVIDSON, STOKES, DAVIE FORSYTH US 311; SR 4394 (N KING, JR. BOULEVA ROWAN NEW ROUTE CABARRUS, ROWAN VARIOUS FORSYTH SR 1173 (WILLIAM: SR 1308 (LEWISVILL	· · · · · · · · · · · · · · · · · · ·	NCDOT	PLANNING ORGANIZATION (WSUAMPO) SURFACE		ghway Locally Selected	9	Winston-Salem Urban Area MPO	U-4951	Division 9	BGDA, L						2024	\$5,562,000	\$5,562,000	FORMERLY U-9999D - IN PROGRESS
ROWAN NEW ROUTE CABARRUS, ROWAN VARIOUS FORSYTH SR 1173 (WILLIAM:	· · · · · · · · · · · · · · · · · · ·		TRANSPORTATION BLOCK GRANT DIRECT ATTRIBUTABLE (DA) FUNDS - RESERVED FOR FUTURE PROGRAMMING.		ghway Locally Selected	9	Winston-Salem Urban Area MPO	U-5022	Division 9	BGDA				2023	\$93,095,000			\$93,095,000	,
CABARRUS, ROWAN VARIOUS FORSYTH SR 1173 (WILLIAM! FORSYTH SR 1308 (LEWISVILIAM)		WINSTON-SALEM	US 158 / US 421 / NC 150 / BUSINESS 40 TO US 52 / NC 8 IN WINSTON-SALEM. STREETSCAPE IMPROVEMENTS.	1.01 H	ghway Locally Selected	9	Winston-Salem Urban Area MPO	U-5539A	Division 9	BGANY, L	2023	600,000		2024	\$2,188,000			\$2,788,000	CON FUND SWAP FROM BGDA TO BGANY ON 10-3-2022
FORSYTH SR 1173 (WILLIAMS		NCDOT	SR 1211 (KIMBALL ROAD) EXTENSION, NORTH CHAPEL STREET TO SR 1221 (BOSTIAN ROAD) IN LANDIS. CONSTRUCT TWO-LANE CONNECTOR ON NEW LOCATION.	0.27 H	ghway Locally Selected	9	Cabarrus-Rowan MPO	U-5608	Division 9										UNDER CONSTRUCTION
FORSVTH SR 1308 (LEWISVIL		NCDOT	STBG-DA IN THE CABARRUS-ROWAN METROPOLITAN PLANNING ORGANIZATION (MPO) AREA.	ŀ	ghway Locally Selected	9, 10	Cabarrus-Rowan MPO	U-5614	Division 9, 10	BGDA, L				2020	\$37,769,000			\$37,769,000	\$6M STBG-ANY AREA PROVIDED AS PART OF FUND SWAP
	LLIAMS ROAD)	LEWISVILLE	IMPROVE ROUNDABOUTS WEST & EAST OF BRIDGE OVER US 421. WIDEN TO MULTI-LANES FROM ROUNDABOUT EAST OF BRIDGE TO WEST OF ROUNDABOUT AT SR 1001 (SHALLOWFORD ROAD) WITH SIDEWALKS ON BOTH SIDES. TOWN OF LEWISVILLE.		ghway Locally Selected	9	Winston-Salem Urban Area MPO	U-5617	Division 9	BGANY, L				2023	\$2,109,000			\$2,109,000) UNDER CONSTRUCTION.
ROAD)	VISVILLE-VIENNA	LEWISVILLE	SR 1348 (ROBINHOOD ROAD) IN LEWISVILLE. CONVERT EXISTING SIGNALIZED INTERSECTION TO A SINGLE LANE ROUNDABOUT.	0.5 H	ghway Locally Selected	9	Winston-Salem Urban Area MPO	U-6154	Division 9	BGANY, BGDA, L	2023	474,000		2024	\$1,867,000	2023	\$341,000	\$2,682,000	CON FUND SWAP FROM BGDA TO BGANY ON 10-3-2022. RIGHT-OF-WAY IN PROGRESS
FORSYTH WEST FIRST STREET	STREET V	WINSTON-SALEM	REPLACE BRIDGE 330296 OVER NORFOLK SOUTHERN RAILWAY IN WINSTON-SALEM.	0.25 F	ghway Municipal Bridge	9	Winston-Salem Urban Area MPO	B-5007	Division 9	BFPOFF	2023	600,000		2024	\$6,100,000	1		\$6,700,000	1
ROWAN EAST FISHER STREE	STREET	SALISBURY	REPLACE BRIDGE 138 OVER NORFOLK SOUTHERN RAILROAD BETWEEN SOUTH LONG STREET AND SOUTH LEE STREET IN SALISBURY.	0.25 H	ghway Municipal Bridge	9	Cabarrus-Rowan MPO	HM-0001	Division 9	BFPOFF				2024	\$2,000,000			\$2,000,000	,
FORSYTH OLD GREENSBORO	BORO ROAD V	WINSTON-SALEM	REPLACE BRIDGE 330330 OVER BRUSHY FORK CREEK.	0.25 H	ghway Municipal Bridge	9	Winston-Salem Urban Area MPO	HM-0004	Division 9	BFPOFF	2027	300,000 2027	\$47	75,000 2028	\$2,800,000	2026	\$1,240,000	\$4,815,000	
STATEWIDE VARIOUS		NCDOT	CONSTRUCTION OF ELECTRIC VEHICLE SUPPLY EQUIPMENT ALONG NORTH CAROLINA'S ALTERNATIVE CORRIDORS AND NEVI PLANNING. NATIONAL ELECTRIC VEHICLE INFRASTRUCTURE	ŀ	hway National Electric Vehic Infrastructure National Electric Vehic	99	STATEWIDE PROJECT	HV-0001	Division 99	NEVI						2023	\$1,221,000	\$1,221,000	,
STATEWIDE VARIOUS		NCDOT	PROGRAM (NEVI) - UNPROGRAMMED BALANCE.	ŀ	ghway Infrastructure	99	STATEWIDE PROJECT	HV-9999	Division 99	NEVI				2023	\$271,079,000	1		\$271,079,000	,
STATEWIDE VARIOUS		NCDOT	DEPARTMENT OF MOTOR VEHICLES (DMV), VEHICLE EMISSION COMPLIANCE SYSTEM. UPGRADE NORTH CAROLINA'S MOTOR VEHICLE EMISSIONS INSPECTION AND MAINTENANCE (I/M) PROGRAM.	ŀ	ghway Other	99	STATEWIDE PROJECT	C-3600	Exempt										IN PROGRESS BY DEPARTMENT OF MOTOR VEHICLES
STATEWIDE NORTH CAROLINA UNIVERSITY	S	NORTH CAROLINA STATE UNIVERSITY	NORTH CAROLINA STATE UNIVERSITY SOLAR CENTER CLEAN TRANSPORTATION PROGRAM. DEVELOP AND ADMINISTER A SEVEN YEAR CLEAN FUEL-ADVANCED TECHNOLOGY REBATE PROGRAM IN ALL CMAQ ELIGIBLE COUNTIES TO REDUCE EMISSIONS.	ŀ	ghway Other	99	STATEWIDE PROJECT	C-4902	Exempt										IN PROGRESS BY NORTH CAROLINA STATE UNIVERSITY
STATEWIDE NORTH CAROLINA UNIVERSITY	Sī	NORTH CAROLINA STATE UNIVERSITY	PHASE 2 OF IMPLEMENTATION	Н	ghway Other	99	STATEWIDE PROJECT	C-4902A	Exempt										
ROWAN HORAH STREET	ET	SALISBURY	BRENNER AVENUE TO PARTEE STREET	H	ghway Other	9	Cabarrus-Rowan MPO	C-4908A	Exempt										PROJECT DELETED AT MPO REQUEST
GUILFORD, FORSYTH, CASWELL, DAVIDSON, MONTGOMERY, RANDOLPH, ROCKINGHAM	l	REGIONAL	PIEDMONT AUTHORITY FOR REGIONAL TRANSPORTATION (PART). IMPLEMENT A REGIONAL AIR QUALITY AWARENESS PROGRAM.	1	ghway Other	7, 8, 9	Greensboro Urban Area MPO, Northwest Piedmont RPO, Winston- Salem Urban Area MPO	- C-4936	Exempt										IN PROGRESS BY PIEDMONT AUTHORITY FOR REGIONAL TRANSPORTATION

			BASIC PROJECT INFORMATION	ı										FISC	CAL YEAR PROJECT PH	ASE SCHEDULED TO ST	TART				
COUNTY(S)	ROUTE/CITY	RESPONSIBLE AGENCY	DESCRIPTION	LENGTH (MILES)	MODE	FUNDING PROGRAM	DIVISION(S)	MPOs/RPOs	PROJECT ID	STI CATEGORY FUNDED	FUNDING SOURCE (SEE FUNDING SOURCES TAB FOR MORE INFO)	RIGHT-OF-WAY PROJECTED SCHEDULE	TOTAL REMAINING FUNDS NEEDED FOR RIGHT-OF-WAY	UTILITIES PROJECTED SCHEDULE	TOTAL REMAINING FUNDS NEEDED FOR UTILITIES	CONSTRUCTION PROJECTED SCHEDULE	TOTAL REMAINING FUNDS NEEDED FOR CONSTRUCTION	PROJECTED SCHEDULE FOR OTHER ACTIVITIES	TOTAL REMAINING FUNDS FOR OTHER ACTIVITIES	TOTAL REMAINING FUNDS NEEDED	COMMENT
STATEWIDE	VARIOUS	NCDOT	STATEWIDE CMAQ PROJECTS TO IMPROVE AIR QUALITY WITHIN NONATTAINMENT AND MAINTENANCE AREAS.		Highway	Other	99	STATEWIDE PROJECT	C-5600	Exempt											
CABARRUS, ROWAN	VARIOUS	CONCORD	PROJECTS TO IMPROVE CONGESTION AND AIR QUALITY IN THE CABARRUS-ROWAN MPO.		Highway	Other	9, 10	Cabarrus-Rowan MPO	C-5603	Exempt	CMAQ, L	2020	\$309,000			2020	\$1,848,000	2020	\$927,000	\$3,084,000 IN	PROGRESS
ROWAN	OLD CONCORD ROAD	SALISBURY	RYAN STREET TO JAKE ALEXANDER BOULEVARD. CONSTRUCT SIDEWALKS.		Highway	Other	9	Cabarrus-Rowan MPO	C-5603D	Exempt	CMAQ, L					2023	\$369,000			\$369,000	
ROWAN	BRENNER AVENUE	SALISBURY	STATESVILLE BOULEVARD TO WEST HORAH STREET AND BRENNER AVENUE AT LINK AVENUE IN SALISBURY.		Highway	Other	9	Cabarrus-Rowan MPO	C-5603H	Exempt	CMAQ, L					2023	\$643,000			\$643,000	
DAVIDSON, GUILFORD, FORSYTH	VARIOUS	HIGH POINT	PROJECTS TO IMPROVE CONGESTION AND AIR QUALITY IN THE HIGH POINT MPO.		Highway	Other	7, 9	High Point Urban Area MPO	C-5609	Exempt	CMAQ, L	2020	\$243,000			2020	\$1,455,000	2020	\$729,000	\$2,427,000 IN	PROGRESS
DAVIE	VARIOUS	NCDOT	PROJECTS TO IMPROVE CONGESTION AND AIR QUALITY IN THE NORTHWEST PIEDMONT RPO.		Highway	Other	9	Northwest Piedmont RPO	C-5614	Exempt	CMAQ, L	2020	\$12,000			2020	\$57,000	2020	\$36,000	\$105,000	
FORSYTH, DAVIDSON, DAVIE	VARIOUS	WINSTON-SALEM	PROJECTS TO IMPROVE CONGESTION AND AIR QUALITY IN THE WINSTON-SALEM URBAN AREA MPO.		Highway	Other	9	Winston-Salem Urban Area MPO	C-5620	Exempt	CMAQ, L	2020	\$366,000			2020	\$5,331,000	2020	\$1,098,000	\$6,795,000 IN	PROGRESS
STATEWIDE	VARIOUS	NORTH CAROLINA CLEAN ENERGY TECHNOLOGY CENTER	NORTH CAROLINA CLEAN ENERGY TECHNOLOGY CENTER. CONDUCT A CLEAN-FUEL ADVANCED TECHNOLOGY OUTREACH AND AWARENESS PROGRAM, INCLUDING EMISSIONS-REDUCING SUB-AWARDS, IN ALL CMAQELIGIBLE COUNTIES.		Highway	Other	99	STATEWIDE PROJECT	C-5702	Exempt											
STATEWIDE	various	NORTH CAROLINA CLEAN ENERGY TECHNOLOGY CENTER NORTH CAROLINA	NORTH CAROLINA CLEAN ENERGY TECHNOLOGY CENTER. CONDUCT A CLEAN-FUEL ADVANCED TECHNOLOGY OUTREACH AND AWARENESS PROGRAM IN ALL CMAQ- ELIGIBLE COUNTIES.		Highway	Other	99	STATEWIDE PROJECT	C-5702A	Exempt										IN	PROGRESS
STATEWIDE	VARIOUS	CLEAN ENERGY TECHNOLOGY CENTER	NORTH CAROLINA CLEAN ENERGY TECHNOLOGY CENTER. EMISSIONS-REDUCING SUB-AWARDS IN ALL CMAQ- ELIGIBLE COUNTIES.	•	Highway	Other	99	STATEWIDE PROJECT	C-5702B	Exempt										IN	PROGRESS
STATEWIDE	VARIOUS	NORTH CAROLINA CLEAN ENERGY TECHNOLOGY CENTER	NORTH CAROLINA CLEAN ENERGY TECHNOLOGY CENTER. EMISSIONS-REDUCING SUB-AWARDS IN ALL CMAQ- ELIGIBLE COUNTIES.		Highway	Other	99	STATEWIDE PROJECT	C-5702C	Exempt											
STATEWIDE	various	NORTH CAROLINA CLEAN ENERGY TECHNOLOGY CENTER	NORTH CAROLINA CLEAN ENERGY TECHNOLOGY CENTER. CONDUCT A CLEAN-FUEL ADVANCED TECHNOLOGY OUTREACH AND AWARENESS PROGRAM IN ALL CMAQ-ELIGIBLE COUNTIES.		Highway	Other	99	STATEWIDE PROJECT	C-5702D	Exempt	CMAQ, L							2022	\$9,093,000	\$9,093,000	
STATEWIDE	VARIOUS	NORTH CAROLINA CLEAN ENERGY TECHNOLOGY CENTER	NORTH CAROLINA CLEAN ENERGY TECHNOLOGY CENTER. EMISSIONS-REDUCING SUB-AWARDS IN ALL CMAQ-ELIGIBLE COUNTIES.		Highway	Other	99	STATEWIDE PROJECT	C-5702E	Exempt	CMAQ, L							2022	\$5,584,000	\$5,584,000	
STATEWIDE	VARIOUS	NCDOT	VEGETATION MANAGEMENT - CLEAR ZONE IMPROVEMENT AND LANDSCAPING STATEWIDE.		Highway	Other	99	STATEWIDE PROJECT	ER-5600	Division 99	STPE					2022	\$9,000,000			\$9,000,000 IN	PROGRESS
MECKLENBURG, WAKE, GUILFORD, FORSYTH, DURHAM, CABARRUS, GASTON, JOHNSTON, UNION, CATAWBA, DAVIDSON, IREDELL, ORANGE, ROWAN, NASH, DAVIE, EDGECOMBE, GRANVILLE, HAYWOOD	VARIOUS	NCDOT	NCDOT TRAFFIC SYSTEMS OPERATIONS. INSTALL STATEWIDE ITS DEVICE OPERATIONS.		Highway	Other	4, 5, 7, 9, 10, 12, 14	Charlotte Regional TPO, Capital Area MPO, Durham-Chapel Hill- Carrboro MPO, Winston-Salem Urban Area MPO, Greensboro Urban Area MPO, Gabarrus-Rowan MPO, High Point Urban Area MPO, Gaston-Cleveland-Lincoln MPO, Greater Hickory MPO, Rocky Mount Urban Area MP	но-0005	Exempt	CMAQ, S(M)					2022	\$21,605,000			\$21,605,000 UN	DER CONSTRUCTION.
MECKLENBURG, WAKE, GUILFORD, FORSYTH, DURHAM, CABARRUS, GASTON, JOHNSTON, UNION, CATAWBA, DAVIDSON, IREDELL, ORANGE, ROWAN, LINCOLIN, NASH, CHATHAM, DAVIE, EDGECOMBE, FRANKLIN, GRANVILLE, HAYWOOD, PERSON, SWAIN	NORTH CAROLINA DEPARTMENT OF ENVIRONMENT AND NATUR	NCDOT	NORTH CAROLINA AIR AWARENESS OUTREACH PROGRAN TO PROVIDE EDUCATION AND PRODUCE DAILY AIR QUALITY FORECAST.	и	Highway	Other	4, 5, 7, 8, 9, 10 12, 14	Charlotte Regional TPO, Capital Area MPO, Durham-Chapel Hill- Carrboro MPO, Cabarrus-Rowan MPO, Winston-Salem Urban Area MPO, Gaston-Cleveland-Lincoln MPO, Greensboro Urban Area MPO, High Point Urban Area MPO, Greater Hickory MPO, Kerr-Tar RPO, Rocky Mount	но-0009	Exempt	CMAQ, L, S							2022	\$1,604,000	\$1,604,000 DA	FUNDING REFLECTS PARTICIPATION BY Q - IN PROGRESS
STATEWIDE	STATEWIDE TRAFFIC OPERATIONS	NCDOT	IMPLEMENT STATEWIDE TRAFFIC OPERATIONS ACTIVITIE: SUCH AS TRAFFIC MANAGEMENT CENTERS, TRAVELER INFORMATION, INTELLIGENT TRANSPORTATION SYSTEMS (ITS), AND TRAFFIC INCIDENT AND EVENT MANAGEMENT.		Highway	Other	99	STATEWIDE PROJECT	НО-0010	Statewide Mobility											

			BASIC PROJECT INFORMATION				_						FISC	CAL YEAR PROJECT PH	ASE SCHEDULED TO S	TART				
										FUNDING SOURCE	RIGHT-OF-WAY	TOTAL REMAINING	UTILITIES	TOTAL REMAINING	CONSTRUCTION	TOTAL REMAINING	PROJECTED	TOTAL REMAINING		
COUNTY(S)	ROUTE/CITY	RESPONSIBLE AGENCY	DESCRIPTION	(MILES) MODE	FUNDING PROGRAM	DIVISION(S)	MPOs/RPOs	PROJECT ID	STI CATEGORY FUNDED	(SEE FUNDING SOURCES TAB FOR MORE INFO)	PROJECTED SCHEDULE	FUNDS NEEDED FOR RIGHT-OF-WAY	PROJECTED SCHEDULE	FUNDS NEEDED FOR UTILITIES	PROJECTED SCHEDULE	FUNDS NEEDED FOR CONSTRUCTION	SCHEDULE FOR OTHER ACTIVITIES	FUNDS FOR OTHER ACTIVITIES	TOTAL REMAINING FUNDS NEEDED	COMMENT
WAKE, IREDELL, MECKLENBURG, ROWAN, CLEVELAND, UNION, CABARRUS, GASTON, JOHNSTON, DURHAM, LINCOLN, FRANKLIN, ORANGE, CHATHAM, GRANVILLE, HARNETT	STATEWIDE TRAFFIC OPERATIONS	NCDOT	IMPLEMENT STATEWIDE TRAFFIC OPERATIONS ACTIVITIES SUCH AS TRAFFIC MANAGEMENT CENTERS, TRAVELER INFORMATION, INTELLIGENT TRANSPORTATION SYSTEMS (ITS), AND TRAFFIC INCIDENT AND EVENT MANAGEMENT IN THE TRIANGLE AND METROLINA AREAS.	Highway	Other	4, 5, 6, 7, 8, 9	Capital Area MPO, Charlotte Regional TPO, Gaston-Cleveland- Lincoln MPO, Cabarrus-Rowan MPO, Durham-Chapel Hill- Carrboro MPO	HO-0010A	Statewide Mobility	CRPANY, S(M)							2023	\$4,000,000	\$4,000,000	
STATEWIDE	STATEWIDE TRAFFIC OPERATIONS	NCDOT	IMPLEMENT STATEWIDE TRAFFIC OPERATIONS ACTIVITIES SUCH AS TRAFFIC MANAGEMENT CENTERS, TRAVELER INFORMATION, INTELLIGENT TRANSPORTATION SYSTEMS (ITS), AND TRAFFIC INCIDENT AND EVENT MANAGEMENT ACROSS THE ENTIRE STATE.	Highway	Other	99	STATEWIDE PROJECT	HO-0010B	Exempt	CMAQ, S(M)							2024	\$93,220,000	\$93,220,000	
STATEWIDE	VARIOUS	NCDOT	PHOTOGRAMMETRY, PRELIMINARY ENGINEERING FOR MISCELLANEOUS PROJECTS	Highway	Other	99	STATEWIDE PROJECT	M-0219	Statewide Mobility											
STATEWIDE	VARIOUS	NCDOT	PHOTOGRAMMETRY, PRELIMINARY ENGINEERING FOR MISCELLANEOUS PROJECTS	Highway	Other	99	STATEWIDE PROJECT	M-0219DIV	Division 99	Т							2020	\$1,200,000	\$1,200,000	
STATEWIDE	VARIOUS	NCDOT	PHOTOGRAMMETRY, PRELIMINARY ENGINEERING FOR MISCELLANEOUS PROJECTS	Highway	Other	99	STATEWIDE PROJECT	M-0219REG	Region SW	Т							2020	\$1,200,000	\$1,200,000	
STATEWIDE	VARIOUS	NCDOT	PHOTOGRAMMETRY, PRELIMINARY ENGINEERING FOR MISCELLANEOUS PROJECTS	Highway	Other	99	STATEWIDE PROJECT	M-0219SW	Statewide Mobility	Т							2020	\$1,600,000	\$1,600,000	
STATEWIDE	VARIOUS	NCDOT	TECHNICAL SERVICES, PRELIMINARY ENGINEERING FOR MISCELLANEOUS PROJECTS.	Highway	Other	99	STATEWIDE PROJECT	M-0360	,											IN PROGRESS
STATEWIDE	VARIOUS	NCDOT	TECHNICAL SERVICES, PRELIMINARY ENGINEERING FOR MISCELLANEOUS PROJECTS.	Highway	Other	99	STATEWIDE PROJECT	M-0360DIV	Division 99	Т							2020	\$1,200,000	\$1,200,000	
STATEWIDE	VARIOUS	NCDOT	TECHNICAL SERVICES, PRELIMINARY ENGINEERING FOR MISCELLANEOUS PROJECTS.	Highway	Other	99	STATEWIDE PROJECT	M-0360REG	Region SW	Т							2020	\$1,200,000	\$1,200,000	
STATEWIDE	VARIOUS	NCDOT	TECHNICAL SERVICES, PRELIMINARY ENGINEERING FOR MISCELLANEOUS PROJECTS.	Highway	Other	99	STATEWIDE PROJECT	M-0360SW	Statewide	Т							2020	\$1,600,000	\$1,600,000	
CT4T514/05	Luanous.	NODOT	STATEWIDE GEOTECHNICAL STUDIES AND		0.1		CTATELUIDE DOOLEGE	14.0076	Mobility											W PRO CREES
STATEWIDE	VARIOUS	NCDOT	INVESTIGATIONS PROJECT TO COVER NON-PROJECT SPECIFIC WORK.	Highway	Other	99	STATEWIDE PROJECT	M-0376												IN PROGRESS
STATEWIDE	VARIOUS	NCDOT	STATEWIDE GEOTECHNICAL STUDIES AND INVESTIGATIONS PROJECT TO COVER NON-PROJECT SPECIFIC WORK. STATEWIDE GEOTECHNICAL STUDIES AND	Highway	Other	99	STATEWIDE PROJECT	M-0376DIV	Division 99	Т							2020	\$4,320,000	\$4,320,000	
STATEWIDE	VARIOUS	NCDOT	INVESTIGATIONS PROJECT TO COVER NON-PROJECT SPECIFIC WORK. STATEWIDE GEOTECHNICAL STUDIES AND	Highway	Other	99	STATEWIDE PROJECT	M-0376REG	Region SW	Т							2020	\$4,320,000	\$4,320,000	
STATEWIDE	VARIOUS	NCDOT	INVESTIGATIONS PROJECT TO COVER NON-PROJECT SPECIFIC WORK.	Highway	Other	99	STATEWIDE PROJECT	M-0376SW	Statewide Mobility	Т							2020	\$5,670,000	\$5,670,000	
STATEWIDE	VARIOUS	NCDOT	STRUCTURE DESIGN, PRELIMINARY ENGINEERING FOR MISCELLANEOUS PROJECTS.	Highway	Other	99	STATEWIDE PROJECT	M-0391												IN PROGRESS
STATEWIDE	VARIOUS	NCDOT	STRUCTURE DESIGN, PRELIMINARY ENGINEERING FOR MISCELLANEOUS PROJECTS.	Highway	Other	99	STATEWIDE PROJECT	M-0391DIV	Division 99	Т							2020	\$1,920,000	\$1,920,000	
STATEWIDE	VARIOUS	NCDOT	STRUCTURE DESIGN, PRELIMINARY ENGINEERING FOR MISCELLANEOUS PROJECTS.	Highway	Other	99	STATEWIDE PROJECT	M-0391REG	Region SW	Т							2020	\$1,920,000	\$1,920,000	
STATEWIDE	VARIOUS	NCDOT	STRUCTURE DESIGN, PRELIMINARY ENGINEERING FOR MISCELLANEOUS PROJECTS.	Highway	Other	99	STATEWIDE PROJECT	M-0391SW	Statewide Mobility	Т							2020	\$2,560,000	\$2,560,000	
STATEWIDE	VARIOUS	NCDOT	HYDRAULICS, PRELIMINARY ENGINEERING FOR MISCELLANEOUS PROJECTS.	Highway	Other	99	STATEWIDE PROJECT	M-0392												IN PROGRESS
STATEWIDE	VARIOUS	NCDOT	HYDRAULICS, PRELIMINARY ENGINEERING FOR MISCELLANEOUS PROJECTS.	Highway	Other	99	STATEWIDE PROJECT	M-0392DIV	Division 99	Т							2020	\$768,000	\$768,000	
STATEWIDE	VARIOUS	NCDOT	HYDRAULICS, PRELIMINARY ENGINEERING FOR MISCELLANEOUS PROJECTS.	Highway	Other	99	STATEWIDE PROJECT	M-0392REG	Region SW	Т							2020	\$768,000	\$768,000	
STATEWIDE	VARIOUS	NCDOT	HYDRAULICS, PRELIMINARY ENGINEERING FOR MISCELLANEOUS PROJECTS.	Highway	Other	99	STATEWIDE PROJECT	M-0392SW	Statewide Mobility	Т							2020	\$1,024,000	\$1,024,000	
STATEWIDE	VARIOUS	NCDOT	STATEWIDE LANDSCAPE PLANS FOR STIP CONSTRUCTION PROJECTS.	Highway	Other	99	STATEWIDE PROJECT	M-0451	iviobility											
STATEWIDE	VARIOUS	NCDOT	STATEWIDE LANDSCAPE PLANS FOR STIP CONSTRUCTION		Other	99	STATEWIDE PROJECT	M-0451DIV	Division 99	Т							2020	\$336,000	\$336,000	
STATEWIDE	VARIOUS	NCDOT	PROJECTS. STATEWIDE LANDSCAPE PLANS FOR STIP CONSTRUCTION		Other	99	STATEWIDE PROJECT	M-0451REG	Region SW	Т							2020	\$336,000		
STATEWIDE	VARIOUS	NCDOT	PROJECTS. STATEWIDE LANDSCAPE PLANS FOR STIP CONSTRUCTION	.	Other	99	STATEWIDE PROJECT	M-0451SW	Statewide	Т							2020	\$448,000		
STATEWIDE	VARIOUS	NCDOT	PROJECTS. TOLLING/FINANCIAL FEASIBILITY STUDIES.	Highway	Other	99	STATEWIDE PROJECT	M-0452	Mobility Statewide	Т							2020	\$3,200,000		
STATEWIDE	VARIOUS		STATEWIDE PROJECT DEVELOPMENT AND ENVIRONMENTAL ANALYSIS, PRELIMINARY ENGINEERING FOR MISCELLANEOUS PROJECTS.		Other	99	STATEWIDE PROJECT	M-0479	Mobility									33, 33,	,,,,,,,,,,,,,,,,,,,,,,,,,,,,,,,,,,,,,,,	
STATEWIDE	VARIOUS		STATEWIDE PROJECT DEVELOPMENT AND ENVIRONMENTAL ANALYSIS, PRELIMINARY ENGINEERING FOR ATLAS SAP INTEGRATION PROJECT.	Highway	Other	99	STATEWIDE PROJECT	M-0479A												
STATEWIDE	VARIOUS		STATEWIDE PROJECT DEVELOPMENT AND ENVIRONMENTAL ANALYSIS, PRELIMINARY ENGINEERING FOR ATLAS SAP INTEGRATION PROJECT.	Highway	Other	99	STATEWIDE PROJECT	M-0479ADIV	Division 99	Т							2020	\$7,200,000	\$7,200,000	

		,	BASIC PROJECT INFORMATION	N .		1							FISO	CAL YEAR PROJECT PH	ASE SCHEDULED TO	START				
COUNTY(S)	ROUTE/CITY	RESPONSIBLE AGENCY	DESCRIPTION	LENGTH (MILES)	FUNDING PROGRAM	DIVISION(S)	MPOs/RPOs	PROJECT ID	STI CATEGORY FUNDED	FUNDING SOURCE (SEE FUNDING SOURCES TAB FOR MORE INFO)	RIGHT-OF-WAY PROJECTED SCHEDULE	TOTAL REMAINING FUNDS NEEDED FOR RIGHT-OF-WAY	UTILITIES PROJECTED SCHEDULE	TOTAL REMAINING FUNDS NEEDED FOR UTILITIES	CONSTRUCTION PROJECTED SCHEDULE	TOTAL REMAINING FUNDS NEEDED FOR CONSTRUCTION	PROJECTED SCHEDULE FOR OTHER ACTIVITIES	TOTAL REMAINING FUNDS FOR OTHER ACTIVITIES	TOTAL REMAINING FUNDS NEEDED	COMMENT
STATEWIDE	VARIOUS	NCDOT	STATEWIDE PROJECT DEVELOPMENT AND ENVIRONMENTAL ANALYSIS, PRELIMINARY ENGINEERING FOR ATLAS SAP INTEGRATION PROJECT.	G Highwa	y Other	99	STATEWIDE PROJECT	M-0479AREG	Region SW	т							2020	\$7,200,000	\$7,200,000	
STATEWIDE	VARIOUS	NCDOT	STATEWIDE PROJECT DEVELOPMENT AND ENVIRONMENTAL ANALYSIS, PRELIMINARY ENGINEERING FOR ATLAS SAP INTEGRATION PROJECT.	G Highwa	y Other	99	STATEWIDE PROJECT	M-0479ASW	Statewide Mobility	т							2020	\$9,600,000	\$9,600,000	
STATEWIDE	VARIOUS	NCDOT	STATEWIDE PROJECT DEVELOPMENT AND ENVIRONMENTAL ANALYSIS, PRELIMINARY ENGINEERING FOR ATLAS ENVIRONMENTAL ANALYSIS UNIT GROUPS.	G Highwa	y Other	99	STATEWIDE PROJECT	M-0479B												
STATEWIDE	VARIOUS	NCDOT	STATEWIDE PROJECT DEVELOPMENT AND ENVIRONMENTAL ANALYSIS, PRELIMINARY ENGINEERING FOR ATLAS ENVIRONMENTAL ANALYSIS UNIT GROUPS.	G Highwa	y Other	99	STATEWIDE PROJECT	M-0479BDIV	Division 99	Т							2020	\$2,400,000	\$2,400,000	
STATEWIDE	VARIOUS	NCDOT	STATEWIDE PROJECT DEVELOPMENT AND ENVIRONMENTAL ANALYSIS, PRELIMINARY ENGINEERING FOR ATLAS ENVIRONMENTAL ANALYSIS UNIT GROUPS.	G Highwa	y Other	99	STATEWIDE PROJECT	M-0479BREG	Region SW	Т							2020	\$2,400,000	\$2,400,000	
STATEWIDE	VARIOUS	NCDOT	STATEWIDE PROJECT DEVELOPMENT AND ENVIRONMENTAL ANALYSIS, PRELIMINARY ENGINEERING FOR ATLAS ENVIRONMENTAL ANALYSIS UNIT GROUPS.	G Highwa	y Other	99	STATEWIDE PROJECT	M-0479BSW	Statewide Mobility	Т							2020	\$3,200,000	\$3,200,000	
STATEWIDE	VARIOUS	NCDOT	STATEWIDE PROJECT DEVELOPMENT AND ENVIRONMENTAL ANALYSIS, PRELIMINARY ENGINEERING FOR MISCELLANEOUS PROJECTS.	G Highwa	y Other	99	STATEWIDE PROJECT	M-0479DIV	Division 99	Т							2020	\$24,000,000	\$24,000,000	
STATEWIDE	VARIOUS	NCDOT	STATEWIDE PROJECT DEVELOPMENT AND ENVIRONMENTAL ANALYSIS, PRELIMINARY ENGINEERING	G Highwa	y Other	99	STATEWIDE PROJECT	M-0479REG	Region SW	Т							2020	\$24,000,000	\$24,000,000	
STATEWIDE	VARIOUS	NCDOT	FOR MISCELLANEOUS PROJECTS. STATEWIDE PROJECT DEVELOPMENT AND ENVIRONMENTAL ANALYSIS, PRELIMINARY ENGINEERING	G Highwa	y Other	99	STATEWIDE PROJECT	M-0479SW	Statewide Mobility	Т							2020	\$32,000,000	\$32,000,000	
STATEWIDE	VARIOUS	NCDOT	FOR MISCELLANEOUS PROJECTS. FEDERAL STATE TRANSPORTATION INNOVATION COUNCI (STIC) INCENTIVE FUNDED PROJECTS	IL Highwa	y Other	99	STATEWIDE PROJECT	M-0482	Exempt	DP, S(M)							2023	\$500,000	\$500,000	DP FUNDS REPRESENT FEDERAL STIC FUNDS.
STATEWIDE	VARIOUS	NCDOT	TRANSPORTATION PROGRAM MANAGEMENT UNIT (TPMU) OVERSIGHT FOR LOCALLY-ADMINISTERED PROJECTS INCLUDING PREPARATION OF AGREEMENTS AND FUNDING AUTHORIZATION REQUESTS.	Highwa	y Other	99	STATEWIDE PROJECT	M-0505	Division 99	Т							2020	\$4,800,000	\$4,800,000	
STATEWIDE	VARIOUS	NCDOT	RIGHT-OF-WAY BRANCH, REVIEW OF LOCAL PUBLIC AGENCY (LPA) PROJECTS BY THE APPRAISAL SECTION.	Highwa	y Other	99	STATEWIDE PROJECT	M-0515	Division 99	Т	2020	\$4,000,000							\$4,000,000	
STATEWIDE	VARIOUS	NCDOT	TRANSPORTATION PLANNING BRANCH, TRAFFIC FORECASTING FOR MISCELLANEOUS PROJECTS.	Highwa	y Other	99	STATEWIDE PROJECT	M-0521												IN PROGRESS
STATEWIDE	VARIOUS	NCDOT	TRANSPORTATION PLANNING BRANCH, TRAFFIC FORECASTING FOR MISCELLANEOUS PROJECTS ON THE DIVISION TIER.	Highwa	y Other	99	STATEWIDE PROJECT	M-0521DIV	Division 99	Т							2020	\$100,000	\$100,000	
STATEWIDE	VARIOUS	NCDOT	TRANSPORTATION PLANNING BRANCH, TRAFFIC FORECASTING FOR MISCELLANEOUS PROJECTS ON THE REGIONAL TIER.	Highwa	y Other	99	STATEWIDE PROJECT	M-0521REG	Region SW	Т							2020	\$100,000	\$100,000	
STATEWIDE	VARIOUS	NCDOT	TRANSPORTATION PLANNING BRANCH, TRAFFIC FORECASTING FOR MISCELLANEOUS PROJECTS ON THE STATEWIDE TIER.	Highwa	y Other	99	STATEWIDE PROJECT	M-0521SW	Statewide Mobility	Т							2020	\$100,000	\$100,000	
STATEWIDE	VARIOUS	NCDOT	HYDRAULICS, PRELIMINARY ENGINEERING FOR THE HIGHWAY FLOODPLAIN PROGRAM (HFP) TO FACILITATE FEDERAL EMERGENCY MANAGEMENT AGENCY (FEMA) AND NATIONAL FLOOD INSURANCE PROGRAM (NFIP) COMPLIANCE AND FLOOD RESILIENCE.	Highwa	y Other	99	STATEWIDE PROJECT	M-0534												IN PROGRESS
STATEWIDE	VARIOUS	NCDOT	PRELIMINARY ENGINEERING FOR THE HIGHWAY FLOODPLAIN PROGRAM (HFP) TO FACILITATE FEDERAL EMERGENCY MANAGEMENT AGENCY (FEMA) AND NATIONAL FLOOD INSURANCE PROGRAM (NFIP) COMPLIANCE AND FLOOD RESILIENCE.	Highwa	y Other	99	STATEWIDE PROJECT	M-0534DIV	Division 99	Т							2020	\$9,600,000	\$9,600,000	
STATEWIDE	VARIOUS	NCDOT	PRELIMINARY ENGINEERING FOR THE HIGHWAY FLOODPLAIN PROGRAM (HFP) TO FACILITATE FEDERAL EMERGENCY MANAGEMENT AGENCY (FEMA) AND NATIONAL FLOOD INSURANCE PROGRAM (NFIP) COMPLIANCE AND FLOOD RESILIENCE.	Highwa	y Other	99	STATEWIDE PROJECT	M-0534REG	Region SW	Т							2020	\$9,600,000	\$9,600,000	
STATEWIDE	VARIOUS	NCDOT	PRELIMINARY ENGINEERING FOR THE HIGHWAY FLOODPLAIN PROGRAM (HFP) TO FACILITATE FEDERAL EMERGENCY MANAGEMENT AGENCY (FEMA) AND NATIONAL FLOOD INSURANCE PROGRAM (NFIP) COMPLIANCE AND FLOOD RESILIENCE.	Highwa	y Other	99	STATEWIDE PROJECT	M-05345W	Statewide Mobility	Т							2020	\$12,800,000	\$12,800,000	
STATEWIDE	VARIOUS	NCDOT	ENVIRONMENTAL MITIGATION AND MINIMIZATION.	Highwa	y Other	99	STATEWIDE PROJECT	M-0539												
STATEWIDE	VARIOUS	NCDOT	ENVIRONMENTAL MITIGATION AND MINIMIZATION.	Highwa	y Other	99	STATEWIDE PROJECT	M-0539DIV	Division 99	Т							2020	\$43,200,000	\$43,200,000	
STATEWIDE	VARIOUS	NCDOT	ENVIRONMENTAL MITIGATION AND MINIMIZATION.	Highwa	y Other	99	STATEWIDE PROJECT	M-0539REG	Region SW	Т							2020	\$43,200,000	\$43,200,000	
STATEWIDE	VARIOUS	NCDOT	ENVIRONMENTAL MITIGATION AND MINIMIZATION.	Highwa	y Other	99	STATEWIDE PROJECT	M-0539SW	Statewide Mobility	Т							2020	\$57,600,000	\$57,600,000	
STATEWIDE	VARIOUS	NCDOT	ROADWAY DESIGN - OPEN ROADS DESIGNER (ORD) TRANING AND DEVELOPMENT.	Highwa	y Other	99	STATEWIDE PROJECT	M-0552A												

			BASIC PROJECT INFORMATIO	N									FISC	AL YEAR PROJECT PH	ASE SCHEDULED TO S	TART				
COUNTY(S)	ROUTE/CITY	RESPONSIBLE AGENCY	DESCRIPTION	LENGTH MODE (MILES)	FUNDING PROGRAM	DIVISION(S)	MPOs/RPOs	PROJECT ID	STI CATEGORY FUNDED	FUNDING SOURCE (SEE FUNDING SOURCES TAB FOR MORE INFO)	RIGHT-OF-WAY PROJECTED SCHEDULE	TOTAL REMAINING FUNDS NEEDED FOR RIGHT-OF-WAY	UTILITIES PROJECTED SCHEDULE	TOTAL REMAINING FUNDS NEEDED FOR UTILITIES	CONSTRUCTION PROJECTED SCHEDULE	TOTAL REMAINING FUNDS NEEDED FOR CONSTRUCTION	PROJECTED SCHEDULE FOR OTHER ACTIVITIES	TOTAL REMAINING FUNDS FOR OTHER ACTIVITIES	TOTAL REMAINING FUNDS NEEDED	COMMENT
STATEWIDE	VARIOUS	NCDOT	ROADWAY DESIGN - OPEN ROADS DESIGNER (ORD) TRANING AND DEVELOPMENT.	Highway	Other	99	STATEWIDE PROJECT	M-0552ADIV	Division 99	Т							2022	\$750,000	\$750,000	
STATEWIDE	VARIOUS	NCDOT	ROADWAY DESIGN - OPEN ROADS DESIGNER (ORD) TRANING AND DEVELOPMENT.	Highway	Other	99	STATEWIDE PROJECT	M-0552AREG	Region SW	Т							2022	\$750,000	\$750,000	
STATEWIDE	VARIOUS	NCDOT	ROADWAY DESIGN - OPEN ROADS DESIGNER (ORD)	Highway	Other	99	STATEWIDE PROJECT	M-0552ASW	Statewide	Т							2022	\$1,000,000	\$1,000,000	
STATEWIDE	VARIOUS	NCDOT	TRANING AND DEVELOPMENT. ROADWAY DESIGN - TRAINING AND DEVELOPMENT FOR		Other	99	STATEWIDE PROJECT	M-0552B	Mobility											
STATEWIDE	VARIOUS	NCDOT	MISCELLANEOUS PROJECTS. ROADWAY DESIGN - TRAINING AND DEVELOPMENT FOR		Other	99	STATEWIDE PROJECT	M-0552BDIV	Division 99	т							2022	\$924,000	\$924,000	
STATEWIDE	VARIOUS	NCDOT	MISCELLANEOUS PROJECTS. ROADWAY DESIGN - TRAINING AND DEVELOPMENT FOR		Other	99	STATEWIDE PROJECT	M-0552BREG	Region SW	· -							2022	\$924,000	\$924,000	
			MISCELLANEOUS PROJECTS. ROADWAY DESIGN - TRAINING AND DEVELOPMENT FOR	Highway					Statewide	-										
STATEWIDE STATEWIDE	VARIOUS VARIOUS	NCDOT NCDOT	MISCELLANEOUS PROJECTS. DIGITAL DELIVERY INITIATIVE.	Highway	Other Other	99	STATEWIDE PROJECT STATEWIDE PROJECT	M-0552BSW M-0552C	Mobility	Į.							2022	\$1,232,000	\$1,232,000	
STATEWIDE	VARIOUS	NCDOT	DIGITAL DELIVERY INITIATIVE.	Highway	Other	99	STATEWIDE PROJECT	M-0552CDIV	Division 99	T							2023	\$150,000 \$150,000		
STATEWIDE STATEWIDE	VARIOUS VARIOUS	NCDOT NCDOT	DIGITAL DELIVERY INITIATIVE. DIGITAL DELIVERY INITIATIVE.	Highway Highway	Other Other	99	STATEWIDE PROJECT STATEWIDE PROJECT	M-0552CREG M-0552CSW	Region SW Statewide	T							2023	\$150,000 \$200,000	\$150,000 \$200,000	
STATEWIDE	VARIOUS		TECHNICAL SERVICES. PRELIMINARY ENGINEERING FOR	Highway	Other	99	STATEWIDE PROJECT	M-0553A	Mobility								-		,	
STATEWIDE	VARIOUS	NCDOT	MISCELLANEOUS PROJECTS. INTEGRATED PROJECT DELIVERY.	Highway	Other	99	STATEWIDE PROJECT	M-0553ADIV	Exempt	T							2022	\$4,350,000	\$4,350,000	
STATEWIDE STATEWIDE	VARIOUS VARIOUS	NCDOT NCDOT	INTEGRATED PROJECT DELIVERY. INTEGRATED PROJECT DELIVERY.	Highway	Other	99 99	STATEWIDE PROJECT STATEWIDE PROJECT	M-0553AREG M-0553ASW	Exempt	T							2022 2022	\$4,350,000 \$5,800,000	\$4,350,000 \$5,800,000	
STATEWIDE	VARIOUS	NCDU I	TECHNICAL SERVICES. PRELIMINARY ENGINEERING FOR	Highway Highway	Other Other	99	STATEWIDE PROJECT	M-0553ASW M-0553B	Exempt								2022	φο,συυ,υυυ	φο,συυ,000	
STATEWIDE	VARIOUS	NCDOT	MISCELLANEOUS PROJECTS. TRAINING AND SPECIAL PROJECTS.	Highway	Other	99	STATEWIDE PROJECT	M-0553BDIV	Exempt	Т							2022	\$3,000,000	\$3,000,000	
STATEWIDE	VARIOUS	NCDOT	TRAINING AND SPECIAL PROJECTS.	Highway	Other	99	STATEWIDE PROJECT	M-0553BREG	Exempt	T							2022	\$3,000,000	\$3,000,000	
STATEWIDE	VARIOUS	NCDOT	TRAINING AND SPECIAL PROJECTS. NCDOT MITIGATION ORDER TO DIVISION OF MITIGATION	Highway N	Other	99	STATEWIDE PROJECT	M-0553BSW	Exempt	Т							2022	\$4,000,000	\$4,000,000	
STATEWIDE	VARIOUS	NCDOT	SERVICES (DMS). NCDOT MITIGATION ORDER TO DIVISION OF MITIGATION	Highway	Other	99	STATEWIDE PROJECT	M-0554												
STATEWIDE	VARIOUS	NCDOT	SERVICES (DMS).	Highway	Other	99	STATEWIDE PROJECT	M-0554DIV	Division 99	Т							2022	\$105,000,000	\$105,000,000	
STATEWIDE	VARIOUS	NCDOT	NCDOT MITIGATION ORDER TO DIVISION OF MITIGATION SERVICES (DMS).	Highway	Other	99	STATEWIDE PROJECT	M-0554REG	Region SW	Т							2022	\$105,000,000	\$105,000,000	
STATEWIDE	VARIOUS	NCDOT	NCDOT MITIGATION ORDER TO DIVISION OF MITIGATION SERVICES (DMS).	N Highway	Other	99	STATEWIDE PROJECT	M-0554SW	Statewide Mobility	T							2022	\$140,000,000	\$140,000,000	
STATEWIDE	VARIOUS	NCDOT	UTILITY ENCROACHMENT AND ADMINISTRATIVE ACTIVITIES.	Highway	Other	99	STATEWIDE PROJECT	M-0555												
STATEWIDE	VARIOUS	NCDOT	UTILITY ENCROACHMENT AND ADMINISTRATIVE ACTIVITIES.	Highway	Other	99	STATEWIDE PROJECT	M-0555DIV	Division 99	Т			2023	\$1,365,000					\$1,365,000	
STATEWIDE	VARIOUS	NCDOT	UTILITY ENCROACHMENT AND ADMINISTRATIVE ACTIVITIES.	Highway	Other	99	STATEWIDE PROJECT	M-0555REG	Region SW	Т			2023	\$1,365,000					\$1,365,000	
STATEWIDE	VARIOUS	NCDOT	UTILITY ENCROACHMENT AND ADMINISTRATIVE ACTIVITIES.	Highway	Other	99	STATEWIDE PROJECT	M-0555SW	Statewide Mobility	Т			2023	\$1,820,000					\$1,820,000	
STATEWIDE	STATEWIDE	NCDOT	PROTECT FORMULA PLANNING FUNDING FOR RESILIENCE PROGRAM.	CE Highway	Other	99	STATEWIDE PROJECT	M-0557	Widomicy											
STATEWIDE	STATEWIDE	NCDOT	HAZARD CHARACTERIZATION AND WARNING TOOLS.	Highway	Other	99	STATEWIDE PROJECT	M-0557A	Statewide	PROTCT							2023	\$3,360,000	\$3,360,000	
STATEWIDE	STATEWIDE	NCDOT	HAZARD CORRIDOR VULNERABILITY ASSESSMENTS.	Highway	Other	99	STATEWIDE PROJECT	M-0557B	Mobility Statewide	PROTCT							2023	\$1,400,000	\$1,400,000	
STATEWIDE	STATEWIDE	NCDOT	GEOTECHNICAL ASSET MANAGEMENT (GAM) DATABASE		Other	99	STATEWIDE PROJECT	M-0557C	Mobility Statewide	PROTCT							2023	\$2,240,000	\$2,240,000	
STATEWIDE	STATEWIDE	NCDOT	AND LANDSLIDE MITIGATION PLANNING	Highway	Other	99	STATEWIDE PROJECT	WI-0557C	Mobility	PROTEI							2023	\$2,240,000	\$2,240,000	
STATEWIDE	STATEWIDE		PROTECT FORMULA PLANNING FUNDING FOR RESILIENC PROGRAM.	E Highway	Other	99	STATEWIDE PROJECT	M-0563												
STATEWIDE	STATEWIDE	NCDOT	HAZARD CHARACTERIZATION AND WARNING TOOLS.	Highway	Other	99	STATEWIDE PROJECT	M-0563A	Statewide Mobility	PROTCT							2023	\$3,360,000	\$3,360,000	
STATEWIDE	STATEWIDE	NCDOT	HAZARD CORRIDOR VULNERABILITY ASSESSMENTS.	Highway	Other	99	STATEWIDE PROJECT	M-0563B	Statewide Mobility	PROTCT							2023	\$1,400,000	\$1,400,000	
STATEWIDE	STATEWIDE	NCDOT	GEOTECHNICAL ASSET MANAGEMENT (GAM) DATABASE AND LANDSLIDE MITIGATION PLANNING	Highway	Other	99	STATEWIDE PROJECT	M-0563C	Statewide Mobility	PROTCT							2023	\$2,240,000	\$2,240,000	
STATEWIDE	STATEWIDE	NCDOT	RESILIENCE PROGRAM REPORTING, MANAGEMENT AND SUPPORT	Highway	Other	99	STATEWIDE PROJECT	M-0563E	Statewide Mobility	PROTCT							2024	\$850,000	\$850,000	
STATEWIDE	STATEWIDE	NCDOT	ADVANCED RIGHT-OF-WAY ACQUISITION ACCOUNT. REVOLVING ACCOUNT TO FUND ADVANCED RIGHT-OF- WAY ACQUISITION. FUNDS TO BE REPAID FROM THE STI PROJECT AT THE TIME THE PROJECT IS FUNDED.	IP Highway	Other	99	STATEWIDE PROJECT	M-556												
STATEWIDE	VARIOUS	NCDOT	ASPHALT MATERIALS TESTING LABORATORIES CORRECTIVE ACTION PLAN FOR GROUNDWATER CLEAN- UP AT 54 SITES.	- Highway	Other	99	STATEWIDE PROJECT	R-4073												IN PROGRESS
STATEWIDE	VARIOUS	NCDOT	NPDES PERMIT, RETROFIT FOURTEEN SITES PER YEAR TO PROTECT WATER QUALITY.	Highway	Other	99	STATEWIDE PROJECT	R-4436												IN PROGRESS
STATEWIDE	VARIOUS	NCDOT	NPDES PERMIT, RETROFIT FOURTEEN SITES PER YEAR TO PROTECT WATER QUALITY - DIVISION CATEGORY.	Highway	Other	99	STATEWIDE PROJECT	R-4436DIV	Division 99	BG					2020	\$900,000			\$900,000	IN PROGRESS
STATEWIDE	VARIOUS	NCDOT	NPDES PERMIT, RETROFIT FOURTEEN SITES PER YEAR TO PROTECT WATER QUALITY - REGIONAL CATEGORY.) Highway	Other	99	STATEWIDE PROJECT	R-4436REG	Region SW	BG					2020	\$900,000			\$900,000	IN PROGRESS
STATEWIDE	VARIOUS	NCDOT	NPDES PERMIT, RETROFIT FOURTEEN SITES PER YEAR TO PROTECT WATER QUALITY - STATEWIDE CATEGORY.) Highway	Other	99	STATEWIDE PROJECT	R-4436SW	Statewide Mobility	BG					2020	\$1,200,000			\$1,200,000	IN PROGRESS

		1	BASIC PROJECT INFORMATION	N I									FISC	CAL YEAR PROJECT PH	ASE SCHEDULED TO	START				
COUNTY(S)	ROUTE/CITY	RESPONSIBLE AGENCY	DESCRIPTION	LENGTH (MILES)	DE FUNDING PROGRAM	DIVISION(S) MPOs/RPOs	PROJECT ID	STI CATEGORY FUNDED	FUNDING SOURCE (SEE FUNDING SOURCES TAB FOR MORE INFO)	PROJECTED	TOTAL REMAINING FUNDS NEEDED FOR RIGHT-OF-WAY	UTILITIES PROJECTED SCHEDULE	TOTAL REMAINING FUNDS NEEDED FOR UTILITIES	CONSTRUCTION PROJECTED SCHEDULE	TOTAL REMAINING FUNDS NEEDED FOR CONSTRUCTION	PROJECTED SCHEDULE FOR OTHER ACTIVITIES	TOTAL REMAINING FUNDS FOR OTHER ACTIVITIES	TOTAL REMAINING FUNDS NEEDED	COMMENT
STATEWIDE	VARIOUS	FHWA	FEDERAL LANDS TRANSPORTATION PROGRAM (FLTP) AND EMERGENCY RELIEF FOR FEDERALLY OWNED ROADS (ERFO). ROAD AND BRIDGE IMPROVEMENTS TO BE CONSTRUCTED ON TRANSPORTATION FACILITIES THAT ARE OWNED BY THE FEDERAL GOVERNMENT THAT PROVIDE ACCESS TO FEDERAL LANDS.		way Other	99	STATEWIDE PROJECT	R-5753	Exempt	ERFO, FLTP					2020	\$90,255,000			\$90,255,000	PROGRAM IN PROGRESS
STATEWIDE	VARIOUS	FHWA	FEDERAL TRIBAL TRANSPORTATION PROGRAM (FTTP). ROAD AND BRIDGE IMPROVEMENTS TO BE CONSTRUCTED ON TRANSPORTATION FACILITIES THAT ARE OWNED BY THE FEDERAL GOVERNMENT THAT PROVIDE ACCESS TO TRIBAL LANDS.	Hig	way Other	99	STATEWIDE PROJECT	R-5966	Exempt	FTTP					2024	\$18,307,000			\$18,307,000	PROGRAM IN PROGRESS
STATEWIDE	VARIOUS	NCDOT	NPDES PERMIT, RETROFIT FOURTEEN SITES PER YEAR TO PROTECT WATER QUALITY.	Hig	way Other	99	STATEWIDE PROJECT	R-5968												
STATEWIDE	VARIOUS	NCDOT	NPDES PERMIT, RETROFIT FOURTEEN SITES PER YEAR TO PROTECT WATER QUALITY - DIVISION CATEGORY.	Hig	way Other	99	STATEWIDE PROJECT	R-5968DIV	Division 99	BGANY					2020	\$14,400,000			\$14,400,000	IN PROGRESS
STATEWIDE	VARIOUS	NCDOT	NPDES PERMIT, RETROFIT FOURTEEN SITES PER YEAR TO PROTECT WATER QUALITY - REGIONAL CATEGORY.	Hig	way Other	99	STATEWIDE PROJECT	R-5968REG	Region SW	BGANY					2020	\$14,400,000			\$14,400,000	IN PROGRESS
STATEWIDE	VARIOUS	NCDOT	NPDES PERMIT, RETROFIT FOURTEEN SITES PER YEAR TO PROTECT WATER QUALITY - STATEWIDE CATEGORY.	Hig	way Other	99	STATEWIDE PROJECT	R-5968SW	Statewide Mobility	BGANY					2020	\$19,200,000			\$19,200,000	IN PROGRESS
STATEWIDE	VARIOUS	NCDOT	ENVIRONMENTAL MITIGATION AND MINIMIZATION.	Hig	way Other	99	STATEWIDE PROJECT	R-9999WM												IN PROGRESS
STATEWIDE	VARIOUS	NCDOT	ENVIRONMENTAL MITIGATION AND MINIMIZATION.	Hig	way Other	99	STATEWIDE PROJECT	R-9999WMDIV	Division 99	NHP, T							2020	\$300,000	\$300,000	
STATEWIDE	VARIOUS	NCDOT	ENVIRONMENTAL MITIGATION AND MINIMIZATION.	Hig	way Other	99	STATEWIDE PROJECT	R- 9999WMREG	Region SW	NHP, T							2020	\$300,000	\$300,000	
STATEWIDE	VARIOUS	NCDOT	ENVIRONMENTAL MITIGATION AND MINIMIZATION.	Hig	way Other	99	STATEWIDE PROJECT	R-9999WMSW	Statewide Mobility	NHP, T							2020	\$400,000	\$400,000	
DAVIDSON, ROWAN	1-85	NCDOT	NORTH OF SR 2120 (LONG FERRY ROAD) IN ROWAN COUNTY TO US 29 / US 52 / US 70 / BUSINESS 85 IN DAVIDSON COUNTY. ADDITIONAL LANES AND YADKIN RIVER BRIDGE RECONSTRUCTION. (PROJECT INCLUDES B-3833).	6.8 Hig	way Pre-STI (Historic)	9	High Point Urban Area MPO, Cabarrus-Rowan MPO	I-2304	Pre-STI (Transition)											INCLUDES B-3833; TIGER AWARD / INTERSTATE MAINTENANCE DISCRETIONAF FUNDING \$11.7 MILLION; GARVEE BONDS: SEE INDIVIDUAL SEGMENTS FOR BOND AMOUNTS AND PAYBACK YEARS
DAVIDSON, ROWAN	1-85	NCDOT	NORTH OF SR 2120 (LONG FERRY ROAD) IN ROWAN COUNTY TO NORTH OF NC 150 IN DAVIDSON COUNTY, INCLUDING YADKIN RIVER BRIDGE	Hig	way Pre-STI (Historic)	9	Cabarrus-Rowan MPO, High Poin Urban Area MPO	t I-2304AC	Exempt	NHP	2009	\$1,066,000			2010	\$8,220,000			\$9,286,000	UNDER CONSTRUCTION; GARVEE BOND FUNDING: \$14.3 MILLION FOR RIGHT-OF- WAY, SECTIONS AC & AD, PAYBACK FY 200: 2021; AND \$111.7 MILLION FOR CONSTRUCTION, SECTION AC
DAVIDSON	I-85	NCDOT	NORTH OF NC 150 TO US 29-70-52/BUSINESS 85 IN DAVIDSON COUNTY	Hig	way Pre-STI (Historic)	9	High Point Urban Area MPO	I-2304AD	Pre-STI (Transition)	NHP	2009	\$984,000							\$984,000	COMPLETE; GARVEE BOND FUNDING: \$14. MILLION FOR RIGHT-OF-WAY, SECTIONS AC & AD, PAYBACK FY 2009-2021
DAVIDSON	I-85	NCDOT	NORTH CAROLINA RAILROAD MP 327.4 - CURVE REALIGNMENT	Hig	way Pre-STI (Historic)	9	High Point Urban Area MPO	I-2304AE												COMPLETE
ROWAN	NC 152	NCDOT	WEST OF US 29 / US 601 TO EAST OF I-85 IN CHINA GROVE. REVISE INTERCHANGES WITH US 29 / US 601 AND WITH I-85, AND IMPROVE CORRIDOR.	Hig	way Pre-STI (Historic)	9	Cabarrus-Rowan MPO	I-3610												INCLUDED IN 1-3802 - UNDER CONSTRUCTION
ROWAN	I-85	NCDOT	US 52 (INNES STREET) AND US 601 (JAKE ALEXANDER BOULEVARD) INTERCHANGES. STABILIZE SLOPES, REPLAC EMERGENCY LANE / SHOULDER , AND RESEAL JOINTS.	CE 0.5 Hig	way Pre-STI (Historic)	9	Cabarrus-Rowan MPO	1-5505												CONSTRUCTION INCLUDED WITH I-5741
FORSYTH :	SR 2667 (HASTINGS HILL ROAD)	NCDOT	WINSTON-SALEM NORTHERN BELTWAY, EASTERN SECTION, BRIDGE NO. 366 OVER US 421 / NC 150 / BUSINESS 40	Hig	way Pre-STI (Historic)	9	Winston-Salem Urban Area MPO	U-2579G												PROJECT COMPLETE
ORSYTH	US 421 / BUSINESS 40	NCDOT	WEST OF OLD VINEYARD ROAD TO EAST OF US 158 (STRATFORD ROAD)	Hig	way Pre-STI (Historic)	9	Winston-Salem Urban Area MPO	U-2827A												COMPLETE
ORSYTH	US 158 / US 421 / NC 150 / BUSINESS 40	NCDOT	WEST OF US 311 (MARTIN LUTHER KING, JR. DRIVE) TO WEST OF US 158	Hig	way Pre-STI (Historic)	9	Winston-Salem Urban Area MPO	U-2827C												COMPLETE
FORSYTH I	NEW ROUTE	NCDOT	SALEM CREEK CONNECTOR, SR 4326 (RAMS DRIVE) TO SR 4325 (MARTIN LUTHER KING, JR. DRIVE) IN WINSTON-SALEM. MULTI-LANE FACILITY ON NEW LOCATION.	1.81 Hig	way Pre-STI (Historic)	9	Winston-Salem Urban Area MPO	U-2925	Pre-STI (Transition)											DESIGN-BUILD PROJECT COMPLETE
DAVIDSON, DAVIE, FORSYTH, ROWAN, STOKES	VARIOUS	NCDOT	SAFETY IMPROVEMENTS AT VARIOUS LOCATIONS IN DIVISION 9.	Hig	way Safety	9	Northwest Piedmont RPO, Winst Salem Urban Area MPO, High Poi Urban Area MPO, Cabarrus-Rowa MPO	int HS-2009												
DAVIDSON, DAVIE, CORSYTH, ROWAN, CTOKES	VARIOUS	NCDOT	VARIOUS SECONDARY ROUTES. INSTALL LONG-LIFE PAVEMENT MARKINGS.	Hig	way Safety	9	Cabarrus-Rowan MPO, High Poin Urban Area MPO, Northwest Piedmont RPO, Winston-Salem Urban Area MPO	t HS-2009A	Division 9	HSIP					2021	\$1,900,000			\$1,900,000	
DAVIDSON	US 64		US 64 FROM SR 2782 (BOWERS ROAD TO EAST OF SR 2012 / SR 2227 (HEATH CHURCH ROAD / NEW BOWERS ROAD). CONSTRUCT 4 REDUCED CONFLICT INTERSECTIONS AND LEFT-OVER WITH U-TURN BULB EAST OF SR 2012 / SR 2227.	0.61 Hig	way Safety	9	High Point Urban Area MPO	HS-2009B	Region D	HSIP			2023	\$20,000	2023	\$1,500,000			\$1,520,000	IN PROGRESS
DAVIDSON	US 29 / US 70	NCDOT	US 29 / US 70, VICINITY OF FLEET DARR ROAD WEST OF SR 2123 (LEXINGTON AVENUE) CONNECTOR. INSTALL DIRECTIONAL LEFTOVERS.	0.5 Hig	way Safety	9	High Point Urban Area MPO	HS-2009C	Region D	HSIP					2026	\$500,000			\$500,000	
	SR 1007 (JAKE ALEXANDER BOULEVARD)	NCDOT	SR 1007 (JAKE ALEXANDER BOULEVARD) AT MORLAN PARR ROAD. INSTALL CONCRETE CHANNELIZATION AND LEFT-OVER WITH U-TURN BULB EAST OF MORLAN PARK ROAD.		way Safety	9	Cabarrus-Rowan MPO	HS-2009D	Division 9	HSIP	2022	\$50,000	2022	\$20,000	2023	\$520,000			\$590,000	UNDER CONSTRUCTION

			BASIC PROJECT INFORMATION	N										FIS	CAL YEAR PROJECT PHA	SE SCHEDULED TO	START	ı			
COUNTY(S)	ROUTE/CITY	RESPONSIBLE AGENCY	DESCRIPTION	LENGTH (MILES)	MODE	FUNDING PROGRAM	DIVISION(S)	MPOs/RPOs	PROJECT ID	STI CATEGORY FUNDED	FUNDING SOURCE (SEE FUNDING SOURCES TAB FOR MORE INFO)	RIGHT-OF-WAY PROJECTED SCHEDULE	TOTAL REMAINING FUNDS NEEDED FOR RIGHT-OF-WAY	UTILITIES PROJECTED SCHEDULE	TOTAL REMAINING FUNDS NEEDED FOR UTILITIES	CONSTRUCTION PROJECTED SCHEDULE	TOTAL REMAINING FUNDS NEEDED FOR CONSTRUCTION	PROJECTED SCHEDULE FOR OTHER ACTIVITIES	TOTAL REMAINING FUNDS FOR OTHER ACTIVITIES	TOTAL REMAINING FUNDS NEEDED	COMMENT
ROWAN	SR 1002 (OLD CONCORD ROAD)	NCDOT	SR 1002 (OLD CONCORD ROAD) FROM JAKE ALEXANDER BOULEVARD IN SALISBURY TO THE CABARRUS COUNTY LINE. INSTALL PAVEMENT MARKINGS.	10.94	Highway	Safety	9	Cabarrus-Rowan MPO	HS-2009E	Division 9	HSIP					2023	\$396,000			\$396,000	
DAVIDSON, FORSYTH	NC 109	NCDOT	NC 109. FORSYTH COUNTY FROM MILE POST 0.256 TO DAVIDSON COUNTY MILE POST 38.367. INSTALL CENTERLINE AND EDGELINE SINUSOIDAL RUMBLESTRIPES.	0.48	Highway	Safety	9	High Point Urban Area MPO, Winston-Salem Urban Area MPO	HS-2009F	Region D	HSIP					2023	\$550,000			\$550,000	UNDER CONSTRUCTION
FORSYTH	NC (REYNOLDS ROAD)	NCDOT	NC 67 (REYNOLDA ROAD) AT BETHABARA PARK BOULEVARD. UPGRADE TRAFFIC SIGNAL AND INSTALL PEDESTRIAN SIGNALS, CROSSWALKS, AND OTHER PEDESTRIAN ACCOMODATIONS.		Highway	Safety	9	Winston-Salem Urban Area MPO	HS-2009G	Region D											PROJECT DELETED
FORSYTH	SR 1528 (NORTH POINT BOULEVARD)	NCDOT	SR 1528 (NORTH POINT BOULEVARD) AT UNIVERSITY PLAZA SHOPPING CENTER MAIN DRIVEWAY AND BP FILLING STATION DRIVEWAY, AND SR 1528 (NORTH POINT BOULEVARD) AT NORTHPOINT DRIVE NORTHCLIFFE DRIVE. CONSTRUCT REDUCED CONFLICT INTERSECTIONS.	T 1	Highway	Safety	9	Winston-Salem Urban Area MPO	НЅ-2009Н	Division 9	HSIP			2024	\$25,000	2025	\$725,000			\$750,000	
ROWAN	NC 152	NCDOT	NC 152 AT NC 153 NEAR CHINA GROVE. INTERSECTION IMPROVEMENTS.	0.5	Highway	Safety	9	Cabarrus-Rowan MPO	HS-2009I	Region D	HSIP	2024	\$20,000			2024	\$302,000			\$322,000	
FORSYTH, DAVIDSON, DAVIE	VARIOUS	NCDOT	MULTIPLE FREEWAY AND EXPRESSWAY RAMPS, INSTALL LONG LIFE WRONG WAY PAVEMENT MARKINGS.		Highway	Safety	9	High Point Urban Area MPO, Northwest Piedmont RPO, Winston Salem Urban Area MPO	- HS-2009J	Statewide Mobility	HSIP					2024	\$500,000			\$500,000	
DAVIDSON	NC 109	NCDOT	NC 109 AT SR 2335 CANAAN CHURCH ROAD AND SNYDER STATION ROAD NEAR DENTON. INSTALL TURN LANES.	0.5	Highway	Safety	9	High Point Urban Area MPO	нѕ-2009К	Region D	CRPLT5, T(M)					2024	\$620,000			\$620,000	
DAVIDSON	NC 62	NCDOT	NC 62 CLONINGER DRIVE AT SR 2055 LIBERY DRIVE IN THOMASVILLE. IMPROVE VERTICAL ALIGNMENT.	0.5	Highway	Safety	9	High Point Urban Area MPO	HS-2009L	Region D	HSIP	2024	\$50,000	2025	\$60,000	2025	\$325,000			\$435,000	
STATEWIDE	VARIOUS	NCDOT	VULNERABLE ROAD USER PEDESTRIAN / BICYCLE		Highway	Safety	99	STATEWIDE PROJECT	HS-2015												
STATEWIDE	VARIOUS	NCDOT	VULNERABLE ROAD USER PEDESTRIAN / BICYCLE IMPROVEMENT PROGRAM.		Highway	Safety	99	STATEWIDE PROJECT	HS-2015DIV	Division 99	VRU					2023	\$14,205,000			\$14,205,000	
STATEWIDE	VARIOUS	NCDOT	VULNERABLE ROAD USER PEDESTRIAN / BICYCLE		Highway	Safety	99	STATEWIDE PROJECT	HS-2015REG	Region SW	VRU					2023	\$14,205,000			\$14,205,000	
STATEWIDE	VARIOUS	NCDOT	IMPROVEMENT PROGRAM. VULNERABLE ROAD USER PEDESTRIAN / BICYCLE		Highway	Safety	99	STATEWIDE PROJECT	HS-2015SW	Statewide	VRU					2023	\$18,940,000			\$18,940,000	
DAVIDSON, DAVIE,			IMPROVEMENT PROGRAM.		,		-	Northwest Piedmont RPO, Winston		Mobility	1110						***************************************			***************************************	PROGRAMMED FOR PRELIMINARY
	VARIOUS	NCDOT	SAFETY IMPROVEMENTS AT VARIOUS LOCATIONS IN DIVISION 9.		Highway	Safety	9	Salem Urban Area MPO, High Point Urban Area MPO, Cabarrus-Rowan MPO	HS-2409												ENGINEERING ONLY. INDIVIDUAL PROJECTS AND FUNDING TO BE REQUESTED IN THE FUTURE AS NEEDED.
STATEWIDE	VARIOUS	NCDOT	SIGNAL RETIMING AND SIGNAL OPERATIONS SOFTWARE TO IMPROVE SAFETY.		Highway	Safety	99	STATEWIDE PROJECT	HS-2420												
STATEWIDE	VARIOUS	NCDOT	SIGNAL RETIMING AND SIGNAL OPERATIONS SOFTWARE TO IMPROVE SAFETY.		Highway	Safety	99	STATEWIDE PROJECT	HS-2420DIV	Division 99	T							2025	\$12,750,000	\$12,750,000	
STATEWIDE	VARIOUS	NCDOT	SIGNAL RETIMING AND SIGNAL OPERATIONS SOFTWARE TO IMPROVE SAFETY.		Highway	Safety	99	STATEWIDE PROJECT	HS-2420REG	Region SW	Т							2024	\$15,300,000	\$15,300,000	
STATEWIDE	VARIOUS	NCDOT	SIGNAL RETIMING AND SIGNAL OPERATIONS SOFTWARE TO IMPROVE SAFETY.		Highway	Safety	99	STATEWIDE PROJECT	HS-2420SW	Statewide Mobility	T							2024	\$20,400,000	\$20,400,000	
STATEWIDE	VARIOUS	NCDOT	SAFETY MANAGEMENT PROGRAM, PROJECT IDENTIFICATION, ANALYSIS AND PRELIMINARY ENGINEERING.		Highway	Safety	99	STATEWIDE PROJECT	HS-2421	Modificy											
STATEWIDE	VARIOUS	NCDOT	SAFETY MANAGEMENT PROGRAM, PROJECT IDENTIFICATION, ANALYSIS AND PRELIMINARY ENGINEERING.		Highway	Safety	99	STATEWIDE PROJECT	HS-2421DIV	Division 99	Т							2024	\$24,000,000	\$24,000,000	
STATEWIDE	VARIOUS	NCDOT	SAFETY MANAGEMENT PROGRAM, PROJECT IDENTIFICATION, ANALYSIS AND PRELIMINARY ENGINEERING.		Highway	Safety	99	STATEWIDE PROJECT	HS-2421REG	Region SW	Т							2024	\$24,000,000	\$24,000,000	
STATEWIDE	VARIOUS	NCDOT	SAFETY MANAGEMENT PROGRAM, PROJECT IDENTIFICATION, ANALYSIS AND PRELIMINARY ENGINEERING.		Highway	Safety	99	STATEWIDE PROJECT	HS-2421SW	Statewide Mobility	T							2024	\$32,000,000	\$32,000,000	
STATEWIDE STATEWIDE	VARIOUS VARIOUS	NCDOT NCDOT	HIGHWAY SYSTEM DATA COLLECTION. HIGHWAY SYSTEM DATA COLLECTION.	1 1	Highway Highway	Safety Safety	99 99	STATEWIDE PROJECT STATEWIDE PROJECT	HS-2422 HS-2422DIV	Division 99	T							2024	\$15,000,000	\$15,000,000	
STATEWIDE	VARIOUS	NCDOT	HIGHWAY SYSTEM DATA COLLECTION.		Highway	Safety	99	STATEWIDE PROJECT	HS-2422REG	Region SW	T							2024	\$18,500,000		
STATEWIDE	VARIOUS	NCDOT	HIGHWAY SYSTEM DATA COLLECTION.		Highway	Safety	99	STATEWIDE PROJECT	HS-2422SW	Statewide Mobility	Т							2024	\$20,000,000	\$20,000,000	
STATEWIDE	VARIOUS	NCDOT	HIGHWAY SAFETY IMPROVEMENT PROGRAM - UNPROGRAMMED BALANCE		Highway	Safety	99	STATEWIDE PROJECT	HS-9999												
STATEWIDE	VARIOUS	NCDOT	HIGHWAY SAFETY IMPROVEMENT PROGRAM - UNPROGRAMMED BALANCE		Highway	Safety	99	STATEWIDE PROJECT	HS-9999DIV	Division 99	HSIP					2024	\$224,403,000			\$224,403,000	
STATEWIDE	VARIOUS	NCDOT	HIGHWAY SAFETY IMPROVEMENT PROGRAM - UNPROGRAMMED BALANCE		Highway	Safety	99	STATEWIDE PROJECT	HS-9999REG	Region SW	HSIP					2024	\$224,453,000			\$224,453,000	
STATEWIDE	VARIOUS	NCDOT	HIGHWAY SAFETY IMPROVEMENT PROGRAM - UNPROGRAMMED BALANCE		Highway	Safety	99	STATEWIDE PROJECT	HS-9999SW	Statewide Mobility	HSIP					2024	\$299,269,000			\$299,269,000	
STATEWIDE	VARIOUS		SCHOOL TRAFFIC ANALYSIS FOR NEW, RELOCATED AND EXPANDING SCHOOLS.		Highway	Safety	99	STATEWIDE PROJECT	SM-6215	,											
STATEWIDE	VARIOUS	NCDOT	SCHOOL TRAFFIC ANALYSIS FOR NEW, RELOCATED AND EXPANDING SCHOOLS.		Highway	Safety	99	STATEWIDE PROJECT	SM-6215DIV	Division 99	Т							2024	\$1,800,000	\$1,800,000	
STATEWIDE	VARIOUS	NCDOT	SCHOOL TRAFFIC ANALYSIS FOR NEW, RELOCATED AND		Highway	Safety	99	STATEWIDE PROJECT	SM-6215REG	Region SW	Т							2024	\$1,800,000	\$1,800,000	
STATEWIDE	VARIOUS	NCDOT	EXPANDING SCHOOLS. SCHOOL TRAFFIC ANALYSIS FOR NEW, RELOCATED AND	1 1	Highway	Safety	99	STATEWIDE PROJECT	SM-6215SW	Statewide	Т							2024	\$2,400,000		
DAVIDSON, DAVIE, FORSYTH, ROWAN,		NCDOT	EXPANDING SCHOOLS. DIVISION 9 RUMBLE STRIPS, GUARDRAIL, SAFETY AND LIGHTING IMPROVEMENTS AT SELECTED LOCATIONS.		Highway	Safety	9	Northwest Piedmont RPO, Winston Salem Urban Area MPO, High Point	W-5209	Mobility									, , , , , , , , , , , , , , , , , , , ,	, , , , , , , , , , , , , , , , , , , ,	COMPELTE
STOKES			LIGHTING IMPROVEMENTS AT SELECTED LOCATIONS.			-		Urban Area MPO, Cabarrus-Rowan MPO											1		
ROWAN	SR 1004 (STOKES FERRY ROAD)	NCDOT	SR 2380 (ODDIE ROAD). INTERSECTION IMPROVEMENTS.	0.5	Highway	Safety	9	Cabarrus-Rowan MPO	W-5303												UNDER CONSTRUCTION - LET WITH B-4257

ROWAN SR 1221 STATEWIDE VARIOU STATEWIDE VARIOU STATEWIDE VARIOU STATEWIDE VARIOU STATEWIDE VARIOU STATEWIDE VARIOU STATEWIDE VARIOU STATEWIDE VARIOU STATEWIDE VARIOU STATEWIDE VARIOU STATEWIDE VARIOU STATEWIDE VARIOU STATEWIDE VARIOU STATEWIDE VARIOU STATEWIDE VARIOU STATEWIDE VARIOU STATEWIDE VARIOU STATEWIDE VARIOU STATEWIDE VARIOU DAVIDSON, DAVIE, FORSYTH, ROWAN, VARIOU	315 (SOUTH MAIN STREET); SR (OLD WINSTON 221 (OLD BEATTY FORD ROAD) OUS OUS OUS OUS	RESPONSIBLE AGENCY NCDOT NCDOT NCDOT NCDOT NCDOT NCDOT NCDOT NCDOT NCDOT NCDOT	HIGHWAY SYSTEM DATA COLLECTION. TRAFFIC ENGINEERING BRANCH TO PARTICIPATE IN A THREE YEAR DATA COLLECTION PROGRAM. SR 4315 (SOUTH MAIN STREET), BUSINESS 40 / US 421 / NC 150 TO NORTH OF SR 4278 (SOUTH CHERRY STREET), AND SR 2648 (OLD WINSTON ROAD), WEST OF SOUTH CHERRY STREET TO SOUTH MAIN STREET IN KERNERSVILLE. SAFETY IMPROVEMENTS, INCLUDING RAISED MEDIAN, TURN LANE SR 1210 (OLD BEATTY FORD ROAD) / SR 1221 (BOSTIAN ROAD) TO SR 1337 (LENTZ ROAD). RELOCATE EXISTING ROAD WITH GRADE SEPARATION OVER I-85. SAFETY MANAGEMENT PROGRAM, PROJECT IDENTIFICATION, ANALYSIS AND PRELIMINARY ENGINEERING. SAFETY MANAGEMENT PROGRAM, PROJECT IDENTIFICATION, ANALYSIS AND PRELIMINARY ENGINEERING. SAFETY MANAGEMENT PROGRAM, PROJECT IDENTIFICATION, ANALYSIS AND PRELIMINARY ENGINEERING. SAFETY MANAGEMENT PROGRAM, PROJECT IDENTIFICATION, ANALYSIS AND PRELIMINARY ENGINEERING. SAFETY MANAGEMENT PROGRAM, PROJECT IDENTIFICATION, ANALYSIS AND PRELIMINARY ENGINEERING. SAFETY MANAGEMENT PROGRAM, PROJECT IDENTIFICATION, ANALYSIS AND PRELIMINARY ENGINEERING. SAFETY MANAGEMENT PROGRAM, PROJECT IDENTIFICATION, ANALYSIS AND PRELIMINARY ENGINEERING. SAFETY MANAGEMENT PROGRAM, PROJECT IDENTIFICATION, ANALYSIS AND PRELIMINARY ENGINEERING. SAFETY MANAGEMENT PROGRAM, PROJECT IDENTIFICATION, ANALYSIS AND PRELIMINARY ENGINEERING. SAFETY MANAGEMENT PROGRAM, PROJECT IDENTIFICATION, ANALYSIS AND PRELIMINARY ENGINEERING. SAFETY MANAGEMENT PROGRAM, PROJECT IDENTIFICATION, ANALYSIS AND PRELIMINARY ENGINEERING.	Hig 0.94 Hig 2.72 Hig Hig Hig	hway Safety Safety Safety Safety Safety Safety Safety Safety Safety Safety Safety	99 99 99	MPOs/RPOs STATEWIDE PROJECT Winston-Salem Urban Area MPO Cabarrus-Rowan MPO STATEWIDE PROJECT STATEWIDE PROJECT	W-5510 W-5516 W-5517	STI CATEGORY FUNDED Division 9	FUNDING SOURCE (SEE FUNDING SOURCES TAB FOR MORE INFO)	PROJECTED	OTAL REMAINING FUNDS NEEDED FOR RIGHT-OF-WAY	UTILITIES PROJECTED SCHEDULE	TOTAL REMAINING FUNDS NEEDED FOR UTILITIES	CONSTRUCTION PROJECTED SCHEDULE	TOTAL REMAINING FUNDS NEEDED FOR CONSTRUCTION	PROJECTED SCHEDULE FOR OTHER ACTIVITIES	FUNDS FOR OTHER	TOTAL REMAINING FUNDS NEEDED	COMMENT UNDER CONSTRUCTION
FORSYTH SR 4315 2648 (O ROWAN SR 1221 STATEWIDE VARIOU STATEWIDE VARIOU STATEWIDE VARIOU STATEWIDE VARIOU STATEWIDE VARIOU STATEWIDE VARIOU STATEWIDE VARIOU STATEWIDE VARIOU STATEWIDE VARIOU STATEWIDE VARIOU STATEWIDE VARIOU STATEWIDE VARIOU STATEWIDE VARIOU STATEWIDE VARIOU STATEWIDE VARIOU STATEWIDE VARIOU STATEWIDE VARIOU DAVIDSON, DAVIE, FORSYTH, ROWAN, VARIOU DAVIDSON, DAVIE, FORSYTH, ROWAN, VARIOU DAVIDSON, DAVIE, FORSYTH, ROWAN, VARIOU VARIOU DAVIDSON, DAVIE, FORSYTH, ROWAN, VARIOU VARIOU DAVIDSON, DAVIE, FORSYTH, ROWAN, VARIOU VARIOU DAVIDSON, DAVIE, FORSYTH, ROWAN, VARIOU VARIOU VARIOU DAVIDSON, DAVIE, FORSYTH, ROWAN, VARIOU VARIOU DAVIDSON, DAVIE, FORSYTH, ROWAN, VARIOU VARIOU VARIOU DAVIDSON, DAVIE, FORSYTH, ROWAN, VARIOU VAR	315 (SOUTH MAIN STREET); SR (OLD WINSTON 221 (OLD BEATTY FORD ROAD) OUS OUS OUS OUS	NCDOT NCDOT NCDOT NCDOT NCDOT NCDOT	ENGINEERING BRANCH TO PARTICIPATE IN A THREE YEAR DATA COLLECTION PROGRAM. SR 4315 (SOUTH MAIN STREET), BUSINESS 40 / US 421 / NC 150 TO NORTH OF SR 4278 (SOUTH CHERRY STREET), AND SR 2648 (OLD WINSTON ROAD), WEST OF SOUTH CHERRY STREET TO SOUTH MAIN STREET IN KERNERSVILLE. SAFETY IMPROVEMENTS, INCLUDING RAISED MEDIAN, TURN LANE SR 1210 (OLD BEATTY FORD ROAD) / SR 1221 (BOSTIAN ROAD) TO SR 1337 (LENTZ ROAD). RELOCATE EXISTING ROAD WITH GRADE SEPARATION OVER I-85. SAFETY MANAGEMENT PROGRAM, PROJECT IDENTIFICATION, ANALYSIS AND PRELIMINARY ENGINEERING. SAFETY MANAGEMENT PROGRAM, PROJECT IDENTIFICATION, ANALYSIS AND PRELIMINARY ENGINEERING. SAFETY MANAGEMENT PROGRAM, PROJECT IDENTIFICATION, ANALYSIS AND PRELIMINARY ENGINEERING. SAFETY MANAGEMENT PROGRAM, PROJECT IDENTIFICATION, ANALYSIS AND PRELIMINARY ENGINEERING. SAFETY MANAGEMENT PROGRAM, PROJECT IDENTIFICATION, ANALYSIS AND PRELIMINARY ENGINEERING. SAFETY MANAGEMENT PROGRAM, PROJECT IDENTIFICATION, ANALYSIS AND PRELIMINARY ENGINEERING. SAFETY MANAGEMENT PROGRAM, PROJECT IDENTIFICATION, ANALYSIS AND PRELIMINARY ENGINEERING. SAFETY MANAGEMENT PROGRAM, PROJECT IDENTIFICATION, ANALYSIS AND PRELIMINARY ENGINEERING.	0.94 Hig 2.72 Hig Hig	hway Safety hway Safety hway Safety	9 99 99	Winston-Salem Urban Area MPO Cabarrus-Rowan MPO STATEWIDE PROJECT	W-5510 W-5516												UNDER CONSTRUCTION
ROWAN SR 1221 STATEWIDE VARIOU STATEWIDE VARIOU STATEWIDE VARIOU STATEWIDE VARIOU STATEWIDE VARIOU STATEWIDE VARIOU STATEWIDE VARIOU STATEWIDE VARIOU STATEWIDE VARIOU STATEWIDE VARIOU STATEWIDE VARIOU STATEWIDE VARIOU STATEWIDE VARIOU STATEWIDE VARIOU STATEWIDE VARIOU DAVIDSON, DAVIE, FORSYTH, ROWAN, VARIOU DAVIDSON, DAVIE, FORSYTH, ROWAN, VARIOU	OUS OUS OUS OUS OUS OUS	NCDOT NCDOT NCDOT NCDOT NCDOT	SR 4315 (SOUTH MAIN STREET), BUSINESS 40 / US 421 / NC 150 TO NORTH OF SR 4278 (SOUTH CHERRY STREET), AND SR 2648 (JOL WINSTON ROAD), WEST OF SOUTH CHERRY STREET TO SOUTH MAIN STREET IN KERNERSVILLE. SAFETY IMPROVEMENTS, INCLUDING RAISED MEDIAN, TURN LANE SR 1210 (OLD BEATTY FORD ROAD) / SR 1221 (BOSTIAN ROAD) TO SR 1337 (LENTZ ROAD). RELOCATE EXISTING ROAD WITH GRADE SEPARATION OVER I-85. SAFETY MANAGEMENT PROGRAM, PROJECT IDENTIFICATION, ANALYSIS AND PRELIMINARY ENGINEERING. SAFETY MANAGEMENT PROGRAM, PROJECT IDENTIFICATION, ANALYSIS AND PRELIMINARY ENGINEERING. SAFETY MANAGEMENT PROGRAM, PROJECT IDENTIFICATION, ANALYSIS AND PRELIMINARY ENGINEERING. SAFETY MANAGEMENT PROGRAM, PROJECT IDENTIFICATION, ANALYSIS AND PRELIMINARY ENGINEERING. SAFETY MANAGEMENT PROGRAM, PROJECT IDENTIFICATION, ANALYSIS AND PRELIMINARY ENGINEERING. SAFETY MANAGEMENT PROGRAM, PROJECT IDENTIFICATION, ANALYSIS AND PRELIMINARY ENGINEERING. SAFETY MANAGEMENT PROGRAM, PROJECT IDENTIFICATION, ANALYSIS AND PRELIMINARY ENGINEERING. RUMBLE STRIPS, GUARDRAIL, SAFETY AND LIGHTING	2.72 Hig	hway Safety hway Safety hway Safety	9 99 99	Cabarrus-Rowan MPO STATEWIDE PROJECT	W-5516												UNDER CONSTRUCTION
STATEWIDE VARIOU STATEWIDE VARIOU STATEWIDE VARIOU STATEWIDE VARIOU STATEWIDE VARIOU STATEWIDE VARIOU STATEWIDE VARIOU STATEWIDE VARIOU STATEWIDE VARIOU STATEWIDE VARIOU STATEWIDE VARIOU STATEWIDE VARIOU STATEWIDE VARIOU STATEWIDE VARIOU DAVIDSON, DAVIE, FORSYTH, ROWAN, VARIOU PORTON VARIOU DAVIDSON, DAVIE, FORSYTH, ROWAN, VARIOU	ous ous ous ous ous ous ous	NCDOT NCDOT NCDOT NCDOT	1221 (BOSTIAN ROAD) TO SR 1337 (LENTZ ROAD). RELOCATE EXISTING ROAD WITH GRADE SEPARATION OVER I-85. SAFETY MANAGEMENT PROGRAM, PROJECT IDENTIFICATION, ANALYSIS AND PRELIMINARY ENGINEERING. SAFETY MANAGEMENT PROGRAM, PROJECT IDENTIFICATION, ANALYSIS AND PRELIMINARY ENGINEERING. SAFETY MANAGEMENT PROGRAM, PROJECT IDENTIFICATION, ANALYSIS AND PRELIMINARY ENGINEERING. SAFETY MANAGEMENT PROGRAM, PROJECT IDENTIFICATION, ANALYSIS AND PRELIMINARY ENGINEERING. SAFETY MANAGEMENT PROGRAM, PROJECT IDENTIFICATION, ANALYSIS AND PRELIMINARY ENGINEERING. RUMBLE STRIPS, GUARDRAIL, SAFETY AND LIGHTING	Hig Hig	hway Safety	99	STATEWIDE PROJECT		Division 9					1						1
STATEWIDE VARIOU STATEWIDE VARIOU STATEWIDE VARIOU STATEWIDE VARIOU STATEWIDE VARIOU STATEWIDE VARIOU STATEWIDE VARIOU STATEWIDE VARIOU STATEWIDE VARIOU STATEWIDE VARIOU STATEWIDE VARIOU STATEWIDE VARIOU STATEWIDE VARIOU DAVIDSON, DAVIE, FORSYTH, ROWAN, VARIOU	ous ous ous ous ous	NCDOT NCDOT NCDOT	IDENTIFICATION, ANALYSIS AND PRELIMINARY ENGINEERING. SAFETY MANAGEMENT PROGRAM, PROJECT IDENTIFICATION, ANALYSIS AND PRELIMINARY ENGINEERING. SAFETY MANAGEMENT PROGRAM, PROJECT IDENTIFICATION, ANALYSIS AND PRELIMINARY ENGINEERING. SAFETY MANAGEMENT PROGRAM, PROJECT IDENTIFICATION, ANALYSIS AND PRELIMINARY ENGINEERING. RUMBLE STRIPS, GUARDRAIL, SAFETY AND LIGHTING	Hig	hway Safety	99		W-5517												UNDER CONSTRUCTION
STATEWIDE VARIOU STATEWIDE VARIOU STATEWIDE VARIOU STATEWIDE VARIOU STATEWIDE VARIOU STATEWIDE VARIOU STATEWIDE VARIOU STATEWIDE VARIOU STATEWIDE VARIOU STATEWIDE VARIOU STATEWIDE VARIOU DAVIDSON, DAVIE, FORSYTH, ROWAN, VARIOU	ous ous ous ous	NCDOT NCDOT	IDENTIFICATION, ANALYSIS AND PRELIMINARY ENGINEERING. SAFETY MANAGEMENT PROGRAM, PROJECT IDENTIFICATION, ANALYSIS AND PRELIMINARY ENGINEERING. SAFETY MANAGEMENT PROGRAM, PROJECT IDENTIFICATION, ANALYSIS AND PRELIMINARY ENGINEERING. RUMBLE STRIPS, GUARDRAIL, SAFETY AND LIGHTING	Hig			STATEWIDE PROJECT													
STATEWIDE VARIOU STATEWIDE VARIOU STATEWIDE VARIOU STATEWIDE VARIOU STATEWIDE VARIOU STATEWIDE VARIOU STATEWIDE VARIOU STATEWIDE VARIOU STATEWIDE VARIOU DAVIDSON, DAVIE, FORSYTH, ROWAN, VARIOU	ous ous	NCDOT NCDOT	IDENTIFICATION, ANALYSIS AND PRELIMINARY ENGINEERING. SAFETY MANAGEMENT PROGRAM, PROJECT IDENTIFICATION, ANALYSIS AND PRELIMINARY ENGINEERING. RUMBLE STRIPS, GUARDRAIL, SAFETY AND LIGHTING		hway Safety			W-5517DIV	Division 99											
STATEWIDE VARIOU STATEWIDE VARIOU STATEWIDE VARIOU STATEWIDE VARIOU STATEWIDE VARIOU STATEWIDE VARIOU STATEWIDE VARIOU STATEWIDE VARIOU DAVIDSON, DAVIE, FORSYTH, ROWAN, VARIOU VARIOU VARIOU DAVIDSON, DAVIE, FORSYTH, ROWAN, VARIOU VARIOU VARIOU VARIOU DAVIDSON, DAVIE, FORSYTH, ROWAN, VARIOU VARIOU VARIOU VARIOU VARIOU DAVIDSON, DAVIE, FORSYTH, ROWAN, VARIOU VA	ous	NCDOT	IDENTIFICATION, ANALYSIS AND PRELIMINARY ENGINEERING. RUMBLE STRIPS, GUARDRAIL, SAFETY AND LIGHTING	Hig		99	STATEWIDE PROJECT	W-5517REG	Region SW											
STATEWIDE VARIOU STATEWIDE VARIOU STATEWIDE VARIOU STATEWIDE VARIOU STATEWIDE VARIOU STATEWIDE VARIOU STATEWIDE VARIOU DAVIDSON, DAVIE, FORSYTH, ROWAN, VARIOU	ous				hway Safety	99	STATEWIDE PROJECT	W-5517SW	Statewide Mobility											
STATEWIDE VARIOU STATEWIDE VARIOU STATEWIDE VARIOU STATEWIDE VARIOU STATEWIDE VARIOU STATEWIDE VARIOU DAVIDSON, DAVIE, FORSYTH, ROWAN, VARIOU		NCDOT	į.	Hig	hway Safety	99	STATEWIDE PROJECT	W-5601												IN PROGRESS
STATEWIDE VARIOU STATEWIDE VARIOU STATEWIDE VARIOU STATEWIDE VARIOU STATEWIDE VARIOU DAVIDSON, DAVIE, FORSYTH, ROWAN,	OUS		RUMBLE STRIPS, GUARDRAIL, SAFETY AND LIGHTING IMPROVEMENTS AT SELECTED LOCATIONS ON DIVISION CATEGORY.	Hig	hway Safety	99	STATEWIDE PROJECT	W-5601DIV	Division 99	HSIP	2021	\$68,000			2020	\$3,670,000	1		\$3,738,000	,
STATEWIDE VARIOU STATEWIDE VARIOU STATEWIDE VARIOU STATEWIDE VARIOU DAVIDSON, DAVIE, FORSYTH, ROWAN,		NCDOT	RUMBLE STRIPS, GUARDRAIL, SAFETY AND LIGHTING IMPROVEMENTS AT SELECTED LOCATIONS ON REGIONAL CATEGORY.	Hig	hway Safety	99	STATEWIDE PROJECT	W-5601REG	Region SW	HSIP	2021	\$68,000			2021	\$6,170,000	,		\$6,238,000	
STATEWIDE VARIOU STATEWIDE VARIOU STATEWIDE VARIOU DAVIDSON, DAVIE, FORSYTH, ROWAN, VARIOU		NCDOT	RUMBLE STRIPS, GUARDRAIL, SAFETY AND LIGHTING IMPROVEMENTS AT SELECTED LOCATIONS ON STATWIDE CATEGORY.		hway Safety	99	STATEWIDE PROJECT	W-5601SW	Statewide Mobility	HSIP	2021	\$90,000			2021	\$3,360,000	,		\$3,450,000	ı
STATEWIDE VARIOU STATEWIDE VARIOU DAVIDSON, DAVIE, FORSYTH, ROWAN, VARIOU		NCDOT NCDOT	SIGNAL RETIMING TO IMPROVE SAFETY. SIGNAL RETIMING TO IMPROVE SAFETY.		hway Safety	99 99	STATEWIDE PROJECT STATEWIDE PROJECT	W-5700 W-5700DIV	Division 99								 			IN PROGRESS
STATEWIDE VARIOU DAVIDSON, DAVIE, FORSYTH, ROWAN, VARIOU		NCDOT	SIGNAL RETIMING TO IMPROVE SAFETY.		hway Safety hway Safety	99	STATEWIDE PROJECT	W-5700DIV W-5700REG	Region SW			-					+	\vdash		+
DAVIDSON, DAVIE, FORSYTH, ROWAN, VARIOU		NCDOT	SIGNAL RETIMING TO IMPROVE SAFETY.			99	STATEWIDE PROJECT	W-5700SW	Statewide							· 		†		
STOKES		NCDOT	SAFETY IMPROVEMENTS AT VARIOUS LOCATIONS IN DIVISION 9.		hway Safety hway Safety	99	Northwest Piedmont RPO, Winston- Salem Urban Area MPO, High Point Urban Area MPO, Cabarrus-Rowan MPO	W-57003W W-5709	Mobility											IN PROGRESS; \$1.3M NHP FUNDING APPLIED TO W-5709E
DAVIDSON, DAVIE, FORSYTH, ROWAN, VARIOU STOKES	ous	NCDOT	SAFETY IMPROVEMENTS AT VARIOUS LOCATIONS.	Hig	hway Safety	9	Northwest Piedmont RPO, Winston- Salem Urban Area MPO, High Point Urban Area MPO, Cabarrus-Rowan MPO	W-5709DIV	Division 9	HSIP	2020	\$90,000			2020	\$555,000	,		\$645,000	,
ROWAN NC 153	53 (RICE STREET)	NCDOT	NC 153 (RICE STREET) AT SR 1197 (CANNON FARM ROAD / MT MORIAH CHURCH ROAD) IN CHINA GROVE. CONSTRUCT ROUNDABOUT.		hway Safety	9	Cabarrus-Rowan MPO	W-5709E	Region D	NHP					2024	\$2,500,000	,		\$2,500,000	,
DAVIDSON, DAVIE, FORSYTH, ROWAN, VARIOU STOKES	ous	NCDOT	SAFETY IMPROVEMENTS AT VARIOUS LOCATIONS.	Hig	hway Safety	9	Northwest Piedmont RPO, Winston- Salem Urban Area MPO, High Point Urban Area MPO, Cabarrus-Rowan MPO	W-5709REG	Region D	HSIP	2020	\$90,000			2020	\$555,000	,		\$645,000	ı
DAVIDSON, DAVIE, FORSYTH, ROWAN, VARIOU STOKES	OUS	NCDOT	SAFETY IMPROVEMENTS AT VARIOUS LOCATIONS.	Hig	hway Safety	9	Northwest Piedmont RPO, Winston- Salem Urban Area MPO, High Point Urban Area MPO, Cabarrus-Rowan MPO	W-5709SW	Statewide Mobility	HSIP	2020	\$120,000			2020	\$740,000	J		\$860,000	,
STATEWIDE VARIOU	ous	NCDOT	SIGNAL RETIMING AND SIGNAL OPERATIONS SOFTWARE TO IMPROVE SAFETY.	Hig	hway Safety	99	STATEWIDE PROJECT	W-5715												
STATEWIDE VARIOU	ous	NCDOT	SIGNAL RETIMING AND SIGNAL OPERATIONS SOFTWARE TO IMPROVE SAFETY.	Hig	hway Safety	99	STATEWIDE PROJECT	W-5715DIV	Division 99	HSIP							2020	\$9,180,000	\$9,180,000	
STATEWIDE VARIOU	ous	NCDOT	SIGNAL RETIMING AND SIGNAL OPERATIONS SOFTWARE TO IMPROVE SAFETY.	Hig	hway Safety	99	STATEWIDE PROJECT	W-5715REG	Region SW	HSIP							2020	\$9,180,000	\$9,180,000	<u> </u>
STATEWIDE VARIOU	ous	NCDOT	SIGNAL RETIMING AND SIGNAL OPERATIONS SOFTWARE TO IMPROVE SAFETY.	Hig	hway Safety	99	STATEWIDE PROJECT	W-5715SW	Statewide Mobility	HSIP							2020	\$12,240,000	\$12,240,000	
STATEWIDE VARIOU	OUS	NCDOT	SAFETY MANAGEMENT PROGRAM, PROJECT IDENTIFICATION, ANALYSIS AND PRELIMINARY ENGINEERING.	Hig	hway Safety	99	STATEWIDE PROJECT	W-5716												
STATEWIDE VARIOU	OUS	NCDOT	SAFETY MANAGEMENT PROGRAM, PROJECT IDENTIFICATION, ANALYSIS AND PRELIMINARY ENGINEERING. SAFETY MANAGEMENT PROGRAM PROJECT	Hig	hway Safety	99	STATEWIDE PROJECT	W-5716DIV	Division 99	HSIP							2020	\$11,250,000	\$11,250,000	
STATEWIDE VARIOU	OUS	NCDOT	SAFETY MANAGEMENT PROGRAM, PROJECT IDENTIFICATION, ANALYSIS AND PRELIMINARY ENGINEERING. SAFETY MANAGEMENT PROGRAM, PROJECT	Hig	hway Safety	99	STATEWIDE PROJECT	W-5716REG	Region SW	HSIP							2020	\$11,250,000	\$11,250,000	
STATEWIDE VARIOU STATEWIDE VARIOU		NCDOT NCDOT	SAFE IY MANAGEMENT PROGRAM, PROJECT IDENTIFICATION, ANALYSIS AND PRELIMINARY ENGINEERING. HIGHWAY SYSTEM DATA COLLECTION.		hway Safety hway Safety	99	STATEWIDE PROJECT STATEWIDE PROJECT	W-5716SW W-5717	Statewide Mobility	HSIP							2020	\$15,000,000	\$15,000,000	
STATEWIDE VARIOU STATEWIDE VARIOU	003	NCDOT	HIGHWAY SYSTEM DATA COLLECTION. HIGHWAY SYSTEM DATA COLLECTION.		hway Safety hway Safety	99	STATEWIDE PROJECT STATEWIDE PROJECT	W-5/1/ W-5717DIV	Division 99	HSIP		+					2020	\$10,200,000	\$10,200,000	
STATEWIDE VARIOU		NCDOT	HIGHWAY SYSTEM DATA COLLECTION.		hway Safety	99	STATEWIDE PROJECT	W-5717REG	Region SW	HSIP							2020	\$10,200,000		
STATEWIDE VARIOU	OUS	NCDOT	HIGHWAY SYSTEM DATA COLLECTION.	Hig	hway Safety	99	STATEWIDE PROJECT	W-5717SW	Statewide	HSIP	1					·		ψ.ο,200,000,		

	_	•	BASIC PROJECT INFORMATION	N		1		1			1			FISC	CAL YEAR PROJECT PH	ASE SCHEDULED TO	START				
COUNTY(S)	ROUTE/CITY	RESPONSIBLE AGENCY	DESCRIPTION	LENGTH (MILES)	MODE	FUNDING PROGRAM	DIVISION(S)	MPOs/RPOs	PROJECT ID	STI CATEGORY FUNDED	FUNDING SOURCE (SEE FUNDING SOURCES TAB FOR MORE INFO)	RIGHT-OF-WAY PROJECTED SCHEDULE	TOTAL REMAINING FUNDS NEEDED FOR RIGHT-OF-WAY	UTILITIES PROJECTED SCHEDULE	TOTAL REMAINING FUNDS NEEDED FOR UTILITIES	CONSTRUCTION PROJECTED SCHEDULE	TOTAL REMAINING FUNDS NEEDED FOR CONSTRUCTION	PROJECTED SCHEDULE FOR OTHER ACTIVITIES	TOTAL REMAINING FUNDS FOR OTHER ACTIVITIES	TOTAL REMAINING FUNDS NEEDED	COMMENT
DAVIDSON, DAVIE, FORSYTH, ROWAN, STOKES	VARIOUS	NCDOT	SAFETY IMPROVEMENTS AT VARIOUS LOCATIONS IN DIVISION 9.		Highway	Safety	9	Northwest Piedmont RPO, Winston Salem Urban Area MPO, High Point Urban Area MPO, Cabarrus-Rowan MPO	W-5809												
DAVIDSON	NC 109	NCDOT	DENTON NORTHERN MUNICIPAL BOUNDARY TO SR 2067 (LAMBETH ROAD), AND SR 1798 (OLD GREENSBORO ROAD) / SR 1756 (WEST LEXINGTON AVENUE EXTENSION TO SR 1711 (GUMTREE ROAD). INSTALL RUMBLE STRIPS AND LONG-LIFE PAVEMENT MARKINGS.	N) 15.99	Highway	Safety	9	High Point Urban Area MPO	W-5809A	Region D	HSIP					2022	\$1,100,000			\$1,100,000	under construction
STATEWIDE	VARIOUS	NCDOT	HIGHWAY SAFETY IMPROVEMENT PROGRAM BALANCE.		Highway	Safety	99	STATEWIDE PROJECT	W-9999												
STATEWIDE	VARIOUS	NCDOT	HIGHWAY SAFETY IMPROVEMENT PROGRAM BALANCE.		Highway	Safety	99	STATEWIDE PROJECT	W-9999DIV	Division 99	HSIP					2020	\$45,163,000)		\$45,163,000	
STATEWIDE	VARIOUS	NCDOT	HIGHWAY SAFETY IMPROVEMENT PROGRAM BALANCE.		Highway	Safety	99	STATEWIDE PROJECT	W-9999REG	Region SW	HSIP					2020	\$55,935,000)		\$55,935,000	
STATEWIDE	VARIOUS	NCDOT	HIGHWAY SAFETY IMPROVEMENT PROGRAM BALANCE.		Highway	Safety	99	STATEWIDE PROJECT	W-9999SW	Statewide Mobility	HSIP					2020	\$74,580,000)		\$74,580,000	
FORSYTH, DAVIE	I-40	NCDOT	WEST OF NC 801 IN BERMUDA RUN TO WEST OF SR 1122 (JONESTOWN ROAD) IN WINSTON-SALEM. ADD LANES.	2 7	Highway	STI (Prioritization)	9	Winston-Salem Urban Area MPO	I-0911												PARTS B AND C COMPLETE
DAVIE, FORSYTH	1-40	NCDOT	WEST OF NC 801 IN DAVIE COUNTY TO SR 1101 (HARPER ROAD) IN FORSYTH COUNTY.	2.33	Highway	STI (Prioritization)	9	Winston-Salem Urban Area MPO	I-0911A	Region D	Т					2021	\$35,894,000			\$35,894,000	COMPLETE; DESIGN-BUILD PROJECT; BUILD NC BONDS: \$27.889 MILLION FOR CONSTRUCTION - PAYBACK 2021-2035 (FY 2021 / YR 2&3 SALE)
CABARRUS, ROWAN	1-85	NCDOT	NC 73 IN CABARRUS COUNTY (EXIT 55) TO US 29 / US 60: CONNECTOR (EXIT 68) IN ROWAN COUNTY. WIDEN TO EIGHT LANES.		Highway	STI (Prioritization)	9, 10	Cabarrus-Rowan MPO	1-3802												SEGMENT B INCLUDES B-5365 AND I-3610
ROWAN	I-85	NCDOT	SR 2180 (LANE STREET) IN CABARRUS COUNTY TO US 29 US 601 CONNECTOR IN ROWAN COUNTY	6.49	Highway	STI (Prioritization)	9	Cabarrus-Rowan MPO	I-3802B	Statewide Mobility											UNDER CONSTRUCTION - DESIGN-BUILD PROJECT
ROWAN	I-85	NCDOT	SR 1221 (OLD BEATTY FORD ROAD) NEAR LANDIS. CONVERT GRADE SEPARATION TO INTERCHANGE.	1	Highway	STI (Prioritization)	9	Cabarrus-Rowan MPO	I-3804	Division 9											INCLUDED IN I-3802B - DESIGN-BUILD PROJECT
FORSYTH	I-40 / US 311	NCDOT	NC 109 (THOMASVILLE ROAD) / CLEMMONSVILLE ROAD SPLIT-DIAMOND INTERCHANGE IN WINSTON-SALEM. CONVERT HALF DIAMOND INTERCHANGE AT NC 109 TO FULL DIAMOND, AND REMOVE CONNECTOR ROADS AND HALF DIAMOND INTERCHANGE AT CLEMMONSVILLE ROAD	1	Highway	STI (Prioritization)	9	Winston-Salem Urban Area MPO	I-5880	Region D	NHP	2023	\$3,600,000	2023	\$1,400,000) 2025	\$24,000,000			\$29,000,000	
FORSYTH, GUILFORD	1-40	NCDOT	I-74 US 311 IN WINSTON-SALEM TO US 421 / BUSINESS 40 IN GUILFORD COUNTY. WIDEN TO 6 LANES.	10.1	Highway	STI (Prioritization)	7, 9	Winston-Salem Urban Area MPO, High Point Urban Area MPO	I-5981												
FORSYTH	1-40	NCDOT	I-74 / US 311 TO SR 2643 (UNION CROSS ROAD).	4.5	Highway	STI (Prioritization)	9	Winston-Salem Urban Area MPO	I-5981A	Statewide Mobility	NHP	FUNDED FOR PRELIMINARY ENGINEERING ONLY	\$500,000	FUNDED FOR PRELIMINARY ENGINEERING ONL	\$11,500,000	FUNDED FOR D PRELIMINARY ENGINEERING ONLY	\$64,700,000			\$76,700,000	
FORSYTH	1-40	NCDOT	SR 2643 (UNION CROSS ROAD) TO NC 66.	2.8	Highway	STI (Prioritization)	9	Winston-Salem Urban Area MPO	I-5981B	Statewide Mobility	NHP	FUNDED FOR PRELIMINARY ENGINEERING ONLY	\$200,000	FUNDED FOR D PRELIMINARY ENGINEERING ONL	\$600,000	FUNDED FOR D PRELIMINARY ENGINEERING ONLY	\$31,300,000)		\$32,100,000	
GUILFORD, FORSYTH	i I-40	NCDOT	NC 66 TO US 421 / BUSINESS 40.	2.83	Highway	STI (Prioritization)	7,9	High Point Urban Area MPO, Winston-Salem Urban Area MPO	I-5981C	Statewide Mobility	NHP	FUNDED FOR PRELIMINARY ENGINEERING ONLY	\$4,900,000	FUNDED FOR D PRELIMINARY ENGINEERING ONL	\$200,000	FUNDED FOR D PRELIMINARY ENGINEERING ONLY	\$83,100,000			\$88,200,000	
DAVIDSON, RANDOLPH	US 64	NCDOT	US 64, EAST OF I-85 BUSINESS IN LEXINGTON TO		Highway	STI (Prioritization)	8, 9	High Point Urban Area MPO,	R-2220												
DAVIDSON	US 64	NCDOT	US 64, I-85 BUSINESS IN LEXINGTON TO EAST OF I-85.		Highway	STI (Prioritization)	9	High Point Urban Area MPO	R-2220A												COMPLETE
DAVIDSON RANDOLPH,	US 64	NCDOT	I-85 EAST OF LEXINGTON TO NC 109		Highway	STI (Prioritization)	9	High Point Urban Area MPO	R-2220B	Not Funded	Т	NOT FUNDED	\$30,992,000	NOT FUNDED	\$5,635,000	NOT FUNDED	\$40,572,000	NOT FUNDED		\$77,199,000	
DAVIDSON	US 64	NCDOT	NC 109 TO SR 1409 (LAKE PARK ROAD) WINSTON-SALEM NORTHERN BELTWAY, WESTERN		Highway	STI (Prioritization)	8, 9	High Point Urban Area MPO	R-2220C	Not Funded	Т	NOT FUNDED	\$13,746,000	NOT FUNDED	\$1,650,000	NOT FUNDED	\$56,452,000	NOT FUNDED		\$71,848,000	
FORSYTH	NEW ROUTE (FUTURE NC 452)	NCDOT	SECTION, I-40 TO US 52. FOUR LANE EXPRESSWAY ON NEW LOCATION., INCLUDING ITS DEPLOYMENT. WINSTON-SALEM NORTHERN BELTWAY, WESTERN	17.4	Highway	STI (Prioritization)	9	Winston-Salem Urban Area MPO	R-2247												
FORSYTH	NEW ROUTE (FUTURE NC 452)	NCDOT	SECTION, US 158 TO SOUTH OF I-40	1.95	Highway	STI (Prioritization)	9	Winston-Salem Urban Area MPO	R-2247A	Not Funded	NHP, T	NOT FUNDED	\$13,200,000	NOT FUNDED	\$18,900,000	NOT FUNDED	\$39,101,000	NOT FUNDED		\$71,201,000	DESIGN-BUILD PROJECT
FORSYTH	NEW ROUTE (FUTURE NC 452)	NCDOT	WINSTON-SALEM NORTHERN BELTWAY, WESTERN SECTION, SOUTH OF I-40 TO SOUTH OF US 421 INTERCHANGE	1.43	Highway	STI (Prioritization)	9	Winston-Salem Urban Area MPO	R-2247B	Not Funded	NHP, T	NOT FUNDED	\$31,900,000	NOT FUNDED	\$3,000,000	NOT FUNDED	\$149,499,000	NOT FUNDED		\$184,399,000	DESIGN-BUILD PROJECT
FORSYTH	NEW ROUTE (FUTURE NC 452)	NCDOT	WINSTON-SALEM NORTHERN BELTWAY, WESTERN SECTION, INTERCHANGE WITH US 421 AND INTERCHANG WITH SR 1140 (PEACE HAVEN ROAD)	GE 1	Highway	STI (Prioritization)	9	Winston-Salem Urban Area MPO	R-2247CA	Region D	NHP, T	FUNDED FOR PRELIMINARY ENGINEERING ONLY	\$500,000	FUNDED FOR D PRELIMINARY ENGINEERING ONL	\$261,000 Y	FUNDED FOR D PRELIMINARY ENGINEERING ONLY	\$140,899,000)		\$141,660,000	
FORSYTH	NEW ROUTE (FUTURE NC 452)	NCDOT	WINSTON-SALEM NORTHERN BELTWAY, WESTERN SECTION, NORTH OF US 421 INTERCHANGE TO SR 1348 (ROBINHOOD ROAD)	3.24	Highway	STI (Prioritization)	9	Winston-Salem Urban Area MPO	R-2247CB	Region D	NHP, T	FUNDED FOR PRELIMINARY ENGINEERING ONLY	\$11,000,000	FUNDED FOR D PRELIMINARY ENGINEERING ONL	\$14,000,000	FUNDED FOR D PRELIMINARY ENGINEERING ONLY	\$92,001,000)		\$117,001,000	
FORSYTH	NEW ROUTE (FUTURE NC 452)	NCDOT	WINSTON-SALEM NORTHERN BELTWAY, WESTERN SECTION, MUDDY CREEK. REPLACE BRIDGE NO. 221 AND BRIDGE NO. 222		Highway	STI (Prioritization)	9	Winston-Salem Urban Area MPO	R-2247CC												COMPLETE - WORK ACCOMPLISHED UNDER 4507
FORSYTH	SR 1891 / NON-SYSTEM (PEACE HAVEN ROAD)	NCDOT	SR 1891 / NON-SYSTEM (PEACE HAVEN ROAD) - US 421 INTERCHANGE AND APPROACHES	1	Highway	STI (Prioritization)	9	Winston-Salem Urban Area MPO	R-2247CD	Statewide Mobility											DESIGN-BUILD PROJECT; IN PROGRESS - LET WITH R-2247EC
FORSYTH	NEW ROUTE (FUTURE NC 452)	NCDOT	WINSTON-SALEM NORTHERN BELTWAY, WESTERN SECTION, NORTH OF SR 1348 (MEADOWLARK DRIVE- ROBINHOOD ROAD) TO NC 67	4.61	Highway	STI (Prioritization)	9	Winston-Salem Urban Area MPO	R-2247D	Region D	Т	FUNDED FOR PRELIMINARY ENGINEERING ONLY	\$2,299,000	FUNDED FOR D PRELIMINARY ENGINEERING ONL	\$1,200,000	FUNDED FOR D PRELIMINARY ENGINEERING ONLY	\$65,000,000			\$68,499,000	
FORSYTH	NEW ROUTE (FUTURE NC 452)	NCDOT	WINSTON-SALEM NORTHERN BELTWAY, WESTERN SECTION, NC 67 TO SOUTH OF US 52	4.53	Highway	STI (Prioritization)	9	Winston-Salem Urban Area MPO	R-2247EA	Region D	NHP, T	2028	\$14,700,000	2028	\$1,100,000	2030	\$160,198,000			\$175,998,000	

			BASIC PROJECT INFORMATION	Ì											CAL YEAR PROJECT PH						
COUNTY(S)	ROUTE/CITY	RESPONSIBLE AGENCY	DESCRIPTION	LENGTH (MILES)	MODE	FUNDING PROGRAM	DIVISION(S)	MPOs/RPOs	PROJECT ID	STI CATEGORY FUNDED	FUNDING SOURCE (SEE FUNDING SOURCES TAB FOR MORE INFO)	RIGHT-OF-WAY PROJECTED SCHEDULE	TOTAL REMAINING FUNDS NEEDED FOR RIGHT-OF-WAY	UTILITIES PROJECTED SCHEDULE	TOTAL REMAINING FUNDS NEEDED FOR UTILITIES	CONSTRUCTION PROJECTED SCHEDULE	TOTAL REMAINING FUNDS NEEDED FOR CONSTRUCTION	PROJECTED SCHEDULE FOR OTHER ACTIVITIES	TOTAL REMAINING FUNDS FOR OTHER ACTIVITIES	TOTAL REMAINING FUNDS NEEDED	COMMENT
-ORSYTH	NEW ROUTE (FUTURE NC 452)	NCDOT	WINSTON-SALEM NORTHERN BELTWAY, WESTERN SECTION, INTERCHANGE AT US 52	2.3	Highway	STI (Prioritization)	9	Winston-Salem Urban Area MPO	R-2247EB	Statewide Mobility	NHP					2018	\$83,655,000			\$83,655,000	DESIGN-BUILD PROJECT - UNDER CONSTRUCTION; GARVEE BONDS: \$75M FC CONSTRUCTION, PAYBACK - 2018-2032
ORSYTH	US 52 / FUTURE I-74	NCDOT	NC 65 INTERCHANGE. RECONSTRUCT INTERCHANGE.	1	Highway	STI (Prioritization)	9	Winston-Salem Urban Area MPO	R-2247EC	Statewide Mobility											DESIGN-BUILD PROJECT; IN PROGRESS - LET WITH R-2247CD
ORSYTH, GUILFORD	US 158	NCDOT	MULTLANES NORTH OF US 421 / I-40 BUSINESS IN WINSTON-SALEM TO US 220 IN STOKESDALE. WIDEN TO A FOUR LANE DIVIDED FACILITY	18.8	Highway	STI (Prioritization)	7, 9	Winston-Salem Urban Area MPO, Greensboro Urban Area MPO	R-2577												
ORSYTH	US 158	NCDOT	MULTI-LANES NORTH OF US 421 / I-40 BUSINESS TO SR 1965 (BELEWS CREEK ROAD). WIDEN TO A FOUR LANE DIVIDED FACILITY.	5.21	Highway	STI (Prioritization)	9	Winston-Salem Urban Area MPO	R-2577A	Region D	Т	2021	\$36,300,000	0 2021	\$469,000	2024	\$76,923,000			\$113,692,000	RIGHT OF WAY IN PROGRESS; BUILD NC BONDS: \$30 MILLION FOR CONSTRUCTION PAYBACK 2025-2039 (FY 2025 / YR 5 SALE)
ORSYTH, GUILFORD	US 158	NCDOT	SR 1965 (BELEWS CREEK ROAD) TO NORTH OF SR 1969 (PINEY GROVE ROAD)/SR 1962 (KERNERSVILLE ROAD). WIDEN TO MULTI-LANES.	7.53	Highway	STI (Prioritization)	7,9	Winston-Salem Urban Area MPO, Greensboro Urban Area MPO	R-2577B	Region D	Т	FUNDED FOR PRELIMINARY ENGINEERING ONLY	\$38,800,000	FUNDED FOR 0 PRELIMINARY ENGINEERING ONL	\$9,700,000	FUNDED FOR PRELIMINARY ENGINEERING ONLY	\$60,300,000			\$108,800,000	
DAVIDSON	NC 109	NCDOT	NC 109 IN DENTON TO I-85 IN THOMASVILLE. WIDEN TO MULTI-LANES.	16.24	Highway	STI (Prioritization)	9	High Point Urban Area MPO	R-4734	Division 9	Т	FUNDED FOR PRELIMINARY ENGINEERING ONLY	\$1,337,000	FUNDED FOR PRELIMINARY ENGINEERING ONL	\$500,000	FUNDED FOR PRELIMINARY ENGINEERING ONLY	\$132,097,000			\$133,934,000	
DAVIDSON	NC 109	NCDOT	NC 47 IN DENTON TO US 64. UPGRADE ROADWAY. US 64 TO LIBERTY DRIVE IN THOMASVILLE. WIDEN TO	10		STI (Prioritization)	9	High Point Urban Area MPO	R-4734A	Division 9											
AVIDSON	NC 109	NCDOT	MULTI-LANES. SOUTH SALISBURY STREET IN MOCKSVILLE.	6.5	Highway	STI (Prioritization)	9	High Point Urban Area MPO	R-4734B	Division 9											
AVIE	US 601	NCDOT	INTERSECTION IMPROVEMENTS.	0.5	Highway	STI (Prioritization)	9	Northwest Piedmont RPO	R-5728	Region D											UNDER CONSTRUCTION
AVIE	US 601	NCDOT	SR 1345 (BLAISE CHURCH ROAD) TO SR 1408 (CANA ROAD). WIDEN TO MULTI-LANES.	1.52	Highway	STI (Prioritization)	9	Northwest Piedmont RPO	R-5736	Division 9	BGANY	2026	\$5,000,000	0 2026	\$800,000	2028	\$17,001,000			\$22,801,000)
AVIDSON	US 29 / US 70 / BUSINESS 85	NCDOT	SR 1798 (OLD GREENSBORO ROAD). CONVERT AT-GRADE INTERSECTION TO INTERCHANGE.	1	Highway	STI (Prioritization)	9	High Point Urban Area MPO	R-5737	Division 9	T					2022	\$29,777,000			\$29,777,000	UNDER CONSTRUCTION; INCLUDES PARTICIPATION BY DAVIDSON COUNTY COMMUNITY COLLEGE
TOKES	US 311	NCDOT	NC 65 IN WALNUT COVE. UPGRADE INTERSECTION AND IMPROVE RAILROAD CROSSING.	0.5	Highway	STI (Prioritization)	9	Northwest Piedmont RPO	R-5768	Division 9	BGLT5, T					2023	\$6,963,000			\$6,963,000	UNDER CONSTRUCTION
TOKES	US 311 (NORTH MAIN STREET)	NCDOT	SR 1918 (FIRST STREET) IN WALNUT COVE. CONSTRUCT ROUNDABOUT.		Highway	STI (Prioritization)	9	Northwest Piedmont RPO	R-5828	Division 9	Т					2022	\$3,050,000			\$3,050,000	UNDER CONSTRUCTION
AVIE	SR 1410 (FARMINGTON ROAD)	NCDOT	SR 1410 FARMINGTON ROAD AT US 158 INTERSECTION IN DAVIE COUNTY. CONSTRUCT ROUNDABOUT.	N 1	Highway	STI (Prioritization)	9	Northwest Piedmont RPO	R-5854	Division 9	Т	2023	\$100,000	0 2023	\$300,000	2025	\$1,900,000			\$2,300,000	RIGHT-OF-WAY IN PROGRESS
OWAN, CABARRUS	US 52	NCDOT	PROPOSED MISENHEIMER BYPASS TO GRANITE QUARRY BYPASS. WIDEN TO 3 - LANE ROADWAY.	4.54	Highway	STI (Prioritization)	9, 10	Cabarrus-Rowan MPO	R-5860	Division 9, 10											
OWAN, CABARRUS	US 52	NCDOT	PROPOSED MISENHEIMER BYPASS TO PROPOSED ROCKWELL BYPASS. UPGRADE ROADWAY AND ACCESS MANAGEMENT.	4.54	Highway	STI (Prioritization)	9, 10	Cabarrus-Rowan MPO	R-5860A	Division 9, 10	NHP	2027	\$32,400,000	0 2027	\$1,600,000	2029	\$46,200,000			\$80,200,000	
OWAN	US 52	NCDOT	PROPOSED ROCKWELL BYPASS. CONSTRUCT FACILITY ON NEW LOCATION.	3.63	Highway	STI (Prioritization)	9	Cabarrus-Rowan MPO	R-5860B	Not Funded	NHP	NOT FUNDED	\$8,200,000	0 NOT FUNDED	\$500,000	NOT FUNDED	\$22,300,000	NOT FUNDED		\$31,000,000	
OWAN	US 52	NCDOT	PROPOSED GRANITE QUARRY BYPASS. CONSTRUCT FACILITY ON NEW LOCATION.	4.63	Highway	STI (Prioritization)	9	Cabarrus-Rowan MPO	R-5860C	Not Funded	NHP	NOT FUNDED	\$5,500,000	0 NOT FUNDED	\$900,000	NOT FUNDED	\$36,500,000	NOT FUNDED		\$42,900,000	
ORSYTH	FUTURE I-74	NCDOT	WINSTON-SALEM NORTHERN BELTWAY, EASTERN SECTION, I-74 / US 311 TO US 52. MULTI-LANE FREEWAY ON NEW LOCATION.	17.1	Highway	STI (Prioritization)	9	Winston-Salem Urban Area MPO	U-2579												GARVEE BONDS / BUILD NC BONDS: SEE INDIVIDUAL SEGMENTS FOR BOND AMOUNTS AND PAYBACK YEARS
ORSYTH	FUTURE I-74	NCDOT	WINSTON-SALEM NORTHERN BELTWAY, EASTERN SECTION, I-74 / US 311 TO I-40	0.87	Highway	STI (Prioritization)	9	Winston-Salem Urban Area MPO	U-2579AA	Region D	NHP					2023	\$144,951,000			\$144,951,000	RIGHT-OF-WAY IN PROGRESS
ORSYTH	FUTURE I-74	NCDOT	WINSTON-SALEM NORTHERN BELTWAY, EASTERN SECTION, I-40 TO US 421 / NC 150 / BUSINESS 40	3.27	Highway	STI (Prioritization)	9	Winston-Salem Urban Area MPO	U-2579AB	Region D	NHP, S(M)					2022	\$310,367,000			\$310,367,000	UNDER CONSTRUCTION; GARVEE BONDS: \$60 MILLION FOR CONSTRUCTION - PAYBA 2022-2036
ORSYTH	FUTURE I-74	NCDOT	WINSTON-SALEM NORTHERN BELTWAY, EASTERN SECTION, US 158 TO US 311	1.41	Highway	STI (Prioritization)	9	Winston-Salem Urban Area MPO	U-2579C	Region D	NHP, T	2016	\$6,138,000	0		2018	\$27,222,000			\$33,360,000	UNDER CONSTRUCTION; GARVEE BONDS: \$6.5 MILLION FOR RIGHT-OF-WAY - PAYBAG 2016-2030; BUILD NC BONDS: \$9.061 MILLION FOR CONSTRUCTION - PAYBACK 2021-2035 (FY 2021 / YR 2&3 SALE)
FORSYTH	FUTURE I-74	NCDOT	WINSTON-SALEM NORTHERN BELTWAY, EASTERN SECTION, US 311 TO SR 2211 (BAUX MOUNTAIN ROAD)	3.2	Highway	STI (Prioritization)	9	Winston-Salem Urban Area MPO	U-2579D	Statewide Mobility	NHP					2018	\$42,380,000			\$42,380,000	UNDER CONSTRUCTION - DESIGN-BUILD PROJECT; GARVEE BONDS: \$38 MILLION FO CONSTRUCTION - PAYBACK 2018-2032
ORSYTH	FUTURE I-74	NCDOT	WINSTON-SALEM NORTHERN BELTWAY, EASTERN SECTION, SR 2211 (BAUX MOUNTAIN ROAD) TO NC 8	2.21	Highway	STI (Prioritization)	9	Winston-Salem Urban Area MPO	U-2579E	Statewide Mobility	NHP					2018	\$33,462,000			\$33,462,000	UNDER CONSTRUCTION - DESIGN-BUILD PROJECT; GARVEE BONDS: \$30 MILLION FOR CONSTRUCTION - PAYBACK 2018-2032
ORSYTH	FUTURE I-74	NCDOT	WINSTON-SALEM NORTHERN BELTWAY, EASTERN SECTION, NC 8 TO WEST OF NC 66 (UNIVERSITY PARKWAY)	2.44	Highway	STI (Prioritization)	9	Winston-Salem Urban Area MPO	U-2579F	Statewide Mobility	NHP					2018	\$26,767,000			\$26,767,000	UNDER CONSTRUCTION - DESIGN-BUILD PROJECT; GARVEE BONDS: \$24 MILLION FOR CONSTRUCTION - PAYBACK 2018-2032
ORSYTH	SR 3000 (IDOLS ROAD)	NCDOT	SR 2999 (HAMPTON ROAD) TO US 158 IN CLEMMONS. CONSTRUCT TWO-LANE SHOULDER SECTION ON NEW LOCATION AND REPLACE BRIDGE 330109 OVER NORFOLK SOUTHERN RAILROAD.	2.01	Highway	STI (Prioritization)	9	Winston-Salem Urban Area MPO	U-2707	Division 9											UNDER CONSTRUCTION
ORSYTH	SR 1672 (HANES MILL ROAD)	NCDOT	MUSEUM DRIVE TO SR 4000 (UNIVERSITY PARKWAY) IN WINSTON-SALEM. WIDEN TO A MULTI-LANE DIVIDED FACILITY.	0.42	Highway	STI (Prioritization)	9	Winston-Salem Urban Area MPO	U-2729	Division 9	Т	2019	\$686,000	0		2023	\$17,599,000	2020	\$1,092,000	\$19,377,000	RIGHT-OF-WAY IN PROGRESS; BUILD NC BONDS: \$914,000 FOR PE AND \$567,000 FC RIGHT-OF-WAY - PAYBACK 2019-2033 (FY 2019 / YR 1 SALE)
ORSYTH	US 158 / US 421 / NC 150 / BUSINESS 40	NCDOT	I-40 TO WEST OF US 158 IN WINSTON-SALEM. PAVEMENT REHABILITATION, REPLACE BRIDGES 330178, 330269, 330278, 330286, 330288 330291, 330293, 330305, 330312 330313, 330336 AND VARIOUS SAFETY IMPROVEMENTS.	8	Highway	STI (Prioritization)	9	Winston-Salem Urban Area MPO	U-2827												
ORSYTH	US 158 / US 421 / NC 150 / BUSINESS 40	NCDOT	WEST OF FOURTH STREET TO EAST OF CHURCH STREET	1.2	Highway	STI (Prioritization)	9	Winston-Salem Urban Area MPO	U-2827B	Region D											UNDER CONSTRUCTION - DESIGN-BUILD PROJECT

			BASIC PROJECT INFORMATION	N										FIS	CAL YEAR PROJECT PHA	ASE SCHEDULED TO	START				
COUNTY(S)	ROUTE/CITY	RESPONSIBLE AGENCY	DESCRIPTION	LENGTH (MILES)	MODE	FUNDING PROGRAM	DIVISION(S)	MPOs/RPOs	PROJECT ID	STI CATEGORY FUNDED	FUNDING SOURCE (SEE FUNDING SOURCES TAB FOR MORE INFO)	RIGHT-OF-WAY PROJECTED SCHEDULE	TOTAL REMAINING FUNDS NEEDED FOR RIGHT-OF-WAY	UTILITIES PROJECTED SCHEDULE	TOTAL REMAINING FUNDS NEEDED FOR UTILITIES	CONSTRUCTION PROJECTED SCHEDULE	TOTAL REMAINING FUNDS NEEDED FOR CONSTRUCTION	PROJECTED SCHEDULE FOR OTHER ACTIVITIES	TOTAL REMAINING FUNDS FOR OTHER ACTIVITIES	TOTAL REMAINING FUNDS NEEDED	COMMENT
FORSYTH	NEW ROUTE	NCDOT	MACY GROVE ROAD EXTENSION, SR 1005 (EAST MOUNTAIN STREET) TO NC 150 (NORTH MAIN STREET) IN KERNERSVILLE. FOUR-LANE DIVIDED FACILITY ON NEW LOCATION.	N 1.52	Highway	STI (Prioritization)	9	Winston-Salem Urban Area MPO	U-4734	Division 9	Т					2019	\$11,172,000			\$11,172,000	UNDER CONSTRUCTION; BUILD NC BONDS: \$8.669 MILLION FOR CONSTRUCTION - PAYBACK 2020-2033 (FY 2019 / YR 1 SALE)
FORSYTH	NEW ROUTE	NCDOT	PROPOSED GREAT WAGON ROAD FROM SHALLOWFORD ROAD (SR 1001) TO LEWISVILLE-VIENNA ROAD (SR 1308) IN LEWISVILLE. TWO LANE FACILITY ON NEW LOCATION WITH BICYCLE AND PEDESTRIAN ACCOMMODATIONS.	0.88	Highway	STI (Prioritization)	9	Winston-Salem Urban Area MPO	U-5536	Division 9	т	2022	\$14,792,000	2022	\$1,300,000	2025	\$22,000,000			\$38,092,000	RIGHT-OF-WAY IN PROGRESS
ROWAN	SR 2528 (JULIAN ROAD)	NCDOT	US 601 (JAKE ALEXANDER BOULEVARD) TO SR 2667 (SUMMIT PARK DRIVE) IN SALISBURY. WIDEN TO FOUR LANE DIVIDED FACILITY WITH BIKE-PED ACCOMMODATIONS.	1.28	Highway	STI (Prioritization)	9	Cabarrus-Rowan MPO	U-5738	Division 9	Т					2022	\$14,995,000			\$14,995,000	UNDER CONSTRUCTION
DAVIDSON	NC 8 (WINSTON ROAD)	NCDOT	US 29 / US 70 TO SR 1846 (ARRINGTON DRIVE) IN LEXINGTON. WIDEN TO FOUR LANE DIVIDED FACILITY WITH BIKE-PED ACCOMMODATIONS.	0.51	Highway	STI (Prioritization)	9	High Point Urban Area MPO	U-5757	Region D	Т	2019	\$17,575,000)		2025	\$14,400,000			\$31,975,000	RIGHT-OF-WAY IN PROGRESS
FORSYTH	KERNERSVILLE SOUTHERN LOOP (PHASE I)	NCDOT	US 421 / BUSINESS 40 TO NC 66 (WEST MOUNTAIN STREET) IN KERNERSVILLE. WIDEN BIG MILL FARM ROAD AND SR 2649 (HOPKINS ROAD) TO A TWO LANE DIVIDED FACILITY AND CONSTRUCT INTERCHANGE AT US 421 / NC 150.	2.05	Highway	STI (Prioritization)	9	Winston-Salem Urban Area MPO	U-5760	Division 9	Ť	2022	\$11,500,000	2022	\$4,000,000	2025	\$44,070,000			\$59,570,000	IN PROGRESS. BUILD NC BONDS: \$10 MILLION FOR CONSTRUCTION - PAYBACK 2026-2040 (FY 2026 / YR 8 SALE)
DAVIDSON	SR 1508 (HICKORY TREE ROAD)	NCDOT	US 52 / NC 8 / FUTURE I-285 TO NC 150. WIDEN TO MULTI-LANES.	2.91	Highway	STI (Prioritization)	9	Winston-Salem Urban Area MPO	U-5786	Division 9	BGANY	2026	\$5,000,000	2026	\$5,100,000	2028	\$21,999,000			\$32,099,000	
ROWAN	NEW ROUTE	NCDOT	SR 2576 (BENDIX DRIVE) TO US 52 (EAST INNES STREET) AT NEWSOME ROAD IN SALISBURY. CONSTRUCT A NEW MULTI-LANE ROADWAY.	0.6	Highway	STI (Prioritization)	9	Cabarrus-Rowan MPO	U-5820												FUNDING FOR PART B REFLECTS REIMBURSEMENT TO CITY OF SALISBURY
ROWAN	NEW ROUTE	NCDOT	SR 2576 (BENDIX DRIVE) TO SR 1006 (FAITH ROAD) IN SALISBURY.	0.42	Highway	STI (Prioritization)	9	Cabarrus-Rowan MPO	U-5820A	Division 9	Т					2019	\$2,609,000			\$2,609,000	UNDER CONSTRUCTION; BUILD NC BONDS: \$2.023 MILLION FOR CONSTRUCTION - PAYBACK 2020-2033 (FY 2019 / YR 1 SALE)
ROWAN	NEW ROUTE	NCDOT	SR 1006 (FAITH ROAD) TO US 52 (EAST INNES STREET) IN SALISBURY.	0.1	Highway	STI (Prioritization)	9	Cabarrus-Rowan MPO	U-5820B	Division 9	Т					2020	\$1,100,000			\$1,100,000	
FORSYTH	NC 66 (OLD HOLLOW ROAD)	NCDOT	HARLEY DRIVE TO US 158 IN WALKERTOWN. WIDEN TO A MULTI-LANE DIVIDED FACILITY.	A 1.61	Highway	STI (Prioritization)	9	Winston-Salem Urban Area MPO	U-5824	Division 9	Т	2021	\$18,798,000)		2024	\$19,901,000			\$38,699,000	RIGHT-OF-WAY IN PROGRESS
FORSYTH	NEW ROUTE	NCDOT	FORUM PARKWAY CONNECTOR, SR 3955 (FORUM PARKWAY) TO NC 66 (UNIVERSITY PARKWAY) IN RURAL HALL. CONSTRUCT 2-LANE ROADWAY ON NEW LOCATION.	0.44	Highway	STI (Prioritization)	9	Winston-Salem Urban Area MPO	U-5899	Division 9	Т	2022	\$4,300,000) 2022	\$1,300,000	2025	\$15,601,000			\$21,201,000	RIGHT-OF-WAY IN PROGRESS
ROWAN	NEW ROUTE (AIRPORT PARKWAY)	NCDOT	US 70 / US 601 (JAKE ALEXANDER BOULEVARD) TO SR 2538 (PEELER ROAD) AT US 29 IN SALISBURY. CONSTRUCT 2-LANE ROADWAY.	3.63	Highway	STI (Prioritization)	9	Cabarrus-Rowan MPO	U-5901	Division 9	BGANY	2027	\$8,900,000	2027	\$6,900,000	2030	\$39,502,000			\$55,302,000	
DAVIE	WILKESBORO STREET	NCDOT	YADKINVILLE ROAD IN MOCKSVILLE. CONSTRUCT ROUNDABOUT.	0.5	Highway	STI (Prioritization)	9	Northwest Piedmont RPO	U-6002	Division 9	Т					2022	\$1,800,000			\$1,800,000	RIGHT-OF-WAY IN PROGRESS
FORSYTH	NEW ROUTE	NCDOT	SR 1969 (PINEY GROVE ROAD) TO NC 150 (NORTH MAIN STREET) IN KERNERSVILLE. CONSTRUCT TWO-LANE DIVIDED FACILITY WITH BICYCLE / PEDESTRIAN ACCOMMODATIONS.	0.94	Highway	STI (Prioritization)	9	Winston-Salem Urban Area MPO	U-6003	Division 9	Т					2024	\$12,400,000			\$12,400,000	RIGHT-OF-WAY IN PROGRESS
FORSYTH	SR 1103 (LEWISVILLE- CLEMMONS ROAD)	NCDOT	US 158 TO SR 1891 (PEACE HAVEN ROAD) IN CLEMMONS. ACCESS MANAGEMENT AND OPERATIONAL IMPROVEMENTS.	1.43	Highway	STI (Prioritization)	9	Winston-Salem Urban Area MPO	U-6004	Division 9	BGANY, T	2024	\$15,400,000	2024	\$3,000,000	2026	\$23,735,000			\$42,135,000	BUILD NC BONDS: \$5 MILLION FOR CONSTRUCTION - PAYBACK 2026-2040 (FY 2026 / YR 8 SALE)
FORSYTH	NC 65 (BETHANIA-RURAL HALL ROAD)	NCDOT	US 52 TO SR 3983 (NORTHRIDGE DRIVE) IN RURAL HALL. WIDEN TO TWO LANE DIVIDED FACILITY WITH BIKE-PED ACCOMMODATIONS.	1.17	Highway	STI (Prioritization)	9	Winston-Salem Urban Area MPO	U-6005	Division 9	Т	2023	\$3,800,000	2023	\$900,000	2026	\$14,101,000			\$18,801,000	RIGHT-OF-WAY IN PROGRESS
FORSYTH	US 421 (SALEM PARKWAY)	NCDOT	SR 2662 (LINVILLE ROAD). UPGRADE INTERCHANGE	1	Highway	STI (Prioritization)	9	Winston-Salem Urban Area MPO	U-6059B	Not Funded	Т	NOT FUNDED	\$11,100,000	NOT FUNDED	\$1,332,000	NOT FUNDED	\$28,860,000	NOT FUNDED		\$41,292,000	COORDINATE WITH U-6068
ROWAN, CABARRUS	SR 2739 (NORTH MAIN STREET / SOUTH MAIN STREET)	NCDOT	SR 2000 (JACKSON PARK ROAD) / NORTH LOOP ROAD IN KANNAPOLIS TO SR 1211 (KIMBALL ROAD) IN CHINA GROVE. UPGRADE ROADWAY INCORPORATING BICYCLE LANES AND SIDEWALKS.	4.26	Highway	STI (Prioritization)	9, 10	Cabarrus-Rowan MPO	U-6062	Division 9, 10	Т	2028	\$28,043,000	2028	\$11,400,000	2031	\$25,501,000			\$64,944,000	COORDINATE WITH EB-5921
FORSYTH, GUILFORD	D US 421 (SALEM PARKWAY)	NCDOT	FUTURE 1-74 IN KERNERSVILLE TO 1-40 IN GUILFORD COUNTY. WIDEN TO 6 LANES.	6.69	Highway	STI (Prioritization)	7, 9	Winston-Salem Urban Area MPO, Greensboro Urban Area MPO	U-6068	Not Funded	Т	NOT FUNDED	\$15,956,000	NOT FUNDED	\$1,600,000	NOT FUNDED	\$110,500,000	NOT FUNDED		\$128,056,000	COORDINATE WITH U-6059B
ROWAN	US 29	NCDOT	NC 152 IN CHINA GROVE. INTERSECTION IMPROVEMENTS.	0.5	Highway	STI (Prioritization)	9	Cabarrus-Rowan MPO	U-6130	Region D	Т	FUNDED FOR PRELIMINARY ENGINEERING ONLY	\$2,500,000	FUNDED FOR PRELIMINARY ENGINEERING ONL	\$300,000 Y	FUNDED FOR PRELIMINARY ENGINEERING ONLY	\$2,000,000			\$4,800,000	
DAVIE	NEW ROUTE	NCDOT	SR 1630 (BALTIMORE ROAD) TO I-40. CONSTRUCT 2-LANI EXTENSION OF BALTIMORE ROAD AND INTERCHANGE AT 40.		Highway	STI (Prioritization)	9	Winston-Salem Urban Area MPO	U-6187	Division 9	BGANY, T	2024	\$4,000,000	2024	\$1,000,000	2025	\$30,035,000			\$35,035,000	BUILD NC BONDS: \$5 MILLION FOR CONSTRUCTION - PAYBACK 2026-2040 (FY 2026 / YR 8 SALE)
FORSYTH	SR 1969 (PINEY GROVE ROAD)	NCDOT	NORTH OF NELSON STREET TO SR 2031 (BROWN ROAD) IN KERNERSVILLE. WIDEN TO 3 LANES WITH BICYCLE / PEDESTRIAN ACCOMMODATIONS.	0.52	Highway	STI (Prioritization)	9	Winston-Salem Urban Area MPO	U-6188	Division 9	Т	2027	\$1,100,000	2027	\$400,000	2029	\$4,100,000			\$5,600,000	
FORSYTH	SR 1156 (LEWISVILLE- CLEMMONS ROAD)	NCDOT	SR 1103 (STYERS FERRY ROAD) TO SR 1101 (SHALLOWFORD ROAD) IN LEWISVILLE. WIDEN TO 3 LANES WITH BICYCLE AND PEDESTRIAN ACCOMMODATIONS.	2.31	Highway	STI (Prioritization)	9	Winston-Salem Urban Area MPO	U-6189	Division 9	Т	2027	\$14,500,000	2027	\$3,100,000	2029	\$19,200,000			\$36,800,000	
FORSYTH	NC 65 (BETHANIA-RURAL HALL ROAD)	NCDOT	SR 1647 (GLADE STREET) TO NC 66 IN RURAL HALL. WIDEN TO 3 LANES.	0.25	Highway	STI (Prioritization)	9	Winston-Salem Urban Area MPO	U-6190	Division 9	Т	2027	\$1,700,000	2027	\$400,000	2029	\$3,100,000			\$5,200,000	
DAVIDSON	NC 8	NCDOT	REPLACE BRIDGE 280027 OVER US 29 / US 64 / US 70 / I- 85 BUSINESS IN LEXINGTON.	0.25	Highway	Transition	9	High Point Urban Area MPO	B-3159	Region D											COMPLETE
ROWAN	SR 1002 (BRINGLE FERRY ROAD)	SALISBURY	85 BUSINESS IN LEXINGTON. LONG STREET TO NEWSOME ROAD		Highway	Transition	9	Cabarrus-Rowan MPO	C-4908E	Exempt											COMPLETE
ROWAN	US 70 (STATESVILLE BOULEVARD)	SALISBURY	US 601 (JAKE ALEXANDER BOULEVARD)		Highway	Transition	9	Cabarrus-Rowan MPO	C-4908G	Exempt											UNDER CONSTRUCTION
ROWAN	NEWSOME ROAD	SALISBURY	CITY OF SALISBURY - CONSTRUCT BIKE LANES.	1.01	Highway	Transition	9	Cabarrus-Rowan MPO	C-5160	Exempt											UNDER CONSTRUCTION BY CITY OF SALISBURY
DAVIDSON, ROWAN	1 1-85	NCDOT	IMPLEMENTATION OF INTELLIGENT TRANSPORTATION SYSTEM (ITS)		Highway	Transition	9	Cabarrus-Rowan MPO, High Point Urban Area MPO	I-2304AF	Pre-STI (Transition)											COMPLETE
	N 1-85	NCDOT	NC 73 IN CABARRUS COUNTY (EXIT 55) TO SR 2180 (LANE	7.35	Highway	Transition	9, 10	Cabarrus-Rowan MPO	I-3802A	Pre-STI											COMPLETE

			BASIC PROJECT INFORMATION	N										FIS	CAL YEAR PROJECT PH	ASE SCHEDULED TO	START				
COUNTY(S)	ROUTE/CITY	RESPONSIBLE AGENCY	DESCRIPTION	LENGTH (MILES)	MODE	FUNDING PROGRAM	DIVISION(S)	MPOs/RPOs	PROJECT ID	STI CATEGORY FUNDED	FUNDING SOURCE (SEE FUNDING SOURCES TAB FOR MORE INFO)	RIGHT-OF-WAY PROJECTED SCHEDULE	TOTAL REMAINING FUNDS NEEDED FOR RIGHT-OF-WAY	UTILITIES PROJECTED SCHEDULE	TOTAL REMAINING FUNDS NEEDED FOR UTILITIES	CONSTRUCTION PROJECTED SCHEDULE	TOTAL REMAINING FUNDS NEEDED FOR CONSTRUCTION	PROJECTED SCHEDULE FOR OTHER ACTIVITIES	TOTAL REMAINING FUNDS FOR OTHER ACTIVITIES	TOTAL REMAINING FUNDS NEEDED	COMMENT
FORSYTH	FUTURE I-74	NCDOT	WINSTON-SALEM NORTHERN BELTWAY, EASTERN SECTION, US 421 / NC 150 / BUSINESS 40 TO US 158	2.92	Highway	Transition	9	Winston-Salem Urban Area MPO	U-2579B	Pre-STI (Transition)	NHP					2015	\$68,971,000			\$68,971,000	UNDER CONSTRUCTION; GARVEE BONDS: \$96 MILLION FOR CONSTRUCTION - PAYBAC 2015-2026
FORSYTH	FUTURE I-74	NCDOT	WINSTON-SALEM NORTHERN BELTWAY, EASTERN SECTION, US 421 / NC 150 / BUSINESS 40 TO US 158. STREAM RELOCATION.	2.92	Highway	Transition	9	Winston-Salem Urban Area MPO	U-2579BA	Pre-STI (Transition)	NHP					2021	\$9,300,000			\$9,300,000	UNDER CONSTRUCTION
FORSYTH	FUTURE I-74	NCDOT	CONSTRUCT NOISE WALL	2.92	Highway	Transition	9	Winston-Salem Urban Area MPO	U-2579BB	Pre-STI (Transition)	T			2022	\$234,000	2023	\$2,855,000			\$3,089,000	UNDER CONSTRUCTION
ROWAN	NC 801; SR 1951 (PARKS ROAD)	NCDOT	NC 801 AT SR 2048 (COOL SPRINGS ROAD / WOODLEAF ROAD), SR 1951 (PARKS ROAD) AT SR 2048 (WOODLEAF ROAD) AND NC 801 AT SR 2004 (WOODLEAF BARBER ROAD / QUARRY ROAD). WIDENING, INTERSECTION REALIGNMENT, TURN LANES AND GEOMETRIC IMPROVEMENTS.		Highway	Transition	9	Cabarrus-Rowan MPO	W-5314	Pre-STI (Transition)											UNDER CONSTRUCTION
CABARRUS, ROWAN	CONCORD KANNAPOLIS AREA TRANSIT	CONCORD KANNAPOLIS AREA TRANSIT	TO SUPPORT THE PURCHASE OF ROUTINE CAPITAL: BUS STOP SHELTERS, BENCHES, SHOP EQUIPMENT, SPARE PARTS, ENGINES, FAREBOX, VEHICLES ETC USING SECTION 5339 FUNDS AT A FEDERAL SHARE OF \$200,000 AND LOCAL SHARE OF \$50,000.	N	Public Transportation (Transit)	Capital (Non-STI)	9, 10	Cabarrus-Rowan MPO	TA-5130A	Public Transit	5339, L							2020	\$1,000,000	\$1,000,000	
ROWAN	CITY OF SALISBURY	CITY OF SALISBURY	REPLACMENT BUSES		Public Transportation (Transit)	Capital (Non-STI)	9	Cabarrus-Rowan MPO	TA-5181	Public Transit	5307, L, S							2020	\$8,235,000	\$8,235,000	FUNDS AUTHORIZED IN PROGRESS
ROWAN	CITY OF SALISBURY	CITY OF SALISBURY	EXPANSION VEHICLE (ADA PARATRANSIT, ADMINISTRATION)		Public Transportation (Transit)	Capital (Non-STI)	9	Cabarrus-Rowan MPO	TA-5182	Public Transit	5339, L							2020	\$2,000,000	\$2,000,000	FUNDS AUTHORIZED IN PROGRESS
STATEWIDE	STATEWIDE	FTA	5311 CAPITAL PROJECTS FOR RURAL AREAS		Public Transportation (Transit)	Capital (Non-STI)	99	STATEWIDE PROJECT	TA-6665	Public Transit	5311, L, S							2021	\$16,554,000	\$16,554,000	MODIFYING THE FEDERAL FUNDS RECEIVED FROM FTA ADMINISTERED BY PTD BASED ON SFY21 GRANTS
STATEWIDE	STATEWIDE	FTA	5339 BUS AND BUS FACILITIES		Public Transportation (Transit)	Capital (Non-STI)	99	STATEWIDE PROJECT	TA-6666	Public Transit	5339							2021	\$6,750,000	\$6,750,000	FUNDS AUTHORIZED IN PROGRESS
FORSYTH	PIEDMONT AUTHORITY FOR REGIONAL TRANSPORTATION (PA	PIEDMONT AUTHORITY FOR REGIONAL TRANSPORTATION (PA	WINSTON-SALEM EXPRESS. PURCHASE ONE EXPANSION 40-FT BUS.		Public Transportation (Transit)	Capital (Non-STI)	9	Winston-Salem Urban Area MPO	TA-6682	Region D											
STATEWIDE	NCDOT	NCDOT	5311 ADTAP CAPITAL FUNDING FOR RURAL TRANSIT		Public Transportation (Transit)	Capital (Non-STI)	99	STATEWIDE PROJECT	TC-0003	Public Transit	5311, L, S							2023	\$1,371,000	\$1,371,000	
STATEWIDE	STATEWIDE	FTA	5339(b) DISCRETIONARY GRANT FOR FACILITY CONSTRUCTION		Public Transportation (Transit)	Capital (Non-STI)	99	STATEWIDE PROJECT	TC-0005	Public Transit	5339, L					2022	\$2,650,000			\$2,650,000	NEW PROJECT DEVELOPED FOR FEDERAL FUNDING AWARD.
STATEWIDE	STATEWIDE	FTA	5339(b) DISCRETIONARY GRANT FOR FOR FACILITY CONSTRUCTION		Public Transportation (Transit)	Capital (Non-STI)	99	STATEWIDE PROJECT	TC-0006	Public Transit	5339, L					2021	\$1,819,000			\$1,819,000	NEW PROJECT DEVELOPED FOR FEDERAL FUNDING AWARD.
STATEWIDE	STATEWIDE	FTA	5339(b) DISCRETIONARY GRANT FOR CONSTRUCTION PROJECT		Public Transportation (Transit)	Capital (Non-STI)	99	STATEWIDE PROJECT	TC-0007	Public Transit	5339, L							2021	\$3,976,000		NEW PROJECT DEVELOPED FOR FEDERAL
STATEWIDE	STATEWIDE	FTA	5339(b) DISCRETIONARY GRANT FOR FACILITY CONSTRUCTION		Public Transportation (Transit)	Capital (Non-STI)	99	STATEWIDE PROJECT	TC-0008	Public Transit	5339, L							2023	\$8,325,000	\$8,325,000	NEW PROJECT DEVELOPED FOR FEDERAL FUNDING AWARD.
STATEWIDE	STATEWIDE	FTA	5339(b) DISCRETIONARY GRANT FOR FOR FACILITY CONSTRUCTION		Public Transportation (Transit)	Capital (Non-STI)	99	STATEWIDE PROJECT	TC-0010	Public Transit	5339, L					2023	\$9,500,000			\$9,500,000	NEW PROJECT DEVELOPED FOR FEDERAL FUNDING AWARD.
STATEWIDE	NCDOT	NCDOT	5339(b) DISCRETIONARY GRANT FOR FACILITY CONSTRUCTION		Public Transportation (Transit)	Capital (Non-STI)	99	STATEWIDE PROJECT	TC-0011	Public Transit	5339, L					2023	\$719,000	2021	\$8,689,000	\$9,408,000	NEW PROJECT DEVELOPED FOR FEDERAL FUNDING AWARD.
STATEWIDE	STATEWIDE	FTA	5339(b) DISCRETIONARY GRANT TO PURCHASE ELECTRIC BUSES AND CHARGING STATIONS.		Public Transportation (Transit)	Capital (Non-STI)	99	STATEWIDE PROJECT	TC-0012	Public Transit	5339, L							2024	\$3,125,000	\$3,125,000	NEW PROJECT DEVELOPED FOR FEDERAL FUNDING AWARD.
STATEWIDE	STATEWIDE	FTA	MOBILITY FROM ALL GRANT OPPORTUNITY FROM THE FTA.5310 DISCRETIONARY GRANT AWARDED BY FTA.		Public Transportation	Capital (Non-STI)	99	STATEWIDE PROJECT	TC-0013	Public Transit	5310, S							2021	\$350,000	\$350,000	
STATEWIDE	NCDOT	NCDOT	5310 CAPITAL PROJECTS FOR RURAL AND URBAN AREAS.		(Transit) Public Transportation (Transit)	Capital (Non-STI)	99	STATEWIDE PROJECT	TC-0018	Public Transit	5310, L, S							2022	\$7,955,000	\$7,955,000	
STATEWIDE	NCDOT	NCDOT	5311 CAPITAL FUNDS FOR FTA GRANTS		Public Transportation (Transit)	Capital (Non-STI)	99	STATEWIDE PROJECT	TC-0019	Public Transit	5311, L, S							2022	\$17,147,000	\$17,147,000	
STATEWIDE	NCDOT	FTA	MODIFYING THE FEDERAL FUNDS RECEIVED FROM FTA ADMINISTERED BY PTD BASED ON FY 24 GRANTS		Public Transportation	Capital (Non-STI)	99	STATEWIDE PROJECT	TC-0020	Public Transit	5309, L, S							2023	\$425,000	\$425,000	
STATEWIDE	NCDOT	NCDOT	5339 STATEWIDE RURAL		(Transit) Public Transportation	Capital (Non-STI)	99	STATEWIDE PROJECT	TC-0021	Public Transit	5339, BGDA, L, S							2022	\$9,178,000	\$9,178,000	
STATEWIDE	NCDOT	NCDOT	5311 ADTAP CAPITAL FUND FOR FTA GRANTS		(Transit) Public Transportation	Capital (Non-STI)	99	STATEWIDE PROJECT	TC-0022	Public Transit	ADTAP, L, S							2022	\$1,880,000	\$1,880,000	
ROWAN	SALISBURY TRANSIT (CITY OF SALISBURY)	SALISBURY TRANSIT (CITY OF SALISBURY)	REPLACE FOUR TRANSIT BUSES THAT HAVE EXCEEDED THEIR USEFUL LIFE, AND REPLACE VEHICLE RELATED EQUIPMENT SUCH AS FARE BOXES, DESTINATION SIGNS, CAMERA SYSTEMS, AND AUTOMATED VOICE ANNUNCIATION SYSTEMS.		(Transit) Public Transportation (Transit)	Capital (Non-STI)	9	Cabarrus-Rowan MPO	TC-0023	Public Transit	5339(b), L							2021	\$4,560,000	\$4,560,000	
STATEWIDE	NCDOT	NCDOT	FEDERAL AMERICAN RESCUE PLAN (ARP) FUNDS FOR CAPITAL		Public Transportation (Transit)	Capital (Non-STI)	99	STATEWIDE PROJECT	TC-0026	Public Transit	ARP							2023	\$500,000	\$500,000	

			BASIC PROJECT INFORMATION	ı									FIS	CAL YEAR PROJECT PH	ASE SCHEDULED TO S	START				
COUNTY(S)	ROUTE/CITY	RESPONSIBLE AGENCY	DESCRIPTION	LENGTH MO	DE FUNDING PROGRAN	1 DIVISION(S	MPOs/RPOs	PROJECT ID	STI CATEGORY FUNDED	FUNDING SOURCE (SEE FUNDING SOURCES TAB FOR MORE INFO)	RIGHT-OF-WAY PROJECTED SCHEDULE	TOTAL REMAINING FUNDS NEEDED FOR RIGHT-OF-WAY	UTILITIES PROJECTED SCHEDULE	TOTAL REMAINING FUNDS NEEDED FOR UTILITIES	CONSTRUCTION PROJECTED SCHEDULE	TOTAL REMAINING FUNDS NEEDED FOR CONSTRUCTION	PROJECTED SCHEDULE FOR OTHER ACTIVITIES	TOTAL REMAINING FUNDS FOR OTHER ACTIVITIES	TOTAL REMAINING FUNDS NEEDED	COMMENT
WILSON, LEE, ROWAN, BRUNSWICK, NEW HANOVER, PENDER, JOHNSTON, ALAMANCE, ROCKINGHAM, McDOWELL, MONTGOMERY, EDGECOMBE, FRANKLIN, GRANVILLE, NASH, RANDOLPH, VANCE, WARREN	INTEGRATED MOBILITY DIVISION		THE PROJECT WILL EXPAND ON-DEMAND TRANSIT SERVICES FOR UP TO 11 RURAL COMMUNITIES ACROSS NORTH CAROLINA. THIS PROJECT WILL EMPLOY TWO PRIMARY ON-DEMAND SERVICE MODELS: SOFTWARE AS A SERVICE (SAAS) AND TURNKEY, ALSO REFERRED TO AS TRANSPORTATION AS A SERVICE (TAAS).	Pub Transpo (Tran	rtation Capital (Non-STI)	3, 4, 5, 7, 8, 13	Wilmington Urban Area MPO, Upper Coastal Plain RPO, Piedmont Triad RPO, Greensboro Urban Area MPO, Winston-Salem Urban Area MPO, Kerr-Tar RPO, Foothills RPO	TC-0031	Public Transit	L, RTAP, S							2024	\$25,000	\$25,000	
STATEWIDE	STATEWIDE	FTA	5311 ADTAP	Pub Transpo (Trar	rtation Capital (Non-STI)	99	STATEWIDE PROJECT	TC-5004	Public Transit	ADTAP							2021	\$3,392,000	\$3,392,000	FUMODIFYING THE FEDERAL FUNDS RECEIVED FROM FTA ADMINISTERED BY PTD BASED ON SFY21 GRANTS
ROWAN	CITY OF SALISBURY	CITY OF SALISBURY	PREVENTIVE MAINTENANCE FOR BUS AND BUS FACILITY, FACILITY IMPROVEMENTS AND REPAIRS, AUTOMATIC BUS WASHER, SHOP EQUIPMENT, FUELING SYSTEM, SECURITY GATE UPGRADE,		rtation Capital (Non-STI)	9	Cabarrus-Rowan MPO	TD-5302	Public Transit	5339, L							2020	\$2,025,000	\$2,025,000	
FORSYTH	WINSTON SALEM TRANSIT	WINSTON SALEM TRANSIT	FTA SECTION 5339 BUS AND BUS FACILITIES GRANT	Pub Transpo (Tran	rtation Capital (Non-STI)	9	Winston-Salem Urban Area MPO	TD-5303	Public Transit	5339, L							2020	\$5,840,000	\$5,840,000	
STATEWIDE	REGIONAL COORDINATED AREA TRANSPORTION	REGIONAL COORDINATED AREA TRANSPORTION	A PLANNING ASSISTANCE - RESEARCH SUPPORT ACTIVITIES	Pub Transpo (Tran	rtation Capital (Non-STI)	99	STATEWIDE PROJECT	TP-4901	Public Transit	FSPR, S							2020	\$720,000	\$720,000	FUNDS AUTHORIZED IN PROGRESS
FORSYTH	WINSTON SALEM TRANSIT	WINSTON SALEM TRANSIT	PLANNING ASSISTANCE - 5303	(Trai	rtation Capital (Non-STI) sit)	9	Winston-Salem Urban Area MPO	TP-5105	Public Transit	5303, L, S							2020	\$618,000		FUNDS AUTHORIZED IN PROGRESS
STATEWIDE DAVIDSON,	STATEWIDE	FTA	5310 CAPITAL PROJECTS FOR RURAL AREAS AND SMALL URBAN AREAS	Pub Transpo (Trar Pub	rtation Capital (Non-STI) sit)	99	STATEWIDE PROJECT	TQ-9038	Public Transit	5310							2021	\$2,850,000		MODIFYING THE FEDERAL FUND S RECEIVED FROM FTA ADMINISTERED BY PTD BASED ON SFY21 GRANTS
GUILFORD, RANDOLPH GUILFORD,	HIGH POINT TRANSIT SYSTEM / HI- TRAN	HIGH POINT TRANSIT SYSTEM / HI-TRAN PIEDMONT	SAFETY & SECURITY - MIN. 1% SET ASIDE	Transpo (Tran	rtation Capital (Non-STI) sit)	7, 8, 9	High Point Urban Area MPO	TS-5113	Public Transit	5307, L							2020	\$64,000	\$64,000	FUNDS AUTHORIZED IN PROGRESS
ALAMANCE, FORSYTH	PIEDMONT AUTHORITY FOR REGIONAL TRANS.	AUTHORITY FOR REGIONAL TRANS.	SAFETY & SECURITY - MIN. 1% SET ASIDE	Transpo (Tran	rtation Capital (Non-STI) sit)	7, 9	Winston-Salem Urban Area MPO	TS-5115	Public Transit	5307							2020	\$8,000	\$8,000	FUNDS AUTHORIZED IN PROGRESS
FORSYTH	WINSTON SALEM TRANSIT	WINSTON SALEM TRANSIT	SAFETY & SECURITY - MIN. 1% SET ASIDE	Transpo (Tran Pub	rtation Capital (Non-STI) sit)	9	Winston-Salem Urban Area MPO	TS-5120	Public Transit	5307, L, SMAP							2020	\$266,000	\$266,000	
ROWAN	CITY OF SALISBURY	CITY OF SALISBURY CONCORD	SAFETY & SECURITY MIN. 1% SET ASIDE	Transpo (Tran	rtation Capital (Non-STI) isit)	9	Cabarrus-Rowan MPO	TS-5133	Public Transit	5307							2020	\$28,000	\$28,000	FUNDS AUTHORIZED IN PROGRESS
CABARRUS, ROWAN	CONCORD KANNAPOLIS AREA TRANSIT	KANNAPOLIS AREA TRANSIT	EXPANSION BUS	Transpo (Tran	rtation Locally Selected	9, 10	Cabarrus-Rowan MPO	TL-0005	Division 9, 10	BGDA, L					2022	\$725,000)		\$725,000	
DAVIDSON	DAVIDSON COUNTY TRANSPORTATION SYSTEM	TRANSPORTATION	INSTALLING COVERED BUS SHELTERS WITH ADA ACCESS TO MAJOR STOPS SUCH AS WALMART AND BIG LOTS. INSTALL SIMME SEATS AT THE REMAINDER OF BUS STOPS. SIMME SEATS PROVIDE TWO SEATS ATTACHED TO THE BUS STOP SIGN POLE.	Pub Transpo (Trai	rtation Locally Selected	9	Winston-Salem Urban Area MPO	TL-0014	Division 9	BGDA, L							2021	\$140,000	\$140,000	
FORSYTH	WINSTON SALEM TRANSIT AUTHORITY		THE INNOVATIVE COORDINATED ACCESS AND MOBILITY (ICAM) GRANT WILL BE USED TO IMPROVE PARATRANSIT TRACKING AND ACCESSIBILITY THROUGH GPS AND NOTIFICATION SERVICES, AS WELL AS PROVIDE MOBILE TICKETING OPTIONS FOR WINSTON SALEM TRANSIT AUTHORITY'S (WSTA) FIXED ROUTE BUS SERVICES.	Put	rtation Locally Selected	9	Winston-Salem Urban Area MPO	TL-0025	Public Transit	5307, L							2023	\$400,000	\$400,000	
FORSYTH	WINSTON-SALEM TRANSIT AUTHORITY	WSTA	WSTA BUS REPLACEMENTS.	Pub Transpo (Trar	rtation Locally Selected	9	Winston-Salem Urban Area MPO	TL-0054	Division 9	BGDA, L					2024	\$3,699,000)		\$3,699,000	
STATEWIDE	STATEWIDE	FTA	HUMAN TRAFFICKING AWARENESS AND PUBLIC SAFETY INITIATIVE DISCRETIONARY GRANT AWARDED BY FTA. GRANT WILL ALLOW FOR STATEWIDE TRAINING AND IMPLEMENTATION OF A TRAINING PROGRAM FOR TRANSIT EMPLOYEES ACROSS THE STATE ON HOW TO RECOGNIZE AND RESPOND TO THE SIGNS OF HUMAN TRAFFICKING. THE DEPARTMENT ALSO WILL DEVELOP HUMAN TRAFFICKING AWARENESS EDUCATIONAL MATERIALS TO BE POSTED ON TRANSIT VEHICLES AND STATIONS.	Put Transpo (Trai	rtation Miscellaneous/Othe	r 99	STATEWIDE PROJECT	TO-0003	Public Transit	5307, 5312							2021	\$150,000	\$150,000	
STATEWIDE	STATEWIDE	FTA	SYSTEM SAFETY OVERSIGHT GRANT FOR NCDOT RAIL DIVISION.	Pub Transpo (Tran	rtation Miscellaneous/Othe	r 99	STATEWIDE PROJECT	TO-0004	Public Transit	s, sso							2021	\$3,280,000	\$3,280,000	ADD PROJECT TO TO-0004 TO STIP FOR FFY 2021. NEW PROJECT DEVELOPED FOR FEDERAL FUNDING AWARD FOR SYSTEM SAFETY OVERSIGHT FOR THE NCDOT RAIL DIVISION. PROJECT ADDED AT THE REQUEST OF IMD.
RANDOLPH, DAVIDSON, GUILFORD	HIGH POINT TRANSIT SYSTEM / HI- TRAN	HIGH POINT TRANSIT SYSTEM / HI-TRAN		(Trai	rtation Miscellaneous/Othe sit)	7, 8, 9	High Point Urban Area MPO	TO-4790	Public Transit	5307, L, SMAP							2020	\$11,516,000	\$11,516,000	FUNDS AUTHORIZED IN PROGRESS
FORSYTH	WINSTON SALEM TRANSIT	WINSTON SALEM TRANSIT	OPERATING ASSISTANCE	Pub Transpo (Tran	rtation Miscellaneous/Othe	r 9	Winston-Salem Urban Area MPO	TO-5126	Public Transit	5307, L, SMAP							2020	\$5,802,000	\$5,802,000	FUNDS AUTHORIZED IN PROGRESS

			BASIC PROJECT INFORMATION											CAL YEAR PROJECT PH						
COUNTY(S)	ROUTE/CITY	RESPONSIBLE AGENCY	DESCRIPTION	LENGTH (MILES) MODE	FUNDING PROGRAM	DIVISION(S)	MPOs/RPOs	PROJECT ID	STI CATEGORY FUNDED	FUNDING SOURCE (SEE FUNDING SOURCES TAB FOR MORE INFO)	RIGHT-OF-WAY PROJECTED SCHEDULE	TOTAL REMAINING FUNDS NEEDED FOR RIGHT-OF-WAY	UTILITIES PROJECTED SCHEDULE	TOTAL REMAINING FUNDS NEEDED FOR UTILITIES	CONSTRUCTION PROJECTED SCHEDULE	TOTAL REMAINING FUNDS NEEDED FOR CONSTRUCTION	PROJECTED SCHEDULE FOR OTHER ACTIVITIES	TOTAL REMAINING FUNDS FOR OTHER ACTIVITIES	TOTAL REMAINING FUNDS NEEDED	COMMENT
ROWAN	CITY OF SALISBURY	CITY OF SALISBURY	OPERATING	Public Transportation (Transit)	Miscellaneous/Other	9	Cabarrus-Rowan MPO	TO-5135	Public Transit	5307, L, SMAP							2020	\$3,560,000	\$3,560,000	FUNDS AUTHORIZED IN PROGRESS
ROWAN	CITY OF SALISBURY	CITY OF SALISBURY	OPERATING - FREE FARE	Public Transportation (Transit)	Miscellaneous/Other	9	Cabarrus-Rowan MPO	TO-5139	Public Transit	CMAQ, L							2020	\$336,000	\$336,000	FUNDS AUTHORIZED IN PROGRESS
ROWAN	CITY OF SALISBURY	CITY OF SALISBURY	OPERATING ASSISTANCE	Public Transportation (Transit)	Miscellaneous/Other	9	Cabarrus-Rowan MPO	TO-5201	Public Transit	CMAQ, SMAP							2020	\$904,000	\$904,000	FUNDS AUTHORIZED IN PROGRESS
DAVIDSON	DAVIDSON COUNTY	DAVIDSON COUNTY	OPERATING FUNIDING FOR DAVIDSON COUNTY TRANSPORATION FOR SERVICE IN THE HIGH POINT URBAN AREA - THROUGH NCDOT	Public Transportation (Transit)	Miscellaneous/Other	9	High Point Urban Area MPO	TO-5215	Public Transit	5307, L							2020	\$360,000	\$360,000	FUNDS AUTHORIZED IN PROGRESS
TATEWIDE	STATEWIDE	FTA	5311 OPERATING FUNDS FOR FTA GRANTS	Public Transportation (Transit)	Miscellaneous/Other	99	STATEWIDE PROJECT	TO-6135	Public Transit	5311							2021	\$947,000		MODIFYING THE FEDERAL FUNDS RECEIVED FROM FTA ADMINISTERED BY PTD BASED C SFY21 GRANTS
STATEWIDE	STATEWIDE	FTA	URBANIZED FORMULA PROGRAM FUNDS MANAGED BY NCDOT FOR ORANGE, ALAMANCE, DAVIDSON, GUILFORD, CABARRUS, IREDELL, HOKE, CUMBERLAND, HARNETT, UNION, MECKLENBURG TRANSPORTATION SYSTEMS - OPERATING	Public Transportation (Transit)	Miscellaneous/Other	99	Burlington-Graham MPO, Charlotte Regional TPO, Fayetteville Area MPO, High Point Urban Area MPO, Winston-Salem Urban Area MPO	TO-6142	Public Transit	5307, L							2020	\$11,230,000	\$11,230,000	
ORSYTH	PIEDMONT AUTHORITY FOR REGIONAL TRANS.	PIEDMONT AUTHORITY FOR REGIONAL TRANS.	OPERATING ASSISTANCE	Public Transportation (Transit)	Miscellaneous/Other	9	Winston-Salem Urban Area MPO	TO-6150	Public Transit	5307, L							2022	\$5,610,000	\$5,610,000	
TATEWIDE	STATEWIDE	FTA	5311 OPERATING AND 5311 OPERATING F	Public Transportation (Transit)	Miscellaneous/Other	99	STATEWIDE PROJECT	TO-6155	Public Transit	5311, L							2020	\$154,320,000	\$154,320,000	
DAVIDSON	DAVIDSON COUNTY	DAVIDSON COUNTY	OPERATING ASSISTANCE	Public Transportation (Transit)	Miscellaneous/Other	9	High Point Urban Area MPO, Winston-Salem Urban Area MPO	TO-6165	Public Transit	5307, L							2020	\$326,688,000	\$326,688,000	
CABARRUS, ROWAN	RIDER TRANSIT / CONCORD	RIDER TRANSIT / CONCORD	ROUTINE CAPITAL - ADA SERVICES	Public Transportation (Transit)	Operations and Maintenance	9, 10	Cabarrus-Rowan MPO	TG-5103B	Public Transit	5307, L							2020	\$1,563,000	\$1,563,000	FUNDS AUTHORIZED IN PROGRESS
CABARRUS, ROWAN	RIDER TRANSIT / CONCORD	RIDER TRANSIT / CONCORD	PREVENTIVE MAINTENANCE	Public Transportation (Transit)	Operations and Maintenance	9, 10	Cabarrus-Rowan MPO	TG-5103C	Public Transit	5307, L							2020	\$6,750,000	\$6,750,000	FUNDS AUTHORIZED IN PROGRESS
ORSYTH	WINSTON SALEM TRANSIT	WINSTON SALEM TRANSIT	OPERATING ASSISTANCE	Public Transportation (Transit)	Operations and Maintenance	9	Winston-Salem Urban Area MPO	TG-5126	Public Transit	5307, L							2020	\$18,210,000	\$18,210,000	
ORSYTH, GUILFORD, WATAUGA, WILKES, 'ADKIN	COACH AMERICA	COACH AMERICA	INTERCITY BUS - GREENSBORO TO BOONE	Public Transportation (Transit)	Operations and Maintenance	7, 9, 11		TI-6103	Public Transit	5311, L, S							2020	\$3,520,000	\$3,520,000	FUNDS AUTHORIZED IN PROGRESS
TATEWIDE	STATEWIDE	FTA	5311(F) INTERCITY BUS FUNDS FOR FTA GANTS	Public Transportation (Transit)	Operations and Maintenance	99	STATEWIDE PROJECT	TI-6109	Public Transit	5311							2021	\$2,698,000	\$2,698,000	MODIFYING THE FEDERAL FUNDS RECEIVED FROM FTA ADMINISTERED BY PTD BASED O SFY21 GRANTS
TATEWIDE	STATEWIDE	FTA	5311 STATE ADMINISTRATION AND 5311 STATE ADMINISTRATION	Public Transportation (Transit)	Operations and Maintenance	99	STATEWIDE PROJECT	TK-4900Z	Public Transit	5311							2021	\$3,080,000	\$3,080,000	MODIFYING THE FEDERAL FUNDS RECEIVED FROM FTA ADMINISTERED BY PTD BASED C SFY21 GRANTS
TATEWIDE	STATEWIDE	FTA	STATE ADMINISTRATION OF APPALACHIAN DEVELOPMENT TRANSPORTATION ASSISTANCE PROGRAM	Public Transportation (Transit)	Operations and Maintenance	99	STATEWIDE PROJECT	TK-4902	Public Transit	ADTAP							2021	\$235,000	\$235,000	MODIFYING THE FEDERAL FUNDS RECEIVED FROM FTA ADMINISTERED BY PTD BASED C SFY21 GRANTS
DAVIDSON	DAVIDSON COUNTY	DAVIDSON COUNTY	ADMINISTRATION	Public Transportation (Transit)	Operations and Maintenance	9	Piedmont Triad RPO	TK-6125	Public Transit	5311, L, S							2020	\$836,000	\$836,000	FUNDS AUTHORIZED IN PROGRESS
ROWAN	ROWAN COUNTY	ROWAN COUNTY	ADMINISTRATION	Public Transportation (Transit)	Operations and Maintenance	9	Cabarrus-Rowan MPO	TK-6160	Public Transit	5311, L, S							2020	\$728,000	\$728,000	FUNDS AUTHORIZED IN PROGRESS
	YADKIN VALLEY ECONOMIC DEVELOPMENT DISTRICT	YADKIN VALLEY ECONOMIC DEVELOPMENT DISTRICT	ADMINISTRATION	Public Transportation (Transit)	Operations and Maintenance	9, 11	Northwest Piedmont RPO	TK-6174	Public Transit	5311, L, S							2020	\$1,704,000	\$1,704,000	FUNDS AUTHORIZED IN PROGRESS
TATEWIDE	STATEWIDE	FTA	5311 ADMINISTRATIVE	Public Transportation (Transit)	Operations and Maintenance	99	STATEWIDE PROJECT	TK-6181	Public Transit	5311							2021	\$15,025,000		MODIFYING THE FEDERAL FUNDS RECEIVED FROM FTA ADMINISTERED BY PTD BASED O SFY21 GRANTS
TATEWIDE	NCDOT	NCDOT	INTEGRATED MOBILITY DIVISION STATE ADMINISTRATION FUNDS TO SUPPORT THE IMD WITH PROVIDING SUBRECIPIENT MONITORING AND OVERSIGHT AND PROVIDE TECHNICAL ASSISTANCE IN THE DEVELOPMENT OF PROJECTS AND PLANS FOR SMALL URBAN AND RURAL AREAS(5311 ADMIN/OPERATING/CAPITAL AND 5311(F)	Public Transportation (Transit)	Operations and Maintenance	99	STATEWIDE PROJECT	TM-0002	Public Transit	5311							2023	\$3,950,000	\$3,950,000	
TATEWIDE	NCDOT	NCDOT	INTEGRATED MOBILITY DIVISION STATE ADMINISTRATION FUNDS TO SUPPORT THE IMD WITH PROVIDING SUBRECIPIENT MONITORING AND OVERSIGHT AND PROVIDE TECHNICAL ASSISTANCE IN THE DEVELOPMENT OF PROJECTS AND PLANS FOR SMALL URBAN AND RURAL AREAS(5311CAPITAL-ADTAP)	Public Transportation (Transit)	Operations and Maintenance	99	STATEWIDE PROJECT	TM-0004	Public Transit	5311							2023	\$150,000	\$150,000	
TATEWIDE	STATEWIDE	FTA	5307 OPERATING FUNDS	Public Transportation (Transit)	Operations and Maintenance	99	STATEWIDE PROJECT	TM-0010	Public Transit	5307							2021	\$142,000	\$142,000	NEW PROJECT DEVELOPED FOR FEDERAL FUNDING AWARD.
TATEWIDE	STATEWIDE	FTA	5307 OPERATING FUNDS	Public Transportation (Transit)	Operations and Maintenance	99	STATEWIDE PROJECT	TM-0012	Public Transit	5307							2021	\$129,000	\$129,000	NEW PROJECT DEVELOPED FOR FEDERAL FUNDING AWARD.
TATEWIDE	STATEWIDE	FTA	5307 OPERATING FUNDS	Public Transportation (Transit)	Operations and Maintenance	99	STATEWIDE PROJECT	TM-0014	Public Transit	5307							2021	\$75,000	\$75,000	NEW PROJECT DEVELOPED FOR FEDERAL FUNDING AWARD.

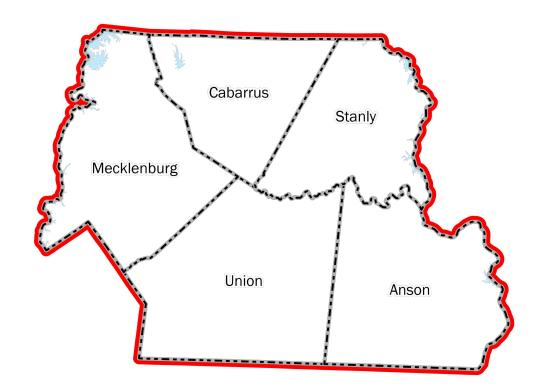
			BASIC PROJECT INFORMATION	N									FISC	AL YEAR PROJECT PH	ASE SCHEDULED TO	START				
COUNTY(S)	ROUTE/CITY	RESPONSIBLE AGENCY	DESCRIPTION	LENGTH MODE (MILES)	FUNDING PROGRAM	DIVISION(S)	MPOs/RPOs	PROJECT ID	STI CATEGORY FUNDED	FUNDING SOURCE (SEE FUNDING SOURCES TAB FOR MORE INFO)	PROJECTED	OTAL REMAINING FUNDS NEEDED FOR RIGHT-OF-WAY	UTILITIES PROJECTED SCHEDULE	TOTAL REMAINING FUNDS NEEDED FOR UTILITIES	CONSTRUCTION PROJECTED SCHEDULE	TOTAL REMAINING FUNDS NEEDED FOR CONSTRUCTION	PROJECTED SCHEDULE FOR OTHER ACTIVITIES	TOTAL REMAINING FUNDS FOR OTHER ACTIVITIES	TOTAL REMAINING FUNDS NEEDED	COMMENT
STATEWIDE	STATEWIDE	FTA	5307 OPERATING FUNDS	Public Transportation (Transit)	Operations and Maintenance	99	STATEWIDE PROJECT	TM-0015	Public Transit	5307							2021	\$145,000	\$145,000	NEW PROJECT DEVELOPED FOR FEDERAL FUNDING AWARD.
STATEWIDE	STATEWIDE	FTA	5307 OPERATING FUNDS	Public Transportation (Transit)	Operations and Maintenance	99	STATEWIDE PROJECT	TM-0020	Public Transit	5307, L							2021	\$2,191,000	\$2,191,000	NEW PROJECT DEVELOPED FOR FEDERAL FUNDING AWARD.
STATEWIDE	STATEWIDE	FTA	5307 OPERATING FUNDS	Public Transportation (Transit)	Operations and Maintenance	99	STATEWIDE PROJECT	TM-0022	Public Transit	5307							2021	\$18,000	\$18,000	NEW PROJECT DEVELOPED FOR FEDERAL FUNDING AWARD.
STATEWIDE	NCDOT	NCDOT	INTEGRATED MOBILITY DIVISION STATE ADMINISTRATIO FUNDS TO SUPPORT THE IMD WITH PROVIDING SUBRECIPIENT MONITORING AND OVERSIGHT AND PROVIDE TECHNICAL ASSISTANCE IN THE DEVELOPMENT OF PROJECTS AND PLANS FOR SMALL URBAN AND RURA AREAS(5310 ADMIN/OPERATING/CAPITAL PURCHASE SERVICE)	Public T Transportation	Operations and Maintenance	99	STATEWIDE PROJECT	TM-0023	Public Transit	5310							2023	\$1,022,000	\$1,022,000	
STATEWIDE	STATEWIDE	FTA	AIM GRANT OPPORTUNITY FROM THE FTA. DISCRETIONARY GRANT AWARDED BY FTA. THIS WILL ALLOW THE CITY TO EXPAND SERVICE AND HOURS.	Public Transportation (Transit)	Operations and Maintenance	99	STATEWIDE PROJECT	TM-0024	Public Transit	5312, L							2021	\$313,000	\$313,000	
STATEWIDE	NCDOT	NCDOT	5310 OPERATING PROJECTS	Public Transportation (Transit)	Operations and Maintenance	99	STATEWIDE PROJECT	TM-0025	Public Transit	5310, L							2022	\$4,212,000	\$4,212,000	
STATEWIDE	NCDOT	NCDOT	5311 ADMINISTRATIVE FUNDS FOR FTA GRANTS	Public Transportation (Transit)	Operations and Maintenance	99	STATEWIDE PROJECT	TM-0027	Public Transit	5311, L, S							2022	\$45,430,000	\$45,430,000	
STATEWIDE	NCDOT	NCDOT	5311 OPERATING FUNDS FOR FTA GRANTS	Public Transportation (Transit)	Operations and Maintenance	99	STATEWIDE PROJECT	TM-0028	Public Transit	5311, L, S							2022	\$4,348,000	\$4,348,000	
STATEWIDE	NCDOT	NCDOT	5311 STATE ADMINISTRATIVE FUNDS FOR FTA GRANTS	Public Transportation (Transit)	Operations and Maintenance	99	STATEWIDE PROJECT	TM-0029	Public Transit	5311							2022	\$3,361,000	\$3,361,000	
STATEWIDE	NCDOT	NCDOT	5311 ADTAP STATE ADMINISTRATIVE FUNDS	Public Transportation (Transit)	Operations and Maintenance	99	STATEWIDE PROJECT	TM-0030	Public Transit	ADTAP							2022	\$177,000	\$177,000	
STATEWIDE	NCDOT	NCDOT	RTAP STATEWIDE FUNDS FOR FTA GRANTS	Public Transportation (Transit)	Operations and Maintenance	99	STATEWIDE PROJECT	TM-0031	Public Transit	RTAP							2022	\$1,628,000	\$1,628,000	
STATEWIDE	NCDOT	NCDOT	5311(F) INTERCITY BUS FUNDS FOR FTA GRANTS	Public Transportation (Transit)	Operations and Maintenance	99	STATEWIDE PROJECT	TM-0032	Public Transit	5311, S							2022	\$29,441,000	\$29,441,000	
STATEWIDE	NCDOT	NCDOT	5311(F) INTERCITY BUS - STATE ADMIN	Public Transportation (Transit)	Operations and Maintenance	99	STATEWIDE PROJECT	TM-0033	Public Transit	5311							2022	\$494,000	\$494,000	
STATEWIDE	STATEWIDE	FTA	5310 STATE ADMINISTRATIVE FUNDS.	Public Transportation (Transit)	Operations and Maintenance	99	STATEWIDE PROJECT	TM-0036	Public Transit	5310							2022	\$567,000	\$567,000	
STATEWIDE	NCDOT	NCDOT	IMD STATE ADMINISTRATION - AMERICAN RESCUE PLAN AND CORONAVIRUS RESPONSE AND RELIEF SUPPLEMENTAL APPROPRIATION ACT FUNDS TO SUPPORT THE INTEGRATED MOBILITY DIVISION WITH PROVIDING SUBRECIPIENT MONITORING AND OVERSIGHAND PROVIDE TECHNICAL ASSISTANCE IN THE DEVELOPMENT OF PROJECTS AND PLANS FOR SMALL URBAN AND RURAL AREAS. (ARP/CRRSAA 5301 OPERATING)	Public	Operations and Maintenance	99	STATEWIDE PROJECT	TM-0038	Public Transit	FEDT, S							2023	\$1,501,000	\$1,501,000	
DAVIDSON	DAVIDSON COUNTY TRANSPORTATION SYSTEM		OPERATE OUR DEVIATED FIXED ROUTES BASED IN THOMASVILLE, NC ALONG WITH DEMAND RESPONSE TRIPS.	Public Transportation (Transit)	Operations and Maintenance	9	High Point Urban Area MPO	TM-0048	Public Transit	5317, L							2024	\$3,300,000	\$3,300,000	
STATEWIDE	SUB REGIONAL	FTA	STATE ADMINISTRATION - JOB ACCESS NON-URBAN	Public Transportation (Transit)	Operations and Maintenance	99	STATEWIDE PROJECT	TM-5301	Public Transit	5316							2020	\$500,000	\$500,000	FUNDS AUTHORIZED IN PROGRESS
FORSYTH	WINSTON SALEM TRANSIT	WINSTON SALEM TRANSIT	FTA SECTION 5307 WINSTON-SALEM URBANIZED AREA SET ASIDE FOR JOB ACCESS REVERSE COMMUTE (JARC) PROJECTS	Transportation (Transit)	Operations and Maintenance	9	Winston-Salem Urban Area MPO	TM-5309	Public Transit	5316, L							2020	\$660,000	\$660,000	
STATEWIDE	SUB REGIONAL	FTA	STATE ADMINISTRATION - NEW FREEDOM - 5317	Public Transportation (Transit)	Operations and Maintenance	99	STATEWIDE PROJECT	TN-5112	Public Transit	5317							2020	\$350,000	\$350,000	FUNDS AUTHORIZED IN PROGRESS
STATEWIDE	STATEWIDE	FTA	5317 NEW FREEDOM	Public Transportation (Transit)	Operations and Maintenance	99	STATEWIDE PROJECT	TN-6125	Public Transit	FEP, L							2020	\$4,272,000	\$4,272,000	
FORSYTH	WINSTON SALEM TRANSIT	WINSTON SALEM TRANSIT	FTA SECTION 5310 WINSTON-SALEM ALLOCATION SET ASIDE FOR COMPET GRANT TO ELIGIBLE AGENCIES TO ASSIST IN MEETING THE TRANSPORTATION NEEDS OF LOW INCOME, DISABLED AND ELDERLY POPULATIONS	Public Transportation (Transit)	Operations and Maintenance	9	Winston-Salem Urban Area MPO	TQ-6702	Public Transit	5310, L							2020	\$2,635,000	\$2,635,000	
FORSYTH	WINSTON SALEM TRANSIT	WINSTON SALEM TRANSIT	FTA SECTION 5310 WINSTON-SALEM ALLOCATION SET ASIDE FOR COMPETE GRANT TO ELIGIBLE AGENCIES TO ASSIST IN MEETING THE NEEDS OF LOW INCOME, DISABLED, AND ELDERLY POPULATIONS	Public Transportation (Transit)	Operations and Maintenance	9	Winston-Salem Urban Area MPO	TQ-6782	Public Transit	5310, L							2020	\$3,607,000	\$3,607,000	
STATEWIDE	STATEWIDE	FTA	5310 OPERATING PROJECTS FOR RURAL AREAS	Public Transportation (Transit)	Operations and Maintenance	99	STATEWIDE PROJECT	TQ-6954	Public Transit	5310, L							2021	\$8,935,000		MODIFYING THE FEDERAL FUNDS RECEIVED FROM FTA ADMINISTERED BY PTD BASED ON SFY21 GRANTS
STATEWIDE	STATEWIDE	FTA	STATEWIDE RTAP	Public Transportation (Transit)	Operations and Maintenance	99	STATEWIDE PROJECT	TS-4900Z	Public Transit	RTAP							2021	\$480,000		MODIFYING THE FEDERAL FUNDS RECEIVED FROM FTA ADMINISTERED BY PTD BASED ON SFY21 GRANTS


			BASIC PROJECT INFORMATION										FISC	CAL YEAR PROJECT PHA	ASE SCHEDULED TO S	TART				
COUNTY(S)	ROUTE/CITY	RESPONSIBLE AGENCY	DESCRIPTION	LENGTH MODE (MILES)	FUNDING PROGRAM	DIVISION(S)	MPOs/RPOs	PROJECT ID	STI CATEGORY FUNDED	FUNDING SOURCE (SEE FUNDING SOURCES TAB FOR MORE INFO)	RIGHT-OF-WAY PROJECTED SCHEDULE	TOTAL REMAINING FUNDS NEEDED FOR RIGHT-OF-WAY	UTILITIES PROJECTED SCHEDULE	TOTAL REMAINING FUNDS NEEDED FOR UTILITIES	CONSTRUCTION PROJECTED SCHEDULE	TOTAL REMAINING FUNDS NEEDED FOR CONSTRUCTION	PROJECTED SCHEDULE FOR OTHER ACTIVITIES	TOTAL REMAINING FUNDS FOR OTHER ACTIVITIES	TOTAL REMAINING FUNDS NEEDED	COMMENT
STATEWIDE	STATEWIDE	FTA	5329 STATE SAFETY AND OVERSIGHT	Public Transportation (Transit)	Operations and Maintenance	99	STATEWIDE PROJECT	TS-7001	Public Transit	FED, L, S							2020	\$4,676,000	\$4,676,000	
STATEWIDE	NCDOT	NCDOT	NCDOT-IMD SECTION 5304 PROGRAM FUNDS TO SUPPORT THE INTEGRATED MOBILITY DIVISION URBAN TRANSIT TECHNICAL ASSISTANCE ACTIVITIES.	Public Transportation (Transit)	Operations and Maintenance	99	STATEWIDE PROJECT	TU-0011	Public Transit	5303, L							2022	\$3,431,000	\$3,431,000	
STATEWIDE	SUB REGIONAL	FTA	5310 STATE ADMIN	Public Transportation (Transit)	Operations and Maintenance	99	STATEWIDE PROJECT	TV-4903	Public Transit	5310							2021	\$450,000	\$450,000	FUNDS AUTHORIZED IN PROGRESS
ROWAN	CITY OF SALISBURY	CITY OF SALISBURY	PLANNING ASSISTANCE - 5303	Public Transportation (Transit)	Planning	9	Cabarrus-Rowan MPO	TP-5150	Public Transit	5303, L, S							2020	\$170,000	\$170,000	FUNDS AUTHORIZED IN PROGRESS
STATEWIDE	STATEWIDE	FTA	5304 PLANNING	Public Transportation (Transit)	Planning	99	STATEWIDE PROJECT	TP-5154	Public Transit	5303, L							2020	\$5,136,000	\$5,136,000	
STATEWIDE	NCDOT	NCDOT	H.O.P.E GRANT OPPORTUNITY FROM THE FTA. DISCRETIONARY GRANT AWARDED BY FTA. PLANNING AND DESIGN IN PREPARATION FOR ELECTRIC VEHICLE DEPLOYMENT.	Public Transportation (Transit)	Planning	99	STATEWIDE PROJECT	TU-0003	Public Transit	5303, 5312, S							2021	\$222,000	\$222,000	ADD PROJECT TU-0003 TO STIP FOR FFY 2021. NEW PROJECT DEVELOPED FOR FEDERAL FUNDING AWARD. PROJECT ADDEL AT THE REQUEST OF IMD.
STATEWIDE	NCDOT	NCDOT	5303 METROPOLITAN TRANSPORTATION PLANNING FUNDS FOR FTA GRANTS	Public Transportation (Transit)	Planning	99	STATEWIDE PROJECT	TU-0005	Public Transit	5303, L, S							2022	\$10,809,000	\$10,809,000	
STATEWIDE	NCDOT	NCDOT	NCSU (ITRE) WILL PROVIDE TECHNICAL ASSISTANCE TO THE INTEGRATED MOBILITY DIVISION AND SUBRECIPIENTS.	Public Transportation (Transit)	Planning	99	STATEWIDE PROJECT	TU-0008	Public Transit	5311, S							2022	\$588,000	\$588,000	
STATEWIDE	NCDOT	NCDOT	NCSU (ITRE) WILL USE THE FUNDS TO PROVIDE TRAINING/PROFESSIONAL DEVELOPMENT RELATED TO DELIVERY OF ADA TRAINING TO TRANSIT PROFESSIONALS	Public Transportation (Transit)	Planning	99	STATEWIDE PROJECT	TU-0009	Public Transit	RTAP							2022	\$765,000	\$765,000	
STATEWIDE	NCDOT	NCDOT	CAPE FEAR PUBLIC TRANSPORTATION AUTHORITY. PLANNING STUDY ON THE TRANSITION TO ZERO EMISSIONS LIGHT AND HEAVY DUTY PASSENGER VEHICLES. THE TRANSITION PLAN IS AREQUIREMENT BY FTA TO APPLY FOR GRANT FUNDS SUPPORTING ANY ZEV PROJECTS, INCLUDING VEHICLES AND ALL RELATED INFRASTRUCTURE.	Public Transportation (Transit)	Planning	99	STATEWIDE PROJECT	TU-0012	Public Transit	5303, L							2023	\$100,000	\$100,000	
STATEWIDE	NCDOT	NCDOT	NCSU (ITRE) WILL PROVIDE TECHNICAL ASSISTANCE TO THE INTEGRATED MOBILITY DIVISION AND SUBRECIPIENTS.	Public Transportation (Transit)	Planning	99	STATEWIDE PROJECT	TU-0014	Public Transit	5311, L							2023	\$634,000	\$634,000	
STATEWIDE	NCDOT	NCDOT	NCSU (ITRE) WILL USE THE FUNDS TO PROVIDE TRAINING/PROFESSIONAL DEVELOPMENT RELATED TO THE DELIVERY OF ADA TRAINING TO TRANSIT PROFESSIONALS.	Public Transportation (Transit)	Planning	99	STATEWIDE PROJECT	TU-0015	Public Transit	RTAP							2023	\$73,000	\$73,000	
DAVIDSON	VARIOUS	LEXINGTON	TRANSIT OPERATIONS SUPPORT FOR CITY OF LEXINGTON CIRCULATOR ROUTE AND THOMASVILLE / LEXINGTON CONNECTOR ROUTE.	Public Transportation (Transit)	Pre-STI (Historic)	9	High Point Urban Area MPO	C-5559	Exempt											IMPLEMENTATION BY DAVIDSON COUNTY - IN PROGRESS
STATEWIDE	STATEWIDE	FTA	FY21 5307 SBUS CAPITAL	Public Transportation (Transit)	Routine Capital and Preventive Maintenance	99	STATEWIDE PROJECT	TG-0002	Public Transit	5307							2021	\$21,000	\$21,000	NEW PROJECT DEVELOPED FOR FEDERAL FUNDING AWARD.
STATEWIDE	STATEWIDE	FTA	FY21 5307 SBUS CAPITAL	Public Transportation (Transit)	Routine Capital and Preventive Maintenance	99	STATEWIDE PROJECT	TG-0004	Public Transit	5307							2021	\$168,000	\$168,000	NEW PROJECT DEVELOPED FOR FEDERAL FUNDING AWARD.
STATEWIDE	STATEWIDE	FTA	FY21 5307 SBUS CAPITAL	Public Transportation (Transit)	Routine Capital and Preventive Maintenance	99	STATEWIDE PROJECT	TG-0005	Public Transit	5307							2021	\$168,000	\$168,000	NEW PROJECT DEVELOPED FOR FEDERAL FUNDING AWARD.
STATEWIDE	STATEWIDE	FTA	FY21 5307 SBUS CAPITAL	Public Transportation (Transit)	Routine Capital and Preventive Maintenance	99	STATEWIDE PROJECT	TG-0006	Public Transit	5307, L							2021	\$381,000	\$381,000	NEW PROJECT DEVELOPED FOR FEDERAL FUNDING AWARD.
DAVIDSON	DAVIDSON COUNTY TRANSPORTATION SYSTEM		ROUTINE CAPITAL/PREVENTATIVE MAINTENANCE FOR OPERATIONS IN THOMASVILLE, NC.	Public Transportation (Transit)	Routine Capital and Preventive Maintenance	9	High Point Urban Area MPO	TG-0021	Public Transit	5317, L							2024	\$360,000	\$360,000	
GUILFORD, DAVIDSON, RANDOLPH	SYSTEM / HI-TRAN HIGH POINT TRANSIT	SYSTEM / HI-TRAN HIGH POINT TRANSIT			Routine Capital and Preventive Maintenance	7, 8, 9	High Point Urban Area MPO	TG-4814	Public Transit	5307, L							2020	\$916,000	\$916,000	FUNDS AUTHORIZED IN PROGRESS
CABARRUS, ROWAN	RIDER TRANSIT / CONCORD	RIDER TRANSIT / CONCORD	ROUTINE CAPITAL - BUS STOP SHELTERS, BENCHES, SHOP EQUIPMENT, SPARE PARTS, ENGINES, FAREBOX, SERVICE VEHICLES, ETC		Routine Capital and Preventive Maintenance	9, 10	Cabarrus-Rowan MPO	TG-5103A	Public Transit	5307, L							2020	\$2,500,000	\$2,500,000	FUNDS AUTHORIZED IN PROGRESS
ROWAN	CITY OF SALISBURY	CITY OF SALISBURY	PREVENTIVE MAINTENANCE - BUS, FACILITIES	Public Transportation (Transit)	Routine Capital and Preventive Maintenance	9	Cabarrus-Rowan MPO	TG-5232	Public Transit	5307, L							2020	\$3,336,000	\$3,336,000	FUNDS AUTHORIZED IN PROGRESS
ROWAN	CITY OF SALISBURY	CITY OF SALISBURY	BUS STOP SHELTERS, BENCHES, SHOP EQUIPMENT, SPARE PARTS, ENGINES, FAREBOX, SERVICE VEHICLES, ETC.	Public Transportation (Transit)	Routine Capital and Preventive Maintenance	9	Cabarrus-Rowan MPO	TG-5233	Public Transit	5307, L							2020	\$1,120,000	\$1,120,000	FUNDS AUTHORIZED IN PROGRESS
FORSYTH	WINSTON SALEM TRANSIT	WINSTON SALEM TRANSIT	PREVENTIVE MAINTENANCE	Public Transportation (Transit)	Routine Capital and Preventive Maintenance	9	Winston-Salem Urban Area MPO	TG-5241	Public Transit	5307, L							2020	\$23,610,000	\$23,610,000	FUNDS AUTHORIZED IN PROGRESS
ROWAN	CITY OF SALISBURY	CITY OF SALISBURY	ROUTINE CAPITAL - ADA SERVICES	Public Transportation (Transit)	Routine Capital and Preventive Maintenance	9	Cabarrus-Rowan MPO	TG-5260	Public Transit	5307, L							2020	\$704,000	\$704,000	FUNDS AUTHORIZED IN PROGRESS
ROWAN	CITY OF SALISBURY	CITY OF SALISBURY	AVL SYSTEM	Public Transportation (Transit)	Routine Capital and Preventive Maintenance	9	Cabarrus-Rowan MPO	TG-6179	Public Transit	5339, L							2020	\$1,400,000	\$1,400,000	FUNDS AUTHORIZED IN PROGRESS

			BASIC PROJECT INFORMATION	V									FISC	AL YEAR PROJECT PH	ASE SCHEDULED TO S	TART				
COUNTY(S)	ROUTE/CITY	RESPONSIBLE AGENCY	DESCRIPTION	LENGTH MODE	FUNDING PROGRAM	DIVISION(S)	MPOs/RPOs	PROJECT ID	STI CATEGORY FUNDED	FUNDING SOURCE (SEE FUNDING SOURCES TAB FOR MORE INFO)	RIGHT-OF-WAY PROJECTED SCHEDULE	TOTAL REMAINING FUNDS NEEDED FOR RIGHT-OF-WAY	UTILITIES PROJECTED SCHEDULE	TOTAL REMAINING FUNDS NEEDED FOR UTILITIES	CONSTRUCTION PROJECTED SCHEDULE	TOTAL REMAINING FUNDS NEEDED FOR CONSTRUCTION	PROJECTED SCHEDULE FOR OTHER ACTIVITIES	TOTAL REMAINING FUNDS FOR OTHER ACTIVITIES	TOTAL REMAINING FUNDS NEEDED	COMMENT
MECKLENBURG, ALAMANCE, CABARRUS, CUMBERLAND, DAVIDSON, GUILFORD, HARNETT, HOKE, IREDELL, ORANGE, UNION	STATEWIDE	NCDOT	URBANIZED FORMULA PROGRAM FUNDS MANAGED BY NCDOT FOR ORANGE, ALAMANCE, DAVIDSON, GUILFORD, CABARRUS IREDELL, HOKE, CUMBERLAND, HARNETT, UNION, MECKLENBURG TRANSPORTATION SYSTEMS – CAPITAL PROGRAM	, Public Transports (Transi	tion Preventive Maintenance		Charlotte Regional TPO, Cabarrus- Rowan MPO, Burlington-Graham MPO, Fayetteville Area MPO, High Point Urban Area MPO, Winston- Salem Urban Area MPO	TG-6187	Public Transit	5307, L							2020	\$2,438,000	\$2,438,000	
FORSYTH	WINSTON SALEM TRANSIT	WINSTON SALEM TRANSIT		Public Transporta (Transi	tion Preventive Maintenance	e 9	Winston-Salem Urban Area MPO	TG-6731	Public Transit	CMAQ, L							2020	\$1,013,000	\$1,013,000	
FORSYTH	PIEDMONT AUTHORITY FOR REGIONAL TRANS.	PIEDMONT AUTHORITY FOR REGIONAL TRANS.	ROUTINE CAPITAL, PASSENGER SHELTERS, PASSENGER AMENITIES, SHOP EQUIPMENT, SPARE PARTS	Public Transporta (Transi	tion Preventive Maintenanc	e 9	Winston-Salem Urban Area MPO	TG-6783	Public Transit	5307, L							2022	\$1,111,000	\$1,111,000	
DAVIDSON	DAVIDSON COUNTY	DAVIDSON COUNTY	PREVENTIVE MAINTENANCE	Public Transporta (Transi	tion Routine Capital and	e 9	High Point Urban Area MPO, Winston-Salem Urban Area MPO	TG-6808B	Public Transit	5307, L					2020	\$408,360,000			\$408,360,000	
DAVIDSON	DAVIDSON COUNTY	DAVIDSON COUNTY	ROUTINE CAPITAL - PASSENGER SHELTERS, PASSENGER AMENITIESA, SHOP EQUIPMENT, SPARE PARTS, CAPITAL COST OF CONTRACTING, ETC.	Public Transporta (Transi	Routine Capital and	9 e	High Point Urban Area MPO, Winston-Salem Urban Area MPO	TG-6809	Public Transit	5307, L					2020	\$204,180,000			\$204,180,000	
FORSYTH, SURRY	PIEDMONT AUTHORITY FOR REGIONAL TRANSPORTATION (PA	PIEDMONT AUTHORITY FOR REGIONAL TRANSPORTATION (PA	PURCHASE EXPANSION FLEET VEHICLE TO EXPAND SERVICE ON PART SURRY EXPRESS #1	Public Transporta (Transi	tion STI (Prioritization)	9, 11	Northwest Piedmont RPO, Winston Salem Urban Area MPO	TA-6681	Region D, F	FEDT, L, T							2020	\$466,000	\$466,000	
	PIEDMONT AUTHORITY FOR REGIONAL TRANSPORTATION	PIEDMONT AUTHORITY FOR REGIONAL TRANSPORTATION	PURCHASE VEHICLES FOR VANPOOL FLEET EXPANSION.	Public Transporta (Transi	tion STI (Prioritization)	7, 8, 9	Winston-Salem Urban Area MPO, Greensboro Urban Area MPO, High Point Urban Area MPO	TA-6722	Division 7, 8, 9	L, T					2021	\$100,000			\$100,000	
GUILFORD, DAVIDSON, ROWAN, ALAMANCE, CABARRUS, ORANGE, WAKE, DURHAM, MECKLENBURG, RANDOLPH	PIEDMONT CORRIDOR	NCDOT	TRAIN 74 / 75 OPERATIONS BETWEEN CHARLOTTE AND RALEIGH, EQUIPMENT AND CAPITAL YARD MAINTENANCI FACILITY.	E Rail	Other	5, 7, 8, 9, 10	Cabarrus-Rowan MPO, High Point Urban Area MPO, Durham-Chapel Hill-Carrboro MPO, Burlington- Graham MPO, Greensboro Urban Area MPO, Capital Area MPO, Charlotte Regional TPO	P-2918	Exempt	CMAQ, S							2021	\$26,618,000	\$26,618,000	"S" FUNDING REFLECTS STATE RAIL FUNDS
GUILFORD, DAVIDSON, ROWAN, ALAMANCE, CABARRUS, ORANGE, WAKE, DURHAM, MECKLENBURG, RANDOLPH	PIEDMONT CORRIDOR	NCDOT	EQUIPMENT REBUILD - 2 F59PHI LOCOMOTIVES	Rail	Other	5, 7, 8, 9, 10	Cabarrus-Rowan MPO, High Point Urban Area MPO, Durham-Chapel Hill-Carrboro MPO, Burlington- Graham MPO, Greensboro Urban Area MPO, Capital Area MPO, Charlotte Regional TPO	P-2918A												IN PROGRESS
GUILFORD, DAVIDSON, ROWAN, ALAMANCE, CABARRUS, ORANGE, WAKE, DURHAM, MECKLENBURG, RANDOLPH	PIEDMONT CORRIDOR	NCDOT	PURCHASE 2 USED LOCOMOTIVES	Rail	Other	5, 7, 8, 9, 10	Cabarrus-Rowan MPO, High Point Urban Area MPO, Durham-Chapel Hill-Carrboro MPO, Burlington- Graham MPO, Greensboro Urban Area MPO, Capital Area MPO, Charlotte Regional TPO	P-2918B												COMPLETE
GUILFORD, DAVIDSON, ROWAN, ALAMANCE, CABARRUS, ORANGE, WAKE, DURHAM, MECKLENBURG, RANDOLPH	PIEDMONT CORRIDOR	NCDOT	EQUIPMENT REHABILITATION - 3 LOCOMOTIVES	Rail	Other	5, 7, 8, 9, 10	Cabarrus-Rowan MPO, High Point Urban Area MPO, Durham-Chapel Hill-Carrboro MPO, Burlington- Graham MPO, Greensboro Urban Area MPO, Capital Area MPO, Charlotte Regional TPO	P-2918C												IN PROGRESS
GUILFORD, DAVIDSON, ROWAN, ALAMANCE, CABARRUS, ORANGE, WAKE, DURHAM, MECKLENBURG, RANDOLPH	PIEDMONT CORRIDOR	NCDOT	EQUIPMENT REHABILITATION - 3 PASSENGER CARS	Rail	Other	5, 7, 8, 9, 10	Cabarrus-Rowan MPO, High Point Urban Area MPO, Durham-Chapel Hill-Carrboro MPO, Burlington- Graham MPO, Greensboro Urban Area MPO, Capital Area MPO, Charlotte Regional TPO	P-2918D												COMPLETE
GUILFORD, DAVIDSON, ROWAN, ALAMANCE, CABARRUS, ORANGE, WAKE, DURHAM, MECKLENBURG, RANDOLPH	PIEDMONT CORRIDOR	NCDOT	PASSENGER TRAIN SECURITY SYSTEM, CCTV DATA NETWORK AND GENERATORS	Rail	Other	5, 7, 8, 9, 10	Cabarrus-Rowan MPO, High Point Urban Area MPO, Durham-Chapel Hill-Carrboro MPO, Burlington- Graham MPO, Grensboro Urban Area MPO, Capital Area MPO, Charlotte Regional TPO	P-2918E												IN PROGRESS

			BASIC PROJECT INFORMATION											FIS	CAL YEAR PROJECT PH	ASE SCHEDULED TO S	START				
COUNTY(S)	ROUTE/CITY	RESPONSIBLE AGENCY		LENGTH (MILES)	MODE	FUNDING PROGRAM	DIVISION(S)	MPOs/RPOs	PROJECT ID	STI CATEGORY FUNDED	FUNDING SOURCE (SEE FUNDING SOURCES TAB FOR MORE INFO)	RIGHT-OF-WAY PROJECTED SCHEDULE	TOTAL REMAINING FUNDS NEEDED FOR RIGHT-OF-WAY	UTILITIES PROJECTED SCHEDULE	TOTAL REMAINING FUNDS NEEDED FOR UTILITIES	CONSTRUCTION PROJECTED SCHEDULE	TOTAL REMAINING FUNDS NEEDED FOR CONSTRUCTION	PROJECTED SCHEDULE FOR OTHER ACTIVITIES	TOTAL REMAINING FUNDS FOR OTHER ACTIVITIES	TOTAL REMAINING FUNDS NEEDED	COMMENT
GUILFORD, DAVIDSON, ROWAN, ALAMANCE, CABARRUS, ORANGE, WAKE, DURHAM, MECKLENBURG, RANDOLPH	PIEDMONT CORRIDOR	NCDOT	PURCHASE 4 USED PASSENGER CARS AND REHABILITATE 7 PASSENGER CARS		Rail	Other	5, 7, 8, 9, 10	Cabarrus-Rowan MPO, High Point Urban Area MPO, Durham-Chapel Hill-Carrboro MPO, Burlington- Graham MPO, Greensboro Urban Area MPO, Capital Area MPO, Charlotte Regional TPO	P-2918G												IN PROGRESS
GUILFORD, DAVIDSON, ROWAN, ALAMANCE, CABARRUS, ORANGE, WAKE, DURHAM, MECKLENBURG, RANDOLPH	PIEDMONT CORRIDOR	NCDOT	EQUIP 9 STATIONS AND PLATFORMS WITH ADA/FRA PIDS		Rail	Other	5, 7, 8, 9, 10	Cabarrus-Rowan MPO, High Point Urban Area MPO, Durham-Chapel Hill-Carrboro MPO, Burlington- Graham MPO, Greensboro Urban Area MPO, Capital Area MPO, Charlotte Regional TPO	P-2918I												IN PROGRESS
	VARIOUS	NCDOT	STATEWIDE RAIL PRELIMINARY ENGINEERING		Rail	Other		STATEWIDE PROJECT	P-5602												IN PROGRESS
	VARIOUS VARIOUS	NCDOT NCDOT	STATEWIDE RAIL PRELIMINARY ENGINEERING STATEWIDE RAIL PRELIMINARY ENGINEERING	+	Rail Rail	Other Other	99 99	STATEWIDE PROJECT STATEWIDE PROJECT	P-5602DIV P-5602REG	Division 99 Region SW	T T		+		1		1	2020 2020	\$4,800,000 \$4,800,000	\$4,800,000 \$4,800,000	
					Rail	1				Statewide	<u> </u>	1	1		1		1				
	VARIOUS NCRR	NCDOT	STATEWIDE RAIL PRELIMINARY ENGINEERING LEXINGTON TRAIN STATION, CONSTRUCT TRACK IMPROVEMENTS AND MULTI-MODAL PASSENGER RAIL AND BUS STATION IN THE LEXINGTON DEPOT DISTRICT.		Rail	Other Other	99	STATEWIDE PROJECT High Point Urban Area MPO	P-5602SW P-5732	Mobility Exempt	DP, L, O					2024	\$15,700,000	2020	\$6,400,000	\$6,400,000 \$15,700,000	"DP" FUNDING REFLECTS FEDERAL RAILROAD ADMINISTRATION BUILD GRANT
STATEWIDE	VARIOUS	NCDOT	TRAFFIC SEPARATION STUDY IMPLEMENTATION AND		Rail	Rail-Highway Grade	99	STATEWIDE PROJECT	RC-2000	Statewide											PROGRAMMED FOR PLANNING ONLY.
DAVIDSON, DAVIE,	VARIOUS	NCDOT	CLOSURES PROGRAM ADMINISTRATION TRAFFIC SEPARATION STUDY IMPLEMENTATION AND CLOSURES IN DIVISION 9.		Rail	Crossing Closure Rail-Highway Grade Crossing Closure	9	Northwest Piedmont RPO, Winston Salem Urban Area MPO, High Point Urban Area MPO, Cabarrus-Rowan MPO	RC-2009	Mobility Division 9											PROGRAMMED FOR PRELIMINARY ENGINEERING ONLY. INDIVIDUAL PROJECTS AND FUNDING TO BE REQUESTED IN THE FUTURE AS NEEDED.
STATEWIDE	VARIOUS	NCDOT	TRAFFIC SEPARATION STUDY IMPLEMENTATION AND CLOSURES - UNPROGRAMMED BALANCE		Rail	Rail-Highway Grade Crossing Closure	99	STATEWIDE PROJECT	Y-5500	Division 99	RR	2021	\$1,500,000			2020	\$7,560,000			\$9,060,000	IN PROGRESS
ROWAN	HENDERSON GROVE CHURCH ROAD	NCDOT	CLOSE RAILROAD CROSSING #724 362M AND CONSTRUCT NEW LOCATION TO SR 2528 (JULIAN ROAD) IN SALISBURY.	0.65	Rail	Rail-Highway Grade Crossing Closure	9	Cabarrus-Rowan MPO	Y-5500IA	Division 9	RR					2024	\$4,900,000			\$4,900,000	
STATEWIDE	VARIOUS	NCDOT	HIGHWAY-RAIL GRADE CROSSING SAFETY		Rail	Rail-Highway Grade	99	STATEWIDE PROJECT	RX-2000	Statewide											PROGRAMMED FOR PLANNING ONLY.
DAVIDSON, DAVIE, FORSYTH, ROWAN, STOKES	VARIOUS	NCDOT	IMPROVEMENTS PROGRAM ADMINISTRATION. HIGHWAY-RAIL GRADE CROSSING SAFETY IMPROVEMENTS IN DIVISION 9.		Rail	Crossing Improvement Rail-Highway Grade Crossing Improvement	9	Northwest Piedmont RPO, Winston Salem Urban Area MPO, High Point Urban Area MPO, Cabarrus-Rowan	RX-2009	Mobility Division 9											
DAVIDSON	LS (FIRST STREET)	NCDOT	WSS CROSSING 849955C IN DENTON. CONSTRUCT SAFETY	,	Rail	Rail-Highway Grade	9	High Point Urban Area MPO	RX-2009A	Division 9	RR					2024	\$303,000			\$303,000	
FORSYTH	SR 2385 (WALKERTOWN-GUTHRIE ROAD)	NCDOT	IMPROVEMENTS. NORFOLK SOUTHERN CROSSING 722063Y IN WALKERTOWN. CONSTRUCT SAFETY IMPROVEMENTS.		Rail	Crossing Improvement Rail-Highway Grade Crossing Improvement	9	Winston-Salem Urban Area MPO	RX-2009B	Division 9	RR					2025	\$411,000			\$411,000	
FORSYTH :	SR 2381 (WILLSTON ROAD)	NCDOT	NORFOLK SOUTHERN CROSSING 470210K IN WALKERTOWN. CONSTRUCT SAFETY IMPROVEMENTS.		Rail	Rail-Highway Grade Crossing Improvement	9	Winston-Salem Urban Area MPO	RX-2009C	Division 9	RR					2026	\$601,000			\$601,000	
FORSYTH !	SR 1686 (SHATTALON DRIVE)	NCDOT	NORFOLK SOUTHERN CROSSING 722024H IN WINSTON- SALEM. CONSTRUCT SAFETY IMPROVEMENTS.		Rail	Rail-Highway Grade Crossing Improvement	9	Winston-Salem Urban Area MPO	RX-2009D	Division 9	RR					2027	\$492,000			\$492,000	
STATEWIDE	VARIOUS	NCDOT	PASSENGER RAIL CROSSING SAFETY IMPROVEMENT INVENTORY PROGRAM		Rail	Rail-Highway Grade Crossing Improvement	99	STATEWIDE PROJECT	RX-2100	Division 99	RR							2021	\$2,500,000	\$2,500,000	PROGRAMMED FOR PLANNING AND ENVIRONMENTAL STUDIES ONLY
DAVIDSON, DAVIE, FORSYTH, ROWAN, STOKES	VARIOUS	NCDOT	HIGHWAY-RAIL GRADE CROSSING SAFETY IMPROVEMENTS IN DIVISION 9.		Rail	Rail-Highway Grade Crossing Improvement	9	Northwest Piedmont RPO, Winston Salem Urban Area MPO, High Point Urban Area MPO, Cabarrus-Rowan MPO	RX-2409												PROGRAMMED FOR PRELIMINARY ENGINEERING ONLY. INDIVIDUAL PROJECTS AND FUNDING TO BE REQUESTED IN THE FUTURE AS NEEDED.
STATEWIDE	VARIOUS	NCDOT	RAILWAY-HIGHWAY CROSSINGS PROGRAM - UNPROGRAMMED BALANCE		Rail	Rail-Highway Grade	99	STATEWIDE PROJECT	RX-9999	Division 99	RR					2024	\$85,008,000			\$85,008,000	
STATEWIDE	VARIOUS	NCDOT	HIGHWAY-RAIL GRADE CROSSING SAFETY		Rail	Crossing Improvement Rail-Highway Grade	99	STATEWIDE PROJECT	Z-5400	Division 99											IN PROGRESS
			IMPROVEMENTS. HIGHWAY-RAIL GRADE CROSSING SAFETY	+ +		Crossing Improvement Rail-Highway Grade															
STATEWIDE	VARIOUS	NCDOT	IMPROVEMENTS.		Rail	Crossing Improvement	99	STATEWIDE PROJECT	Z-5700	Division 99											IN PROGRESS
STATEWIDE	VARIOUS	NCDOT	HIGHWAY-RAIL GRADE CROSSING SAFETY IMPROVEMENTS.		Rail	Rail-Highway Grade Crossing Improvement	99	STATEWIDE PROJECT	Z-5800	Division 99	RR	2021	\$500,000			2020	\$3,280,000			\$3,780,000	
STATEWIDE	VARIOUS	NCDOT	HIGHWAY-RAIL GRADE CROSSING SAFETY IMPROVEMENTS - UNPROGRAMMED BALANCE.		Rail	Rail-Highway Grade	99	STATEWIDE PROJECT	Z-9999	Division 99	RR	2023	\$500,000			2023	\$3,000,000			\$3,500,000	
GUILFORD, DAVIDSON, ROWAN, ALAMANCE, CABARRUS, ORANGE, WAKE, DURHAM, MECKLENBURG, RANDOLPH	PIEDMONT CORRIDOR	NCDOT	PURCHASE AND REFURBISH RAIL CARS FOR PIEDMONT SERVICE EXPANSION.		Rail	Crossing Improvement STI (Prioritization)	5, 7, 8, 9, 10	Cabarrus-Rowan MPO, High Point Urban Area MPO, Durham-Chapel Hill-Carrboro MPO, Burlington- Graham MPO, Greensboro Urban Area MPO, Capital Area MPO, Charlotte Regional TPO	P-5719												"DP" FUNDING REFLECTS FEDERAL-STATE PARTNERSHIP FOR STATE OF GOOD REPAIR GRANT
DAVIDSON, ALAMANCE, CABARRUS, DURHAM, GUILFORD, MECKLENBURG, ORANGE, ROWAN, WAKE	PIEDMONT CORRIDOR	NCDOT	NEW TRAINS AND MAINTENANCE FACILITY.		Rail	STI (Prioritization)	5, 7, 9, 10	Capital Area MPO, High Point Urban Area MPO, Burlington- Graham MPO, Cabarrus-Rowan MPO, Charlotte Regional TPO, Durham-Chapel Hill-Carrboro MPO, Greensboro Urban Area MPO	P-5719C	Region C, D, E	DP, T					2026	\$212,528,000			\$212,528,000	

			BASIC PROJECT INFORMATION											FISC	AL YEAR PROJECT PH	ASE SCHEDULED TO S	START				
COUNTY(S)	ROUTE/CITY	RESPONSIBLE AGENCY	DESCRIPTION	LENGTH (MILES)	MODE	FUNDING PROGRAM	DIVISION(S)	MPOs/RPOs	PROJECT ID	STI CATEGORY FUNDED	FUNDING SOURCE (SEE FUNDING SOURCES TAB FOR MORE INFO)	RIGHT-OF-WAY PROJECTED SCHEDULE	TOTAL REMAINING FUNDS NEEDED FOR RIGHT-OF-WAY	UTILITIES PROJECTED SCHEDULE	TOTAL REMAINING FUNDS NEEDED FOR UTILITIES	CONSTRUCTION PROJECTED SCHEDULE	TOTAL REMAINING FUNDS NEEDED FOR CONSTRUCTION	PROJECTED SCHEDULE FOR OTHER ACTIVITIES	I FLINIDS FOR OTHER	OTAL REMAINING FUNDS NEEDED	COMMENT
DAVIDSON	NORFOLK SOUTHERN	LEXINGTON	KIMBERLY CLARK IN LEXINGTON. CONSTRUCT LEAD.		Rail	STI (Prioritization)	9	High Point Urban Area MPO	P-5722	Region D	0, T					2025	\$2,038,000			\$2,038,000	"O" FUNDING REFLECTS PARTICIPATION BY NORFOLK SOUTHERN CORPORATION
ROWAN	RAILROAD NORFOLK SOUTHERN	NCDOT	NS MAINLINE IN ROWAN COUNTY. CONSTRUCT TRACK IMPROVEMENTS, SECOND PLATFORM, PEDESTRIAN UNDERPASS, SITEWORK, RETAINING WALL AND SIGNAL EQUIPMENT.		Rail	STI (Prioritization)	9	Cabarrus-Rowan MPO	P-5726	Region D	L, T					2026	\$10,800,000			\$10,800,000	
ROWAN	NORFOLK SOUTHERN	NCDOT	SALISBURY TRAIN STATION SECOND PLATFORM AND PEDESTRIAN UNDERPASS.		Rail	STI (Prioritization)	9	Cabarrus-Rowan MPO	P-5726A	Region D	Т					2025	\$2,500,000			\$2,500,000	
ROWAN	NORFOLK SOUTHERN	SALISBURY	SALISBURY NORFOLK SOUTHERN CROSSOVER RELOCATION.		Rail	STI (Prioritization)	9	Cabarrus-Rowan MPO	P-5726B	Region D	Т					2025	\$4,000,000			\$4,000,000	
DAVIDSON	NORFOLK SOUTHERN	NCDOT	CROSSING 722306Y (EAST 7TH AVENUE) IN LEXINGTON. CONSTRUCT GRADE SEPARATION IN VICINITY OF 5TH STREET AND CLOSE CROSSING 722306Y.		Rail	STI (Prioritization)	9	High Point Urban Area MPO	P-5731	Division 9	DP, L, T	2025	\$6,900,000			2025	\$25,000,000			\$31,900,000	"DP" FUNDING REFLECTS FEDERAL RAILROAD ADMINISTRATION BUILD GRANT
ROWAN	NORFOLK SOUTHERN	NCDOT	CITY OF SALISBURY. UPGRADE STATION BUILDING, EXPAND WAITING SPACE AND SURFACE PARKING.		Rail	STI (Prioritization)	9	Cabarrus-Rowan MPO	P-5733	Division 9	CMAQ, T	2024	\$2,000,000			2026	\$9,000,000	2024	\$720,000	\$11,720,000	
DAVIDSON	NCRR / NORFOLK SOUTHERN MAIN LINE	NCDOT	SR 2165 (TURNER STREET) IN THOMASVILLE. CONSTRUCT GRADE SEPARATION AND CLOSE CROSSING 722327S.		Rail	STI (Prioritization)	9	High Point Urban Area MPO	P-5751	Division 9	О, Т	2028	\$5,000,000			2031	\$22,002,000				"O" FUNDING REFLECTS PARTICIPATION BY NORFOLK SOUTHERN CORPORATION





Division 10

Anson Cabarrus Mecklenburg Stanly Union



			BASIC PROJECT INFORMATIO	N									FISC	AL YEAR PROJECT PHASE	E SCHEDULED TO ST	TART				
COUNTY(S)	ROUTE/CITY	RESPONSIBLE AGENCY	DESCRIPTION	LENGTH MODE (MILES)	FUNDING PROGRAM	DIVISION(S)	MPOs/RPOs	PROJECT ID	STI CATEGORY FUNDED	FUNDING SOURCE (SEE FUNDING SOURCES TAB FOR MORE INFO)	RIGHT-OF-WAY PROJECTED SCHEDULE	TOTAL REMAINING FUNDS NEEDED FOR RIGHT-OF-WAY	UTILITIES PROJECTED SCHEDULE	TOTAL REMAINING FUNDS NEEDED FOR UTILITIES	CONSTRUCTION PROJECTED SCHEDULE	TOTAL REMAINING FUNDS NEEDED FOR CONSTRUCTION	PROJECTED SCHEDULE FOR OTHER ACTIVITIES	TOTAL REMAINING FUNDS FOR OTHER ACTIVITIES	TOTAL REMAINING FUNDS NEEDED	COMMENT
CABARRUS	CONCORD REGIONAL AIRPORT (JQF)	CONCORD REGIONAL AIRPORT (JQF)	SOUTH DEVELOPMENT AREA APRON EXPANSION - PHAS II: APRON EXPANSION (DESIGN & CONSTRUCTION)	E Aviation	STI (Prioritization)	10	Cabarrus-Rowan MPO	AV-5731	Region E	0, Т					2025	\$7,917,000			\$7,917,000	
UNION	CHARLOTTE-MONROE EXECUTIVE AIRPORT (EQY)	CHARLOTTE- MONROE EXECUTIVE AIRPORT (EQY)	RELOCATE AND WIDEN THE EXISTING PARALLEL TAXIWAS SECTION BETWEEN THE EXISTING RAMP AND THE RUNWAY 5 TAXIWAY EXTENSION.	Y Aviation	STI (Prioritization)	10	Charlotte Regional TPO	AV-5814	Division 10	Т				EF	FUNDED FOR PRELIMINARY NGINEERING ONLY	\$8,800,000			\$8,800,000	
STANLY	STANLY COUNTY AIRPORT (VUJ)	STANLY COUNTY AIRPORT (VUJ)	ACQUIRE LAND FOR EXPANSION AND PERFORM ESA TO DETERMINE STATUS OF STRUCTURES ON PROPERTY. CLEAR AND GRUBB LAND REQUIRED FOR EXPANSION AND DEMOLISH HOUSES ON PROPERTY ACQUIRED.	Aviation	STI (Prioritization)	10	Rocky River RPO	AV-5817	Division 10	Т	2025	\$4,400,000			2027	\$2,500,000			\$6,900,000	
MECKLENBURG	CHARLOTTE DOUGLAS INTERNATIONAL AIRPORT (CLT)	CHARLOTTE DOUGLAS INTERNATIONAL AIRPORT (CLT)	CONSTRUCT FOURTH PARALLEL RUNWAY.	Aviation	STI (Prioritization)	10	Charlotte Regional TPO	AV-5879	Statewide Mobility	О, Т					2025	\$607,500,000			\$607,500,000	OTHER FUNDING PROVIDED BY CHARLOTTE DOUGLAS INTERNATIONAL AIRPORT
MECKLENBURG	CHARLOTTE DOUGLAS INTERNATIONAL AIRPORT (CLT)	CHARLOTTE DOUGLAS INTERNATIONAL AIRPORT (CLT)	EXPAND WEST RAMP NEAR CONCOURSE A - PHASE II.	Aviation	STI (Prioritization)	10	Charlotte Regional TPO	AV-5881	Statewide Mobility	О, Т					2021	\$40,100,000			\$40,100,000	COMPLETE. OTHER FUNDING PROVIDED BY CHARLOTTE DOUGLAS INTERNATIONAL AIRPORT
CABARRUS	CONCORD REGIONAL AIRPORT (JQF)	CONCORD REGIONAL AIRPORT (JQF)	EXTEND RUNWAY SAFETY AREA.	Aviation	STI (Prioritization)	10	Cabarrus-Rowan MPO	AV-5889	Not Funded	Т	NOT FUNDED		NOT FUNDED		NOT FUNDED	\$300,000	NOT FUNDED		\$300,000	
CABARRUS	CONCORD REGIONAL AIRPORT (JQF)	CONCORD REGIONAL AIRPORT (JQF)	REHABILITATE APRON AND TAXIWAY PAVEMENT.	Aviation	STI (Prioritization)	10	Cabarrus-Rowan MPO	AV-5890	Region E	Т					2020	\$300,000			\$300,000	СОМРІЕТЕ.
CABARRUS	CONCORD REGIONAL AIRPORT (JQF)	CONCORD REGIONAL AIRPORT (JQF)	CONSTRUCT NORTH APRON EXPANSION.	Aviation	STI (Prioritization)	10	Cabarrus-Rowan MPO	AV-5892	Region E	О, Т					2023	\$2,170,000			\$2,170,000	OTHER FUNDING PROVIDED BY CONCORD REGIONAL AIRPORT
MECKLENBURG	CHARLOTTE DOUGLAS INTERNATIONAL AIRPORT (CLT)	CHARLOTTE DOUGLAS INTERNATIONAL AIRPORT (CLT)	EXPAND CONCOURSE A (PHASE II).	Aviation	STI (Prioritization)	10	Charlotte Regional TPO	AV-5893	Region E	О, Т					2025	\$202,500,000			\$202,500,000	OTHER FUNDING PROVIDED BY CHARLOTTE DOUGLAS INTERNATIONAL AIRPORT
MECKLENBURG	DAVIDSON	DAVIDSON	WEST BRANCH NATURE PRESERVE. CONSTRUCT GREENWAY.	0.77 Bike & Ped	Locally Selected	10	Charlotte Regional TPO	BL-0003	Division 10	BGDA, L							2023	\$151,000	\$151,000	
MECKLENBURG	THE PARK - HUNTERSVILLE GREENWAY	HUNTERSVILLE	TORRENCE CREEK GREENWAY TO MOUNT HOLLY- HUNTERSVILLE ROAD. CONSTRUCT GREENWAY.	1.55 Bike & Ped	Locally Selected	10	Charlotte Regional TPO	BL-0010	Division 10	BGDA, L, TAANY, TADA	2024	\$516,000			2026	\$2,600,000	2023	\$376,000	\$3,492,000	\$181K IN STBG-DA FUNDS SWAPPED FOR \$181K IN TAP-ANYAREA FUNDS ON 5-17-23
UNION	MARSHVILLE	MARSHVILLE	CROSS STREET, SR 1735 (EAST UNION STREET), NC 205 (NORTH ELM STREET) AND SR 1740 (MAIN STREET), NC 205 (NORTH ELM STREET) AND SR 1735 (EAST UNION STREET). CONSTRUCT PEDESTRIAN IMPROVEMENTS AN INSTALL PAVEMENT MARKINGS.	0.55 Bike & Ped	Locally Selected	10	Charlotte Regional TPO	BL-0011	Division 10	BGDA, L					2025	\$335,000	2023	\$63,000	\$398,000	
UNION	MARVIN LOOP TRAIL	MARVIN	SR 3635 (MARVIN ROAD) AT SADDLE AVENUE TO SR 131 (MARVIN SCHOOL ROAD) AT YELLOW JASMINE LANE. CONSTRUCT PEDESTRIAN IMPROVEMENTS.	6 1.16 Bike & Ped	Locally Selected	10	Charlotte Regional TPO	BL-0012	Division 10	BGDA, L, TADA	2025	\$157,000			2026	\$1,309,000	2023	\$244,000	\$1,710,000	
CABARRUS	NORTH WASHINGTON STREET	MOUNT PLEASANT	PARK DRIVE TO NC 73 (EAST FRANKLIN STREET). CONSTRUCT SIDEWALK, CURB AND GUTTER, AND WIDET TO 12 FOOT SHARED TRAVEL LANES WITH BIKE SHARROWS.	0.17 Bike & Ped	Locally Selected	10	Cabarrus-Rowan MPO	BL-0043	Exempt	CMAQ, L					2024	\$524,000	2022	\$115,000	\$639,000	
MECKLENBURG	IRWIN CREEK GREENWAY	MECKLENBURG COUNTY	CLANTON ROAD TO LESTER STREET. CONSTRUCT IRWIN CREEK GREENWAY.	1.3 Bike & Ped	Locally Selected	10	Charlotte Regional TPO	BL-0057	Division 10	BGDA, CMAQ, L					2025	\$6,080,000	2024	\$10,000	\$6,090,000	\$483K IN STBG-DA SWITCHED WITH \$483K IN CMAQ FUNDS FOR CON AS PART OF FUND SWAP 8-9-22.
MECKLENBURG	RAIL TRAIL PEDESTRIAN BRIDGE	CHARLOTTE	SR 3815 (EAST MOREHEAD STREET) TO BROOKLYN VILLAGE LIGHT RAIL STATION. CONSTRUCT RAIL TRAIL PEDESTRIAN BRIDGE OVER 1-277 (BELK FREEWAY).	0.11 Bike & Ped	Locally Selected	10	Charlotte Regional TPO	BL-0058	Division 10	L, TAANY					2024	\$6,343,000			\$6,343,000	\$1.903M IN STBG-DA FUNDS SWAPPED FOR \$1.903M IN TAP-ANYAREA FUNDS ON 5-17- 23
CABARRUS	CLARKE CREEK GREENWAY	CONCORD	STRADER STREET TO COX MILL ROAD. CONSTRUCT GREENWAY.	3.6 Bike & Ped	Locally Selected	10	Cabarrus-Rowan MPO	BL-0060	Exempt	CMAQ, L					2025	\$1,925,000	2023	\$13,000	\$1,938,000	
MECKLENBURG MECKLENBURG	HUNTERSVILLE LEBANON ROAD AND MARGARET WALLACE ROAD	HUNTERSVILLE MINT HILL	CONSTRUCT GREENWAY CULVERT UNDER US 21. MARGARET WALLACE ROAD TO GRISTMILL LANE. CONSTRUCT SIDEWALK. IDLEWILD ROAD TO LEBANON	0.21 Bike & Ped 0.99 Bike & Ped	Locally Selected Locally Selected	10	Charlotte Regional TPO Charlotte Regional TPO	BL-0080 BL-0081	Division 10	L, TADA	2026	\$133,000			2025 2027	\$3,250,000 \$1,081,000	2024	\$434,000	\$3,250,000 \$1,648,000	
MECKLENBURG	SUGAR CREEK ROAD	CHARLOTTE	ROAD. CONSTRUCT SIDEWALK. RUMPLE ROAD TO NEVIN ROAD, ROMAN ROAD TO GRAHAM STREET. CONSTRUCT SIDEWALKS. MERLANE DRIVE TO NORTH TRYON STREET. CONSTRUCT MULTI-US PATH. INSTALL PEDESTRIAN IMPROVEMENTS AT SOFLEY ROAD. IMPROVE SUGAR CREEK, MERLANE, AND MALLAF CREEK ROAD TRANSIT STOPS.	1.07 BIKE & PEG	Locally Selected	10	Charlotte Regional TPO	BL-0083	Division 10	DP, L, TADA	2025	\$686,000			2027	\$20,262,000	2024	\$10,000	\$20,958,000	
MECKLENBURG	ALBEMARLE ROAD AND WILORA LAKE ROAD	CHARLOTTE	REDMAN ROAD TO CENTRAL AVENUE. CONSTRUCT SIDEWALK. ALBEMARLE ROAD TO 100 FEET NORTH OF BARR DRIVE. CONSTRUCT SIDEWALK. INSTALL PEDESTRIAN IMPROVEMENTS AT VARIOUS INTERSECTIONS.	0.93 Bike & Ped	Locally Selected	10	Charlotte Regional TPO	BL-0084	Division 10	L, TADA					2027	\$3,182,000	2025	\$10,000	\$3,192,000	
MECKLENBURG	BEATY STREET	DAVIDSON	NORTH MAIN STREET TO GRIFFITH STREET. CONSTRUCT SHARED USE PATH.	0.91 Bike & Ped	Locally Selected	10	Charlotte Regional TPO	BL-0085	Division 10	L, TADA	2027	\$601,000			2029	\$2,561,000	2025	\$330,000	\$3,492,000	
CABARRUS	SR 1138 (HICKORY RIDGE ROAD)	HARRISBURG	SR 1161 (STALLINGS ROAD) TO HICKORY RIDGE MIDDLE SCHOOL. SR 1161 (STALLINGS ROAD) FROM SR 1138 (HICKORY RIDGE ROAD) TO SR 1304 (HARRISBURG VETERANS ROAD). CONSTRUCT SIDEWALKS.	Bike & Ped	Locally Selected	10	Cabarrus-Rowan MPO	BL-0086	Division 10	L, TADA	2024	\$172,000	2024	\$56,000	2025	\$1,563,000	2024	\$287,000	\$2,078,000	

			BASIC PROJECT INFORMATION						_				FISC	CAL YEAR PROJECT PHA	ASE SCHEDULED TO	START				
COUNTY(S)	ROUTE/CITY	RESPONSIBLE AGENCY	DESCRIPTION	LENGTH MODE	FUNDING PROGRAM	DIVISION(S)	MPOs/RPOs	PROJECT ID	STI CATEGORY FUNDED	FUNDING SOURCE (SEE FUNDING SOURCES TAB FOR MORE INFO)	RIGHT-OF-WAY PROJECTED SCHEDULE	TOTAL REMAINING FUNDS NEEDED FOR RIGHT-OF-WAY	UTILITIES PROJECTED SCHEDULE	TOTAL REMAINING FUNDS NEEDED FOR UTILITIES	CONSTRUCTION PROJECTED SCHEDULE	TOTAL REMAINING FUNDS NEEDED FOR CONSTRUCTION	PROJECTED SCHEDULE FOR OTHER ACTIVITIES	TOTAL REMAINING FUNDS FOR OTHER ACTIVITIES	TOTAL REMAINING FUNDS NEEDED	COMMENT
CABARRUS	VARIOUS CONCORD	CONCORD	ELM AVENUE NORTHWEST FROM GLENN STREET NORTHWEST TO ALEXANDER STREET NORTHWEST. GLENN STREET NORTHWEST FROM ELM AVENUE NORTHWEST TO ACADEMY AVENUE NORTHWEST. CROWELL DRIVE NORTHWEST FROM CLEARWATER ARTS CENTER DRIVEWAY TO CEDAR DRIVE NORTHWEST. CEDAR DRIVE NORTHWEST FROM GEORGIA STREET NORTHWEST TO BEECH STREET NORTHWEST. CONSTRUCT SIDEWALKS.	Bike & Ped	Locally Selected	10	Cabarrus-Rowan MPO	BL-0087	Division 10	L, TADA					2024	\$1,615,000	2024	\$10,000	\$1,625,000	
MECKLENBURG	BEATY STREET	DAVIDSON	NC 115 (NORTH MAIN STREET) TO SR 2158 (GRIFFITH STREET). CONSTRUCT SHARED USE PATH.	Bike & Ped	Locally Selected	10	Charlotte Regional TPO	BL-0096	Division 10	L, TADA	2026	\$601,000			2028	\$2,561,000	2024	\$330,000	\$3,492,000	
CABARRUS	KANNAPOLIS	KANNAPOLIS	IRISH BUFFALO CREEK GREENWAY IN KANNAPOLIS. CONSTRUCT GREENWAY.	Bike & Ped	Locally Selected	10	Cabarrus-Rowan MPO	C-5161	Exempt											UNDER CONSTRUCTION
MECKLENBURG	CHARLOTTE	CHARLOTTE	TOBY CREEK GREENWAY, ROCKLAND DRIVE TO BLUE ROCK DRIVE.	Bike & Ped	Locally Selected	10	Charlotte Regional TPO	C-5225B	Exempt											COMPLETE
MECKLENBURG	CORNELIUS	CORNELIUS	MCDOWELL CREEK TRIBUTARY GREENWAY; CONSTRUCT GREENWAY FROM SMITHVILLE PARK TO J.V. WASHAM ELEMENTARY. CONSTRUCT MULTI-USE PATH ALONG WESTMORELAND ROAD TO LAKE PINES DRIVE.	Bike & Ped	Locally Selected	10	Charlotte Regional TPO	EB-5777	Division 10	CMAQ, L	2021	\$960,000			2026	\$2,040,000				RIGHT-OF-WAY IN PROGRESS. \$2.4M IN STBG DA SWITCHED FOR CMAQ AS PART OF I-77 PPSL FUND SWAP.
MECKLENBURG	MATTHEWS	MATTHEWS	SAM NEWELL ROAD MULTI-USE PATH, NORTHEAST PARKWAY TO CROWN POINT ELEMENTARY SCHOOL. CONSTRUCT GREENWAY.	Bike & Ped	Locally Selected	10	Charlotte Regional TPO	EB-5783	Division 10	BGANY, BGDA, L	2022	\$335,000			2024	\$1,526,000	2021	\$231,000		RIGHT-OF-WAY IN PROGRESS. ADDITIONAL FUNDING FOR PRELIMINARY ENGINEERING TO COVER ANTICIPATED EXPENDITURES; \$30K IN BGANY USED AS PART OF FUND SWAP.
MECKLENBURG	HUNTERSVILLE	HUNTERSVILLE	UPPER MCDOWELL CREEK GREENWAY, CHILGROVE LANE TO NC 73. CONSTRUCT GREENWAY.	Bike & Ped	Locally Selected	10	Charlotte Regional TPO	EB-5785	Division 10	CMAQ, L					2024	\$5,339,000			\$5,339,000	\$4.271 M IN STBG-DA SWITCHED WITH \$4.271M IN CMAQ FUNDS FOR CON AS PART OF FUND SWAP 8-9-22.
MECKLENBURG	CORNELIUS	CORNELIUS	MCDOWELL CREEK GREENWAY, MAGNOLIA PLAZA TO WESTMORELAND ROAD. CONSTRUCT GREENWAY.	Bike & Ped	Locally Selected	10	Charlotte Regional TPO	EB-5817	Division 10	BGDA, L, TADA					2020	\$3,882,000			\$3,882,000	COMPLETE.
UNION	WAXHAW	WAXHAW	DOWNTOWN WAXHAW PEDESTRIAN AND BICYCLE FACILITY ENHANCEMENTS.	Bike & Ped	Locally Selected	10	Charlotte Regional TPO	EB-5819	Division 10	BGDA, L, TADA					2023	\$1,602,000			\$1,602,000	UNDER CONSTRUCTION.
MECKLENBURG	CHARLOTTE	CHARLOTTE	CHARLOTTE BICYCLE EXPANSION. CONSTRUCT FOUR MILE CREEK GREENWAY CROSSING	Bike & Ped	Locally Selected	10	Charlotte Regional TPO	EB-5820	Division 10											UNDER CONSTRUCTION
MECKLENBURG	MATTHEWS	MATTHEWS	UNDER SR 3448 (SOUTH TRADE STREET)	Bike & Ped	Locally Selected	10	Charlotte Regional TPO	EB-5829	Division 10	L, TADA					2022	\$2,899,000			\$2,899,000	UNDER CONSTRUCTION.
CABARRUS	CONCORD	CONCORD	DOWNTOWN PEDESTRIAN SIGNAL UPGRADES.	Bike & Ped	Locally Selected	10	Cabarrus-Rowan MPO	EB-5902	Division 10	L, TADA					2020	\$312,000				COMPLETE.
CABARRUS	CONCORD	CONCORD	UNION STREET. CONSTRUCT SIDEWALK EXTENSION. BELK GREENWAY CONNECTOR PHASE ONE. EAST	Bike & Ped	Locally Selected	10	Cabarrus-Rowan MPO	EB-5903	Division 10	CMAQ, L, TADA					2020	\$866,000			\$866,000	\$1.159M IN STBG-DA SWITCHED FOR CMAQ
MECKLENBURG	CHARLOTTE	CHARLOTTE	STONEWALL STREET AT SOUTH DAVIDSON STREET TO SOUTH KINGS DRIVE.	Bike & Ped	Locally Selected	10	Charlotte Regional TPO	EB-5929	Division 10	CMAQ, L	2021	\$99,000			2025	\$1,557,000				AS PART OF 1-77 PPSL FUND SWAP. RIGHT-OF WAY IN PROGRESS. \$723,000 IN ADDITIONAL LOCAL FUNDS ARE
UNION	INDIAN TRAIL	INDIAN TRAIL	NORTH INDIAN TRAIL ROAD. SOUTH FORK ROAD TO LIBERTY LANE. CONSTRUCT COMPLETE STREET. INCLUDES INTERSECTION IMPROVEMENTS AT SR 1008 (INDIAN TRAIL ROAD) AND SR 1367 (UNIONVILLE-INDIAN TRAIL ROAD) (FORMERLY U-6250).	Bike & Ped	Locally Selected	10	Charlotte Regional TPO	EB-5931	Division 10	BGDA, CMAQ, L, TADA	2023	\$1,509,000			2024	\$5,739,000	2020	\$25,000	\$7,273,000	NON-PARTICIPATORY FROM THE TOWN OF INDIAN TRAIL; \$4.719M IN BGANY USED AS PART OF FUND SWAP, \$4.719 M IN STBG-DANY SWITCHED WITH \$4.719M IN CMAQ FUNDS FOR CON AS PART OF FUND SWAP 8-9-22.
MECKLENBURG	DAVIDSON	DAVIDSON	KINCAID MULTI-USE PATH. EUGENIA STREET AND SPRING STREET TO SOUTH PRONG ROCKY RIVER GREENWAY NEAR DAVIDSON ELEMENTARY.		Locally Selected	10	Charlotte Regional TPO	EB-5933	Division 10	L, TAANY					2024	\$878,000			\$878,000	\$702K IN STBG-DA FUNDS SWAPPED FOR \$702K IN TAP-ANYAREA FUNDS ON 5-17-23
MECKLENBURG	PINEVILLE	PINEVILLE	NC 51 CORRIDOR ACCESS MANAGEMENT. CLOSURE OF EXISTING JOHNSTON DRIVE INTERSECTION ALONG NC 51 AND RELOCATION OF JOHNSTON DRIVE TO LINE UP WITH EXISTING CHURCH STREET INTERSECTION.		Locally Selected	10	Charlotte Regional TPO	EB-5949	Division 10	BGDA, L, O					2022	\$4,404,000			\$4,404,000	UNDER CONSTRUCTION. OTHER FUNDS PROVIDED BY THE TOWN OF PINEVILLE; OTHER FUNDS ARE \$1,435,000 AN EARMARK THE TOWN OF PINEVILLE RECEIVED WITH \$358,750 IN LOCAL MATCH
MECKLENBURG	CHARLOTTE	CHARLOTTE	HORNETS NEST PARK ACCESS IMPROVEMENTS INCLUDING SIDEWALKS, A MULTI-USE PATH, AND A TRAFFIC SIGNAL WITH LEFT TURN LANES.	2.83 Bike & Ped	Locally Selected	10	Charlotte Regional TPO	EB-6036	Division 10	BGDA, L					2024	\$1,875,000			\$1,875,000	
MECKLENBURG	NC 24 (W.T. HARRIS BOULEVARD)	CHARLOTTE	PLAZA ROAD TO GRIER ROAD. CONSTRUCT SIDEWALK.	0.61 Bike & Ped	Locally Selected	10	Charlotte Regional TPO	EB-6050	Division 10	L, TADA	2024	\$120,000			2025	\$1,918,000	2023	\$10,000	\$2,048,000	
MECKLENBURG	LAWYERS ROAD, WILGROVE-MINT HILL ROAD, WILSON GROV	MINT HILL	EXTEND EXISTING SIDEWALKS.	2.26 Bike & Ped	Locally Selected	10	Charlotte Regional TPO	EB-6051	Division 10	L, TADA	2023	\$60,000			2024	\$2,574,000	2022	\$376,000	\$3,010,000	
MECKLENBURG	W.T. HARRIS BOULEVARD	CHARLOTTE	NORTH TRYON STREET TO JW CLAY BOULEVARD. CONSTRUCT SHARED-USE PATH.	0.32 Bike & Ped	Locally Selected	10	Charlotte Regional TPO	EB-6052	Division 10	L, TADA	2023	\$400,000			2025	\$1,252,000	2023	\$10,000	\$1,662,000	
MECKLENBURG, UNION, IREDELL	VARIOUS	NCDOT	CHARLOTTE REGIONAL TRANSPORTATION PLANNING ORGANIZATION (CRTPO) TRANSPORTATION ALTERNATIVES (TAP) PROGRAM.	Bike & Ped	Locally Selected	10, 12	Charlotte Regional TPO	U-5544	Division 10, 12	L, TADA					2024	\$13,487,000			\$13,487,000	
CABARRUS, ROWAN	VARIOUS	NCDOT	CABARRUS ROWAN MPO TRANSPORTATION ALTERNATIVES (TAP) PROGRAM.	Bike & Ped	Locally Selected	9, 10	Cabarrus-Rowan MPO	U-5545	Division 9, 10	L, TADA					2023	\$5,969,000			\$5,969,000	
ANSON, CABARRUS, MECKLENBURG, STANLY, UNION	VARIOUS	NCDOT	DIVISION 10 PROGRAM TO UPGRADE INTERSECTIONS TO COMPLY WITH THE AMERICANS WITH DISABILITIES ACT (ADA) USING TRANSPORTATION ALTERNATIVES (TA) FUNDS.	Bike & Ped	Other	10	Rocky River RPO, Charlotte Regional TPO, Cabarrus-Rowan MPO	BO-2410	Division 10	TA, TALT5					2024	\$5,000,000	2024	\$500,000	\$5,500,000	
ANSON, CABARRUS, MECKLENBURG, STANLY, UNION	VARIOUS	NCDOT	DIVISION 10 PROGRAM TO UPGRADE INTERSECTIONS TO COMPLY WITH THE AMERICANS WITH DISABILITIES ACT (ADA) USING TRANSPORTATION ALTERNATIVES (TA) FUNDS.	Bike & Ped	Other	10	Rocky River RPO, Charlotte Regional TPO, Cabarrus-Rowan MPO	R-5790	Division 10	S, TA					2020	\$3,600,000			\$3,600,000	UNDER CONSTRUCTION. "S" FUNDS ARE STATE HIGHWAY FUNDS
MECKLENBURG	NORTH DAVIDSON STREET	NCDOT	CONSTRUCT SIDEWALK FROM EAST 37TH STREET TO BEARWOOD AVENUE.	0.59 Bike & Ped	Other	10	Charlotte Regional TPO	U-5008A	Pre-STI (Transition)	DP	2022	\$1,000,000	2022	\$25,000	2023	\$1,200,000			\$2,225,000	UNDER CONSTRUCTION.
MECKLENBURG	CHARLOTTE	CHARLOTTE	TOBY CREEK GREENWAY, UNIVERSTIY CITY BOULEVARD TO ROCKLAND DRIVE.	Bike & Ped	Pre-STI (Historic)	10	Charlotte Regional TPO	C-5225A	Exempt											UNDER CONSTRUCTION

			BASIC PROJECT INFORMATION											FISC	CAL YEAR PROJECT PH	ASE SCHEDULED TO S	TART				
COUNTY(S)	ROUTE/CITY	RESPONSIBLE AGENCY	DESCRIPTION	LENGTH (MILES)	MODE	FUNDING PROGRAM	DIVISION(S)	MPOs/RPOs	PROJECT ID	STI CATEGORY FUNDED	FUNDING SOURCE (SEE FUNDING SOURCES TAB FOR MORE INFO)	RIGHT-OF-WAY PROJECTED SCHEDULE	TOTAL REMAINING FUNDS NEEDED FOR RIGHT-OF-WAY	UTILITIES PROJECTED SCHEDULE	TOTAL REMAINING FUNDS NEEDED FOR UTILITIES	CONSTRUCTION PROJECTED SCHEDULE	TOTAL REMAINING FUNDS NEEDED FOR CONSTRUCTION	PROJECTED SCHEDULE FOR OTHER ACTIVITIES	TOTAL REMAINING FUNDS FOR OTHER ACTIVITIES	TOTAL REMAINING FUNDS NEEDED	COMMENT
UNION	US 74	INDIAN TRAIL	SR 1520 (INDIAN TRAIL FAIRVIEW ROAD) TO SR 1367 (UNIONVILLE INDIAN TRAIL ROAD). CONSTRUCT A MULTI- USE PATH. SR 1367 (UNIONVILLE INDIAN TRAIL ROAD) TO OAKWOOD LANE. CONSTRUCT A MULTI-USE PATH.	0.6	Bike & Ped	STI (Prioritization)	10	Charlotte Regional TPO	EB-5723	Division 10	CMAQ, L, TAANY	2024	\$125,000			2024	\$3,930,000			\$4,055,000	\$2.042M IN STBG-DA SWITCHED FOR CMAQ AS PART OF I-77 PPSL FUND SWAP.
CABARRUS	BRUTON SMITH BOULEVARD/ CONCORD MILLS BOULEVARD/ P	NCDOT	US 29 TO WEDDINGTON ROAD. CONSTRUCT SIDEWALK ON BOTH SIDES OF THE ROAD, INCLUDING A PORTION OF WEDDINGTON ROAD.	1.71	Bike & Ped	STI (Prioritization)	10	Cabarrus-Rowan MPO	EB-5732	Division 10	L, TAANY	2025	\$100,000			2027	\$6,000,000			\$6,100,000	
MECKLENBURG	CHARLOTTE	CHARLOTTE	STEWART CREEK GREENWAY, STATE STREET TO ROZZELLES FERRY ROAD. CONSTRUCT GREENWAY.		Bike & Ped	STI (Prioritization)	10	Charlotte Regional TPO	EB-5781	Division 10	BGDA, CMAQ, L					2021	\$3,159,000			\$3,159,000	UNDER CONSTRUCTION. \$1.09M IN STBG-DA SWITCHED FOR CMAQ AS PART OF I-77 PPSL FUND SWAP.
MECKLENBURG	GREENWAY MCALPINE CREEK	MECKLENBURG COUNTY	NC 51 TO FOUR MILE CREEK GREENWAY IN CHARLOTTE. CONSTRUCT GREENWAY.	1.65	Bike & Ped	STI (Prioritization)	10	Charlotte Regional TPO	EB-5782	Division 10	L, TAANY, TADA					2023	\$7,218,000			\$7,218,000	
MECKLENBURG	CHARLOTTE	CHARLOTTE	SR 2833 (MALLARD CREEK CHURCH ROAD), SR 2472 (MALLARD CREEK ROAD) TO SR 2746 (CLAUDE FREEMAN DRIVE). CONSTRUCT MULTI-USE TRAIL ON SOUTH SIDE OF ROAD.	0.62	Bike & Ped	STI (Prioritization)	10	Charlotte Regional TPO	EB-5832	Division 10	BGDA, L, TAANY					2022	\$1,678,000			\$1,678,000	UNDER CONSTRUCTION.
STANLY	ALBEMARLE	ALBEMARLE	US 52, WEST MAIN STREET TO SNUGGES STREET. CONSTRUCT SIDEWALK ON EAST SIDE OF ROAD	1.64	Bike & Ped	STI (Prioritization)	10	Rocky River RPO	EB-5841	Division 10	L, TA5T50	2025	\$250,000			2026	\$250,000	2024	\$50,000	\$550,000	
CABARRUS	KANNAPOLIS	KANNAPOLIS	LITTLE TEXAS ROAD, LANE STREET TO DALE EARNHARDT BOULEVARD. CONSTRUCT SIDEWALK AND CURB AND GUTTER.	2.02	Bike & Ped	STI (Prioritization)	10	Cabarrus-Rowan MPO	EB-5844	Division 10	CMAQ, L, TAANY	2024	\$400,000			2024	\$1,334,000			\$1,734,000	RIGHT-OF-WAY IN PROGRESS.
STANLY	STANFIELD	NCDOT	NC 200, NORTH LOVE CHAPEL ROAD TO CARMEL ROAD. CONSTRUCT SIDEWALKS AND ADA RAMPS ON WEST SIDE OF STREET.	0.84	Bike & Ped	STI (Prioritization)	10	Rocky River RPO	EB-5857	Division 10	L, S(M), TALT5	2024	\$290,000			2026	\$860,000	2021	\$120,000	\$1,270,000	UNDER CONSTRUCTION.
MECKLENBURG	NC 51 MULTI-USE PATH	NCDOT	TRADE STREET TO INDEPENDENCE POINTE PARKWAY. CONSTRUCT MULTI-USE PATH ON SOUTH SIDE OF NC 51.	0.53	Bike & Ped	STI (Prioritization)	10	Charlotte Regional TPO	EB-5969	Division 10	L, TAANY, TADA	2025	\$865,000			2027	\$2,246,000	2023	\$464,000	\$3,575,000	
MECKLENBURG	IRWIN CREEK GREENWAY EASTERN EXTENSION	MECKLENBURG COUNTY	EXISTING IRWIN CREEK GREENWAY TO HAMILTON STREET. CONSTRUCT GREENWAY.	0.55	Bike & Ped	STI (Prioritization)	10	Charlotte Regional TPO	EB-5970	Division 10	L, TAANY					2028	\$4,637,000			\$4,637,000	
MECKLENBURG	JETTON STREET	DAVIDSON	GRIFFITH STREET TO POTTS STREET. CONSTRUCT SIDEWALK ON SOUTH SIDE OF JETTON STREET.	0.66	Bike & Ped	STI (Prioritization)	10	Charlotte Regional TPO	EB-5971	Division 10	L, TAANY					2026	\$290,000			\$290,000	
STANLY	NORTH SECOND AVENUE	ALBEMARLE	PARK RIDGE TO SALISBURY AVENUE. CONSTRUCT SIDEWALKS, ADA RAMPS, AND CROSSWALKS.	0.51	Bike & Ped	STI (Prioritization)	10	Rocky River RPO	EB-5972	Division 10	L, TA5T50	2026	\$130,000			2027	\$450,000	2024	\$10,000	\$590,000	
STANLY	SALISBURY AVENUE	ALBEMARLE	US 52 TO NORTH SECOND STREET. CONSTRUCT BIKE	0.43	Bike & Ped	STI (Prioritization)	10	Rocky River RPO	EB-5973	Division 10	L, TA5T50					2025	\$120,000	2024	\$12,000	\$132,000	
STANLY	US 52 BUSINESS RAMP	ALBEMARLE	NC 24/27 TO SECOND STREET. CONSTRUCT SIDEWALK	0.12	Bike & Ped	STI (Prioritization)	10	Rocky River RPO	EB-5974	Not Funded	L, TA5T50	NOT FUNDED	\$30,000	NOT FUNDED		NOT FUNDED	\$200,000	NOT FUNDED	\$30,000	\$260,000	
ANSON	SR 1627 (PINKSTON RIVER ROAD)	NCDOT	ALONG US 52 BUSINESS RAMP REPLACE BRIDGE OVER WSSB RAILROAD.	0.25	Highway	Bridges	10	Rocky River RPO	B-4410		,		, , , , , ,				,,				UNDER CONSTRUCTION. LOCAL FUNDING
ANSON	SR 1627 (PINKSTON RIVER ROAD)	NCDOT	INSTALL WATERLINE IN TOWN OF ANSONVILLE PER UTILITY CONSTRUCTION AGREEMENT.		Highway	Bridges	10	Rocky River RPO	B-4410A	Pre-STI (Transition)	L, T	2022	\$25,000			2023	\$1,013,000				PROVIDED BY TOWN OF ANSONVILLE UNDER CONSTRUCTION.
CABARRUS	US 29	NCDOT	REPLACE BRIDGE 120014 AND 120019 OVER ROCKY RIVER AND ACCESS ROAD.	0.322	Highway	Bridges	10	Cabarrus-Rowan MPO	B-5123	Region E											COMPLETE
CABARRUS	SR 1132 (MIAMI CHURCH ROAD)	NCDOT	REPLACE BRIDGE 120137 OVER DUTCH BUFFALO CREEK.	0.25	Highway	Bridges	10	Cabarrus-Rowan MPO	B-5375	Division 10	BGOFF					2022	\$1,573,000			\$1,573,000	UNDER CONSTRUCTION.
UNION	SR 1681 (OLD CAMDEN ROAD)	NCDOT	REPLACE BRIDGE 890021 OVER STEWART'S CREEK.	0.25		Bridges	10	Charlotte Regional TPO	B-5376	Division 10	BGOFF	2024	\$210,000			2028	\$2,100,000				RIGHT-OF-WAY IN PROGRESS.
UNION	SR 2111 (BELK MILL ROAD)	NCDOT	REPLACE BRIDGE 890129 OVER LANES CREEK. REPLACE BRIDGE 120057 AND BRIDGE 120059 OVER IRISH	0.25	Highway	Bridges	10	Rocky River RPO	B-5806	Division 10	BGOFF		4			2022	\$1,242,000				UNDER CONSTRUCTION.
CABARRUS	US 29 US 601	NCDOT	BUFFALO CREEK. REPLACE BRIDGE 030075 OVER NORTH FORK JONES	0.25	Highway	Bridges	10	Cabarrus-Rowan MPO	B-5808	Region E	BFP, NHPB	2021	\$255,000	2021	\$1,156,000	2023	\$10,100,000				UNDER CONSTRUCTION.
ANSON	SR 1142 (CITY POND ROAD)	NCDOT	CREEK.	0.25	Highway	Bridges	10	Rocky River RPO	B-5809	Division 10	BGOFF	2020	\$105,000			2022	\$1,180,000				UNDER CONSTRUCTION.
STANLY ANSON	SR 1434 (ROGERS ROAD) SR 1634 (GRASSY ISLAND ROAD)	NCDOT NCDOT	REPLACE BRIDGE 830042 OVER BIG BEAR CREEK. REPLACE BRIDGE 030007 OVER BROWN CREEK. NC FLAP	0.25	Highway Highway	Bridges Bridges	10	Rocky River RPO Rocky River RPO	B-5811 B-5817	Division 10 Exempt	BGOFF	2025	\$15,000			2030	\$600,000			\$615,000	STATE MATCHING FUNDS FROM DIVISION 10
UNION	NC 200	NCDOT	DOT 1634(1). REPLACE BRIDGE 890053 OVER STEWARTS CREEK.	0.25		Bridges	10	Charlotte Regional TPO	B-5949	Region E	BFP	2025	\$120,000			2027	\$2,500,000			\$2,620,000	17BP FUNDS. COMPLETED.
MECKLENBURG	SR 1138 WESTBOUND SR 1917 (BETHLEHEM CHURCH	NCDOT	REPLACE BRIDGE 590001 OVER SUGAR CREEK.	0.25		Bridges	10	Charlotte Regional TPO	B-5990	Division 10	BFP	2024	\$174,000	2024	\$174,000		\$4,000,000			\$4,348,000	
STANLY ANSON	ROAD) SR 1812 (DIGGS ROAD)	NCDOT	REPLACE BRIDGE 830102 OVER LONG CREEK. REPLACE BRIDGE 030039 OVER JONES CREEK.	0.25	Highway Highway	Bridges Bridges	10 10	Rocky River RPO Rocky River RPO	B-6046 B-6048	Division 10 Division 10	BGOFF BGOFF	2022	\$145,000 \$355,000			2024 2027	\$1,700,000 \$1,900,000				RIGHT-OF-WAY IN PROGRESS. RIGHT-OF-WAY IN PROGRESS.
CABARRUS	NC 49	NCDOT	PRINCE CIRCLE TO WEST OF GENERAL SERVICES DRIVE SW. CONVERT EXISTING FULL ACCESS CROSSOVER TO REDUCED CONFLICT INTERSECTION WITH LEFTOVERS AND SIGNALIZED U-TURN LEFTOVERS.	0.25	Highway	Economic Development	10	Cabarrus-Rowan MPO	HE-0015	Division 10	0, Т	2023	\$333,000			2023	\$4,091,000			\$4,091,000	THIS IS AN ECONOMIC DEVELOPMENT PROJECT FOR KROGER. "O" FUNDS REPRESENT DEVELOPER CONTRIBUTION OF \$2,090,841.
STANLY	VARIOUS	NCDOT	VARIOUS IMPROVEMENTS AROUND TOWN OF OAKBORO.	3.4	Highway	Economic Development	10	Rocky River RPO	R-5965												THIS IS AN ECONOMIC DEVELOPMENT PROJECT FOR CHARLOTTE PIPE - UNDER CONSTRUCTION. TOTAL AWARD AMOUNT = \$4,400,279
STANLY	VARIOUS	NCDOT	NC 205/SR 1108 (LIGHTHOUSE ROAD)/SR 1109 (BUSTER ROAD) INTERSECTION AND SR 1110 (SWIFT ROAD) AT CHARLOTTE PIPE FACILITY. IMPROVE INTERSECTIONS.	0.5	Highway	Economic Development	10	Rocky River RPO	R-5965A	Division 10	Т	2021	\$120,000			2021	\$2,405,000				THIS IS AN ECONOMIC DEVELOPMENT PROJECT FOR CHARLOTTE PIPE - UNDER CONSTRUCTION.
STANLY	VARIOUS	NCDOT	SR 1107 (SILVER ROAD)/SR 1108 (LIGHTHOUSE ROAD) AND SR 1107 (SILVER ROAD)/SR 1110 (SWIFT ROAD) INTERSECTIONS. IMPROVE INTERSECTIONS. SR 1107 (SILVER ROAD), SR 1108 (LIGHTHOUSE ROAD) AND SR 1110 (SWIFT ROAD). VARIOUS ROADWAY IMPROVEMENTS INCLUDING FULL DEPTH RECLAMATION.		Highway	Economic Development	10	Rocky River RPO	R-5965B	Division 10	Т	2021	\$250,000			2023	\$1,586,000				THIS IS AN ECONOMIC DEVELOPMENT PROJECT FOR CHARLOTTE PIPE - UNDER CONSTRUCTION.
MECKLENBURG	NC 16 (BROOKSHIRE BOULEVARD)	NCDOT	NC 16 (BROOKSHIRE BOULEVARD) AT SR 2004 (MOUNT HOLLY HUNTERSVILLE ROAD). CONSTRUCT INTERSECTION IMPROVEMENTS.	0.5	Highway	Economic Development	10	Charlotte Regional TPO	U-6084	Region E	Т					2018	\$1,963,000			\$1,963,000	THIS IS AN ECONOMIC DEVELOPMENT PROJECT FOR CORNING OPTICAL COMMUNICATIONS - COMPLETE.

			BASIC PROJECT INFORMATION	N									FIS	CAL YEAR PROJECT PHA	ASE SCHEDULED TO :	START				
COUNTY(S)	ROUTE/CITY	RESPONSIBLE AGENCY	DESCRIPTION	LENGTH (MILES)	MODE	FUNDING PROGRAM	DIVISION(S)	MPOs/RPOs	PROJECT ID	STI CATEGORY FUNDED	FUNDING SOURCE (SEE FUNDING SOURCES TAB FOR MORE INFO)	RIGHT-OF-WAY PROJECTED SCHEDULE TOTAL REMAINING FUNDS NEEDED FOR RIGHT-OF-WAY	UTILITIES PROJECTED SCHEDULE	TOTAL REMAINING FUNDS NEEDED FOR UTILITIES	CONSTRUCTION PROJECTED SCHEDULE	TOTAL REMAINING FUNDS NEEDED FOR CONSTRUCTION		TOTAL REMAINING FUNDS FOR OTHER ACTIVITIES	TOTAL REMAINING FUNDS NEEDED	COMMENT
CABARRUS	VARIOUS	KANNAPOLIS	EXTEND LEFT TURN LANE AT NC 73 AND SR 1430, CONSTRUCT RIGHT AND LEFT TURN AT ACCESS ROAD ON NC 73. CONSTRUCT ROUNDABOUT AT SR 1620 AND SR 1621 (BARR ROAD). CONSTRUCT 200 FEET SB ON-RAMP RIGHT TURN LANE AT I-85 AND EXTEND STORAGE TO NB OFF RAMP	,	Highway	Economic Development	10	Cabarrus-Rowan MPO	U-6098	Division 10	Т				2019	\$1,450,000			\$1,450,000	ECONOMIC DEVELOPMENT PROJECT FOR AMAZON - UNDER CONSTRUCTION.
MECKLENBURG	I-277	NCDOT	I-77 TO EAST 10TH STREET. RESURFACING AND BRIDGE REHABILITATION.	3.5	Highway	Interstate Maintenance	10	Charlotte Regional TPO	I-5746											
MECKLENBURG	I-277 (BELK FRWY)	NCDOT	I-77 TO EAST STONEWALL STREET. BRIDGE REHABILITATION.		Highway	Interstate Maintenance	10	Charlotte Regional TPO	I-5746A	Statewide Mobility										COMPLETE
MECKLENBURG	I-277 (BELK FRWY)	NCDOT	EAST STONEWALL STREET TO EAST 10TH STREET. BRIDGI REHABILITATION.	iΕ	Highway	Interstate Maintenance	10	Charlotte Regional TPO	I-5746B	Statewide Mobility										COMPLETE
MECKLENBURG	I-277 (BROOKSHIRE FRWY)	NCDOT	I-77 TO EAST 10TH STREET. RESURFACE ROADWAY AND REHABILITATE BRIDGES FROM JOHNSON STREET TO EAST 10TH STREET.		Highway	Interstate Maintenance	10	Charlotte Regional TPO	I-5746C	Statewide Mobility	инрім				2022	\$29,400,000			\$29,400,000	UNDER CONSTRUCTION.
MECKLENBURG	I-77	NCDOT	I-277 TO 0.7 MILE NORTH OF NC 27. PAVEMENT REHABILITATION.	1.11	Highway	Interstate Maintenance	10	Charlotte Regional TPO	1-5769	Statewide Mobility	NHPIM, S(M)				2020	\$17,232,000			\$17,232,000	COMPLETED - GARVEE BOND FUNDING: \$3,038,925 FOR CONSTRUCTION, PAYBACK FY 2020-2034
MECKLENBURG	I-85	NCDOT	CONCRETE PAVEMENT JOINT 0.3 MILES SOUTH OF NC 16 TO CONCRETE PAVEMENT JOINT SOUTH OF SR 1601 (MOORES CHAPEL ROAD). PAVEMENT AND BRIDGE REHABILITATION.	5.24	Highway	Interstate Maintenance	10	Charlotte Regional TPO	I-5770	Statewide Mobility										PROJECT COMBINED WITH I-5796 - UNDER CONSTRUCTION
MECKLENBURG	I-85	NCDOT	0.1 MILE NORTH OF SR 5901 (BILLY GRAHAM PKWY) TO 0.3 MILE SOUTH OF NC 16 AT MILE MARKER 35.93. PAVEMENT REHABILITATION.	2.92	Highway	Interstate Maintenance	10	Charlotte Regional TPO	I-5796	Statewide Mobility										TO BE LET WITH I-5770 - UNDER CONSTRUCTION
MECKLENBURG	I-485	NCDOT	I-85 TO ROCKY RIVER ROAD. PAVEMENT REHABILITATION.	6.06	Highway	Interstate Maintenance	10	Charlotte Regional TPO	I-5798	Statewide Mobility										COMPLETE
MECKLENBURG	I-85	NCDOT	CONCRETE PAVEMENT JOINT AT US 29/NC 49 CONNECTOR TO CONCRETE PAVEMENT JOINT NORTH OF NC 73. PAVEMENT PRESERVATION, STRUCTURE PRESERVATION, MARKERS, AND MARKINGS.	F 13.93	Highway	Interstate Maintenance	10	Charlotte Regional TPO	I-5826	Statewide Mobility	NHPIM, S(M)				2020	\$8,940,000			\$8,940,000	UNDER CONSTRUCTION - I-5860 REMOVED AND COMBINED WITH I-5826. GARVEE BOND FUNDING - \$2M FOR CONSTRUCTION, PAYBACK FY 2020-2034
MECKLENBURG	I-485	NCDOT	I-77 TO NC 49. PAVEMENT REHABILITATION.	56.03	Highway	Interstate Maintenance	10	Charlotte Regional TPO	I-5828	Statewide Mobility	HFB, NHPIM				2029	\$11,950,000			\$11,950,000	\$2.9M IS FROM HIGH VALUE BRIDGE FUNDS
MECKLENBURG	1-85	NCDOT	GASTON COUNTY LINE TO 0.7 MILES NORTH OF GASTON COUNTY LINE. INCLUDES RAMPS FROM GASTON COUNT LINE TO GLENWOOD AVENUE. PAVEMENT REHABILITATION.		Highway	Interstate Maintenance	10	Charlotte Regional TPO	I-5837	Statewide Mobility	NHPIM				2022	\$3,368,000			\$3,368,000	UNDER CONSTRUCTION.
MECKLENBURG	I-85	NCDOT	REHABIILITATE BRIDGES 590203 (I-85 NB) AND 590204 (I-85 SB) OVER SEABOARD COASTLINE RAILROAD.	0.5	Highway	Interstate Maintenance	10	Charlotte Regional TPO	I-5838	Statewide Mobility	NHPIM				2023	\$900,000			\$900,000	UNDER CONSTRUCTION.
MECKLENBURG	I-485	NCDOT	PAVEMENT AND BRIDGE REHABILITATION AT OAKDALE ROAD INTERCHANGE AT MILEMARKER 17.2.	1	Highway	Interstate Maintenance	10	Charlotte Regional TPO	I-5861	Statewide Mobility	NHPIM				2023	\$1,800,000			\$1,800,000	UNDER CONSTRUCTION.
MECKLENBURG	I-485	NCDOT	SR 1786 TO NC 27. BRIDGE REHABILITATION.	0.65	Highway	Interstate Maintenance	10	Charlotte Regional TPO	1-5902	Statewide Mobility	NHPIM				2028	\$1,600,000			\$1,600,000	
MECKLENBURG	I-485	NCDOT	BLAIR ROAD TO IDLEWILD ROAD. PAVEMENT REHABILITATION	6.19	Highway	Interstate Maintenance	10	Charlotte Regional TPO	1-5904	Statewide Mobility	NHPIM, S(M)				2020	\$9,801,000)		\$9,801,000	COMPLETED - GARVEE BOND FUNDING - \$6,049,190 FOR CONSTRUCTION, PAYBACK FY 2020-2034
MECKLENBURG	I-85	NCDOT	0.2 MILE WEST OF NC 16 (BROOKSHIRE BOULEVARD) TO CONCRETE PAVEMENT JOINT AT US 29/NC 49 CONNECTOR. PAVEMENT REHABILITATION.	2	Highway	Interstate Maintenance	10	Charlotte Regional TPO	I-5905	Statewide Mobility	BGDA, NHPIM, S(M)				2021	\$19,588,000			\$19,588,000	COMBINED WITH I-5906. UNDER CONSTRUCTION.
MECKLENBURG, IREDELL	I-77	NCDOT	MILE MARKER 11 TO MILE MARKER 20 AND MILE MARKE 24.5 TO MILE MARKER 37. REHABILITATE PAVEMENT.	ER 21.27	Highway	Interstate Maintenance	10, 12	Charlotte Regional TPO	1-5992	Statewide Mobility										UNDER CONSTRUCTION
MECKLENBURG	I-277 (BROOKSHIRE FREEWAY)	NCDOT	WEST OF I-77 TO EAST OF I-77. BRIDGE REHABILITATION	N. 0.32	Highway	Interstate Maintenance	10	Charlotte Regional TPO	I-6052	Statewide Mobility	BGDA, NHPIM, S(M)				2023	\$16,045,000			\$16,045,000	\$5M IN NHPIM FUNDS SWITCHED WITH \$5N IN BGDA AS PART OF FUND SWAP. UNDER CONSTRUCTION.
MECKLENBURG	CHARLOTTE	CHARLOTTE	INTERSECTION OF TUCKASEEGEE-BERRYHILL-THRIFT ROADS IN CHARLOTTE. CONSTRUCT A TRAFFIC CIRCLE.	0.5	Highway	Locally Selected	10	Charlotte Regional TPO	C-5538	Division 10	CMAQ, L				2021	\$3,676,000			\$3,676,000	COMPLETE; \$1.053M IN STBG-DA SWITCHED FOR CMAQ AS PART OF I-77 PPSL FUND SWAP.
MECKLENBURG, IREDELL, UNION	VARIOUS	NCDOT	PROJECTS TO IMPROVE CONGESTION AND AIR QUALITY IN THE CHARLOTTE REGIONAL TRANSPORTATION PLANNING ORGANIZATION (CRTPO) AREA.		Highway	Locally Selected	10, 12	Charlotte Regional TPO	C-5613	Exempt	CMAQ, L	2020 \$518,00	0		2020	\$3,108,000	2020	\$1,554,000	\$5,180,000	IN PROGRESS.
MECKLENBURG	SR 1138 (ARROWOOD ROAD)	CHARLOTTE	NC 49 (SOUTH TRYON) TO SOUTH BOULEVARD. ITS UPGRADES.		Highway	Locally Selected	10	Charlotte Regional TPO	C-5613BD	Exempt	CMAQ, L				2022	\$614,000			\$614,000	UNDER CONSTRUCTION.
MECKLENBURG	SR 2467 (MALLARD CREEK ROAD)	CHARLOTTE	NC 24 (HARRIS BOULEVARD) TO GOVERNOR HUNT ROAD ITS AND TRAFFIC MANAGEMENT UPGRADES.	D.	Highway	Locally Selected	10	Charlotte Regional TPO	C-5613BE	Exempt	CMAQ, L				2023	\$200,000			\$200,000	UNDER CONSTRUCTION.
MECKLENBURG	NC 115	NCDOT	HICKORY STREET INTERSECTION. IMPROVE INTERSECTION.	0.5	Highway	Locally Selected	10	Charlotte Regional TPO	C-5613J	Exempt	BGDA, CMAQ, L	2022 \$75,00	0		2025	\$3,469,000			\$3,544,000	RIGHT-OF-WAY IN PROGRESS.
MECKLENBURG	US 21	NCDOT	SR 5544 (CATAWBA AVENUE) IN CORNELIUS. CONSTRUC ROUNDABOUTS.	ст	Highway	Locally Selected	10	Charlotte Regional TPO	C-5621	Region E	BA, CMAQ, S(M)	2020 \$2,093,00	0		2024	\$9,344,000	2020	\$1,002,000	\$12,439,000	RIGHT-OF-WAY IN PROGRESS. STBG-DA FUNDS ARE EXEMPT SINCE THEY ARE BEING USED ON AN ELIGIBLE REGIONAL IMPACT PROJECT. BA FUNDS IN EXCESS OF 20% MATCH ON PE AND ROW USED TO MATCH PREVIOUSLY AUTHORIZED FEDERAL FUNDS. PROJECT PART OF 1-77 PPSL FUND SWAP.
UNION	KENSINGTON DRIVE WAXHAW	WAXHAW	NC 16 TO SUNSET HILL ROAD. IMPROVE CORRIDOR.	0.24	Highway	Locally Selected	10	Charlotte Regional TPO	EB-5950	Division 10	BGANY, BGDA, L	2022 \$591,00	0		2025	\$3,818,000			\$4,409,000	RIGHT-OF-WAY IN PROGRESS. \$2.749M IN STBG-DA FUNDS SWAPPED FOR \$2.749M IN STBG-ANYAREA FUNDS ON 5-17-23

			BASIC PROJECT INFORMATION	1										FISC	CAL YEAR PROJECT PH	ASE SCHEDULED TO S	TART				
COUNTY(S)	ROUTE/CITY	RESPONSIBLE AGENCY	DESCRIPTION	LENGTH (MILES)	MODE	FUNDING PROGRAM	DIVISION(S)	MPOs/RPOs	PROJECT ID	STI CATEGORY FUNDED	FUNDING SOURCE (SEE FUNDING SOURCES TAB FOR MORE INFO)	RIGHT-OF-WAY PROJECTED SCHEDULE	TOTAL REMAINING FUNDS NEEDED FOR RIGHT-OF-WAY	UTILITIES PROJECTED SCHEDULE	TOTAL REMAINING FUNDS NEEDED FOR UTILITIES	CONSTRUCTION PROJECTED SCHEDULE	TOTAL REMAINING FUNDS NEEDED FOR CONSTRUCTION	PROJECTED SCHEDULE FOR OTHER ACTIVITIES	TOTAL REMAINING FUNDS FOR OTHER ACTIVITIES	TOTAL REMAINING FUNDS NEEDED	COMMENT
CABARRUS	SR 1394 (POPLAR TENT ROAD)	CONCORD	SR 1449 (HARRIS ROAD) INTERSECTION. CONSTRUCT INTERSECTION IMPROVEMENTS. SR 1394 (POPLAR TENT ROAD) FROM SR 2880 (MOSS DRIVE) TO FULLERTON PLACE DRIVE. WIDEN TO FOUR LANES.	0.5	Highway	Locally Selected	10	Cabarrus-Rowan MPO	HL-0001	Division 10	BGANY, BGDA, L	2025	\$5,520,000			2026	\$7,850,000	2022	\$1,710,000		\$5M IN STBG-DA FUNDS SWITCHED WITH \$5M IN STBG ANYAREA FUNDS AS PART OF FUND SWAP ON 5/31/2022.
MECKLENBURG	REA ROAD	CHARLOTTE	I-485 OUTER LOOP TO WILLIAMS POND LANE. WIDEN TO SIX LANES.	0.73	Highway	Locally Selected	10	Charlotte Regional TPO	HL-0023	Division 10	BA, O, T(DA)	2023	\$820,000			2024	\$6,196,000	2024	\$10,000		OTHER FUNDS PROVIDED BY CITY OF CHARLOTTE. RIGHT-OF-WAY IN PROGRESS. \$5.885M IN 8A FUNDS SWITCHED WITH \$5.885M IN T(DA) FUNDS AS PART OF FUND SWAP 8-29-23.
MECKLENBURG	SR 3468 (WEDDINGTON ROAD)	NCDOT	SR 3440 (MCKEE ROAD) INTERSECTION. CONSTRUCT INTERSECTION IMPROVEMENTS.	0.5	Highway	Locally Selected	10	Charlotte Regional TPO	HL-0024	Division 10	BA, T(DA)	2024	\$2,300,000	2024	\$1,200,000	2027	\$4,723,000	2021	\$1,211,000	\$9,434,000	RIGHT-OF-WAY IN PROGRESS. \$5.923M IN BA FUNDS SWITCHED WITH \$5.923M IN T FOR CON AS PART OF FUND SWAP 8-9-22.
MECKLENBURG	GREYLOCK RIDGE ROAD	NCDOT	EAST JOHN STREET TO TANK TOWN ROAD. CONSTRUCT ROADWAY ON NEW LOCATION.	0.25	Highway	Locally Selected	10	Charlotte Regional TPO	HL-0025	Division 10	BA, T(DA)	2023	\$701,000	2024	\$500,000	2025	\$5,892,000	2022	\$1,016,000	\$8,109,000	RIGHT-OF-WAY IN PROGRESS. \$5.892M IN BA FUNDS SWITCHED WITH \$5.892M IN T(DA) FUNDS AS PART OF FUND SWAP 8-29-23.
MECKLENBURG	VARIOUS	NCDOT	VARIOUS MAINTENANCE ACTIVITIES INCLUDING RESURFACING, TRAFFIC SIGNAL LOOP REPLACEMENT, PAVEMENT RESTRIPING AND MARKERS, AND SIGN REPLACEMENT.		Highway	Locally Selected	10	Charlotte Regional TPO	HL-0038		BGDACV							2022	\$5,000	\$5,000	
MECKLENBURG	US 29/74 (WILKINSON BLVD) AND US 29 (N TRYON ST)	NCDOT	US 29/74 (WILKINSON BLVD) FROM GASTON COUNTY LINE TO FIELD RIDGE ROAD AND US 29 (NORTH TRYON STREET) FROM WEST SUGAR CREEK ROAD TO OLD CONCORD ROAD. RESURFACE ROADWAYS.	3.46	Highway	Locally Selected	10	Charlotte Regional TPO	HL-0038A	Exempt	BGDACV					2022	\$2,596,000			\$2,596,000	COMPLETE.
MECKLENBURG	VARIOUS	NCDOT	REPLACE PAVEMENT MARKINGS AND SNOW PLOWABLE MARKERS.		Highway	Locally Selected	10	Charlotte Regional TPO	HL-0038B	Exempt	BGDACV					2022	\$2,318,000			\$2,318,000	UNDER CONSTRUCTION.
MECKLENBURG	VARIOUS	NCDOT	REPLACE TRAFFIC SIGNAL LOOPS.		Highway	Locally Selected		Charlotte Regional TPO	HL-0038C	Exempt	BGDACV					2022	\$90,000				COMPLETE.
MECKLENBURG	I-485	NCDOT	REPLACE OVERHEAD SIGNS. VARIOUS MAINTENANCE ACTIVITIES INCLUDING		Highway	Locally Selected	10	Charlotte Regional TPO	HL-0038D	Exempt	BGDACV					2022	\$705,000			\$705,000	UNDER CONSTRUCTION.
UNION	VARIOUS	NCDOT	RESURFACING, TRAFFIC SIGNAL LOOP REPLACEMENT, AND PAVEMENT RESTRIPING.		Highway	Locally Selected	10	Charlotte Regional TPO	HL-0039												
UNION	NORTH CHARLOTTE AVENUE AND NEW TOWN ROAD	NCDOT	NORTH CHARLOTTE AVENUE FROM WALNUT STREET TO NC 200 AND NEW TOWN ROAD FROM CUTHBERTSON ROAD TO ENNIS ROAD. RESURFACE ROADWAYS.	3.23	Highway	Locally Selected	10	Charlotte Regional TPO	HL-0039A	Division 10	BGDACV					2022	\$938,000			\$938,000	UNDER CONSTRUCTION.
UNION	VARIOUS VARIOUS	NCDOT NCDOT	REPLACE PAVEMENT MARKINGS. REPLACE TRAFFIC SIGNAL LOOPS.	-	Highway Highway	Locally Selected Locally Selected	10 10	Charlotte Regional TPO Charlotte Regional TPO	HL-0039B HL-0039C	Exempt Exempt	BGDACV BGDACV					2022 2023	\$126,000 \$189,000				COMPLETE. UNDER CONSTRUCTION.
MECKLENBURG	SR 2822 (ROBINSON CHURCH ROAD)	CHARLOTTE	NC 24 TO PLOTT ROAD. WIDEN TO THREE LANES.	0.58	Highway	Locally Selected		Charlotte Regional TPO	HL-0053	Division 10	L, T(DA)					2027	\$12,444,000		\$10,000		\$6.227M IN STBG-DA FUNDS SWITCHED WITH \$6.227M IN STATE TRUST FUNDS "T(DA)" AS PART OF FUND SWAP.
UNION	SR 1357 (POTTER ROAD)	NCDOT	SR 1357 (POTTER ROAD) AND SR 1358 (FOREST LAWN DRIVE). IMPROVE INTERSECTION.	0.5	Highway	Locally Selected	10	Charlotte Regional TPO	HL-0055	Division 10	BGANY, L, O, S, T(DA)	2024	\$643,000			2026	\$1,773,000	2023	\$475,000	\$2,891,000	\$380K IN STBG-DA FUNDS SWITCHED WITH \$380K IN T(DA) FOR PE, \$466K IN STBG-DA FUNDS SWITCHED WITH \$466K IN T(DA) FOR ROW, AND \$1.098M IN STBG-DA FUNDS SWITCHED WITH \$1.098M IN T(DA) FOR CON AS PART OF FUND SWAP. "S" REPRESENTS SPOT SAFETY FUNDS.
MECKLENBURG	NC 115	HUNTERSVILLE	HARVEST POINT DRIVE TO SAM FURR ROAD. IMPROVE CORRIDOR.	0.43	Highway	Locally Selected	10	Charlotte Regional TPO	HL-0056	Exempt	L, T(DA)	2025	\$2,852,000			2027	\$4,938,000	2024	\$751,000	\$8,541,000	\$526K IN STBG-DA FUNDS SWITCHED WITH \$526K IN T(DA) FOR PE, \$1.996M IN STBG-DA FUNDS SWITCHED WITH \$1.996M IN T(DA) FOR ROW, AND \$3.457M IN STBG-DA FUNDS SWITCHED WITH \$3.457M IN T(DA) FOR CON AS PART OF FUND SWAP.
MECKLENBURG	NC 24 WT HARRIS BOULEVARD	CHARLOTTE	SR 2004 (MOUNT HOLLY-HUNTERSVILLE ROAD) TO I-85 NORTH RAMP. INSTALL OVERHEAD STREET LIGHTS.	7.92	Highway	Locally Selected	10	Charlotte Regional TPO	HL-0057	Division 10	BA, L					2024	\$1,525,000	2024	\$10,000	\$1,535,000	
CABARRUS	NC 49	HARRISBURG	SR 1300 (MOREHEAD ROAD) TO CEDAR DRIVE. CONSTRUCT ACCESS MANAGEMENT IMPROVEMENTS.	0.54	Highway	Locally Selected	10	Cabarrus-Rowan MPO	HL-0062	Exempt	BGDA, L	2024	\$955,000	2024	\$382,000	2025	\$6,445,000	2023	\$1,396,000	\$9,178,000	STBG-DA FUNDS ARE EXEMPT AS THE PROJECT IS ELIGIBLE FOR REGIONAL IMPACT FUNDS.
CABARRUS	SR 1173 (CALDWELL ROAD)	HARRISBURG	NC 49 TO US 29. EXTEND ROADWAY APPROXIMATELY 3000 FEET AND IMPROVE INTERSECTION OF SR 1173 (CALDWELL ROAD) AND NC 49.	0.6	Highway	Locally Selected	10	Cabarrus-Rowan MPO	HL-0063	Division 10	BGDA, L	2024	\$1,108,000	2024	\$10,000	2025	\$4,156,000	2023	\$833,000	\$6,107,000	
MECKLENBURG, UNION, IREDELL	VARIOUS	NCDOT	UNALLOCATED CARBON REDUCTION PROGRAM FUNDS IN THE CHARLOTTE REGIONAL TRANSPORTATION PLANNING ORGANIZATION.		Highway	Locally Selected	10, 12	Charlotte Regional TPO	HL-0092	Exempt	CRPDA, L					2023	\$8,440,000			\$8,440,000	
CABARRUS, ROWAN	VARIOUS	NCDOT	UNALLOCATED CARBON REDUCTION PROGRAM FUNDS IN THE CABARRUS-ROWAN PLANNING ORGANIZATION.	N	Highway	Locally Selected	9, 10	Cabarrus-Rowan MPO	HL-0093	Exempt	CRPDA, L					2023	\$270,000			\$270,000	
MECKLENBURG	BEATY STREET	DAVIDSON	MAIN STREET INTERSECTION. IMPROVE INTERSECTION.	0.5	Highway	Locally Selected	10	Charlotte Regional TPO	HL-0111	Exempt	CMAQ, L	2027	\$339,000			2029	\$2,742,000	2025	\$358,000	\$3,439,000	
MECKLENBURG	DEARMON ROAD	CHARLOTTE	BENFIELD ROAD TO BROWNE ROAD. CONSTRUCT COMPLETE STREET IMPROVEMENTS.	0.78	Highway	Locally Selected	10	Charlotte Regional TPO	HL-0112	Division 10	L, T(DA)					2026	\$15,665,000	2024	\$10,000	\$15,675,000	\$5.486M IN STBG-DA FUNDS SWAPPED FOR \$5.486M IN STATE FUNDS ON 5-17-23
MECKLENBURG	LANCASTER HIGHWAY	CHARLOTTE	PROVIDENCE ROAD W. INTERSECTION. IMPROVE	0.5	Highway	Locally Selected	10	Charlotte Regional TPO	HL-0113	Exempt	CMAQ, L					2026	\$1,693,000			\$1,693,000	
UNION	STREET) NC 16 (NORTH BROOME	WAXHAW	INTERSECTION. NORTH CHURCH STREET TO NC 75. WIDEN TO THREE LANES, IMPROVE INTERSECTIONS, ADD SIDEWALKS, AND UPGRADE EXISTING PEDESTRIAN FACILITIES.	0.38	Highway	Locally Selected		Charlotte Regional TPO	HL-0115	Division 10	BGDA, L	2027	\$517,000			2028	\$3,099,000		\$461,000		
	DON'DE CROUE CUITE TO THE		WAXAHAW MARVIN ROAD INTERSECTION. CONSTRUCT					Cl. I. W. D				2000	4			2022	=	2000			
UNION	BONDS GROVE CHURCH ROAD	UNION COUNTY	ROUNDABOUT.	0.5	Highway	Locally Selected	10	Charlotte Regional TPO	HL-0116	Exempt	CMAQ, L	2026	\$595,000			2028	\$4,427,000	2024	\$438,000	\$5,460,000	

			BASIC PROJECT INFORMATION	N										FISC	CAL YEAR PROJECT PHASE SCHEDULED TO	START				
COUNTY(S)	ROUTE/CITY	RESPONSIBLE AGENCY	DESCRIPTION	LENGTH (MILES)	MODE	FUNDING PROGRAM	DIVISION(S)	MPOs/RPOs	PROJECT ID	STI CATEGORY FUNDED	FUNDING SOURCE (SEE FUNDING SOURCES TAB FOR MORE INFO)	RIGHT-OF-WAY PROJECTED SCHEDULE	TOTAL REMAINING FUNDS NEEDED FOR RIGHT-OF-WAY	UTILITIES PROJECTED SCHEDULE	TOTAL REMAINING CONSTRUCTION FUNDS NEEDED PROJECTED FOR UTILITIES SCHEDULE	TOTAL REMAINING FUNDS NEEDED FOR CONSTRUCTION	PROJECTED SCHEDULE FOR OTHER ACTIVITIES		TOTAL REMAINING FUNDS NEEDED	COMMENT
JNION	NC 218	UNION COUNTY	LOVE MILL ROAD INTERSECTION. CONSTRUCT ROUNDABOUT.	0.5	Highway	Locally Selected	10	Charlotte Regional TPO	HL-0117	Exempt	CMAQ, S(M)	2024	\$308,000		2026	\$2,349,000	2023	\$200,000	\$2,857,000	STATE MATCH IS SPOT SAFETY FUND AND HIGH IMPACT-LOW COST FUNDS (CONSTRUCTION ONLY)
MECKLENBURG	STUMPTOWN ROAD	HUNTERSVILLE	ABERFELD ROAD TO NC 115. WIDEN ROADWAY.	0.154	Highway	Locally Selected	10	Charlotte Regional TPO	HL-0118	Region E	L, T(DA)	2025	\$1,980,000		2027	\$4,280,000	2025	\$185,000	\$6,445,000	\$5.156M IN STBG-DA FUNDS SWAPPED FOR \$5.156M IN STATE FUNDS ON 5-17-23
MECKLENBURG, REDELL	I-77	NCDOT	I-485 TO NC 150. CONSTRUCT PEAK PERIOD SHOULDER USE LANES.	16.38	Highway	Locally Selected	10, 12	Charlotte Regional TPO	1-6065	Exempt	BA, BGDA, S(M), T(DA)	2025	\$100,000		2027	\$45,080,00	2020	\$1,820,000	\$47,000,000	PROJECT FUNDED AS PART OF STBG-DA AND BA FUND SWAP FOR CMAQ FUNDS. PROJECT IS EXEMPT AS DA FUNDS ARE BEING USED ON AN ELIGIBLE STATEWIDE MOBILITY PROJECT. \$36.762M IN STBG-DA FUNDS SWITCHED WITH \$36.762M IN STATE TRUST FUNDS "T(DA)" AS PART OF FUND SWAP.
MECKLENBURG, JNION, IREDELL	VARIOUS	NCDOT	STBG-DA IN CHARLOTTE REGIONAL TRANSPORTATION PLANNING ORGANIZATION (CRTPO).		Highway	Locally Selected	10, 12	Charlotte Regional TPO	U-4744	Division 10, 12	BGDA, L				2020	\$256,151,000)		\$256,151,000	
CABARRUS	SR 1445 (DERITA ROAD)	NCDOT	SR 2894 (CONCORD MILLS BOULEVARD) TO AVIATION BOULEVARD. WIDEN TO 4-LANES DIVIDED.	1	Highway	Locally Selected	10	Cabarrus-Rowan MPO	U-4910A	Division 10										UNDER CONSTRUCTION
MECKLENBURG, JNION, IREDELL	VARIOUS	NCDOT	CHARLOTTE REGIONAL TRANSPORTATION PLANNING ORGANIZATION (CRTPO) PLANNING (PL) SUPPLEMENT.		Highway	Locally Selected	10, 12	Charlotte Regional TPO	U-4950	Division 10, 12	BGDA, L						2020	\$16,404,000	\$16,404,000	FORMERLY U-9999C - IN PROGRESS
CABARRUS, ROWAN	VARIOUS	NCDOT	STBG-DA IN THE CABARRUS-ROWAN METROPOLITAN PLANNING ORGANIZATION (MPO) AREA.		Highway	Locally Selected	9, 10	Cabarrus-Rowan MPO	U-5614	Division 9, 10	BGDA, L				2020	\$37,769,000)		\$37,769,000	\$6M STBG-ANY AREA PROVIDED AS PART OF FUND SWAP
MECKLENBURG	CORNELIUS NC 115	NCDOT	POTTS STREET. CONSTRUCT IMPROVEMENTS.		Highway	Locally Selected	10	Charlotte Regional TPO	U-5873	Exempt	BA, CMAQ, S(M)	2018	\$2,924,000		2024	\$3,192,00	2020	\$100,000	\$6,216,000	RIGHT-OF-WAY IN PROGRESS. STBG-DA FUNDS ARE EXEMPT SINCE THEY ARE BEING USED ON AN ELIGIBLE REGIONAL IMPACT PROJECT. ADDITIONAL FUNDING FOR PRELIMINARY ENGINEERING AND RIGHT-OF- WAY TO COVER ANTICIPATED EXPENDITURES. PROJECT PART OF 1-77 PPSL FUND SWAP.
MECKLENBURG	NORTH UNIVERSITY RESEARCH PARK I-85 OVERPASS	CHARLOTTE	SR 2722 (LOUIS ROSE PLACE) TO DOUG MAYES PLACE. CONSTRUCT NEW ROUTE.	0.3	Highway	Locally Selected	10	Charlotte Regional TPO	U-5874	Division 10	BGANY, BGDA, L, O	2020	\$3,500,000		2024	\$31,324,000			\$34,824,000	UNDER CONSTRUCTION; OTHER FUNDS PROVIDED BY THE CITY OF CHARLOTTE; \$1.750M IN CMAQ FUNDS PREVIOUSLY AUTHORIZED REPLACED WITH STBG-DA FUNDS, AS PROJECT IS NOT ELIGIBLE FOR CMAQ FUNDS. ADDITIONAL FUNDING FOR ROW TO COVER ANTICIPATED EXPENDITURES.
MECKLENBURG	SR 2112 (LAKEVIEW ROAD)	CHARLOTTE	REAMES ROAD TO NC 115. UPGRADE ROADWAY.	2.1	Highway	Locally Selected	10	Charlotte Regional TPO	U-5905											SEGMENTS A AND B TO BE LET TOGETHER. STBG-DA FUNDS ON SEGMENT B ARE EXEMPT SINCE THEY ARE BEING USED ON AN ELIGIBLE REGIONAL IMPACT PROJECT.
MECKLENBURG	SR 2112 (LAKEVIEW ROAD)	CHARLOTTE	REAMES ROAD TO NC 115. UPGRADE ROADWAY.	1.72	Highway	Locally Selected	10	Charlotte Regional TPO	U-5905A	Division 10	BA, BGDA				2021	\$8,661,00)		\$8,661,000	RIGHT-OF-WAY IN PROGRESS
MECKLENBURG	SR 2112 (LAKEVIEW ROAD)	CHARLOTTE	IMPROVE INTERSECTIONS OF SR 2112 (LAKEVIEW ROAD)/NC 24 (HARRIS BOULEVARD) AND SR 2112 (LAKEVIEW ROAD)/US 21 (STATESVILLE ROAD).	1	Highway	Locally Selected	10	Charlotte Regional TPO	U-5905B	Exempt	BA, BGDA				2021	\$3,162,000)		\$3,162,000	
MECKLENBURG	CHAPEL ROAD) SR 2195 (TORRENCE	NCDOT	SR 5544 (WEST CATAWBA AVENUE) IN CORNELIUS. INTERSECTION IMPROVEMENTS.	0.5	Highway	Locally Selected	10	Charlotte Regional TPO	U-5906	Division 10	BA, T, T(DA)	2020	\$11,153,000		2025	\$3,648,000	2017	\$2,041,000	\$16,842,000	UNDER CONSTRUCTION. ADDITIONAL FUNDING FOR PRELIMINARY ENGINEERING AND RIGHT-OF-WAY TO COVER ANTICIPATED EXPENDITURES. \$8.644M IN STBG-DA AND \$829K IN BA SWITCHED FOR CMAQ AS PART OF 1-77 PPSL FUND SWAP.
MECKLENBURG	DAVIDSON	NCDOT	POTTS-SLOAN-BEATTY CONNECTOR. CONSTRUCT ROADWAY ON NEW LOCATION.	1.73	Highway	Locally Selected	10	Charlotte Regional TPO	U-5907	Division 10	BA, L, T(DA)	2020	\$1,048,000		2024	\$10,840,000	2021	\$430,000	\$12,318,000	RIGHT-OF-WAY IN PROGRESS. FUNDING IS SUBJECT TO ROADS BEING ADDED TO STATE MAINTAINED SYSTEM. ADDITIONAL FUNDS FOR PRELIMINARY ENGINEERING AND RIGHT- OF-WAY TO COVER ANTICIPATED EXPENDITURES. 5981K OF T(DA) FUNDS SWITCHED FOR \$981K IN BA FUNDS ON U- 5907.
MECKLENBURG	HUNTERSVILLE	HUNTERSVILLE	MAIN STREET, NC 115 (OLD STATESVILLE ROAD)/SR 2004 (MOUNT HOLLY-HUNTERSVILLE ROAD) TO SOUTH OF RAMAH CHURCH ROAD. WIDEN AND REALIGN.	1	Highway	Locally Selected	10	Charlotte Regional TPO	U-5908											RIGHT-OF-WAY IN PROGRESS; SEGMENTS A & B TO BE LET TOGETHER. STBG-DA FUNDS ON SEGMENT B ARE EXEMPT AS THEY ARE BEING USED ON AN ELIGIBLE REGIONAL IMPACT PROJECT. ADD'L FUNDING FOR ROW TO COVER ANTICIPATED EXPENDITURES. BGANY USED AS PART OF FUND SWAP.
MECKLENBURG	HUNTERSVILLE	HUNTERSVILLE	MAIN STREET, NC 115 (OLD STATESVILLE ROAD)/SR 2004 (MOUNT HOLLY-HUNTERSVILLE ROAD) TO SOUTH OF RAMAH CHURCH ROAD. WIDEN AND REALIGN.	1.02	Highway	Locally Selected	10	Charlotte Regional TPO	U-5908A	Division 10	BGANY, BGDA, L	2020	\$825,000		2021	\$4,653,00			\$5,478,000	under construction.
MECKLENBURG	HUNTERSVILLE	HUNTERSVILLE	INSTALL ROUNDABOUTS AT INTERSECTIONS OF NC 115/REALIGNED MAIN STREET (SOUTH OF SR 2439 (RAMAH CHURCH ROAD)) AND NC 115/SR 2004 (MOUNT HOLLY-HUNTERSVILLE ROAD).	0.5	Highway	Locally Selected	10	Charlotte Regional TPO	U-5908B	Exempt	BGANY, BGDA, L	2020	\$2,472,000		2021	\$12,249,000	0		\$14,721,000	UNDER CONSTRUCTION.

			BASIC PROJECT INFORMATION	N									_	FISC	CAL YEAR PROJECT PHA	ASE SCHEDULED TO	START		_		
COUNTY(S)	ROUTE/CITY	RESPONSIBLE AGENCY	DESCRIPTION	LENGTH (MILES)	MODE	FUNDING PROGRAM	DIVISION(S)	MPOs/RPOs	PROJECT ID	STI CATEGORY FUNDED	FUNDING SOURCE (SEE FUNDING SOURCES TAB FOR MORE INFO)	RIGHT-OF-WAY PROJECTED SCHEDULE	TOTAL REMAINING FUNDS NEEDED FOR RIGHT-OF-WAY	UTILITIES PROJECTED SCHEDULE	TOTAL REMAINING FUNDS NEEDED FOR UTILITIES	CONSTRUCTION PROJECTED SCHEDULE	TOTAL REMAINING FUNDS NEEDED FOR CONSTRUCTION	PROJECTED SCHEDULE FOR OTHER ACTIVITIES	TOTAL REMAINING FUNDS FOR OTHER ACTIVITIES	TOTAL REMAINING FUNDS NEEDED	COMMENT
UNION	INDIAN TRAIL	INDIAN TRAIL	UNIONVILLE-INDIAN TRAIL ROAD AND SARDIS ROAD. CONSTRUCT INTERSECTION IMPROVEMENTS.	0.5	Highway	Locally Selected	10	Charlotte Regional TPO	U-5987	Division 10	BGDA, CMAQ, L	2020	\$25,000			2020	\$3,796,000			\$3,821,000	COMPLETE. \$1.68M IN STBG-DA SWITCHED FOR CMAQ AS PART OF 1-77 PPSL FUND SWAP. ADDITIONAL FUNDING FOR PE AND RIGHT-OF-WAY TO COVER ANTICIPATED EXPENDITURES.
MECKLENBURG	NC 51	NCDOT	PARK ROAD TO CARMEL ROAD IN PINEVILLE. CONSTRUC ACCESS MANAGEMENT IMPROVEMENTS.	1.46	Highway	Locally Selected	10	Charlotte Regional TPO	U-6086	Exempt	BGANY, L					2026	\$7,553,000			\$7,553,000	PE AND ROW FUNDED UNDER W-5710R; \$5.643M IN BGANY USED AS PART OF FUND SWAP
UNION	WESLEY CHAPEL	NCDOT	POTTER ROAD AT WESLEY CHAPEL ROAD. CONSTRUCT ROUNDABOUT.		Highway	Locally Selected	10	Charlotte Regional TPO	U-6087	Division 10	BGDA, CMAQ, L, S(M)					2024	\$1,880,000			\$1,880,000	UNDER CONSTRUCTION. STATE MATCH IS SPOT MOBILITY FUNDS FROM THE HIGHWAY FUND. ADDITIONAL FUNDING FOR PE AND RIGHT-OF-WAY TO COVER ANTICIPATED EXPENDITURES. CURRENT MATCH FOR PE EXCEEDS FEDERAL AGREEMENT. PROJECT PART OF 1-77 FUND SWAP.
UNION	MARVIN	NCDOT	NEW TOWN ROAD AT MARVIN ROAD. CONSTRUCT ROUNDABOUT.		Highway	Locally Selected	10	Charlotte Regional TPO	U-6088	Division 10	BGDA, CMAQ, L, S(M)					2023	\$1,943,000			\$1,943,000	UNDER CONSTRUCTION. STATE MATCH FOR CONSTRUCTION IS A COMBINATION OF SPOT SAFETY FUNDS (\$121,000), SMALL CONSTRUCTION (\$66,610), AND CONTINGENCY FUNDS (\$105,000). PROJECT PART OF I-77 PPSL FUND SWAP.
UNION	WEDDINGTON	NCDOT	WEDDINGTON-MATTHEWS ROAD AT TILLEY MORRIS ROAD. CONSTRUCT ROUNDABOUT.		Highway	Locally Selected	10	Charlotte Regional TPO	U-6090	Division 10	CMAQ, L, S(M)	2020	\$261,000			2022	\$2,443,000	2020	\$391,000	\$3,095,000	UNDER CONSTRUCTION. STATE MATCH IS SPOT SAFETY FUNDS FROM THE HIGHWAY FUND. ADDITIONAL FUNDING FOR PRELIMINARY ENGINEERING AND RIGHT-OF-WAY TO COVER ANTICIPATED EXPENDITURES. \$1.988M IN STBG-DA SWITCHED FOR CMAQ AS PART OF 1-77 PPSL FUND SWAP.
UNION	STALLINGS	NCDOT	WEDDINGTON-MATTHEWS ROAD AT CHESTNUT LANE. CONSTRUCT ROUNDABOUT.		Highway	Locally Selected	10	Charlotte Regional TPO	U-6091	Division 10	CMAQ, L, O, S(M)	2020	\$450,000			2022	\$2,425,000	2020	\$375,000	\$3,250,000	COMPLETE. STATE MATCH IS SPOT SAFETY FUNDS FROM THE HIGHWAY FUND. ADDITIONAL FUNDING FOR PE AND ROW TO COVER ANTICIPATED EXPENDITURES. OTHER FUNDS PROVIDED BY DEVELOPEL. LOCAL FUNDS PROVIDED BY STALLINGS AND UNION COUNTY PER AGREEMENT.
MECKLENBURG	DAVIDSON	NCDOT	DAVIDSON-CONCORD ROAD AT ROBERT WALKER DRIVE. CONSTRUCT ROUNDABOUT.		Highway	Locally Selected	10	Charlotte Regional TPO	U-6092	Exempt	BGDA, CMAQ, L	2022	\$795,000			2025	\$2,472,000	2020	\$150,000	\$3,417,000	RIGHT-OF-WAY IN PROGRESS. ADDITIONAL FUNDING FOR PRELIMINARY ENGINEERING TO COVER ANTICIPATED EXPENDITURES. \$1.206M IN STBG-DA SWITCHED FOR CMAQ AS PART OF 1-77 PPSL FUND SWAP.
MECKLENBURG	CORNELIUS	NCDOT	SR 2415 (BAILEY ROAD), POOLE PLACE DRIVE TO US 21 (STATESVILLE ROAD). CONSTRUCT ROADWAY ON NEW LOCATION.	0.35	Highway	Locally Selected	10	Charlotte Regional TPO	U-6105	Division 10	BGANY, BGDA, L	2023	\$2,064,000			2026	\$4,633,000			\$6,697,000	RIGHT-OF-WAY IN PROGRESS. \$3M IN BGANY USED AS PART OF FUND SWAP
MECKLENBURG	HUNTERSVILLE	HUNTERSVILLE	SR 2136 (GILEAD ROAD), SR 2120 (MCCOY ROAD) TO WYNFIELD CREEK PARKWAY. WIDEN ROADWAY TO 4- LANES DIVIDED.	0.47	Highway	Locally Selected	10	Charlotte Regional TPO	U-6106	Division 10	BGANY, BGDA, L	2022	\$3,134,000			2025	\$10,684,000			\$13,818,000	RIGHT-OF-WAY IN PROGRESS. \$8.750M IN BGANY USED AS PART OF FUND SWAP 12/20. 4-25-2022: \$1.343M IN STBG-DA FUNDS SWITCHED WITH \$1.343M IN BG-ANY AS PART OF FUND SWAP.
UNION	NC 84	NCDOT	SR 1007 (ROCKY RIVER ROAD) INTERSECTION. CONSTRUCT INTERSECTION IMPROVEMENTS	0.5	Highway	Locally Selected	10	Charlotte Regional TPO	U-6246	Exempt	BGDA, L, S(M), T(DA)	2024	\$350,000			2026	\$2,080,000	2022	\$200,000	\$2,630,000	STBG-DA FUNDS ARE EXEMPT SINCE THEY ARE BEING USED ON AN ELIGIBLE REGIONAL IMPACT PROJECT. LOCAL MATCH IS \$50K FROM THE CITY OF MONOROE AND \$50K FROM UNION COUNTY. STATE MATCH IS SPOT MOBILITY FUNDS.
UNION	NC 84	NCDOT	SR 1162 (POTTER ROAD) INTERSECTION. IMPROVE INTERSECTON.	0.5	Highway	Locally Selected	10	Charlotte Regional TPO	U-6247	Exempt	BGDA, L, S(M), T(DA)	2025	\$270,000			2026	\$2,555,000	2021	\$363,000	\$3,188,000	"S(M)" FUNDS REPRESENT SPOT MOBILITY FUNDS, STBG-DA FUNDS ARE EXEMPT AS THEY ARE BEING USED ON AN ELIGIBLE REGIONAL IMPACT PROJECT.
UNION	NC 75	NCDOT	SR 1111 (OLD PROVIDENCE ROAD) INTERSECTION. CONSTRUCT INTERSECTION IMPROVEMENTS.	0.5	Highway	Locally Selected	10	Charlotte Regional TPO	U-6248	Exempt	L, T(DA)	2025	\$1,598,000			2026	\$3,543,000	2021	\$200,000	\$5,341,000	STBG-DA FUNDS ARE EXEMPT AS THEY ARE BEING USED ON AN ELIGIBLE REGIONAL IMPACT PROJECT.
MECKLENBURG	MICHAEL BAKER ROAD	CHARLOTTE	REPLACE BRIDGE 590210 OVER BRIAR CREEK IN CHARLOTTE.	0.25	Highway	Municipal Bridge	10	Charlotte Regional TPO	B-5378	Division 10											PROJECT ADMINISTERED BY CITY OF CHARLOTTE - MUNICIPAL BRIDGE. UNDER CONSTRUCTION
MECKLENBURG	SARDIS LANE	CHARLOTTE	REPLACE BRIDGE 590433 OVER MCALPINE CREEK.	0.25	Highway	Municipal Bridge	10	Charlotte Regional TPO	B-5930	Division 10	BGOFF, L					2021	\$2,000,000			\$2,000,000	PROJECT ADMINISTERED BY CITY OF CHARLOTTE
MECKLENBURG	MORRIS FIELD DRIVE	CHARLOTTE	REPLACE BRIDGE 590443 OVER SOUTHERN RAILROAD.	0.25	Highway	Municipal Bridge	10	Charlotte Regional TPO	B-5931	Division 10	BGOFF, L					2024	\$2,750,000			\$2,750,000	UNDER CONSTRUCTION. PLANNING/DESIGN BY CITY OF CHARLOTTE.
ANSON	WADESBORO	WADESBORO	REPLACE BRIDGE 030316 ON BURNS STREET OVER LAMPLEY CREEK.	0.25	Highway	Municipal Bridge	10	Rocky River RPO	B-5988	Division 10	BGOFF, L	2021	\$169,000			2022	\$1,211,000			\$1,380,000	UNDER CONSTRUCTION. PLANNING/DESIGN BY TOWN OF WADESBORO.
CABARRUS, ROWAN	VARIOUS	CONCORD	PROJECTS TO IMPROVE CONGESTION AND AIR QUALITY IN THE CABARRUS-ROWAN MPO.		Highway	Other	9, 10	Cabarrus-Rowan MPO	C-5603	Exempt	CMAQ, L	2020	\$309,000			2020	\$1,848,000	2020	\$927,000	\$3,084,000	IN PROGRESS
CABARRUS	SR 1643 (BETHPAGE ROAD)	KANNAPOLIS	SR 1008 (SOUTH MAIN STREET) TO LEONARD AVENUE AND FROM WESTGREEN DRIVE TO KLONDALE AVENUE II KANNAPOLIS. CONSTRUCT SIDEWALKS	N	Highway	Other	10	Cabarrus-Rowan MPO	C-5603F	Exempt	CMAQ, L	2023	\$117,000			2025	\$2,365,000			\$2,482,000	

			BASIC PROJECT INFORMATION											FISC	CAL YEAR PROJECT PHA	ASE SCHEDULED TO S	TART				
COUNTY(S)	ROUTE/CITY	RESPONSIBLE AGENCY	DESCRIPTION	LENGTH (MILES)	MODE	FUNDING PROGRAM	DIVISION(S)	MPOs/RPOs	PROJECT ID	STI CATEGORY FUNDED	FUNDING SOURCE (SEE FUNDING SOURCES TAB FOR MORE INFO)	RIGHT-OF-WAY	TOTAL REMAINING FUNDS NEEDED FOR RIGHT-OF-WAY	UTILITIES PROJECTED SCHEDULE	TOTAL REMAINING FUNDS NEEDED FOR UTILITIES	CONSTRUCTION PROJECTED SCHEDULE	TOTAL REMAINING FUNDS NEEDED FOR CONSTRUCTION	PROJECTED SCHEDULE FOR OTHER ACTIVITIES	TOTAL REMAINING FUNDS FOR OTHER ACTIVITIES	TOTAL REMAINING FUNDS NEEDED	COMMENT
CABARRUS	US 601	CONCORD	FLOWES STORE ROAD TO ZION CHURCH ROAD AND AT THE US 601 AND FLOWES STORE ROAD INTERSECTION		Highway	Other	10	Cabarrus-Rowan MPO	C-5603I	Exempt	CMAQ, L	2024	\$250,000			2024	\$1,145,000			\$1,395,000	RIGHT-OF-WAY IN PROGRESS.
UNION	VARIOUS	NCDOT	PROJECTS TO IMPROVE CONGESTION AND AIR QUALITY IN THE ROCKY RIVER RPO.		Highway	Other	10	Rocky River RPO	C-5617	Exempt	CMAQ, L	2020	\$6,000			2020	\$38,000	2020	\$18,000	\$62,000	
RICHMOND, RUTHERFORD, MECKLENBURG, BRUNSWICK, BUNCOMBE, UNION	US 74	NCDOT	I-40 IN ASHEVILLE TO I-140 IN WILMINGTON. IMPLEMENT BROADBAND, ITS, AND RESILIENCY IMPROVEMENTS.	T 279.24	. Highway	Other	3, 6, 8, 10, 12, 13, 14	Lumber River RPO, Cape Fear RPO, Gaston-Cleveland-Lincoln MPO, Foothills RPO, French Broad River MPO, Rocky River RPO, Charlotte Regional TPO, Wilmington Urban Area MPO	HO-0002												DP REPRESENTS FEDERAL INFRA GRANT FUNDS.
CLEVELAND, POLK, GASTON, HENDERSON, RUTHERFORD, MECKLENBURG, BUNCOMBE	US 74	NCDOT	I-40 IN ASHEVILLE TO I-77 AT I-485 (SOUTH) IN CHARLOTTE. INSTALL BROADBAND.	123.09	Highway	Other	10, 12, 13, 14	Gaston-Cleveland-Lincoln MPO, Foothills RPO, French Broad River MPO, Charlotte Regional TPO	HO-0002A	Statewide Mobility	HSIP					2021	\$18,435,000			\$18,435,000	UNDER CONSTRUCTION. LETTING TO BE COMBINED WITH R-5777D, I-5986C, HO- 0002B, AND HO-0002C.
ANSON, ROBESON, RICHMOND, SCOTLAND, UNION	US 74	NCDOT	EASTERN END OF MONROE BYPASS TO 1-95 IN LUMBERTON. INSTALL BROADBAND AND ITS COMPONENTS INCLUDING CONNECTIONS TO SIGNAL SYSTEMS, DMS, AND CCTV.	86.48	Highway	Other	6, 8, 10	Lumber River RPO, Rocky River RPO, Charlotte Regional TPO	НО-0002В	Statewide Mobility	HSIP					2021	\$14,216,000			\$14,216,000	UNDER CONSTRUCTION. LETTING TO BE COMBINED WITH R-5777D, I-5986C, HO-0002A, AND HO-0002C. UNDER CONSTRUCTION.
COLUMBUS, ROBESON, ANSON, SCOTLAND, RICHMOND, BRUNSWICK, UNION	US 74	NCDOT	EASTERN END OF MONROE BYPASS TO I-140 IN WILMINGTON. VULNERABILITY ASSESSMENTS, INSTALLATION OF FLOOD GAUGES, AND FLOOD MONITORING.	156.15	Highway	Other	3, 6, 8, 10	Lumber River RPO, Cape Fear RPO, Rocky River RPO, Charlotte Regional TPO, Wilmington Urban Area MPO	HO-0002D	Statewide Mobility	DP, T							2022	\$2,200,000	\$2,200,000	
MECKLENBURG, WAKE, GUILFORD, FORSYTH, DURHAM, CABARRUS, GASTON, JOHNSTON, UNION, CATAWBA, DAVIDSON, IREDELL, ORANGE, ROWAN, NASH, DAVIE, EDGECOMBE, GRANVILLE, HAYWOOD	VARIOUS	NCDOT	NCDOT TRAFFIC SYSTEMS OPERATIONS. INSTALL STATEWIDE ITS DEVICE OPERATIONS.		Highway	Other	4, 5, 7, 9, 10, 12, 14	Charlotte Regional TPO, Capital Area MPO, Durham-Chapel Hill-Carrboro MPO, Winston-Salem Urban Area MPO, Greabsboro Urban Area MPO, Cabarrus-Rowan MPO, High Point Urban Area MPO, Gaston-Cleveland-Lincoln MPO, Greater Hickory MPO, Rocky Mount Urban Area MP	HO-0005	Exempt	CMAQ, S(M)					2022	\$21,605,000			\$21,605,000	UNDER CONSTRUCTION.
MECKLENBURG, WAKE, GUILFORD, FORSYTH, DURHAM, CABARRUS, GASTON, JOHNSTON, UNION, CATAWBA, DAVIDSON, IREDELL, ORANGE, ROWAN, LINCOLIN, NASH, CHATHAM, DAVIE, EDGECOMBE, FRANKLIN, GRANVILLE, HAYWOOD, PERSON, SWAIN	NORTH CAROLINA DEPARTMENT OF ENVIRONMENT AND NATUR	NCDOT	NORTH CAROLINA AIR AWARENESS OUTREACH PROGRAM TO PROVIDE EDUCATION AND PRODUCE DAILY AIR QUALITY FORECAST.	А	Highway	Other	4, 5, 7, 8, 9, 10 12, 14	Charlotte Regional TPO, Capital Area MPO, Durham-Chapel Hill-Carrboro MPO, Cabarrus-Rowan MPO, Wishon-Salem Urban Area MPO, Gaston-Cleveland-Lincoln MPO, Greensboro Urban Area MPO, High Point Urban Area MPO, High Point Urban Area Teath Capital MPO, Kerr-Tar RPO, Rocky Mount	HO-0009	Exempt	CMAQ, L, S							2022	\$1,604,000	\$1,604,000	"S" FUNDING REFLECTS PARTICIPATION BY DAQ - IN PROGRESS
WAKE, IREDELL, MECKLENBURG, ROWAN, CLEVELAND, UNION, CABARRUS, GASTON, JOHNSTON, DURHAM, LINCOLN, FRANKLIN, ORANGE, CHATHAM, GRANVILLE, HARNETT	STATEWIDE TRAFFIC OPERATIONS	NCDOT	IMPLEMENT STATEWIDE TRAFFIC OPERATIONS ACTIVITIES SUCH AS TRAFFIC MANAGEMENT CENTERS, TRAVELER INFORMATION, INTELLIGENT TRANSPORTATION SYSTEMS (ITS), AND TRAFFIC INCIDENT AND EVENT MANAGEMENT IN THE TRIANGLE AND METROLINA AREAS.	,	Highway	Other	4, 5, 6, 7, 8, 9, 10, 12	Capital Area MPO, Charlotte Regional TPO, Gaston-Cleveland- 'Lincoln MPO, Cabarrus-Rowan MPO, Durham-Chapel Hill- Carrboro MPO	HO-0010A	Statewide Mobility	CRPANY, S(M)							2023	\$4,000,000	\$4,000,000	
MECKLENBURG	I-85	NCDOT	I-485 INTERCHANGE WEST OF CHARLOTTE. IMPROVE INTERCHANGE. CLEARING ONLY.	1	Highway	Other	10	Charlotte Regional TPO	I-6016A	Highway Fund	HF					2024	\$200,000			\$200,000	
CABARRUS	I-85	NCDOT	ITS FOR I-3802 A	7.35	Highway	Pre-STI (Historic)	10	Cabarrus-Rowan MPO	I-3802AA	Pre-STI (Transition)	CMAQ, CRPDA, S(M)					2023	\$2,523,000			\$2,523.000	UNDER CONSTRUCTION.

			BASIC PROJECT INFORMATIO)N										FISC	CAL YEAR PROJECT PH	ASE SCHEDULED TO S	TART				
COUNTY(S)	ROUTE/CITY	RESPONSIBLE AGENCY	DESCRIPTION	LENGTH (MILES)	MODE	FUNDING PROGRAM	DIVISION(S)	MPOs/RPOs	PROJECT ID	STI CATEGORY FUNDED	FUNDING SOURCE (SEE FUNDING SOURCES TAB FOR MORE INFO)	RIGHT-OF-WAY PROJECTED SCHEDULE	TOTAL REMAINING FUNDS NEEDED FOR RIGHT-OF-WAY	UTILITIES PROJECTED SCHEDULE	TOTAL REMAINING FUNDS NEEDED FOR UTILITIES	CONSTRUCTION PROJECTED SCHEDULE	TOTAL REMAINING FUNDS NEEDED FOR CONSTRUCTION	PROJECTED SCHEDULE FOR OTHER ACTIVITIES	TOTAL REMAINING FUNDS FOR OTHER ACTIVITIES	TOTAL REMAINING FUNDS NEEDED	COMMENT
MECKLENBURG, CABARRUS	1-85	NCDOT	US 29/NC 49 CONNECTOR, MECKLENBURG COUNTY TO NC 73 IN CABARRUS COUNTY. WIDEN TO 8-LANES. (COORDINATE WITH U-3415).	12.8	Highway	Pre-STI (Historic)	10	Charlotte Regional TPO, Cabarrus- Rowan MPO	I-3803												GARVEE BOND FUNDING - SEGMENT B: \$103M FOR CONSTRUCTION, PAYBACK FY 2010-2021
MECKLENBURG, CABARRUS	I-85	NCDOT	SOUTH OF US 29/NC 49 CONNECTOR TO SR 2894 (CONCORD MILLS - BRUTON SMITH BOULEVARD). WIDE TO 8-LANES.	EN 8.3	Highway	Pre-STI (Historic)	10	Charlotte Regional TPO, Cabarrus- Rowan MPO	I-3803A												COMPLETE
CABARRUS	I-85	NCDOT	SOUTH OF SR 2894 (CONCORD MILLS - BRUTON SMITH BOULEVARD) TO NC 73 IN CABARRUS COUNTY. WIDEN		Highway	Pre-STI (Historic)	10	Cabarrus-Rowan MPO	I-3803B	Pre-STI (Transition)	NHP					2010	\$22,592,000			\$22,592,000	COMPLETE. SEE PARENT PROJECT FOR GARVEE DETAILS.
CABARRUS	GEORGE LILES PARKWAY	NCDOT	TO 8-LANES. SR 1304 (ROBERTA ROAD) TO SR 1431 (WEDDINGTON ROAD)	2.98	Highway	Pre-STI (Historic)	10	Cabarrus-Rowan MPO	R-2246B	, , , , ,											COMPLETE
CABARRUS	GEORGE LILES PARKWAY	NCDOT	SR 1431 (WEDDINGTON ROAD) TO SOUTH OF I-85	1.236	Highway	Pre-STI (Historic)	10	Cabarrus-Rowan MPO	R-2246C												COMPLETE
MECKLENBURG	I-485 (CHARLOTTE WESTERN OUTER LOOP)	NCDOT	WEST OF I-77 TO I-85 NORTH. FREEWAY ON NEW LOCATION.	28	Highway	Pre-STI (Historic)	10	Charlotte Regional TPO	R-2248												GARVEE BOND FUNDING: \$50M FOR CONSTRUCTION, PAYBACK FY 2010-2021
MECKLENBURG	I-485	NCDOT	WEST OF I-77 SOUTH TO US 29-74	5.206	Highway	Pre-STI (Historic)	10	Charlotte Regional TPO	R-2248A												COMPLETE
MECKLENBURG	I-485	NCDOT	NORTH OF US 29/US 74 (WILKINSON BOULEVARD) TO	1.305	Highway	Pre-STI (Historic)	10	Charlotte Regional TPO	R-2248BA												COMPLETE
MECKLENBURG	I-485	NCDOT	NORTH OF I-85 NORTH OF I-85 TO NORTH OF NC 27	2.3		Pre-STI (Historic)	10	Charlotte Regional TPO	R-2248BB												COMPLETE
MECKLENBURG	I-485	NCDOT	NORTH OF NC 27 (MOUNT HOLLY ROAD) TO EAST OF SR	_	Highway	Pre-STI (Historic)	10	Charlotte Regional TPO	R-2248C												COMPLETE
IVIECKLEINBURG	1-403	NCDOT	2042 (OAKDALE ROAD)		підііway	Pre-311 (HISTORIC)	10	Chanotte Regional TPO	N-2246C												COMPLETE
MECKLENBURG	1-485	NCDOT	EAST OF SR 2042 (OAKDALE ROAD) TO EAST OF NC 115 (OLD STATESVILLE ROAD)	5.458	Highway	Pre-STI (Historic)	10	Charlotte Regional TPO	R-2248D	Pre-STI											COMPLETE COMPLETE. SEE PARENT PROJECT FOR
MECKLENBURG	1-485	NCDOT	EAST OF NC 115 (OLD STATESVILLE ROAD) TO I-85 NORT	IH 6.9	Highway	Pre-STI (Historic)	10	Charlotte Regional TPO	R-2248E	(Transition)	NHP					2010	\$10,968,000			\$10,968,000	GARVEE DETAILS.
MECKLENBURG	I-485	NCDOT	EDINMEADOW DRIVE NEPA STUDY I-485, WEST OF I-77 TO ARROWOOD ROAD-BROWN	+	Highway	Pre-STI (Historic)	10	Charlotte Regional TPO	R-2248EB	1			1		+			 			
MECKLENBURG	I-485	NCDOT	GRIER ROAD	3.6	Highway	Pre-STI (Historic)	10	Charlotte Regional TPO	R-2248F												COMPLETE
MECKLENBURG	1-485	NCDOT	I-485 INTERCHANGE WITH SR 1148 (GARRISON ROAD)	1	Highway	Pre-STI (Historic)	10	Charlotte Regional TPO	R-2248H												COMPLETE
MECKLENBURG	NC 73	NCDOT	NC 73 AT NC 115. CONVERT RIGHT TURN LANE ON NC 115 SOUTHBOUND TO A THROUGH LANE AND WIDEN FOR MERGING TAPER.		Highway	Pre-STI (Historic)	10	Charlotte Regional TPO	R-2632AC	Pre-STI (Transition)											COMPLETE
MECKLENBURG	US 74 (INDEPENDENCE BOULEVARD)	NCDOT	BROOKSHIRE FREEWAY TO IDLEWILD ROAD IN CHARLOTTE. ADD ADDITIONAL LANES AND CONSTRUCT INTERCHANGES WITH SHARON AMITY ROAD AND IDLEWILD ROAD AND SAFETY IMPROVEMENTS.	Г 1.4	Highway	Pre-STI (Historic)	10	Charlotte Regional TPO	U-0209												COMPLETE - GARVEE BOND FUNDING: \$50M FOR RIGHT-OF-WAY, PAYBACK FY 2010-2021; \$2M FOR CONSTRUCTION, PAYBACK FY 2013- 2024
MECKLENBURG	US 74 (INDEPENDENCE BOULEVARD)	NCDOT	NC 24/NC 27 (ALBEMARLE ROAD) TO IDLEWILD ROAD		Highway	Pre-STI (Historic)	10	Charlotte Regional TPO	U-0209B	Pre-STI (Transition)	NHP	2010	\$10,968,000			2013	\$1,025,000	1		\$11,993,000	COMPLETE. SEE PARENT PROJECT FOR GARVEE DETAILS.
MECKLENBURG	US 74 (INDEPENDENCE BOULEVARD)	NCDOT	SEPARATE ITS CONTRACT FOR U-209 B		Highway	Pre-STI (Historic)	10	Charlotte Regional TPO	U-0209BA	Pre-STI (Transition)											WORK TO BE CONSTRUCTED BY PROJECT U- 6103
MECKLENBURG	SR 2467 (MALLARD CREEK ROAD)	NCDOT	SR 2480 (SUGAR CREEK ROAD) TO SR 2472 (MALLARD CREEK CHURCH ROAD) IN CHARLOTTE. WIDEN TO MUL LANES, PART ON NEW LOCATION.	TI- 4.1	Highway	Pre-STI (Historic)	10	Charlotte Regional TPO	U-2507	(mansident)											0203
MECKLENBURG	SR 2467 (MALLARD CREEK ROAD)	NCDOT	SR 2665 (W.T. HARRIS BOULEVARD) TO SR 2472 (MALLARD CREEK CHURCH ROAD)	1.945	Highway	Pre-STI (Historic)	10	Charlotte Regional TPO	U-2507B												COMPLETE
CABARRUS	SR 1445 (DERITA ROAD)	NCDOT	AVIATION BOULEVARD TO SR 1394 (POPLAR TENT ROAD WIDEN TO 4-LANES DIVIDED.	D). 1.54	Highway	Pre-STI (Historic)	10	Cabarrus-Rowan MPO	U-4910B	Pre-STI (Transition)	BGDA, T(M)					2024	\$1,135,000	1		\$1,135,000	UNDER CONSTRUCTION
ANSON, CABARRUS, MECKLENBURG, STANLY, UNION	VARIOUS	NCDOT	SAFETY IMPROVEMENTS AT VARIOUS LOCATIONS IN DIVISION 10.		Highway	Safety	10	Rocky River RPO, Charlotte Regional TPO, Cabarrus-Rowan MPO	HS-2010												
MECKLENBURG	NC 24, NC 27	NCDOT	SR 3110 (ARLINGTON CHURCH ROAD) NEAR CHARLOTTE CONSTRUCT INTERSECTION IMPROVEMENTS.	E. 0.5	Highway	Safety	10	Charlotte Regional TPO	HS-2010A	Region E	HSIP	2022	\$4,000			2023	\$1,900,000			\$1,904,000	UNDER CONSTRUCTION.
MECKLENBURG	1-277	NCDOT	INSTALL SMART CUSHIONS AT VARIOUS EXITS. US 74 IN ANSON COUNTY TO US 601 IN UNION COUNTY	,	Highway	Safety	10	Charlotte Regional TPO	HS-2010B	Statewide Mobility	HSIP					2021	\$144,000	1		\$144,000	
UNION, ANSON, MECKLENBURG	NC 218	NCDOT	AND FROM MILL GROVE ROAD IN UNION COUNTY TO I- 485 IN MECKLENBURG COUNTY. INSTALL MILLED RUMB STRIPS.	27.51	Highway	Safety	10	Charlotte Regional TPO	HS-2010C	Region E	HSIP					2022	\$616,000			\$616,000	UNDER CONSTRUCTION.
CABARRUS	NC 24/27	NCDOT	SR 1120 (BETHEL SCHOOL ROAD) INTERSECTION. INSTA A REDUCED CONFLICT INTERSECTION (RCI) WITH SIGNALIZED BULBOUTS.	0.5	Highway	Safety	10	Cabarrus-Rowan MPO	HS-2010D	Region E	HSIP	2023	\$301,000			2024	\$750,000			\$1,051,000	RIGHT-OF-WAY IN PROGRESS.
MECKLENBURG	NC 49 (SOUTH TRYON STREET)	NCDOT	NC 49 (SOUTH TRYON STREET) AT GENERAL DRIVE; AND NC 49 (SOUTH TRYON STREET) AT SR 1347 (NEVADA BOULEVARD). INSTALL TRAFFIC SIGNAL AT NC 49 AND GENERAL DRIVE, AND CONVERT NC 49 AT SR 1347 (NEVADA BOULEVARD) TO A DIRECTIONAL CROSSOVER.	0.42	Highway	Safety	10	Charlotte Regional TPO	HS-2010E	Region E	HSIP			2025	\$25,000	2025	\$534,000			\$559,000	
CABARRUS	NC 24/27	NCDOT	NC 24/27 AND SR 1100 (PINE BLUFF ROAD/ REED MINE ROAD) NEAR LOCUST. INSTALL A REDUCED CONFLICT INTERSECTION.	0.5	Highway	Safety	10	Cabarrus-Rowan MPO	HS-2010F	Region E	HSIP	2023	\$5,000			2024	\$1,405,000			\$1,410,000	
MECKLENBURG	NC 51	NCDOT	NC 51 AND POLK STREET. INSTALL PEDESTRIAN SIGNALS AND ACCOMMODATIONS.	0.5	Highway	Safety	10	Charlotte Regional TPO	HS-2010G	Region E	HSIP	2024	\$70,000			2025	\$323,000			\$393,000	
CABARRUS	NC 49	NCDOT	SR 1155 (ZION CHURCH ROAD) INTERSECTION NEAR CONCORD. INSTALL REDUCED CONFLICT INTERSECTION WITH SIGNALIZED BULBOUTS.		Highway	Safety	10	Cabarrus-Rowan MPO	HS-2010H	Statewide Mobility	HSIP	2024	\$210,000	2024	\$70,000	2026	\$1,949,000			\$2,229,000	
UNION	NC 16 (PROVIDENCE ROAD)	NCDOT	SR 1307 (BONDS GROVE CHURCH ROAD) INTERSECTION NEAR MARVIN. WIDEN ROAD, ADD TURN LANE, AND INSTALL TRAFFIC SIGNAL.	0.5	Highway	Safety	10	Charlotte Regional TPO	HS-2010I	Region E											
MECKLENBURG	NC 73 (SAM FURR ROAD)	NCDOT	SR 5544 (CATAWBA AVENUE) AND GLENFURNESS DRIVE INTERSECTIONS IN HUNTERSVILLE. INSTALL PEDESTRIAN ACCOMMODATIONS.		Highway	Safety	10	Charlotte Regional TPO	HS-2010J	Region E	HSIP					2024	\$580,000			\$580,000	UNDER CONSTRUCTION.
STANLY	NC 24/NC 27	NCDOT	LEONARD AVENUE. INSTALL AUDIBLE PEDESTRIAN SIGNALS.	0.5	Highway	Safety	10	Rocky River RPO	HS-2010K	Region E	HSIP		1			2024	\$15,000	1		\$15,000	
MECKLENBURG	SR 5901 (BILLY GRAHAM PARKWAY)	NCDOT	NC 49 (TRYON ROAD) TO I-85. INSTALL GUARDRAIL.	5.1	Highway	Safety	10	Charlotte Regional TPO	HS-2010L	Statewide Mobility	HSIP					2023	\$960,000			\$960,000	
<u> </u>	p conservat /		I		L	1	1	1		iviouility	1		l	<u> </u>			L	<u> </u>	İ	L	1

COUNTY(S) MECKLENBURG,	2017																			
MECKLENBLIRG	ROUTE/CITY	RESPONSIBLE AGENCY	DESCRIPTION	LENGTH (MILES)	MODE	FUNDING PROGRAM	DIVISION(S)	MPOs/RPOs	PROJECT ID	STI CATEGORY FUNDED	FUNDING SOURCE (SEE FUNDING SOURCES TAB FOR MORE INFO)	RIGHT-OF-WAY PROJECTED SCHEDULE	TOTAL REMAINING FUNDS NEEDED FOR RIGHT-OF-WAY	UTILITIES PROJECTED SCHEDULE	TOTAL REMAINING FUNDS NEEDED FOR UTILITIES	CONSTRUCTION PROJECTED SCHEDULE	FUNDS NEEDED SCH	ROJECTED TOTAL REMAIN: EDULE FOR FUNDS FOR OTI R ACTIVITIES ACTIVITIES		COMMENT
CABARRUS VARIOUS	DUS	NCDOT	I-85, I-77, I-277, I-485, AND US 74. INSTALL WRONG WAY PAVEMENT MARKINGS AND SIGNS.		Highway	Safety	10	Charlotte Regional TPO, Cabarrus- Rowan MPO	HS-2010M	Statewide Mobility	HSIP					2024	\$783,000		\$783,000	0
STANLY, ANSON NC 740; U	.0; US 52	NCDOT	MILE MARKER 0 TO MILE MARKER 12.8 IN STANLY COUNTY; MILE MARKER 4.9 TO MILE MARKER 10.5 IN ANSON COUNTY. INSTALL RUMBLE STRIPS AND LONG LIFE PAVEMENT MARKINGS.		Highway	Safety	10	Rocky River RPO	HS-2010N	Region E	HSIP					2024	\$1,065,000		\$1,065,000	0
CABARRUS, STANLY NC 73		NCDOT	MILE MARKER 0 TO MILE MARKER 4.3, MILE MARKER 13.1 TO MILE MARKER 18.9, MILE MARKER 20.9 TO MILE MARKER 24.0 IN CABARRUS COUNTY; MILE MARKER 0 TO MILE MARKER 8.1 IN STANLY COUNTY. INSTALL RUMBLE STRIPS AND LONG LIFE PAVEMENT MARKINGS.		Highway	Safety	10	Cabarrus-Rowan MPO, Rocky River RPO	HS-2010O	Region E	HSIP					2024	\$1,400,000		\$1,400,000	0
CABARRUS NC 49; US); US 601; NC 3		MILE MARKER 13.8 TO MILE MARKER 15.8; MILE MARKER 5.4 TO MILE MARKER 12.3; MILE MARKER 13.8 TO MILE MARKER 20.3. INSTALL RUMBLE STRIPS AND LONG LIFE PAVEMENT MARKINGS.		Highway	Safety	10	Cabarrus-Rowan MPO	HS-2010P	Region E	HSIP					2024	\$885,000		\$885,000	0
CABARRUS NC 49	1	NCDOT	SR 2635 (OLD AIRPORT ROAD). INSTALL DIRECTIONAL CROSSOVER WITH U-TURN BULBOUT.	0.5	Highway	Safety	10	Cabarrus-Rowan MPO	HS-2010Q	Statewide Mobility	HSIP	2025	\$10,000	2026	\$10,000	2027	\$750,000		\$770,000	0
CABARRUS SR 1168 (I ROAD)	68 (ROBINSON CHURCH)		SR 1169 (PEACH ORCHARD ROAD) NEAR HARRISBURG. WIDEN SHOULDERS AND IMPROVE SUPERELEVATION.	0.5	Highway	Safety	10	Cabarrus-Rowan MPO	HS-2010R	Division 10	HSIP	2025	\$50,000	2027	\$25,000	2027	\$715,000		\$790,000	0
ANSON, CABARRUS, MECKLENBURG, STANLY, UNION	DUS		SAFETY IMPROVEMENTS AT VARIOUS LOCATIONS IN DIVISION 10.		Highway	Safety	10	Rocky River RPO, Charlotte Regional TPO, Cabarrus-Rowan MPO	HS-2410											PROGRAMMED FOR PRELIMINARY ENGINEERING ONLY. INDIVIDUAL PROJECTS AND FUNDING TO BE REQUESTED IN THE FUTURE AS NEEDED.
STANLY NC 24-27	-27	NCDOT	SR 1963 (ST. MARTIN ROAD) TO BIRD ROAD IN ALBEMARLE		Highway	Safety	10	Rocky River RPO	R-2530A											COMPLETE
MECKLENBURG SR 5544 (V	44 (WEST CATAWBA UE)	NCDOT	SR 2151 (JETTON ROAD) TO SR 2195 (TORRENCE CHAPEL ROAD). WIDEN TO FOUR-LANES DIVIDED.	0.9	Highway	Safety	10	Charlotte Regional TPO	R-2555A											COMPLETE
MECKLENBURG NC 73		NCDOT	US 21 TO NC 115. WIDEN TO MULTI-LANES.		Highway	Safety	10	Charlotte Regional TPO	R-2632AA											COMPLETE
ANSON, CABARRUS, MECKLENBURG, VARIOUS STANLY, UNION	DUS	NCDOT	DIVISION 10 RUMBLE STRIPS, GUARDRAIL, SAFETY AND LIGHTING IMPROVEMENTS AT SELECTED LOCATIONS.		Highway	Safety	10	Rocky River RPO, Charlotte Regional TPO, Cabarrus-Rowan MPO	W-5210											DIVISION PURCHASE ORDER CONTRACT (DPOC) - IN PROGRESS
UNION, MECKLENBURG VARIOUS	DUS		DIVISION 10 RUMBLE STRIPS, GUARDRAIL, SAFETY AND LIGHTING IMPROVEMENTS AT SELECTED LOCATIONS IN DIVISION CATEGORY.		Highway	Safety	10	Charlotte Regional TPO	W-5210DIV	Division 10										
CABARRUS VARIOUS	ous	NCDOT	DIVISION 10 RUMBLE STRIPS, GUARDRAIL, SAFETY AND LIGHTING IMPROVEMENTS AT SELECTED LOCATIONS IN REGIONAL CATEGORY.		Highway	Safety	10	Cabarrus-Rowan MPO	W-5210REG	Region E										
UNION VARIOUS	DUS		DIVISION 10 RUMBLE STRIPS, GUARDRAIL, SAFETY AND LIGHTING IMPROVEMENTS AT SELECTED LOCATIONS IN STATEWIDE CATEGORY.		Highway	Safety	10	Charlotte Regional TPO	W-5210SW	Statewide Mobility										
ANSON, CABARRUS, MECKLENBURG, STANLY, UNION	DUS		SAFETY IMPROVEMENTS AT VARIOUS LOCATIONS IN DIVISION 10.		Highway	Safety	10	Rocky River RPO, Charlotte Regional TPO, Cabarrus-Rowan MPO	W-5710											STATE MATCH FOR SEGMENTS V & Z ARE SPOT SAFETY FUNDS. ADDITIONAL FUNDING FOR PRELIMINARY ENGINEERING AND RIGHT-OF-WAY TO COVER ANTICIPATED EXPENDITURES.
UNION SR 1005 (I	05 (LANDSFORD ROAD)	NCDOT	SR 1937 (OLD PAGELAND MARSHVILLE ROAD). INSTALL AN ALL WAY STOP.		Highway	Safety	10	Charlotte Regional TPO	W-5710AD	Division 10	HSIP					2024	\$30,000		\$30,000	0
UNION NC 200 (L	0 (LANCASTER HIGHWAY)	NCDOT	SR 1137 (POTTER ROAD). CONSTRUCT SAFETY IMPROVEMENTS.	0.5	Highway	Safety	10	Charlotte Regional TPO	W-5710AH	Region E	HSIP					2024	\$2,200,000		\$2,200,000	0
UNION NC 218	8		SR 1606 (SIKES MILLS ROAD) INTERSECTION NEAR FAIRVIEW. CONSTRUCT ROUNDABOUT.	0.5	Highway	Safety	10	Charlotte Regional TPO	W-5710AI	Region E	HSIP					2024	\$1,250,000		\$1,250,000	0
	09 (OLD CHARLOTTE	NCDOT	WILLIAMS ROAD IN MONROE. CONSTRUCT SAFETY		Highway	Safety	10	Charlotte Regional TPO	W-5710AN	Division 10	HSIP					2024	\$996,000		\$996,000	0
	02 (OLD SALISBURY		IMPROVEMENTS. SR 2400 (IRISH POTATO ROAD) NEAR KANNAPOLIS.	0.5	Highway	Safety	10	Cabarrus-Rowan MPO	W-5710AO	Division 10	HSIP					2024	\$2,543,000		\$2,543,000	0
ANSON, CABARRUS, MECKLENBURG, VARIOUS STANLY, UNION	ORD ROAD)		CONSTRUCT SAFETY IMPROVEMENTS. SAFETY IMPROVEMENTS AT VARIOUS LOCATIONS.		Highway	Safety	10	Rocky River RPO, Charlotte Regional TPO, Cabarrus-Rowan MPO	W-5710DIV	Division 10	HSIP	2020	\$410,000			2020	\$2,025,000			D IN PROGRESS.
ANSON, CABARRUS, MECKLENBURG, STANLY, UNION	ous	NCDOT	SAFETY IMPROVEMENTS AT VARIOUS LOCATIONS.		Highway	Safety	10	Rocky River RPO, Charlotte Regional TPO, Cabarrus-Rowan MPO	W-5710REG	Region E	HSIP	2020	\$540,000			2020	\$720,000		\$1,260,000	D IN PROGRESS.
ANSON, CABARRUS, MECKLENBURG, STANLY, UNION	ous	NCDOT	SAFETY IMPROVEMENTS AT VARIOUS LOCATIONS.		Highway	Safety	10	Rocky River RPO, Charlotte Regional TPO, Cabarrus-Rowan MPO	W-5710SW	Statewide Mobility	HSIP	2020	\$160,000			2020	\$960,000		\$1,120,000	D IN PROGRESS.
MECKLENBURG MECKLEN	LENBURG COUNTY		SR 2108 (SUNSET BOULEVARD), SR 2025 (MIRANDA ROAD) AND SR 2040 (LAWING ROAD) NEAR CHARLOTTE. SAFETY IMPROVEMENTS.	0.5	Highway	Safety	10	Charlotte Regional TPO	W-5710X	Division 10	BGANY, CMAQ, HSIP, L, L(M), T(M)	2021	\$2,288,000			2025	\$6,501,000	2021 \$788,	\$9,577,000	\$3.482M IN STBG-DA FUNDS SWITCHED 0 WITH \$3.482M IN BGANY AS PART OF FUND SWAP.
UNION UNION CO	N COUNTY		CONSTRUCT IMPROVEMENTS AT SR 1315 (NEW TOWN ROAD) AND SR 1008 (WAXHAW-INDIAN TRAIL ROAD) INTERSECTION	0.5	Highway	Safety	10	Charlotte Regional TPO	W-5710Y	Division 10	BGANY, HSIP, S(M)					2021	\$2,581,000		\$2,581,000	COMPLETE. \$1.385M IN BGANY USED AS PART OF FUND SWAP.
UNION UNION CO	N COUNTY		INTERSECTION OF NC 200, NC 522, SR 1007 (SOUTH ROCKY RIVER ROAD), AND SR 1146 (PARKWOOD SCHOOL ROAD). CONSTRUCT 5-APPROACH ROUNDABOUT.	0.5	Highway	Safety	10	Charlotte Regional TPO	W-5710Z	Region E	BGANY, BGDA, HSIP, L, S(M)	2020	\$35,000			2022	\$2,571,000	2020 \$195,	\$2,801,000	UNDER CONSTRUCTION. \$1.486M IN BGANY USED AS PART OF FUND SWAP.
ANSON, CABARRUS, MECKLENBURG, STANLY, UNION	ous		SAFETY IMPROVEMENTS AT VARIOUS LOCATIONS IN DIVISION 10.		Highway	Safety	10	Rocky River RPO, Charlotte Regional TPO, Cabarrus-Rowan MPO	W-5810											PROGRAMMED FOR PRELIMINARY ENGINEERING ONLY. INDIVIDUAL PROJECTS AND FUNDING TO BE REQUESTED IN THE FUTURE AS NEEDED.
CABARRUS, ROWAN I-85			NC 73 IN CABARRUS COUNTY (EXIT 55) TO US 29 / US 601 CONNECTOR (EXIT 68) IN ROWAN COUNTY. WIDEN TO EIGHT LANES.	13.6	Highway	STI (Prioritization)	9, 10	Cabarrus-Rowan MPO	I-3802											SEGMENT B INCLUDES B-5365 AND I-3610
IREDELL, MECKLENBURG		NCDOT	SR 5544 (WEST CATAWBA AVENUE - EXIT 28) TO NC 150. WIDEN AND RECONSTRUCT ROADWAY.	23	Highway	STI (Prioritization)	10, 12	Charlotte Regional TPO	I-4750											FUNDING FOR I-4750 AA INCLUDED IN I-5405

			BASIC PROJECT INFORMATION	N										FISC	CAL YEAR PROJECT PH	ASE SCHEDULED TO	START				
COUNTY(S)	ROUTE/CITY	RESPONSIBLE AGENCY	DESCRIPTION	LENGTH (MILES)	MODE	FUNDING PROGRAM	DIVISION(S)	MPOs/RPOs	PROJECT ID	STI CATEGORY FUNDED	FUNDING SOURCE (SEE FUNDING SOURCES TAB FOR MORE INFO)	RIGHT-OF-WAY PROJECTED SCHEDULE	TOTAL REMAINING FUNDS NEEDED FOR RIGHT-OF-WAY	UTILITIES PROJECTED SCHEDULE	TOTAL REMAINING FUNDS NEEDED FOR UTILITIES	CONSTRUCTION PROJECTED SCHEDULE	TOTAL REMAINING FUNDS NEEDED FOR CONSTRUCTION	PROJECTED SCHEDULE FOR OTHER ACTIVITIES	TOTAL REMAINING FUNDS FOR OTHER ACTIVITIES	TOTAL REMAINING FUNDS NEEDED	COMMENT
IREDELL, MECKLENBURG	1-77	NCDOT	SR 5544 (WEST CATAWBA AVENUE - EXIT 28) TO NC 150 (EXIT 36). CONSTRUCT ONE ADDITIONAL LANE IN EACH DIRECTION.		Highway	STI (Prioritization)	10, 12	Charlotte Regional TPO	I-4750AB	Not Funded	NHP	NOT FUNDED	\$10,500,000	NOT FUNDED	\$675,000	NOT FUNDED	\$133,000,000	NOT FUNDED		\$144,175,000	
MECKLENBURG	I-485	NCDOT	I-485, I-77 SOUTH OF CHARLOTTE TO US 74 (INDEPENDENCE BOULEVARD). ADD ONE EXPRESS LANE IN EACH DIRECTION.	16.62	Highway	STI (Prioritization)	10	Charlotte Regional TPO	I-5507	Statewide Mobility	Т					2019	\$458,656,000			\$458,656,000	UNDER CONSTRUCTION. DESIGN-BUILD PROJECT
MECKLENBURG	1-77	NCDOT	SR 2136 (GILEAD ROAD) INTERCHANGE. UPGRADE EXISTING INTERCHANGE.	1	Highway	STI (Prioritization)	10	Charlotte Regional TPO	I-5714	Statewide Mobility											UNDER CONSTRUCTION
MECKLENBURG	I-77	NCDOT	NC 73 INTERCHANGE. UPGRADE EXISTING INTERCHANGE TO SPLIT DIAMOND CONFIGURATION.	E 1	Highway	STI (Prioritization)	10	Charlotte Regional TPO	I-5715	Statewide Mobility	NHP	2023	\$19,000,000	2023	\$3,000,000	2027	\$79,900,000			\$101,900,000	RIGHT-OF-WAY IN PROGRESS.
MECKLENBURG	I-77	NCDOT	SOUTH CAROLINA STATE LINE TO I-277/NC 16 (BROOKSHIRE FREEWAY). WIDEN EXISTING FREEWAY TO TEN LANES BY CONSTRUCTING MANAGED LANES, RECONSTRUCT I-277 INTERCHANGES, AND INSTALL RAM METERS.	11.2	Highway	STI (Prioritization)	10	Charlotte Regional TPO	I-5718												
MECKLENBURG	I-77	NCDOT	SOUTH CAROLINA STATE LINE TO I-277/US 74 (BELK FREEWAY). WIDEN EXISTING FREEWAY TO TEN LANES BY CONSTRUCTING MANAGED LANES, RECONSTRUCT I-77/I-277 (BELK FREEWAY) INTERCHANGE, AND INSTALL RAMF METERS.		Highway	STI (Prioritization)	10	Charlotte Regional TPO	I-5718A	Statewide Mobility	BOND R, NHP	FUNDED FOR PRELIMINARY ENGINEERING ONLY	\$660,000,000	FUNDED FOR PRELIMINARY ENGINEERING ONLY	\$30,900,000	FUNDED FOR PRELIMINARY ENGINEERING ONLY	\$700,000,000			\$1,390,900,000	
MECKLENBURG	I-77	NCDOT	I-277/US 74 (BELK FREEWAY) TO I-277/NC 16 (BROOKSHIRE FREEWAY). WIDEN EXISTING FREEWAY TO TEN LANES BY CONSTRUCTING MANAGED LANES, RECONSTRUCT I-77/I-277 (BROOKSHIRE FREEWAY) INTERCHANGE, AND INSTALL RAMP METERS.)	Highway	STI (Prioritization)	10	Charlotte Regional TPO	I-5718B	Not Funded											
MECKLENBURG	I-485	NCDOT	I-485 AND NC 16 (PROVIDENCE ROAD). CONSTRUCT INTERCHANGE IMPROVEMENTS.	1	Highway	STI (Prioritization)	10	Charlotte Regional TPO	I-5963	Statewide Mobility	NHP	FUNDED FOR PRELIMINARY ENGINEERING ONLY	\$11,100,000	FUNDED FOR PRELIMINARY ENGINEERING ONLY	\$1,300,000 (FUNDED FOR PRELIMINARY ENGINEERING ONLY	\$28,899,000			\$41,299,000	
MECKLENBURG	I-485	NCDOT	NC 16 (BROOKSHIRE BOULEVARD) INTERCHANGE. CONSTRUCT INTERCHANGE IMPROVEMENTS.	1	Highway	STI (Prioritization)	10	Charlotte Regional TPO	I-5973	Region E	Т			2022	\$195,000	2023	\$6,460,000			\$6,655,000	UNDER CONSTRUCTION. BUILD NC BOND FUNDING: \$1,580,327 FOR CONSTRUCTION, PAYBACK FY 2023-2036 (FY 2022 / YR 4 SALE)
MECKLENBURG	I-85	NCDOT	I-485 INTERCHANGE NORTHEAST OF CHARLOTTE. IMPRO)\ 1	Highway	STI (Prioritization)	10	Charlotte Regional TPO	I-6012	Statewide Mobili	NHP	FUNDED FOR PRELIN	v 200000	FUNDED FOR PRELIN	V 1800000	FUNDED FOR PRELI	11500000			13500000	
MECKLENBURG	1-85	NCDOT	NC 24 (W.T. HARRIS BOULEVARD) INTERCHANGE. IMPROVE INTERCHANGE.	1	Highway	STI (Prioritization)	10	Charlotte Regional TPO	I-6013	Statewide Mobility	NHP	FUNDED FOR PRELIMINARY ENGINEERING ONLY	\$900,000	FUNDED FOR PRELIMINARY ENGINEERING ONLY	\$200,000	FUNDED FOR PRELIMINARY ENGINEERING ONLY	\$16,000,000			\$17,100,000	
MECKLENBURG	1-77	NCDOT	I-85 INTERCHANGE. IMPROVE INTERCHANGE.	1	Highway	STI (Prioritization)	10	Charlotte Regional TPO	I-6014	Statewide Mobility	NHP	FUNDED FOR PRELIMINARY ENGINEERING ONLY	\$1,100,000	FUNDED FOR PRELIMINARY ENGINEERING ONLY	\$500,000	FUNDED FOR PRELIMINARY ENGINEERING ONLY	\$96,101,000			\$97,701,000	
MECKLENBURG	I-485	NCDOT	NC 51 (PINEVILLE-MATTHEWS ROAD) INTERCHANGE. IMPROVE INTERCHANGE.	1	Highway	STI (Prioritization)	10	Charlotte Regional TPO	I-6015	Not Funded	T	NOT FUNDED	\$8,400,000	NOT FUNDED	\$1,100,000	NOT FUNDED	\$9,999,000	NOT FUNDED		\$19,499,000	
MECKLENBURG	I-85	NCDOT	I-485 INTERCHANGE WEST OF CHARLOTTE. IMPROVE INTERCHANGE.	1	Highway	STI (Prioritization)	10	Charlotte Regional TPO	I-6016	Highway Fund	HF	2024	\$2,000,000	2024	\$970,000	2026	\$35,800,000			\$38,770,000	
MECKLENBURG	I-85	NCDOT	SR 2472 (MALLARD CREEK CHURCH ROAD) INTERCHANG IMPROVE INTERCHANGE.	E. 1	Highway	STI (Prioritization)	10	Charlotte Regional TPO	I-6017	Not Funded	NHP	NOT FUNDED	\$1,100,000	NOT FUNDED	\$1,800,000	NOT FUNDED	\$13,099,000	NOT FUNDED		\$15,999,000)
MECKLENBURG	I-485	NCDOT	NC 49 (SOUTH TRYON STREET) INTERCHANGE. IMPROVE INTERCHANGE.	1	Highway	STI (Prioritization)	10	Charlotte Regional TPO	I-6019	Not Funded	NHP	NOT FUNDED	\$14,900,000	NOT FUNDED	\$4,700,000	NOT FUNDED	\$20,701,000	NOT FUNDED		\$40,301,000)
MECKLENBURG	I-85	NCDOT	NC 16 (BROOKSHIRE BOULEVARD) INTERCHANGE. IMPROVE INTERCHANGE.	1	Highway	STI (Prioritization)	10	Charlotte Regional TPO	I-6020	Not Funded	NHP	NOT FUNDED	\$10,000,000	NOT FUNDED	\$2,000,000	NOT FUNDED	\$15,299,000	NOT FUNDED		\$27,299,000)
MECKLENBURG	I-277	NCDOT	KENILWORTH AVENUE TO GRAHAM STREET. UPGRADE INTERCHANGES.	2.3	Highway	STI (Prioritization)	10	Charlotte Regional TPO	I-6022												COORDINATE WITH U-6013
MECKLENBURG	1-277	NCDOT	KENILWORTH AVENUE TO NORTH DAVIDSON STREET AN US 74 (INDEPENDENCE BOULEVARD) FROM I-277 TO PECAN AVENUE. UPGRADE INTERCHANGES.	1 1	Highway	STI (Prioritization)	10	Charlotte Regional TPO	I-6022A	Not Funded	NHP	NOT FUNDED	\$55,600,000	NOT FUNDED	\$1,100,000	NOT FUNDED	\$250,401,000	NOT FUNDED		\$307,101,000	
MECKLENBURG	I-277	NCDOT	NORTH DAVIDSON STREET TO GRAHAM STREET. UPGRADE INTERCHANGES.	1	Highway	STI (Prioritization)	10	Charlotte Regional TPO	I-6022B	Not Funded	NHP	NOT FUNDED		NOT FUNDED	\$200,000	NOT FUNDED	\$148,900,000	NOT FUNDED		\$149,100,000	
MECKLENBURG	1-85	NCDOT	SR 2480 (SUGAR CREEK ROAD) INTERCHANGE. IMPROVE INTERCHANGE	1	Highway	STI (Prioritization)	10	Charlotte Regional TPO	I-6053	Not Funded	NHP	NOT FUNDED	\$26,973,000	NOT FUNDED	\$655,000	NOT FUNDED	\$24,300,000	NOT FUNDED		\$51,928,000	
MECKLENBURG	I-77	NCDOT	US 21/SR 2108 (SUNSET ROAD) INTERCHANGE. IMPROVI	E 1	Highway	STI (Prioritization)	10	Charlotte Regional TPO	I-6056	Not Funded	NHP	NOT FUNDED	\$300,000	NOT FUNDED	\$200,000	NOT FUNDED	\$8,200,000	NOT FUNDED		\$8,700,000)
MECKLENBURG	I-485 (CHARLOTTE SOUTHERN OUTER LOOP)	NCDOT	WEST OF I-77 TO US 74. MULTI-LANE FREEWAY ON NEW LOCATION.	24.18	Highway	STI (Prioritization)	10	Charlotte Regional TPO	R-0211												UNDER CONSTRUCTION. PROJECT LET WITH I
MECKLENBURG	I-485	NCDOT	SR 3468 (WEDDINGTON ROAD). CONSTRUCT	1	Highway	STI (Prioritization)	10	Charlotte Regional TPO	R-0211EC	Division 10	Т					2019	\$9,000,000			\$9,000,000	
CABARRUS	GEORGE LILES PARKWAY	NCDOT	NC 49 TO SOUTH OF I-85. WIDEN TO FOUR LANES DIVIDED, SOME NEW LOCATION.	6.5	Highway	STI (Prioritization)	10	Cabarrus-Rowan MPO	R-2246												
CABARRUS	GEORGE LILES PARKWAY	NCDOT	NC 49 TO SR 1304 (ROBERTA ROAD)	1.59	Highway	STI (Prioritization)	10	Cabarrus-Rowan MPO	R-2246A	Division 10	T	2028	\$4,100,000	2028	\$2,900,000	2031	\$24,100,000			\$31,100,000	
STANLY	NC 24/NC 27	NCDOT	SR 1963 (ST. MARTIN ROAD) IN ALBEMARLE TO NC 73. WIDEN TO MULTI- LANES. (COORDINATE WITH B-4974).	8.9	Highway	STI (Prioritization)	10	Rocky River RPO	R-2530												
STANLY	NC 24-27	NCDOT	BIRD ROAD IN ALBEMARLE TO WEST OF THE PEE DEE RIVER	6.1	Highway	STI (Prioritization)	10	Rocky River RPO	R-2530B	Region E	Ţ	2020	\$5,700,000	2020	\$3,600,000	2020	\$90,569,000	2020	\$8,040,000	\$107,909,000	UNDER CONSTRUCTION - BUILD NC BOND: \$5.911 M FOR PE, \$4.431 M FOR ROW, \$2.788 M FOR UTL, \$11.666 M FOR CON, PAYBACK 2020-2034 (FY 2019 / YR 1 SALE); \$331,023 FOR PE, \$37.013 M FOR CON, PAYBACK 2021-2035 (FY 2021 / YR 2&3 SALE)
MECKLENBURG	SR 5544 (WEST CATAWBA AVENUE)	NCDOT	NC 73 (SAM FURR ROAD) TO EAST OF SR 2195 (TORRENC CHAPEL ROAD). WIDEN TO FOUR-LANES DIVIDED.	CE 3.4	Highway	STI (Prioritization)	10	Charlotte Regional TPO	R-2555												

			BASIC PROJECT INFORMATION	1							1			FIS	CAL YEAR PROJECT PH	ASE SCHEDULED TO S	TART				
COUNTY(S)	ROUTE/CITY	RESPONSIBLE AGENCY	DESCRIPTION	LENGTH (MILES)	MODE	FUNDING PROGRAM	DIVISION(S)	MPOs/RPOs	PROJECT ID	STI CATEGORY FUNDED	FUNDING SOURCE (SEE FUNDING SOURCES TAB FOR MORE INFO)	RIGHT-OF-WAY PROJECTED SCHEDULE	TOTAL REMAINING FUNDS NEEDED FOR RIGHT-OF-WAY	UTILITIES PROJECTED SCHEDULE	TOTAL REMAINING FUNDS NEEDED FOR UTILITIES	CONSTRUCTION PROJECTED SCHEDULE	TOTAL REMAINING FUNDS NEEDED FOR CONSTRUCTION	PROJECTED SCHEDULE FOR OTHER ACTIVITIES	TOTAL REMAINING FUNDS FOR OTHER ACTIVITIES	TOTAL REMAINING FUNDS NEEDED	COMMENT
MECKLENBURG	SR 5544 (WEST CATAWBA AVENUE)	NCDOT	NC 73 (SAM FURR ROAD) TO SR 2151 (JETTON ROAD). WIDEN TO FOUR-LANES DIVIDED.	2.35	Highway	STI (Prioritization)	10	Charlotte Regional TPO	R-2555B	Division 10	L, T	2026	\$5,000,000			2027	\$28,750,000			\$33,750,000	RIGHT-OF-WAY IN PROGRESS. BUILD NC BOND FUNDING: \$12M FOR CONSTRUCTION, PAYBACK FY 2026-2040 (FY 2026 / YR 8 SALE).
MECKLENBURG	NC 73	NCDOT	US 21 TO SR 2693 (DAVIDSON-CONCORD ROAD). WIDEN TO FOUR LANES.	4.3	Highway	STI (Prioritization)	10	Charlotte Regional TPO	R-2632												COORDINATE WITH R-5706A & B. \$7.273M I NHP FUNDS SWITCHED WITH \$7.237M IN BGDA AS PART OF FUND SWAP 8-9-22.
MECKLENBURG	NC 73	NCDOT	NC 115 TO SR 2693 (DAVIDSON-CONCORD ROAD). WIDEN TO FOUR LANES.	2.67	Highway	STI (Prioritization)	10	Charlotte Regional TPO	R-2632AB	Region E	BGDA, NHP, S(M)	2023	\$8,300,000	2023	\$5,100,000	2026	\$58,401,000)		\$71,801,000	RIGHT-OF-WAY IN PROGRESS.
CABARRUS, MECKLENBURG	NC 73 (DAVIDSON HIGHWAY)	NCDOT	EAST OF SR 2693 (DAVIDSON-CONCORD ROAD) TO US 29. WIDEN TO MULTI-LANES.	10.9	Highway	STI (Prioritization)	10	Cabarrus-Rowan MPO, Charlotte Regional TPO	R-5706												COORDINATE WITH R-2632AB.
MECKLENBURG, CABARRUS	NC 73 (DAVIDSON HIGHWAY)	NCDOT	EAST OF SR 2693 (DAVIDSON-CONCORD ROAD) TO EAST OF SR 1394 (POPLAR TENT ROAD).	2.35	Highway	STI (Prioritization)	10	Charlotte Regional TPO, Cabarrus- Rowan MPO	R-5706A	Region E	NHP	2024	\$9,700,000	2024	\$2,000,000	2027	\$32,000,000)		\$43,700,000	
CABARRUS	NC 73 (DAVIDSON HIGHWAY)	NCDOT	EAST OF SR 1394 (POPLAR TENT ROAD) TO I-85.	6.07	Highway	STI (Prioritization)	10	Cabarrus-Rowan MPO	R-5706BA	Region E	NHP	FUNDED FOR PRELIMINARY ENGINEERING ONLY	\$26,000,000	FUNDED FOR D PRELIMINARY ENGINEERING ONL	\$6,500,000 Y	FUNDED FOR PRELIMINARY ENGINEERING ONLY	\$139,000,000			\$171,500,000	
CABARRUS	NC 73 (DAVIDSON HIGHWAY)	NCDOT	I-85 TO US 29.	2.79	Highway	STI (Prioritization)	10	Cabarrus-Rowan MPO	R-5706BB	Region E	NHP	FUNDED FOR PRELIMINARY ENGINEERING ONLY	\$16,500,000	FUNDED FOR PRELIMINARY ENGINEERING ONL	\$8,000,000 Y	FUNDED FOR PRELIMINARY ENGINEERING ONLY	\$50,700,000)		\$75,200,000	
MECKLENBURG, LINCOLN	NC 73	NCDOT	NC 16 IN LINCOLN COUNTY TO SR 5544 (WEST CATAWBA AVENUE) IN MECKLENBURG COUNTY. WIDEN TO MULTI- II ANES		Highway	STI (Prioritization)	10, 12	Charlotte Regional TPO, Gaston- Cleveland-Lincoln MPO	R-5721												COORDINATE WITH U-5765.
LINCOLN, MECKLENBURG	NC 73	NCDOT	NC 16 TO VANCE ROAD EXTENSION/BEATTIES FORD ROAD.	5.57	Highway	STI (Prioritization)	10, 12	Gaston-Cleveland-Lincoln MPO, Charlotte Regional TPO	R-5721A	Region E, F	T	2026	\$46,399,000	2026	\$10,400,000	2029	\$102,002,000)		\$158,801,000	
MECKLENBURG	NC 73	NCDOT	VANCE ROAD EXTENSION/BEATTIES FORD ROAD TO SR 5544 (WEST CATAWBA AVENUE).	1.88	Highway	STI (Prioritization)	10	Charlotte Regional TPO	R-5721B	Region E	BA, T	2024	\$15,401,000	2024	\$3,000,000	2028	\$59,300,000)		\$77,701,000	RIGHT-OF-WAY IN PROGRESS. \$5.923M IN T FUNDS SWITCHED WITH \$5.923M IN BA FOF ROW AS PART OF FUND SWAP 8-9-22.
ANSON	US 74 (ANDREW JACKSON HIGHWAY)	NCDOT	GRAHAM STREET TO SR 1749. CONSTRUCT MEDIAN.	2.87	Highway	STI (Prioritization)	10	Rocky River RPO	R-5798	Statewide Mobility	BGLT5	2027	\$14,800,000	2027	\$4,900,000	2030	\$21,300,000)		\$41,000,000	
ROWAN, CABARRUS	US 52	NCDOT	PROPOSED MISENHEIMER BYPASS TO GRANITE QUARRY BYPASS. WIDEN TO 3 - LANE ROADWAY.	4.54	Highway	STI (Prioritization)	9, 10	Cabarrus-Rowan MPO	R-5860	Division 9, 10											
ROWAN, CABARRUS	US 52	NCDOT	PROPOSED MISENHEIMER BYPASS TO PROPOSED ROCKWELL BYPASS. UPGRADE ROADWAY AND ACCESS MANAGEMENT.	4.54	Highway	STI (Prioritization)	9, 10	Cabarrus-Rowan MPO	R-5860A	Division 9, 10	NHP	2027	\$32,400,000	2027	\$1,600,000	2029	\$46,200,000)		\$80,200,000	
ANSON	US 74	NCDOT	NC 742 (GRAHAM STREET) TO ANSON HIGH SCHOOL ROAD. CONSTRUCT ACCESS MANAGEMENT IMPROVEMENTS.	1.5	Highway	STI (Prioritization)	10	Rocky River RPO	R-5871	Statewide Mobility	NHP	FUNDED FOR PRELIMINARY ENGINEERING ONLY	\$10,400,000	FUNDED FOR D PRELIMINARY ENGINEERING ONL	\$3,900,000 Y	FUNDED FOR PRELIMINARY ENGINEERING ONLY	\$10,800,000)		\$25,100,000	
ANSON	NEW ROUTE - WADESBORO BYPASS	NCDOT	US 74 WEST OF WADESBORO TO US 74 EAST OF WADESBORO. CONSTRUCT FREEWAY ON NEW LOCATION.	11.3	Highway	STI (Prioritization)	10	Rocky River RPO	R-5878												
ANSON	NEW ROUTE - WADESBORO BYPASS	NCDOT	US 74 WEST OF WADESBORO TO US 52 NORTH OF WADESBORO. CONSTRUCT FREEWAY ON NEW LOCATION.		Highway	STI (Prioritization)	10	Rocky River RPO	R-5878A	Not Funded	NHP	NOT FUNDED	\$4,000,000	NOT FUNDED	\$600,000	NOT FUNDED	\$104,300,000	NOT FUNDED		\$108,900,000	
ANSON	NEW ROUTE - WADESBORO BYPASS	NCDOT	US 52 NORTH OF WADESBORO TO US 74 EAST OF WADESBORO. CONSTRUCT FREEWAY ON NEW LOCATION.	6.44	Highway	STI (Prioritization)	10	Rocky River RPO	R-5878B	Region E	Т	2028	\$32,400,000	2028	\$3,200,000	2030	\$134,100,000)		\$169,700,000	
MECKLENBURG	US 74 (INDEPENDENCE BOULEVARD)	NCDOT	WEST OF IDLEWILD ROAD TO I-485. UPGRADE ROADWAY TO EXPRESSWAY WITH EXPRESS LANES AND CONSTRUCT IMPROVEMENTS ON PARALLEL ROUTES.		Highway	STI (Prioritization)	10	Charlotte Regional TPO	U-2509												
MECKLENBURG	US 74	NCDOT	SHARON FOREST DRIVE AND HARRIS BOULEVARD/VILLAGE LAKE DRIVE INTERSECTION AREA. CONSTRUCT GRADE SEPARATION AT SHARON FOREST DRIVE AND INTERCHANGE AT VILLAGE LAKE DRIVE.	1	Highway	STI (Prioritization)	10	Charlotte Regional TPO	U-2509AA	Statewide Mobility	NHP	2024	\$64,401,000	2024	\$1,800,000	2028	\$40,400,000)		\$106,601,000	SEGMENTS C1, C2
MECKLENBURG	US 74	NCDOT	SARDIS ROAD AND SR 3473 (SAM NEWELL ROAD) INTERSECTION AREA. CONSTRUCT INTERCHANGES AT SARDIS ROAD NORTH AND SAM NEWELL ROAD, CONSTRUCT EXTENSION OF SARDIS ROAD NORTH FROM US 74 TO AREQUIPA DRIVE EXTENSION, AND CONSTRUCT EXTENSION OF AREQUIPA DRIVE FROM SARDIS ROAD NORTH EXTENSION TO SAM NEWELL ROAD.		Highway	STI (Prioritization)	10	Charlotte Regional TPO	U-2509AB	Statewide Mobility	NHP	2024	\$66,499,000	2024	\$2,700,000	2028	\$45,306,000			\$114,505,000	SEGMENTS C6, C7A, C8
MECKLENBURG	US 74	NCDOT	INDEPENDENCE POINTE PARKWAY. CONSTRUCT ROADWAY ON NEW LOCATION FROM WINDSOR SQUARE DRIVE TO NC 51 (MATTHEWS TOWNSHIP PARKWAY).	0.7	Highway	STI (Prioritization)	10	Charlotte Regional TPO	U-2509AC	Statewide Mobility	NHP	2024	\$5,800,000	2024	\$3,500,000	2028	\$20,000,000			\$29,300,000	SEGMENT C11
MECKLENBURG	US 74	NCDOT	MATTHEWS-MINT HILL ROAD INTERSECTION AREA. CONSTRUCT INTERCHANGE AT MATTHEWS-MINT HILL ROAD AND EXTENSION OF NORTHEAST PARKWAY FROM OVERCASH DRIVE TO WAITING STREET.	0.23	Highway	STI (Prioritization)	10	Charlotte Regional TPO	U-2509AD	Statewide Mobility	NHP	2024	\$51,601,000) 2024	\$1,800,000	2028	\$26,999,000)		\$80,400,000	SEGMENT C10, C13
MECKLENBURG	US 74	NCDOT	WEST OF IDLEWILD ROAD TO WALLACE LANE. ADD GENERAL PURPOSE AND EXPRESS LANES AND CONSTRUCT EXPRESS LANE INTERCHANGE ON WEST SIDE OF CONFERENCE DRIVE.	0.95	Highway	STI (Prioritization)	10	Charlotte Regional TPO	U-2509B	Statewide Mobility	NHP	2025	\$26,001,000	2025	\$0	2029	\$25,251,000)		\$51,252,000	SEGMENT M1
MECKLENBURG	US 74	NCDOT	WALLACE LANE TO SARDIS ROAD. ADD GENERAL PURPOSE AND EXPRESS LANES AND CONSTRUCT EXPRESS LANE INTERCHANGE AT SARDIS ROAD.	2.45	Highway	STI (Prioritization)	10	Charlotte Regional TPO	U-2509C	Statewide Mobility	NHP	FUNDED FOR PRELIMINARY ENGINEERING ONLY	\$39,200,000	FUNDED FOR PRELIMINARY ENGINEERING ONL	\$5,600,000 Y	FUNDED FOR PRELIMINARY ENGINEERING ONLY	\$70,349,000			\$115,149,000	SEGMENT M2

			BASIC PROJECT INFORMATION											FISC	AL YEAR PROJECT PHA	SE SCHEDULED TO S	TART				
COUNTY(S)	ROUTE/CITY	RESPONSIBLE AGENCY	DESCRIPTION	LENGTH (MILES)	MODE	FUNDING PROGRAM	DIVISION(S)	MPOs/RPOs	PROJECT ID	STI CATEGORY FUNDED	FUNDING SOURCE (SEE FUNDING SOURCES TAB FOR MORE INFO)	RIGHT-OF-WAY PROJECTED SCHEDULE	TOTAL REMAINING FUNDS NEEDED FOR RIGHT-OF-WAY	UTILITIES PROJECTED SCHEDULE	TOTAL REMAINING FUNDS NEEDED FOR UTILITIES	CONSTRUCTION PROJECTED SCHEDULE	TOTAL REMAINING FUNDS NEEDED FOR CONSTRUCTION	PROJECTED SCHEDULE FOR OTHER ACTIVITIES	TOTAL REMAINING FUNDS FOR OTHER ACTIVITIES	TOTAL REMAINING FUNDS NEEDED	COMMENT
MECKLENBURG	US 74	NCDOT	SARDIS ROAD TO I-485. ADD GENERAL PURPOSE AND EXPRESS LANES, CONSTRUCT EXPRESS LANE INTERCHANGES AT I-485 AND EAST SIDE OF CONFERENCE DRIVE, AND RECONSTRUCT INTERCHANGE AT NC 51 (MATTHEWS TOWNSHIP PARKWAY).	3.23	Highway	STI (Prioritization)	10	Charlotte Regional TPO	U-2509D	Statewide Mobility	NHP	FUNDED FOR PRELIMINARY ENGINEERING ONLY	\$92,300,000	FUNDED FOR PRELIMINARY ENGINEERING ONLY	\$10,300,000	FUNDED FOR PRELIMINARY ENGINEERING ONLY	\$202,205,000			\$304,805,000	SEGMENTS C14, M3
MECKLENBURG	US 74 PARALLEL ROUTES	NCDOT	KREFELD DRIVE, AREQUIPA DRIVE, AND INDEPENDENCE POINTE PARKWAY. CONSTRUCT MULTIPLE SEGMENTS, PART ON NEW LOCATION.	3.39	Highway	STI (Prioritization)	10	Charlotte Regional TPO	U-2509E	Not Funded	T	NOT FUNDED	\$43,200,000	NOT FUNDED	\$3,500,000	NOT FUNDED	\$61,200,000	NOT FUNDED		\$107,900,000	SEGMENTS C3, C4, C5, C7B, C12
MECKLENBURG	SR 3156 (MARGARET WALLACE ROAD)	NCDOT	SR 3156 (MARGARET WALLACE ROAD) AND AREQUIPA DRIVE. IMPROVE INTERSECTION.	0.5	Highway	STI (Prioritization)	10	Charlotte Regional TPO	U-2509EA	Division 10	L, T(DA)	2025	\$8,568,000			2028	\$5,797,000			\$14,365,000	PROJECT PREVIOUSLY HL-0054.\$5.568M IN STBG-DA FUNDS SWITCHED WITH \$5.568M IN STATE TRUST FUNDS "T(DA)" FOR ROW, AND \$3.767M IN STBG-DA FUNDS SWITCHED WITH \$3.767M IN STATE TRUST FUNDS "T(DA)" FOR CON AS PART OF FUND SWAP.
MECKLENBURG	INDEPENDENCE POINTE PARKWAY	NCDOT	SARDIS ROAD TO SR 3474 (SAM NEWELL ROAD). CONSTRUCT ROADWAY ON NEW LOCATION.	0.63	Highway	STI (Prioritization)	10	Charlotte Regional TPO	U-2509EB	Division 10	Т	2025	\$1,200,000	2025	\$190,000	2028	\$12,000,000			\$13,390,000	SEGMENT C9
CABARRUS	SR 1394 (POPLAR TENT ROAD)	NCDOT	SR 1445 (DERITA ROAD) TO US 29/601 BYPASS. WIDEN	6.1	Highway	STI (Prioritization)	10	Cabarrus-Rowan MPO	U-3415												
CABARRUS	SR 1394 (POPLAR TENT ROAD)	NCDOT	TO MULTI-LANES. EAST OF I-85 TO GEORGE LILES PARKWAY. WIDEN TO	2.96	Highway	STI (Prioritization)	10	Cabarrus-Rowan MPO	U-3415A	Division 10	Т	2026	\$12,900,000	2026	\$900,000	2029	\$27,712,000			\$41,512,000	
CABARRUS	SR 1394 (POPLAR TENT ROAD)	NCDOT	MULTI-LANES. GEORGE LILES PARKWAY TO US 29/601. WIDEN TO MULTI		Highway	STI (Prioritization)	10	Cabarrus-Rowan MPO	U-3415B	Not Funded	Ŧ	NOT FUNDED	\$9,900,000		\$13,200,000	NOT FUNDED	\$32,900,000	NOT FUNDED		\$56,000,000	
UNION	NC 84	NCDOT	LANES. NC 16 TO SR 1008 (WAXHAW-INDIAN TRAIL ROAD) IN WESLEY CHAPEL. CONSTRUCT FOUR LANE ROADWAY,	4.02	Highway	STI (Prioritization)	10	Charlotte Regional TPO	U-3467	Region E	BGANY	2024	\$70,000,000		\$3,000,000	2027	\$44,898,000			\$117,898,000	
UNION	US 601	NCDOT	PART ON NEW LOCATION. EXISTING US 74 TO THE MONROE BYPASS. WIDEN TO	0.89	Highway	STI (Prioritization)	10	Charlotte Regional TPO	U-4024	Region E	Т	2028	\$3,300,000	2028	\$400,000	2031	\$13,700,000			\$17.400.000	COORDINATE WITH U-5723
MECKLENBURG	NEW ROUTE		MULTI-LANES. SR 3457 (CAMPUS RIDGE ROAD) TO SR 3448 (PLEASANT PLAINS ROAD) IN MATTHEWS. CONSTRUCT TWO LANE ROADWAY ON NEW LOCATION.	1.1	Highway	STI (Prioritization)	10	Charlotte Regional TPO	U-4713	Region 2	·	2020	<i>\$3,300,000</i>	2020	\$ +00,000	2031	ψ10,7 00,000			ψ17, που, σου	COOMMAN WITH O 3725
MECKLENBURG	SR 3440 (MCKEE ROAD) EXTENSION	NCDOT	SR 3448 (PLEASANT PLAINS ROAD) TO SR 1009 (JOHN STREET). CONSTRUCT TWO LANE ROADWAY ON NEW LOCATION.	0.75	Highway	STI (Prioritization)	10	Charlotte Regional TPO	U-4713A	Division 10	L, T	2020	\$2,680,000	2021	\$1,100,000	2025	\$14,680,000	2020	\$1,155,000	\$19,615,000	RIGHT-OF-WAY IN PROGRESS. BUILD NC BOND FUNDING: \$888,488 FOR PE, PAYBACK FY 2020-2034 (FY 2019 / YR 1 SALE); \$280,117 FOR ROW, PAYBACK FY 2020-2034 (FY 2019 / YR 1 SALE); \$4M FOR CONSTRUCTION, PAYBACK FY 2024-2038 (FY 2024 / YR 6 SALE)
UNION, MECKLENBURG	SR 1009 (JOHN STREET-OLD MONROE ROAD)	NCDOT	SR 3448-SR 3474 (TRADE STREET) TO SR 1377 (WESLEY CHAPEL-STOUTS ROAD). WIDEN TO MULTI-LANES.	6.5	Highway	STI (Prioritization)	10	Charlotte Regional TPO	U-4714												OTHER FUNDS PROVIDED BY TOWN OF INDIAN TRAIL.
MECKLENBURG	SR 1009 (JOHN STREET-OLD MONROE ROAD)	NCDOT	SR 3448-SR 3474 (TRADE STREET) TO WEST OF I-485.	1.01	Highway	STI (Prioritization)	10	Charlotte Regional TPO	U-4714AA	Division 10	BGANY, T	2028	\$9,149,000	2028	\$1,900,000	2030	\$14,301,000			\$25,350,000	
MECKLENBURG	SR 1009 (JOHN STREET-OLD MONROE ROAD)	NCDOT	I-485. IMPROVE INTERCHANGE.	1	Highway	STI (Prioritization)	10	Charlotte Regional TPO	U-4714AB	Division 10											LET WITH I-5507
UNION, MECKLENBURG	SR 1009 (JOHN STREET-OLD MONROE ROAD)	NCDOT	EAST OF I-485 TO WEST OF MORNINGSIDE MEADOW LANE.	2.02	Highway	STI (Prioritization)	10	Charlotte Regional TPO	U-4714AC	Division 10	BGANY, BGDA, S(M), T, T(DA)	2019	\$11,780,000	2019	\$2,200,000	2025	\$21,939,000			\$35,919,000	TO BE LET WITH U-4714B. BUILD NC BOND FUNDING: \$7.0M FOR CONSTRUCTION, PAYBACK FY 2025-2038 (FY 2024 / YR 6 SALE). \$7.7M IN STBG-DA FUNDS SWITCHED WITH \$7.7M IN STATE TRUST FUNDS "T(DA)" AS PART OF FUND SWAP. RIGHT-OF-WAY IN PROGRESS.
UNION	SR 1009 (JOHN STREET-OLD MONROE ROAD)	NCDOT	WEST OF MORNINGSIDE MEADOW LANE TO EAST OF SR 1377 (WESLEY CHAPEL-STOUTS ROAD).	3.16	Highway	STI (Prioritization)	10	Charlotte Regional TPO	U-4714B	Division 10	BGANY, BGDA, O, S(M), T	2021	\$46,000,000	2021	\$4,500,000	2026	\$50,240,000			\$100,740,000	RIGHT-OF-WAY IN PROGRESS. TO BE LET WITH U-4714AC. BUILD NC BOND FUNDING: \$15.0M FOR CONSTRUCTION, PAYBACK FY 2025-2038 (FY 2024 / YR 6 SALE); \$8.5M FOR CONSTRUCTION, PAYBACK FY 2026-2040 (FY 2026 / YR 8 SALE).
UNION, MECKLENBURG	SR 3174 / 1501 (IDLEWILD ROAD)	NCDOT	SR 3175 (STALLINGS ROAD) TO SR 1524 (STEVENS MILL ROAD). WIDEN ROADWAY	0.77	Highway	STI (Prioritization)	10	Charlotte Regional TPO	U-4913												
MECKLENBURG	SR 3174 (IDLEWILD ROAD)	NCDOT	SR 3175 (STALLINGS ROAD) TO I-485. WIDEN TO FOUR LANES.	0.26	Highway	STI (Prioritization)	10	Charlotte Regional TPO	U-4913A	Division 10	Т	2026	\$750,000	2026	\$250,000	2028	\$4,400,000			\$5,400,000	
UNION, MECKLENBURG	SR 3174 / SR 1501 (IDLEWILD ROAD)	NCDOT	I-485 TO SR 1524 (STEVENS MILL ROAD). WIDEN TO SIX LANES.	0.77	Highway	STI (Prioritization)	10	Charlotte Regional TPO	U-4913B	Not Funded	Т	NOT FUNDED	\$14,886,000	NOT FUNDED	\$636,000	NOT FUNDED	\$21,500,000	NOT FUNDED		\$37,022,000	
MECKLENBURG	NC 51	NCDOT	MATTHEWS TOWNSHIP PARKWAY TO SR 3128 (LAWYERS ROAD). WIDEN TO MULTI-LANES.	3.95	Highway	STI (Prioritization)	10	Charlotte Regional TPO	U-5007	Region E	Т	FUNDED FOR PRELIMINARY ENGINEERING ONLY	\$39,201,000	FUNDED FOR PRELIMINARY ENGINEERING ONLY	\$10,700,000	FUNDED FOR PRELIMINARY ENGINEERING ONLY	\$68,001,000			\$117,902,000	
UNION	US 74 (ROOSEVELT BOULEVARD)	NCDOT	SR 1514 (ROCKY RIVER ROAD) INTERSECTION. RECONFIGURE TO REDUCED CONFLICT INTERSECTION.	0.5	Highway	STI (Prioritization)	10	Charlotte Regional TPO	U-5703												OTHER FUNDS PROVIDED BY THE CITY OF MONROE
UNION	US 74 (ROOSEVELT BLVD)	NCDOT	SR 1514 (ROCKY RIVER ROAD) INTERSECTION. RECONFIGURE TO REDUCED CONFLICT INTERSECTION.	0.5	Highway	STI (Prioritization)	10	Charlotte Regional TPO	U-5703A	Statewide Mobility											COMPLETE
UNION	US 74 (ROOSEVELT BLVD)	NCDOT	REALIGN JAMES HAMILTON ROAD TO INTERSECT WITH SR 1514 (ROCKY RIVER ROAD) AT MYERS ROAD.	0.14	Highway	STI (Prioritization)	10	Charlotte Regional TPO	U-5703B	Statewide Mobility	О, Т	2023	\$3,457,000	2023	\$325,000	2026	\$1,741,000				RIGHT-OF-WAY IN PROGRESS.
UNION	US 74	NCDOT	US 601 INTERCHANGE. CONSTRUCT IMPROVEMENTS.	1	Highway	STI (Prioritization)	10	Charlotte Regional TPO	U-5723	Statewide Mobility	T					2028	\$16,500,000			\$16,500,000	RIGHT-OF-WAY IN PROGRESS. COORDINATE WITH U-4024
CABARRUS	NC 3 (DALE EARNHARDT BOULEVARD)	NCDOT	INTERSECTION OF NC 3 (DALE EARNHARDT BOULEVARD) AND US 29/601 (CANNON BOULEVARD). CONSTRUCT INTERSECTION IMPROVEMENTS.	0.5	Highway	STI (Prioritization)	10	Cabarrus-Rowan MPO	U-5761	Region E	т					2026	\$8,100,000				RIGHT-OF-WAY IN PROGRESS.

			BASIC PROJECT INFORMATION	N										FIS	CAL YEAR PROJECT PHA	SE SCHEDULED TO S	TART				
COUNTY(S)	ROUTE/CITY	RESPONSIBLE AGENCY	DESCRIPTION	LENGTH (MILES)	MODE	FUNDING PROGRAM	DIVISION(S)	MPOs/RPOs	PROJECT ID	STI CATEGORY FUNDED	FUNDING SOURCE (SEE FUNDING SOURCES TAB FOR MORE INFO)	RIGHT-OF-WAY PROJECTED SCHEDULE	TOTAL REMAINING FUNDS NEEDED FOR RIGHT-OF-WAY	UTILITIES PROJECTED SCHEDULE	TOTAL REMAINING FUNDS NEEDED FOR UTILITIES	CONSTRUCTION PROJECTED SCHEDULE	TOTAL REMAINING FUNDS NEEDED FOR CONSTRUCTION		TOTAL REMAINING FUNDS FOR OTHER ACTIVITIES	TOTAL REMAINING FUNDS NEEDED	COMMENT
MECKLENBURG	NC 51 (MATTHEWS TOWNSHIP PARKWAY)	NCDOT	SR 3356 (SARDIS ROAD) TO SR 1010 (EAST JOHN STREET/ MONROE ROAD). WIDEN TO SIX LANES.	0.75	Highway	STI (Prioritization)	10	Charlotte Regional TPO	U-5763	Region E	Т	2026	\$16,000,000	2026	\$5,600,000	2029	\$21,701,000			\$43,301,000	
UNION	US 74	NCDOT	NC 200 (DICKERSON BOULEVARD) TO SR 1007 (ROCKY	2.8	Highway	STI (Prioritization)	10	Charlotte Regional TPO	U-5764	Region E	Т	2025	\$24,501,000	2025	\$2,700,000	2028	\$43,399,000			\$70,600,000	RIGHT-OF-WAY IN PROGRESS. COORDINATE
MECKLENBURG	NC 73 (SAM FURR ROAD)	NCDOT	RIVER ROAD). WIDEN TO SIX LANES. SR 5544 (WEST CATAWBA AVENUE) TO SR 2316	1.12	Highway	STI (Prioritization)	10	Charlotte Regional TPO	U-5765	Region E	Т	2023	\$58,430,000	2023	\$7,500,000	2026	\$29,201,000			\$95,131,000	WITH U-5931 COORDINATE WITH R-5721. RIGHT-OF-WAY
MECKLENBURG	NC 160	NCDOT	(NORTHCROSS DRIVE). WIDEN TO SIX LANES. SOUTH CAROLINA LINE TO I-485. WIDEN TO MULTI-	6.8	Highway	STI (Prioritization)	10	Charlotte Regional TPO	U-5766	_											IN PROGRESS.
MECKLENBURG	NC 160	NCDOT	SOUTH CAROLINA LINE TO NC 49 (SOUTH TRYON ROAD).	2.04	Highway	STI (Prioritization)	10	Charlotte Regional TPO	U-5766A	Region E	т	2025	\$20,500,000	2025	\$4,100,000	2028	\$65,399,000			\$89,999,000	
MECKLENBURG	NC 160	NCDOT	WIDEN TO MULTI-LANES. NC 49 (SOUTH TRYON ROAD) TO I-485. WIDEN TO MULT		Highway	STI (Prioritization)	10	Charlotte Regional TPO	U-5766B	Region E	т	2026	\$59,400,000	2026	\$6,500,000	2029	\$65,801,000			\$131,701,000	
MECKEENBOKG	146 100	Nebol	NORTHCROSS CENTER COURT TO SR 2147	4.51	ingilway	STITITUTEZZEGOTY	10	Charlotte Regional 11 0	0 37000	Region E	'	2020	\$35,400,000	2020	ψ0,300,000	2023	ψ00,001,000			Ψ101,701,000	BUILD NC BOND FUNDING: \$11.8M FOR
MECKLENBURG	US 21 (STATESVILLE ROAD)	NCDOT	(WESTMORELAND ROAD). WIDEN TO MULTI-LANES.	1.22	Highway	STI (Prioritization)	10	Charlotte Regional TPO	U-5767	Region E	Т	2026	\$39,080,000	2026	\$4,400,000	2029	\$27,303,000			\$70,783,000	RIGHT OF WAY PAYBACK 2026 - 2040 (FY 2026 / YR 8 SALE)
MECKLENBURG	NC 49 & BACK CREEK CHURCH ROAD	NCDOT	NC 49, JOHN KIRK DRIVE TO I-485. WIDEN TO SIX LANES. REALIGN BACK CREEK CHURCH ROAD ON NEW LOCATION TO THE NC 49 AND MALLARD CREEK CHURCH ROAD INTERSECTION. CLOSE EXISTING AT GRADE RAIL CROSSING AT NC 49 AND BACK CREEK CHURCH ROAD.	N	Highway	STI (Prioritization)	10	Charlotte Regional TPO	U-5768	Region E	L, T	2026	\$29,400,000	2026	\$4,000,000	2029	\$56,300,000			\$89,700,000	LOCAL FUNDING PROVIDED BY THE CITY OF CHARLOTTE
UNION	NC 16 (PROVIDENCE ROAD SOUTH)	NCDOT	SR 1316 (REA ROAD EXTENSION) TO SR 3530 (WAXHAW PARKWAY) IN WAXHAW. WIDEN TO MULTI-LANES.	5.7	Highway	STI (Prioritization)	10	Charlotte Regional TPO	U-5769												
UNION	NC 16 (PROVIDENCE ROAD SOUTH)	NCDOT	SR 1316 (REA ROAD EXTENSION) TO SR 1307 (BONDS GROVE CHURCH RD). WIDEN TO MULTI-LANES.	4.05	Highway	STI (Prioritization)	10	Charlotte Regional TPO	U-5769A	Region E	Т	2025	\$5,700,000	2025	\$3,400,000	2029	\$26,402,000			\$35,502,000	
UNION	NC 16 (PROVIDENCE ROAD SOUTH)	NCDOT	SR 1307 (BONDS GROVE CHURCH RD) INTERSECTION. CONSTRUCT INTERIM SAFETY IMPROVEMENTS.	0.5	Highway	STI (Prioritization)	10	Charlotte Regional TPO	U-5769AA	Region E	HSIP, T	2024	\$4,000,000	2024	\$1,000,000	2026	\$1,100,000			\$6,100,000	
UNION	NC 16 (PROVIDENCE ROAD SOUTH)	NCDOT	SR 1307 (BONDS GROVE CHURCH RD) TO SR 3530 (WAXHAW PARKWAY) IN WAXHAW. WIDEN TO MULTI- LANES.	1.73	Highway	STI (Prioritization)	10	Charlotte Regional TPO	U-5769B	Region E	Т	2025	\$15,501,000	2024	\$2,800,000	2029	\$31,400,000			\$49,701,000	
MECKLENBURG	US 21	NCDOT	SR 2136 (GILEAD ROAD) TO HOLLY POINT DRIVE. WIDEN TO FOUR LANES.	2.21	Highway	STI (Prioritization)	10	Charlotte Regional TPO	U-5771	Region E	BA, L, T, T(DA)	2022	\$53,050,000	2022	\$1,600,000	2026	\$35,310,000			\$89,960,000	RIGHT-OF-WAY IN PROGRESS.
MECKLENBURG	NC 115 (OLD STATESVILLE ROAD)	NCDOT	NC 24 (HARRIS BOULEVARD) TO I-485. WIDEN TO MULTI- LANES.	2.16	Highway	STI (Prioritization)	10	Charlotte Regional TPO	U-5772	Region E	Т	2028	\$6,500,000	2028	\$4,300,000	2031	\$33,700,000			\$44,500,000	
MECKLENBURG	CHARLOTTE	NCDOT	SR 2940 (EASTWAY DRIVE) AND SHAMROCK DRIVE. CONSTRUCT INTERSECTION IMPROVEMENTS. FULLWOOD LANE TO WEDDINGTON ROAD. WIDEN TO	0.5	Highway	STI (Prioritization)	10	Charlotte Regional TPO	U-5803	Division 10	BGANY, L	2025	\$3,000,000			2026	\$25,638,000			\$28,638,000	CHARLOTTE FOR RIGHT-OF-WAY AND CONSTRUCTION - CITY PAYING 100% OF PRELIMINARY ENGINEERING AND UTILITIES. \$7.82M IN STBG-DA FUNDS SWITCHED WITH \$7.82M IN STBG-ANYAREA FUNDS AS PART OF FUND SWAP.
MECKLENBURG	SR 3448 (SOUTH TRADE STREET)	NCDOT	FOUR-LANES. FULLWOOD LANE TO FOUR MILE CREEK. WIDEN TO FOUR	0.5	Highway	STI (Prioritization)	10	Charlotte Regional TPO	U-5804												COMPLETE - BY TOWN OF MATTHEWS USING
MECKLENBURG	SR 3448 (SOUTH TRADE STREET)	NCDOT	LANES.	0.43	Highway	STI (Prioritization)	10	Charlotte Regional TPO	U-5804A												TOWN FUNDS.
MECKLENBURG	SR 3448 (SOUTH TRADE STREET)	NCDOT	FOUR MILE CREEK TO WEDDINGTON ROAD. WIDEN TO FOUR-LANES.	0.13	Highway	STI (Prioritization)	10	Charlotte Regional TPO	U-5804B	Division 10	Т					2019	\$1,470,000				COMPLETE. BUILD NC BOND FUNDING: \$1.134 M FOR CONSTRUCTION, PAYBACK FY 2019-2033 (FY 2019 / YR 1 SALE).
MECKLENBURG	SR 1009 (MONROE ROAD)	NCDOT	INTERSECTION OF SR 1009 (MONROE ROAD) AND RAMA ROAD/IDLEWILD ROAD. CONSTRUCT INTERSECTION IMPROVEMENTS.	0.5	Highway	STI (Prioritization)	10	Charlotte Regional TPO	U-5805	Division 10	BGANY, L, S(M), T	2020	\$1,218,000			2024	\$7,440,000			\$8,658,000	RIGHT-OF-WAY IN PROGRESS. \$4.24M IN BGANY USED AS PART OF FUND SWAP. COMPLETE. \$1.5M PROVIDED BY CITY OF
CABARRUS	SR 2894 (CONCORD MILLS BOULEVARD)	NCDOT	INTERSECTION OF SR 2894 (CONCORD MILLS BOULEVARD) AND ENTRANCE #1 - KINGS GRANT PAVILION. CONSTRUCT 2-LANE GRADE SEPARATED DIRECTIONAL LEFT FLYOVER.	1	Highway	STI (Prioritization)	10	Cabarrus-Rowan MPO	U-5806	Division 10	Т					2021	\$10,380,000	2021	\$1,755,000	\$12,135,000	CONCORD; BUILD NC BOND FUNDING: \$1.363 M FOR PE, PAYBACK FY 2021-2035 (FY 2021 / YR 2&3 SALE); \$8.068 M FOR CONSTRUCTION, PAYBACK FY 2021-2035 (FY 2021 / YR 2&3 SALE)
MECKLENBURG	SR 2136 (GILEAD ROAD)	NCDOT	US 21 (STATESVILLE ROAD) TO NC 115. WIDEN TO MULTI LANES.	0.68	Highway	STI (Prioritization)	10	Charlotte Regional TPO	U-5807	Division 10	Т	2028	\$38,295,000	2028	\$2,000,000	2031	\$8,700,000				BUILD NC BONDS: \$16M FOR RIGHT-OF- WAY, PAYBACK FY 2028-2042 (YR 10 / 2028 SALE)
UNION	SR 1362 (CHESTNUT LANE CONNECTOR)	NCDOT	SR 1367 (MATTHEWS INDIAN TRAIL ROAD) TO SR 1368 (GRIBBLE ROAD). CONSTRUCT ROAD ON NEW LOCATION INTERSECTION OF US 74 AND EXISTING SR 1362 (CHESTNUT LANE CONNECTOR). CONSTRUCT INTERSECTION IMPROVEMENTS.	0.39	Highway	STI (Prioritization)	10	Charlotte Regional TPO	U-5808	Division 10	Т	2019	\$1,615,000	2019	\$1,200,000	2024	\$18,061,000			\$20,876,000	RIGHT-OF-WAY IN PROGRESS
UNION	US 74	NCDOT	INTERSECTION OF US 74 AND SECREST SHORTCUT ROAD. CONSTRUCT IMPROVEMENTS.	0.5	Highway	STI (Prioritization)	10	Charlotte Regional TPO	U-5931	Statewide Mobility	Т	2025	\$1,099,000	2025	\$520,000	2028	\$4,600,000			\$6,219,000	RIGHT-OF-WAY IN PROGRESS. COORDINATE WITH U-5764.
MECKLENBURG	NC 16 (BROOKSHIRE BOULEVARD)	NCDOT	I-85 TO IDAHO DRIVE. ADD WESTBOUND THROUGH LAN ON NC 16 BETWEEN A POINT WEST OF IDAHO DRIVE AND I-85. IMPROVE I-85 NORTHBOUND RAMP TO EASTBOUND NC 16.	0.38	Highway	STI (Prioritization)	10	Charlotte Regional TPO	U-5955	Region E											
MECKLENBURG	NC 16 (BROOKSHIRE BOULEVARD)	NCDOT	IMPROVE I-85 NORTHBOUND RAMP TO EASTBOUND NC 16.		Highway	STI (Prioritization)	10	Charlotte Regional TPO	U-5955A	Region E	Т					2023	\$2,700,000			\$2,700,000	UNDER CONSTRUCTION.
MECKLENBURG	NC 16 (BROOKSHIRE BOULEVARD)	NCDOT	IDAHO DRIVE INTERSECTION. CONVERT INTERSECTION TO AN INTERCHANGE.	0.38	Highway	STI (Prioritization)	10	Charlotte Regional TPO	U-5955B	Region E	NHP	2026	\$4,300,000	2026	\$345,000	2029	\$12,700,000			\$17,345,000	
CABARRUS	US 29	NCDOT	REALIGN UNION CEMETERY ROAD TO INTERSECT US 29 AT ROCK HILL CHURCH ROAD AND CONSTRUCT IMPROVEMENTS ALONG US 29 FROM 0.6 MILE WEST OF ROCK HILL CHURCH ROAD TO JUST EAST OF ROCK HILL CHURCH ROAD.		Highway	STI (Prioritization)	10	Cabarrus-Rowan MPO	U-5956	Region E	Т	2022	\$3,400,000	2022	\$2,100,000	2026	\$18,700,000			\$24,200,000	RIGHT-OF-WAY IN PROGRESS.
MECKLENBURG	NC 27 (FREEDOM DRIVE)	NCDOT	SR 1644 (TODDVILLE ROAD) TO SR 1600 (MOORES CHAPEL ROAD). WIDEN TO 4-LANES.	1.25	Highway	STI (Prioritization)	10	Charlotte Regional TPO	U-5957	Region E	T	2026	\$13,100,000	2026	\$500,000	2030	\$17,900,000			\$31,500,000	
MECKLENBURG	SR 2467 (MALLARD CREEK ROAD)	NCDOT	SR 2472 (MALLARD CREEK CHURCH ROAD) TO BREEZEWOOD DRIVE. WIDEN TO FOUR-LANES.	1.48	Highway	STI (Prioritization)	10	Charlotte Regional TPO	U-6028	Division 10	Т	2027	\$7,700,000	2027	\$4,000,000	2031	\$20,400,000			\$32,100,000	

	T T		BASIC PROJECT INFORMATION	1	ı	ı					ı		ı	FIS	CAL YEAR PROJECT PHA	ASE SCHEDULED TO S	START		T		
COUNTY(S)	ROUTE/CITY	RESPONSIBLE AGENCY	DESCRIPTION	LENGTH (MILES)	MODE	FUNDING PROGRAM	DIVISION(S)	MPOs/RPOs	PROJECT ID	STI CATEGORY FUNDED	FUNDING SOURCE (SEE FUNDING SOURCES TAB FOR MORE INFO)	RIGHT-OF-WAY PROJECTED SCHEDULE	TOTAL REMAINING FUNDS NEEDED FOR RIGHT-OF-WAY	UTILITIES PROJECTED SCHEDULE	TOTAL REMAINING FUNDS NEEDED FOR UTILITIES	CONSTRUCTION PROJECTED SCHEDULE	TOTAL REMAINING FUNDS NEEDED FOR CONSTRUCTION	PROJECTED SCHEDULE FOR OTHER ACTIVITIES	TOTAL REMAINING FUNDS FOR OTHER ACTIVITIES	TOTAL REMAINING FUNDS NEEDED	G COMMENT
CABARRUS, MECKLENBURG	POPLAR TENT ROAD	NCDOT	DERITA ROAD TO NC 73. WIDEN TO FOUR-LANES.	4.24	Highway	STI (Prioritization)	10	Cabarrus-Rowan MPO, Charlotte Regional TPO	U-6029	Not Funded	Т	NOT FUNDED	\$43,403,000	NOT FUNDED	\$1,085,000	NOT FUNDED	\$80,200,000	NOT FUNDED		\$124,688,000	o o
MECKLENBURG	SR 4979 (BALLANTYNE COMMONS PARKWAY)	NCDOT	ANNALEXA LANE TO WILLIAMS POND LANE. WIDEN TO FOUR-LANES.	1.71	Highway	STI (Prioritization)	10	Charlotte Regional TPO	U-6030	Not Funded	Т	NOT FUNDED	\$22,700,000	NOT FUNDED	\$4,610,000	NOT FUNDED	\$24,298,000	NOT FUNDED		\$51,608,000	o de la companya de l
UNION	SR 1009 (CHARLOTTE AVENUE)	NCDOT	SEYMOUR STREET TO NC 200 (DICKERSON BOULEVARD). WIDEN TO FOUR-LANES DIVIDED.	0.37	Highway	STI (Prioritization)	10	Charlotte Regional TPO	U-6031	Division 10	Т	2028	\$7,700,000	2028	\$4,500,000	2031	\$10,101,000			\$22,301,000	o o
MECKLENBURG, CABARRUS	SR 2467 (MALLARD CREEK ROAD)/ SR 1445 (DERITA ROAD	NCDOT	I-485 TO SR 2894 (CONCORD MILLS BOULEVARD). WIDEN TO SIX LANES.	0.87	Highway	STI (Prioritization)	10	Charlotte Regional TPO, Cabarrus- Rowan MPO	U-6032	Division 10	Т	2022	\$11,500,000	2022	\$2,600,000	2025	\$27,525,000			\$41,625,000	RIGHT-OF-WAY IN PROGRESS. BUILD NC 0 BOND FUNDING: \$6M FOR CONSTRUCTION, PAYBACK FY 2025-2038 (FY 2024 / YR 6 SALE)
ROWAN, CABARRUS	SR 2739 (NORTH MAIN STREET / SOUTH MAIN STREET)	NCDOT	SR 2000 (JACKSON PARK ROAD) / NORTH LOOP ROAD IN KANNAPOLIS TO SR 1211 (KIMBALL ROAD) IN CHINA GROVE. UPGRADE ROADWAY INCORPORATING BICYCLE LANES AND SIDEWALKS.	4.26	Highway	STI (Prioritization)	9, 10	Cabarrus-Rowan MPO	U-6062	Division 9, 10	Т	2028	\$28,043,000	2028	\$11,400,000	2031	\$25,501,000			\$64,944,000	0 COORDINATE WITH EB-5921
MECKLENBURG	US 74 (INDEPENDENCE BOULEVARD)	NCDOT	I-277 TO WEST OF IDLEWILD ROAD. WIDEN ROADWAY TO ALLOW FOR TWO-WAY EXPRESS LANES.	4.85	Highway	STI (Prioritization)	10	Charlotte Regional TPO	U-6103	Statewide Mobility	NHP	2025	\$10,500,000	2025	\$1,100,000	2029	\$93,200,000			\$104,800,000)
MECKLENBURG	US 521 (LANCASTER HIGHWAY/ JOHNSTON ROAD)	NCDOT	SOUTH CAROLINA STATE LINE TO SR 4979 (BALLANTYNE COMMONS PARKWAY). WIDEN TO MULTI-LANES.	2.95	Highway	STI (Prioritization)	10	Charlotte Regional TPO	U-6109	Region E	NHP	2026	\$5,000,000	2026	\$1,700,000	2029	\$47,400,000			\$54,100,000	3
MECKLENBURG	SR 3687 (PARK ROAD)	NCDOT	JOHNSTON ROAD TO NC 51 (PINEVILLE-MATTHEWS ROAD). WIDEN TO MULTI-LANES.	0.88	Highway	STI (Prioritization)	10	Charlotte Regional TPO	U-6165	Not Funded	BGANY	NOT FUNDED	\$21,255,000	NOT FUNDED	\$2,000,000	NOT FUNDED	\$9,400,000	NOT FUNDED		\$32,655,000	١
MECKLENBURG	NEW ROUTE	NCDOT	SR 3168 (SAM NEWELL ROAD) TO SR 5215 (NORTHEAST PARKWAY. CONSTRUCT MULTI-LANES ON NEW LOCATION.	0.46	Highway	STI (Prioritization)	10	Charlotte Regional TPO	U-6166	Not Funded	Т	NOT FUNDED	\$6,600,000	NOT FUNDED	\$500,000	NOT FUNDED	\$8,498,000	NOT FUNDED		\$15,598,000	٥
MECKLENBURG	ARDREY KELL ROAD	NCDOT	US 521 (JOHNSTON ROAD) TO SR 3624 (REA ROAD). WIDEN TO MULTI-LANES.	2.68	Highway	STI (Prioritization)	10	Charlotte Regional TPO	U-6167	Not Funded	BGANY	NOT FUNDED	\$94,300,000	NOT FUNDED	\$1,500,000	NOT FUNDED	\$31,401,000	NOT FUNDED		\$127,201,000	٥
MECKLENBURG	SR 1441 (CAROWINDS BOULEVARD EXTENSION)	NCDOT	NC 49 (SOUTH TRYON STREET TO NC 160 (STEELE CREEK ROAD). CONSTRUCT TWO LANE DIVIDED ROADWAY ON NEW LOCATION.	1.6	Highway	STI (Prioritization)	10	Charlotte Regional TPO	U-6168	Not Funded	Т	NOT FUNDED	\$9,700,000	NOT FUNDED	\$1,600,000	NOT FUNDED	\$18,800,000	NOT FUNDED		\$30,100,000)
UNION	SR 1009 (OLD MONROE ROAD)	NCDOT	SR 1377 (WESLEY CHAPEL-STOUTS ROAD) TO SR 1349 (AIRPORT ROAD).	2.01	Highway	STI (Prioritization)	10	Charlotte Regional TPO	U-6169	Not Funded	BGANY	NOT FUNDED	\$3,000,000	NOT FUNDED	\$2,800,000	NOT FUNDED	\$26,100,000	NOT FUNDED		\$31,900,000	0
UNION	SR 1004 (LAWYERS ROAD)	NCDOT	I-485 TO SR 1524 (STEVENS MILL ROAD). WIDEN ROADWAY TO FOUR LANES.	0.25	Highway	STI (Prioritization)	10	Charlotte Regional TPO	U-6170	Division 10	Т	2027	\$3,000,000	2027	\$1,400,000	2030	\$8,800,000			\$13,200,000	0
MECKLENBURG	BAILEY ROAD EXTENSION	NCDOT	US 21 (STATESVILLE ROAD) TO FUTURE NORTHCROSS DRIVE EXTENSION. CONSTRUCT 2 LANE ROADWAY ON	0.24	Highway	STI (Prioritization)	10	Charlotte Regional TPO	U-6171	Not Funded	Т	NOT FUNDED	\$900,000	NOT FUNDED	\$2,300,000	NOT FUNDED	\$19,500,000	NOT FUNDED		\$22,700,000	0
CABARRUS	US 29/US 601	NCDOT	NEW LOCATION. REPLACE BRIDGE 120066 AND BRIDGE 120069 OVER SOUTHERN RAILROAD.	0.25	Highway	Transition	10	Cabarrus-Rowan MPO	B-5136	Region E	Т					2021	\$2,790,000			\$2,790,000	COMPLETE; BUILD NC BOND FUNDING: 0 \$2.167 M FOR CONSTRUCTION, PAYBACK FY
MECKLENBURG	CHARLOTTE	CHARLOTTE	TOBY CREEK GREENWAY (PHASE II). CONNECT UNCC TO NEARBY RETAIL AND RESIDENTIAL DEVELOPMENT.	1.3	Highway	Transition	10	Charlotte Regional TPO	C-5225												2021-2035 (FY 2021 / YR 2&3 SALE).
MECKLENBURG	CHARLOTTE	CHARLOTTE	SR 4979 (BALLANTYNE COMMONS PARKWAY-MCKEE ROAD) AND NC 16 (PROVIDENCE ROAD) IN CHARLOTTE. CONSTRUCT AN ADDITIONAL LEFT TURN LANE ON SR 4979 AND A SECOND LEFT TURN LANE ON SOUTHBOUND NC 16.		Highway	Transition	10	Charlotte Regional TPO	C-5534	Exempt	BGDA					2020	\$640,000			\$640,000	O COMPLETE. ADDITIONAL STBG-DA FUNDS TO COVER ANTICIPDATED EXPENDITURES.
MECKLENBURG	CHARLOTTE	CHARLOTTE	MECKLENBURG COUNTY AIR QUALITY -GRADE (GRANTS TO REPLACE AGING DIESEL ENGINES). REPLACE, REPOWER OR RETROFIT AGING DIESEL VEHICLES AND EQUIPMENT.		Highway	Transition	10	Charlotte Regional TPO	C-5536	Exempt	CMAQ					2021	\$139,000			\$139,000	0 COMPLETE.
CABARRUS, ROWAN	I-85	NCDOT	NC 73 IN CABARRUS COUNTY (EXIT 55) TO SR 2180 (LANE STREET) IN CABARRUS COUNTY.	7.35	Highway	Transition	9, 10	Cabarrus-Rowan MPO	I-3802A	Pre-STI (Transition)											COMPLETE
CABARRUS	I-85	NCDOT	ITS FOR I-3803B		Highway	Transition	10	Cabarrus-Rowan MPO	I-3803BA	Pre-STI (Transition)											
IREDELL, MECKLENBURG	I-77	NCDOT	SR 5544 (WEST CATAWBA AVENUE - EXIT 28) TO NC 150 (EXIT 36). CONSTRUCT HIGH OCCUPANCY/TOLL (HOT) LANES.	7.79	Highway	Transition	10, 12	Charlotte Regional TPO	I-4750AA												COMPLETE - UNDER CONSTRUCTION WITH PROJECT I-5405
MECKLENBURG	I-77	NCDOT	I-77/EXIT 30 (GRIFFITH STREET) INTERCHANGE. CONSTRUCT ROUNDABOUTS AT NORTHBOUND AND SOUTHBOUND RAMP TERMINI.	1	Highway	Transition	10	Charlotte Regional TPO	I-4750AC	Exempt											COMPLETE
MECKLENBURG	I-485	NCDOT	ITS FOR R-2248 E		Highway	Transition	10	Charlotte Regional TPO	R-2248EA	Pre-STI (Transition)											COMPLETE
MECKLENBURG	I-485	NCDOT	I-485 INTERCHANGE WITH SR 2042 (OAKDALE ROAD)	1	Highway	Transition	10	Charlotte Regional TPO	R-2248G	Pre-STI (Transition)											COMPLETE
MECKLENBURG	SR 2467 (MALLARD CREEK ROAD)	NCDOT	SR 2480 (SUGAR CREEK ROAD) TO SR 2665 (HARRIS BOULEVARD). WIDEN TO FOUR-LANES DIVIDED.	2.37	Highway	Transition	10	Charlotte Regional TPO	U-2507A	Pre-STI (Transition)											COMPLETE
MECKLENBURG	NEW ROUTE	NCDOT	SR 2467 (MALLARD CREEK ROAD) TO IBM DRIVE. CONSTRUCT NEW CONNECTOR ROAD AND MULTI-USE PATH.		Highway	Transition	10	Charlotte Regional TPO	U-2507AA	Pre-STI (Transition)											IMPROVEMENTS CONSTRUCTED UNDER U- 2507A
CABARRUS	NC 3	NCDOT	PROPOSED WEST SIDE BYPASS (U-2009) TO SR 1691 (LOOP ROAD) IN KANNAPOLIS. WIDEN TO A FOUR-LANE DIVIDED FACILITY.	2.58	Highway	Transition	10	Cabarrus-Rowan MPO	U-3440	Pre-STI (Transition)											UNDER CONSTRUCTION
MECKLENBURG	CAMPUS RIDGE ROAD REALIGNMENT	NCDOT	SR 1009 (JOHN STREET) TO SR 3457 (CAMPUS RIDGE ROAD). CONSTRUCT TWO LANE ROADWAY ON NEW LOCATION.	1.1	Highway	Transition	10	Charlotte Regional TPO	U-4713B	Pre-STI (Transition)											COMPLETE
CABARRUS	SR 1445 (DERITA ROAD)	NCDOT	SR 2894 (CONCORD MILLS BOULEVARD) TO SR 1394 (POPLAR TENT ROAD) IN CONCORD. WIDEN TO 4-LANES DIVIDED.	2.6	Highway	Transition	10	Cabarrus-Rowan MPO	U-4910												SEGMENTS A AND B LET TOGETHER
MECKLENBURG	SR 2975 (SUGAR CREEK ROAD)	NCDOT	CONSTRUCT GRADE SEPARATION OVER NORTH CAROLIN, RAILROAD/NORFOLK SOUTHERN RAILWAY CROSSING 715 352H AND THE CLOSURE OF CRAIGHEAD ROAD CROSSING 715 355D.	5	Highway	Transition	10	Charlotte Regional TPO	U-5008												DP ARE FEDERAL RAILROAD ADMINISTRATION (FRA) PRIIA GRANT, NCRR, NSR AND CITY OF CHARLOTTE FUNDS

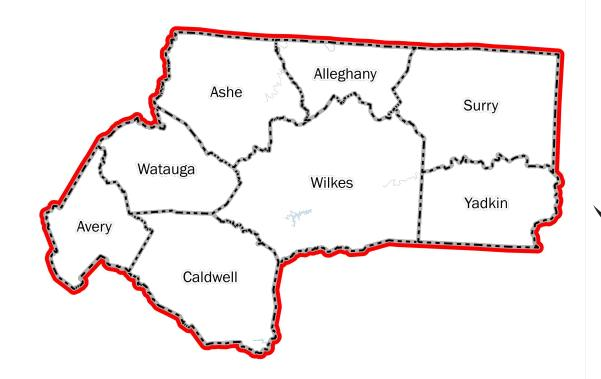
			BASIC PROJECT INFORMATION	N										FISC	CAL YEAR PROJECT PHA	ASE SCHEDULED TO S	TART				
COUNTY(S)	ROUTE/CITY	RESPONSIBLE AGENCY	DESCRIPTION	LENGTH (MILES)	MODE	FUNDING PROGRAM	DIVISION(S)	MPOs/RPOs	PROJECT ID	STI CATEGORY FUNDED	FUNDING SOURCE (SEE FUNDING SOURCES TAB FOR MORE INFO)	RIGHT-OF-WAY PROJECTED SCHEDULE	TOTAL REMAINING FUNDS NEEDED FOR RIGHT-OF-WAY	UTILITIES PROJECTED SCHEDULE	TOTAL REMAINING FUNDS NEEDED FOR UTILITIES	CONSTRUCTION PROJECTED SCHEDULE	TOTAL REMAINING FUNDS NEEDED FOR CONSTRUCTION	PROJECTED SCHEDULE FOR OTHER ACTIVITIES	TOTAL REMAINING FUNDS FOR OTHER ACTIVITIES	TOTAL REMAINING FUNDS NEEDED	COMMENT
MECKLENBURG	NORTHCROSS DRIVE EXTENSION	NCDOT	NC 73 IN HUNTERSVILLE TO WESTMORELAND ROAD IN CORNELIUS. CONSTRUCT ROAD ON NEW LOCATION.	0.97	Highway	Transition	10	Charlotte Regional TPO	U-5108	Pre-STI (Transition)	BA, BGANY, L, T(M)	2020	\$3,500,000			2024	\$11,771,000	2020	\$960,000	\$16,231,000	ADDITIONAL FUNDING FOR PRELIMINARY ENGINEERING AND RIGHT-OF-WAY TO COVER ANTICIPATED EXPENDITURES. \$6.150M IN BGANY USED AS PART OF FUND SWAP
UNION	STALLINGS	NCDOT	SR 1364 (PLEASANT PLAINS ROAD) AT SR 1357 (POTTERS ROAD) IN STALLINGS. CONSTRUCT INTERSECTION IMPROVEMENTS INCLUDING LEFT TURN LANES AND MODIFICATION OF TRAFFIC SIGNAL.	0.5	Highway	Transition	10	Charlotte Regional TPO	U-5112	Pre-STI (Transition)	BGANY, BGDA, CMAQ, HSIP, L, L(M), T(M)	2021	\$676,000			2024	\$10,203,000			\$10,879,000	SWAP. RIGHT-OF-WAY IN PROGRESS - PROJECT TO BE ADMINISTERED BY THE TOWN OF STALLINGS. \$1.6M IN STBG-DA SWITCHED FOR CMAQ AS PART OF 1-77 PPSL FUND SWAP.
MECKLENBURG	HUNTERSVILLE	NCDOT	INTERSECTION OF US 21 AND GILEAD ROAD IN HUNTERSVILLE. CONSTRUCT INTERSECTION IMPROVEMENTS, INCLUDING BICYCLE AND PEDESTRIAN ACCOMMODATIONS.	0.5	Highway	Transition	10	Charlotte Regional TPO	U-5114	Pre-STI (Transition)											UNDER CONSTRUCTION
MECKLENBURG	CATS	CHARLOTTE AREA TRANSIT SYSTEM	REPLACEMENT BUS	1	Public Fransportation (Transit)	Capital (Non-STI)	10	Charlotte Regional TPO	TA-4710	Public Transit	5307, 5339, L, S							2021	\$27,252,000	\$27,252,000	"L" REFLECTS CATS CAPITAL PROGRAM
MECKLENBURG	CHARLOTTE AREA TRANSIT SYSTEM	CHARLOTTE AREA TRANSIT SYSTEM	REPLACEMENT - PARATRANSIT VEHICLE	1	Public Fransportation (Transit)	Capital (Non-STI)	10	Charlotte Regional TPO	TA-4711	Public Transit	5307, L, S							2020	\$11,762,000	\$11,762,000	FUNDS AUTHORIZED IN PROGRESS
MECKLENBURG	CHARLOTTE AREA TRANSIT SYSTEM	CHARLOTTE AREA TRANSIT SYSTEM	REPLACEMENT VAN - VANPOOL	1	Public Fransportation (Transit)	Capital (Non-STI)	10	Charlotte Regional TPO	TA-4960	Public Transit	5307, L, S							2020	\$3,279,000	\$3,279,000	FUNDS AUTHORIZED IN PROGRESS
CABARRUS	RIDER TRANSIT / CONCORD	RIDER TRANSIT / CONCORD	5310 PROGRAM PROJECTS - CAPITAL		Public Fransportation (Transit)	Capital (Non-STI)	10	Cabarrus-Rowan MPO	TA-5128A	Public Transit	5310, L							2020	\$2,500,000	\$2,500,000	FUNDS AUTHORIZED IN PROGRESS
CABARRUS	RIDER TRANSIT / CONCORD	RIDER TRANSIT / CONCORD	5310 PROGRAM PROJECTS - OPERATING	1	Public Fransportation (Transit)	Capital (Non-STI)	10	Cabarrus-Rowan MPO	TA-5128B	Public Transit	5310, L							2020	\$1,350,000	\$1,350,000	FUNDS AUTHORIZED IN PROGRESS
CABARRUS	RIDER TRANSIT / CONCORD	RIDER TRANSIT / CONCORD	ADMINISTRATION OF 5310 PROGRAM	1	Public Fransportation (Transit)	Capital (Non-STI)	10	Cabarrus-Rowan MPO	TA-5128C	Public Transit	5310							2020	\$200,000	\$200,000	FUNDS AUTHORIZED IN PROGRESS
CABARRUS, ROWAN	CONCORD KANNAPOLIS AREA TRANSIT	CONCORD KANNAPOLIS AREA TRANSIT	TO SUPPORT THE PURCHASE OF ROUTINE CAPITAL: BUS STOP SHELTERS, BENCHES, SHOP EQUIPMENT, SPARE PARTS, ENGINES, FAREBOX, VEHICLES ETC USING SECTIOI 5339 FUNDS AT A FEDERAL SHARE OF \$200,000 AND LOCAL SHARE OF \$50,000.	n n	Public Fransportation (Transit)	Capital (Non-STI)	9, 10	Cabarrus-Rowan MPO	TA-5130A	Public Transit	5339, L							2020	\$1,000,000	\$1,000,000	
CABARRUS	RIDER TRANSIT / CONCORD	RIDER TRANSIT / CONCORD	5339 BUS AND BUS FACILITIES - EXPANSION VEHICLES	1	Public Fransportation (Transit)	Capital (Non-STI)	10	Cabarrus-Rowan MPO	TA-5130B	Public Transit	5339, L							2020	\$2,000,000	\$2,000,000	FUNDS AUTHORIZED IN PROGRESS
CABARRUS	RIDER TRANSIT/ CONCORD	RIDER TRANSIT / CONCORD	RIDER TRANSIT STIP AMENDMENT FOR PURCHASE OF REPLACEMENT BUSES. ADD A TOTAL PROJECT COST OF \$8,500,000 TO TA-5173 FOR PURCHASE OF REPLACEMENT BUSES WITH EIGHT BUSES BEING PURCHASED IN FY 21 AND TWO BUSES BEING PURCHASED IN FY 22	1	Public Transportation (Transit)	Capital (Non-STI)	10	Cabarrus-Rowan MPO	TA-5173	Public Transit	5307, L, S							2021	\$8,500,000	\$8,500,000	
UNION	UNION COUNTY	UNION COUNTY	5307 FUNDS TO REH/REN EQUIPMENT FFY20-21 (20-SU-089)		Public Transportation (Transit)	Capital (Non-STI)	10	Charlotte Regional TPO	TA-6149	Public Transit	5307, L							2020	\$17,000	\$17,000	ADD FUNDING TO FY20
MECKLENBURG	CHARLOTTE REGIONAL	CHARLOTTE REGIONAL	INNOVATIVE COORDINATED ACCESS AND MOBILITY PILO PROGRAM VEHICLES	Т	Public Fransportation (Transit)	Capital (Non-STI)	10	Charlotte Regional TPO	TA-6706	Public Transit	5310, L							2020	\$140,000	\$140,000	ADD PROJECT TA-6706 TO STIP FOR FY 20. NEW PROJECT DEVELOPED FOR FEDERAL FUNDING AWARD. PROJECT ADDED AT THE REQUEST OF CRTPO MPO
MECKLENBURG	CATS	CHARLOTTE AREA TRANSIT SYSTEM	EXPANSION VANPOOL	1	Public Fransportation (Transit)	Capital (Non-STI)	10	Charlotte Regional TPO	TC-0014	Public Transit	5307, L, S							2021	\$174,000	\$174,000	"L" REFLECTS CATS CAPITAL FUND
MECKLENBURG	CATS	CHARLOTTE AREA TRANSIT SYSTEM	CITY LYNX GOLD LINE - AMERICAN RESCUE PLAN SMALL STARTS	1	Public Fransportation (Transit)	Capital (Non-STI)	10	Charlotte Regional TPO	TC-0024	Public Transit	5309							2022	\$11,122,000	\$11,122,000	
MECKLENBURG	SYSTEM CHARLOTTE AREA TRANSIT	CHARLOTTE AREA TRANSIT SYSTEM	FACILITY - SOUTH TRYON STREET GARAGE -DEBT SERVICE	E 1	Public Fransportation (Transit)	Capital (Non-STI)	10	Charlotte Regional TPO	TD-4701	Public Transit	5307, L, S					2020	\$21,961,000			\$21,961,000	FUNDS AUTHORIZED IN PROGRESS
MECKLENBURG	SYSTEM CHARLOTTE AREA TRANSIT	CHARLOTTE AREA TRANSIT SYSTEM	FACILITY - TRANSIT CENTER - UPGRADES	1	Public Fransportation (Transit)	Capital (Non-STI)	10	Charlotte Regional TPO	TD-4702	Public Transit	5307, L, S					2020	\$720,000			\$720,000	FUNDS AUTHORIZED IN PROGRESS
MECKLENBURG	SYSTEM CHARLOTTE AREA TRANSIT	CHARLOTTE AREA TRANSIT SYSTEM	FIXED GUIDEWAY - BLUE LINE EXTENSION - PLANS, DESIGN, ACQUISITION, CONSTRUCTION, TIFIA LOAN	1	Public Fransportation (Transit) Public	Capital (Non-STI)	10	Charlotte Regional TPO	TE-4901	Public Transit	5309, L, S					2020	\$66,328,000			\$66,328,000	FUNDS AUTHORIZED IN PROGRESS
MECKLENBURG	SYSTEM CHARLOTTE AREA TRANSIT	CHARLOTTE AREA TRANSIT SYSTEM	RAPID TRANSIT CORRIDOR STUDIES	1	ransportation (Transit)	Capital (Non-STI)	10	Charlotte Regional TPO	TE-4902	Public Transit	5307, FED, L, S					2021	\$200,000			\$200,000	FUNDS AUTHORIZED IN PROGRESS
CABARRUS	RIDER TRANSIT / CONCORD	RIDER TRANSIT / CONCORD	PLANNING ASSISTANCE - CABARRUS-ROWAN	1	Public Fransportation (Transit) Public	Capital (Non-STI)	10	Cabarrus-Rowan MPO	TP-5118	Public Transit	5303, L, S							2020	\$304,000	\$304,000	FUNDS AUTHORIZED IN PROGRESS "L" REFLECTS CATS CAPITAL FUND, CITY OF
MECKLENBURG	CATS	CHARLOTTE AREA TRANSIT SYSTEM	IVERSON WAY IN SOUTH CHARLOTTE	AR T	ransportation (Transit) Public	Capital (Non-STI)	10	Charlotte Regional TPO	TP-5156	Public Transit	L							2021	\$7,582,000	\$7,582,000	CHARLOTTE CAPITAL FUNDS, PRIVATE DEVELOPER PARTICIPATION. CORRECTED FUNDING LEVEL FOR FY 20-25
MECKLENBURG	CHARLOTTE AREA TRANSIT SYSTEM	CHARLOTTE AREA TRANSIT SYSTEM	ENHANCED MOBILITY TO SENIORS AND INDIVIDUALS WITH DISABILITIES	1	ransportation (Transit) Public	Capital (Non-STI)	10	Charlotte Regional TPO	TQ-9033	Public Transit	5310, L, S							2020	\$5,292,000	\$5,292,000	FOR OPERATING PROJECTS AS REQUESTED BY THE CRTPO
MECKLENBURG	CHARLOTTE AREA TRANSIT SYSTEM	CHARLOTTE AREA TRANSIT SYSTEM	SAFETY & SECURITY - MIN. 1% SET ASIDE	1	ransportation (Transit) Public	Capital (Non-STI)	10	Charlotte Regional TPO	TS-5107	Public Transit	5307, L							2020	\$3,710,000	\$3,710,000	FUNDS AUTHORIZED IN PROGRESS
CABARRUS	RIDER TRANSIT / CONCORD	RIDER TRANSIT / CONCORD	SAFETY & SECURITY - MIN. 1% SET ASIDE	1	Transportation (Transit) Public	Capital (Non-STI)	10	Cabarrus-Rowan MPO	TS-5116	Public Transit	5307							2020	\$100,000	\$100,000	FUNDS AUTHORIZED IN PROGRESS
MECKLENBURG	CHARLOTTE AREA TRANSIT SYSTEM	NCDOT	STATE OF GOOD REPAIR - BUS	1	ransportation (Transit)	Capital (Non-STI)	10	Charlotte Regional TPO	TW-4901	Public Transit	5337, FMOD, L, S							2020	\$7,854,000	\$7,854,000	FUNDS AUTHORIZED IN PROGRESS


			BASIC PROJECT INFORMATIO	N									FISC	AL YEAR PROJECT PHA	SE SCHEDULED TO S	TART				
COUNTY(S)	ROUTE/CITY	RESPONSIBLE AGENCY	DESCRIPTION	LENGTH MODE	FUNDING PROGRAM	DIVISION(S)	MPOs/RPOs	PROJECT ID	STI CATEGORY FUNDED	FUNDING SOURCE (SEE FUNDING SOURCES TAB FOR MORE INFO)	PROJECTED	TAL REMAINING FUNDS NEEDED FOR LIGHT-OF-WAY	UTILITIES PROJECTED SCHEDULE	TOTAL REMAINING FUNDS NEEDED FOR UTILITIES	CONSTRUCTION PROJECTED SCHEDULE	TOTAL REMAINING FUNDS NEEDED FOR CONSTRUCTION	PROJECTED SCHEDULE FOR OTHER ACTIVITIES	TOTAL REMAINING FUNDS FOR OTHER ACTIVITIES	TOTAL REMAINING FUNDS NEEDED	COMMENT
MECKLENBURG	CHARLOTTE AREA TRANSIT SYSTEM	NCDOT	BRIDGE INSPECTIONS AND REPAIRS	Public Transporta (Transit		10	Charlotte Regional TPO	TW-5102A	Public Transit	5307, L, S					2020	\$1,800,000			\$1,800,000	FUNDS AUTHORIZED IN PROGRESS
MECKLENBURG	CHARLOTTE AREA TRANSIT SYSTEM	NCDOT	FIXED GUIDEWAY MODERNIZATION - BRIDGE INSPECTION & EMERGENCY REPAIRS	Public Transporta (Transit		10	Charlotte Regional TPO	TW-5102B	Public Transit	FMOD, L					2020	\$1,160,000			\$1,160,000	FUNDS AUTHORIZED IN PROGRESS
MECKLENBURG	CHARLOTTE AREA TRANSIT SYSTEM	NCDOT	STATE OF GOOD REPAIR - BUS	Public Transporta (Transit	tion Capital (Non-STI)	10	Charlotte Regional TPO	TW-5104B	Public Transit	5307, 5337, L, S							2020	\$13,890,000	\$13,890,000	FUNDS AUTHORIZED IN PROGRESS
CABARRUS, ROWAN	CONCORD KANNAPOLIS AREA TRANSIT	CONCORD KANNAPOLIS AREA TRANSIT	EXPANSION BUS	Public Transporta (Transit	tion Locally Selected	9, 10	Cabarrus-Rowan MPO	TL-0005	Division 9, 10	BGDA, L					2022	\$725,000			\$725,000	
CABARRUS	CONCORD	CONCORD	PURCHASE NEW 35 FOOT HYBRID ELECTRIC HEAVY DUTY LOW FLOOR BUS	Y Public Transporta (Transit	ion Locally Selected	10	Cabarrus-Rowan MPO	TL-0021	Division 10	BGDACV, L					2023	\$725,000			\$725,000	
UNION	INDIAN TRAIL	INDIAN TRAIL	INSTALL TYPE TWO ELECTRIC VEHICLE CHARGERS AT CROOKED CREEK PARK, CHESTNUT SQUARE PARK, AND CROSSINGS PATH PARK.	Public Transporta (Transit	ion Locally Selected	10	Charlotte Regional TPO	TL-0030	Exempt	CRPDA, L					2023	\$585,000			\$585,000	
UNION	UNION COUNTY TRANSPORTATION	UNION COUNTY TRANSPORTATION	LOW EMISSION ALTERNATIVE FUEL CONVERSION (MOTOR POOL FACILITY).	Public Transporta (Transit		10	Charlotte Regional TPO	TL-0031	Exempt	CRPDA, L					2024	\$200,000			\$200,000	
MECKLENBURG	CATS	CHARLOTTE AREA TRANSIT SYSTEM	INSTALL ELECTRIC BUS CHARGERS AT NORTH DAVIDSON AND SOUTH TRYON BUS GARAGES.	Transporta (Transit		10	Charlotte Regional TPO	TL-0032	Exempt	CRPDA, L					2023	\$8,183,000			\$8,183,000	
MECKLENBURG	CATS	CATS	BALLANTYNE I-485 SERVICE. PURCHASE TWO BATTERY ELECTRIC BUSES.	Public Transporta (Transit		10	Charlotte Regional TPO	TL-0056	Division 10	CRPDA, L					2026	\$2,188,000			\$2,188,000	
MECKLENBURG	CHARLOTTE AREA TRANSIT SYSTEM	CHARLOTTE AREA TRANSIT SYSTEM	OPERATING ASSISTANCE	Public Transporta (Transit		10	Charlotte Regional TPO	TO-5137	Public Transit	SMAP							2020	\$75,312,000	\$75,312,000	FUNDS AUTHORIZED IN PROGRESS
CABARRUS	RIDER TRANSIT / CONCORD	RIDER TRANSIT / CONCORD	OPERATING ASSISTANCE	Public Transporta (Transit		10	Cabarrus-Rowan MPO	TO-5138	Public Transit	5307, L, SMAP							2020	\$10,852,000	\$10,852,000	FUNDS AUTHORIZED IN PROGRESS
UNION	UNION COUNTY	UNION COUNTY	5307 OPERATIONS FOR FFY20-21 (20-LU-089)	Public Transporta (Transit		10	Charlotte Regional TPO	TO-6156	Public Transit	5307, L							2020	\$1,566,000	\$1,566,000	ADDING FUNDS FOR FFY20-21
MECKLENBURG	MECKLENBURG TRANSPORTATION	MECKLENBURG TRANSPORTATION	OPERATING ASSISTANCE FY20-21 (20-LU-051)	Public Transporta (Transit		10	Charlotte Regional TPO	TO-6159	Public Transit	5307, L							2020	\$3,074,000	\$3,074,000	ADDING CURRENT YEAR TO THE STIP
CABARRUS, ROWAN	RIDER TRANSIT / CONCORD	RIDER TRANSIT / CONCORD	ROUTINE CAPITAL - ADA SERVICES	Public Transporta (Transit		9, 10	Cabarrus-Rowan MPO	TG-5103B	Public Transit	5307, L							2020	\$1,563,000	\$1,563,000	FUNDS AUTHORIZED IN PROGRESS
CABARRUS, ROWAN	RIDER TRANSIT / CONCORD	RIDER TRANSIT / CONCORD	PREVENTIVE MAINTENANCE	Public Transporta (Transit		9, 10	Cabarrus-Rowan MPO	TG-5103C	Public Transit	5307, L							2020	\$6,750,000	\$6,750,000	FUNDS AUTHORIZED IN PROGRESS
CALDWELL, CATAWBA, LINCOLN, MECKLENBURG, WATAUGA	COACH AMERICA	COACH AMERICA	INTERCITY BUS - BOONE TO CHARLOTTE	Public Transporta (Transit		10, 11, 12		TI-6101	Public Transit	5311, L, S							2020	\$2,384,000	\$2,384,000	FUNDS AUTHORIZED IN PROGRESS
CUMBERLAND, MOORE, ANSON, HOKE, RICHMOND, UNION	COACH AMERICA	COACH AMERICA	INTERCITY BUS - CHARLOTTE TO WILMINGTON	Public Transporta (Transit	Maintenance	6, 8, 10		TI-6102	Public Transit	5311, L, S							2020	\$2,584,000	\$2,584,000	FUNDS AUTHORIZED IN PROGRESS
ANSON	ANSON COUNTY	ANSON COUNTY	ADMINISTRATION	Public Transporta (Transit	tion Uperations and	10	Rocky River RPO	TK-6106	Public Transit	5311, L, S							2020	\$820,000	\$820,000	FUNDS AUTHORIZED IN PROGRESS
MECKLENBURG	MECKLENBURG TRANSPORTATION	MECKLENBURG TRANSPORTATION	ADMINISTRATION	Public Transporta (Transit		10	Charlotte Regional TPO	TK-6145	Public Transit	5311, L, S							2020	\$1,020,000	\$1,020,000	FUNDS AUTHORIZED IN PROGRESS
STANLY	SCUSA TRANSPORTATION	SCUSA TRANSPORTATION	ADMINISTRATION	Public Transporta (Transi		10	Rocky River RPO	TK-6164	Public Transit	5311, L, S							2020	\$904,000	\$904,000	FUNDS AUTHORIZED IN PROGRESS
UNION	UNION COUNTY	UNION COUNTY TRANSPORTATION	ADMINISTRATION	Public Transporta (Transit		10	Rocky River RPO	TK-6169	Public Transit	5311, L, S							2020	\$732,000	\$732,000	FUNDS AUTHORIZED IN PROGRESS
MECKLENBURG	CHARLOTTE TRANSIT AREA	CHARLOTTE AREA TRANSIT SYSTEM		Public Transporta O (Transit	tion Uperations and	10	Charlotte Regional TPO	TM-0040	Public Transit	ARP							2023	\$750,000	\$750,000	
MECKLENBURG	CHARLOTTE AREA TRANSIT	CHARLOTTE AREA TRANSIT SYSTEM	REBUILD CATS MAIN TRANSIT HUB AT THE CHARLOTTE TRANSPORTATION CENTER IN UPTOWN CHARLOTTE.	Public Transporta (Transit		10	Charlotte Regional TPO	TM-0041	Public Transit	CMAQ, DP, L					2024	\$85,718,000	2023	\$2,708,000		DP REPRESENTS FEDERAL RAISE GRANT AWARD. AWARD AMOUNT IS \$15,000,000.
MECKLENBURG	CHARLOTTE AREA TRANSIT SYSTEM	CHARLOTTE AREA TRANSIT SYSTEM	PURCHASE ELECTRIC BUSES.	Public Transporta (Transit	Operations and	10	Charlotte Regional TPO	TM-0042	Public Transit	CMAQ, L, S							2023	\$2,739,000	\$2,739,000	
MECKLENBURG	CHARLOTTE REGIONAL	CHARLOTTE REGIONAL	OPERATING PROJECTS FOR ENHANCED MOBILITY TO SENIORS AND INDIVIDUALS WITH DISABILITIES	Public Transporta (Transit	ion Operations and	10	Charlotte Regional TPO	TQ-6597	Public Transit	5310, L							2020	\$2,790,000	\$2,790,000	CORRECTED FUNDING LEVELS FOR FY 20-25 FOR OPERATING PROJECTS AS REQUESTED BY THE CRTPO
MECKLENBURG	CHARLOTTE AREA TRANSIT SYSTEM	CHARLOTTE AREA TRANSIT SYSTEM		Public Transporta (Transit	Operations and	10	Charlotte Regional TPO	TQ-6957	Public Transit	5310, L							2020	\$2,790,000	\$2,790,000	CORRECTED FUNDING LEVEL FOR FY 20-25 FOR OPERATING PROJECTS AS REQUESTED BY THE CRTPO
MECKLENBURG	CHARLOTTE AREA TRANSIT SYSTEM	CHARLOTTE AREA TRANSIT SYSTEM	ADMINISTRATIVE OVERSIGHT FOR 5310	Public Transporta (Transit	Operations and	10	Charlotte Regional TPO	TQ-7009	Public Transit	5310							2020	\$463,000		CORRECTED FUNDING LEVEL TO FY 20-25 FOR THE ADMINISTRATIVE OVERSIGHT OF THE 5310 PROGRAM AS REQUESTED BY THE CRTPO

			BASIC PROJECT INFORMATION	1									FIS	CAL YEAR PROJECT PH	ASE SCHEDULED TO S	TART				
COUNTY(S)	ROUTE/CITY	RESPONSIBLE AGENCY	DESCRIPTION	LENGTH (MILES)	FUNDING PROGRAM	DIVISION(S)	MPOs/RPOs	PROJECT ID	STI CATEGORY FUNDED	FUNDING SOURCE (SEE FUNDING SOURCES TAB FOR MORE INFO)	RIGHT-OF-WAY PROJECTED SCHEDULE	TOTAL REMAINING FUNDS NEEDED FOR RIGHT-OF-WAY	UTILITIES PROJECTED SCHEDULE	TOTAL REMAINING FUNDS NEEDED FOR UTILITIES	CONSTRUCTION PROJECTED SCHEDULE	TOTAL REMAINING FUNDS NEEDED FOR CONSTRUCTION	PROJECTED SCHEDULE FOR OTHER ACTIVITIES	TOTAL REMAINING FUNDS FOR OTHER ACTIVITIES	TOTAL REMAINING FUNDS NEEDED	COMMENT
MECKLENBURG	CHARLOTTE AREA TRANSIT SYSTEM	CHARLOTTE AREA TRANSIT SYSTEM	PLANNING ASSISTANCE	Public Transportation (Transit)	Planning	10	Charlotte Regional TPO	TP-5114	Public Transit	5303, L, S							2020	\$2,598,000	\$2,598,000	FUNDS AUTHORIZED IN PROGRESS
MECKLENBURG	CHARLOTTE AREA TRANSIT SYSTEM	CHARLOTTE AREA TRANSIT SYSTEM	LYNX SILVER LINE TOD PLANNING IN COOPERATION WITH CATS, CRTPO AND GCLMPO.	Public Transportation (Transit)	Planning	10	Charlotte Regional TPO	TP-5159	Public Transit	5303, L							2023	\$507,000	\$507,000	
MECKLENBURG	CATS	CHARLOTTE AREA TRANSIT SYSTEM	LYNX SILVER LINE LIGHT RAIL PROJECT	Public 28.84 Transportation (Transit)	Planning	10	Charlotte Regional TPO	TU-0001	Public Transit	5307, L							2020	\$50,000,000	\$50,000,000	
MECKLENBURG	CHARLOTTE AREA TRANSIT SYSTEM	CHARLOTTE AREA TRANSIT SYSTEM	PURCHASE BATTERY ELECTRIC BUSES, CHARGING STATIONS, ONSITE TRAINING AND STARTUP SUPPORT AND TESTING	Public Transportation (Transit)	Routine Capital and Preventive Maintenance	10	Charlotte Regional TPO	TG-0010	Public Transit	5339, L							2021	\$7,448,000	\$7,448,000	
MECKLENBURG	SYSTEM CHARLOTTE AREA TRANSIT	CHARLOTTE AREA TRANSIT SYSTEM	ROUTINE CAPITAL - BUS STOP SHELTERS, BENCHES, SHOP EQUIPMENT, SPARE PARTS, ENGINES, FAREBOX, ETC	(Transit)	Routine Capital and Preventive Maintenance	10	Charlotte Regional TPO	TG-4726	Public Transit	5307, FMOD, L							2020	\$17,699,000	\$17,699,000	FUNDS AUTHORIZED IN PROGRESS
MECKLENBURG	SYSTEM CHARLOTTE AREA TRANSIT	CHARLOTTE AREA TRANSIT SYSTEM	ROUTINE CAPITAL - SERVICE VEHICLE	Public Transportation (Transit)	Routine Capital and Preventive Maintenance	10	Charlotte Regional TPO	TG-4827	Public Transit	5307, L							2020	\$2,661,000	\$2,661,000	FUNDS AUTHORIZED IN PROGRESS
CABARRUS, ROWAN	RIDER TRANSIT / CONCORD	RIDER TRANSIT / CONCORD	ROUTINE CAPITAL - BUS STOP SHELTERS, BENCHES, SHOP EQUIPMENT, SPARE PARTS, ENGINES, FAREBOX, SERVICE VEHICLES, ETC	Transportation (Transit)	Routine Capital and Preventive Maintenance	9, 10	Cabarrus-Rowan MPO	TG-5103A	Public Transit	5307, L							2020	\$2,500,000	\$2,500,000	FUNDS AUTHORIZED IN PROGRESS
MECKLENBURG	SYSTEM CHARLOTTE AREA TRANSIT	CHARLOTTE AREA TRANSIT SYSTEM	STATE OF GOOD REPAIR - RAIL	Public Transportation (Transit)	Routine Capital and Preventive Maintenance	10	Charlotte Regional TPO	TG-5118A	Public Transit	5337, L, S							2020	\$55,592,000	\$55,592,000	FUNDS AUTHORIZED IN PROGRESS
MECKLENBURG	SYSTEM CHARLOTTE AREA TRANSIT	CHARLOTTE AREA TRANSIT SYSTEM	LIGHT RAIL VEHICLE OVERHAUL	Public Transportation (Transit)	Routine Capital and Preventive Maintenance	10	Charlotte Regional TPO	TG-5118B	Public Transit	5307, 5337, L							2020	\$14,178,000	\$14,178,000	FUNDS AUTHORIZED IN PROGRESS
MECKLENBURG	SYSTEM CHARLOTTE AREA TRANSIT	CHARLOTTE AREA TRANSIT SYSTEM	PREVENTIVE MAINTENANCE - RAIL, BUS AND FACILITIES	Public Transportation (Transit)	Routine Capital and Preventive Maintenance	10	Charlotte Regional TPO	TG-5119	Public Transit	5307, L							2020	\$47,589,000	\$47,589,000	FUNDS AUTHORIZED IN PROGRESS
MECKLENBURG, ALAMANCE, CABARRUS, CUMBERLAND, DAVIDSON, GUILFORD, HARNETT, HOKE, IREDELL, ORANGE, UNION	STATEWIDE	NCDOT	URBANIZED FORMULA PROGRAM FUNDS MANAGED BY NCDOT FOR ORANGE, ALAMANCE, DAVIDSON, GUILFORD, CABARRUS IREDELL, HOKE, CUMBERLAND, HARNETT, UNION, MECKLENBURG TRANSPORTATION SYSTEMS – CAPITAL PROGRAM	Public Transportation (Transit)	Routine Capital and Preventive Maintenance	6, 7, 8, 9, 10, 12	Charlotte Regional TPO, Cabarrus- Rowan MPO, Burlington-Graham MPO, Fayetteville Area MPO, High Point Urban Area MPO, Winston- Salem Urban Area MPO	TG-6187	Public Transit	5307, L							2020	\$2,438,000	\$2,438,000	
CABARRUS	CABARRUS COUNTY	CABARRUS COUNTY	CAPITAL FOR CABARRUS COUNTY THROUGH THE CITY OF CONCORD	Public Transportation (Transit)	Routine Capital and Preventive Maintenance	10	Cabarrus-Rowan MPO	TG-6789	Public Transit	5307, L							2020	\$2,256,000	\$2,256,000	
MECKLENBURG	MECKLENBURG TRANSPORTATION	MECKLENBURG TRANSPORTATION	5307 FUNDING FOR FY20-21 (20-LU-051)	Public Transportation (Transit)	Routine Capital and Preventive Maintenance	10	Charlotte Regional TPO	TG-6790	Public Transit	5307, L							2020	\$1,580,000	\$1,580,000	ADDING FFY20-21
MECKLENBURG, CABARRUS	CHARLOTTE AREA TRANSIT SYSTEM	CHARLOTTE AREA TRANSIT SYSTEM	PURCHASE 6 BUSES FOR THE UNIVERSITY TO CONCORD MILLS BUS ROUTE.	Public Transportation (Transit)	STI (Prioritization)	10	Charlotte Regional TPO, Cabarrus- Rowan MPO	TA-6672	Region E	О, Т							2020	\$3,000,000	\$3,000,000	OTHER FUNDING PROVIDED BY CHARLOTTE AREA TRANSIT (CATS) FUNDS
MECKLENBURG	MECKLENBURG COUNTY	MECKLENBURG COUNTY	EXPAND PARATRANSIT FLEET BY PURCHASING ADDITIONAL BUSES.	Public Transportation (Transit)	STI (Prioritization)	10	Charlotte Regional TPO	TA-6673	Division 10	О, Т							2021	\$2,500,000		OTHER FUNDING PROVIDED BY CHARLOTTE AREA TRANSIT (CATS) FUNDS
IREDELL, MECKLENBURG	ICATS INTERCOUNTY EXPRESS BUS	ICATS INTERCOUNTY EXPRESS BUS	PURCHASE 3 OVER-THE-ROAD COACH BUSES AND 5 SETS OF BUS STOP SHELTERS TO EXPAND INTERCOUNTY SERVICE BETWEEN STATESVILLE, TROUTMAN, MOORESVILLE, AND CATS ROUTES BETWEEN HUNTERSVILLE AND CHARLOTTE.	Public Transportation (Transit)	STI (Prioritization)	10, 12	Charlotte Regional TPO	TA-6713	Region E, F	Т					2021	\$1,000,000			\$1,000,000	
MECKLENBURG	CHARLOTTE AREA TRANSIT SYSTEM (CATS)	CHARLOTTE AREA TRANSIT SYSTEM	I-77 AND HAMBRIGHT ROAD PARK AND RIDE LOT. CONSTRUCT PARK AND RIDE LOT AND TRANSFER FACILITY.	Public Transportation (Transit)	STI (Prioritization)	10	Charlotte Regional TPO	TA-6724	Division 10	BGDA, CMAQ, L, S(M)	2022	\$1,257,000			2023	\$9,905,000	2022	\$1,510,000	\$12,672,000	LOCAL FUNDS PROVIDED BY CATS AND FTA 5307; STATE MATCH IS HIGHWAY TRUST FUNDS
MECKLENBURG	CHARLOTTE RAILYARD PINEVILLE RAILYARD	NCDOT	GRANTS TO REPLACE AGING DIESEL ENGINES (GRADE).	Rail	Locally Selected	10	Charlotte Regional TPO	RL-0002	Exempt	CMAQ, L					2023	\$5,450,000			\$5,450,000	
GUILFORD, DAVIDSON, ROWAN, ALAMANCE, CABARRUS, ORANGE, WAKE, DURHAM, MECKLENBURG, RANDOLPH	PIEDMONT CORRIDOR	NCDOT	TRAIN 74 / 75 OPERATIONS BETWEEN CHARLOTTE AND RALEIGH, EQUIPMENT AND CAPITAL YARD MAINTENANCI FACILITY.	E Rail	Other	5, 7, 8, 9, 10	Cabarrus-Rowan MPO, High Point Urban Area MPO, Durham-Chapel Hill-Carrboro MPO, Burlington- Graham MPO, Greensboro Urban Area MPO, Capital Area MPO, Charlotte Regional TPO	P-2918	Exempt	CMAQ, S							2021	\$26,618,000	\$26,618,000	"S" FUNDING REFLECTS STATE RAIL FUNDS
GUILFORD, DAVIDSON, ROWAN, ALAMANCE, CABARRUS, ORANGE, WAKE, DURHAM, MECKLENBURG, RANDOLPH	PIEDMONT CORRIDOR	NCDOT	EQUIPMENT REBUILD - 2 F59PHI LOCOMOTIVES	Rail	Other	5, 7, 8, 9, 10	Cabarrus-Rowan MPO, High Point Urban Area MPO, Durham-Chapel Hill-Carrboro MPO, Burlington- Graham MPO, Greensboro Urban Area MPO, Capital Area MPO, Charlotte Regional TPO	P-2918A												IN PROGRESS
GUILFORD, DAVIDSON, ROWAN, ALAMANCE, CABARRUS, ORANGE, WAKE, DURHAM, MECKLENBURG, RANDOLPH	PIEDMONT CORRIDOR	NCDOT	PURCHASE 2 USED LOCOMOTIVES	Rail	Other	5, 7, 8, 9, 10	Cabarrus-Rowan MPO, High Point Urban Area MPO, Durham-Chapel Hill-Carrboro MPO, Burlington- Graham MPO, Greensboro Urban Area MPO, Capital Area MPO, Charlotte Regional TPO	P-2918B												COMPLETE

			BASIC PROJECT INFORMATION	ı										FISC	CAL YEAR PROJECT PH	ASE SCHEDULED TO S	START				
COUNTY(S)	ROUTE/CITY	RESPONSIBLE AGENCY	DESCRIPTION	LENGTH (MILES)	MODE	FUNDING PROGRAM	DIVISION(S)	MPOs/RPOs	PROJECT ID	STI CATEGORY FUNDED	FUNDING SOURCE (SEE FUNDING SOURCES TAB FOR MORE INFO)	RIGHT-OF-WAY PROJECTED SCHEDULE	TOTAL REMAINING FUNDS NEEDED FOR RIGHT-OF-WAY	UTILITIES PROJECTED SCHEDULE	TOTAL REMAINING FUNDS NEEDED FOR UTILITIES	CONSTRUCTION PROJECTED SCHEDULE	TOTAL REMAINING FUNDS NEEDED FOR CONSTRUCTION	PROJECTED SCHEDULE FOR OTHER ACTIVITIES	TOTAL REMAINING FUNDS FOR OTHER ACTIVITIES	TOTAL REMAINING FUNDS NEEDED	COMMENT
GUILFORD, DAVIDSON, ROWAN, ALAMANCE, CABARRUS, ORANGE, WAKE, DURHAM, MECKLENBURG, RANDOLPH	PIEDMONT CORRIDOR	NCDOT	EQUIPMENT REHABILITATION - 3 LOCOMOTIVES		Rail	Other	5, 7, 8, 9, 10	Cabarrus-Rowan MPO, High Point Urban Area MPO, Durham-Chapel Hill-Carrboro MPO, Burlington- Graham MPO, Greensboro Urban Area MPO, Capital Area MPO, Charlotte Regional TPO	P-2918C												IN PROGRESS
GUILFORD, DAVIDSON, ROWAN, ALAMANCE, CABARRUS, ORANGE, WAKE, DURHAM, MECKLENBURG, RANDOLPH	PIEDMONT CORRIDOR	NCDOT	EQUIPMENT REHABILITATION - 3 PASSENGER CARS		Rail	Other	5, 7, 8, 9, 10	Cabarrus-Rowan MPO, High Point Urban Area MPO, Durham-Chapel Hill-Carrboro MPO, Burlington- Graham MPO, Greensboro Urban Area MPO, Capital Area MPO, Charlotte Regional TPO	P-2918D												COMPLETE
GUILFORD, DAVIDSON, ROWAN, ALAMANCE, CABARRUS, ORANGE, WAKE, DURHAM, MECKLENBURG, RANDOLPH	PIEDMONT CORRIDOR	NCDOT	PASSENGER TRAIN SECURITY SYSTEM, CCTV DATA NETWORK AND GENERATORS		Rail	Other	5, 7, 8, 9, 10	Cabarrus-Rowan MPO, High Point Urban Area MPO, Durham-Chapel Hill-Carrboro MPO, Burlington- Graham MPO, Greensboro Urban Area MPO, Capital Area MPO, Charlotte Regional TPO	P-2918E												IN PROGRESS
MECKLENBURG	PIEDMONT CORRIDOR	NCDOT	CRISP CHARLOTTE MAINTENANCE FACILITY - TRACK EXTENSION AND SHOP BUILDING		Rail	Other	10	Charlotte Regional TPO	P-2918F												IN PROGRESS
GUILFORD, DAVIDSON, ROWAN, ALAMANCE, CABARRUS, ORANGE, WAKE, DURHAM, MECKLENBURG, RANDOLPH	PIEDMONT CORRIDOR	NCDOT	PURCHASE 4 USED PASSENGER CARS AND REHABILITATE 7 PASSENGER CARS		Rail	Other	5, 7, 8, 9, 10	Cabarrus-Rowan MPO, High Point Urban Area MPO, Durham-Chapel Hill-Carrboro MPO, Burlington- Graham MPO, Greensboro Urban Area MPO, Capital Area MPO, Charlotte Regional TPO	P-2918G												IN PROGRESS
GUILFORD, DAVIDSON, ROWAN, ALAMANCE, CABARRUS, ORANGE, WAKE, DURHAM, MECKLENBURG, RANDOLPH	PIEDMONT CORRIDOR	NCDOT	EQUIP 9 STATIONS AND PLATFORMS WITH ADA/FRA PIDS	5	Rail	Other	5, 7, 8, 9, 10	Cabarrus-Rowan MPO, High Point Urban Area MPO, Durham-Chapel Hill-Carrbor MPO, Burlington- Graham MPO, Greensboro Urban Area MPO, Capital Area MPO, Charlotte Regional TPO	P-2918I												IN PROGRESS
GASTON, MECKLENBURG	PIEDMONT AND NORTHERN RAILROAD	NCDOT	RAIL CORRIDOR BETWEEN GASTONIA AND MOUNT HOLLY INCLUDING THE BELMONT SPUR. REACTIVATION OF RAIL CORRIDOR		Rail	Other	10, 12	Gaston-Cleveland-Lincoln MPO, Charlotte Regional TPO	P-5200												
MECKLENBURG	P & N CORRIDOR REACTIVATION	NCDOT	THRIFT DEPOT RELOCATION.		Rail	Other	10	Charlotte Regional TPO	P-5200EA	Pre-STI (Transition)											UNDER CONSTRUCTION
MECKLENBURG	P & N CORRIDOR REACTIVATION	NCDOT	THRIFT DEPOT STABILIZATION.		Rail	Other	10	Charlotte Regional TPO	P-5200EB	Pre-STI (Transition)											UNDER CONSTRUCTION
MECKLENBURG	SR 2623 (TRAILER DRIVE)	NCDOT	IMPROVE AT-GRADE CROSSING WITH NORFOLK SOUTHERN RAILROAD (CROSSING NUMBER 910 618A, MR O4.11)	Р	Rail	Other	10	Charlotte Regional TPO	P-5754	Exempt	0					2022	\$1,200,000	2020	\$50,000	\$1,250,000	UNDER CONSTRUCTION. OTHER FUNDING PROVIDED BY QUIK TRIP; CONSTRUCTION TO BE PERFORMED BY NORFOLK SOUTHERN
CABARRUS, MECKLENBURG	PIEDMONT CORRIDOR	NCDOT	PIEDMONT CORRIDOR, RESTORE DOUBLE TRACK, HAYDOCK TO JUNKER.		Rail	Pre-STI (Historic)	10	Cabarrus-Rowan MPO, Charlotte Regional TPO	P-5208	Pre-STI (Transition)											UNDER CONSTRUCTION
ANSON, CABARRUS, MECKLENBURG, STANLY, UNION	VARIOUS	NCDOT	TRAFFIC SEPARATION STUDY IMPLEMENTATION AND CLOSURES IN DIVISION 10.		Rail	Rail-Highway Grade Crossing Closure	10	Rocky River RPO, Charlotte Regional TPO, Cabarrus-Rowan MPO	RC-2010	Division 10											PROGRAMMED FOR PRELIMINARY ENGINEERING ONLY. INDIVIDUAL PROJECTS AND FUNDING TO BE REQUESTED IN THE FUTURE AS NEEDED.
UNION	SR 1758, STEWART STREET, SR 1762	NCDOT	IMPROVE CROSSINGS AT SR 1758 (NORTH MAIN STREET) AND SR 1762 (BIVENS STREET). CLOSE THE STEWART STREET CROSSING.		Rail	Rail-Highway Grade Crossing Closure	10	Charlotte Regional TPO	RC-2010A	Division 10	RR	2024	\$500,000			2025	\$3,000,000			\$3,500,000	
ANSON, CABARRUS, MECKLENBURG, STANLY, UNION	VARIOUS	NCDOT	HIGHWAY-RAIL GRADE CROSSING SAFETY IMPROVEMENTS IN DIVISION 10.		Rail	Rail-Highway Grade Crossing Improvement	10	Rocky River RPO, Charlotte Regional TPO, Cabarrus-Rowan MPO	RX-2010	Division 10											
UNION	SR 3522 (WEDDINGTON ROAD)	NCDOT	CSX CROSSING 631587H NEAR MONROE. CONSTRUCT SAFETY IMPROVEMENTS.		Rail	Rail-Highway Grade Crossing Improvement	10	Charlotte Regional TPO	RX-2010A	Division 10	RR					2023	\$800,000)		\$800,000	UNDER CONSTRUCTION.
ANSON	SR 1714 (STANBACK FERRY ICE PLANT ROAD)	NCDOT	CSX CROSSING 631750C NEAR WADESBORO. CONSTRUCT SAFETY IMPROVEMENTS.	Т	Rail	Rail-Highway Grade Crossing Improvement	10	Rocky River RPO	RX-2010B	Division 10	RR					2024	\$800,000)		\$800,000	UNDER CONSTRUCTION.
UNION	SR 1008 (INDIAN TRAIL ROAD)	NCDOT	CSX CROSSING 631928Y IN INDIAN TRAIL. CONSTRUCT SAFETY IMPROVEMENTS.		Rail	Rail-Highway Grade Crossing Improvement	10	Charlotte Regional TPO	RX-2010C	Division 10	RR					2026	\$388,000)		\$388,000	
MECKLENBURG	PECAN AVENUE	NCDOT	CSX CROSSING 631391N IN CHARLOTTE. CONSTRUCT SAFETY IMPROVEMENTS.		Rail	Rail-Highway Grade Crossing Improvement	10	Charlotte Regional TPO	RX-2010D	Division 10	RR					2026	\$388,000)		\$388,000	
ANSON, CABARRUS, MECKLENBURG, STANLY, UNION	VARIOUS	NCDOT	HIGHWAY-RAIL GRADE CROSSING SAFETY IMPROVEMENTS IN DIVISION 10.		Rail	Rail-Highway Grade Crossing Improvement	10	Rocky River RPO, Charlotte Regional TPO, Cabarrus-Rowan MPO	RX-2410												PROGRAMMED FOR PRELIMINARY ENGINEERING ONLY. INDIVIDUAL PROJECTS AND FUNDING TO BE REQUESTED IN THE FUTURE AS NEEDED.
STANLY	OLD CHARLOTTE HIGHWAY	NCDOT	WSS CROSSING 849910V IN ALBEMARLE. IMPROVE HIGHWAY-RAIL GRADE CROSSING SAFETY.	0.5	Rail	Rail-Highway Grade Crossing Improvement	10	Rocky River RPO	RX-2410A	Division 10	RR					2026	\$450,000)		\$450,000	
MECKLENBURG	NORFOLK SOUTHERN MAIN LINE (TRACK MILEPOST 376)	NSR RR	ESTABLISH A NEW THOROUGHBRED BULK TRANSFER (TBT) FACILITY IN CHARLOTTE.		Rail	STI (Prioritization)	10	Charlotte Regional TPO	P-5702	Division 10	О, Т					2021	\$976,000)		\$976,000	OTHER FUNDING PROVIDED BY NORFOLK SOUTHERN CORPORATION
UNION	CSX SF LINE	CSXT RR	MILEPOST 311.8 TO MILEPOST 316.9. 10,000 FEET SIDING EXTENSION AT STOUTS IN UNION COUNTY.	G	Rail	STI (Prioritization)	10	Charlotte Regional TPO	P-5704	Region E	О, Т					2019	\$4,000,000			\$4,000,000	COMPLETE - OTHER FUNDING PROVIDED BY CSX CORPORATION

			BASIC PROJECT INFORMATION	N										FIS	CAL YEAR PROJECT PH	ASE SCHEDULED TO S	START				
COUNTY(S)	ROUTE/CITY	RESPONSIBLE AGENCY	DESCRIPTION	LENGTH (MILES)	MODE	FUNDING PROGRAM	DIVISION(S)	MPOs/RPOs	PROJECT ID	STI CATEGORY FUNDED	FUNDING SOURCE (SEE FUNDING SOURCES TAB FOR MORE INFO)	RIGHT-OF-WAY PROJECTED SCHEDULE	TOTAL REMAINING FUNDS NEEDED FOR RIGHT-OF-WAY	UTILITIES PROJECTED SCHEDULE	TOTAL REMAINING FUNDS NEEDED FOR UTILITIES	CONSTRUCTION PROJECTED SCHEDULE	TOTAL REMAINING FUNDS NEEDED FOR CONSTRUCTION	PROJECTED SCHEDULE FOR OTHER ACTIVITIES	TOTAL REMAINING FUNDS FOR OTHER ACTIVITIES	TOTAL REMAINING FUNDS NEEDED	COMMENT
MECKLENBURG	CHARLOTTE	NCDOT	CHARLOTTE GATEWAY STATION.		Rail	STI (Prioritization)	10	Charlotte Regional TPO	P-5705												DP REPRESENTS FEDERAL INFRA GRANT FUNDS
MECKLENBURG	CHARLOTTE	NCDOT	WYE CONNECTION TRACK AT CHARLOTTE JUNCTION		Rail	STI (Prioritization)	10	Charlotte Regional TPO	P-5705A	Statewide Mobility	DP, T	2021	\$500,000			2023	\$8,156,000			\$8,656,000	UNDER CONSTRUCTION.
MECKLENBURG	CHARLOTTE	NCDOT	CHARLOTTE GATEWAY STATION - RIGHT-OF-WAY		Rail	STI (Prioritization)	10	Charlotte Regional TPO	P-5705B	Region E											UNDER CONSTRUCTION.
MECKLENBURG	CHARLOTTE	NCDOT	CHARLOTTE GATEWAY STATION - TRACK, STRUCTURE, AND SIGNALS		Rail	STI (Prioritization)	10	Charlotte Regional TPO	P-5705BA	Region E											UNDER CONSTRUCTION.
MECKLENBURG	CHARLOTTE	NCDOT	CHARLOTTE GATEWAY STATION - PLATFORM AND CANOPY		Rail	STI (Prioritization)	10	Charlotte Regional TPO	P-5705BB	Region E											UNDER CONSTRUCTION.
GUILFORD, DAVIDSON, ROWAN, ALAMANCE, CABARRUS, ORANGE WAKE, DURHAM, MECKLENBURG, RANDOLPH	PIEDMONT CORRIDOR	NCDOT	PURCHASE AND REFURBISH RAIL CARS FOR PIEDMONT SERVICE EXPANSION.		Rail	STI (Prioritization)	5, 7, 8, 9, 10	Cabarrus-Rowan MPO, High Point Urban Area MPO, Durham-Chapel Hill-Carrboro MPO, Burlington- Graham MPO, Greensboro Urban Area MPO, Capital Area MPO, Charlotte Regional TPO	P-5719												"DP" FUNDING REFLECTS FEDERAL-STATE PARTNERSHIP FOR STATE OF GOOD REPAIR GRANT
GUILFORD, WAKE, MECKLENBURG	PIEDMONT CORRIDOR	NCDOT	ACQUIRE AND REBUILD 2 ADDITIONAL LOCOMOTIVES.		Rail	STI (Prioritization)	5, 7, 10	Greensboro Urban Area MPO, Capital Area MPO, Charlotte Regional TPO	P-5719A	Exempt											COMPLETE
GUILFORD, WAKE, MECKLENBURG	PIEDMONT CORRIDOR	NCDOT	ACQUIRE AND REFURBISH 2 COACH AND 1 LOUNGE/BAGGAGE RAIL CARS.		Rail	STI (Prioritization)	5, 7, 10	Greensboro Urban Area MPO, Capital Area MPO, Charlotte Regional TPO	P-5719B	Exempt											IN PROGRESS
DAVIDSON, ALAMANCE, CABARRUS, DURHAM, GUILFORD MECKLENBURG, ORANGE, ROWAN, WAKE	PIEDMONT CORRIDOR	NCDOT	NEW TRAINS AND MAINTENANCE FACILITY.		Rail	STI (Prioritization)	5, 7, 9, 10	Capital Area MPO, High Point Urban Area MPO, Burlington- Graham MPO, Cabarrus-Rowan MPO, Charlotte Regional TPO, Durham-Chapel Hill-Carrboro MPO, Greensboro Urban Area MPO	P-5719C	Region C, D, E	DP, T					2026	\$212,528,000			\$212,528,000	
CABARRUS	KANNAPOLIS	NCDOT	CONSTRUCT TRACK IMPROVEMENTS, SECOND PLATFORM, PEDESTRIAN UNDERPASS, SITEWORK, RETAINING WALL, SIGNALING EQUIPMENT.		Rail	STI (Prioritization)	10	Cabarrus-Rowan MPO	P-5725	Region E	Т					2025	\$10,099,000			\$10,099,000	RIGHT-OF-WAY IN PROGRESS
MECKLENBURG	CLANTON ROAD	NCDOT	EXTEND CLANTON ROAD TO US 29/74 (WILKINSON BOULEVARD) WITH A GRADE SEPARATION OF NORFOLK SOUTHERN RAILROAD AND CLOSE THE DONALD ROSS ROAD CROSSING.		Rail	STI (Prioritization)	10	Charlotte Regional TPO	P-5730	Region E	О,Т	2025	\$13,600,000			2027	\$28,300,000			\$41,900,000	
UNION	CSX SF LINE	NCDOT	SR 1377 (WESLEY CHAPEL STOUTS ROAD). CONSTRUCT GRADE SEPERATION.		Rail	STI (Prioritization)	10	Charlotte Regional TPO	P-5744	Statewide Mobility	DP, O, T	2025	\$5,851,000	2025	\$826,000	2027	\$9,126,000			\$15,803,000	DP REPRESENTS FEDERAL CRISI GRANT. OTHER FUNDING PROVIDED BY CSX.
JNION	CSX SG LINE	NCDOT	CONSTRUCT RAIL SIDING AND GRADE SEPARATION IN VICINITY OF SR 1300 (HELMS ROAD) AND CLOSE AT- GRADE CROSSINGS AT SR 1300 (HELMS ROAD) AND SR 1432 (TORY PATH).		Rail	STI (Prioritization)	10	Charlotte Regional TPO	P-5748	Region E											DP REPRESENTS FEDERAL INFRA GRANT FUNDS; OTHER FUNDING PROVIDED BY CSX
UNION	CSX SG LINE	CSXT RR	CONSTRUCT RAIL SIDING IN WAXHAW		Rail	STI (Prioritization)	10	Charlotte Regional TPO	P-5748A	Region E	T	-				2022	\$5,894,000			\$5,894,000	UNDER CONSTRUCTION.
UNION	CSX SG LINE	NCDOT	SR 1300 (HELMS ROAD) INTERSECTION. CONSTRUCT GRADE SEPARATION AND CLOSE AT-GRADE CROSSING A' SR 1432 (TORY PATH).	AT	Rail	STI (Prioritization)	10	Charlotte Regional TPO	P-5748B	Region E	DP, O, T	2023	\$5,000,000	2023	\$378,000	2025	\$18,176,000			\$23,554,000	RIGHT-OF-WAY IN PROGRESS.
ANSON	CSX SF LINE	NCDOT	CONSTRUCT SIDING EXTENSION IN POLKTON		Rail	STI (Prioritization)	10	Rocky River RPO	P-5750												DP REPRESENTS FEDERAL INFRA GRANT FUNDS
ANSON	CSX SF LINE	CSXT RR	CONSTRUCT SIDING EXTENSION IN POLKTON.		Rail	STI (Prioritization)	10	Rocky River RPO	P-5750A	Region E	DP, T	2024	\$600,000			2024	\$13,037,000			\$13,637,000	
ANSON	CSX SF LINE	NCDOT	SR 1469 (FREEDOM ROAD) INTERSECTION. CONSTRUCT GRADE SEPARATION.		Rail	STI (Prioritization)	10	Rocky River RPO	P-5750B	Region E	Т					2026	\$16,380,000			\$16,380,000	
CABARRUS	NORFOLK SOUTHERN MAINLINE	NCDOT	GRADE SEPARATION AT ROGERS LAKE ROAD CROSSING (724408Y) IN KANNAPOLIS.		Rail	STI (Prioritization)	10	Cabarrus-Rowan MPO	Y-4810K	Statewide Mobility	О, Т					2023	\$19,170,000			\$19,170,000	UNDER CONSTRUCTION. OTHER FUNDING PROVIDED BY NORFOLK SOUTHERN





Alleghany Ashe

Division 11

Avery Caldwell Surry Watauga Wilkes Yadkin

			BASIC PROJECT INFORMATION	N										FISCA	AL YEAR PROJECT PHA	ASE SCHEDULED TO	START				
COUNTY(S)	ROUTE/CITY	RESPONSIBLE AGENCY	DESCRIPTION	LENGTH (MILES)	MODE	FUNDING PROGRAM	DIVISION(S)	MPOs/RPOs	PROJECT ID	STI CATEGORY FUNDED	FUNDING SOURCE (SEE FUNDING SOURCES TAB FOR MORE INFO)	RIGHT-OF-WAY PROJECTED SCHEDULE	TOTAL REMAINING FUNDS NEEDED FOR RIGHT-OF-WAY	UTILITIES PROJECTED SCHEDULE	TOTAL REMAINING FUNDS NEEDED FOR UTILITIES	CONSTRUCTION PROJECTED SCHEDULE	FUNDS NEEDED	PROJECTED SCHEDULE FOR DTHER ACTIVITIES		TOTAL REMAINING FUNDS NEEDED	COMMENT
ASHE	ASHE COUNTY AIRPORT (GEV)	ASHE COUNTY AIRPORT (GEV)	CONSTRUCT APRON EXPANSONS.		Aviation	STI (Prioritization)	11	High Country RPO	AV-5848	Division 11	т					2021	\$2,700,000			\$2,700,000	UNDER CONSTRUCTION.
SURRY	MOUNT AIRY - SURRY COUNTY AIRPORT (MWK)	MOUNT AIRY - SURRY COUNTY AIRPORT (MWK)	CONSTRUCT GENERAL AVIATION APRON AND AIRCRAFT STORAGE HANGARS.	т	Aviation	STI (Prioritization)	11	Northwest Piedmont RPO	AV-5859	Division 11	т					2020	\$4,000,000			\$4,000,000	COMPLETE.
WILKES	WILKES COUNTY AIRPORT (UKF)	WILKES COUNTY AIRPORT (UKF)	EXTEND RUNWAY TO 7,000 FEET.		Aviation	STI (Prioritization)	11	High Country RPO	AV-5894	Division 11	т	2024	\$600,000			2026	\$12,300,000			\$12,900,000	
CALDWELL	HUDSON US 321A (MAIN STREET)/	NCDOT	CONSTRUCT PEDESTRIAN CROSSING IMPROVEMENTS FROM SR 1952 (CEDAR VALLEY ROAD) TO SR 1156	0.23	Bike & Ped	Locally Selected	11	Greater Hickory MPO	BL-0002	Division 11	BGANY, BGDA, L	2024	\$24,000			2024	\$440,000	2022	\$80,000	\$544,000	\$352K IN STBG-DA FUNDS SWITCHED WITH \$352K IN BG-ANY AS PART OF FUND SWAP
CALDWELL	LENIOR GREENWAY	LENOIR	(LEGION ROAD). HARPER AVENUE TO MORGANTON BOULEVARD. EXTEND MULTI-USE PATH.	0.84	Bike & Ped	Locally Selected	11	Greater Hickory MPO	BL-0065	Division 11	BGDA, L	2024	\$281,000			2025	\$1,581,000	2024	\$306,000	\$2,168,000	5-19-22.
WATAUGA	US 221	BLOWING ROCK	MAIN STREET IN BLOWING ROCK TO MOSES H CONE MEMORIAL PARK AND BASS LAKE. CONSTRUCT SIDEWALK.	0.6	Bike & Ped	Locally Selected	11	High Country RPO	EB-5798	Exempt											UNDER CONSTRUCTION. PROJECT TO BE ADMINISTERED BY THE TOWN OF BLOWING ROCK
CALDWELL	LENOIR	LENOIR	HOSPITAL AVENUE, HARPER AVENUE TO US 321 (BLOWING ROCK BOULEVARD). CONSTRUCT SIDEWALK	c.	Bike & Ped	Locally Selected	11	Greater Hickory MPO	EB-5806	Division 11	BGANY, BGDA, L, TADA	2021	\$120,000			2024	\$3,050,000			\$3,170,000	\$414K IN STBG-DA FUNDS SWITCHED WITH \$414K IN BG-ANY AS PART OF FUND SWAP 5-19-22. UNDER CONSTRUCTION.
CATAWBA, BURKE, CALDWELL	HICKORY	HICKORY	UPGRADE CURRENT PEDESTRIAN SIGNALS AND INSTALL NEW PEDESTRIAN SIGNALS.	L	Bike & Ped	Locally Selected	11, 12, 13	Greater Hickory MPO	EB-5808	Division 11, 12, 13	L, TADA					2024	\$402,000				\$322K IN STBG-DA FUNDS SWITCHED WITH \$322K IN BG-ANY AS PART OF FUND SWAP 5-19-22.
WATAUGA	TOWN OF BLOWING ROCK	BLOWING ROCK	MIDDLE FORK GREENWAY, SECTION 1. CONSTRUCT GREENWAY. NC FLAP BLOWING ROCK 321(1).		Bike & Ped	Locally Selected	11	High Country RPO	EB-5924	Exempt	FLAP, L, S(M)	2023	\$90,000			2024	\$2,014,000			\$2,104,000	PROJECT TO BE ADMINISTERED BY TOWN OF BLOWING ROCK - \$145 K OF S(M) IS CONTINGENCY FUNDS ON WBS 44607
CATAWBA, BURKE, CALDWELL, ALEXANDER	VARIOUS	NCDOT	GREATER HICKORY MPO TRANSPORTATION ALTERNATIVES (TAP) PROGRAM.		Bike & Ped	Locally Selected	11, 12, 13	Greater Hickory MPO	U-5546	Division 11, 12, 13	L, TADA					2023	\$3,265,000			\$3,265,000	
SURRY	DOBSON SCHOOL GREENWAY		CENTRAL MIDDLE SCHOOL TO THE ELEMENTARY SCHOOL OF DOBSON. CONSTRUCT GREENWAY CONNECTOR.		Bike & Ped	NCDOT Selected (Other Selection Process)	11	Northwest Piedmont RPO	BN-0004	Exempt	CRPLT5, L	2024	\$50,000			2024	\$1,485,000			\$1,535,000	
WATAUGA	US 421/ US 321 (WEST KING STREET)		SR 1180 (POPLAR GROVE CONNECTOR ROAD) TO WESTWOOD APARTMENTS IN BOONE. CONSTRUCT SIDEWALK AND OTHER CORRIDOR IMPROVEMENTS.	0.42	Bike & Ped	NCDOT Selected (Other Selection Process)	11	High Country RPO	BN-0010	Exempt	CRP550, S(M)	2025	\$50,000			2025	\$656,000	2024	\$150,000	\$856,000	
CALDWELL, SURRY, WATAUGA, WILKES, ALLEGHANY, ASHE, AVERY, YADKIN	VARIOUS	NCDOT	DIVISION 11 PROGRAM TO UPGRADE INTERSECTIONS TO COMPLY WITH THE AMERICANS WITH DISABILITIES ACT (ADA) USING TRANSPORTATION ALTERNATIVES (TA) FUNDS.		Bike & Ped	Other	11	High Country RPO, Northwest Piedmont RPO, Greater Hickory MPO	BO-2411	Division 11	TA, TALT5	2024	\$250,000	2024	\$250,000	2024	\$5,000,000	2024	\$500,000	\$6,000,000	
CALDWELL, SURRY, WATAUGA, WILKES, ALLEGHANY, ASHE, AVERY, YADKIN	VARIOUS	NCDOT	DIVISION 11 PROGRAM TO UPGRADE INTERSECTIONS TO COMPLY WITH THE AMERICANS WITH DISABILITIES ACT (ADA) USING TRANSPORTATION ALTERNATIVES (TA) FUNDS.		Bike & Ped	Other	11	High Country RPO, Northwest Piedmont RPO, Greater Hickory MPO	R-5791	Division 11	S, TA					2020	\$3,600,000			\$3,600,000	UNDER CONSTRUCTION. "S" FUNDS ARE STATE HIGHWAY FUNDS
SURRY	MOUNT AIRY	MOUNT AIRY	 SOUTH STREET, WORTH STREET TO ROCKFORD STREET. ROCKFORD STREET, PENN STREET TO US 52. WORTH STREET, SOUTH STREET TO US 52. CONSTRUCT SIDEWALK. 	0.69	Bike & Ped	STI (Prioritization)	11	Northwest Piedmont RPO	EB-5845	Division 11	L, TA5T50	2024	\$161,000			2025	\$430,000	2022	\$192,000	\$783,000	
SURRY	US 21 BUSINESS (NORTH BRIDGE STREET)	ELKIN	NC 268 (CC CAMP ROAD) TO HIGHLAND AVENUE. CONSTRUCT SIDEWALK ON WEST SIDE OF ROADWAY.	0.23	Bike & Ped	STI (Prioritization)	11	Northwest Piedmont RPO	EB-5961	Division 11	L, TALT5	2024	\$53,000			2025	\$175,000	2022	\$63,000	\$291,000	
WATAUGA	US 421 (KING STREET) MULTI-USE PATH	BOONE	GROVE STREET TO BROOKSHIRE ROAD. CONSTRUCT MULTI-USE PATH.	1.14	Bike & Ped	STI (Prioritization)	11	High Country RPO	EB-5983	Division 11	L, TAANY	2024	\$20,000			2025	\$1,865,000	2023	\$300,000	\$2,185,000	
ASHE	NORTHWEST DRIVE, AEV LANE	NCDOT	NORTHWEST DRIVE FROM NC 88 TO BENFIELD DRIVE AND AMERICAN EMERGENCY VEHICLES LANE FROM NORTHWEST DRIVE TO AMERICAN EMERGENCY VEHICLES FACILITY. WIDEN ROAD TO 12' LANES.	0.49	Highway	Appalachian Development Highway System	11	High Country RPO	HA-0006	Exempt	ADHSL	2024	\$60,000			2025	\$643,000	2023	\$47,000	\$750,000	ARC PROJECT NO. 20568, AWARD AMOUNT = \$750,000
CALDWELL WILKES	US 321 SR 1313	NCDOT NCDOT	REPLACE BRIDGE 130367 OVER CATAWBA RIVER. REPLACE BRIDGE 960075 OVER FISH DAM CREEK.	0.25		Bridges Bridges	11 11	Greater Hickory MPO High Country RPO	B-4450 B-4977	Highway Fund	HFB					2021	\$700,000			\$700,000	TO BE CONSTRUCTED WITH U-4700 UNDER CONSTRUCTION. LEVERAGE
YADKIN	US 21 BUS	NCDOT	REPLACE BRIDGE 980059 OVER JONESVILLE CREEK.	0.25	Highway Highway	Bridges	11	Northwest Piedmont RPO	B-4979	Highway Fund	HFB					2021	\$1,600,000			\$1,600,000	UNDER CONSTRUCTION. LEVERAGE
YADKIN	US 421 NORTHBOUND	NCDOT	REPLACE STRUCTURE 980105 OVER YADKIN RIVER	0.25		Bridges	11	Northwest Piedmont RPO	B-5389	Highway Fund	HFB					2021	\$1,000,000			\$1,000,000	UNDER CONSTRUCTION. LEVERAGE
YADKIN	NC 67	NCDOT	OVERFLOW. REPLACE BRIDGE 980035 OVER YADKIN RIVER.	0.25	Highway	Bridges	11	Northwest Piedmont RPO	B-5825	Region F	T					2021	\$11,837,000			\$11,837,000	PROJECT FOR GREATTER BUILD GRANT. UNDER CONSTRUCTION.
SURRY	I-77 NORTHBOUND	NCDOT	REPLACE BRIDGE 850006 OVER NC 268, NORFOLK SOUTHERN RAILROAD, AND THE YADKIN RIVER.	0.25	Highway	Bridges	11	Northwest Piedmont RPO	B-5831	Statewide Mobility	BFP	2024	\$260,000			2025	\$24,000,000			\$24,260,000	
SURRY	SR 2080 (QUAKER CHURCH ROAD)	NCDOT	REPLACE BRIDGE 850152 OVER ARARAT RIVER.	0.25		Bridges	11	Northwest Piedmont RPO	B-5832	Division 11	BGOFF	2024	\$200,000			2030	\$3,600,000			\$3,800,000	
YADKIN AVERY	US 21 BUSINESS SR 1306 (HICKS HOLLOW ROAD)	NCDOT	REPLACE BRIDGE 980029 OVER I-77. REPLACE BRIDGE 050125 OVER ELK RIVER.	0.25		Bridges Bridges	11	Northwest Piedmont RPO High Country RPO	B-5833 B-5835	Region F Division 11	BFP BGOFF	2021 2025	\$1,600,000 \$150,000	2025	\$300,000	2025 2026	\$4,599,000 \$2,000,000			\$6,199,000	RIGHT-OF-WAY IN PROGRESS.
SURRY WILKES	SR 1149 (ELK SPUR STREET) SR 2418	NCDOT NCDOT	REPLACE BRIDGE 850387 OVER ELKIN CREEK. REPLACE BRIDGE 960004 OVER LITTLE HUNTING CREEK.	0.25	Highway	Bridges	11	Northwest Piedmont RPO High Country RPO	B-5971 BR-0108	Division 11 Highway Fund	BGOFF HFB	2026	\$500,000			2030 2022	\$6,500,000 \$1,200,000			\$7,000,000 \$1,200,000	COMPLETE LEVERAGE DROJECT FOR
YADKIN	SR 1512	NCDOT	REPLACE BRIDGE 980080 OVER UT TO FARMERS CREEK.			Bridges Bridges	11	Northwest Piedmont RPO	BR-0109	Highway Fund	HFB	2022	\$3,000	2022	\$5,000		\$7,200,000			\$796,000	UNDER CONSTRUCTION. LEVERAGE
WILKES	SR 1745 (SHUMATE MOUNTAIN ROAD)	NCDOT	REPLACE BRIDGE 960166 ON SR 1745 OVER WEST PRONG ROARING RIVER.	0.25		Bridges	11	High Country RPO	BR-0124	Highway Fund	DP, HFB	2020	\$40,000	1011	\$0,000	2021	\$2,900,000				COMPLETE OF GREATTER BUILD GRANT COMPLETE. HFB FUNDS REPRESENT HIGHWAY FUND BRIDGE FUNDS. DP REPRESENT FEDERAL BUILD GRANT
WILKES	SR 1002 (TRAPHILL ROAD)	NCDOT	REPLACE BRIDGE 960663 ON SR 1002 OVER EAST PRONG ROARING RIVER.	0.25	Highway	Bridges	11	High Country RPO	BR-0125	Highway Fund	DP, HFB	2020	\$280,000			2021	\$2,650,000			£2 020 000	COMPLETE OF REPRESENT SEDERAL BUILD
WILKES	SR 1749 (AUSTIN TRAPHILL ROAD)	NCDOT	REPLACE BRIDGE 960667 ON SR 1749 OVER SPARKS CREEK.	0.25	Highway	Bridges	11	High Country RPO	BR-0126	Highway Fund	DP, HFB	2020	\$80,000			2021	\$1,550,000				COMPLETE. HFB FUNDS REPRESENT HIGHWAY FUND BRIDGE FUNDS. DP REPRESENT FEDERAL BUILD GRANT
YADKIN	SR 1325 (MOUNTAIN VIEW CHURCH ROAD)	NCDOT	REPLACE BRIDGE 980189 ON SR 1325 OVER SOUTH DEEP CREEK.	0.25	Highway	Bridges	11	Northwest Piedmont RPO	BR-0127	Highway Fund	DP, HFB	2020	\$45,000			2021	\$850,000				FUNDING COMPLETE. HFB FUNDS REPRESENT HIGHWAY FUND BRIDGE FUNDS. DP REPRESENT FEDERAL BUILD GRANT FUNDING
YADKIN	SR 1152	NCDOT	REPLACE BRIDGE 980020 OVER SOUTH DEEP CREEK.	0.25	Highway	Bridges	11	Northwest Piedmont RPO	BR-0200	Highway Fund	HFB					2019	\$850,000			\$850,000	UNDER CONSTRUCTION. THIS PROJECT REPRESENT HFB PROJECT NUMBER 17BP.11.R.183.
YADKIN	SR 1119	NCDOT	REPLACE BRIDGE 980028 OVER NORTH LITTLE HUNTING CREEK.	G 0.25	Highway	Bridges	11	Northwest Piedmont RPO	BR-0205	Highway Fund	HFB					2021	\$2,000,000				UNDER CONSTRUCTION. THIS PROJECT REPRESENTS HEB PROJECT NUMBER 17BP.11.R.130
ALLEGHANY	SR 1422	NCDOT	REPLACE BRIDGE 20035 OVER GLADE CREEK.	0.25	Highway	Bridges	11	High Country RPO	BR-0206	Highway Fund	HFB					2022	\$750,000				UNDER CONSTRUCTION. THIS PROJECT REPRESENTS HFB PROJECT NUMBER 17BP.11.R.157 UNDER CONSTRUCTION. THIS PROJECT
ALLEGHANY	SR 1433	NCDOT	REPLACE BRIDGE 20133 OVER LITTLE RIVER.	0.25	Highway	Bridges	11	High Country RPO	BR-0207	Highway Fund	HFB					2022	\$500,000				REPRESENTS HFB PROJECT NUMBER 17BP.11.R.159

Part				BASIC PROJECT INFORMATION	N										FISC	CAL YEAR PROJECT PHA	ASE SCHEDULED TO S	START			
1	COUNTY(S)	ROUTE/CITY		DESCRIPTION		MODE	FUNDING PROGRAM	DIVISION(S)	MPOs/RPOs	PROJECT ID		(SEE FUNDING SOURCES TAB FOR	PROJECTED	FUNDS NEEDED FOR	PROJECTED	FUNDS NEEDED	PROJECTED	FUNDS NEEDED FOR	SCHEDULE FOR	R FUNDS FOR OTHER FUNDS	
14 15 15 15 15 15 15 15	WILKES	SR 2516	NCDOT	REPLACE BRIDGE 960733 OVER CUB CREEK.	0.25	Highway	Bridges	11	High Country RPO	BR-0208	Highway Fund	HFB					2022	\$600,000			\$600,000 REPRESENTS HFB PROJECT NUMBER 17BP.11.R.154
March Marc	KES	SR 1148	NCDOT	REPLACE BRIDGE 960419 OVER NAKED CREEK.	0.25	Highway	Bridges	11	High Country RPO	BR-0209	Highway Fund	HFB					2021	\$650,000			\$650,000 REPRESENTS HFB PROJECT NUMBER
The column Column	RRY	SR 2081	NCDOT	REPLACE BRIDGE 850153 OVER HOGAN CREEK.	0.25	Highway	Bridges	11	Northwest Piedmont RPO	BR-0210	Highway Fund	DP					2020	\$875,000			\$875,000 NUMBER 17BP.11.R.132. DP REPRESENT
March Marc	ILKES HF																				
March Marc	E																				
Column C	IE																				
March Marc	HE			RIVER.							· ·										
March Marc	E	SR 1606	NCDOT	REPLACE BRIDGE 040343 OVER CRANBERRY CREEK.	0.25	Highway			High Country RPO	HB-0048		DP, HFB	2027	\$66,000	2027	\$59,000	2028	\$809,000	2023	\$139,000	\$1,073,000 DP REPRESENTS RAISE GRANT FUNDS.
March Marc				RIVER.	0.25	Highway	Bridges	11	High Country RPO	HB-0049	Exempt	DP, HFB	2027	\$132,000	2027	\$118,000	2028	\$1,618,000	2023	\$278,000	\$2,146,000 DP REPRESENTS RAISE GRANT FUNDS.
Column C	IE	SR 1563	NCDOT	RIVER.	0.25	Highway	Bridges	11	High Country RPO	HB-0050	Exempt	DP, HFB	2027	\$132,000	2027	\$118,000	2028	\$1,618,000	2023	\$278,000	\$2,146,000 DP REPRESENTS RAISE GRANT FUNDS.
The column Column	E	SR 1159	NCDOT	RIVER.	0.25	Highway	Bridges	11	High Country RPO	HB-0051	Exempt	DP, HFB	2025	\$99,000	2025	\$89,000	2026	\$1,213,000	2023	\$209,000	\$1,610,000 DP REPRESENTS RAISE GRANT FUNDS.
Column	HE	SR 1104	NCDOT	RIVER.	0.25	Highway	Bridges	11	High Country RPO	HB-0052	Exempt	DP, HFB	2024	\$86,000	2024	\$76,000	2025	\$1,052,000	2023	\$181,000	\$1,395,000 DP REPRESENTS RAISE GRANT FUNDS.
The column Column	НЕ	SR 1126	NCDOT	RIVER.	0.25	Highway	Bridges	11	High Country RPO	HB-0053	Exempt	DP, HFB	2027	\$60,000	2027	\$52,000	2028	\$729,000	2023	\$125,000	\$966,000 DP REPRESENTS RAISE GRANT FUNDS.
April Part	SHE			RIVER.							·										
March Marc	VERY ALDWELL																				
Second Control Contr	ALDWELL	SR 1356	NCDOT	REPLACE BRIDGE 130185 OVER JOHNS RIVER.	0.25	Highway	Bridges	11	Greater Hickory MPO	HB-0057	Exempt	DP, HFB	2024	\$66,000	2024	\$59,000	2025	\$809,000	2023	\$139,000	\$1,073,000 DP REPRESENTS RAISE GRANT FUNDS.
Column C	LDWELL		NCDOT	REPLACE BRIDGE 130275 OVER JOHNS RIVER.	0.25	Highway	Bridges	11	Greater Hickory MPO	HB-0059	Exempt	DP, HFB	2024	\$66,000	2024	\$59,000	2025	\$809,000	2023	\$139,000	\$1,073,000 DP REPRESENTS RAISE GRANT FUNDS.
Second S	LDWELL	SR 1574	NCDOT	REPLACE BRIDGE 130349 OVER JONES CREEK.	0.25	Highway	Bridges	11	Greater Hickory MPO	HB-0061	Exempt	DP, HFB	2024	\$53,000	2024	\$47,000	2027	\$648,000	2023	\$111,000	\$859,000 DP REPRESENTS RAISE GRANT FUNDS.
No. No.	LKES			REPLACE BRIDGE 960341 OVER MID FORK REDDIES												1,		,			
12 191		SR 1567	NCDOT	REPLACE BRIDGE 960655 OVER WINGLER CREEK.	0.25	Highway	Bridges	11	High Country RPO	HB-0064		DP, HFB	2024	\$53,000	2024	\$47,000	2025	\$648,000	2023	\$111,000	\$859,000 DP REPRESENTS RAISE GRANT FUNDS.
Second S																					
March Marc				THE CITY CO.																	
Sum Sum	S				0.25	Highway	Bridges	11	High Country RPO		Exempt	,		, ,		400,000		,			
## PATES PAT	, CALDWELL	US 321	NCDOT								Statewide	NHP		,		, ,		\$2,550,000			
March Marc	'ELL		NCDOT	MILEPOST 5.3 TO MILEPOST 7.5. INSTALL GUARDRAIL	2.19	Highway		11	Greater Hickory MPO	HF-0001	,	FLAP, S(M)					2022	\$235,000	2022	\$5,000	\$240,000 AMOUNT = \$240,000. STATE MATCH ARE
15 15 15 15 15 15 15 15	DWELL		NCDOT		2.19	Highway		11	Greater Hickory MPO	HF-0003	Exempt	FLAP, S(M)					2025	\$1,575,000	2022	\$175,000	\$1,750,000 AMOUNT = \$1,400,000. STATE MATCH ARE
1		I-77						11													
17	, 50,,,,,	I-77		MILE MARKER 91 TO MILE MARKER 95. PAVEMENT				11													
No. 1/2	/	I-77	NCDOT	MILE MARKER 91 TO MILE MARKER 95. DIAMOND	4.39	Highway	Interstate Maintenance	11	Northwest Piedmont RPO	I-5829A		т					2022	\$3,600,000			\$3,600,000 UNDER CONSTRUCTION.
17	an	I-77	NCDOT	MILEMARKER 71.8 TO MILEMARKER 75.8. PAVEMENT	2.08	Highway	Interstate Maintenance	11	Northwest Piedmont RPO	1-5864	Statewide	NHPIM					2028	\$6,285,000			\$6,285,000 COMBINE WITH I-5865 FOR LETTING.
1	(IN	I-77	NCDOT	MILEMARKER 75.8 TO US 21 (EXIT 79). PAVEMENT			Interstate Maintenance	11	Northwest Piedmont RPO		Statewide	NHPIM					2030	\$2,990,000			
1/2	,	1-74									Statewide										
ANDERS AND AND AND AND AND AND AND AND AND AND		I-77															-322	\$5,5-15,000			
Part Part	TAWBA, EXANDER, BURK LDWELL	i, VARIOUS	NCDOT	UNALLOCATED CARBON REDUCTION PROGRAM FUNDS IN THE GREATER HICKORY PLANNING ORGANIZATION.	S	Highway	Locally Selected	11, 12, 13	Greater Hickory MPO	HL-0100	Exempt	CRPDA, L					2023	\$0			INDER CONSTRUCTION PROJECT IS IN
MODIS NEON	CALDWELL	GRANITE FALLS	NCDOT	ROAD EXTENSION). CONSTRUCT INTERSECTION	0.5	Highway	Locally Selected	11	Greater Hickory MPO	R-5775	Exempt	BGDA, HF(M)					2022	\$2,735,000			EXEMPT CATEGORY BECAUSE STBG-DA \$2,735,000 FUNDS ARE BEING USED ON REGIONAL
NODE OF SET OF S	CATAWBA, BURKE,		NCDOT			Highway	Locally Selected	11, 12, 13	Greater Hickory MPO	U-5615		BGDA, L					2020	\$40,039,000		3	
MINITED MINI	ATAWBA, LEXANDER, BURK	E, VARIOUS	NCDOT			Highway	Locally Selected	11, 12, 13	Greater Hickory MPO	U-5924		BGDA, L							2020	\$1,750,000	\$1,750,000
NOMBE, NOW INFORMATION NOW REVERTING A SHAPE NOONE. U.Z. Highway Northwest Pedinority RPO. Persit (Histori) Northwest Pedinority RPO. Northwest Pedinority RPO. Northwest Pedinority RPO. Northwest Nort	LDWELL				0.05												2021	0.000 CT			
SCON, TAUGA, ASHE, AIN, HAYWOOD ALD BLUE RIDGE PARKWAY ASSOCIATION RATIONAL SCENCE BYWAYS GRANT AWARD: SAFETY IMPROVEMENTS AT VARIOUS LOCATIONS IN DIVISION SET 1125 (ASHBURY CHURCH ROAD-MILEPOST TO STANDAL PLANDA SOCIATION RATIONAL SCENCE BYWAYS GRANT AWARD: SAFETY IMPROVEMENTS AT VARIOUS LOCATIONS IN DIVISION SET 11, 13, 14 High way Dither 11, 13, 14 High country RPO, French Broad River MPO, Southwester RPO, Land-of-Sky RPO, Fronthilis RPO, Greater Hickory MPO Other 11, 13, 14 High way Dither 11, 13, 14 High country RPO, French Broad River MPO, Southwester RPO, Land-of-Sky RPO, Fronthilis RPO, Greater Hickory MPO ASSOCIATION NATIONAL SCENCE BYWAYS GRANT AWARD: SAFETY MURDIS REPRESENT NATIONAL Reverse RPO, Land-of-Sky RPO, Fronthilis RPO, Greater Hickory MPO Other 11, 13, 14 High way Dither Market Indeed River MPO, Southwester RPO, Land-of-Sky RPO, Fronthilis RPO, Greater Hickory MPO NATIONAL SCENCE BYWAYS GRANT AWARD: SAFETY MURDIS REPRESENT NATIONAL Reverse RPO, Land-of-Sky RPO, Fronthilis RPO, Greater Hickory MPO NATIONAL SCENCE BYWAYS GRANT AWARD: SAFETY MURDIS LOCATION. NATIONAL SCENCE BYWAYS GRANT AWARD: SAFETY MURDIS CREATER STANDARD. NATIONAL SCENCE BYWAYS GRANT AWARD: SAFETY MURDIS LOCATION. NATIONAL SCENCE BYWAYS GRANT AWARD: SAFETY MURDIS LOCATION. NATIONAL SCENCE BYWAYS GRANT AWARD: SAFETY MURDIS LOCATION. NATIONAL SCENCE BYWAYS GRANT AWARD: SAFETY MURDIS LOCATION. NATIONAL SCENCE BYWAYS GRANT AWARD: SAFETY MURDIS LOCATION. NATIONAL SCENCE BYWAYS GRANT AWARD: SAFETY MURDIS LOCATION. NATIONAL SCENCE BYWAYS GRANT AWARD: SAFETY MURDIS LOCATION. NATIONAL SCENCE BYWAYS GRANT AWARD: SAFETY MURDIS LOCATION. NATIONAL SCENCE BYWAYS GRANT AWARD: SAFETY MURDIS LOCATION. NATIONAL SCENCE BYWAYS GRANT AWARD: SAFETY MURDIS LOCATION. NATIONAL SCENCE BYWAYS GRANT AWARD: SAFETY MURDIS LOCATION. NATIONAL SCENCE BYWAYS ASSOCIATION. NATIONAL SCENCE BYWAYS ASSOCIATION NATIONAL SCENCE BYWAYS ASSOCIATION. NATIONAL SCENCE BYWAYS ASSOCIATION NATIONAL SCENCE BYWAYS ASSOCIATION NATIONAL SCENCE BY	UNCOMBE,	HUNTING HILLS LANE	BOONE		0.25	Highway	Municipal Bridge	11	High Country RPO	B-5979	Division 11	BGOFF, L					2024	\$4,300,000			\$4,300,000 RIGHT-OF-WAY IN PROGRESS.
DWELL, SURRY, TAUGA, WILKES, GENANY, ASHE, AND SIN SURVEY. AND SURVEY SURVEY SURVEY SURVEY. SU	ACKSON, WATAUGA, ASHE, SWAIN, HAYWOOD	L, ASSOCIATION	PARKWAY	TRAVEL PLANNER AND MAP BROCHURE. REDESIGN BLUE RIDGE PARKWAY WEBSITE AND MOBILE APPLICATION. IMPLEMENT MARKETING PLAN FOR BLUE		Highway	Other	11, 13, 14	River MPO, Southwestern RPO, Land-of-Sky RPO, Foothills RPO,	но-0012	Exempt	DP, L					2024	\$575,000			\$460,000. DP FUNDS REPRESENT NATIONAL \$575,000 SCENIC BYWAYS GRANT FUNDING. LOCAL MATCH PROVIDED BY BLUE RIDGE
TAUGA, WILKES, EGHANY, ASHE, EGHANY, ASHE, SEGHANY,	YADKIN	1-77	NCDOT		ST 6.592	Highway	Pre-STI (Historic)	11	Northwest Piedmont RPO	I-2808A											COMPLETE
	CALDWELL, SURRY, WATAUGA, WILKES ALLEGHANY, ASHE, AVERY, YADKIN	S, VARIOUS	NCDOT			Highway	Safety	11		HS-2011											


			BASIC PROJECT INFORMATIO	ON										FISCA	AL YEAR PROJECT PHA	SE SCHEDULED TO	START				
COUNTY(S)	ROUTE/CITY	RESPONSIBLE AGENCY	DESCRIPTION	LENGTH (MILES)	MODE	FUNDING PROGRAM	DIVISION(S)	MPOs/RPOs	PROJECT ID	STI CATEGORY FUNDED	FUNDING SOURCE (SEE FUNDING SOURCES TAB FOR MORE INFO)	RIGHT-OF-WAY PROJECTED SCHEDULE	TOTAL REMAINING FUNDS NEEDED FOR RIGHT-OF-WAY	UTILITIES PROJECTED SCHEDULE	TOTAL REMAINING FUNDS NEEDED FOR UTILITIES	CONSTRUCTION PROJECTED SCHEDULE	TOTAL REMAINING FUNDS NEEDED FOR CONSTRUCTION	PROJECTED SCHEDULE FOR OTHER ACTIVITIES	TOTAL REMAINING FUNDS FOR OTHER ACTIVITIES	TOTAL REMAINING FUNDS NEEDED	COMMENT
CALDWELL, SURRY, WATAUGA, WILKES, ALLEGHANY, ASHE, AVERY, YADKIN	VARIOUS	NCDOT	INSTALL LONG-LIFE PAVEMENT MARKINGS.		Highway	Safety	11	High Country RPO, Northwest Piedmont RPO, Greater Hickory MPO	HS-2011A	Division 11	HSIP					2021	\$1,816,000			\$1,816,000	INDER CONSTRUCTION.
WATAUGA	US 221 / US 321	NCDOT	DEERFIELD ROAD TO BOONE MALL. INSTALL PEDESTRIAN COUNTDOWN HEADS AND FLASHING	0.99	Highway	Safety	11	High Country RPO	HS-2011B	Statewide Mobility	HSIP					2021	\$116,000			\$116,000	INDER CONSTRUCTION.
AVERY	SR 1511 (ROSEBORO ROAD)	NCDOT	YELLOW ARROWS AT VARIOUS INTERSECTIONS. INSTALL SHOULDER GUARDRAIL.	0.05	Highway	Safety	11	High Country RPO	HS-2011C	Division 11	HSIP					2021	\$20,000			\$20,000	INDER CONSTRUCTION.
CALDWELL, SURRY, WATAUGA, WILKES, ALLEGHANY, ASHE, AVERY, YADKIN	VARIOUS	NCDOT	INSTALL LONG-LIFE PAVEMENT MARKINGS.		Highway	Safety	11	High Country RPO, Northwest Piedmont RPO, Greater Hickory MPO	HS-2011D	Division 11	HSIP					2021	\$855,000			\$855,000	INDER CONSTRUCTION.
ASHE	NC 16	NCDOT	US 221 TO THE VIRGINIA STATE LINE. INSTALL NEW AND UPGRADE EXISTING GUARDRAIL.		Highway	Safety	11	High Country RPO	HS-2011E	Region F	HSIP					2023	\$1,575,000			\$1,575,000	INDER CONSTRUCTION.
WILKES	VARIOUS	NCDOT	INSTALL RUMBLE STRIPES AND LONG LIFE PAVEMENT MARKINGS. INSTALL SHOULDER GUARDRAIL NEAR SR 2329.		Highway	Safety	11	High Country RPO	HS-2011F	Division 11	HSIP					2023	\$395,000			\$395,000	
SURRY	NC 89 (PINE STREET)	NCDOT	SR 1345 (BEULAH ROAD/ BEULAH CHURCH ROAD). CONSTRUCT ROUNDABOUT.	0.5	Highway	Safety	11	Northwest Piedmont RPO	HS-2011G	Region F	HSIP, S	2024	\$425,000	2024	\$25,000	2026	\$1,250,000	2023	\$100,000	\$1,800,000	S" FUNDS ARE HI-IMPACT/ LOW COST UNDS.
CALDWELL, SURRY, WATAUGA, WILKES, ALLEGHANY, ASHE, AVERY, YADKIN	VARIOUS	NCDOT	SAFETY IMPROVEMENTS AT VARIOUS LOCATIONS IN DIVISION 11.		Highway	Safety	11	High Country RPO, Northwest Piedmont RPO, Greater Hickory MPO	HS-2411												ROGRAMMED FOR PRELIMINARY NGINEERING ONLY. INDIVIDUAL PROJECTS ND FUNDING TO BE REQUESTED IN THE UTURE AS NEEDED.
CALDWELL, SURRY, WATAUGA, WILKES, ALLEGHANY, ASHE, AVERY, YADKIN	VARIOUS	NCDOT	DIVISION 11 RUMBLE STRIPS, GUARDRAIL, SAFETY AND LIGHTING IMPROVEMENTS AT SELECTED LOCATIONS.		Highway	Safety	11	High Country RPO, Northwest Piedmont RPO, Greater Hickory MPO	W-5211												VIVISION PURCHASE ORDER CONTRACT DPOC) - IN PROGRESS
YADKIN	VARIOUS	NCDOT	DIVISION 11 RUMBLE STRIPS, GUARDRAIL, SAFETY AND LIGHTING IMPROVEMENTS AT SELECTED LOCATIONS IN REGIONAL CATEGORY.		Highway	Safety	11	Northwest Piedmont RPO	W-5211REG	Region F											
WILKES	NC 268	NCDOT	REGIONAL CATEGORY. SR 1966 (AIRPORT ROAD) TO SR 2026 (AUSTIN TRAPHII ROAD). INSTALL GUARDRAIL AND PAVEMENT MARKINGS.	13.75	Highway	Safety	11	High Country RPO	W-5503A	Region F	HSIP					2021	\$1,000,000			\$1,000,000	INDER CONSTRUCTION.
CALDWELL, SURRY, WATAUGA, WILKES, ALLEGHANY, ASHE, AVERY, YADKIN	VARIOUS	NCDOT	SAFETY IMPROVEMENTS AT VARIOUS LOCATIONS IN DIVISION 11.		Highway	Safety	11	High Country RPO, Northwest Piedmont RPO, Greater Hickory MPO	W-5711												
CALDWELL, SURRY, WATAUGA, WILKES, ALLEGHANY, ASHE, AVERY, YADKIN	VARIOUS	NCDOT	SAFETY IMPROVEMENTS AT VARIOUS LOCATIONS.		Highway	Safety	11	High Country RPO, Northwest Piedmont RPO, Greater Hickory MPO	W-5711DIV	Division 11	HSIP	2020	\$120,000			2020	\$720,000			\$840,000	N PROGRESS
CALDWELL, SURRY, WATAUGA, WILKES, ALLEGHANY, ASHE, AVERY, YADKIN	VARIOUS	NCDOT	SAFETY IMPROVEMENTS AT VARIOUS LOCATIONS.		Highway	Safety	11	High Country RPO, Northwest Piedmont RPO, Greater Hickory MPO	W-5711REG	Region F	HSIP	2020	\$120,000			2020	\$720,000			\$840,000	N PROGRESS
CALDWELL, SURRY, WATAUGA, WILKES, ALLEGHANY, ASHE, AVERY, YADKIN	VARIOUS	NCDOT	SAFETY IMPROVEMENTS AT VARIOUS LOCATIONS.		Highway	Safety	11	High Country RPO, Northwest Piedmont RPO, Greater Hickory MPO	W-5711SW	Statewide Mobility	HSIP	2020	\$160,000			2020	\$960,000			\$1,120,000	N PROGRESS
CALDWELL, SURRY, WATAUGA, WILKES, ALLEGHANY, ASHE, AVERY, YADKIN	VARIOUS	NCDOT	SAFETY IMPROVEMENTS AT VARIOUS LOCATIONS IN DIVISION 11.		Highway	Safety	11	High Country RPO, Northwest Piedmont RPO, Greater Hickory MPO	W-5811												ROGRAMMED FOR PRELIMINARY NGINEERING ONLY. INDIVIDUAL ROJECTS AND FUNDING TO BE REQUESTED NTHE FUTURE AS NEEDED.
WILKES	NEW ROUTE	NCDOT	NC 268 CONNECTOR, NC 18 TO US 421. CONSTRUCT MULTI-LANE FACILITY, PART ON NEW LOCATION.	4.38	Highway	STI (Prioritization)	11	High Country RPO	R-0616	Not Funded	т	NOT FUNDED	\$18,200,000	NOT FUNDED	\$1,100,000	NOT FUNDED	\$132,201,000	NOT FUNDED		\$151,501,000	
AVERY, MITCHELL	US 19E, NC 194	NCDOT	MULTI-LANE SECTION EAST OF SPRUCE PINE TO US 221 WIDEN TO MULTI-LANES.	9.4	Highway	STI (Prioritization)	11, 13	High Country RPO	R-2520												
AVERY, MITCHELL	US 19E	NCDOT	MULTI-LANES EAST OF SPRUCE PINE TO SR 1106. WIDEN TO MULTI-LANES.	4.27	Highway	STI (Prioritization)	11, 13	High Country RPO	R-2520A	Division 11, 13	Т	FUNDED FOR PRELIMINARY ENGINEERING	\$14,700,000	ENGINEERING	\$4,000,000	FUNDED FOR PRELIMINARY ENGINEERING	\$50,801,000			\$69,501,000	
AVERY	US 19E-NC 194	NCDOT	SR 1106 TO US 221. WIDEN TO MULTI-LANES.		Highway	STI (Prioritization)	11	High Country RPO	R-2520B	Not Funded	Т	ONLY NOT FUNDED	\$4,300,000	ONLY NOT FUNDED		ONLY NOT FUNDED	\$25,600,000	NOT FUNDED		\$29,900,000	
WATAUGA, AVERY	NC 105	NCDOT	US 221 TO SR 1107 (NC 105 BYPASS) IN BOONE. WIDE TO MULTI-LANES.	14.8	Highway	STI (Prioritization)	11	High Country RPO	R-2566												
AVERY, WATAUGA	NC 105	NCDOT	US 221 IN AVERY COUNTY TO SR 1136 (CLARKS CREEK ROAD) IN WATAUGA COUNTY.		Highway	STI (Prioritization)	11	High Country RPO	R-2566A	Not Funded	Т	NOT FUNDED	\$1,000,000	NOT FUNDED		NOT FUNDED	\$60,350,000	NOT FUNDED		\$61,350,000	
WATAUGA	NC 105	NCDOT	SR 1136 (CLARKS CREEK ROAD) TO SR 1107 (NC 105 BYPASS) IN BOONE.	5.49	Highway	STI (Prioritization)	11	High Country RPO	R-2566B	Region F	NHP, T	2022	\$13,270,000	2022	\$13,700,000	2027	\$87,600,000			\$114,570,000	IGHT-OF-WAY IN PROGRESS. BUILD NC OND FUNDING: \$189,756 FOR RIGHT-OF- VAY, PAYBACK FY 2022-2036 (FY 2022 / YR SALE);
WATAUGA	NC 105	NCDOT	CONSTRUCT NEW BRIDGE OVER WATAUGA RIVER AND LEFT-TURN LANE AT SR 1112 (BROADSTONE ROAD).	D	Highway	STI (Prioritization)	11	High Country RPO	R-2566BA	Division 11	т			2019	\$2,850,000	2022	\$23,680,000			\$26,530,000	WITHIN THE LIMITS OF R-2566 B. UNDER ONSTRUCTION. BUILD NC BOND FUNDING: 6.2M FOR CONSTRUCTION, PAYBACK FY 022-2036 (FY 2022 / YR 4 SALE)
WATAUGA	NC 105	NCDOT	SR 1658 (OLD SHULLS MILL ROAD) INTERSECTION. REALIGN SR 1658 (OLD SHULLS MILL ROAD).	0.5	Highway	STI (Prioritization)	11	High Country RPO	R-2566BB	Region F	Т					2024	\$1,600,000			\$1,600,000	INDER CONSTRUCTION.
WATAUGA	US 421/US 321	NCDOT	US 321/US 421 JUNCTION NEAR VILAS TO SR 1107 (105 BYPASS) - TERMINI OF PROPOSED DANIEL BOONE PARKWAY (R-5915). WIDEN TO MULTI-LANES.	3.55	Highway	STI (Prioritization)	11	High Country RPO	R-2615	Region F	т	2027	\$40,900,000	2027	\$1,500,000	2030	\$50,200,000			\$92,600,000	
ASHE, WATAUGA	US 221	NCDOT	US 421 IN WATAUGA COUNTY TO US 221 BUSINESS/NO 88 IN JEFFERSON. WIDEN TO FOUR LANES DIVIDED.	IC 16.1	Highway	STI (Prioritization)	11	High Country RPO	R-2915												
ASHE	US 221	NCDOT	NORTH OF SOUTH FORK NEW RIVER TO SOUTH OF NC 194	4.2	Highway	STI (Prioritization)	11	High Country RPO	R-2915C	Division 11	BGLT5					2017	\$19,700,000			\$19,700,000	
ASHE	US 221	NCDOT	US 221 BYPASS TO US 221 BUSINESS/NC 88 IN JEFFERSON	3.55	Highway	STI (Prioritization)	11	High Country RPO	R-2915E	Division 11	т					2020	\$44,684,000			\$44,684,000	INDER CONSTRUCTION. BUILD NC BOND UNDING: \$21.452 M FOR CONSTRUCTION, AYBACK FY 2021-2035 (FY 2021 / YR 2&3 ALE)
CALDWELL, BURKE	SR 1001 (MALCOLM BLVD/ CONNELLY SPRINGS ROAD)	NCDOT	US 70 TO SR 1933 (SOUTH-WEST BOULEVARD) IN LENOIR. MODERNIZE ROADWAY TO INCLUDE BICYCLE AND PEDESTRIAN ACCOMMODATIONS.	10	Highway	STI (Prioritization)	11, 13	Greater Hickory MPO	R-3430												
CALDWELL	SR 1001 (CONNELLY SPRINGS ROAD)	NCDOT	CATAWBA RIVER TO SR 1933 (SOUTH-WEST BOULEVARD)	7.04	Highway	STI (Prioritization)	11	Greater Hickory MPO	R-3430C	Division 11	BGANY	2028	\$27,500,000	2028	\$4,000,000	2031	\$47,000,000			\$78,500,000	
SURRY	US 601	NCDOT	US 52 TO SR 1365 (FORREST DRIVE). UPGRADE ROADWAY.	0.98	Highway	STI (Prioritization)	11	Northwest Piedmont RPO	R-5714	Region F	Т	2019	\$10,950,000	2024	\$1,000,000	2026	\$27,000,000			\$38,950,000	IGHT-OF-WAY IN PROGRESS

Part				BASIC PROJECT INFORMATION	N										FISC	AL YEAR PROJECT PH	ASE SCHEDULED TO	START				
March Marc	COUNTY(S)	ROUTE/CITY		DESCRIPTION			FUNDING PROGRAM	DIVISION(S	MPOs/RPOs	PROJECT ID		(SEE FUNDING SOURCES TAB FOR	PROJECTED	FUNDS NEEDED FOR	PROJECTED	FUNDS NEEDED	PROJECTED	FUNDS NEEDED FOR	SCHEDULE FOR	FUNDS FOR OTHER	TOTAL REMAINING FUNDS NEEDED	COMMENT
Column	ADKIN	SR 1605 (OLD US 421)	NCDOT	BRIDGE ROAD). CONSTRUCT NEW ROADWAY TO REALIGN SR 1605 WITH SR 1711 AND CONSTRUCT A	0.18	3 Highway	STI (Prioritization)	11	Northwest Piedmont RPO	R-5730	Division 11	Т					2022	\$3,216,000			\$3,216,000	UNDER CONSTRUCTION.
State Stat	ALDWELL		NCDOT	BOULEVARD) AND US 64/NC 90 (TAYLORSVILLE ROAD).	0.5	5 Highway	STI (Prioritization)	11	Greater Hickory MPO	R-5745	Division 11	Т					2019	\$1,695,000			\$1,695,000	COMPLETE; BUILD NC BOND FUNDING:) \$1.313M FOR CONSTRUCTION, PAYBACK FY 2019-2033 (FY 2019 / YR 1 SALE)
Windows Wind	ILKES	NC 115	NCDOT		2.98	3 Highway	STI (Prioritization)	11	High Country RPO	R-5759	Division 11	т	2022	\$12,615,000	2022	\$900,000	2025	\$27,300,000	2020	\$1,365,000	\$42,180,000	RIGHT-OF-WAY IN PROGRESS. BUILD NC BOND FUNDING: \$1.057 M FOR PRELIMINARY ENGINEERING, PAYBACK 2020-2034 (FY 2019 / YR 1 SALE); \$1,129 FOR ROW, PAYBACK FY 2020-2034 (FY 2019 / YRI SALE)
Column C	/ILKES	SR 1001 (OAKWOODS ROAD)	NCDOT	US 421 TO FOREST HILLS DRIVE. UPGRADE ROADWAY.	1.27	7 Highway	STI (Prioritization)	11	High Country RPO	R-5772	Division 11	т	2025	\$3,500,000	2025	\$1,500,000	2027	\$11,700,000			\$16,700,000	
See See See See See See See See See See	ATAUGA	SR 1522 (DEERFIELD ROAD)	NCDOT		0.87	7 Highway	STI (Prioritization)	11	High Country RPO	R-5830	Division 11	т	2024	\$5,800,000	2024	\$560,000	2027	\$6,200,000			\$12,560,000)
Column	KIN	AVENUE) US 601 (CAROLINA	NCDOT	NC 67 (MAIN STREET) INTERSECTION. UPGRADE	0.5	Highway	STI (Prioritization)	11	Northwest Piedmont RPO	R-5831	Division 11	Т			2023	\$650,000	2025	\$3,900,000			\$4,550,000	RIGHT-OF-WAY IN PROGRESS
State	E	NC 88	NCDOT	NC 88 TO NC 194. UPGRADE ROADWAY.	3.76	Highway	STI (Prioritization)	11	High Country RPO	R-5832	Division 11	BGLT5	2024	\$12,800,000	2024	\$4,600,000	2026	\$32,700,000			\$50,100,000)
Column C		US 221 BUSINESS	NCDOT	INTERSECTION. CONSTRUCT REDUCED CONFLICT	0.5	Highway	STI (Prioritization)	11	High Country RPO	R-5833	Not Funded	т	NOT FUNDED	\$1,100,000	NOT FUNDED	\$50,000	NOT FUNDED	\$2,800,000	NOT FUNDED		\$3,950,000	
1	Y	US 601	NCDOT		7.19	Highway	STI (Prioritization)	11	Northwest Piedmont RPO	R-5836	Division 11	BGLT5, T	2024	\$3,100,000	2024	\$1,700,000	2026	\$80,968,000			\$85,768,000	BUILD NC BONDS: \$16M FOR CONSTRUCTION, PAYBACK FY 2026-2040 (YR 8 / 2026 SALE)
Second S	'AUGA	US 421	NCDOT		0.5	5 Highway	STI (Prioritization)	11	High Country RPO	R-5872		BG5T50	PRELIMINARY ENGINEERING	\$5,000,000	PRELIMINARY ENGINEERING	\$200,000	PRELIMINARY ENGINEERING	\$3,100,000			\$8,300,000	
No. No. No. No. No. No. No.	ΓAUGA	US 321	NCDOT		0.5	Highway	STI (Prioritization)	11	High Country RPO	R-5874	Not Funded	BG5T50	NOT FUNDED	\$5,700,000	NOT FUNDED	\$1,000,000	NOT FUNDED	\$7,799,000	NOT FUNDED		\$14,499,000	
	an	US 601 (SOUTH STATE STREET)	NCDOT	US 421 EASTBOUND RAMPS. INSTALL ROUNDABOUT.	0.5	Highway	STI (Prioritization)	11	Northwest Piedmont RPO	R-5894	Not Funded	BGLT5	NOT FUNDED	\$750,000	NOT FUNDED	\$100,000	NOT FUNDED	\$4,500,000	NOT FUNDED		\$5,350,000	COORDINATE WITH U-5809.
Column C	′	NC 103 (EAST PINE STREET)	NCDOT		0.5	Highway	STI (Prioritization)	11	Northwest Piedmont RPO	R-5895	Not Funded	т	NOT FUNDED	\$2,700,000	NOT FUNDED	\$390,000	NOT FUNDED	\$1,600,000	NOT FUNDED		\$4,690,000	
State March Marc	IIN	US 601	NCDOT	NC 67 TO SR 1502 / SR 1503 (COUNTRY CLUB ROAD). MODERNIZE ROADWAY AND IMPROVE SR 1134	6.8	B Highway	STI (Prioritization)	11	Northwest Piedmont RPO	R-5896	Not Funded	Т	NOT FUNDED	\$2,000,000	NOT FUNDED	\$300,000	NOT FUNDED	\$2,100,000	NOT FUNDED		\$4,400,000	o l
No. No.	RY	NC 89 (WEST PINE STREET)	NCDOT		0.5	Highway	STI (Prioritization)	11	Northwest Piedmont RPO	R-5901	Region F	BGLT5	2024	\$370,000	2024	\$100,000	2025	\$7,100,000			\$7,570,000	
Second S	ı	NC 184	NCDOT	NC 105 TO SR 1342 (HICKORY NUT GAP ROAD) IN	3.76	6 Highway	STI (Prioritization)	11	High Country RPO	R-5902	Not Funded	т	NOT FUNDED	\$18,200,000	NOT FUNDED	\$7,900,000	NOT FUNDED	\$64,798,000	NOT FUNDED		\$90,898,000	
Part Part	GA	US 421	NCDOT	TENNESSEE LINE TO US 321-US 421 JUNCTION NEAR	6.8	B Highway	STI (Prioritization)	11	High Country RPO	R-5903	Not Funded	т	NOT FUNDED	\$39,700,000	NOT FUNDED	\$13,000,000	NOT FUNDED	\$72,900,000	NOT FUNDED		\$125,600,000	
No. Column Colu		NC 89 (WEST PINE STREET)	NCDOT	SR 1387 (TOAST ROAD) TO SR 1396 (PINE RIDGE ROAD). MODERNIZE ROADWAY AND IMPROVE INTERSECTION		1 Highway	STI (Prioritization)	11	Northwest Piedmont RPO	R-5905	Division 11	BGLT5	2025	\$5,899,000	2025	\$5,800,000	2027	\$38,501,000			\$50,200,000	
A	S	NC 268	NCDOT		13.52	2 Highway	STI (Prioritization)	11	High Country RPO	R-5906	Division 11	BGLT5, T	2028	\$57,186,000	2028	\$600,000	2031	\$52,299,000			\$110,085,000	BUILD NC BOND FUNDING: \$17M FOR RIGHT-OF-WAY, PAYBACK FY 2028-2042 (YR
STATE STATE Profession								11			Division 11		2026			5800000					12000000	10 / 2028 SALE)
Married Monthwell Monthw		US 21 BUSINESS (NORTH BRIDGE		NC 268 (CC CAMP ROAD) INTERSECTION. IMPROVE US				11					2022									UNDER CONSTRUCTION.
1.5 1.5				MOVEMENT. NC 194 INTERSECTION. CONSTRUCT RIGHT TURN LANE	0.5			11) UNDER CONSTRUCTION.
No. Color	N		NCDOT		RO 0.5	Highway	STI (Prioritization)	11	Northwest Piedmont RPO	R-5912	Division 11	т	2023	600000	2023	100000	2024	1500000			2200000	RIGHT-OF-WAY IN PROGRESS.
10.4 EL (MANTE ROOME NCCOT SCHELLAND AND AND AND AND AND AND AND AND AND	,					Highway Highway		11 11	HOTELINGSET ICCINIONE IN O				-								6020000 55659000	D BUILD NC BONDS: \$20.1M FOR CONSTRUCT
Part	GA		NCDOT	BOONE. CONSTRUCT FREEWAY ON NEW LOCATION			STI (Prioritization)	11	High Country RPO	R-5915	Division 11											
PARSWAY N.L.U N	UGA		NCDOT	US 321/421 WEST OF BOONE TO NC 105	2.25	Highway	STI (Prioritization)	11	High Country RPO	R-5915A	Not Funded	NHP	NOT FUNDED	\$81,700,000	NOT FUNDED	\$400,000	NOT FUNDED	\$165,600,000	NOT FUNDED		\$247,700,000	
PARKAVAY PARKAVAYAY PARKAVAYAYAYAYAYAYAYAYAYAYAYAYAYAYAYAYAYAYA	UGA	PARKWAY)	NCDOT	NC 105 TO US 221/321 SOUTH OF BOONE	3.62	2 Highway	STI (Prioritization)	11	High Country RPO	R-5915B	Division 11	NHP	2028	\$84,800,000	2028	\$600,000	2031	\$246,601,000			\$332,001,000	BUILD NC BOND FUNDING: \$6.2M FOR RIGHT-OF-WAY, PAYBACK FY 2028-2042 (FY 2028 / YR 10 SALE)
Maching Mach			NCDOT			Highway	STI (Prioritization)	11	High Country RPO	R-5915C	Not Funded	NHP	NOT FUNDED	\$133,800,000	NOT FUNDED	\$400,000	NOT FUNDED	\$384,600,000	NOT FUNDED		\$518,800,000	
NELL BURKE 05.321 NCDOT U.S. 321A NCDOT U.S. 321A NCDOT U.S. 321A NCDOT U.S. 321A NCDOT U.S. 321A NCDOT U.S. 321A NCDOT U.S. 321A NCDOT U.S. 321A NCDOT U.S. 321A NCDOT U.S. 321A NCDOT U.S. 321A NCDOT U.S. 321A NCDOT U.S. 321A NCDOT U.S. 321A NCDOT U.S. 321A U.S. 321		US 321	NCDOT		13.3	B Highway	STI (Prioritization)	11, 12, 13	Greater Hickory MPO	U-4700												INCLUDES B-4450.
SET SET	VELL, BURKE				3.35	5 Highway	, , , , , , , ,	11, 12, 13			Mobility											RIGHT-OF-WAY IN PROGRESS. GARVEE) BOND FUNDING: \$45M FOR RIGHT-OF- WAY, PAYBACK FY 2021-2035
SOURCE US 321 NCDOT SR 1360 (MOUNT HERMAN ROAD). UPGRADE NTERSECTION TO REDUCE CONFLICT INTERSECTION TO REDUCE CONFL				SR 1108 (MISSION ROAD) TO SR 1933 (SOUTHWEST	0				,												\$96,500,000 \$19,000,000	
WELL US 321 NCDOT INTERSECTION TO REDUCED CONFLICT INTERSECTION - 0.5 Highway STI (Prioritization) 11 Greater Hickory MPO U-4700CB Mobility NHP 2020 \$400,000 2020 \$100,000 2024 \$9,200,000 \$500,000 2020 \$100,000 2024 \$9,200,000 \$500,000 2020 \$100,000 2020				SR 1160 (MOUNT HERMAN ROAD). UPGRADE INTERSECTION TO REDUCED CONFLICT INTERSECTION -	0.5											ψ2,000,000						DESIGN BY DIVISION. UNDER CONSTRUCTION.
SR 1108 (MISSION ROAD), UPGRADO - INTERSECTION TO REDUCED CONFLICT INTERSECTION TO REDUCED CONFLICT INTERSECTION TO REDUCED CONFLICT INTERSECTION TO REDUCED CONFLICT INTERSECTION TO REDUCED CONFLICT INTERSECTION SAID RESPONSIBLE OF ROAD PROPERTY OF REDUCED CONFLICT INTERSECTION SAID RESPONSIBLE OF ROAD PROPERTY OF REDUCED CONFLICT INTERSECTION SAID RESPONSIBLE OF ROAD PROPERTY OF REDUCED CONFLICT INTERSECTION SAID RESPONSIBLE OF RESPON	OWELL	US 321	NCDOT	SR 1809/1952 (PINE MOUNTAIN ROAD). UPGRADE INTERSECTION TO REDUCED CONFLICT INTERSECTION -	- 0.5	5 Highway	STI (Prioritization)	11	Greater Hickory MPO	U-4700CB		NHP	2020	\$400,000	2020	\$100,000	2024	\$9,200,000				RIGHT-OF-WAY IN PROGRESS.
NC 16 TO US 421 BUSINESS. CONVERT EXISTING RCS US 421 NCDOT ROADWAYTOR EDUCED CONFLICT INTERSECTIONS AND ADD SERVICE COADS. KIN US 601 (STATE STREET) NCDOT US 421 TO SR 1146 (LEE AVENUE). CONSTRUCT MEDIAN. 0.68 Highway STI (Prioritization) 11 Northwest Piedmont RPO U-5809 Division 11 T 2023 SS,100,000 2023 \$1,217,000 2023 \$64,501,000 \$77. ADD SERVICE COADS. KIN US 601 (STATE STREET) NCDOT US 421 TO SR 1146 (LEE AVENUE). CONSTRUCT MEDIAN. 0.68 Highway STI (Prioritization) 11 Northwest Piedmont RPO U-5809 Division 11 T 2023 SS,100,000 2024 18900000 11 ADD SERVICE COADS. KIN US 601 (STATE STREET) NCDOT US 421 TO SR 1146 (LEE AVENUE). CONSTRUCT MEDIAN. 0.68 Highway STI (Prioritization) 11 Northwest Piedmont RPO U-5809 Division 11 T 2023 SS,100,000 2023 SS,10	OWELL	US 321	NCDOT	SR 1108 (MISSION ROAD). UPGRADE INTERSECTION TO REDUCED CONFLICT INTERSECTION - WITHIN THE	0.5	5 Highway	STI (Prioritization)	11	Greater Hickory MPO	U-4700CC		NHP	2020	\$450,000	2020	\$100,000	2024	\$5,899,000			\$6,449,000	RIGHT-OF-WAY IN PROGRESS.
ALIGA SR 1514 (BAMBOO ROAD); SR NCDOT US 421/US 221 TO SR 1522 (DEERFIELD ROAD). 1.88 Highway STI (Prioritization) 11 High Country RPO U-5809 Division 11 T 2022 \$13,00,000 2024 \$15,00,000 2025 \$28,400,000 524	ES	US 421	NCDOT	NC 16 TO US 421 BUSINESS. CONVERT EXISTING ROADWAY TO REDUCED CONFLICT INTERSECTIONS AND	2.64	1 Highway	STI (Prioritization)	11	High Country RPO	U-5312	Region F	NHP	2023	\$5,100,000	2023	\$1,217,000	2023	\$64,501,000			\$70,818,000	UNDER CONSTRUCTION.
	KIN		NCDOT		N. 0.68	B Highway	STI (Prioritization)	11	Northwest Piedmont RPO	U-5809	Division 11	Т			2023	800000	2024	18900000			19700000	D RIGHT-OF-WAY IN PROGRESS. COORDINATE RIGHT-OF-WAY IN PROGRESS. BUILD NC BOND FUNDING: \$3.5M FOR RIGHT-OF-
	ATAUGA		NCDOT		1.88	B Highway	STI (Prioritization)	11	High Country RPO	U-5810	Division 11	Т	2022	\$13,400,000	2022	\$1,500,000	2025	\$28,400,000			\$43,300,000	WAY PAYRACK FY 2022-2036 (FY 2022 / YR
WELL US 64/NC 18 NCDOT SR 1142 (CALLICO ROAD) INTERSECTION. CONSTRUCT 0.5 Highway STI (Prioritization) 11 Greater Hickory MPO U-6033 Division 11 T 2019 \$400,000 2019 \$450,000 2023 \$4,111,000 \$4,111,	WELL	US 64/ NC 18	NCDOT		0.5	Highway	STI (Prioritization)	11	Greater Hickory MPO	U-6033	Division 11	Т	2019	\$400,000	2019	\$450,000	2023	\$4,111,000			\$4,961,000	UNDER CONSTRUCTION.
SR 1100 (PINEWOOD ROAD) TO SR 1106 (DILKE STREET)	.DWELL	US 321 ALT	NCDOT	SR 1109 (PINEWOOD ROAD) TO SR 1106 (DUKE STREET).	1.33	B Highway	STI (Prioritization)	11	Greater Hickory MPO	U-6034	Division 11	BGANY	2024	\$9,000,000	2024	\$2,200,000	2026	\$14,400,000			\$25,600,000	
SR 1002 (DUDLEY SHOALS ROAD) AND SR 1751 (GRACE	LDWELL	SR 1002 (DUDLEY SHOALS ROAD)	NCDOT	SR 1002 (DUDLEY SHOALS ROAD) AND SR 1751 (GRACE CHAPEL ROAD/CAMPGROUND ROAD)/SR 1752 (PEACH		Highway	STI (Prioritization)	11	Greater Hickory MPO	U-6035	Division 11	т	2019	\$200,000	2019	\$305,000	2024	\$1,700,000			\$2,205,000	RIGHT-OF-WAY IN PROGRESS

			BASIC PROJECT INFORMATION	ı										FISC	AL YEAR PROJECT PHAS	E SCHEDULED TO	START				
COUNTY(S)	ROUTE/CITY	RESPONSIBLE AGENCY	DESCRIPTION	LENGTH (MILES)	MODE	FUNDING PROGRAM	DIVISION(S)	MPOs/RPOs	PROJECT ID	STI CATEGORY FUNDED	FUNDING SOURCE (SEE FUNDING SOURCES TAB FOR MORE INFO)	RIGHT-OF-WAY PROJECTED SCHEDULE	TOTAL REMAINING FUNDS NEEDED FOR RIGHT-OF-WAY	UTILITIES PROJECTED SCHEDULE	TOTAL REMAINING FUNDS NEEDED FOR UTILITIES	CONSTRUCTION PROJECTED SCHEDULE	TOTAL REMAINING FUNDS NEEDED FOR CONSTRUCTION	PROJECTED SCHEDULE FOR OTHER ACTIVITIES	TOTAL REMAINING FUNDS FOR OTHER ACTIVITIES	TOTAL REMAINING FUNDS NEEDED	COMMENT
CALDWELL	SR 1109 (PINEWOOD ROAD)	NCDOT	US 321 TO SR 1931 (BERT HUFFMAN ROAD). UPGRADE ROADWAY.	0.6	Highway	STI (Prioritization)	11	Greater Hickory MPO	U-6036	Division 11	т	2019	\$1,500,000	2019	\$400,000	2024	\$10,699,000			\$12,599,000 R	IGHT-OF-WAY IN PROGRESS
CALDWELL	SR 1130 (CAJAH MOUNTAIN ROAD)	NCDOT	SR 1001 (CONNELLY SPRINGS ROAD) TO US 321A. MODERNIZE ROADWAY.	3.39	Highway	STI (Prioritization)	11	Greater Hickory MPO	U-6157	Division 11	BGANY	2024	\$9,200,000	2024	\$10,200,000	2026	\$23,901,000			\$43,301,000 R	IGHT-OF-WAY IN PROGRESS.
CALDWELL	US 321	NCDOT	SR 1002 (DUDLEY SHOALS ROAD) GRADE SEPARATION. CONSTRUCT RAMP ONTO US 321 SOUTHBOUND.	1	Highway	STI (Prioritization)	11	Greater Hickory MPO	U-6161	Division 11	NHP	2025	\$800,000	2025	\$200,000	2027	\$4,000,000			\$5,000,000 C	OORDINATE WITH U-4700A
WILKES	NC 268	NCDOT	NC 18 TO SR 1966 (AIRPORT ROAD). CONSTRUCT SIDEWALK FROM NC 18 TO SHAVER STREET. WIDEN TO FIVE-LANES FROM SHAVER STREET TO FAIRPLAINS ROAD. WIDEN TO FOUR-LANES DIVIDED FROM FAIRPLAINS ROAD TO SR 1966 (AIRPORT ROAD).	3.27	Highway	Transition	11	High Country RPO	R-2603	Pre-STI (Transition)										U	INDER CONSTRUCTION
ASHE, WATAUGA	US 221	NCDOT	US 421 IN WATAUGA COUNTY TO SR 1003 (IDLEWILD ROAD) IN ASHE COUNTY	3.6	Highway	Transition	11	High Country RPO	R-2915A	Pre-STI (Transition)										С	OMPLETE
ASHE	US 221	NCDOT	SR 1003 (IDLEWILD ROAD) TO NORTH OF SOUTH FORK NEW RIVER	1	Highway	Transition	11	High Country RPO	R-2915B	Pre-STI (Transition)										С	OMPLETE
ASHE	US 221	NCDOT	SOUTH OF NC 194 TO US 221 BYPASS	3.8	Highway	Transition	11	High Country RPO	R-2915D	Pre-STI (Transition)										С	OMPLETE
WILKES	NC 268	NCDOT	NC 268 EAST OF NORTH WILKESBORO. WIDEN MULTIPLE SECTIONS, IMPROVE SHOULDERS, AND INSTALL GUARDRAIL, RUMBLE STRIPS, AND PAVEMENT MARKINGS.		Highway	Transition	11	High Country RPO	W-5503	Region F										P.	ART COMPLETE
ALEXANDER, BURKE, CALDWELL, CATAWBA	WESTERN PIEDMONT REGIONAL TRANSPORTATION	WESTERN PIEDMONT REGIONAL TRANSPORTATION	REPLACEMENT BUS		Public Transportation (Transit)	Capital (Non-STI)	11, 12, 13	Greater Hickory MPO	TA-4927	Public Transit	5307, L, S							2020	\$360,000	\$360,000 F	UNDS AUTHORIZED IN PROGRESS
ALEXANDER, BURKE, CALDWELL, CATAWBA	WESTERN PIEDMONT REGIONAL TRANSPORTATION	WESTERN PIEDMONT REGIONAL	EXPANSION BUS		Public Transportation (Transit)	Capital (Non-STI)	11, 12, 13	Greater Hickory MPO	TA-4928	Public Transit	5307, L, S							2024	\$840,000	\$840,000	
ALEXANDER, BURKE, CALDWELL, CATAWBA	WESTERN PIEDMONT REGIONAL TRANSIT AUTHORITY	TRANSPORTATION WESTERN PIEDMONT REGIONAL TRANSIT AUTHORITY	REPLACEMENT VAN		Public Transportation (Transit)	Capital (Non-STI)	11, 12, 13	Greater Hickory MPO	TA-4929	Public Transit	5307, L, S							2020	\$1,893,000	\$1,893,000 A	MODIFY FUNDING IN FY 20, FY 21, FY 22, ND FY 23
ALEXANDER, BURKE, CALDWELL, CATAWBA	REGIONAL TRANSPORTATION WESTERN PIEDMONT	REGIONAL TRANSPORTATION WESTERN PIEDMONT	REPLACEMENT VAN		Public Transportation (Transit)	Capital (Non-STI)	11, 12, 13	Greater Hickory MPO	TA-6501	Public Transit	5311, L, S							2020	\$184,000	\$184,000 F	UNDS AUTHORIZED IN PROGRESS
ALEXANDER, BURKE, CALDWELL, CATAWBA	OF CLEVELAND COUNTY TRANSPORTATION ADMIN.	OF CLEVELAND COUNTY TRANSPORTATION ADMIN.	REPLACEMENT - LIGHT TRANSIT VEHICLE		Public Transportation (Transit)	Capital (Non-STI)	11, 12, 13	Greater Hickory MPO	TA-6507	Public Transit	5311, L, S							2020	\$920,000	\$920,000 F	UNDS AUTHORIZED IN PROGRESS
ASHE ALEXANDER, BURKE,	ASHE COUNTY TRANSPORTATION	ASHE COUNTY TRANSPORTATION	PURCHASE EXPANSION VEHICLE TO PROVIDE TRANSPORTATION SERVICES TO PERSONS OVER 65 YEARS OF AGE AND PERSONS WITH A DISABILITY.		Public Transportation (Transit)	Capital (Non-STI)	11	High Country RPO	TA-6674	Division 11	5311, L, T										
CALDWELL, CATAWBA	TRANSIT AUTHORITY		VEHICLES, BUS STOPS		Public Transportation (Transit)	Capital (Non-STI)	11, 12, 13	Greater Hickory MPO	TC-0028	Public Transit	5309, L							2024	\$240,000	\$240,000	
ALEXANDER, BURKE, CALDWELL, CATAWBA	WESTERN PIEDMONT REGIONAL TRANSPORTATION	WESTERN PIEDMONT REGIONAL TRANSPORTATION	PLANNING ASSISTANCE		Public Transportation (Transit)	Capital (Non-STI)	11, 12, 13	Greater Hickory MPO	TP-4733A	Public Transit	5307							2020	\$210,000	\$210,000 F	UNDS AUTHORIZED IN PROGRESS
ALEXANDER, BURKE, CALDWELL, CATAWBA	WESTERN PIEDMONT REGIONAL TRANSIT AUTHORITY	WESTERN PIEDMONT REGIONAL TRANSIT AUTHORITY	PLANNING ASSISTANCE		Public Transportation (Transit)	Capital (Non-STI)	11, 12, 13	Greater Hickory MPO	TP-4733B	Public Transit	5307, L, S							2020	\$327,000	\$327,000 A	MODIFY FUNDING IN FY 20, FY 21, FY 22, ND FY 23 MODIFY FUNDING IN FY 20, FY 21, FY 22, ND FY 23
ALEXANDER, BURKE, CALDWELL, CATAWBA	WESTERN PIEDMONT COUNCIL OF GOVERNMENTS	OF GOVERNMENTS	IL PLANNING ASSISTANCE - 5303		Public Transportation (Transit)	Capital (Non-STI)	11, 12, 13	Greater Hickory MPO	TP-5106	Public Transit	5303, L, S							2023	\$214,000	\$214,000 2	MODIFY FUNDING IN FY 21, FY 22, AND FY 3, CONSISTENT WITH FTA ALLOCATION OR MPO REGION AND ADOPTED UPWP
ALEXANDER, BURKE, CALDWELL, CATAWBA	WESTERN PIEDMONT REGIONAL TRANSPORTATION	WESTERN PIEDMONT REGIONAL TRANSPORTATION	SAFETY & SECURITY		Public Transportation (Transit)	Capital (Non-STI)	11, 12, 13	Greater Hickory MPO	TS-5128	Public Transit	5307, L							2020	\$24,000	\$24,000 F	UNDS AUTHORIZED IN PROGRESS
ALEXANDER, BURKE, CALDWELL, CATAWBA	WESTERN PIEDMONT REGIONAL TRANSPORTATION	WESTERN PIEDMONT REGIONAL TRANSPORTATION	OPERATING ASSISTANCE		Public Transportation (Transit)	Miscellaneous/Other	11, 12, 13	Greater Hickory MPO	TO-4733	Public Transit	5307, L, SMAP							2020	\$4,954,000	\$4,954,000 F	UNDS AUTHORIZED IN PROGRESS
WATAUGA	APPALCART	APPALCART	OPERATING ASSISTANCE		Public Transportation (Transit)	Miscellaneous/Other	11	High Country RPO	TO-6101	Public Transit	5311, L							2020	\$9,544,000	\$9,544,000 F	UNDS AUTHORIZED IN PROGRESS
WATAUGA	APPALCART	APPALCART	OPERATING ASSISTANCE		Public Transportation (Transit)	Miscellaneous/Other	11	High Country RPO	TO-6104	Public Transit	SMAP							2020	\$2,632,000	\$2,632,000 F	UNDS AUTHORIZED IN PROGRESS
ALEXANDER, BURKE, CALDWELL, CATAWBA	WESTERN PIEDMONT REGIONAL TRANSPORTATION	WESTERN PIEDMONT REGIONAL TRANSPORTATION	OPERATING ASSISTANCE		Public Transportation (Transit)	Miscellaneous/Other	11, 12, 13	Greater Hickory MPO	TO-6109	Public Transit	5311, L							2020	\$784,000	\$784,000 F	UNDS AUTHORIZED IN PROGRESS
ALEXANDER, BURKE, CALDWELL, CATAWBA	REGIONAL TRANSPORTATION WESTERN PIEDMONT	REGIONAL TRANSPORTATION WESTERN PIEDMONT	PREVENTIVE MAINTENANCE		Public Transportation (Transit)	Operations and Maintenance	11, 12, 13	Greater Hickory MPO	TG-4774A	Public Transit	5307, L							2023	\$740,000	\$740,000 F	UNDS AUTHORIZED IN PROGRESS
ALEXANDER, BURKE, CALDWELL, CATAWBA	REGIONAL TRANSPORTATION WESTERN PIEDMONT	REGIONAL TRANSPORTATION WESTERN PIEDMONT	OPERATING ASSISTANCE - ADA PARATRANSIT SERVICE		Public Transportation (Transit)	Operations and Maintenance	11, 12, 13	Greater Hickory MPO	TG-4774B	Public Transit	5307, L							2024	\$936,000	\$936,000 F	UNDS AUTHORIZED IN PROGRESS
CALDWELL, CATAWBA, LINCOLN, MECKLENBURG, WATAUGA	COACH AMERICA	COACH AMERICA	INTERCITY BUS - BOONE TO CHARLOTTE		Public Transportation (Transit)	Operations and Maintenance	10, 11, 12		TI-6101	Public Transit	5311, L, S							2020	\$2,384,000	\$2,384,000 F	UNDS AUTHORIZED IN PROGRESS
FORSYTH, GUILFORD, WATAUGA, WILKES, YADKIN	COACH AMERICA		INTERCITY BUS - GREENSBORO TO BOONE		Public Transportation (Transit)	Operations and Maintenance	7, 9, 11		TI-6103	Public Transit	5311, L, S							2020	\$3,520,000	\$3,520,000 F	UNDS AUTHORIZED IN PROGRESS
ALEXANDER, BURKE, CALDWELL, CATAWBA	WESTERN PIEDMONT REGIONAL TRANSPORTATION	WESTERN PIEDMONT REGIONAL TRANSPORTATION	ADMINISTRATION		Public Transportation (Transit)	Operations and Maintenance	11, 12, 13	Greater Hickory MPO	TK-5181	Public Transit	5311, L, S							2020	\$1,420,000	\$1,420,000 F	UNDS AUTHORIZED IN PROGRESS
ALLEGHANY	ALLEGHANY COUNTY	ALLEGHANY COUNT	Y ADMINISTRATION		Public Transportation (Transit) Public	Operations and Maintenance	11	High Country RPO	TK-6105	Public Transit	5311, L, S							2020	\$620,000	\$620,000 F	UNDS AUTHORIZED IN PROGRESS
WATAUGA	APPALCART	APPALCART	ADMINISTRATION		Transportation (Transit)	Operations and Maintenance	11	High Country RPO	TK-6107	Public Transit	5311, L, S							2020	\$1,872,000	\$1,872,000 F	UNDS AUTHORIZED IN PROGRESS

				BASIC PROJECT INFORMAT	ION										EISC	AL YEAR PROJECT PH	ASE SCHEDULED TO	START				
COUNTY(S)	ROUTE/CITY	RESPONSIBLE AGENCY	D	DESCRIPTION	LENGTH (MILES)	MODE	FUNDING PROGRAM	DIVISION(S)	MPOs/RPOs	PROJECT ID	STI CATEGORY FUNDED	FUNDING SOURCE (SEE FUNDING SOURCES TAB FOR MORE INFO)	RIGHT-OF-WAY PROJECTED SCHEDULE	TOTAL REMAINING FUNDS NEEDED FOR RIGHT-OF-WAY	UTILITIES PROJECTED SCHEDULE	TOTAL REMAINING FUNDS NEEDED FOR UTILITIES	CONSTRUCTION PROJECTED SCHEDULE	TOTAL PEMAINING	PROJECTED SCHEDULE FOR OTHER ACTIVITIES	TOTAL REMAINING FUNDS FOR OTHER ACTIVITIES	TOTAL REMAINING FUNDS NEEDED	COMMENT
ASHE	ASHE COUNTY TRANSPORTATION	ASHE COUNTY TRANSPORTATION	ADMINISTRATION			Public Transportation (Transit)	Operations and Maintenance	11	High Country RPO	TK-6108	Public Transit	5311, L, S							2020	\$784,000	\$784,000	FUNDS AUTHORIZED IN PROGRESS
WILKES	WILKES TRANSPORTATION AUTHORITY	AUTHORITY	ADMINISTRATION			Public Transportation (Transit)	Operations and Maintenance	11	High Country RPO	TK-6172	Public Transit	5311, L, S							2020	\$912,000	\$912,000	FUNDS AUTHORIZED IN PROGRESS
DAVIE, STOKES, SURRY, YADKIN	YADKIN VALLEY ECONOMIC DEVELOPMENT DISTRICT	YADKIN VALLEY ECONOMIC DEVELOPMENT DISTRICT	ADMINISTRATION			Public Transportation (Transit)	Operations and Maintenance	9, 11	Northwest Piedmont RPO	TK-6174	Public Transit	5311, L, S							2020	\$1,704,000	\$1,704,000	FUNDS AUTHORIZED IN PROGRESS
ALEXANDER, BURKE, CALDWELL, CATAWBA	WESTERN PIEDMONT REGIONAL TRANSPORTATION	WESTERN PIEDMONT REGIONAL TRANSPORTATION	OPERATING ASSISTANC	CE - NON-URBAN		Public Transportation (Transit)	Operations and Maintenance	11, 12, 13	Greater Hickory MPO	TM-6108	Public Transit	5316, L							2020	\$736,000	\$736,000	FUNDS AUTHORIZED IN PROGRESS
ALEXANDER, BURKE, CALDWELL, CATAWBA	WESTERN PIEDMONT REGIONAL TRANSPORTATION	WESTERN PIEDMONT REGIONAL TRANSPORTATION	OPERATING ASSISTANCE	CE - SMALL-URBAN		Public Transportation (Transit)	Operations and Maintenance	11, 12, 13	Greater Hickory MPO	TN-6109	Public Transit	5317, L							2020	\$120,000	\$120,000	FUNDS AUTHORIZED IN PROGRESS
ALEXANDER, BURKE, CALDWELL, CATAWBA	WESTERN PIEDMONT REGIONAL TRANSPORTATION	WESTERN PIEDMONT REGIONAL TRANSPORTATION	PREVENTIVE MAINTEN	NANCE - PARATRANSIT		Public Transportation (Transit)	Operations and Maintenance	11, 12, 13	Greater Hickory MPO	TQ-6503	Public Transit	5310, L, S							2020	\$38,000	\$38,000	FUNDS AUTHORIZED IN PROGRESS
ALEXANDER, BURKE, CALDWELL, CATAWBA	WESTERN PIEDMONT REGIONAL TRANSIT AUTHORITY	WESTERN PIEDMONT REGIONAL TRANSIT AUTHORITY		CE - ELDERLY AND DISABLED		Public Transportation (Transit)	Operations and Maintenance	11, 12, 13	Greater Hickory MPO	TQ-6507	Public Transit	5310, L							2023	\$948,000	\$948,000	MODIFY FUNDING IN FY 20, FY 21, FY 22, FY 23
ALEXANDER, BURKE, CALDWELL, CATAWBA	REGIONAL TRANSPORTATION WESTERN PIEDMONT	REGIONAL TRANSPORTATION WESTERN PIEDMONT		JS STOP SHELTERS, BENCHES, ARE PARTS, ENGINES, FAREBO C	х,	Public Transportation (Transit)	Routine Capital and Preventive Maintenance	11, 12, 13	Greater Hickory MPO	TG-4774	Public Transit	5307, L							2023	\$530,000	\$530,000	FUNDS AUTHORIZED IN PROGRESS
ALEXANDER, BURKE, CALDWELL, CATAWBA	REGIONAL TRANSPORTATION WESTERN PIEDMONT	REGIONAL TRANSPORTATION WESTERN PIEDMONT	ROUTINE CAPITAL - SEF	RVICE VEHICLE		Public Transportation (Transit)	Routine Capital and Preventive Maintenance	11, 12, 13	Greater Hickory MPO	TG-6142A	Public Transit	5311, L							2021	\$39,000	\$39,000	FUNDS AUTHORIZED IN PROGRESS
ALEXANDER, BURKE, CALDWELL, CATAWBA	WESTERN PIEDMONT REGIONAL TRANSPORTATION	WESTERN PIEDMONT REGIONAL TRANSPORTATION		JS STOP SHELTERS, BENCHES, ARE PARTS, ENGINES, FAREBO C	х,	Public Transportation (Transit)	Routine Capital and Preventive Maintenance	11, 12, 13	Greater Hickory MPO	TG-6159	Public Transit	5311, L, S							2020	\$80,000	\$80,000	FUNDS AUTHORIZED IN PROGRESS
FORSYTH, SURRY	PIEDMONT AUTHORITY FOR REGIONAL TRANSPORTATION (PA	PIEDMONT AUTHORITY FOR REGIONAL TRANSPORTATION (PA	PURCHASE EXPANSION SERVICE ON PART SURF	N FLEET VEHICLE TO EXPAND RY EXPRESS #1		Public Transportation (Transit)	STI (Prioritization)	9, 11	Northwest Piedmont RPO, Winston-Salem Urban Area MPO	TA-6681	Region D, F	FEDT, L, T							2020	\$466,000	\$466,000	
CALDWELL, SURRY, WATAUGA, WILKES, ALLEGHANY, ASHE, AVERY, YADKIN	VARIOUS	NCDOT	TRAFFIC SEPARATION S CLOSURES IN DIVISION	STUDY IMPLEMENTATION AND)	Rail	Rail-Highway Grade Crossing Closure	11	High Country RPO, Northwest Piedmont RPO, Greater Hickory MPO	RC-2011	Division 11											PROGRAMMED FOR PRELIMINARY ENGINEERING ONLY. INDIVIDUAL PROJECTS AND FUNDING TO BE REQUESTED IN THE FUTURE AS NEEDED.
CALDWELL, SURRY, WATAUGA, WILKES, ALLEGHANY, ASHE, AVERY, YADKIN	VARIOUS	NCDOT	HIGHWAY-RAIL GRADE			Rail	Rail-Highway Grade Crossing Improvement	11	High Country RPO, Northwest Piedmont RPO, Greater Hickory MPO	RX-2011	Division 11											
CALDWELL	SR 1159 (PLEASANT HILL ROAD)	NCDOT	CWCY CROSSING 72980 SAFETY IMPROVEMENT	01L IN HUDSON. CONSTRUCT		Rail	Rail-Highway Grade Crossing Improvement	11	Greater Hickory MPO	RX-2011A	Division 11	RR					2023	\$800,000			\$800,000	
CALDWELL, SURRY, WATAUGA, WILKES, ALLEGHANY, ASHE, AVERY, YADKIN	VARIOUS	NCDOT	HIGHWAY-RAIL GRADE IMPROVEMENTS IN DIV	E CROSSING SAFETY		Rail	Rail-Highway Grade Crossing Improvement	11	High Country RPO, Northwest Piedmont RPO, Greater Hickory MPO	RX-2411												PROGRAMMED FOR PRELIMINARY ENGINEERING ONLY. INDIVIDUAL PROJECTS AND FUNDING TO BE REQUESTED IN THE FUTURE AS NEEDED.
SURRY	US 52 BYPASS (ANDY GRIFFITH PARKWAY)	NCDOT	YVRR CROSSING 72199 HIGHWAY-RAIL GRADE	96Y IN MOUNT AIRY. IMPROVE E CROSSING SAFETY.	0.5	Rail	Rail-Highway Grade Crossing Improvement	11	Northwest Piedmont RPO	RX-2411A	Division 11	RR					2026	\$400,000			\$400,000	





Division 12

Alexander Catawba Cleveland Gaston Iredell Lincoln



			BASIC PROJECT INFORMATION				_						FISC	CAL YEAR PROJECT PH	ASE SCHEDULED TO S	TART				
COUNTY(S)	ROUTE/CITY	RESPONSIBLE AGENCY	DESCRIPTION	LENGTH MODE (MILES)	FUNDING PROGRAM	DIVISION(S)	MPOs/RPOs	PROJECT ID	STI CATEGORY FUNDED	FUNDING SOURCE (SEE FUNDING SOURCES TAB FOR MORE INFO)	RIGHT-OF-WAY PROJECTED SCHEDULE	TOTAL REMAINING FUNDS NEEDED FOR RIGHT-OF-WAY	UTILITIES PROJECTED SCHEDULE	TOTAL REMAINING FUNDS NEEDED FOR UTILITIES	CONSTRUCTION PROJECTED SCHEDULE	TOTAL REMAINING FUNDS NEEDED FOR CONSTRUCTION	PROJECTED SCHEDULE FOR OTHER ACTIVITIES	TOTAL REMAINING FUNDS FOR OTHER ACTIVITIES	TOTAL REMAINING FUNDS NEEDED	COMMENT
CATAWBA	HICKORY REGIONAL AIRPORT (HKY)	HICKORY REGIONAL AIRPORT (HKY)	600 FEET EXTENSION OF RUNWAY 6 - PHASE I AND II.	Aviation	STI (Prioritization)	12	Greater Hickory MPO	AV-5741	Division 12	О, Т					2025	\$3,844,000			\$3,844,000	
CATAWBA	HICKORY REGIONAL AIRPORT (HKY)	HICKORY REGIONAL AIRPORT (HKY)	LAND ACQUISITION AND OBSTRUCTION REMOVAL.	Aviation	STI (Prioritization)	12	Greater Hickory MPO	AV-5752	Division 12	Т	FUNDED FOR PRELIMINARY ENGINEERING ONLY	\$600,000							\$600,000	
LINCOLN	LINCOLNTON-LINCOLN COUNTY AIRPORT (IPJ)	LINCOLNTON- LINCOLN COUNTY AIRPORT (IPJ)	OBSTRUCTION REMOVAL IN RUNWAY 5 APPROACH.	Aviation	STI (Prioritization)	12	Gaston-Cleveland-Lincoln MPO	AV-5753	Division 12	T	2025	\$295,000							\$295,000	
LINCOLN	LINCOLNTON-LINCOLN COUNTY AIRPORT (IPJ)	LINCOLNTON- LINCOLN COUNTY AIRPORT (IPJ)	LAND ACQUISITION FOR RUNWAY 5 APPROACH.	Aviation	STI (Prioritization)	12	Gaston-Cleveland-Lincoln MPO	AV-5755	Division 12	T	2024	\$176,000							\$176,000	
IREDELL	STATESVILLE REGIONAL AIRPORT (SVH)	STATESVILLE REGIONAL AIRPORT (SVH)	RELOCATE EAST AVIATION DRIVE TO ALLOW FOR FUTURE RUNWAY EXTENSION.	Aviation	STI (Prioritization)	12	Charlotte Regional TPO	AV-5896	Division 12	T	2026	\$5,610,000			2027	\$3,725,000			\$9,335,000	
IREDELL	NC 152 (NORTH MAIN STREET)	MOORESVILLE	PINE STREET TO NORTH MAIN PARK. CONSTRUCT PEDESTRIAN IMPROVEMENTS.	1.68 Bike & Ped	Locally Selected	12	Charlotte Regional TPO	BL-0009	Division 12	BGDA, L	2025	\$617,000			2027	\$729,000	2024	\$138,000	\$1,484,000	
IREDELL	MOORE AVENUE	MOORESVILLE	SOUTH CHURCH STREET TO NORTH ACADEMY STREET. CONSTRUCT PEDESTRIAN IMPROVEMENTS.	0.22 Bike & Ped	Locally Selected	12	Charlotte Regional TPO	BL-0013	Division 12	L, TAANY					2025	\$1,990,000	2024	\$10,000	\$2,000,000	\$1.2M IN STBG-DA FUNDS SWAPPED FOR \$1.2M IN TAP-ANYAREA FUNDS ON 5-17-23
GASTON	(TRYON COURTHOUSE ROAD) NC 274	GASTON COUNTY	PINE SPRINGS DRIVE TO TRYON ELEMENTARY SCHOOL. CONSTRUCT SIDEWALK ON WEST SIDE OF ROADWAY FROM PINE SPRINGS TO COURT TERRACE. INSTALL MID- BLOCK CROSSWALK AND CONSTRUCT SIDEWALK ON EAST SIDE OF ROADWAY TO TRYON ELEMENTARY SCHOOL.	0.31 Bike & Ped	Locally Selected	12	Gaston-Cleveland-Lincoln MPO	BL-0033	Exempt	CMAQ, L	2024	\$50,000			2025	\$1,449,000	2023	\$188,000	\$1,687,000	
IREDELL	MOORESVILLE	MOORESVILLE	SOUTH ELEMENTARY SCHOOL TO MOORESVILLE MIDDLE SCHOOL. CONSTRUCT GREENWAY CONNECTORS.	Bike & Ped	Locally Selected	12	Charlotte Regional TPO	BL-0055	Division 12	L, TAANY					2026	\$2,081,000	2025	\$363,000	\$2,444,000	\$1.833M IN STBG-DA FUNDS SWAPPED FOR \$1.833M IN TAP-ANYAREA FUNDS ON 5-17- 23
IREDELL	SR 2162 (WHITE OAK ROAD) MAPLE AVENUE MCNEELY AVEN	MOORESVILLE	CONSTRUCT SIDEWALKS AT VARIOUS LOCATIONS IN MOORESVILLE.	0.69 Bike & Ped	Locally Selected	12	Charlotte Regional TPO	BL-0056	Division 12	BGDA, L	2027	\$104,000			2029	\$1,972,000	2024	\$563,000	\$2,639,000	
CATAWBA	SPRINGS ROAD NE	HICKORY	SANDY RIDGE ROAD TO MCDONALD PARKWAY. CONSTRUCT SIDEWALK.	1.26 Bike & Ped	Locally Selected	12	Greater Hickory MPO	BL-0066	Division 12	BGDA, L, TADA	2024	\$313,000			2025	\$2,250,000	2023	\$437,000	\$3,000,000	
CATAWBA	AVIATION WALK CONNECTOR	HICKORY	CLEMENT BOULEVARD TO 17TH STREET NW. EXTEND MULTI-USE PATH.	0.26 Bike & Ped	Locally Selected	12	Greater Hickory MPO	BL-0067	Division 12	BGDA, L	2024	\$50,000			2025	\$2,650,000	2023	\$300,000	\$3,000,000	
CATAWBA	ISLAND FORD ROAD	MAIDEN	DON'S GRILL TO LIVING WORD CHURCH. CONSTRUCT SIDEWALKS.	0.56 Bike & Ped	Locally Selected	12	Greater Hickory MPO	BL-0068	Division 12	BGDA, L	2025	\$500,000			2027	\$850,000	2024	\$405,000	\$1,755,000	
IREDELL	NC 115	MOORESVILLE	FAIRVIEW ROAD TO WATERLYNN ROAD. CONSTRUCT SHARED USE PATH.	0.55 Bike & Ped	Locally Selected	12	Charlotte Regional TPO	BL-0082	Division 12	L, TADA	2027	\$700,000			2029	\$3,829,000	2025	\$344,000	\$4,873,000	
GASTON	DALLAS PARK GREENWAY (LEISURE LANE)		NC 275 TO TRAILHEAD FOR C-5606E NEAR SPORTSMAN DRIVE. CONSTRUCT GREEWAY.	Bike & Ped	Locally Selected	12	Gaston-Cleveland-Lincoln MPO	BL-0105	Exempt	CMAQ, L					2025	\$424,000	2024	\$155,000	\$579,000	
CATAWBA	CLEMENT BOULEVARD; 21ST STREET NW		21ST STREET NW TO 19TH STREET NW IN HICKORY. CLEMENT BOULEVARD TO 9TH AVENUE DRIVE NW IN HICKORY. CONSTRUCT MULTI-USE TRAIL.	0.31 Bike & Ped	Locally Selected	12	Greater Hickory MPO	BL-0115	Division 12	BGDA, CRPDA, L	2025	\$50,000			2025	\$2,650,000	2024	\$300,000	\$3,000,000	
IREDELL	MOORESVILLE	MOORESVILLE	KISTLER FARM-BRIARCLIFF-BELLINGHAM-WHITE OAK SIDEWALK NETWORK IN MOORESVILLE. CONSTRUCT SIDEWALKS IN VARIOUS LOCATIONS.	Bike & Ped	Locally Selected	12	Charlotte Regional TPO	C-5531	Exempt	BGDA, L					2020	\$801,000			\$801,000	COMPLETE; ADDITIONAL FUNDING FOR CONSTRUCTION TO COVER ANTICIPATED EXPENDITURES.
GASTON	NC 161	BESSEMER CITY	SOUTH 13TH STREET TO WEST BOSTON AVENUE. CONSTRUCT SIDEWALK WITH CROSSWALKS AT SOUTH 13TH STREET AND SOUTH 14TH STREET.	0.47 Bike & Ped	Locally Selected	12	Gaston-Cleveland-Lincoln MPO	C-5606B	Exempt	CMAQ, L	2023	\$5,000			2024	\$529,000	2018	\$126,000	\$660,000	INCORPORATES WORK FORMERLY UNDER C- 5606L. CMAQ AWARD AMOUNT IS \$527,847.
GASTON	US 321 BUSINESS, NC 275/279	DALLAS	CONSTRUCT SIDEWALKS ALONG PORTIONS OF US 321 BUSINESS AND NC 275/279 NEAR GASTON COLLEGE, INCLUDING A CROSSWALK ACROSS NC 275/279.	Bike & Ped	Locally Selected	12	Gaston-Cleveland-Lincoln MPO	C-5606D	Exempt	CMAQ, L					2023	\$393,000			\$393,000	UNDER CONSTRUCTION.
GASTON	NEW ROUTE	GASTON COUNTY	TECHNOLOGY PARK TO GASTON COLLEGE. CONSTRUCT GREENWAY.	0.63 Bike & Ped	Locally Selected	12	Gaston-Cleveland-Lincoln MPO	C-5606E	Exempt	CMAQ, L					2023	\$588,000			\$588,000	UNDER CONSTRUCTION.
LINCOLN	NC 27	LINCOLNTON	EXISTING SIDEWALKS ALONG NC 27 IN LINCOLNTON CITY LIMITS. CONSTRUCT SIDEWALKS IN GAPS.	0.09 Bike & Ped	Locally Selected	12	Gaston-Cleveland-Lincoln MPO	C-5606I	Exempt	CMAQ, L, S					2023	\$656,000			\$656,000	UNDER CONSTRUCTION.
GASTON	NEW ROUTE	GASTON COUNTY	CONSTRUCT POSTON PARK SIDEWALK CONNECTOR.	0.26 Bike & Ped	Locally Selected	12	Gaston-Cleveland-Lincoln MPO	C-5606J	Exempt	CMAQ, L					2023	\$186,000			\$186,000	
GASTON	NEW ROUTE	GASTON COUNTY	RANKIN LAKE TO TECH PARK GREENWAY. CONSTRUCT GREENWAY.	0.8 Bike & Ped	Locally Selected	12	Gaston-Cleveland-Lincoln MPO	C-5606K	Exempt	CMAQ, L	2023	\$15,000			2024	\$1,581,000	2023	\$129,000	\$1,725,000	
GASTON	NEAL HAWKINS ROAD	GASTON COUNTY	CONSTRUCT SIDEWALK ON SOUTH SIDE OF NEAL HAWKINS ROAD FROM EXISTING SIDEWALK AT MARTHA RIVERS PARK TO EXISTING SIDEWALK AT VILLAGE OF PARKSIDE, CONSTRUCT MID-BLOCK CROSSING SOUTH OF FORBES ROAD, AND CONSTRUCT SIDEWALK ON NORTH SIDE OF NEAL HAWKINS ROAD FROM THE MID-BLOCK CROSSWALK TO TO HAWK RIDGE DRIVE.	1.82 Bike & Ped	Locally Selected	12	Gaston-Cleveland-Lincoln MPO	C-5606M	Exempt	CMAQ, L	2024	\$19,000			2025	\$1,364,000	2023	\$477,000	\$1,860,000	
GASTON	GASTON COUNTY	GASTON COUNTY	HIGHLAND BRANCH GREENWAY, PHASE I. CONSTRUCT	0.62 Bike & Ped	Locally Selected	12	Gaston-Cleveland-Lincoln MPO	C-5622	Exempt	L					2022	\$53,000			\$53,000	UNDER CONSTRUCTION
CATAWBA	CONOVER	CONOVER	CONSTRUCT 1ST STREET/US 70 BIKE AND PEDESTRIAN IMPROVEMENTS.	Bike & Ped	Locally Selected	12	Greater Hickory MPO	C-5624	Division 12	BGANY, CMAQ, L	2024	\$250,000	2024	\$660,000	2025	\$3,473,000	2023	\$209,000	\$4,592,000	\$2.123M IN BGANY USED AS PART OF FUND SWAP.
GASTON	CRAMERTON- MCADENVILLE GREENWAY CONNECTOR	CRAMERTON	CONSTRUCT GREENWAY CONNECTING PAVED TRAIL AT SOUTH FORK VILLAGE IN CRAMERTON TO RIVERSIDE DRIVE IN MCADENVILLE, FOLLOWING SOUTH FORK OF CATAWBA RIVER.	0.37 Bike & Ped	Locally Selected	12	Gaston-Cleveland-Lincoln MPO	C-5704	Exempt	CMAQ, L	2024	\$51,000			2024	\$1,363,000	2022	\$317,000	\$1,731,000	
CATAWBA, BURKE,	HICKORY	HICKORY	UPGRADE CURRENT PEDESTRIAN SIGNALS AND INSTALL NEW PEDESTRIAN SIGNALS.	Bike & Ped	Locally Selected	11, 12, 13	Greater Hickory MPO	EB-5808	Division 11, 12,	L, TADA					2024	\$402,000			\$402,000	\$322K IN STBG-DA FUNDS SWITCHED WITH \$322K IN BG-ANY AS PART OF FUND SWAP 5- 19-22.
IREDELL	STATESVILLE	STATESVILLE	CONSTRUCT GREENWAY CONNECTOR UNDER US 21 (TURNERSBURG HIGHWAY).	Bike & Ped	Locally Selected	12	Charlotte Regional TPO	EB-5818	Division 12	L, TAANY					2023	\$1,670,000				UNDER CONSTRUCTION. \$1.2M IN STBG-DA FUNDS SWAPPED FOR \$1.2M IN TAP- ANYAREA FUNDS ON 5-17-23

			BASIC PROJECT INFORMATION	N						1			FIS	CAL YEAR PROJECT PH	ASE SCHEDULED TO S	TART			_	
COUNTY(S)	ROUTE/CITY	RESPONSIBLE AGENCY	DESCRIPTION	LENGTH MODE (MILES)	FUNDING PROGRAM	DIVISION(S)	MPOs/RPOs	PROJECT ID	STI CATEGORY FUNDED	FUNDING SOURCE (SEE FUNDING SOURCES TAB FOR MORE INFO)	RIGHT-OF-WAY PROJECTED SCHEDULE	TOTAL REMAINING FUNDS NEEDED FOR RIGHT-OF-WAY	UTILITIES PROJECTED SCHEDULE	TOTAL REMAINING FUNDS NEEDED FOR UTILITIES	CONSTRUCTION PROJECTED SCHEDULE	TOTAL REMAINING FUNDS NEEDED FOR CONSTRUCTION	PROJECTED SCHEDULE FOR OTHER ACTIVITIE	TOTAL REMAINING FUNDS FOR OTHER ACTIVITIES	TOTAL REMAINING FUNDS NEEDED	COMMENT
CATAWBA	CLAREMONT	CLAREMONT	CENTENNIAL BOULEVARD, NORTH OXFORD STREET TO NORTH LOOKOUT STREET. CONSTRUCT SIDEWALK.	Bike & Ped	Locally Selected	12	Greater Hickory MPO	EB-5828	Division 12	BGANY, BGDA, L	2024	\$31,000			2025	\$541,000			\$572,000	\$433K IN STBG-DA FUNDS SWITCHED WITH \$433K IN BG-ANY AS PART OF FUND SWAP 5 19-22.
IREDELL	TROUTMAN	TROUTMAN	DOWNTOWN SIDEWALK IMPROVEMENTS. RUMPLE STREET FROM US 21/NC 115 TO THOMAS STREET; WAGNER STREET FROM US 21/NC 115 TO WEST AVENUE TALLEY STREET FROM US 21/NC 115 TO WEST AVENUE.	Bike & Ped	Locally Selected	12	Charlotte Regional TPO	EB-5930	Division 12	L, TADA	2024	\$199,000			2024	\$1,623,000	2021	\$312,000	\$2,134,000	
IREDELL	TROUTMAN	TROUTMAN	RICHARDSON GREENWAY SOUTH. US 21/NC 115 (SOUTH MAIN STREET) FROM TROUTMAN ELEMENTARY SCHOOL TO JACOBS WOODS SUBDIVISION.		Locally Selected	12	Charlotte Regional TPO	EB-5932	Division 12	L, TADA	2024	\$217,000			2025	\$1,250,000	2021	\$122,000	\$1,589,000	
CATAWBA	CLAREMONT	CLAREMONT	CONSTRUCT SIDEWALK ALONG CENTENNIAL BOULEVARE FROM NORTH LOOKOUT STREET TO MAIN STREET - (PHASE II).	1.16 Bike & Ped	Locally Selected	12	Greater Hickory MPO	EB-5935	Division 12	BGANY, L					2024	\$590,000	2024	\$10,000	\$600,000	\$480K IN STBG-DA FUNDS SWITCHED WITH \$480K IN BG-ANY AS PART OF FUND SWAP 5 19-22.
CATAWBA	HICKORY	HICKORY	BOOK WALK. CONSTRUCT MULTI-USE PATH FROM CITY WALK TO RIDGEVIEW LIBRARY.	0.61 Bike & Ped	Locally Selected	12	Greater Hickory MPO	EB-5937	Division 12	BGANY, L, TADA	2021	\$225,000			2023	\$1,775,000			\$2,000,000	\$1,420,000 STBG-ANYAREA FUNDS ARE FROM A FUND SWAP IN MAY 2018. UNDER CONSTRUCTION.
CATAWBA	HICKORY	HICKORY	BOOK WALK SOUTH. CONSTRUCT MULTI-USE PATH FROM RIDGEVIEW LIBRARY TO WALMART.	0.61 Bike & Ped	Locally Selected	12	Greater Hickory MPO	EB-5938	Division 12	BGANY, L, TAANY, TADA	2021	\$105,000			2023	\$5,095,000			\$5,200,000	UNDER CONSTRUCTION.
CATAWBA	9TH STREET NW CONNECTOR	HICKORY	CITY WALK TO OLD LENOIR ROAD IN HICKORY. CONSTRUCT MULTI-USE TRAIL ALONG 9TH STREET NW.	0.27 Bike & Ped	Locally Selected	12	Greater Hickory MPO	EB-5977	Division 12	BGDA, CRPDA, L	2021	\$108,000			2023	\$1,460,000			\$1,568,000	UNDER CONSTRUCTION.
CLEVELAND	SHELBY RAIL TRAIL	SHELBY	SOUTH DEKALB STREET TO GARDNER STREET IN SHELBY. GRAHAM STREET TO WEST MARION STREET IN SHELBY. CONSTRUCT MULTI-USE PATH.	10.41 Bike & Ped	Locally Selected	12	Gaston-Cleveland-Lincoln MPO	EB-6037A	Division 12	L, TAANY					2025	\$5,190,000	2024	\$10,000	\$5,200,000	
CATAWBA	HICKORY - 9TH STREET NW & 11TH STREET NW MULTI-USE	HICKORY	CONSTRUCT MULTI-USE TRAIL FROM OLD LENOIR ROAD MULTI-USE TO HICKORY REGIONAL AIRPORT ALONG CLEMENT BOULEVARD, 13TH AVENUE DRIVE NW, AND 19TH STREET LANE NW (INCLUDES CONSTRUCTION OF BIKE/PED BRIDGE OVER US 321), AND CONSTRUCT MULT USE TRAIL FROM 9TH STREET NW ALONG MAIN AVENUE NW TO 11TH STREET NW AND ALONG 11TH STREET NW TO OLD LENOIR ROAD.	2 58 Bike & Ped	Locally Selected	12	Greater Hickory MPO	EB-6038	Exempt	DP, L	2020	\$662,000			2021	\$19,216,000	2020	\$2,052,000	\$21,930,000	UNDER CONSTRUCTION. DP REPRESENTS FEDERAL INFRA GRANT FUNDS; ADMINISTERED BY CITY OF HICKORY; DESIGN BUILD PROJECT.
MECKLENBURG, UNION, IREDELL	VARIOUS	NCDOT	CHARLOTTE REGIONAL TRANSPORTATION PLANNING ORGANIZATION (CRTPO) TRANSPORTATION ALTERNATIVES (TAP) PROGRAM.	Bike & Ped	Locally Selected	10, 12	Charlotte Regional TPO	U-5544	Division 10, 12	L, TADA					2024	\$13,487,000			\$13,487,000	
CATAWBA, BURKE, CALDWELL, ALEXANDER	VARIOUS	NCDOT	GREATER HICKORY MPO TRANSPORTATION ALTERNATIVES (TAP) PROGRAM.	Bike & Ped	Locally Selected	11, 12, 13	Greater Hickory MPO	U-5546	Division 11, 12, 13	L, TADA					2023	\$3,265,000			\$3,265,000)
ALEXANDER, CATAWBA, CLEVELAND, GASTON, IREDELL, LINCOLN	VARIOUS	NCDOT	DIVISION 12 PROGRAM TO UPGRADE INTERSECTIONS TO COMPLY WITH THE AMERICANS WITH DISABILITIES ACT (ADA) USING TRANSPORTATION ALTERNATIVES (TA) FUNDS.	Bike & Ped	Other	12	Gaston-Cleveland-Lincoln MPO, Greater Hickory MPO, Charlotte Regional TPO	BO-2412	Division 12	TA, TALT5					2024	\$5,000,000	2024	\$500,000	\$5,500,000	
ALEXANDER, CATAWBA, CLEVELAND, GASTON, IREDELL, LINCOLN	VARIOUS	NCDOT	DIVISION 12 PROGRAM TO UPGRADE INTERSECTIONS TO COMPLY WITH THE AMERICANS WITH DISABILITIES ACT (ADA) USING TRANSPORTATION ALTERNATIVES (TA) FUNDS.	Bike & Ped	Other	12	Gaston-Cleveland-Lincoln MPO, Greater Hickory MPO, Charlotte Regional TPO	R-5792	Division 12	S, TA					2020	\$3,600,000			\$3,600,000	UNDER CONSTRUCTION. "S" FUNDS ARE STATE HIGHWAY FUNDS
GASTON	US 29/74 (EAST FRANKLIN BOULEVARD)	GASTONIA	SR 2200 (COX ROAD) TO EAST OF DUHART'S CREEK. CONSTRUCT MISSING SIDEWALK ON SOUTH SIDE OF THE ROADWAY. IMPROVE PEDESTRIAN CROSSING AT THE INTERSECTION OF US29/74 AND SR 2200 (COX ROAD).	0.52 Bike & Ped	STI (Prioritization)	12	Gaston-Cleveland-Lincoln MPO	EB-5701	Division 12	L, TA50200	2023	\$220,000	2023	\$75,000	2024	\$1,533,000			\$1,828,000	
GASTON	NC 279 (SOUTH NEW HOPE ROAD)	GASTONIA	SR 2200 (ARMSTRONG PARK ROAD) TO SR 1255 (HUDSOI BOULEVARD). CONSTRUCT MISSING SIDEWALK ON SOUTH SIDE OF NC 279.	N 1.12 Bike & Ped	STI (Prioritization)	12	Gaston-Cleveland-Lincoln MPO	EB-5743	Division 12	L, TA50200					2025	\$1,285,000	2023	\$321,000	\$1,606,000	
GASTON	SR 1255 (HUDSON BLVD) SR 2466 (REDBUD DR)	GASTONIA	SR 1255 (HUDSON BOULEVARD) FROM SR 2200 (GASTON DAY SCHOOL ROAD) TO SR 2466 (REDBUD DRIVE). SR 2466 (REDBUD DRIVE) FROM SR 1255 (HUDSON BOULEVARD) TO NC 279 (SOUTH NEW HOPE ROAD). CONSTRUCT SIDEWALK ON ONE SIDE.	N 1.11 Bike & Ped	STI (Prioritization)	12	Gaston-Cleveland-Lincoln MPO	EB-5745	Division 12	L, TA50200	2024	\$135,000			2025	\$1,230,000	2023	\$308,000	\$1,673,000	
GASTON	BEATY ROAD	MOUNT HOLLY	FERSTL AVENUE TO SMITH STREET. CONSTRUCT SIDEWALK ON ONE SIDE.	0.36 Bike & Ped	STI (Prioritization)	12	Gaston-Cleveland-Lincoln MPO	EB-5748	Division 12	L, TA50200					2027	\$405,000	2022	\$101,000	\$506,000	
CATAWBA	MAIN AVENUE NW/NE	HICKORY	7TH AVENUE NE TO 9TH STREET NW. CONSTRUCT GREENWAY WITH PARK NODES AND PEDESTRIAN BRIDGI OVER NC 127.	E 1.2 Bike & Ped	STI (Prioritization)	12	Greater Hickory MPO	EB-5750	Division 12	BGANY, L, TAANY					2020	\$14,100,000			\$14,100,000	,
GASTON	SOUTH MARIETTA STREET/ HILLTOP DRIVE	GASTONIA	HUDSON BOULEVARD TO CLYDE STREET. CONSTRUCT SIDEWALK ON ONE SIDE OF ROAD.	0.48 Bike & Ped	STI (Prioritization)	12	Gaston-Cleveland-Lincoln MPO	EB-5768	Division 12	L, TA50200	2024	\$60,000			2024	\$1,260,000	2023	\$350,000	\$1,670,000)
IREDELL	MOORESVILLE	MOORESVILLE	BELLINGHAM PARK GREENWAY EXTENSION TO JOHNSON DAIRY ROAD. CONSTRUCT GREENWAY.	N Bike & Ped	STI (Prioritization)	12	Charlotte Regional TPO	EB-5787	Division 12	L, TADA					2023	\$4,444,000			\$4,444,000	UNDER CONSTRUCTION.
IREDELL	STATESVILLE	STATESVILLE	SHELTON AVENUE MULTI-USE PATH, GARNER BAGNAL BOULEVARD TO AMITY HILL ROAD. CONSTRUCT GREENWAY.	Bike & Ped	STI (Prioritization)	12	Charlotte Regional TPO	EB-5788	Division 12	BGDA, L	2023	\$251,000							\$251,000	RIGHT-OF-WAY IN PROGRESS
CATAWBA	OLD LENOIR ROAD MULTI-USE PATH	HICKORY	9TH STREET NW TO HICKORY WATER PLANT. CONSTRUC MULTI-USE PATH.	T 1.76 Bike & Ped	STI (Prioritization)	12	Greater Hickory MPO	EB-5911	Division 12	CRPDA, L, TAANY, TADA	2021	\$1,830,000			2023	\$16,025,000	2019	\$1,495,000	\$19,350,000	RIGHT-OF-WAY IN PROGRESS. \$3.6M IN STB DA FUNDS PREVIOUSLY ALLOCATED TO THIS PROJECT, TO BE REASSIGNED TO U-2307B A PART OF FUNDING SWAP.
GASTON	SR 2044 (TUCKASEEGEE ROAD) MOUNT HOLLY	MOUNT HOLLY	NC 273 TO MARINA VILLAGE DRIVE. CONSTRUCT SIDEWALK ON SOUTH SIDE. MARINA VILLAGE DRIVE NORTH TO BROOME STREET. CONSTRUCT SIDEWALK ON WEST SIDE.	0.48 Bike & Ped	STI (Prioritization)	12	Gaston-Cleveland-Lincoln MPO	EB-5912	Division 12	L, TA50200, TAANY	2025	\$727,000			2027	\$1,745,000	2023	\$436,000	\$2,908,000	

			BASIC PROJECT INFORMATION	N				_						FISC	CAL YEAR PROJECT PH	ASE SCHEDULED TO S	TART				
COUNTY(S)	ROUTE/CITY	RESPONSIBLE AGENCY	DESCRIPTION	LENGTH (MILES)	MODE	FUNDING PROGRAM	DIVISION(S)	MPOs/RPOs	PROJECT ID	STI CATEGORY FUNDED	FUNDING SOURCE (SEE FUNDING SOURCES TAB FOR MORE INFO)	RIGHT-OF-WAY PROJECTED SCHEDULE	TOTAL REMAINING FUNDS NEEDED FOR RIGHT-OF-WAY	UTILITIES PROJECTED SCHEDULE	TOTAL REMAINING FUNDS NEEDED FOR UTILITIES	CONSTRUCTION PROJECTED SCHEDULE	TOTAL REMAINING FUNDS NEEDED FOR CONSTRUCTION	PROJECTED SCHEDULE FOR OTHER ACTIVITIES	TOTAL REMAINING FUNDS FOR OTHER ACTIVITIES	TOTAL REMAINING FUNDS NEEDED	COMMENT
GASTON	CRAMERTON	CRAMERTON	SR 2014 (LAKEWOOD ROAD), SR 2565 (EAGLE ROAD) TO LAKE DRIVE. CONSTRUCT SIDEWALK AND PEDESTRIAN BRIDGE OVER SOUTH FORK RIVER INLET.	0.14	Bike & Ped	STI (Prioritization)	12	Gaston-Cleveland-Lincoln MPO	EB-5913	Division 12	L, TA50200					2025	\$354,000	2023	\$164,000	\$518,000	
GASTON	NC 279 (NEW HOPE ROAD)	GASTONIA	US 29/74 (FRANKLIN BOULEVARD) TO HUNT AVENUE. CONSTRUCT SIDEWALK ON EAST SIDE OF NC 279 (NEW HOPE ROAD) FROM US 29/74 (FRANKLIN BOULEVARD) TC COURT DRIVE AND WEST SIDE OF NC 279 FROM COURT DRIVE TO HUNT AVENUE.	0 1.03	Bike & Ped	STI (Prioritization)	12	Gaston-Cleveland-Lincoln MPO	EB-5975	Division 12	L, TA50200					2025	\$2,065,000	2023	\$516,000	\$2,581,000	
GASTON	SR 2200 (COX ROAD)	GASTONIA	I-85 TO COURT DRIVE. CONSTRUCT SIDEWALK ON BOTH SIDES OF SR 2200 (COX ROAD).	0.6	Bike & Ped	STI (Prioritization)	12	Gaston-Cleveland-Lincoln MPO	EB-5976	Division 12	L, TA50200					2025	\$1,400,000	2023	\$350,000	\$1,750,000	
GASTON	BESSEMER CITY	BESSEMER CITY	PHASE I: 12TH STREET, CHADWICK COURT TO KAISER ROAD. PHASE II: YELLOW JACKET LANE/BESS TOWN ROAD, 12TH STREET TO 14TH STREET (NC 274). CONSTRUCT SIDEWALKS.	0.4	Bike & Ped	Transition	12	Gaston-Cleveland-Lincoln MPO	EB-5531	Pre-STI (Transition)	BGANY					2022	\$300,000			\$300,000	
GASTON	GASTONIA	GASTONIA	POSTON PARK TO SOUTH FORK RIVER GREENWAY. CONSTRUCT TRAIL.		Bike & Ped	Transition	12	Gaston-Cleveland-Lincoln MPO	EB-5533	Pre-STI (Transition)											UNDER CONSTRUCTION
CATAWBA	NEW ROUTE		FAIRGROVE CHURCH ROAD SE. CONSTRUCT 0.27 MILE ACCESS ROAD TO CUL-DE-SAC.	0.27	Highway	Appalachian Development Highway System	12	Greater Hickory MPO	HA-0007	Exempt	ADHS, L					2024	\$1,636,000	2023	\$364,000	\$2,000,000	
ALEXANDER	ALEXANDER COUNTY	NCDOT	CONSTRUCT ACCESS ROAD INTO ALEXANDER INDUSTRIAL PARK.	L 0.49	Highway	Appalachian Development Highway System	12	Greater Hickory MPO	R-5870	Exempt	ADHSL, T					2021	\$1,675,000			\$1,675,000	COMPLETE - ARC PROJECT NO. 19094, AWARD AMOUNT = \$1,500,000; \$500,000 IS ECONOMIC DEVELOPMENT FUNDING.
	SR 2402 (HOOVER ROAD)	NCDOT	REPLACE BRIDGE 480020 OVER I-L CREEK.	0.25	Highway	Bridges		Charlotte Regional TPO	B-5843	Division 12	BGOFF	2028	\$67,000			2030	\$675,000			\$742,000	
IREDELL CATAWBA	SR 1892 (JENNINGS ROAD) SR 1709 (ROCK BARN ROAD)	NCDOT NCDOT	REPLACE BRIDGE 480189 OVER SOUTH YADKIN RIVER. REPLACE BRIDGE 170173 OVER I-40.	0.25	Highway	Bridges	12	Charlotte Regional TPO	B-5846 B-5847	Division 12	BGOFF BFP	2022	\$85,000	2022	\$325,000	2023	\$5,495,000 \$10,300,000			\$5,905,000 \$11,700,000	RIGHT-OF-WAY IN PROGRESS.
GASTON	SR 1421 (MARYS GROVE ROAD)	NCDOT	REPLACE BRIDGE 350097 OVER UN-NAMED TRIBUTARY	0.25	Highway Highway	Bridges Bridges	12	Greater Hickory MPO Gaston-Cleveland-Lincoln MPO	B-5961	Division 12 Division 12	BGOFF	2023	\$1,400,000 \$67,000			2030	\$705,000				UNDER CONSTRUCTION.
CATAWBA	1-40	NCDOT	OF MUDDY FORK CREEK. REPLACE BRIDGE 170177 AND 170178 OVER LYLE CREEK.	1	Highway	Bridges	12	Greater Hickory MPO	B-6041	Statewide	BFP	2025	\$860,000			2030	\$13,500,000			\$14,360,000	
GASTON	US 29 / US 74	NCDOT	REPLACE BRIDGE 350091 OVER CATAWBA RIVER			Bridges	12	Gaston-Cleveland-Lincoln MPO	B-6051	Mobility Region F	BFP, HIB	2023	\$4,000,000			2025	\$40,899,000				RIGHT-OF-WAY IN PROGRESS. PRELIMINARY ENGINEERING TO USE FEDERAL-AID FUNDING. PROJECT ALSO REFERRED TO AS BR-0020. HIB FUNDS ARE 2021 HIGHWAY INFRASTRUCTURE BRIDGE REPLACEMENT FUNDS (2922). PROJECT TO BE LET WITH U-
CLEVELAND	US 74	NCDOT	REPLACE BRIDGES 220048 AND 220049 OVER SANDY RUN.	0.25	Highway	Bridges	12	Gaston-Cleveland-Lincoln MPO	BR-0012	Highway Fund	HFB	2022	\$42,000			2024	\$10,300,000			\$10,342,000	6143. RIGHT-OF-WAY IN PROGRESS. TO BE LET WITH R-4045
	SR 1639 (MEACHAM RD)	NCDOT	REPLACE BRIDGE 480118 OVER I-40.	0.25	Highway	Bridges	12	Charlotte Regional TPO	BR-0025	Division 12	BFP					2029	\$5,500,000			\$5,500,000	COMPLETE. LEVERAGE PROJECT FOR
IREDELL	SR 1577	NCDOT	REPLACE BRIDGE 480131 OVER UT TO SNOW CREEK.	0.25	Highway	Bridges	12	Charlotte Regional TPO	BR-0107	Highway Fund	HFB					2022	\$800,000			\$800,000	GREATTER BUILD GRANT. COMPLETE. DP REPRESENT FEDERAL BUILD
IREDELL	SR 1601 (BRANTON ROAD)	NCDOT	REPLACE BRIDGE 480165 ON SR 1601 OVER ROCKY CREEK	K. 0.25	Highway	Bridges	12	Charlotte Regional TPO	BR-0114	Division 12	DP, HFB	2020	\$150,000			2021	\$1,150,000			\$1,300,000	GRANT FUNDING
IREDELL	SR 1595 (COOLBROOK ROAD)	NCDOT	REPLACE BRIDGE 480166 ON SR 1595 OVER ROCKY CREEK		Highway	Bridges	12	Charlotte Regional TPO	BR-0115	Division 12	DP, HFB	2020	\$170,000			2021	\$1,600,000			\$1,770,000	COMPLETE. DP REPRESENT FEDERAL BUILD GRANT FUNDING UNDER CONSTRUCTION. THIS PROJECT
	SR 1348	NCDOT	REPLACE BRIDGE 10291 OVER DUCK CREEK.	0.25	Highway	Bridges	12	Greater Hickory MPO	BR-0201	Highway Fund	HFB					2021	\$1,050,000				REPRESENTS HFB PROJECT NUMBER 17BP.12.R.88 THIS PROJECT REPRESENTS HFB PROJECT
	SR 1892	NCDOT	REPLACE BRIDGE 480212 OVER PATTERSON CREEK.	0.25	Highway	Bridges	12	Charlotte Regional TPO	BR-0202	Highway Fund	HFB					2021	\$1,250,000			\$1,250,000	NUMBER 17BP.12.R.49
	SR 1896	NCDOT	REPLACE BRIDGE 480214 OVER PATTERSON CREEK	0.25	Highway	Bridges	12	Charlotte Regional TPO	BR-0203	Highway Fund	HFB					2021	\$1,000,000				THIS PROJECT REPRESENTS HFB PROJECT NUMBER 17BP.12.R.50 THIS PROJECT REPRESENTS HFB PROJECT
	SR 1892	NCDOT	REPLACE BRIDGE 480219 OVER OLIN CREEK. REPLACE BRIDGES 480006 AND 480007 OVER CATAWBA	0.25	Highway	Bridges	12	Charlotte Regional TPO	BR-0204	Highway Fund Statewide	HFB					2021	\$900,000				NUMBER 17BP.12.R.51
IREDELL	1-40	NCDOT	RIVER.	0.25	Highway	Bridges	12	Charlotte Regional TPO	HB-0018	Mobility	BFP	2022	\$700,000	2022	\$700,000	2026	\$40,601,000			\$42,001,000	
IREDELL	SR 1004 (HUDSON CHAPEL ROAD)	NCDOT	REPLACE BRIDGE 480081 CATAWBA RIVER.	0.25	Highway	Bridges	12	Charlotte Regional TPO	HB-0032	Division 12	BGOFF	2025	\$775,000	2025	\$775,000	2028	\$15,500,000			\$17,050,000	
IREDELL CATAWBA	I-77 TRIVIUM PARKWAY, NEW ROUTE	NCDOT	REPLACE BRIDGES 480133 AND 480128 OVER THIRD CREEK. EXTEND TRIVIUM PARKWAY AND CONSTRUCT NEW	0.25	Highway	Bridges	12	Charlotte Regional TPO	HB-0041 U-6238	Statewide Mobility	BFP T	2026	\$500,000	2026	\$500,000	2028	\$10,000,000 \$1,316,000			\$11,000,000	THIS IS AN ECONOMIC DEVELOPMENT
IREDELL	I-40	NCDOT	ROADWAY IN TRIVIUM CORPORATE CENTER. SR 2158 (OLD MOCKSVILLE ROAD) TO DAVIE COUNTY	8.26	Highway	Economic Development Interstate Maintenance	12	Greater Hickory MPO Charlotte Regional TPO	I-5805	Division 12 Statewide	NHPIM					2023	\$70,501,000			\$70,501,000	PROJECT FOR CATALER NORTH AMERICA.
IREDELL, CATAWBA	1-40	NCDOT	LINE. PAVEMENT REHABILITATION. MILEMARKER 130.7 TO MILEMARKER 150.2. PAVEMENT			Interstate Maintenance	12	Charlotte Regional TPO, Greater	I-5915	Mobility	I WI I C II VI					2030	ψι 0,501,000		-	Ψ7 0,30 1,000	
			AND BRIDGE REHABILITATION. MILEMARKER 130.7 TO MILEMARKER 150.2. PAVEMENT		Highway			Hickory MPO Charlotte Regional TPO, Greater		Statewide											
IREDELL, CATAWBA	1-40	NCDOT	REHABILITATION.	32.62	Highway	Interstate Maintenance	12	Hickory MPO	I-5915A	Mobility											COMPLETE \$7.319M IN NHPIM FUNDS SWITCHED WITH
IREDELL, CATAWBA	I-40	NCDOT	BRIDGE REHABILITATION.		Highway	Interstate Maintenance	12	Charlotte Regional TPO, Greater Hickory MPO	I-5915B	Statewide Mobility	BGDA, NHPIM, S(M)					2023	\$11,840,000			\$11,840,000	\$7.319M IN NAPHW FONDS SWITCHED WITH \$7.319M IN BGDA AS PART OF FUND SWAP. UNDER CONSTRUCTION.
IREDELL	I-77	NCDOT	MILEMARKER 36.5 TO MILEMARKER 50.0. PAVEMENT REHABILITATION.	13.55	Highway	Interstate Maintenance	12	Charlotte Regional TPO	I-5918	Statewide Mobility	NHPIM, PROTCT					2024	\$30,000,000			\$30,000,000	
IREDELL	1-77	NCDOT	MILEMARKER 53.7 TO MILEMARKER 56.8. PAVEMENT REHABILITATION.	3.1	Highway	Interstate Maintenance	12	Charlotte Regional TPO	I-5919	Statewide Mobility	NHPIM					2025	\$10,500,000			\$10,500,000	
IREDELL	I-77	NCDOT	MILE MARKER 58.4 TO YADKIN COUNTY LINE. PAVEMENT REHABILITATION.	T 10.41	Highway	Interstate Maintenance	12	Charlotte Regional TPO	I-5920	Statewide Mobility	NHFP, NHPIM					2028	\$19,275,000			\$19,275,000	
CASTON	I-85	NCDOT	CLEVELAND COUNTY LINE TO MILE MARKER 14. PAVEMENT REHABILITATION.	5.91	Highway	Interstate Maintenance	12	Gaston-Cleveland-Lincoln MPO	I-5921	Statewide Mobility	NHPIM					2027	\$16,830,000			\$16,830,000	
GASTON						4		1													

			BASIC PROJECT INFORMATION	l										FIS	CAL YEAR PROJECT PH	ASE SCHEDULED TO	START				
COUNTY(S)	ROUTE/CITY	RESPONSIBLE AGENCY	DESCRIPTION	LENGTH (MILES)	MODE	FUNDING PROGRAM	DIVISION(S)	MPOs/RPOs	PROJECT ID	STI CATEGORY FUNDED	FUNDING SOURCE (SEE FUNDING SOURCES TAB FOR MORE INFO)	RIGHT-OF-WAY PROJECTED SCHEDULE	TOTAL REMAINING FUNDS NEEDED FOR RIGHT-OF-WAY	UTILITIES PROJECTED SCHEDULE	TOTAL REMAINING FUNDS NEEDED FOR UTILITIES	CONSTRUCTION PROJECTED SCHEDULE	TOTAL REMAINING FUNDS NEEDED FOR CONSTRUCTION	PROJECTED SCHEDULE FOR OTHER ACTIVITIES	TOTAL REMAINING FUNDS FOR OTHER ACTIVITIES	TOTAL REMAINING FUNDS NEEDED	COMMENT
IREDELL	MOORESVILLE	MOORESVILLE	NC 115 AND NC 150 IN MOORESVILLE. CONSTRUCT SOUTHBOUND NC 115 RIGHT TURN LANE AT NC 150 AND WESTBOUND NC 150 SHARED THROUGH-RIGHT LANE AT NC 115.		Highway	Locally Selected	12	Charlotte Regional TPO	C-5200	Exempt	BGDA, L					2020	\$1,514,000			\$1,514,000	COMPLETE. STBG-DA FUNDS ARE EXEMPT SINCE THEY ARE BEING USED ON AN ELIGIBLE REGIONAL IMPACT PROJECT. ADDITIONAL FUNDING FOR CONSTRUCTION TO COVER ANTICIPATED EXPENDITURES.
IREDELL	MOORESVILLE	MOORESVILLE	INTERSECTION OF NC 115 AND FAITH ROAD-CAMPUS LANE IN MOORESVILLE. REALIGN FAITH ROAD TO TIE INTO EXISTING NC 115/CAMPUS LANE INTERSECTION AND CONSTRUCT DEDICATED TURN LANES ON FAITH ROAD AND CAMPUS LANE APPROACHES TO THE INTERSECTION.	0.5	Highway	Locally Selected	12	Charlotte Regional TPO	C-5529	Exempt	BGDA, L					2023	\$1,128,000	2023	\$259,000	\$1,387,000	under construction
MECKLENBURG, IREDELL, UNION	VARIOUS	NCDOT	PROJECTS TO IMPROVE CONGESTION AND AIR QUALITY IN THE CHARLOTTE REGIONAL TRANSPORTATION PLANNING ORGANIZATION (CRTPO) AREA.		Highway	Locally Selected	10, 12	Charlotte Regional TPO	C-5613	Exempt	CMAQ, L	2020	\$518,000			2020	\$3,108,000	2020	\$1,554,000	\$5,180,000	IN PROGRESS.
IREDELL	MOORESVILLE	MOORESVILLE	INTERSECTION OF NC 801 AND NC 150. CONSTRUCT INTERSECTION IMPROVEMENTS.	0.5	Highway	Locally Selected	12	Charlotte Regional TPO	C-5701	Exempt	BA, BGDA, CMAQ, L	2020	\$324,000			2020	\$3,236,000			\$3,560,000	COMPLETE. STBG-DA FUNDS ARE EXEMPT SINCE THEY ARE BEING USED ON AN ELIGIBLI REGIONAL IMPACT PROJECT. ADDITIONAL FUNDING FOR RIGHT-OF-WAY TO COVER ANTICIPATED EXPENDITURES. \$2.168M IN STBG-DA SWITCHED FOR CMAQ AS PART OF 77 PPSL FUND SWAP.
CATAWBA	US 70	HICKORY	SR 1358 (4TH STREET DRIVE SW) INTERSECTION IN HICKORY. CONSTRUCT INTERSECTION IMPROVEMENTS.	0.5	Highway	Locally Selected	12	Greater Hickory MPO	HL-0002	Exempt	BGANY, BGDA, L	2022	\$100,000)		2023	\$400,000			\$500,000	UNDER CONSTRUCTION. \$320K IN STBG-DA) FUNDS SWITCHED WITH \$320K IN BG-ANY AS PART OF FUND SWAP 5-19-22.
CATAWBA	17TH STREET NW	HICKORY	CONSTRUCT ROADWAY EXTENSION FROM 9TH AVENUE NW TO SR 1371 (CLEMENT BOULEVARD NW).	0.2	Highway	Locally Selected	12	Greater Hickory MPO	HL-0004	Division 12	BGANY, BGDA, L	2023	\$720,000			2024	\$4,800,000	2021	\$480,000	\$6,000,000	RIGHT-OF-WAY IN PROGRESS. \$3.84M IN STBG-DA FUNDS SWITCHED WITH \$3.84M IN BG-ANY AS PART OF FUND SWAP 5-19-22.
IREDELL	VARIOUS	NCDOT	VARIOUS MAINTENANCE ACTIVITIES INCLUDING RESURFACING AND PAVEMENT RESTRIPING.		Highway	Locally Selected	12	Charlotte Regional TPO	HL-0037	Division 12	BGDACV					2023	\$975,000			\$975,000)
MECKLENBURG, UNION, IREDELL	VARIOUS	NCDOT	UNALLOCATED CARBON REDUCTION PROGRAM FUNDS IN THE CHARLOTTE REGIONAL TRANSPORTATION PLANNING ORGANIZATION.		Highway	Locally Selected	10, 12	Charlotte Regional TPO	HL-0092	Exempt	CRPDA, L					2023	\$8,440,000			\$8,440,000)
GASTON, CLEVELAND, LINCOLN	VARIOUS	NCDOT	UNALLOCATED CARBON REDUCTION PROGRAM FUNDS IN THE GASTON CLEVELAND LINCOLN PLANNING ORGANIZATION.	ı	Highway	Locally Selected	12	Gaston-Cleveland-Lincoln MPO	HL-0096	Exempt	CRPDA, L					2023	\$2,410,000			\$2,410,000	
CATAWBA, ALEXANDER, BURKE, CALDWELL	VARIOUS	NCDOT	UNALLOCATED CARBON REDUCTION PROGRAM FUNDS IN THE GREATER HICKORY PLANNING ORGANIZATION.	ı	Highway	Locally Selected	11, 12, 13	Greater Hickory MPO	HL-0100	Exempt	CRPDA, L					2023	\$0				
IREDELL	LANGTREE ROAD	MOORESVILLE	PIN OAK LANE TO MOUNT MOURNE LOOP. WIDEN ROADWAY.	1.21	Highway	Locally Selected	12	Charlotte Regional TPO	HL-0114	Division 12	L, T(DA)							2024	\$1,091,000	\$1,091,000	\$873K IN STBG-DA FUNDS SWAPPED FOR \$873K IN STATE FUNDS ON 5-17-23
MECKLENBURG, IREDELL	1-77	NCDOT	I-485 TO NC 150. CONSTRUCT PEAK PERIOD SHOULDER USE LANES.	16.38	Highway	Locally Selected	10, 12	Charlotte Regional TPO	I-6065	Exempt	BA, BGDA, S(M), T(DA)	2025	\$100,000			2027	\$45,080,000	2020	\$1,820,000		PROJECT FUNDED AS PART OF STBG-DA AND BA FUND SWAP FOR CMAQ FUNDS. PROJECT IS EXEMPT AS DA FUNDS ARE BEING USED ON AN ELIGIBLE STATEWIDE MOBILITY PROJECT. \$36.762M IN STBG-DA FUNDS SWITCHED WITH \$36.762M IN STATE TRUST FUNDS "T(DA)" AS PART OF FUND SWAP.
MECKLENBURG, UNION, IREDELL	VARIOUS	NCDOT	STBG-DA IN CHARLOTTE REGIONAL TRANSPORTATION PLANNING ORGANIZATION (CRTPO).		Highway	Locally Selected	10, 12	Charlotte Regional TPO	U-4744	Division 10, 12	BGDA, L					2020	\$256,151,000			\$256,151,000)
MECKLENBURG, UNION, IREDELL	VARIOUS	NCDOT	CHARLOTTE REGIONAL TRANSPORTATION PLANNING ORGANIZATION (CRTPO) PLANNING (PL) SUPPLEMENT.		Highway	Locally Selected	10, 12	Charlotte Regional TPO	U-4950	Division 10, 12	BGDA, L							2020	\$16,404,000	\$16,404,000	FORMERLY U-9999C - IN PROGRESS
CATAWBA, BURKE, CALDWELL, ALEXANDER	VARIOUS	NCDOT	STBG-DA IN THE GREATER HICKORY METROPOLITAN PLANNING ORGANIZATION (MPO) AREA.		Highway	Locally Selected	11, 12, 13	Greater Hickory MPO	U-5615	Division 11, 12, 13	BGDA, L					2020	\$40,039,000			\$40,039,000	
CATAWBA, ALEXANDER, BURKE, CALDWELL	VARIOUS	NCDOT	GREATER HICKORY METROPOLITAN PLANNING ORGANIZATION (MPO) PLANNING (PL) SUPPLEMENT.		Highway	Locally Selected	11, 12, 13	Greater Hickory MPO	U-5924	Division 11, 12, 13	BGDA, L							2020	\$1,750,000	\$1,750,000	
IREDELL	STATESVILLE	STATESVILLE	CONSTRUCT BROOKDALE DRIVE-US 21 CONNECTOR.	0.09	Highway	Locally Selected	12	Charlotte Regional TPO	U-6054	Division 12	BG5T50, BGDA, L	2023	\$1,540,000			2024	\$2,218,000	2020	\$326,000	\$4,084,000	ADDITIONAL FUNDING FOR PRELIMINARY ENGINEERING TO COVER ANTICIPATED EXPENDITURES; \$1.975M IN BGANY USED AS PART OF FUND SWAP. RIGHT-OF-WAY IN PROGRESS.
IREDELL	STATESVILLE	STATESVILLE	SR 1363 (BETHLEHEM ROAD). RELOCATE ROADWAY ADJACENT TO STATESVILLE REGIONAL AIRPORT.	0.76	Highway	Locally Selected	12	Charlotte Regional TPO	U-6153	Division 12	BA, O, T					2024	\$4,648,000	2020	\$452,000	\$5,100,000	OTHER FUNDS PROVIDED BY THE CITY OF STATESVILLE. STATE TRUST FUNDS
IREDELL	MOORESVILLE	MOORESVILLE	SILICON SHORES EAST-WEST CONNECTOR ROAD PROJECT.	0.84	Highway	Locally Selected	12	Charlotte Regional TPO	U-6239	Exempt	DP, L	2022	\$6,149,000			2023	\$15,056,000	2021	\$525,000	\$21,730,000	UNDER CONSTRUCTION. DP REPRESENTS FEDERAL 2019 BUILD GRANT FUNDS AWARDED TO THE TOWN OF MOORESVILLE
IREDELL	NC 115	MOORESVILLE	SR 1102 (LANGTREE ROAD) INTERSECTION. CONSTRUCT INTERSECTION IMPROVEMENTS.	0.5	Highway	Locally Selected	12	Charlotte Regional TPO	U-6249	Exempt	BGDA, L, T(DA)	2024	\$500,000			2026	\$4,006,000	2021	\$560,000	\$5,066,000	STBG-DA FUNDS ARE EXEMPT SINCE THEY ARE BEING USED ON AN ELIGIBLE REGIONAL IMPACT PROJECT. \$3.605M IN STBG-DA FUNDS SWAPPED FOR \$3.605M IN STATE FUNDS ON 5-17-23
GASTON	NC 275 / NC 279		US 321 TO US 321 BUSINESS. EXTEND RIGHT TURN LANE. ADD RIGHT TURN LANE ON SOUTHBOUND OFF RAMP FROM US 321.	0.5	Highway	NCDOT Selected (Other Selection Process)	12	Gaston-Cleveland-Lincoln MPO	HN-0027	Region F	CRPANY, HF(M)					2025	\$1,040,000	2024	\$205,000	\$1,245,000)

			BASIC PROJECT INFORMATION	ı _			_				_		_	FIS	CAL YEAR PROJECT PH	ASE SCHEDULED TO	START		_		
COUNTY(S)	ROUTE/CITY	RESPONSIBLE AGENCY	DESCRIPTION	LENGTH (MILES)	MODE	FUNDING PROGRAM	DIVISION(S)	MPOs/RPOs	PROJECT ID	STI CATEGORY FUNDED	FUNDING SOURCE (SEE FUNDING SOURCES TAB FOR MORE INFO)	RIGHT-OF-WAY PROJECTED SCHEDULE	TOTAL REMAINING FUNDS NEEDED FOR RIGHT-OF-WAY	UTILITIES PROJECTED SCHEDULE	TOTAL REMAINING FUNDS NEEDED FOR UTILITIES	CONSTRUCTION PROJECTED SCHEDULE	TOTAL REMAINING FUNDS NEEDED FOR CONSTRUCTION	PROJECTED SCHEDULE FOR OTHER ACTIVITIES	TOTAL REMAINING FUNDS FOR OTHER ACTIVITIES	TOTAL REMAINING FUNDS NEEDED	COMMENT
GASTON, CLEVELAND, LINCOLN	VARIOUS	NCDOT	PROJECTS TO IMPROVE CONGESTION AND AIR QUALITY IN THE GASTON-CLEVELAND-LINCOLN MPO.		Highway	Other	12	Gaston-Cleveland-Lincoln MPO	C-5606	Exempt											STATE FUNDS ON SEGMENT I ARE CONTIGENCY FUNDS
-	VARIOUS	NCDOT	PROJECTS TO IMPROVE CONGESTION AND AIR QUALITY IN THE HICKORY MPO AND UNIFOUR RPO.		Highway	Other	12	Greater Hickory MPO	C-5608	Exempt	CMAQ, L	2020	\$51,000			2020	\$303,000	2020	\$153,000	\$507,000	IN PROGRESS
GASTON	GASTONIA	NCDOT	GASTONIA SIGNAL SYSTEM. UPGRADE CITYWIDE SIGNAL SYSTEM.		Highway	Other	12	Gaston-Cleveland-Lincoln MPO	C-5703	Region F	CMAQ, L, S(M)	2022	\$750,000			2022	\$11,363,000			\$12,113,000	UNDER CONSTRUCTION. LOCAL FUNDS PROVIDED BY CITY OF GASTONIA (1.5% OF PROJECT COST). STATE MATCH TO USE REGIONAL IMPACT FUNDS (REGION F). CONSTRUCTION FUNDS INCLUDE FUNDS FOR C-5606C (LET UNDER A SINGLE WBS 48320.3.1).
COLUMBUS, ROBESON, CLEVELAND, ANSON, GASTON, POLK, SCOTLAND, HENDERSON, RICHMOND, RUTHERFORD, MECKLENBURG, BRUNSWICK, BUNCOMBE, UNION	US 74	NCDOT	I-40 IN ASHEVILLE TO I-140 IN WILMINGTON. IMPLEMEN' BROADBAND, ITS, AND RESILIENCY IMPROVEMENTS.	T 279.24	Highway	Other	3, 6, 8, 10, 12 13, 14	Lumber River RPO, Cape Fear RPO, Gaston-Cleveland-Lincoln MPO, , Foothills RPO, French Broad River MPO, Rocky River RPO, Charlotte Regional TPO, Wilmington Urban Area MPO	HO-0002												DP REPRESENTS FEDERAL INFRA GRANT FUNDS.
CLEVELAND, POLK, GASTON, HENDERSON, RUTHERFORD, MECKLENBURG, BUNCOMBE	US 74	NCDOT	I-40 IN ASHEVILLE TO I-77 AT I-485 (SOUTH) IN CHARLOTTE. INSTALL BROADBAND.	123.09	Highway	Other	10, 12, 13, 14	Gaston-Cleveland-Lincoln MPO, 1 Foothills RPO, French Broad River MPO, Charlotte Regional TPO	HO-0002A	Statewide Mobility	HSIP					2021	\$18,435,000			\$18,435,000	UNDER CONSTRUCTION. LETTING TO BE COMBINED WITH R-5777D, 1-5986C, HO- 0002B, AND HO-0002C.
MECKLENBURG, WAKE, GUILFORD, FORSYTH, DURHAM, CABARRUS, GASTON, JOHNSTON, UNION, CATAWBA, DAVIDSON, IREDELL, ORANGE, ROWAN, NASH, DAVIL, EDGECOMBE, GRANVILLE, HAYWOOD	VARIOUS	NCDOT	NCDOT TRAFFIC SYSTEMS OPERATIONS. INSTALL STATEWIDE ITS DEVICE OPERATIONS.		Highway	Other	4, 5, 7, 9, 10, 12, 14	Charlotte Regional TPO, Capital Area MPO, Durham-Chapel Hill- Carrboro MPO, Winston-Salem Urban Area MPO, Greensboro Urban Area MPO, Cabarrus-Rowan MPO, High Point Urban Area MPO, Gaston-Cleveland-Lincoln MPO, Greater Hickory MPO, Rocky Mount Urban Area MP	HO-0005	Exempt	CMAQ, S(M)					2022	\$21,605,000			\$21,605,000	UNDER CONSTRUCTION.
MECKLENBURG, WAKE, GUILFORD, FORSYTH, DURHAM, CABARRUS, GASTON, JOHNSTON, UNION, CATAWBA, DAVIDSON, IREDELL, ORANGE, ROWAN, LINCOLN, NASH, CHATHAM, DAVIE, EDGECOMBE, FRANKLIN, GRANVILLE, HAYWOOD, PERSON, SWAIN	NORTH CAROLINA DEPARTMENT OF ENVIRONMENT AND NATUR	NCDOT	NORTH CAROLINA AIR AWARENESS OUTREACH PROGRAM TO PROVIDE EDUCATION AND PRODUCE DAILY AIR QUALITY FORECAST.	м	Highway	Other	4, 5, 7, 8, 9, 1(12, 14	Charlotte Regional TPO, Capital Area MPO, Durham-Chapel Hill-Carrboro MPO, Cabarrus-Rowan MPO, Wishor-Salem Urban Area MPO, Gaston-Cleveland-Lincoln MPO, Greensboro Urban Area MPO, High Point Urban Area MPO, High Point Urban Area MPO, Rocky Mount	но-0009	Exempt	CMAQ, L, S							2022	\$1,604,000	\$1,604,000	"S" FUNDING REFLECTS PARTICIPATION BY DAQ - IN PROGRESS
WAKE, IREDELL, MECKLENBURG, ROWAN, CLEVELAND, UNION, CABARRUS, GASTON, JOHNSTON, DURHAM, LINCOLN, FRANKLIN, ORANGE, CHATHAM, GRANVILLE, HARNETT	STATEWIDE TRAFFIC OPERATIONS		IMPLEMENT STATEWIDE TRAFFIC OPERATIONS ACTIVITIES SUCH AS TRAFFIC MANAGEMENT CENTERS, TRAVELER INFORMATION, INTELLIGENT TRANSPORTATION SYSTEMS (ITS), AND TRAFFIC INCIDENT AND EVENT MANAGEMENT IN THE TRIANGLE AND METROLINA AREAS.	s	Highway	Other	4, 5, 6, 7, 8, 9 10, 12	Capital Area MPO, Charlotte Regional TPO, Gaston-Cleveland- Lincoln MPO, Cabarrus-Rowan MPO, Durham-Chapel Hill- Carrboro MPO	HO-0010A	Statewide Mobility	CRPANY, S(M)							2023	\$4,000,000	\$4,000,000	
GASTON	NC 279 (NEW HOPE ROAD)	NCDOT	NC 279 (NEW HOPE ROAD), BURTONWOOD DRIVE TO SR 2466 (GARRISON BOULEVARD) IN GASTONIA. ADD TURN LANE.		Highway	Pre-STI (Historic)	12	Gaston-Cleveland-Lincoln MPO	C-4934	Exempt											UNDER CONSTRUCTION
IREDELL	I-40/I-77	NCDOT	INITIAL I-40/I-77 INTERCHANGE IMPROVEMENTS	1	Highway	Pre-STI (Historic)	12	Charlotte Regional TPO	I-3819A	Pre-STI (Transition)	NHP					2012	\$4,388,000			\$4,388,000	COMPLETE. SEE PARENT PROJECT FOR GARVEE DETAILS.
IREDELL	I-77	NCDOT	MILE MARKER 57.83 TO MILE POST 61.74. PAVEMENT REHABILITATION.	3.9	Highway	Pre-STI (Historic)	12	Charlotte Regional TPO	I-5106	Pre-STI (Transition)	NHP					2009	\$439,000			\$439,000	COMPLETE - GARVEE BOND FUNDING: \$4M FOR CONSTRUCTION, PAYBACK FY 2009-2020

			BASIC PROJECT INFORMATIO	ON I										FISC	CAL YEAR PROJECT PH	ASE SCHEDULED TO S	TART				
COUNTY(S)	ROUTE/CITY	RESPONSIBLE AGENCY	DESCRIPTION	LENGTH (MILES)	MODE	FUNDING PROGRAM	DIVISION(S)	MPOs/RPOs	PROJECT ID	STI CATEGORY FUNDED	FUNDING SOURCE (SEE FUNDING SOURCES TAB FOR MORE INFO)	RIGHT-OF-WAY PROJECTED SCHEDULE	TOTAL REMAINING FUNDS NEEDED FOR RIGHT-OF-WAY	UTILITIES PROJECTED SCHEDULE	TOTAL REMAINING FUNDS NEEDED FOR UTILITIES	CONSTRUCTION PROJECTED SCHEDULE	TOTAL REMAINING FUNDS NEEDED FOR CONSTRUCTION	PROJECTED SCHEDULE FOR OTHER ACTIVITIES	TOTAL REMAINING FUNDS FOR OTHER ACTIVITIES	TOTAL REMAINING FUNDS NEEDED	COMMENT
GASTON	NC 150	NCDOT	NC 279 AT CHERRYVILLE TO THE LINCOLN COUNTY LINE.		Highway	Pre-STI (Historic)	12	Gaston-Cleveland-Lincoln MPO	R-0617A												COMPLETE
LINCOLN	NC 150	NCDOT	GASTON COUNTY LINE TO WEST OF INDIAN CREEK.		Highway	Pre-STI (Historic)	12	Gaston-Cleveland-Lincoln MPO	R-0617BA												COMPLETE
CLEVELAND	US 74 SHELBY BYPASS	NCDOT	WEST OF SR 1162 (PEACHTREE ROAD) TO EAST OF SR 1315 (PLATO LEE ROAD). RIGHT-OF-WAY ONLY.	3.9	Highway	Pre-STI (Historic)	12	Gaston-Cleveland-Lincoln MPO	R-2707A												COMPLETE
CLEVELAND	US 74 SHELBY BYPASS	NCDOT	WEST OF SR 1162 (PEACHTREE ROAD) TO EAST OF SR 1318 (KIMBRELL ROAD). GRADING, STRUCTURES, PAVING	1.88	Highway	Pre-STI (Historic)	12	Gaston-Cleveland-Lincoln MPO	R-2707AA												COMPLETE
CLEVELAND	US 74 SHELBY BYPASS	NCDOT	EAST OF SR 1318 (KIMBRELL ROAD) TO EAST OF NC 226. PAVING	5.27	Highway	Pre-STI (Historic)	12	Gaston-Cleveland-Lincoln MPO	R-2707F	Pre-STI (Transition)											COMPLETE
CATAWBA	NC 16	NCDOT	SR 1801 (CLAREMONT ROAD) TO SR 1800 (CALEB SETZER	R 0.653	Highway	Pre-STI (Historic)	12	Greater Hickory MPO	R-3100C	(Transition)											COMPLETE.
IREDELL	SR 1100 (BRAWLEY SCHOOL ROAD)	NCDOT	SR 1177 (CHUCKWOOD ROAD) TO SR 1109 (CENTRE CHURCH ROAD)	3.9	Highway	Pre-STI (Historic)	12	Charlotte Regional TPO	R-3833A												COMPLETE
IREDELL	SR 1100 (BRAWLEY SCHOOL ROAD)	NCDOT	SR 1109 (CENTRE CHURCH ROAD) TO I-77	1.1	Highway	Pre-STI (Historic)	12	Charlotte Regional TPO	R-3833B												COMPLETE
IREDELL	SR 1206 (ALCOVE ROAD)	NCDOT	RELOCATION OF ROADWAY IN MOORESVILLE.		Highway	Pre-STI (Historic)	12	Charlotte Regional TPO	R-4757												PROGRAMMED FOR PLANNING AND ENVIRONMENTAL STUDY ONLY - PLANNING
CLEVELAND	NEW ROUTE	NCDOT	CONSTRUCT IMPROVEMENTS TO SR 1313 (WASHBURN SWITCH ROAD) AND A NEW 3-LANE ROAD OFF SR 1313 (WASHBURN SWITCH ROAD) FOR ACCESS TO NEW INDUSTRIAL SITES.		Highway	Pre-STI (Historic)	12	Gaston-Cleveland-Lincoln MPO	R-5849	Division 12											BY TOWN OF MOORESVILLE UNDER CONSTRUCTION
CATAWBA	HICKORY	NCDOT	US 70-321 TO NORTH OF I-40.		Highway	Pre-STI (Historic)	12	Greater Hickory MPO	U-2307AA												COMPLETE
CATAWBA CATAWBA	HICKORY	NCDOT NCDOT	NORTH OF I-40 TO SR 1453 (SPRINGS ROAD) NORTH OF I-40 TO NORTH OF SR 1692 (TATE		Highway Highway	Pre-STI (Historic) Pre-STI (Historic)	12	Greater Hickory MPO Greater Hickory MPO	U-2307AB U-2307AD												COMPLETE
CATAWBA	HICKORY	NCDOT	BOULEVARD) NORTH OF SR 1692 (TATE BOULEVARD) TO SR 1453		Highway	Pre-STI (Historic)	12	Greater Hickory MPO	U-2307AE												COMPLETE
CATAWBA	HICKORY	NCDOT	(SPRINGS ROAD) HICKORY EAST SIDE THOROUGHFARE TO 15TH AVE SE		Highway	Pre-STI (Historic)	12	Greater Hickory MPO	U-2307C												COMPLETE
GASTON	NC 279	NCDOT	NC 7 (OZARK AVENUE) TO NORTH OF SR 2275 (ROBINSO	DN-		Pre-STI (Historic)	12		U-2523A												COMPLETE
			CLEMMER ROAD). NORTH OF US 321-NC 127 INTERCHANGE TO NORTH OF	=	Highway			Gaston-Cleveland-Lincoln MPO													
CATAWBA ALEXANDER,	NC 127	NCDOT	SR 1182		Highway	Pre-STI (Historic)	12	Greater Hickory MPO	U-2530B												COMPLETE
CATAWBA, CLEVELAND, GASTON, IREDELL, LINCOLN	VARIOUS	NCDOT	SAFETY IMPROVEMENTS AT VARIOUS LOCATIONS IN DIVISION 12.		Highway	Safety	12	Gaston-Cleveland-Lincoln MPO, Greater Hickory MPO, Charlotte Regional TPO	HS-2012												
CATAWBA	SR 1849 (MOUNT PLEASANT ROAD)	NCDOT	INSTALL GUARDRAIL ON BRIDGE 163 ON SR 1849 OVER MOUNTAIN CREEK PORTION OF LAKE NORMAN	0.05	Highway	Safety	12	Greater Hickory MPO	HS-2012A	Division 12	HSIP					2021	\$85,000			\$85,000	COMPLETE
CATAWBA	SR 1844 (SLANTING BRIDGE ROAD)	NCDOT	UPGRADE GUARDRAIL AND END UNITS AT BRIDGE 23	0.09	Highway	Safety	12	Greater Hickory MPO	HS-2012B	Division 12	HSIP					2021	\$372,000			\$372,000	COMPLETE
IREDELL	SR 1125 (SHEARERS ROAD)	NCDOT	SR 1147 (ROCKY RIVER ROAD) INTERSECTION. INSTALL TRAFFIC SIGNAL.	0.5	Highway	Safety	12	Charlotte Regional TPO	HS-2012C	Division 12	HSIP					2023	\$205,000	2022	\$20,000	\$225,000	UNDER CONSTRUCTION.
ALEXANDER, CATAWBA, IREDELL	VARIOUS	NCDOT	INSTALL LONG LIFE PAVEMENT MARKINGS ON APPROXIMATELY 65 SECONDARY ROADS.		Highway	Safety	12	Cabarrus-Rowan MPO, Charlotte Regional TPO	HS-2012D	Division 12	HSIP					2023	\$3,615,000			\$3,615,000	UNDER CONSTRUCTION.
LINCOLN, CLEVELAND, GASTON	VARIOUS	NCDOT	INSTALL LONG LIFE PAVEMENT MARKINGS ON APPROXIMATELY 59 SECONDARY ROADS.		Highway	Safety	12	Gaston-Cleveland-Lincoln MPO	HS-2012E	Division 12	HSIP					2023	\$2,675,000			\$2,675,000	UNDER CONSTRUCTION.
LINCOLN	SR 1360 (BETH HAVEN CHURCH ROAD)	NCDOT	SR 1373 (WINGATE HILL ROAD/ FORNEY HILL ROAD). INSTALL ALL WAY STOP, UPGRADE SIGNS AND PAVEMEN MARKINGS, AND IMPROVE SHOULDERS.	NT 0.5	Highway	Safety	12	Gaston-Cleveland-Lincoln MPO	HS-2012F	Division 12	HSIP					2023	\$25,000			\$25,000	UNDER CONSTRUCTION.
CLEVELAND	NC 18	NCDOT	MILE MARKER 0.0 TO MILE MARKER 6.0. INSTALL CENTERLINE AND SHOULDER RUMBLE STRIPS.		Highway	Safety	12	Gaston-Cleveland-Lincoln MPO	HS-2012G	Region F	HSIP					2024	\$451,000			\$451,000	
CATAWBA	NC 10	NCDOT	MILE MARKER 19.8 TO MILE MARKER 27.1. INSTALL CENTERLINE AND SHOULDER RUMBLE STRIPS.		Highway	Safety	12	Greater Hickory MPO	HS-2012H	Region F	HSIP					2024	\$467,000			\$467,000	
CATAWBA	NC 10	NCDOT	MILE MARKER 11.9 TO MILE MARKER 15.0. INSTALL CENTERLINE AND SHOULDER RUMBLE STRIPS.		Highway	Safety	12	Greater Hickory MPO	HS-2012I	Region F	HSIP					2024	\$227,000			\$227,000	
GASTON	NC 275	NCDOT	MILE MARKER 5.1 TO MILE MARKER 9.7. INSTALL CENTERLINE AND SHOULDER RUMBLE STRIPS.		Highway	Safety	12	Gaston-Cleveland-Lincoln MPO	HS-2012J	Region F	HSIP					2024	\$152,000			\$152,000	
IREDELL	NC 150	NCDOT	MILE MARKER 11.4 TO MILE MARKER 11.9. INSTALL CENTERLINE AND SHOULDER RUMBLE STRIPS.		Highway	Safety	12	Charlotte Regional TPO	HS-2012K	Region F	HSIP					2024	\$22,000			\$22,000	
CLEVELAND	NC 18	NCDOT	MILE MARKER 13.5 TO MILE MARKER 18.6. INSTALL CENTERLINE AND SHOULDER RUMBLE STRIPS.		Highway	Safety	12	Gaston-Cleveland-Lincoln MPO	HS-2012L	Region F	HSIP					2024	\$175,000			\$175,000	
CATAWBA, LINCOLN	NC 10	NCDOT	MILE MARKER 0.0 TO MILE MARKER 2.2 IN LINCOLN COUNTY AND MILE MARKER 0.0 TO MILE MARKER 1.0 I CATAWBA COUNTY. INSTALL CENTERLINE AND SHOULDE		Highway	Safety	12	Greater Hickory MPO, Gaston- Cleveland-Lincoln MPO	HS-2012M	Region F	HSIP					2024	\$525,000			\$525,000	
ALEXANDER, CATAWBA, CLEVELAND, GASTON, IREDELL, LINCOLN	VARIOUS	NCDOT	RUMBLE STRIPS. SAFETY IMPROVEMENTS AT VARIOUS LOCATIONS IN DIVISION 12.		Highway	Safety	12	Gaston-Cleveland-Lincoln MPO, Greater Hickory MPO, Charlotte Regional TPO	HS-2412												PROGRAMMED FOR PRELIMINARY ENGINEERING ONLY. INDIVIDUAL PROJECTS AND FUNDING TO BE REQUESTED IN THE FUTURE AS NEEDED.
ALEXANDER, CATAWBA, CLEVELAND, GASTON, IREDELL, LINCOLN	VARIOUS	NCDOT	DIVISION 12 RUMBLE STRIPS, GUARDRAIL, SAFETY AND LIGHTING IMPROVEMENTS AT SELECTED LOCATIONS.		Highway	Safety	12	Gaston-Cleveland-Lincoln MPO, Greater Hickory MPO, Charlotte Regional TPO	W-5212												DIVISION PURCHASE ORDER CONTRACT (DPOC) - IN PROGRESS; SEGMENT J: ADDITIONAL FUNDING FOR PRELIMINARY ENGINEERING AND RIGHT-OF-WAY TO COVER ANTICIPATED EXPENDITURES. STATE MATCH TO BE FUNDED WITH SPOT SAFETY FUNDS.
IREDELL, CATAWBA	VARIOUS	NCDOT	DIVISION 12 RUMBLE STRIPS, GUARDRAIL, SAFETY AND LIGHTING IMPROVEMENTS AT SELECTED LOCATIONS IN THE DIVISION CATEGORY.		Highway	Safety	12	Charlotte Regional TPO, Greater Hickory MPO	W-5212DIV	Division 12	HSIP	2020	\$50,000			2020	\$2,500,000			\$2,550,000	IN PROGRESS.

March Marc				BASIC PROJECT INFORMATION	N										FISC	CAL YEAR PROJECT PHA	ASE SCHEDULED TO	START				
March Marc	COUNTY(S)	ROUTE/CITY		DESCRIPTION		MODE	FUNDING PROGRAM	DIVISION(S)	MPOs/RPOs	PROJECT ID		(SEE FUNDING SOURCES TAB FOR	PROJECTED	FUNDS NEEDED FOR	PROJECTED	FUNDS NEEDED	PROJECTED	FUNDS NEEDED FOR	SCHEDULE FOR	FUNDS FOR OTHER		COMMENT
Many Market Mark	IREDELL	SR 1303 (PERTH ROAD)	NCDOT		0.5	Highway	Safety	12	Charlotte Regional TPO	W-5212JA	Division 12	BGANY, BGDA, S(M)	2020	\$25,000			2022	\$125,000			\$150,000	
Mary Control Mary	IREDELL	SR 1303 (PERTH ROAD)	NCDOT	(CORNELIUS ROAD) AND SR 1303 (PERTH ROAD)	0.5	Highway	Safety	12	Charlotte Regional TPO	W-5212JB	Division 12	BGANY, S(M)	2022	\$125,000			2023	\$1,091,000			\$1,216,000	
Marie Mari	GASTON		NCDOT	SOUTH OF (ST MARK'S CHURCH ROAD) TO NORTH OF NC 275 - CONSTRUCT SAFETY IMPROVEMENTS, INCLUDING		Highway	Safety	12	Gaston-Cleveland-Lincoln MPO	W-5212N	Region F	Т					2021	\$12,750,000			\$12,750,000	\$9.912 M FOR CONSTRUCTION, PAYBACK FY
March Marc	GASTON, IREDELL, CATAWBA	VARIOUS	NCDOT	LIGHTING IMPROVEMENTS AT SELECTED LOCATIONS IN		Highway	Safety	12	Charlotte Regional TPO, Greater	W-5212REG	Region F											
March Marc	GASTON	NC 274	NCDOT		0.5	Highway	Safety	12	Gaston-Cleveland-Lincoln MPO	W-5601R	Region F	HSIP					2023	\$90,000			\$90,000	
Maria Mari	IREDELL	NC 150	NCDOT		0.5	Highway	Safety	12	Charlotte Regional TPO	W-5601U	Region F	HSIP	2022	\$472,000			2024	\$1,150,000			\$1,622,000	RIGHT-OF-WAY IN PROGRESS.
Process Proc	ALEXANDER, CATAWBA, CLEVELAND, GASTON, IREDELL, LINCOLN	VARIOUS	NCDOT			Highway	Safety	12	Greater Hickory MPO, Charlotte	W-5712												IN PROGRESS
March Marc	CATAWBA, CLEVELAND, GASTON, IREDELL, LINCOLN	VARIOUS	NCDOT			Highway	Safety	12	Greater Hickory MPO, Charlotte	W-5712DIV	Division 12	HSIP	2020	\$120,000			2020	\$720,000			\$840,000	IN PROGRESS.
Part Part	LINCOLN	SR 1003 (BUFFALO SHOALS ROAD)	NCDOT		0.5	Highway	Safety	12	Gaston-Cleveland-Lincoln MPO	W-5712R	Division 12	HSIP	2024	\$42,000	2024	\$5,000	2025	\$800,000			\$847,000	
Section Sect	ALEXANDER, CATAWBA, CLEVELAND, GASTON, IREDELL, LINCOLN	VARIOUS	NCDOT	SAFETY IMPROVEMENTS AT VARIOUS LOCATIONS.		Highway	Safety	12	Greater Hickory MPO, Charlotte	W-5712REG	Region F	HSIP	2020	\$120,000			2020	\$720,000			\$840,000	IN PROGRESS.
15000000000000000000000000000000000000	CATAWBA, CLEVELAND, GASTON, IREDELL, LINCOLN	VARIOUS	NCDOT			Highway	Safety	12	Greater Hickory MPO, Charlotte	W-5712SW		HSIP	2020	\$160,000			2020	\$960,000			\$1,120,000	IN PROGRESS.
2000 1 1 1 1 1 1 1 1 1 1 1 1 1 1 1 1 1 1	CLEVELAND	NC 150	NCDOT	CLEVELAND COUNTY LINE TO MILEPOST 1.2. CONSTRUCT		Highway	Safety	12	Gaston-Cleveland-Lincoln MPO	W-5712U	Region F	HSIP					2025	\$625,000			\$625,000	
March Marc	ALEXANDER, CATAWBA, CLEVELAND, GASTON, IREDELL, LINCOLN	VARIOUS	NCDOT			Highway	Safety	12	Greater Hickory MPO, Charlotte	W-5812												ENGINEERING ONLY. INDIVIDUAL PROJECTS AND FUNDING TO BE REQUESTED IN THE
Section Sect	IREDELL	I-40/I-77	NCDOT		1	Highway	STI (Prioritization)	12	Charlotte Regional TPO	I-3819												\$10M FOR CONSTRUCTION, PAYBACK FY 2012-2023
March Marc	IREDELL	I-40/I-77	NCDOT	FINAL I-40/I-77 INTERCHANGE IMPROVEMENTS	1	Highway	STI (Prioritization)	12	Charlotte Regional TPO	I-3819B		Т					2019	\$358,665,000			\$358,665,000	FUNDING ALSO TONE FOR CONCERNICATION
MINISTRATION Processing P	IREDELL, MECKLENBURG	I-77	NCDOT		23	Highway	STI (Prioritization)	10, 12	Charlotte Regional TPO	I-4750												FUNDING FOR I-4750 AA INCLUDED IN I-5405
AST MCDOT PS(1) SEE SOURCE S	IREDELL, MECKLENBURG	1-77	NCDOT	(EXIT 36). CONSTRUCT ONE ADDITIONAL LANE IN EACH		Highway	STI (Prioritization)	10, 12	Charlotte Regional TPO	I-4750AB	Not Funded	NHP	NOT FUNDED	\$10,500,000	NOT FUNDED	\$675,000	NOT FUNDED	\$133,000,000	NOT FUNDED		\$144,175,000	
ALICATION Part ALICATION Part ALICATION ALICATIC	GASTON	I-85	NCDOT	I-85/US 321. GEOMETRIC SAFETY IMPROVEMENTS TO	0.17	Highway	STI (Prioritization)	12	Gaston-Cleveland-Lincoln MPO	I-5000												UNDER CONSTRUCTION
SASTON LESS AND SATION LESS AN	CATAWBA	1-40	NCDOT		1	Highway	STI (Prioritization)	12	Greater Hickory MPO	I-5716		NHP					2026	\$8,500,000			\$8,500,000	RIGHT-OF-WAY IN PROGRESS
ASTON, CLEVELAND RS	GASTON	I-85	NCDOT	US 321 TO NC 273. WIDEN TO EIGHT LANES.	9.8	Highway	STI (Prioritization)	12	Gaston-Cleveland-Lincoln MPO	I-5719		DP, NHP, T, T(M)	2025	\$56,500,000	2025	\$72,600,000	2025	\$796,100,000			\$925,200,000	PREVIOUSLY FUNDED UNDER I-5713 (COX ROAD INTERCHANGE IMPROVEMENTS). GARVEE BOND FUNDING: \$60M FOR ROW, \$163M FOR CONSTRUCTION (2 SALES). DP FUNDING REPRESENTS FEDERAL 2022 INFRA
ASTON, CLEVELAND 1-85 NCDOT 1-85 CORRIDOR 27.61 Highway STI (Prioritization) 12 Gaston-Cleveland-Lincoln MPO 1-57198 Mobility DP, 1 South CARQUINA STATE LINE TO NC 273. INSTALL AND IMPLEMENT INSTITUTION SYSTEM COMPONENTS INCLUDING ACTIVE TRAFFIC	GASTON, CLEVELANE	D I-85	NCDOT	AND FLOOD WARNING SYSTEM ALONG THE I-85 CORRIDOR.		Highway	STI (Prioritization)	12	Gaston-Cleveland-Lincoln MPO	I-5719A	Mobility	DP, T							2024	\$200,000	\$200,000	DP REPRESENTS 2022 INFRA GRANT.
SASTON, CLEVELAND 1-85 NCDOT IMPLEMENT INTELLIGENT TRANSPORTATION SYSTEM COMPONENTS INCLUDING ACTIVE TRAFFIC MANAGEMENT, STATEWIDE 10.16 Highway STI (Prioritization) 12 Gaston-Cleveland-Lincoln MPO 1-5719C Statewide Mobility DP, T 2025 \$21,170,000 PREPRESENTS 2022 INFRA GRANT.	GASTON, CLEVELAND	D I-85	NCDOT		E 27.61	Highway	STI (Prioritization)	12	Gaston-Cleveland-Lincoln MPO	I-5719B		DP, T					2025	\$700,000			\$700,000	DP REPRESENTS 2022 INFRA GRANT.
REDELL I-// NCOUT SEPARATION TO INTERCHANGE. 1 nighway STI (Prioritization) 12 Charlotte Regional IPO I-5962 Mobility NRP, O 2027 \$5,000,000 2029 \$56, 102,000 MOORESVILLE SASTON CLEVELAND Lass ACTION CLEVELAND LASS ACTION CLEV	GASTON, CLEVELANE) I-85	NCDOT	IMPLEMENT INTELLIGENT TRANSPORTATION SYSTEM COMPONENTS INCLUDING ACTIVE TRAFFIC MANAGEMENT, INCIDENT MANAGEMENT, STATEWIDE RESILIENCE, BROADBAND (SOUTH CAROLINA STATE LINE TO US 74), CONNECTED VEHICLE TECHNOLOGY, AND	10.16	Highway	STI (Prioritization)	12	Gaston-Cleveland-Lincoln MPO	I-5719C		DP, T					2025	\$21,170,000			\$21,170,000	DP REPRESENTS 2022 INFRA GRANT.
ASTON CLEVELAND LAS NCOOT SOUTH CAROLINA STATE LINE TO US 321. ADD 17.1 Highway STI (Prioritization) 12 Gaston-Cleveland Lines Dec. 10.1 Highway STI (Prioritization) 13 Gaston-Cleveland Lines Dec. 10.1 Highway STI (Prioritization) 14 Gaston-Cleveland Lines Dec. 10.1 Highway STI (Prioritization) 15 Gaston-Cleveland Lines Dec. 10.1 Highway STI (Prioritization) 15 Gaston-Cleveland Lines Dec. 10.1 Highway STI (Prioritization) 15 Gaston-Cleveland Lines Dec. 10.1 Highway STI (Prioritization) 15 Gaston-Cleveland Lines Dec. 10.1 Highway STI (Prioritization) 15 Gaston-Cleveland Lines Dec. 10.1 Highway STI (Prioritization) 15 Gaston-Cleveland Lines Dec. 10.1 Highway STI (Prioritization) 15 Gaston-Cleveland Lines Dec. 10.1 Highway STI (Prioritization) 15 Gaston-Cleveland Lines Dec. 10.1 Highway STI (Prioritization) 15 Gaston-Cleveland Lines Dec. 10.1 Highway STI (Prioritization) 15 Gaston-Cleveland Lines Dec. 10.1 Highway STI (Prioritization) 15 Gaston-Cleveland Lines Dec. 10.1 Highway STI (Prioritization) 15 Gaston-Cleveland Lines Dec. 10.1 Highway STI (Prioritization) 15 Gaston-Cleveland Lines Dec. 10.1 Highway STI (Prioritization) 15 Gaston-Cleveland Lines Dec. 10.1 Highway STI (Prioritization) 15 Gaston-Cleveland Lines Dec. 10.1 Highway STI (Prioritization) 15 Gaston-Cleveland Lines Dec. 10.1 Highway STI (Prioritization) 15 Gaston-Cleveland Lines Dec. 10.1 Highway STI (Prioritization) 15 Gaston-Cleveland Lines Dec. 10.1 Highway STI (Prioritization) 15 Gaston-Cleveland Lines Dec. 10.1 Highway STI (Prioritization) 15 Gaston-Cleveland Lines Dec. 10.1 Highway STI (Prioritization) 15 Gaston-Cleveland Lines Dec. 10.1 Highway STI (Prioritization) 15 Gaston-Cleveland Lines Dec. 10.1 Highway STI (Prioritization) 15 Gaston-Cleveland Lines Dec. 10.1 Highway STI (Prioritization) 15 Gaston-Cleveland Lines Dec. 10.1 Highway STI (Prioritization) 15 Gaston-Cleveland Lines Dec. 10.1 Highway STI (Prioritization) 15 Gaston-Cleveland Lines Dec. 10.1 Highway STI (Prioritization) 15 Gaston-Cleveland Lines Dec. 10.1 Highway STI (Prioritizat	IREDELL	I-77	NCDOT		1	Highway	STI (Prioritization)	12	Charlotte Regional TPO	I-5962		NHP, O	2027	\$3,000,000	2027	\$500,000	2029	\$36,102,000			\$39,602,000)
	GASTON CLEVELAND	1-85	NCDOT	SOUTH CAROLINA STATE LINE TO US 321. ADD	17 1	Highway	STI (Prioritization)	17	Gaston-Cleveland-Lincoln MPO	1-5085	iviodility			+		1			1	1		INIOONESVILLE

			BASIC PROJECT INFORMATION	ı										FISC	CAL YEAR PROJECT PH	ASE SCHEDULED TO S	START				
COUNTY(S)	ROUTE/CITY	RESPONSIBLE AGENCY	DESCRIPTION	LENGTH (MILES)	MODE	FUNDING PROGRAM	DIVISION(S)	MPOs/RPOs	PROJECT ID	STI CATEGORY FUNDED	FUNDING SOURCE (SEE FUNDING SOURCES TAB FOR MORE INFO)	RIGHT-OF-WAY PROJECTED SCHEDULE	TOTAL REMAINING FUNDS NEEDED FOR RIGHT-OF-WAY	UTILITIES PROJECTED SCHEDULE	TOTAL REMAINING FUNDS NEEDED FOR UTILITIES	CONSTRUCTION PROJECTED SCHEDULE	TOTAL REMAINING FUNDS NEEDED FOR CONSTRUCTION	PROJECTED SCHEDULE FOR OTHER ACTIVITIES	TOTAL REMAINING FUNDS FOR OTHER ACTIVITIES	TOTAL REMAINING FUNDS NEEDED	COMMENT
CLEVELAND, GASTON	l I-85	NCDOT	SOUTH CAROLINA STATE LINE TO US 74	10.15	Highway	STI (Prioritization)	12	Gaston-Cleveland-Lincoln MPO	I-5985A	Statewide Mobility	NHP	FUNDED FOR PRELIMINARY ENGINEERING ONLY	\$3,200,000	FUNDED FOR PRELIMINARY ENGINEERING ONLY	\$3,500,000	FUNDED FOR PRELIMINARY ENGINEERING ONLY	\$150,300,000			\$157,000,000	
GASTON	I-85	NCDOT	US 74 TO US 321	6.92	Highway	STI (Prioritization)	12	Gaston-Cleveland-Lincoln MPO	I-5985B	Statewide Mobility	NHP	FUNDED FOR PRELIMINARY ENGINEERING ONLY	\$8,800,000	FUNDED FOR PRELIMINARY ENGINEERING ONLY	\$4,900,000	FUNDED FOR PRELIMINARY ENGINEERING ONLY	\$219,400,000			\$233,100,000	
CATAWBA	1-40	NCDOT	US 321 TO NC 16. WIDEN TO SIX LANES.	9	Highway	STI (Prioritization)	12	Greater Hickory MPO	I-5991												
CATAWBA	1-40	NCDOT	US 321 TO SR 1476 (FAIRGROVE CHURCH ROAD). WIDEN TO SIX LANES.	5.29	Highway	STI (Prioritization)	12	Greater Hickory MPO	I-5991A	Statewide Mobility	NHP			FUNDED FOR PRELIMINARY ENGINEERING ONLY	\$600,000	FUNDED FOR PRELIMINARY ENGINEERING ONLY	\$69,299,000			\$69,899,000	
CATAWBA	I-40	NCDOT	SR 1476 (FAIRGROVE CHURCH ROAD) TO NC 16. WIDEN TO SIX LANES.		Highway	STI (Prioritization)	12	Greater Hickory MPO	I-5991B	Not Funded	NHP	NOT FUNDED	\$4,600,000	NOT FUNDED		NOT FUNDED	\$85,000,000	NOT FUNDED		\$89,600,000	
LINCOLN, GASTON	NC 150	NCDOT	NC 279 AT CHERRYVILLE TO RELOCATED US 321. WIDEN TO MULTI-LANES, PART ON NEW LOCATION.	12.6	Highway	STI (Prioritization)	12	Gaston-Cleveland-Lincoln MPO	R-0617	Region F											
LINCOLN	NC 150	NCDOT	WEST OF INDIAN CREEK TO US 321 AT LINCOLNTON.		Highway	STI (Prioritization)	12	Gaston-Cleveland-Lincoln MPO	R-0617BB	Not Funded	T	NOT FUNDED	\$5,300,000	NOT FUNDED	\$2,500,000	NOT FUNDED	\$40,900,000	NOT FUNDED		\$48,700,000	
LINCOLN	NC 150	NCDOT	US 321 AT LINCOLNTON TO US 321 BYPASS.	2.04	Highway	STI (Prioritization)	12	Gaston-Cleveland-Lincoln MPO	R-0617C	Not Funded	T	NOT FUNDED	\$600,000	NOT FUNDED	\$3,900,000	NOT FUNDED	\$71,600,000	NOT FUNDED		\$76,100,000	
CATAWBA, IREDELL, LINCOLN	NC 150	NCDOT	RELOCATED NC 16 (STIP PROJECT R-2206) TO US 21. WIDEN TO MULTI-LANES.	14.8	Highway	STI (Prioritization)	12	Greater Hickory MPO, Charlotte Regional TPO, Gaston-Cleveland- Lincoln MPO	R-2307												SEGMENT B INCORPORATES WORK PREVIOUSLY UNDER I-5717.
CATAWBA, LINCOLN	NC 150	NCDOT	RELOCATED NC 16 (STIP PROJECT R-2206) TO EAST OF SR 1840 (GREENWOOD ROAD). WIDEN TO 4-LANES WITH A BYPASS OF THE TERRELL HISTORIC DISTRICT.		Highway	STI (Prioritization)	12	Greater Hickory MPO, Gaston- Cleveland-Lincoln MPO	R-2307A	Region F	BGLT5, T	2027	\$92,259,000	2027	\$17,800,000	2030	\$115,901,000			\$225,960,000	BUILD NC BOND FUNDING: \$15.961 M FOR RIGHT-OF-WAY, PAYBACK FY 2027-2040 (FY 2026 / YR 8 SALE), BUILD NC BOND FUNDING: \$18.736M FOR RIGHT-OF-WAY, PAYBACK FY 2028-2042 (FY 2028 / YR 10 SALE)
IREDELL, CATAWBA	NC 150	NCDOT	EAST OF SR 1840 (GREENWOOD ROAD) IN CATAWBA COUNTY TO WEST OF SR 1303/SR 1180 (PERTH ROAD/DOOLIE ROAD) IN IREDELL COUNTY. WIDEN TO 4-LANES. SR 1383/SR 1180 TO US 21 IN IREDELL COUNTY. WIDEN TO 6-LANES.	6.9	Highway	STI (Prioritization)	12	Charlotte Regional TPO, Greater Hickory MPO	R-2307B	Region F	NHP, S(M)					2025	\$164,499,000			\$164,499,000	RIGHT-OF-WAY IN PROGRESS. \$5M IN STBG- DA FUNDS SWITCHED WITH \$5M NHP AS PART OF FUND SWAP.
IREDELL	NC 150	NCDOT	GOOD LUCK LANE TO MORRISON PLANTATION PARKWAY EXTEND EASTBOUND RIGHT AND THROUGH LANE.	0.28	Highway	STI (Prioritization)	12	Charlotte Regional TPO	R-2307BA	Region F	Т					2023	\$1,600,000			\$1,600,000	UNDER CONSTRUCTION.
IREDELL	US 21 - NC 115	NCDOT	CEDAR LANE IN TROUTMAN TO BARIUM LANE IN BARIUM SPRINGS. WIDEN TO MULTI-LANES.	1.26	Highway	STI (Prioritization)	12	Charlotte Regional TPO	R-2522	Region F	т	FUNDED FOR PRELIMINARY ENGINEERING ONLY	\$14,900,000	FUNDED FOR PRELIMINARY ENGINEERING ONLY	\$3,100,000	FUNDED FOR PRELIMINARY ENGINEERING ONLY	\$16,800,000			\$34,800,000	
CLEVELAND	US 74 (SHELBY BYPASS)	NCDOT	FOUR LANE DIVIDED FREEWAY ON NEW LOCATION.	18.6	Highway	STI (Prioritization)	12	Gaston-Cleveland-Lincoln MPO	R-2707												
CLEVELAND	US 74 SHELBY BYPASS	NCDOT	EAST OF NC 226 TO EAST OF NC 150. GRADING, STRUCTURES, AND PAVING.	5.42	Highway	STI (Prioritization)	12	Gaston-Cleveland-Lincoln MPO	R-2707C	Region F	Т					2020	\$40,335,000	2021	\$75,000	\$40,410,000	UNDER CONSTRUCTION. BUILD NC BOND FUNDING: \$56,071 FOR PE, PAYBACK 2021- 2035 (FY 2021 / YR 2&3 SALE); \$11.336M FOR CON, PAYBACK FY 2020-2034 (FY 2019 / YR1 SALE); \$19.996M FOR CON, PAYBACK 2021-2035 (YR 2&3 SALE).
CLEVELAND	US 74 SHELBY BYPASS	NCDOT	EAST OF NC 150 TO EXISTING US 74 WEST OF SR 2238 (LONG BRANCH ROAD). GRADING, STRUCTURE, PAVING.	4.26	Highway	STI (Prioritization)	12	Gaston-Cleveland-Lincoln MPO	R-2707D	Region F	т	2019	\$20,684,000			2024	\$115,550,000			\$136,234,000	RIGHT-OF-WAY IN PROGRESS. R-2707D: BUILD NC BOND FUNDING: \$1M FOR RIGHT- OF-WAY, PAYBACK FY 2022-2036 (FY 2022 / YR 4 SALE); \$50.0M FOR CONSTRUCTION, PAYBACK FY 2024-2038 (FY 2024 / YR 6 SALE)
CLEVELAND	US 74 SHELBY BYPASS	NCDOT	US 74 WEST OF SR 2238 (LONG BRANCH ROAD) TO WEST OF SR 1001 (STONEY POINT ROAD). GRADING, STRUCTURES, PAVING.	3.03	Highway	STI (Prioritization)	12	Gaston-Cleveland-Lincoln MPO	R-2707E	Region F	Т	2019	\$35,790,000	2023	\$5,300,000					\$41,090,000	RIGHT-OF-WAY IN PROGRESS. BUILD NC BOND FUNDING: \$1M FOR RIGHT-OF-WAY, PAYBACK FY 2022-2036 (FY 2022 / YR 4 SALE). R-2707E CONSTRUCTION FUNDED UNDER R-2707D.
CATAWBA	NC 16	NCDOT	SR 1895 TO SR 1800 SOUTHEAST OF NEWTON. WIDEN TO FOUR LANES.	9.1	Highway	STI (Prioritization)	12	Greater Hickory MPO	R-3100				'			'					
CATAWBA	NC 16	NCDOT	SR 1895 (TOWER ROAD) TO SR 1814 (CALDWELL ROAD)	4.41	Highway	STI (Prioritization)	12	Greater Hickory MPO	R-3100A	Division 12	Т					2021	\$42,510,000			\$42,510,000	COMPLETE; BUILD NC BOND FUNDING: \$33.028 M FOR CONSTRUCTION, PAYBACK FY 2021-2035 (FY 2021 / YR 2&3 SALE).
CATAWBA	NC 16	NCDOT	SR 1814 (CALDWELL ROAD) TO SR 1801 (CLAREMONT	3.75	Highway	STI (Prioritization)	12	Greater Hickory MPO	R-3100B	Division 12									1		COMPLETE.
ALEXANDER, CATAWBA	NC 127	NCDOT	ROAD) SR 1400 (CLONINGER MILL ROAD) TO SR 1156 (RICHEY ROAD). INCLUDES CONSTRUCTION OF RIGHT TURN LANE ON NC 127 AT SR 1146 (BETHLEHEM SCHOOL ROAD) (FORMERLY U-6040). UPGRADE TWO LANES AND PROVIDE SOME MULTI-LANE CURB AND GUTTER.		Highway	STI (Prioritization)	12	Greater Hickory MPO	R-3603												
ALEXANDER, CATAWBA	NC 127	NCDOT	SR 1400 (CLONINGER MILL ROAD) TO SR 1156 (RICHEY ROAD).	3.67	Highway	STI (Prioritization)	12	Greater Hickory MPO	R-3603A	Division 12	Т	2025	\$26,900,000	2025	\$100,000	2026	\$55,100,000			\$82,100,000	INCLUDES CONSTRUCTION OF RIGHT TURN LANE ON NC 127 AT SR 1146 (BETHLEHEM SCHOOL ROAD) (FORMERLY U-6040).
IREDELL	SR 1100 (BRAWLEY SCHOOL ROAD)	NCDOT	SR 1177 (CHUCKWOOD ROAD) TO US 21. WIDEN TO MULTI-LANES WITH INTERCHANGE AT I-77.	5.9	Highway	STI (Prioritization)	12	Charlotte Regional TPO	R-3833												\$890,000 CONTRIBUTION FROM TOWN OF MOORESVILLE.
IREDELL	SR 1100 (BRAWLEY SCHOOL ROAD)	NCDOT	I-77 TO US 21	1	Highway	STI (Prioritization)	12	Charlotte Regional TPO	R-3833C	Division 12	L, T	2019	\$5,210,000			2024	\$34,705,000			\$39,915,000	RIGHT-OF-WAY IN PROGRESS. BUILD NC BOND FUNDING: \$14.7M FOR CONSTRUCTION, PAYBACK FY 2024-2038 (FY 2024 / YR 6 SALE).

			BASIC PROJECT INFORMATION	N										FISC	CAL YEAR PROJECT PHA	SE SCHEDULED TO S	TART				
COUNTY(S)	ROUTE/CITY	RESPONSIBLE AGENCY	DESCRIPTION	LENGTH (MILES)	MODE	FUNDING PROGRAM	DIVISION(S)	MPOs/RPOs	PROJECT ID	STI CATEGORY FUNDED	FUNDING SOURCE (SEE FUNDING SOURCES TAB FOR MORE INFO)	RIGHT-OF-WAY PROJECTED SCHEDULE	TOTAL REMAINING FUNDS NEEDED FOR RIGHT-OF-WAY	UTILITIES PROJECTED SCHEDULE	TOTAL REMAINING FUNDS NEEDED FOR UTILITIES	CONSTRUCTION PROJECTED SCHEDULE	TOTAL REMAINING FUNDS NEEDED FOR CONSTRUCTION	PROJECTED SCHEDULE FOR OTHER ACTIVITIES	TOTAL REMAINING FUNDS FOR OTHER ACTIVITIES	TOTAL REMAINING FUNDS NEEDED	COMMENT
CLEVELAND	US 74	NCDOT	SR 1168 (LATTIMORE ROAD) INTERSECTION. UPGRADE A GRADE INTERSECTION TO INTERCHANGE AND UPGRADE US 74 TO FULL CONTROL OF ACCESS FROM WEST OF US 74 BUSINESS (ELLENBORO ROAD) TO EAST OF BRIDGES 44 AND 49 OVER SANDY RUN.	1.35	Highway	STI (Prioritization)	12	Gaston-Cleveland-Lincoln MPO	R-4045	Region F	DP, T	2023	\$16,000,000	2023	\$5,600,000	2023	\$55,940,000			\$77,540,000	DP REPRESENTS FEDERAL INFRA GRANT FUNDS. TOTAL AWARD AMOUNT = \$23,240,000. PROJECT TO BE LET WITH BR- 0012. DESIGN-BUILD PROJECT. UNDER CONSTRUCTION.
IREDELL	SR 1109 (WILLIAMSON ROAD)	NCDOT	I-77 TO NC 150. WIDEN TO FOUR LANES.	3.2	Highway	STI (Prioritization)	12	Charlotte Regional TPO	R-5100												COORDINATE WITH U-5817.
IREDELL	SR 1109 (WILLIAMSON ROAD)	NCDOT	I-77 TO SR 1100 (BRAWLEY SCHOOL ROAD). WIDEN TO FOUR LANES.	2.35	Highway	STI (Prioritization)	12	Charlotte Regional TPO	R-5100A	Division 12	Т	2020	\$8,850,000	2022	\$5,300,000	2026	\$56,899,000	2020	\$600,000	\$71,649,000	RIGHT-OF-WAY IN PROGRESS, BUILD NC BOND FUNDING: \$466,370 FOR PE, PAYBACK FY 2020-2034 (FY 2019/NR 1 SALE); \$142,461 FOR ROW, PAYBACK FY 2020-2034 (FY 2019/YR 1 SALE); \$3M FOR ROW, PAYBACK FY 2022-2036 (FY 2022/YR 4 SALE).
	SR 1109 (WILLIAMSON ROAD)	NCDOT	SR 1100 (BRAWLEY SCHOOL ROAD) TO NC 150. WIDEN TO FOUR LANES.	0.87	Highway	STI (Prioritization)	12	Charlotte Regional TPO	R-5100B	Division 12	BGANY, T	2019	\$9,515,000		\$1,300,000		\$5,900,000				RIGHT-OF-WAY IN PROGRESS; BUILD NC BOND FUNDING: \$347,148 FOR ROW, PAYBACK FY 2020-2034 (FY 2019/YR 1 SALE); \$2M FOR ROW, PAYBACK FY 2022-2036 (FY 2022/YR 4 SALE).
CATAWBA	SR 1005 (STARTOWN ROAD)	NCDOT	US 70 TO NC 10. WIDEN TO MULTI-LANES. INTERSECTION OF US 21 AND SR 2375 (HOUSTON	4.62	Highway	STI (Prioritization)	12	Greater Hickory MPO	R-5113	Division 12	Т	2028	\$38,600,000	2028	\$9,700,000	2031	\$42,600,000			\$90,900,000	
IREDELL	US 21	NCDOT	ROAD)/SR 1312 (FLOWER HOUSE ROAD). REALIGN AND SIGNALIZE.	0.5	Highway	STI (Prioritization)	12	Charlotte Regional TPO	R-5711	Region F	Т					2025	\$2,950,000			\$2,950,000	RIGHT-OF-WAY IN PROGRESS
LINCOLN	NC 16 BUSINESS	NCDOT	INTERSECTION OF NC 16 BUSINESS AND SR 1439 (UNITY CHURCH ROAD)/SR 1387 (TRIANGLE CIRCLE). ADD TURN LANES.	0.5	Highway	STI (Prioritization)	12	Gaston-Cleveland-Lincoln MPO	R-5712	Region F	Т					2025	\$2,300,000			\$2,300,000	RIGHT-OF-WAY IN PROGRESS
CLEVELAND	US 74	NCDOT	US 74 BUSINESS TO NC 226. CONSTRUCT ACCESS MANAGEMENT IMPROVEMENTS.	5.96	Highway	STI (Prioritization)	12	Gaston-Cleveland-Lincoln MPO	R-5713	Region F	NHP					2031	\$3,200,000			\$3,200,000	
MECKLENBURG, LINCOLN	NC 73	NCDOT	NC 16 IN LINCOLN COUNTY TO SR 5544 (WEST CATAWBA AVENUE) IN MECKLENBURG COUNTY. WIDEN TO MULTI- II ANES		Highway	STI (Prioritization)	10, 12	Charlotte Regional TPO, Gaston- Cleveland-Lincoln MPO	R-5721												COORDINATE WITH U-5765.
LINCOLN, MECKLENBURG	NC 73	NCDOT	NC 16 TO VANCE ROAD EXTENSION/BEATTIES FORD	5.57	Highway	STI (Prioritization)	10, 12	Gaston-Cleveland-Lincoln MPO, Charlotte Regional TPO	R-5721A	Region E, F	Т	2026	\$46,399,000	2026	\$10,400,000	2029	\$102,002,000			\$158,801,000	
ALEXANDER	NC 16	NCDOT	INTERSECTION OF NC 16 AND SR 1609 (COUNTY HOME ROAD). CONSTRUCT INTERSECTION IMPROVMENTS.	0.5	Highway	STI (Prioritization)	12	Greater Hickory MPO	R-5762	Division 12	Т	2022	\$120,000			2023	\$879,000			\$999,000	UNDER CONSTRUCTION.
			EAST SIDE THOROUGHFARE (MCDONALD PARKWAY), US																		STBG-DA FUNDS (W/ STATE MATCH) AS A
	HICKORY	NCDOT	70-321 TO NC 127. MULTI-LANES, PART ON NEW LOCATION. SR 1453 (SPRINGS ROAD) TO NC 127. WIDEN TO MULTI-	6.6	Highway	STI (Prioritization)	12	Greater Hickory MPO	U-2307												RESULT OF FUNDING SWAP WITH EB-5911.
CATAWBA	MCDONALD PARKWAY	NCDOT	LANES.	3.19	Highway	STI (Prioritization)	12	Greater Hickory MPO	U-2307B	Division 12	BGANY, S(M), T	2025	\$22,600,000	2025	\$9,800,000	2028	\$41,999,000			\$74,399,000	
GASTON	NC 279	NCDOT	NC 7 TO WEST OF NC 275 IN DALLAS. WIDEN TO MULTI- LANES.	3.6	Highway	STI (Prioritization)	12	Gaston-Cleveland-Lincoln MPO	U-2523	Region F											
GASTON	NC 279	NCDOT	NORTH OF SR 2275 (ROBINSON-CLEMMER ROAD) TO WEST OF NC 275 IN DALLAS.	1.94	Highway	STI (Prioritization)	12	Gaston-Cleveland-Lincoln MPO	U-2523B	Region F	BGANY	2026	\$12,500,000	2026	\$2,300,000	2028	\$20,200,000			\$35,000,000	INCLUDES IMPROVEMENTS AT NC 279 (LOWER DALLAS HIGHWAY) AND NC 275 (DALLAS STANLEY HIGHWAY) INTERSECTION (FORMERLY U-5778).
CATAWBA	NC 127	NCDOT	WIDEN NC 127 TO MULTI-LANES, SR 1132 TO SR 1008. UPGRADE AND EXTEND SR 1213 (CURRENTLY NC 127), PROPOSED US 321-NC 127 INTERCHANGE TO NORTH OF SR 1182.	4.5	Highway	STI (Prioritization)	12	Greater Hickory MPO	U-2530												
CATAWBA	NC 127	NCDOT	SR 1132 (HUFFMAN FARM ROAD) TO SR 1008 (ZION CHURCH ROAD).	3.14	Highway	STI (Prioritization)	12	Greater Hickory MPO	U-2530A	Division 12	T	2025	\$23,900,000	2025	\$3,800,000	2027	\$25,499,000			\$53,199,000	
CLEVELAND	US 74 (DIXON BOULEVARD)	NCDOL	NC 150 (DEKALB STREET) INTERSECTION. CONSTRUCT INTERCHANGE.	1	Highway	STI (Prioritization)	12	Gaston-Cleveland-Lincoln MPO	U-2567	Statewide Mobility	Т	FUNDED FOR PRELIMINARY ENGINEERING ONLY		FUNDED FOR PRELIMINARY ENGINEERING ONLY		FUNDED FOR PRELIMINARY ENGINEERING ONLY	\$25,200,000			\$48,100,000	TO BE LET WITH U-5929
GASTON	NC 273 (SOUTH MAIN STREET)	NCDOT	TUCKASEEGEE ROAD (AT BEATTY DRIVE) TO HIGHLAND STREET (AT A & E DRIVE) IN MOUNT HOLLY. WIDEN TO FOUR-LANES DIVIDED.	1.1	Highway	STI (Prioritization)	12	Gaston-Cleveland-Lincoln MPO	U-3633	Region F	Т					2021	\$6,315,000			\$6,315,000	COMPLETE; BUILD NC BOND FUNDING: \$4.910 M FOR CONSTRUCTION, PAYBACK FY 2021-2035 (FY 2021 / YR 2&3 SALE).PROJECT INCORPORATES WORK PREVIOUSLY UNDER EB-5746
CALDWELL, CATAWBA, BURKE	US 321	NCDOT	NORTH OF US 70 IN HICKORY TO SR 1933 (SOUTHWEST BOULEVARD). WIDEN TO SIX LANES.	13.3	Highway	STI (Prioritization)	11, 12, 13	Greater Hickory MPO	U-4700												INCLUDES B-4450.
CATAWBA, CALDWELL, BURKE	US 321	NCDOT	NORTH OF US 70 IN HICKORY TO US 321A	3.35	Highway	STI (Prioritization)	11, 12, 13	Greater Hickory MPO	U-4700A	Statewide Mobility	L, NHP, S(M)	2021	\$88,015,000			2026	\$276,229,000			\$364,244,000	RIGHT-OF-WAY IN PROGRESS. GARVEE BOND FUNDING: \$45M FOR RIGHT-OF-WAY, PAYBACK FY 2021-2035
CLEVELAND	US 74 BUSINESS (MARION STREET)	NCDOT	INTERSECTION OF US 74 BUSINESS (MARION STREET) AND NC 150 (CHERRYVILLE ROAD). REALIGN INTERSECTION.	0.5	Highway	STI (Prioritization)	12	Gaston-Cleveland-Lincoln MPO	U-5775	Region F	L, T					2022	\$10,366,000			\$10,366,000	UNDER CONSTRUCTION: \$300,000 FROM CITY OF SHELBY
CATAWBA	NC 127	NCDOT	1ST AVENUE SE TO 2ND AVENUE SE. ADD TURN LANES.		Highway	STI (Prioritization)	12	Greater Hickory MPO	U-5777	Region F	Т	2019	\$2,150,000			2025	\$3,951,000			\$6,101,000	RIGHT-OF-WAY IN PROGRESS
IREDELL	NC 115	NCDOT	SR 1645 (OLD WILKESBORO ROAD) TO HARTNESS ROAD. WIDEN TO MULTI-LANES.	0.91	Highway	STI (Prioritization)	12	Charlotte Regional TPO	U-5779	Region F	Т	FUNDED FOR PRELIMINARY ENGINEERING ONLY	\$6,400,000	FUNDED FOR PRELIMINARY ENGINEERING ONLY	\$9,100,000	FUNDED FOR PRELIMINARY ENGINEERING ONLY	\$22,098,000			\$37,598,000	
IREDELL	NC 150	NCDOT	INTERSECTION OF NC 150 AND SR 2399 (WIGGINS ROAD) REALIGN INTERSECTION.	0.5	Highway	STI (Prioritization)	12	Charlotte Regional TPO	U-5780	Region F	Т	2019	\$550,000			2024	\$1,450,000			\$2,000,000	RIGHT-OF-WAY IN PROGRESS. PROJECT TO BE LET WITH W-5601U.
IREDELL	US 21	NCDOT	SR 1933 TO FORT DOBBS ROAD. WIDEN TO FOUR LANES AND REALIGN OFFSET INTERSECTIONS OF SR 1922 AND S 2171.		Highway	STI (Prioritization)	12	Charlotte Regional TPO	U-5799	Region F	Т	2020	\$22,360,000	2023	\$4,000,000	2025	\$25,701,000	2020	\$2,265,000	\$54,326,000	RIGHT-OF-WAY IN PROGRESS. BUILD NC BOND FUNDING: \$1.757M FOR PE, PAYBACK 2020-2034 (FY 2019 / YR 1 SALE); \$42,703 FOR ROW, PAYBACK FY 2020-2034 (FY 2019 / YR 1 SALE)
GASTON	NC 7	NCDOT	INTERSECTION OF NC 7/US 74 AND NC 7/US 29. CONSTRUCT NORTHBOUND THROUGH LANE AND INTERSECTION IMPROVEMENTS.	0.5	Highway	STI (Prioritization)	12	Gaston-Cleveland-Lincoln MPO	U-5800	Region F	BG50200	2025	\$5,200,000	2025	\$3,700,000	2025	\$8,900,000			\$17,800,000	
—	SR 1305 (OATES ROAD - MIDNIGHT		US 21 (CHARLOTTE HIGHWAY) TO SR 1474 (BLUEFIELD ROAD). WIDEN TO THREE-LANES WITH OVERPASS OVER	I- 1.56			12	Charlotte Regional TPO	U-5816			1	\$12,600,000	2026	\$3,200,000	2029	\$29,600,000				

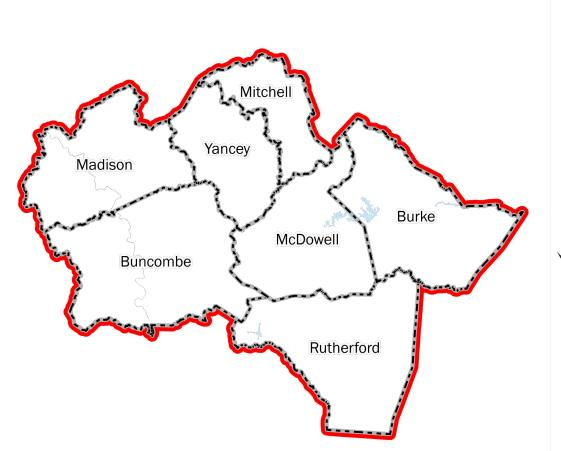
			BASIC PROJECT INFORMATION	N										FIS	CAL YEAR PROJECT PH	ASE SCHEDULED TO	START				
COUNTY(S)	ROUTE/CITY	RESPONSIBLE AGENCY	DESCRIPTION	LENGTH (MILES)	MODE	FUNDING PROGRAM	DIVISION(S)	MPOs/RPOs	PROJECT ID	STI CATEGORY FUNDED	FUNDING SOURCE (SEE FUNDING SOURCES TAB FOR MORE INFO)	PROJECTED	TOTAL REMAINING FUNDS NEEDED FOR RIGHT-OF-WAY	UTILITIES PROJECTED SCHEDULE	TOTAL REMAINING FUNDS NEEDED FOR UTILITIES	CONSTRUCTION PROJECTED SCHEDULE	TOTAL REMAINING FUNDS NEEDED FOR CONSTRUCTION	PROJECTED SCHEDULE FOR OTHER ACTIVITIES	TOTAL REMAINING FUNDS FOR OTHER ACTIVITIES	TOTAL REMAINING FUNDS NEEDED	COMMENT
IREDELL	SR 1246 (FAIRVIEW ROAD)	NCDOT	EXTEND SR 1246 (FAIRVIEW ROAD) OVER I-77 TO CONNECT WITH SR 1206 (ALCOVE ROAD) AND CONSTRUCT PARALLEL NORTH-SOUTH CONNECTOR ROADS TO SR 1109 (WILLIAMSON ROAD).	0.11	Highway	STI (Prioritization)	12	Charlotte Regional TPO	U-5817	Division 12	BA, BGANY, BGDA	2019	\$5,800,000	2019	\$1,900,000	2025	\$17,699,000			\$25,399,000	RIGHT-OF-WAY IN PROGRESS. COORDINATE WITH R-5100.
GASTON	NC 27 (WEST CHARLOTTE AVENUE)	NCDOT	INTERSECTION OF NC 27 (WEST CHARLOTTE AVENUE) AND SR 2534 (HAWTHORNE STREET). CONSTRUCT INTERSECTION IMPROVEMENTS.	0.5	Highway	STI (Prioritization)	12	Gaston-Cleveland-Lincoln MPO	U-5819	Division 12	T	2028	\$700,000	2028	\$600,000	2030	\$2,799,000			\$4,099,000)
GASTON	NC 279 (NEW HOPE ROAD)	NCDOT	SR 2478 (TITMAN ROAD) TO SR 2435 (UNION-NEW HOPE ROAD). WIDEN TO 4 LANES.	E 3.79	Highway	STI (Prioritization)	12	Gaston-Cleveland-Lincoln MPO	U-5821	Division 12	Т	2023	\$56,940,000	2023	\$6,010,000	2026	\$51,700,000			\$114,650,000	BUILD NC BOND FUNDING: \$20M FOR RIGHT- OF-WAY, PAYBACK FY 2024-2038 (FY 2024 / YR 6 SALE), RIGHT-OF-WAY IN PROGRESS.
CLEVELAND	US 74 (DIXON BOULEVARD)	NCDOT	INTERSECTION OF US 74 (DIXON BOULEVARD) AND NC 226 (EARL ROAD). CONSTRUCT IMPROVEMENTS.	0.5	Highway	STI (Prioritization)	12	Gaston-Cleveland-Lincoln MPO	U-5929	Statewide Mobility	T	FUNDED FOR PRELIMINARY ENGINEERING ONLY	\$7,200,000	FUNDED FOR PRELIMINARY ENGINEERING ONL	\$2,000,000	FUNDED FOR D PRELIMINARY ENGINEERING ONL	\$6,500,000 Y			\$15,700,000	TO BE LET WITH U-2567
GASTON	US 74 (WILKINSON BOULEVARD)	NCDOT	US 74 (WILKINSON BOULEVARD) AT NC 273 (PARK STREET). CONSTRUCT INTERSECTION IMPROVEMENTS.	0.5	Highway	STI (Prioritization)	12	Gaston-Cleveland-Lincoln MPO	U-5959	Region F	Т	FUNDED FOR PRELIMINARY ENGINEERING ONLY	\$9,400,000	FUNDED FOR PRELIMINARY ENGINEERING ONL	\$1,300,000	FUNDED FOR D PRELIMINARY ENGINEERING ONL	\$5,999,000 Y			\$16,699,000	
IREDELL	NC 150 (OAK RIDGE FARM HIGHWAY)	NCDOT	NC 115 TO NC 801 (PARK AVENUE). WIDEN TO MULTI- LANES.	1.32	Highway	STI (Prioritization)	12	Charlotte Regional TPO	U-5960	Region F	Т	FUNDED FOR PRELIMINARY ENGINEERING ONLY	\$18,700,000	FUNDED FOR PRELIMINARY ENGINEERING ONL	\$3,800,000	FUNDED FOR D PRELIMINARY ENGINEERING ONL	\$27,000,000			\$49,500,000	
GASTON	NC 274 (UNION ROAD)	NCDOT	OSCEOLA STREET TO NIBLICK DRIVE. UPGRADE ROADWAY.	1.02	Highway	STI (Prioritization)	12	Gaston-Cleveland-Lincoln MPO	U-5961	Region F	BG50200, O	2024	\$13,400,000	2024	\$3,700,000	2027	\$11,399,000	1		\$28,499,000	\$5M IN OTHER FUNDING PROVIDED BY CITY OF GASTONIA
LINCOLN	NC 16 BUSINESS	NCDOT	NC 16 BUSINESS, SR 1373 (CAMPGROUND ROAD), SR 1386 (WILL PROCTOR ROAD). REALIGN OFFSET INTERSECTIONS.	0.5	Highway	STI (Prioritization)	12	Gaston-Cleveland-Lincoln MPO	U-5962	Region F	О, Т	2024	\$3,300,000	2024	\$300,000	2026	\$4,200,000			\$7,800,000	OTHER FUNDING PROVIDED BY LINCOLN COUNTY
IREDELL	US 64 (DAVIE AVENUE)	NCDOT	US 64 (DAVIE AVENUE) AND US 21 (SULLIVAN ROAD). CONVERT 5-APPROACH INTERSECTION TO A SINGLE LAN ROUNDABOUT.	IE 0.5	Highway	STI (Prioritization)	12	Charlotte Regional TPO	U-5964	Region F	Т	2024	\$3,800,000	2024	\$700,000	2026	\$3,300,000			\$7,800,000)
GASTON	US 29 (FRANKLIN BOULEVARD)	NCDOT	US 29 (FRANKLIN BOULEVARD) AND NC 274. CONSTRUCINTERSECTION IMPROVEMENTS.	O.5	Highway	STI (Prioritization)	12	Gaston-Cleveland-Lincoln MPO	U-5965	Region F	Т	2023	\$6,900,000	2023	\$300,000	2025	\$3,600,000			\$10,800,000	RIGHT-OF-WAY IN PROGRESS.
GASTON	US 321 (SOUTH YORK ROAD)	NCDOT	19TH AVENUE TO CLYDE. CONSTRUCT ACCESS MANAGEMENT IMPROVEMENTS.	0.16	Highway	STI (Prioritization)	12	Gaston-Cleveland-Lincoln MPO	U-5970	Region F	Т	FUNDED FOR PRELIMINARY ENGINEERING ONLY	\$2,100,000	FUNDED FOR PRELIMINARY ENGINEERING ONL	\$500,000	FUNDED FOR PRELIMINARY ENGINEERING ONLY	\$1,900,000 Y			\$4,500,000	
IREDELL	US 21 (CHARLOTTE HIGHWAY)	NCDOT	NC 150 (PLAZA DRIVE) TO SR 1245 (MEDICAL PARK ROAD). WIDEN TO 4-LANES DIVIDED.	2.64	Highway	STI (Prioritization)	12	Charlotte Regional TPO	U-6037	Division 12	Т	2027	\$15,500,000	2027	\$4,600,000	2030	\$23,799,000			\$43,899,000	
GASTON	US 74 (WILKINSON BOULEVARD)	NCDOT	NC 7 (CATAWBA STREET) TO SR 2209 (WESLEYAN DRIVE) IMPLEMENT ADAPTIVE SIGNAL SYSTEM.). 3.87	Highway	STI (Prioritization)	12	Gaston-Cleveland-Lincoln MPO	U-6038	Division 12	Т					2019	\$600,000			\$600,000	COMPLETE - BUILD NC BOND FUNDING: \$456,129 FOR CONSTRUCTION, PAYBACK FY 2020-2034 (FY 2019 / YR 1 SALE)
IREDELL	SR 2321 (EAST BROAD STREET)	NCDOT	VINE STREET TO SR 2422 (SIGNAL HILL DRIVE). UPGRADE ROADWAY AND IMPLEMENT ACCESS MANAGEMENT SOLUTIONS.	0.68	Highway	STI (Prioritization)	12	Charlotte Regional TPO	U-6039	Division 12	Т					2019	\$5,350,000			\$5,350,000	UNDER CONSTRUCTION. DESIGN-BUILD PROJECT - TO BE LET WITH I-3819 B
ALEXANDER	US 64	NCDOT	US 64 AND SR 1124. ADD LEFT TURN LANE ON WESTBOUND US 64/NC 90		Highway	STI (Prioritization)	12	Greater Hickory MPO	U-6041	Division 12	BGLT5	2024	\$200,000	2024	\$400,000	2025	\$1,450,000	(\$2,050,000	0
CATAWBA	SR 1124 (33RD STREET SW)	NCDOT	SR 1124 (33RD STREET SW) AND (34TH STREET NW). REALIGN INTERSECTION.	0.5	Highway	STI (Prioritization)	12	Greater Hickory MPO	U-6042	Division 12	Т	2027	\$1,400,000	2027	\$200,000	2029	\$3,300,000	1		\$4,900,000)
GASTON	US 29/US 74 (FRANKLIN BOULEVARD)	NCDOT	SR 2200 (COX ROAD) TO 400 FEET EAST OF LINEBERGER ROAD. ADD LANE IN THE EASTBOUND DIRECTION.	1.06	Highway	STI (Prioritization)	12	Gaston-Cleveland-Lincoln MPO	U-6043	Division 12	Т	2023	\$1,300,000	2023	\$900,000	2025	\$2,700,000)		\$4,900,000	RIGHT-OF-WAY IN PROGRESS.
GASTON	SR 2200 (COX ROAD)	NCDOT	I-85 TO US 29/74. SELECTIVE WIDENING AND OPERATIONAL IMPROVEMENTS.	0.27	Highway	STI (Prioritization)	12	Gaston-Cleveland-Lincoln MPO	U-6044	Division 12	BG50200	2025	\$21,100,000	2025	\$1,200,000	2025	\$5,400,000	ı		\$27,700,000)
GASTON	NC 275	NCDOT	INTERSECTION OF NC 275 AND NC 274, INTERSECTION O NC 275 AND SR 1327 (FAIRVIEW ROAD), AND INTERSECTION OF SR 1456 (WHITE JENKINS ROAD) AND SR 1327 (FAIRVIEW ROAD). IMPROVE INTERSECTIONS AND CLOSE INTERSECTION OF NC 275 AND SR 1456 (WHITE JENKINS ROAD)		Highway	STI (Prioritization)	12	Gaston-Cleveland-Lincoln MPO	U-6078	Division 12	Т	2025	\$3,000,000	2025	\$400,000	0 2027	\$5,500,000			\$8,900,000	
LINCOLN	NC 16 BYPASS	NCDOT	SR 1380 (OPTIMIST CLUB ROAD) INTERSECTION. UPGRADE AT-GRADE INTERSECTION TO INTERCHANGE.	1	Highway	STI (Prioritization)	12	Gaston-Cleveland-Lincoln MPO	U-6134	Region F	BGLT5	2024	\$500,000	2024	\$100,000	2026	\$25,400,000)		\$26,000,000	
CATAWBA	NC 127 (2ND STREET NORTHEAST, NORTH CENTER STREET)	NCDOT	8TH AVENUE NORTHEAST TO SR 1327 (30TH AVENUE NORTHWEST). CONSTRUCT ACCESS MANAGEMENT IMPROVEMENTS.	2.1	Highway	STI (Prioritization)	12	Greater Hickory MPO	U-6135	Not Funded	Т	NOT FUNDED	\$19,700,000	NOT FUNDED	\$6,100,000	NOT FUNDED	\$23,299,000	NOT FUNDED		\$49,099,000	
GASTON	NC 279 (NORTH NEW HOPE ROAD)	NCDOT	US 29/74 (FRANKLIN BOULEVARD) INTERSECTION. ADD RIGHT TURN LANE FROM NC 279 (NORTH NEW HOPE ROAD) TO US 29/74 (FRANKLIN BOULEVARD).	0.5	Highway	STI (Prioritization)	12	Gaston-Cleveland-Lincoln MPO	U-6138	Region F	BG50200	2025	\$880,000	2025	\$70,000	2026	\$2,000,000			\$2,950,000	
LINCOLN	NC 73	NCDOT	SR 1383 (INGLESIDE FARM ROAD) TO NC 16. WIDEN TO MULTI-LANES.	1.84	Highway	STI (Prioritization)	12	Gaston-Cleveland-Lincoln MPO	U-6139	Not Funded	NHP	NOT FUNDED	\$5,900,000	NOT FUNDED	\$1,500,000	NOT FUNDED	\$42,000,000	NOT FUNDED		\$49,400,000)
LINCOLN	NC 27 (EAST MAIN STREET)	NCDOT	US 321 BUSINESS TO NC 150 (EAST). CONSTRUCT ACCES MANAGEMENT AND INTERSECTION IMPROVEMENTS. INCLUDES CONSTRUCTION OF NORTHBOUND TURN LAN FROM SR 1294 (LITHINA INN ROAD) TO NC 27 (E MAIN STREET) AND WIDENING OF BRIDGE #540042 OVER SEABOARD RR ON NC 150.	NE 2.37	Highway	STI (Prioritization)	12	Gaston-Cleveland-Lincoln MPO	U-6140	Region F	Т	FUNDED FOR PRELIMINARY ENGINEERING ONLY	\$34,999,000	FUNDED FOR PRELIMINARY ENGINEERING ONL	\$9,300,000 Y	FUNDED FOR D PRELIMINARY ENGINEERING ONLY	\$33,501,000 Y			\$77,800,000	
GASTON	US 29/74 (FRANKLIN BOULEVARD)	NCDOT	SR 2329 (REDBUD DRIVE) INTERSECTION. IMPROVE INTERSECTION AREA INCLUDING NEW GRADE-SEPARATE CROSSING OF US 29/74.	ED 0.5	Highway	STI (Prioritization)	12	Gaston-Cleveland-Lincoln MPO	U-6141	Not Funded	NHP	NOT FUNDED	\$12,200,000	NOT FUNDED	\$900,000	NOT FUNDED	\$8,800,000	NOT FUNDED		\$21,900,000	
LINCOLN	NC 73 EXTENSION	NCDOT	US 321 TO SR 1356 (CAMP CREEK ROAD) CONSTRUCT MULTI-LANES ON NEW LOCATION.	3.88	Highway	STI (Prioritization)	12	Gaston-Cleveland-Lincoln MPO	U-6142	Not Funded	T	NOT FUNDED	\$32,300,000	NOT FUNDED	\$4,800,000	NOT FUNDED	\$69,302,000	NOT FUNDED		\$106,402,000	

			BASIC PROJECT INFORMATION											FISC	AL YEAR PROJECT PH	ASE SCHEDULED TO S	TART		_		
COUNTY(S)	ROUTE/CITY	RESPONSIBLE AGENCY	DESCRIPTION	LENGTH (MILES)	MODE	FUNDING PROGRAM	DIVISION(S)	MPOs/RPOs	PROJECT ID	STI CATEGORY FUNDED	FUNDING SOURCE (SEE FUNDING SOURCES TAB FOR MORE INFO)	RIGHT-OF-WAY PROJECTED SCHEDULE	TOTAL REMAINING FUNDS NEEDED FOR RIGHT-OF-WAY	UTILITIES PROJECTED SCHEDULE	TOTAL REMAINING FUNDS NEEDED FOR UTILITIES	CONSTRUCTION PROJECTED SCHEDULE	TOTAL REMAINING FUNDS NEEDED FOR CONSTRUCTION	PROJECTED SCHEDULE FOR OTHER ACTIVITIES	TOTAL REMAINING FUNDS FOR OTHER ACTIVITIES	TOTAL REMAINING FUNDS NEEDED	COMMENT
GASTON	NC 7 (EAST CATAWBA STREET)	NCDOT	US 74 (WILKINSON BOULEVARD) INTERSECTION. CONSTRUCT NORTHBOUND RIGHT-TURN LANE ON NC 7 (EAST CATAWBA STREET) AND EXTEND EXISTING WESTBOUND LEFT-TURN LANE ON US 74 (WILKINSON BOULEVARD).	0.5	Highway	STI (Prioritization)	12	Gaston-Cleveland-Lincoln MPO	U-6143	Region F	L, NHP	2023	\$630,000	2023	\$280,000	2025	\$5,000,000			\$5,910,000	PROJECT TO BE LET WITH B-6051. LOCAL FUNDS PROVIDED BY CITY OF BELMONT. RIGHT-OF-WAY IN PROGRESS.
LINCOLN	NC 16	NCDOT	SR 1389 (FAIRFIELD FOREST ROAD) TO SR 1379 (WEBBS ROAD). WIDEN TO MULTI-LANES.	1.49	Highway	STI (Prioritization)	12	Gaston-Cleveland-Lincoln MPO	U-6144	Not Funded	Т	NOT FUNDED	\$5,500,000	NOT FUNDED	\$4,900,000	NOT FUNDED	\$21,599,000	NOT FUNDED		\$31,999,000	
IREDELL	NC 3	NCDOT	CABARRUS-IREDELL COUNTY LINE TO SR 1147 (ROCKY RIVER ROAD). WIDEN TO MULTI-LANES.	2.93	Highway	STI (Prioritization)	12	Charlotte Regional TPO	U-6145	Not Funded	T	NOT FUNDED	\$5,200,000	NOT FUNDED	\$3,300,000	NOT FUNDED	\$28,801,000	NOT FUNDED		\$37,301,000	
GASTON	US 29/74 (WILKINSON BOULEVARD)	NCDOT	MARKET STREET TO SR 2015 (ALBERTA AVENUE). WIDEN TO SIX LANES (INCLUDES REPLACEMENT OF BRIDGE 350082 OVER SOUTH FORK OF CATAWBA RIVER).	1.19	Highway	STI (Prioritization)	12	Gaston-Cleveland-Lincoln MPO	U-6146	Region F	НҒВ, Т	2022	\$8,380,000	2021	\$5,500,000	2025	\$34,600,000			\$48,480,000	RIGHT-OF-WAY IN PROGRESS. HFB IS FOR BRIDGE REPLACEMENT OVER SOUTH FORK OF CATAWBA RIVER. RIGHT-OF-WAY IN PROGRESS. BUILD NC BOND FUNDING: \$2M FOR RIGHT-OF-WAY, PAYBACK FY 2022-2036 [FY 2022 / YR 4 SALE];
GASTON	NC 273	NCDOT	SR 2525 (SOUTH POINT ROAD) INTERSECTION. CONSTRUCT ROUNDABOUT.	0.5	Highway	STI (Prioritization)	12	Gaston-Cleveland-Lincoln MPO	U-6150	Not Funded	Т	NOT FUNDED	\$300,000	NOT FUNDED	\$1,500,000	NOT FUNDED	\$1,700,000	NOT FUNDED		\$3,500,000	
ALEXANDER	NC 16	NCDOT	CATAWBA RIVER TO US 64 IN TAYLORSVILLE. UPGRADE AND MODERNIZE TWO-LANE ROADWAY.	6.21	Highway	STI (Prioritization)	12	Greater Hickory MPO	U-6151	Not Funded	Т	NOT FUNDED	\$17,300,000	NOT FUNDED	\$3,500,000	NOT FUNDED	\$55,000,000	NOT FUNDED		\$75,800,000	
IREDELL	SR 1005 (OLD MOUNTAIN ROAD)	NCDOT	US 21/NC 115 (NORTH MAIN STREET) TO SR 1004 (BUFFALO SHOALS ROAD). WIDEN TO FOUR LANES WITH A MEDIAN.	3.17	Highway	STI (Prioritization)	12	Charlotte Regional TPO	U-6175	Not Funded	BGANY	NOT FUNDED	\$21,800,000	NOT FUNDED	\$3,540,000	NOT FUNDED	\$28,602,000	NOT FUNDED		\$53,942,000	
CATAWBA	SR 1453 (16TH STREET NE, 12TH AVE NE, SPRINGS ROAD	NCDOT	9TH AVENUE NE TO SR 1504 (CHARLOTTE STREET). CONSTRUCT ACCESS MANAGEMENT IMPROVEMENTS.	3.83	Highway	STI (Prioritization)	12	Greater Hickory MPO	U-6176	Division 12	BGANY, T	FUNDED FOR PRELIMINARY ENGINEERING ONLY	\$26,200,000	FUNDED FOR PRELIMINARY ENGINEERING ONLY	\$2,900,000	FUNDED FOR PRELIMINARY ENGINEERING ONLY	\$20,499,000			\$49,599,000	
CATAWBA	CLAREMOUNT	CLAREMOUNT	PRESERVATION OF BUNKER HILL COVERED BRIDGE.		Highway	Transition	12	Greater Hickory MPO	B-5542	Division 12	0					2022	\$296,000			\$296,000	UNDER CONSTRUCTION. OTHER FUNDS NATIONAL HISTORIC BRIDGE PROGRAM FUNDS.
CATAWBA	CLAREMONT	CLAREMONT	CONSTRUCT SIDEWALKS AT VARIOUS LOCATIONS IN CLAREMONT.		Highway	Transition	12	Greater Hickory MPO	C-5195	Exempt											UNDER CONSTRUCTION
CATAWBA	HICKORY	HICKORY	16TH STREET (SANDY RIDGE ROAD) AT 21ST AVENUE NE IN HICKORY. CONSTRUCT ROUNDABOUT.		Highway	Transition	12	Greater Hickory MPO	C-5196	Division 12	BGANY, CMAQ, L	2024	\$2,856,000			2026	\$4,988,000	2023	\$500,000		RIGHT-OF-WAY IN PROGRESS. \$2.39M IN BGANY USED AS PART OF FUND SWAP.
GASTON	BELMONT	BELMONT	RAIL TRAIL, WOODLAWN AVENUE TO BELMONT ABBEY COLLEGE AND DOWNTOWN. CONVERT ABANDONED NCDOT RAILROAD LINE TO A PEDESTRIAN TRAIL.		Highway	Transition	12	Gaston-Cleveland-Lincoln MPO	C-5505	Exempt											IN PROGRESS
IREDELL, MECKLENBURG	I-77	NCDOT	SR 5544 (WEST CATAWBA AVENUE - EXIT 28) TO NC 150 (EXIT 36). CONSTRUCT HIGH OCCUPANCY/TOLL (HOT) LANES.	7.79	Highway	Transition	10, 12	Charlotte Regional TPO	I-4750AA												COMPLETE - UNDER CONSTRUCTION WITH PROJECT I-5405
GASTON	I-85	NCDOT	CONSTRUCT NEW I-85 NBL WEIGH STATION FROM SR 1302 (CROWDERS MOUNTAIN ROAD) TO SR 1307 (EDGEWOOD ROAD).		Highway	Transition	12	Gaston-Cleveland-Lincoln MPO	I-4928	Pre-STI (Transition)											UNDER CONSTRUCTION
IREDELL	I-77	NCDOT	EXIT 45 TO EXIT 54, EXCLUDING PROJECT AREA FOR I-3819 A. PAVEMENT REHABILITATION.	11.49	Highway	Transition	12	Charlotte Regional TPO	I-5606												COMPLETE
CLEVELAND	US 74 SHELBY BYPASS	NCDOT	EAST OF SR 1318 (KIMBRELL ROAD) TO EAST OF SR 1315 (PLATO LEE ROAD). GRADING AND STRUCTURES	2.68	Highway	Transition	12	Gaston-Cleveland-Lincoln MPO	R-2707AB	Pre-STI (Transition)											COMPLETE
CLEVELAND	US 74 SHELBY BYPASS	NCDOT	EAST OF SR 1315 (PLATO LEE ROAD) TO EAST OF NC 226. GRADING AND STRUCTURES	2.58	Highway	Transition	12	Gaston-Cleveland-Lincoln MPO	R-2707B	Pre-STI (Transition)											COMPLETE
IREDELL	SR 1303 (PERTH ROAD)		SR 1303 (PERTH ROAD) AT SR 1378 (JUDAS ROAD) AND SR1302 (CORNELIUS ROAD) INTERSECTIONS. CONSTRUCT INTERSECTION IMPROVEMENTS.	0.5	Highway	Transition	12	Charlotte Regional TPO	W-5212J	Division 12	BGANY, S(M)							2020	\$356,000		\$178K IN BGANY USED AS PART OF FUND SWAP.
ALEXANDER, BURKE, CALDWELL, CATAWBA	WESTERN PIEDMONT REGIONAL TRANSPORTATION	WESTERN PIEDMONT REGIONAL TRANSPORTATION	REPLACEMENT BUS		Public Transportation (Transit)	Capital (Non-STI)	11, 12, 13	Greater Hickory MPO	TA-4927	Public Transit	5307, L, S							2020	\$360,000	\$360,000	FUNDS AUTHORIZED IN PROGRESS
ALEXANDER, BURKE, CALDWELL, CATAWBA	WESTERN PIEDMONT REGIONAL TRANSPORTATION	WESTERN PIEDMONT REGIONAL TRANSPORTATION	EXPANSION BUS		Public Transportation (Transit)	Capital (Non-STI)	11, 12, 13	Greater Hickory MPO	TA-4928	Public Transit	5307, L, S							2024	\$840,000	\$840,000	
ALEXANDER, BURKE, CALDWELL, CATAWBA	WESTERN PIEDMONT REGIONAL TRANSIT AUTHORITY	WESTERN PIEDMONT REGIONAL TRANSIT AUTHORITY	REPLACEMENT VAN		Public Transportation (Transit)	Capital (Non-STI)	11, 12, 13	Greater Hickory MPO	TA-4929	Public Transit	5307, L, S							2020	\$1,893,000	\$1,893,000	MODIFY FUNDING IN FY 20, FY 21, FY 22, AND FY 23
GASTON, LINCOLN	LINCOLN COUNTY	LINCOLN COUNTY	ONE EXPANSION LIGHT TRANSIT VEHICLE		Public Transportation (Transit)	Capital (Non-STI)	12	Gaston-Cleveland-Lincoln MPO	TA-5185	Division 12	5310, L, T										
ALEXANDER, BURKE, CALDWELL, CATAWBA	REGIONAL TRANSPORTATION WESTERN PIEDMONT	REGIONAL TRANSPORTATION WESTERN PIEDMONT	REPLACEMENT VAN		Public Transportation (Transit)	Capital (Non-STI)	11, 12, 13	Greater Hickory MPO	TA-6501	Public Transit	5311, L, S							2020	\$184,000	\$184,000	FUNDS AUTHORIZED IN PROGRESS
ALEXANDER, BURKE, CALDWELL, CATAWBA	OF CLEVELAND COUNTY TRANSPORTATION ADMIN.	OF CLEVELAND COUNTY TRANSPORTATION ADMIN.	REPLACEMENT - LIGHT TRANSIT VEHICLE		Public Transportation (Transit)	Capital (Non-STI)	11, 12, 13	Greater Hickory MPO	TA-6507	Public Transit	5311, L, S							2020	\$920,000	\$920,000	FUNDS AUTHORIZED IN PROGRESS
CATAWBA	REGIONAL TRANSPORTATION WESTERN PIEDMONT	REGIONAL TRANSPORTATION WESTERN PIEDMONT	WESTERN PIEDMONT REGIONAL TRANSIT AUTHORITY		Public Transportation (Transit)	Capital (Non-STI)	12	Greater Hickory MPO	TA-6707	Public Transit	5307, L							2023	\$2,100,000	\$2,100,000	
CATAWBA	REGIONAL TRANSIT AUTHORITY WESTERN PIEDMONT	REGIONAL TRANSIT AUTHORITY WESTERN PIEDMONT	REPLACEMENT BUSES		Public Transportation (Transit)	Capital (Non-STI)	12	Greater Hickory MPO	TA-6708	Public Transit	5307, L							2021	\$2,477,000		FUNDING ADDED TO FY 21 AT THE REQUEST OF THE MPO (FUNDING UNCHANGED IN FY 20 ALREADY FLEXED FROM CMAQ TO FUZ)

			BASIC PROJECT INFORMATION										FISC	CAL YEAR PROJECT PH	ASE SCHEDULED TO S	TART				
COUNTY(S)	ROUTE/CITY	RESPONSIBLE AGENCY		LENGTH MODE (MILES)	FUNDING PROGRAM	DIVISION(S)	MPOs/RPOs	PROJECT ID	STI CATEGORY FUNDED	FUNDING SOURCE (SEE FUNDING SOURCES TAB FOR MORE INFO)	RIGHT-OF-WAY PROJECTED SCHEDULE	TOTAL REMAINING FUNDS NEEDED FOR RIGHT-OF-WAY	UTILITIES PROJECTED SCHEDULE	TOTAL REMAINING FUNDS NEEDED FOR UTILITIES	CONSTRUCTION PROJECTED SCHEDULE	TOTAL REMAINING FUNDS NEEDED FOR CONSTRUCTION	PROJECTED SCHEDULE FOR OTHER ACTIVITIES	TOTAL REMAINING FUNDS FOR OTHER ACTIVITIES	TOTAL REMAINING FUNDS NEEDED	COMMENT
CATAWBA	REGIONAL TRANSIT AUTHORITY WESTERN PIEDMONT	REGIONAL TRANSIT AUTHORITY WESTERN PIEDMONT	REPLACEMENT BUSES LIGHT TRANSIT VEHICLE	Public Transportation (Transit)	Capital (Non-STI)	12	Greater Hickory MPO	TA-6709	Public Transit	5307, L							2020	\$2,535,000	\$2,535,000	MODIFY FUNDING IN FY 20, FY 21, FY 22, AND FY 23
ALEXANDER, BURKE, CALDWELL, CATAWBA	TRANSIT AUTHORITY		VEHICLES, BUS STOPS	Public Transportation (Transit)	Capital (Non-STI)	11, 12, 13	Greater Hickory MPO	TC-0028	Public Transit	5309, L							2024	\$240,000	\$240,000	
GASTON	GASTONIA TRANSIT		CAPITAL ROLLING STOCK	Public Transportation (Transit)	Capital (Non-STI)	12	Gaston-Cleveland-Lincoln MPO	TM-0047	Public Transit	5307, L							2025	\$1,000,000	\$1,000,000	
ALEXANDER, BURKE, CALDWELL, CATAWBA	WESTERN PIEDMONT REGIONAL TRANSPORTATION	WESTERN PIEDMONT REGIONAL TRANSPORTATION	PLANNING ASSISTANCE	Public Transportation (Transit)	Capital (Non-STI)	11, 12, 13	Greater Hickory MPO	TP-4733A	Public Transit	5307							2020	\$210,000	\$210,000	FUNDS AUTHORIZED IN PROGRESS
ALEXANDER, BURKE, CALDWELL, CATAWBA	WESTERN PIEDMONT REGIONAL TRANSIT AUTHORITY	WESTERN PIEDMONT REGIONAL TRANSIT AUTHORITY	PLANNING ASSISTANCE	Public Transportation (Transit)	Capital (Non-STI)	11, 12, 13	Greater Hickory MPO	TP-4733B	Public Transit	5307, L, S							2020	\$327,000	\$327,000	MODIFY FUNDING IN FY 20, FY 21, FY 22, AND FY 23 MODIFY FUNDING IN FY 20, FY 21, FY 22, AND FY 23
ALEXANDER, BURKE, CALDWELL, CATAWBA	WESTERN PIEDMONT COUNCIL OF GOVERNMENTS	WESTERN PIEDMONT COUNCIL OF GOVERNMENTS	PLANNING ASSISTANCE - 5303	Public Transportation (Transit)	Capital (Non-STI)	11, 12, 13	Greater Hickory MPO	TP-5106	Public Transit	5303, L, S							2023	\$214,000		MODIFY FUNDING IN FY 21, FY 22, AND FY 23, CONSISTENT WITH FTA ALLOCATION FOR MPO REGION AND ADOPTED UPWP
CATAWBA	WESTERN PIEDMONT REGIONAL TRANSIT AUTHORITY	WESTERN PIEDMONT REGIONAL TRANSIT AUTHORITY	CAPITAL PURCHASE OF SERVICE	Public Transportation (Transit)	Capital (Non-STI)	12	Greater Hickory MPO	TQ-9039	Public Transit	5310, L							2020	\$1,161,000	\$1,161,000	MODIFY FUNDING IN FY 20, FY 21, FY 22, AND FY 23
CATAWBA	WESTERN PIEDMONT REGIONAL TRANSIT AUTHORITY	WESTERN PIEDMONT REGIONAL TRANSIT AUTHORITY	MOBILITY MANAGER	Public Transportation (Transit)	Capital (Non-STI)	12	Greater Hickory MPO	TQ-9040	Public Transit	5310, L							2020	\$312,000	\$312,000	MODIFYING FUNDING IN FY 20, FY 21, FY 22, FY 23
ALEXANDER, BURKE, CALDWELL, CATAWBA	WESTERN PIEDMONT REGIONAL TRANSPORTATION	WESTERN PIEDMONT REGIONAL TRANSPORTATION	SAFETY & SECURITY	Public Transportation (Transit)	Capital (Non-STI)	11, 12, 13	Greater Hickory MPO	TS-5128	Public Transit	5307, L							2020	\$24,000	\$24,000	FUNDS AUTHORIZED IN PROGRESS
CATAWBA	WESTERN PIEDMONT REGIONAL TRANSIT AUTHORITY	WESTERN PIEDMONT REGIONAL TRANSIT AUTHORITY	SAFETY AND SECURITY	Public Transportation (Transit)	Capital (Non-STI)	12	Greater Hickory MPO	TS-7002	Public Transit	5307, L							2020	\$342,000	\$342,000	MODIFY FUNDING IN FY 20, FY 21, FY 22, AND FY 23
ALEXANDER, BURKE, CALDWELL, CATAWBA	WESTERN PIEDMONT REGIONAL TRANSPORTATION	WESTERN PIEDMONT REGIONAL TRANSPORTATION	OPERATING ASSISTANCE	Public Transportation (Transit)	Miscellaneous/Other	11, 12, 13	Greater Hickory MPO	TO-4733	Public Transit	5307, L, SMAP							2020	\$4,954,000	\$4,954,000	FUNDS AUTHORIZED IN PROGRESS
GASTON	GASTONIA TRANSIT	GASTONIA TRANSIT	OPERATING ASSISTANCE	Public Transportation (Transit)	Miscellaneous/Other	12	Gaston-Cleveland-Lincoln MPO	TO-5142	Public Transit	5307, L, SMAP							2020	\$1,068,000	\$1,068,000	FUNDS AUTHORIZED IN PROGRESS
IREDELL	IREDELL COUNTY	IREDELL COUNTY	OPERATING ASSISTANCE FOR THE IREDELL COUNTY AREA TRANSPORTATION SYSTEM (ICATS)	Public Transportation (Transit)	Miscellaneous/Other	12	Charlotte Regional TPO	TO-5149	Public Transit	5307, L							2020	\$687,000	\$687,000	FUNDS AUTHORIZED IN PROGRESS
GASTON	GASTONIA TRANSIT	GASTONIA TRANSIT	OPERATING EXPENSES	Public Transportation (Transit)	Miscellaneous/Other	12	Gaston-Cleveland-Lincoln MPO	TO-6061	Public Transit	5307, L							2022	\$6,640,000	\$6,640,000	FUNDING ADDED TO FY 20 AT THE REQUEST OF GASTONIA MPO.
ALEXANDER, BURKE, CALDWELL, CATAWBA	WESTERN PIEDMONT REGIONAL TRANSPORTATION	WESTERN PIEDMONT REGIONAL TRANSPORTATION	OPERATING ASSISTANCE	Public Transportation (Transit)	Miscellaneous/Other	11, 12, 13	Greater Hickory MPO	TO-6109	Public Transit	5311, L							2020	\$784,000	\$784,000	FUNDS AUTHORIZED IN PROGRESS
IREDELL	IREDELL COUNTY	IREDELL COUNTY	OPERATION FOR FY20-21	Public Transportation (Transit)	Miscellaneous/Other	12	Charlotte Regional TPO	TO-6158	Public Transit	5307, L							2020	\$2,372,000	\$2,372,000	ADDING FUNDS FOR FFY2020
CATAWBA	WESTERN PIEDMONT REGIONAL TRANSIT AUTHORITY	WESTERN PIEDMONT REGIONAL TRANSIT AUTHORITY	OPERATING ASSISTANCE	Public Transportation (Transit)	Miscellaneous/Other	12	Greater Hickory MPO	TO-6162	Public Transit	5307, L							2020	\$19,730,000	\$19,730,000	MODIFY FUNDING IN FY 20, FY 21, FY 22, AND FY 23
ALEXANDER, BURKE, CALDWELL, CATAWBA	REGIONAL TRANSPORTATION WESTERN PIEDMONT	REGIONAL TRANSPORTATION WESTERN PIEDMONT	PREVENTIVE MAINTENANCE	Public Transportation (Transit)	Operations and Maintenance	11, 12, 13	Greater Hickory MPO	TG-4774A	Public Transit	5307, L							2023	\$740,000	\$740,000	FUNDS AUTHORIZED IN PROGRESS
ALEXANDER, BURKE, CALDWELL, CATAWBA	REGIONAL TRANSPORTATION WESTERN PIEDMONT	REGIONAL TRANSPORTATION WESTERN PIEDMONT	OPERATING ASSISTANCE - ADA PARATRANSIT SERVICE	Public Transportation (Transit)	Operations and Maintenance	11, 12, 13	Greater Hickory MPO	TG-4774B	Public Transit	5307, L							2024	\$936,000	\$936,000	FUNDS AUTHORIZED IN PROGRESS
GASTON	GASTONIA TRANSIT	GASTONIA TRANSIT	ADA PARATRANSIT SERVICE	Public Transportation (Transit)	Operations and Maintenance	12	Gaston-Cleveland-Lincoln MPO	TG-6183A	Public Transit	5307, L							2022	\$767,000	\$767,000	FUNDING ADDED TO FY 20 AT THE REQUEST OF GASTONIA MPO.
GASTON	GASTONIA TRANSIT	GASTONIA TRANSIT	PREVENTATIVE MAINTENANCE	Public Transportation (Transit)	Operations and Maintenance	12	Gaston-Cleveland-Lincoln MPO	TG-6184B	Public Transit	5307, L							2022	\$1,260,000	\$1,260,000	FUNDING ADDED TO FY 20 AT THE REQUEST OF GASTONIA MPO.
CATAWBA	WESTERN PIEDMONT REGIONAL TRANSIT AUTHORITY	WESTERN PIEDMONT REGIONAL TRANSIT AUTHORITY	MOBILITY MANAGER	Public Transportation (Transit)	Operations and Maintenance	12	Greater Hickory MPO	TG-6798	Public Transit	5307, L							2020	\$970,000		MODIFY FUNDING IN FY 20, FY 21, FY 22, AND FY 23
CATAWBA	WESTERN PIEDMONT REGIONAL TRANSIT AUTHORITY	WESTERN PIEDMONT REGIONAL TRANSIT AUTHORITY	OPERATING ASSISTANCE - ADA PARATRANSIT	Public Transportation (Transit)	Operations and Maintenance	12	Greater Hickory MPO	TG-6801	Public Transit	5307, L							2023	\$934,000	\$934,000	MODIFY FUNDING IN FY 20, FY 21, FY 22, AND FY 23
CATAWBA	WESTERN PIEDMONT REGIONAL TRANSPORTATION	WESTERN PIEDMONT REGIONAL TRANSPORTATION	OPERATING ASSISTANCE-ADA PARATRANSIT	Public Transportation (Transit)	Operations and Maintenance	12	Greater Hickory MPO	TG-6802	Public Transit	5310, L							2020	\$300,000	\$300,000	

			BASIC PROJECT INFORMATION										FISC	CAL YEAR PROJECT PH	ASE SCHEDULED TO S	TART				
COUNTY(S)	ROUTE/CITY	RESPONSIBLE AGENCY	DESCRIPTION	LENGTH (MILES) MODE	FUNDING PROGRAM	DIVISION(S)	MPOs/RPOs	PROJECT ID	STI CATEGORY FUNDED	FUNDING SOURCE (SEE FUNDING SOURCES TAB FOR MORE INFO)	PROJECTED	OTAL REMAINING FUNDS NEEDED FOR RIGHT-OF-WAY	UTILITIES PROJECTED SCHEDULE	TOTAL REMAINING FUNDS NEEDED FOR UTILITIES	CONSTRUCTION PROJECTED SCHEDULE	TOTAL REMAINING FUNDS NEEDED FOR CONSTRUCTION	PROJECTED SCHEDULE FOR OTHER ACTIVITIES	TOTAL REMAINING FUNDS FOR OTHER ACTIVITIES	TOTAL REMAINING FUNDS NEEDED	COMMENT
GASTON	GASTONIA TRANSIT	GASTONIA TRANSIT	TRANSIT APP	Public Transportation (Transit)	Operations and Maintenance	12	Gaston-Cleveland-Lincoln MPO	TG-6804	Public Transit	5307, L							2020	\$63,000	\$63,000	FUNDING ADDED TO FY 20 AT THE REQUEST OF GASTONIA MPO.
CALDWELL, CATAWBA, LINCOLN, MECKLENBURG, WATAUGA	COACH AMERICA	COACH AMERICA	INTERCITY BUS - BOONE TO CHARLOTTE	Public Transportation (Transit)	Operations and Maintenance	10, 11, 12		TI-6101	Public Transit	5311, L, S							2020	\$2,384,000	\$2,384,000	FUNDS AUTHORIZED IN PROGRESS
ALEXANDER, BURKE, CALDWELL, CATAWBA	WESTERN PIEDMONT REGIONAL TRANSPORTATION	WESTERN PIEDMONT REGIONAL TRANSPORTATION	r ADMINISTRATION	Public Transportation (Transit)	Operations and Maintenance	11, 12, 13	Greater Hickory MPO	TK-5181	Public Transit	5311, L, S							2020	\$1,420,000	\$1,420,000	FUNDS AUTHORIZED IN PROGRESS
GASTON	GASTON COUNTY ACCESS	GASTON COUNTY ACCESS	ADMINISTRATION	Public Transportation (Transit)	Operations and Maintenance	12	Gaston-Cleveland-Lincoln MPO	TK-6128	Public Transit	5311, L, S							2020	\$936,000	\$936,000	FUNDS AUTHORIZED IN PROGRESS
LINCOLN	LINCOLN COUNTY	LINCOLN COUNTY	ADMINISTRATION	Public Transportation (Transit)	Operations and Maintenance	12	Eastern Carolina RPO	TK-6141	Public Transit	5311, L, S							2020	\$876,000	\$876,000	FUNDS AUTHORIZED IN PROGRESS
CLEVELAND	TRANSPORTATION ADMIN. OF CLEVELAND COUNTY	TRANSPORTATION ADMIN. OF CLEVELAND COUNTY	ADMINISTRATION	Public Transportation (Transit)	Operations and Maintenance	12	Gaston-Cleveland-Lincoln MPO	TK-6166	Public Transit	5311, L, S							2020	\$1,196,000	\$1,196,000	FUNDS AUTHORIZED IN PROGRESS
IREDELL	IREDELL COUNTY	IREDELL COUNTY	ADMINISTRATION	Public Transportation (Transit)	Operations and Maintenance	12	Charlotte Regional TPO	TK-6179	Public Transit	5311							2020	\$1,040,000	\$1,040,000	FUNDS AUTHORIZED IN PROGRESS
CATAWBA	WESTERN PIEDMONT REGIONAL TRANSIT AUTHORITY	WESTERN PIEDMONT REGIONAL TRANSIT AUTHORITY	PROGRAM ADMINISTRATION	Public Transportation (Transit)	Operations and Maintenance	12	Greater Hickory MPO	TL-6110	Public Transit	5310							2020	\$232,000	\$232,000	MODIFY FUNDING IN FY 20, FY 21, FY 22, AND FY 23
GASTON	GASTONIA TRANSIT	GASTONIA TRANSIT	GASTONIA TRANSIT PAYMENT KIOSK.	Public Transportation (Transit)	Operations and Maintenance	12	Gaston-Cleveland-Lincoln MPO	TM-0045	Public Transit	5307, L							2023	\$219,000	\$219,000	
ALEXANDER, BURKE, CALDWELL, CATAWBA	WESTERN PIEDMONT REGIONAL TRANSPORTATION	WESTERN PIEDMONT REGIONAL TRANSPORTATION	OPERATING ASSISTANCE - NON-URBAN	Public Transportation (Transit)	Operations and Maintenance	11, 12, 13	Greater Hickory MPO	TM-6108	Public Transit	5316, L							2020	\$736,000	\$736,000	FUNDS AUTHORIZED IN PROGRESS
ALEXANDER, BURKE, CALDWELL, CATAWBA	WESTERN PIEDMONT REGIONAL TRANSPORTATION	WESTERN PIEDMONT REGIONAL TRANSPORTATION	OPERATING ASSISTANCE - SMALL-URBAN	Public Transportation (Transit)	Operations and Maintenance	11, 12, 13	Greater Hickory MPO	TN-6109	Public Transit	5317, L							2020	\$120,000	\$120,000	FUNDS AUTHORIZED IN PROGRESS
ALEXANDER, BURKE, CALDWELL, CATAWBA	WESTERN PIEDMONT REGIONAL TRANSPORTATION	WESTERN PIEDMONT REGIONAL TRANSPORTATION	T PREVENTIVE MAINTENANCE - PARATRANSIT	Public Transportation (Transit)	Operations and Maintenance	11, 12, 13	Greater Hickory MPO	TQ-6503	Public Transit	5310, L, S							2020	\$38,000	\$38,000	FUNDS AUTHORIZED IN PROGRESS
ALEXANDER, BURKE, CALDWELL, CATAWBA	WESTERN PIEDMONT REGIONAL TRANSIT AUTHORITY	WESTERN PIEDMONT REGIONAL TRANSIT AUTHORITY	OPERATING ASSISTANCE - ELDERLY AND DISABLED PERSONS	Public Transportation (Transit)	Operations and Maintenance	11, 12, 13	Greater Hickory MPO	TQ-6507	Public Transit	5310, L							2023	\$948,000	\$948,000	MODIFY FUNDING IN FY 20, FY 21, FY 22, FY 23
ALEXANDER, BURKE, CALDWELL, CATAWBA	REGIONAL TRANSPORTATION WESTERN PIEDMONT	REGIONAL TRANSPORTATION WESTERN PIEDMONT		Public Transportation (Transit)	Routine Capital and Preventive Maintenance	11, 12, 13	Greater Hickory MPO	TG-4774	Public Transit	5307, L							2023	\$530,000	\$530,000	FUNDS AUTHORIZED IN PROGRESS
ALEXANDER, BURKE, CALDWELL, CATAWBA	REGIONAL TRANSPORTATION WESTERN PIEDMONT	REGIONAL TRANSPORTATION WESTERN PIEDMONT	ROUTINE CAPITAL - SERVICE VEHICLE	Public Transportation (Transit)	Routine Capital and Preventive Maintenance	11, 12, 13	Greater Hickory MPO	TG-6142A	Public Transit	5311, L							2021	\$39,000	\$39,000	FUNDS AUTHORIZED IN PROGRESS
ALEXANDER, BURKE, CALDWELL, CATAWBA	WESTERN PIEDMONT REGIONAL TRANSPORTATION		ROUTINE CAPITAL - BUS STOP SHELTERS, BENCHES, SHOP EQUIPMENT, SPARE PARTS, ENGINES, FAREBOX, SERVICE VEHICLES, ETC	Public Transportation (Transit)	Routine Capital and Preventive Maintenance	11, 12, 13	Greater Hickory MPO	TG-6159	Public Transit	5311, L, S							2020	\$80,000	\$80,000	FUNDS AUTHORIZED IN PROGRESS
MECKLENBURG, ALAMANCE, CABARRUS, CUMBERLAND, DAVIDSON, GUILFORD, HARNETT, HOKE, IREDELL, ORANGE, UNION	STATEWIDE	NCDOT	URBANIZED FORMULA PROGRAM FUNDS MANAGED BY NCDOT FOR ORANGE, ALMANACE, DAVIDSON, GUILFORD, CABARRUS, IREDELL, HOKE, CUMBERLAND, HARNETT, UNION, MECKLENBURG TRANSPORTATION SYSTEMS – CAPITAL PROGRAM	Public Transportation (Transit)	Routine Capital and Preventive Maintenance	6, 7, 8, 9, 10, 12	Charlotte Regional TPO, Cabarrus- Rowan MPO, Burlington-Graham MPO, Fayetteville Area MPO, High Point Urban Area MPO, Winston- Salem Urban Area MPO	TG-6187	Public Transit	5307, L							2020	\$2,438,000	\$2,438,000	
GASTON	GASTON TRANSIT	GASTON TRANSIT	TRANSIT ENHANCEMENTS - PEDESTRIAN WALKWAYS	Public Transportation (Transit)	Routine Capital and Preventive Maintenance	12	Gaston-Cleveland-Lincoln MPO	TG-6792	Public Transit	5307, L					2022	\$5,105,000			\$5,105,000	FUNDING ADDED TO FY 20 AT THE REQUEST OF GASTONIA MPO.
CATAWBA	WESTERN PIEDMONT REGIONAL TRANSIT AUTHORITY	WESTERN PIEDMONT REGIONAL TRANSIT AUTHORITY		Public Transportation (Transit)	Routine Capital and Preventive Maintenance	12	Greater Hickory MPO	TG-6799	Public Transit	5307, L							2020	\$3,894,000	\$3,894,000	MODIFY FUNDING IN FY 20, FY 21, FY 22, AND FY 23
CATAWBA	WESTERN PIEDMONT REGIONAL TRANSIT AUTHORITY	WESTERN PIEDMONT REGIONAL TRANSIT AUTHORITY		Public Transportation (Transit)	Routine Capital and Preventive Maintenance	12	Greater Hickory MPO	TG-6800	Public Transit	5307, L							2023	\$1,250,000	\$1,250,000	MODIFY FUNDING IN FY 20, FY 21, FY 22, AND FY 23
IREDELL, MECKLENBURG	ICATS INTERCOUNTY EXPRESS BUS	ICATS INTERCOUNTY EXPRESS BUS	PURCHASE 3 OVER-THE-ROAD COACH BUSES AND 5 SETS OF BUS STOP SHELTERS TO EXPAND INTERCOUNTY SERVICE BETWEEN STATESVILLE, TROUTMAN, MOORESVILLE, AND CATS ROUTES BETWEEN HUNTERSVILLE AND CHARLOTTE.	Public Transportation (Transit)	STI (Prioritization)	10, 12	Charlotte Regional TPO	TA-6713	Region E, F	Т					2021	\$1,000,000			\$1,000,000	
IREDELL	SR 2395 (MAZEPPA ROAD)	NCDOT	NC 115 INTERSECTION. CONSTRUCT GRADE SEPARATION OVER NC 115 AND NORFOLK SOUTHERN RAILROAD.	0.3 Rail	Locally Selected	12	Charlotte Regional TPO	RL-0001	Region F	BGDA, DP, L	2024	\$320,000			2025	\$12,633,000	2021	\$1,298,000	\$14,251,000	DP REPRESENTS FEDERAL CRISI GRANT FUNDS. STBG-DA FUNDS ARE EXEMPT SINCE THE PROJECT IS AN ELIGIBLE STATEWIDE MOBILITY PROJECT.

			BASIC PROJECT INFORMATION											FIS	SCAL YEAR PROJECT PH	ASE SCHEDULED TO	START			
COUNTY(S)	ROUTE/CITY	RESPONSIBLE AGENCY	DESCRIPTION	LENGTH (MILES)	MODE	FUNDING PROGRAM	DIVISION(S)	MPOs/RPOs	PROJECT ID	STI CATEGORY FUNDED	FUNDING SOURCE (SEE FUNDING SOURCES TAB FOR MORE INFO)	RIGHT-OF-WAY PROJECTED SCHEDULE	TOTAL REMAINING FUNDS NEEDED FOR RIGHT-OF-WAY	UTILITIES PROJECTED SCHEDULE	TOTAL REMAINING FUNDS NEEDED FOR UTILITIES	CONSTRUCTION PROJECTED SCHEDULE	TOTAL REMAINING FUNDS NEEDED FOR CONSTRUCTION	PROJECTED SCHEDULE FOR OTHER ACTIVITIES	OTAL REMAINING FUNDS NEEDED	COMMENT
GASTON, MECKLENBURG	PIEDMONT AND NORTHERN RAILROAD	NCDOT	RAIL CORRIDOR BETWEEN GASTONIA AND MOUNT HOLL' INCLUDING THE BELMONT SPUR. REACTIVATION OF RAIL CORRIDOR	Y	Rail	Other	10, 12	Gaston-Cleveland-Lincoln MPO, Charlotte Regional TPO	P-5200											
GASTON	P & N CORRIDOR REACTIVATION	NCDOT	CROSSING SIGNAL CONSTRUCTION.		Rail	Other	12	Gaston-Cleveland-Lincoln MPO	P-5200A											COMPLETE
GASTON	P & N CORRIDOR REACTIVATION	NCDOT	CROSSING SIGN/PAVEMENT MARKING INSTALLATION.		Rail	Other	12	Gaston-Cleveland-Lincoln MPO	P-5200B											COMPLETE
GASTON	P & N CORRIDOR REACTIVATION	NCDOT	RAIL TRACK CONSTRUCTION ENGINEERING OVERSIGHT.		Rail	Other	12	Gaston-Cleveland-Lincoln MPO	P-5200C											COMPLETE
GASTON	P & N CORRIDOR REACTIVIATION	NCDOT	BELMONT SPUR.		Rail	Pre-STI (Historic)	12	Gaston-Cleveland-Lincoln MPO	P-5200D	Pre-STI (Transition)	BGANY	2025	\$50,000			2025	\$850,000)	\$900,000	
ALEXANDER, CATAWBA, CLEVELAND, GASTON, IREDELL, LINCOLN	VARIOUS	NCDOT	TRAFFIC SEPARATION STUDY IMPLEMENTATION AND CLOSURES IN DIVISION 12.		Rail	Rail-Highway Grade Crossing Closure	12	Gaston-Cleveland-Lincoln MPO, Greater Hickory MPO, Charlotte Regional TPO	RC-2012	Division 12										PROGRAMMED FOR PRELIMINARY ENGINEERING ONLY. INDIVIDUAL PROJECT AND FUNDING TO BE REQUESTED IN THE FUTURE AS NEEDED.
ALEXANDER, CATAWBA, CLEVELAND, GASTON, IREDELL, LINCOLN	VARIOUS	NCDOT	HIGHWAY-RAIL GRADE CROSSING SAFETY IMPROVEMENTS IN DIVISION 12.		Rail	Rail-Highway Grade Crossing Improvement	12	Gaston-Cleveland-Lincoln MPO, Greater Hickory MPO, Charlotte Regional TPO	RX-2012	Division 12										PROGRAMMED FOR PRELIMINARY ENGINEERING ONLY. INDIVIDUAL PROJECT AND FUNDING TO BE REQUESTED IN THE FUTURE AS NEEDED.
CLEVELAND	LINBERGER STREET	NCDOT	CSX CROSSING 631872G IN SHELBY. CONSTRUCT SAFETY IMPROVEMENTS.		Rail	Rail-Highway Grade Crossing Improvement	12	Gaston-Cleveland-Lincoln MPO	RX-2012A	Division 12	RR					2024	\$474,000)	\$474,000	
IREDELL	WALL STREET	NCDOT	NSR CROSSING 729686G IN STATESVILLE. CONSTRUCT SAFETY IMPROVEMENTS.		Rail	Rail-Highway Grade Crossing Improvement	12	Charlotte Regional TPO	RX-2012B	Division 12	RR					2024	\$474,000)	\$474,000	
CATAWBA	CENTER STREET	NCDOT	NSR CROSSING 729571M IN HICKORY. CONSTRUCT SAFETY IMPROVEMENTS.		Rail	Rail-Highway Grade Crossing Improvement	12	Greater Hickory MPO	RX-2012C	Division 12	RR					2024	\$492,000)	\$492,000	
IREDELL	OPAL STREET	NCDOT	NSR CROSSING 729684T IN STATESVILLE. CONSTRUCT SAFETY IMPROVEMENTS.		Rail	Rail-Highway Grade Crossing Improvement	12	Charlotte Regional TPO	RX-2012D	Division 12	RR					2024	\$474,000)	\$474,000	
CLEVELAND	SR 2263 (MARGRACE ROAD)	NCDOT	NSR CROSSING 716273A IN KINGS MOUNTAIN. CONSTRUCT SAFETY IMPROVEMENTS.		Rail	Rail-Highway Grade Crossing Improvement	12	Gaston-Cleveland-Lincoln MPO	RX-2012E	Division 12	RR					2026	\$555,000)	\$555,000	
CATAWBA	SR 1358 (FOURTH STREET SOUTHWEST)	NCDOT	NSR CROSSING 729568E IN HICKORY. CONSTRUCT SAFETY IMPROVEMENTS.	(Rail	Rail-Highway Grade Crossing Improvement	12	Greater Hickory MPO	RX-2012F	Division 12	RR					2026	\$492,000)	\$492,000	
CATAWBA	SR 1735 (RANKIN AVENUE/ MOUNT OLIVE CHURCH ROAD)	NCDOT	NSR CROSSING 729612P IN NEWTON. CONSTRUCT SAFETY IMPROVEMENTS.		Rail	Rail-Highway Grade Crossing Improvement	12	Greater Hickory MPO	RX-2012G	Division 12	RR					2027	\$492,000)	\$492,000	
GASTON	SR 2412 (LITTLE MOUNTAIN ROAD)	NCDOT	NSR CROSSING 729966J IN GASTONIA. CONSTRUCT SAFETY IMPROVEMENTS.		Rail	Rail-Highway Grade Crossing Improvement	12	Gaston-Cleveland-Lincoln MPO	RX-2012H	Division 12	RR					2027	\$556,000)	\$556,000	
ALEXANDER, CATAWBA, CLEVELAND, GASTON, IREDELL, LINCOLN	VARIOUS	NCDOT	HIGHWAY-RAIL GRADE CROSSING SAFETY IMPROVEMENTS IN DIVISION 12.		Rail	Rail-Highway Grade Crossing Improvement	12	Gaston-Cleveland-Lincoln MPO, Greater Hickory MPO, Charlotte Regional TPO	RX-2412											PROGRAMMED FOR PRELIMINARY ENGINEERING ONLY, INDIVIDUAL PROJECT AND FUNDING TO BE REQUESTED IN THE FUTURE AS NEEDED.





Division 13

Buncombe Burke Madison McDowell Mitchell Rutherford Yancey



	_		BASIC PROJECT INFORMATIO	N	_		_							FISC	AL YEAR PROJECT PH	ASE SCHEDULED TO	START				
COUNTY(S)	ROUTE/CITY	RESPONSIBLE AGENCY	DESCRIPTION	LENGTH (MILES)	MODE	FUNDING PROGRAM	DIVISION(S)	MPOs/RPOs	PROJECT ID	STI CATEGORY FUNDED	FUNDING SOURCE (SEE FUNDING SOURCES TAB FOR MORE INFO)	RIGHT-OF-WAY PROJECTED SCHEDULE	TOTAL REMAINING FUNDS NEEDED FOR RIGHT-OF-WAY	UTILITIES PROJECTED SCHEDULE	TOTAL REMAINING FUNDS NEEDED FOR UTILITIES	CONSTRUCTION PROJECTED SCHEDULE	TOTAL REMAINING FUNDS NEEDED FOR CONSTRUCTION	PROJECTED SCHEDULE FOR OTHER ACTIVITIES	TOTAL REMAINING FUNDS FOR OTHER ACTIVITIES	TOTAL REMAINING FUNDS NEEDED	COMMENT
BUNCOMBE	ASHEVILLE REGIONAL AIRPORT	ASHEVILLE REGIONA AIRPORT (AVL)	NL MODERNIZE AIRPORT TERMINAL BUILDING.		Aviation	Other	13	French Broad River MPO	AO-0001	Exempt	FED, L, S					2022	\$153,808,000			\$153,808,000	UNDER CONSTRUCTION. "FED" FUNDS ARE FAA FUNDS; "S" FUNDS ARE A STATE APPROPRIATION FROM THE HIGHWAY FUND; "L" FUNDS PROVIDED BY ASHEVILLE REGIONAL AIRPORT
BUNCOMBE	ASHEVILLE REGIONAL AIRPORT (AVL)	ASHEVILLE REGIONA AIRPORT (AVL)	AL AIRFIELD IMPROVEMENTS PROGRAM - RUNWAY CONSTRUCTION		Aviation	STI (Prioritization)	13	French Broad River MPO	AV-5735	Region G											UNDER CONSTRUCTION
BUNCOMBE	ASHEVILLE REGIONAL AIRPORT (AVL)	ASHEVILLE REGIONA AIRPORT (AVL)	NL EXPAND TERMINAL APRON TO THE SOUTH.		Aviation	STI (Prioritization)	13	French Broad River MPO	AV-5882	Statewide Mobility	О, Т					2019	\$6,695,000			\$6,695,000	COMPLETE.
BURKE	MAIN AVENUE EAST	NCDOT	2ND STREET SE TO US 70 IN HILDEBRAN. CONSTRUCT PEDESTRIAN IMPROVEMENTS.		Bike & Ped	Locally Selected	13	Greater Hickory MPO	BL-0001	Division 13	BGANY, BGDA, L	2025	\$100,000			2026	\$340,000	2024	\$80,000	\$520,000	\$272K IN STBG-DA FUNDS SWITCHED WITH \$272K IN BG-ANY AS PART OF FUND SWAP 5 19-22.
BUNCOMBE	NC 251/ SR 1781 (BROADWAY STREET)	NCDOT	CONSTRUCT PEDESTRIAN IMPROVEMENTS FROM US 19/23 NORTHBOUND EXIT RAMP TO NORTH OF SR 147 (RIVERSIDE DRIVE).	7 0.2	3 Bike & Ped	Locally Selected	13	French Broad River MPO	BL-0005	Division 13	BGDA, HSIP, S, S(M)					2022	\$1,124,000	2021	\$4,000	\$1,128,000	COMPLETE. "S(M)" FUNDS REPRESENT NCDOT DIVISION 13 CONTINGENCY FUNDS. "S" FUNDS REPRESENT EXTRA DIVISION 13 CONTINGENCY FUNDS TO COVER THE LOW BID.
BUNCOMBE	VARIOUS	NCDOT	CONSTRUCT PEDESTRIAN IMPROVEMENTS AT VARIOUS LOCATIONS WITHIN THE CITY OF ASHEVILLE (PRIMARIL WITHIN SCHOOL ZONES).		Bike & Ped	Locally Selected	13	French Broad River MPO	BL-0006	Division 13	BGDA, L					2026	\$750,000	2026	\$75,000	\$825,000	
BUNCOMBE	RICEVILLE ROAD	NCDOT	US 70 TO NORTH OF THE VETERANS AFFAIRS HOSPITAL DRIVEWAY. CONSTRUCT SIDEWALK AND CROSSING IMPROVEMENTS.	0.1	.6 Bike & Ped	Locally Selected	13	French Broad River MPO	BL-0076	Division 13	L, TADA					2025	\$1,028,000	2025	\$10,000	\$1,038,000	
BUNCOMBE	SWANNANOA GREENWAY	ASHEVILLE	BLEACHERY BOULEVARD TO GLENDALE DRIVE. CONSTRUCT GREENWAY.		Bike & Ped	Locally Selected	13	French Broad River MPO	BL-0077	Division 13	BGDA, L					2028	\$3,115,000	2027	\$10,000	\$3,125,000	
BUNCOMBE	TEXAS ROAD	MONTREAT	REPLACE EXISTING HIGHWAY BRIDGE WITH PEDESTRIA BRIDGE.	N	Bike & Ped	Locally Selected	13	French Broad River MPO	BL-0079	Division 13	BGDA, L					2024	\$181,000	2024	\$10,000	\$191,000	
BUNCOMBE	BLACK MOUNTAIN RIVERWALK GREENWAY	BLACK MOUTAIN	CONSTRUCT MULTI-USE PATH FROM EXISTING FLAT CREEK GREENWAY TRAILHEAD NORTH OF US 70 TO THI OAKS TRAIL.	E	Bike & Ped	Locally Selected	13	French Broad River MPO	EB-5547	Division 13											\$3.234M IN BGANY USED AS PART OF MULTIPLE FUND SWAPS. DUE TO COST CHANGES, THE TOTAL OF BGANY CHANGED TO \$2.991M. DUE TO COST CHANGES, THE TOTAL OF BGANY CHANGED TO \$2.915M.
BUNCOMBE	BLACK MOUNTAIN RIVERWALK GREENWAY	BLACK MOUTAIN	CONSTRUCT MULTI-USE PATH FROM BLACK MOUNTAIN AVENUE TO FLAT CREEK GREENWAY.	N	Bike & Ped	Locally Selected	13	French Broad River MPO	EB-5547A	Division 13	BGANY, L	2024	\$40,000			2025	\$1,559,000	2023	\$290,000	\$1,889,000	
BUNCOMBE	BLACK MOUNTAIN RIVERWALK GREENWAY	BLACK MOUTAIN	CONSTRUCT MULTI-USE PATH FROM BLACK MOUNTAIN AVENUE TO THE INTO THE OAKS TRAIL.	N	Bike & Ped	Locally Selected	13	French Broad River MPO	EB-5547B	Division 13	BGANY, L	2024	\$20,000			2025	\$1,551,000	2022	\$184,000	\$1,755,000	
BUNCOMBE	NC 251 (RIVERSIDE DRIVE) MULTI USE PATH	BUNCOMBE COUNT	Y US 19/23/70 (EXIT 25) TO US 25. CONSTRUCT MULTI- USE PATH VIA BEAVERDAM CREEK.		Bike & Ped	Locally Selected	13	French Broad River MPO	EB-5774	Division 13	BGDA, L							2020	\$2,000,000	\$2,000,000	\$2M IN BGANY USED AS PART OF FUND SWAP; PRELIMINARY ENGINEERING FUNDING IS FOR FORMER EB-5925 SECTION
BUNCOMBE	NC 251 (RIVERSIDE DRIVE) WOODFIN GREENWAY	ASHEVILLE	US 19/23/70 (EXIT 25) TO THE MILLS AT RIVERSIDE. CONSTRUCT MULTI-USE PATH.		Bike & Ped	Locally Selected	13	French Broad River MPO	EB-5774A	Division 13	BGDA, L, TADA	2024	\$4,259,000			2026	\$6,010,000			\$10,269,000	
BUNCOMBE	BEAVERDAM CREEK GREENWAY	ASHEVILLE	THE MILLS AT RIVERSIDE TO US 25. CONSTRUCT MULTI- USE PATH.	-	Bike & Ped	Locally Selected	13	French Broad River MPO	EB-5774B	Division 13	BGANY, BGDA, L, TADA	2025	\$608,000			2026	\$3,450,000			\$4,058,000	
BUNCOMBE	ASHEVILLE	ASHEVILLE	ON-STREET CROSSINGS AND CONNECTIONS FOR BICYCLISTS AND PEDESTRIANS IN ASHEVILLE'S EAST OF THE RIVERWAY.		Bike & Ped	Locally Selected	13	French Broad River MPO	EB-5790	Division 13	BGDA, L, TAANY					2024	\$1,639,000			\$1,639,000	PROJECT INCLUDES WORK AND TAANY FUNDING THAT WAS PREVIOUSLY INCLUDED UNDER EB-5919. \$772K OF STBG-DA FUNDS SWAPPED FOR \$772K IN TAP-ANYAREA FUNDS ON 6-9-23.
BURKE	MORGANTON	MORGANTON	MORGANTON DOWNTOWN GREENWAY CONNECTOR.		Bike & Ped	Locally Selected	13	Greater Hickory MPO	EB-5807	Division 13	BGANY, BGDA, L					2021	\$1,619,000			\$1,619,000	RIGHT-OF-WAY IN PROGRESS
CATAWBA, BURKE, CALDWELL	HICKORY	HICKORY	UPGRADE CURRENT PEDESTRIAN SIGNALS AND INSTAL NEW PEDESTRIAN SIGNALS.	L	Bike & Ped	Locally Selected	11, 12, 13	Greater Hickory MPO	EB-5808	Division 11, 12, 13	L, TADA					2024	\$402,000			\$402,000	\$322K IN STBG-DA FUNDS SWITCHED WITH \$322K IN BG-ANY AS PART OF FUND SWAP 5 19-22.
BUNCOMBE	REEMS CREEK GREENWAY	BUNCOMBE COUNT	CONSTRUCT MULTI-USE PATH ALONG REEMS CREEK Y CORRIDOR FROM WESTERN EDGE OF TOWN OF WEAVERVILLE TO KARPEN SOCCER FIELDS		Bike & Ped	Locally Selected	13	French Broad River MPO	EB-5821	Division 13											IN PROGRESS
BUNCOMBE	BENT CREEK GREENWAY	BUNCOMBE COUNT	Y CONSTRUCT MULTI-USE PATH FROM HOMINY CREEK RIVER PARK TO WESTERN NC FARMERS MARKET.		Bike & Ped	Locally Selected	13	French Broad River MPO	EB-5823	Division 13	BGDA, L							2029	\$400,000	\$400,000	
BUNCOMBE	ENKA HERITAGE TRAIL	NCDOT	WARREN HAYNES DRIVE AND SAND HILL ROAD INTERSECTION AND EAST OF US 19 / US 23 AND SAND HILL ROAD INTERSECTION. CONSTRUCT MULTI-USE PATH.		Bike & Ped	Locally Selected	13	French Broad River MPO	EB-5824	Division 13	BGANY, BGDA, L					2025	\$3,844,000	2021	\$1,310,000	\$5,154,000	\$4.4M IN BGANY USED AS PART OF FUND SWAP; \$660K OF BGANY IN CON MOVED TO PE; \$163K BGDA USED AS SWAP FOR \$163K BGANY PER EXCESS BGANY FROM EB-5547 BOARD APPROVED CHANGES.
BURKE	FONTA FLORA TRAIL	BURKE COUNTY	FONTA FLORA STATE TRAIL, INTERSECTION OF LAUREL RIDGE COURT AND NORTH POWERHOUSE ROAD TO TH PROPOSED HARRIS WHISNANT TRAILHEAD AT THE INTERSECTION OF HARRY WHISNANT ROAD AND COBB ROAD. CONSTRUCT BICYCLE AND PEDESTRIAN FACILIT		Bike & Ped	Locally Selected	13	Greater Hickory MPO	EB-5827	Division 13	BGANY, L	2023	\$626,000							\$626,000	\$410K IN STBG-DA FUNDS SWITCHED WITH \$410K IN BG-ANY AS PART OF FUND SWAP 5 19-22.
BUNCOMBE	ASHEVILLE	ASHEVILLE	COXE AVENUE, PATTON AVENUE TO SHORT COXE AVENUE. IMPROVE BICYCLE AND PEDESTRIAN INFRASTRUCTURE.		Bike & Ped	Locally Selected	13	French Broad River MPO	EB-5831	Division 13	BGANY, BGDA, L, TADA	2024	\$300,000			2025	\$11,001,000	2023	\$900,000	\$12,201,000	6-13-2022: \$7.552M IN STBG-DA FUNDS SWITCHED WITH \$7.552M IN BG-ANY AS PART OF FUND SWAP.
BURKE	HICKORY	HICKORY	RIVERWALK. CONSTRUCT MULTI-USE PATH FROM OLD LENOIR ROAD AT CITY OWNED PROPERTY TO END OF PROPOSED ROSALES BRIDGE.	0.5	9 Bike & Ped	Locally Selected	13	Greater Hickory MPO	EB-5939	Division 13	BGDA, L					2023	\$6,500,000			\$6,500,000	UNDER CONSTRUCTION.
BUNCOMBE	ASHEVILLE	ASHEVILLE	JOHNSTON BOULEVARD, PATTON AVENUE TO IONA CIRCLE. CONSTRUCT SIDEWALKS.	0.9	5 Bike & Ped	Locally Selected	13	French Broad River MPO	EB-5944	Division 13	BGDA, L					2024	\$2,350,000			\$2,350,000	
BUNCOMBE	ASHEVILLE	ASHEVILLE	NEW HAW CREEK ROAD, BEVERLY ROAD TO BELL ROAD CONSTRUCT SIDEWALKS.	0.7	9 Bike & Ped	Locally Selected	13	French Broad River MPO	EB-5947	Division 13	BGANY, L					2024	\$2,365,000	2024	\$10,000	\$2,375,000	\$1.9M IN BGANY USED AS PART OF FUND SWAP
BUNCOMBE	ASHEVILLE	ASHEVILLE	ONTEORA BOULEVARD, LINCOLN AVENUE TO RALEIGH ROAD. CONSTRUCT SIDEWALKS.	0.3	9 Bike & Ped	Locally Selected	13	French Broad River MPO	EB-5948	Division 13	BGDA, L, TADA					2023	\$1,140,000			\$1,140,000	UNDER CONSTRUCTION.

			BASIC PROJECT INFORMATION											FISC	AL YEAR PROJECT PHA	SE SCHEDULED TO S	TART				
COUNTY(S)	ROUTE/CITY	RESPONSIBLE AGENCY	DESCRIPTION	LENGTH (MILES)	MODE	FUNDING PROGRAM	DIVISION(S)	MPOs/RPOs	PROJECT ID	STI CATEGORY FUNDED	FUNDING SOURCE (SEE FUNDING SOURCES TAB FOR MORE INFO)	RIGHT-OF-WAY PROJECTED SCHEDULE	TOTAL REMAINING FUNDS NEEDED FOR RIGHT-OF-WAY	UTILITIES PROJECTED SCHEDULE	TOTAL REMAINING FUNDS NEEDED FOR UTILITIES	CONSTRUCTION PROJECTED SCHEDULE	TOTAL REMAINING FUNDS NEEDED FOR CONSTRUCTION	PROJECTED SCHEDULE FOR OTHER ACTIVITIES	TOTAL REMAINING FUNDS FOR OTHER ACTIVITIES	TOTAL REMAINING FUNDS NEEDED	COMMENT
BUNCOMBE, HENDERSON, HAYWOOD, MADISON	VARIOUS	NCDOT	FRENCH BROAD RIVER MPO TRANSPORTATION ALTERNATIVES (TA) PROGRAM.		Bike & Ped	Locally Selected	13, 14	French Broad River MPO	U-5535	Division 13, 14	L, TADA					2020	\$1,054,000			\$1,054,000	
CATAWBA, BURKE, CALDWELL, ALEXANDER	VARIOUS	NCDOT	GREATER HICKORY MPO TRANSPORTATION ALTERNATIVES (TAP) PROGRAM.		Bike & Ped	Locally Selected	11, 12, 13	Greater Hickory MPO	U-5546	Division 11, 12, 13	L, TADA					2023	\$3,265,000			\$3,265,000	
BUNCOMBE, BURKE, MADISON, MCDOWELL, MITCHELL, RUTHERFORD, YANCEY	, VARIOUS	NCDOT	DIVISION 13 PROGRAM TO UPGRADE INTERSECTIONS TO COMPLY WITH THE AMERICANS WITH DISABILITIES ACT (ADA) USING TRANSPORTATION ALTERNATIVES (TA) FUNDS.)	Bike & Ped	Other	13	High Country RPO, Foothills RPO, French Broad River MPO, Greater Hickory MPO, Land-of-Sky RPO	BO-2413	Division 13	TA, TALTS					2024	\$5,000,000	2024	\$500,000	\$5,500,000	
BUNCOMBE, BURKE, MADISON, MCDOWELL, MITCHELL, RUTHERFORD, YANCEY	, VARIOUS	NCDOT	DIVISION 13 PROGRAM TO UPGRADE INTERSECTIONS TO COMPLY WITH THE AMERICANS WITH DISABILITIES ACT (ADA) USING TRANSPORTATION ALTERNATIVES (TA) FUNDS.)	Bike & Ped	Other	13	High Country RPO, Foothills RPO, French Broad River MPO, Greater Hickory MPO, Land-of-Sky RPO	R-5793	Division 13	S, TA					2020	\$3,600,000			\$3,600,000	UNDER CONSTRUCTION. "HF" FUNDS ARE STATE HIGHWAY FUNDS. HSIP FUNDS TO BE USED ON R-5793KB.
McDOWELL	SR 1703 (BALDWIN AVENUE)	MARION	PERRY STREET TO US 70 (E COURT ST). CONSTRUCT CURB AND GUTTER, AND SIDEWALK ALONG EAST SIDE AND INSTALL CROSSWALKS.	0.56	Bike & Ped	STI (Prioritization)	13	Foothills RPO	EB-5753	Division 13	L, TA5T50, TAANY	2025	\$100,000			2026	\$312,000	2021	\$25,000	\$437,000	
винсомве	GREENWAY WILMA DYKEMAN	NCDOT	NORTHERN TERMINUS NEAR RIVERSIDE DRIVE AND HILL STREET TO PEARSON BRIDGE ROAD. CONSTRUCT MULTI- USE PATH ALONG THE FRENCH BROAD RIVER.	1.48	Bike & Ped	STI (Prioritization)	13	French Broad River MPO	EB-5822	Division 13	L, TAANY	2025	\$129,000			2026	\$4,000,000	2021	\$600,000	\$4,729,000	\$1M OF STBG-DA FUNDS SWAPPED FOR \$1M IN TAP-ANYAREA FUNDS ON 6-9-23.
RUTHERFORD	THERMAL BELT RAIL TRAIL	NCDOT	US 64/74A IN RUTHERFORDTON TO FORREST HUNT DRIVE. CONSTRUCT INTERSECTION IMPROVEMENTS AT SELECTED LOCATIONS ALONG RAIL CORRIDOR.	6.18	Bike & Ped	STI (Prioritization)	13	Foothills RPO	EB-5915	Division 13	HF, L, TAANY					2022	\$526,000			\$526,000	UNDER CONSTRUCTION.
McDOWELL	FONTA FLORA TRAIL	MCDOWELL COUN	TY US 70 TO RESISTOFLEX ROAD. CONSTRUCT GREENWAY.	1.57	Bike & Ped	STI (Prioritization)	13	Foothills RPO	EB-5916	Division 13	L, TA5200, TAANY	2025	\$75,000			2025	\$3,063,000	2021	\$560,000	\$3,698,000	
MADISON	MARSHALL	MARSHALL	US 25/70, SR 1601 (DERINGER DRIVE) TO BEGINNING OF INGLE'S PARKING LOT. CONSTRUCT SIDEWALKS, INSTALL CROSSWALKS, ADA RAMPS, PEDESTRIAN SIGNAL AND PEDESTRIAN REFUGE.	0.14	Bike & Ped	STI (Prioritization)	13	Land-of-Sky RPO	EB-5918	Division 13	L, TALT5					2025	\$150,000	2023	\$45,000	\$195,000	
BUNCOMBE	DEAVERVIEW ROAD	ASHEVILLE	US 19/23/74A (PATTON AVENUE) TO WESTMORE DRIVE IN ASHEVILLE. CONSTRUCT SIDEWALK.	0.75	Bike & Ped	STI (Prioritization)	13	French Broad River MPO	EB-5965	Division 13	L, TAANY	2026	\$250,000			2027	\$2,245,000	2024	\$710,000	\$3,205,000	
RUTHERFORD	THERMAL BELT RAIL TRAIL IN RUTHERFORDTON.	NCDOT	CONSTRUCT SIDEWALK CONNECTIONS TO THERMAL BELT RAIL TRAIL ALONG VICTORY DRIVE, ALLEN STREET/RAILROAD STREET, PINE STREET, BROADWAY, EAST LIBERTY STREET/BEAVER STREET, MAIN STREET, AND WESTVIEW STREET	2.78	Bike & Ped	STI (Prioritization)	13	Foothills RPO	EB-5966	Division 13	L, TAANY	2025	\$300,000			2026	\$750,000	2024	\$150,000	\$1,200,000	
BURKE	COLLEGE STREET MULTIMODAL CONNECTOR	MORGANTON	NORTH GREEN STREET TO US 70 IN MORGANTON. CONSTRUCT MULTI-USE PATH.	1.33	Bike & Ped	STI (Prioritization)	13	Greater Hickory MPO	EB-5978	Division 13	L, TAANY	2024	\$100,000			2025	\$2,900,000			\$3,000,000	
BUNCOMBE	NEW LEICESTER HIGHWAY	ASHEVILLE	NEW LEICESTER HIGHWAY, CITY LIMITS TO PATTON AVENUE IN ASHEVILLE. CONSTRUCT SIDEWALK.		Bike & Ped	Transition	13	French Broad River MPO	U-5190	Pre-STI (Transition)	BGANY, BGDA, L	2020	\$241,000			2022	\$3,322,000			\$3,563,000	UNDER CONSTRUCTION. \$2.199M IN BGANY USED AS PART OF FUND SWAP; PROJECT ADMINISTERED BY CITY OF ASHEVILLE
BUNCOMBE, MADISON	I-26 (US 19/US 23)	NCDOT	SR 1781 (BROADWAY STREET) IN ASHEVILLE TO TENNESSEE STATE LINE AT SAMS GAP. MULTI-LANE FREEWAY, PART ON NEW LOCATION.	28.3	Highway	Appalachian Development Highway System	13	French Broad River MPO, Land-of- Sky RPO	A-0010												COORDINATE WITH B-4442, B-4443, B-4444.
BUNCOMBE	I-26 (US 19/US 23)	NCDOT	SR 1781 (BROADWAY STREET) TO US 25/70	6.5	Highway	Appalachian Development Highway System	13	French Broad River MPO	A-0010AA	Region G	T	2028	\$42,700,000	2028	\$1,000,000	2031	\$279,800,000			\$323,500,000	
BUNCOMBE	I-26 (US 19/US 23)	NCDOT	US 25/70 TO SR 2207 (N BUNCOMBE SCHOOL ROAD)	15.1	Highway	Appalachian Development Highway System	13	French Broad River MPO	A-0010AB	Not Funded	Т	NOT FUNDED	\$5,600,000	NOT FUNDED		NOT FUNDED	\$72,000,000	NOT FUNDED		\$77,600,000	
BUNCOMBE	I-26 (US 19/US 23)	NCDOT	SR 2207 (N BUNCOMBE SCHOOL ROAD) TO SOUTH OF SF 2148 (STOCKTON ROAD)	3	Highway	Appalachian Development Highway System Appalachian	13	French Broad River MPO	A-0010AC	Not Funded	Т	NOT FUNDED	\$700,000	NOT FUNDED		NOT FUNDED	\$27,000,000	NOT FUNDED		\$27,700,000	
BUNCOMBE, MADISON	I-26 (US 19/US 23)	NCDOT	SOUTH OF SR 2148 IN BUNCOMBE COUNTY TO NORTH OF NC 213	2.975	Highway	Development Highway System Appalachian	13	Land-of-Sky RPO, French Broad River MPO	A-0010BA												COMPLETE
MADISON	I-26 (US 19/US 23)	NCDOT	NORTH OF NC 213 TO NORTH OF US 19	1.762	Highway	Development Highway System Appalachian	13	Land-of-Sky RPO	A-0010BB												COMPLETE
MADISON	I-26 (US 19/US 23)	NCDOT	NORTH OF US 19 TO SR 1318 (BIG LAUREL ROAD) AT LAUREL CREEK	6.08	Highway	Development Highway System Appalachian	13	Land-of-Sky RPO	A-0010C												COMPLETE
MADISON	I-26 (US 19/US 23)	NCDOT	SR 1318 (BIG LAUREL ROAD) AT LAUREL CREEK TO THE TENNESSEE STATE LINE AT SAMS GAP	2.98	Highway	Development Highway System Appalachian	13	Land-of-Sky RPO	A-0010D												COMPLETE
BURKE	NEW ROUTE	NCDOT	CONSTRUCT ACCESS ROAD INTO BURKE COUNTY INDUSTRIAL PARK.	0.36	Highway	Development Highway System Appalachian	13	Greater Hickory MPO	HA-0001	Exempt	ADHSL					2024	\$1,700,000			\$1,700,000	= \$1,900,000
RUTHERFORD	NEW ROUTE	NCDOT	CONSTRUCT NEW ACCESS ROAD AT RUTHERFORDTON INDUSTRIAL PARK.	0.14	Highway	Development Highway System Appalachian	13	Foothills RPO	HA-0005	Exempt	ADHSL	2024	\$15,000			2025	\$900,000	2022	\$15,000	\$930,000	ARC PROJECT NO. 20187, AWARD AMOUNT = \$930,045
McDOWELL	NEW ROUTE	NCDOT	CONSTRUCT ACCESS ROAD TO UNIVERSAL PROPERTY.	0.17	Highway	Appalachian Development Highway System	13	Foothills RPO	R-5964	Exempt	ADHSL					2021	\$922,000			\$922,000	AWARD AMOUNT = \$987,112
BURKE	SR 1687 (GOAT FARM ROAD)	NCDOT	IMPROVE EXISTING SR 1687 (GOAT FARM ROAD) ACCESS ROAD INTO THE PROPOSED INDUSTRIAL PARK.	0.88	Highway	Appalachian Development Highway System	13	Greater Hickory MPO	R-5967	Exempt	ADHSL, L					2023	\$2,152,000			\$2,152,000	ARC PROJECT # 19768; AWARD AMOUNT = \$1,500,000; LOCAL FUNDING PROVIDED BY CITY OF HICKORY. UNDER CONSTRUCTION.
BURKE	MORGANTON	NCDOT	SOUTH STERLING STREET TO WEST PARKER ROAD. CONSTRUCT CONNECTOR ROAD.	0.22	Highway	Appalachian Development Highway System	13	Greater Hickory MPO	U-6057	Exempt											UNDER CONSTRUCTION. ARC PROJECT NO. 18703. AWARD AMOUNT = \$1,374,714.

			BASIC PROJECT INFORMATION	N										FISC	CAL YEAR PROJECT PHA	ASE SCHEDULED TO	START				
COUNTY(S)	ROUTE/CITY	RESPONSIBLE AGENCY	DESCRIPTION	LENGTH (MILES)	MODE	FUNDING PROGRAM	DIVISION(S)	MPOs/RPOs	PROJECT ID	STI CATEGORY FUNDED	FUNDING SOURCE (SEE FUNDING SOURCES TAB FOR MORE INFO)	RIGHT-OF-WAY PROJECTED SCHEDULE	TOTAL REMAINING FUNDS NEEDED FOR RIGHT-OF-WAY	UTILITIES PROJECTED SCHEDULE	TOTAL REMAINING FUNDS NEEDED FOR UTILITIES	CONSTRUCTION PROJECTED SCHEDULE	TOTAL REMAINING FUNDS NEEDED FOR CONSTRUCTION	PROJECTED SCHEDULE FOR OTHER ACTIVITIES	TOTAL REMAINING FUNDS FOR OTHER ACTIVITIES	TOTAL REMAINING FUNDS NEEDED	COMMENT
BUNCOMBE	NEW ROUTE- ENKA HERITAGE ROAD	NCDOT	CONSTRUCT ACCESS ROAD FOR HAAKON INDUSTRIES IN ENKA COMMERCE PARK.	0.3	B Highway	Appalachian Development Highway System	13	French Broad River MPO	U-6251	Exempt	ADHSL							2022	\$140,000	\$140,000	ARC PROJECT #19852, AWARD AMOUNT = 53,300,000; LOCAL FUNDS PROVIDED BY BUNCOMBE COUNTY. STATE FUNDS ARE SPOT MOBILITY FUNDS.
винсомве	NEW ROUTE - ENKA HERITAGE ROAD	NCDOT	US 19/23 (SMOKEY PARK HIGHWAY) TO WALKOFF WAY. CONSTRUCT ACCESS ROAD ON NEW LOCATION.	0.3	B Highway	Appalachian Development Highway System	13	French Broad River MPO	U-6251A	Exempt	ADHSL, L					2022	\$2,850,000			\$2,850,000	UNDER CONSTRUCTION.
BUNCOMBE	US 19/23 (SMOKEY PARK HIGHWAY)	NCDOT	ENKA HERITAGE ROAD INTERSECTION. CONSTRUCT FINAL INTERSECTION IMPROVEMENTS.	0.5	5 Highway	Appalachian Development Highway System	13	French Broad River MPO	U-6251B	Exempt	ADHSL, L, S	2022	\$900,000			2023	\$395,000			\$1,295,000	UNDER CONSTRUCTION.
MADISON	SR 1503 (LAUREL VALLEY)	NCDOT	REPLACE BRIDGE 560246 OVER LAUREL CREEK.	0.25	5 Highway	Bridges	13	French Broad River MPO, Land-of- Sky RPO	B-4182	Division 13											CONSTRUCTION FUNDED WITH STATE LEGISLATIVE BRIDGE PROGRAM FUNDS (17BP.13.R.105)
BUNCOMBE	US 19/US 23/US 25/ US 70	NCDOT	REPLACE BRIDGE 100370, AND BRIDGE 100373 OVER REEMS CREEK.	0.25	Highway	Bridges	13	French Broad River MPO	B-4442	Statewide Mobility	NHPB	2022	\$400,000			2022	\$29,996,000			\$30,396,000	COORDINATE WITH A-0010 A, UNDER CONSTRUCTION.
BUNCOMBE	US 19/US 23/US 25/ US 70	NCDOT	REPLACE BRIDGE 100345, AND BRIDGE 100346 OVER SR	0.25	Highway	Bridges	13	French Broad River MPO	B-4443	Statewide Mobility	BFP	2025	\$720,000			2029	\$15,001,000			\$15,721,000	COORDINATE WITH A-0010A
BUNCOMBE	US 19/23/25/70	NCDOT	REHABILITATE DECK ON BRIDGE 100353 OVER SR 1882.	0.25	Highway	Bridges	13	French Broad River MPO	B-4444	Statewide	BFP					2028	\$1,000,000			\$1,000,000	COORDINATE WITH A-0010A
BURKE	US 64/70	NCDOT	REPLACE BRIDGE 110099 OVER SOUTHERN RAILROAD.	0.25		Bridges	13	Greater Hickory MPO	B-5869	Mobility Region G	BFP, BGDA	2021	\$3,200,000	2021	\$270,000	2023	\$25,861,000				\$2.56M IN BFP FUNDS SWITCHED WITH \$2.56M IN STBG-DA AS PART OF FUND SWAP 5-19-22. UNDER CONSTRUCTION.
RUTHERFORD	SR 1306 (BILLS CREEK ROAD)	NCDOT	REPLACE BRIDGE 800628 OVER LAKE LURE DAM AND BROAD RIVER.	0.25	6 Highway	Bridges	13	Foothills RPO	B-5871	Division 13	BGOFF	2025	\$4,600,000			2028	\$20,800,000				RIGHT-OF-WAY IN PROGRESS.
RUTHERFORD	US 74	NCDOT	REPLACE BRIDGE 800083 AND BRIDGE 800084 OVER		Highway	Bridges	13	Foothills RPO	B-5876	Statewide	HFB					2025	\$9,798,000			\$9,798,000	RIGHT-OF-WAY IN PROGRESS
MADISON	SR 1395	NCDOT	SECOND BROAD RIVER. REPLACE BRIDGE 560071 OVER BIG LAUREL CREEK.	0.25	Highway	Bridges	13	Land-of-Sky RPO	B-5989	Mobility Division 13	BGOFF	2022	\$13,000	2023	\$130,000	2023	\$4,600,000			\$4,743,000	UNDER CONSTRUCTION.
MADISON	SR 1183 (UPPER SHUT-IN ROAD)	NCDOT	REPLACE BRIDGE 560302 OVER SHUT IN CREEK.	0.25	Highway	Bridges	13	Land-of-Sky RPO	B-6010	Division 13											UNDER CONSTRUCTION
BURKE	SR 1430 (HARLAND ROAD)	NCDOT	REPLACE BRIDGE 110145 OVER BRISTOL CREEK.	0.25	6 Highway	Bridges	13	Greater Hickory MPO	B-6011	Division 13	BGOFF	2022	\$65,000			2022	\$725,000			\$790,000	DESIGN-BUILD, COMBINED LETTING WITH B- 5013, B-6014, & B-6016. UNDER CONSTRUCTION.
MADISON	SR 1341 (FOSTER CREEK ROAD)	NCDOT	REPLACE BRIDGE 560073 OVER FOSTER CREEK.	0.25	5 Highway	Bridges	13	French Broad River MPO	B-6012	Division 13	Т					2019	\$4,828,000			\$4,828,000	COMPLETE - BUILD NC BOND FUNDING: \$3.45M FOR CONSTRUCTION, PAYBACK FY 2021-2035 (FY 2021 / YR 2&3 SALE).
MITCHELL	SR 1106 (LYNN GAP ROAD)	NCDOT	REPLACE BRIDGE 600207 OVER GRASSY CREEK.	0.25	5 Highway	Bridges	13	High Country RPO	B-6013	Division 13	BGOFF	2022	\$40,000			2022	\$800,000			\$840,000	UNDER CONSTRUCTION. DESIGN-BUILD; COMBINED LETTING WITH B-6011, B-6014, & B-6016
McDOWELL	SR 1781 (POLLY SPOUT ROAD)	NCDOT	REPLACE BRIDGE 580312 OVER SECOND BROAD RIVER.	0.25	6 Highway	Bridges	13	Foothills RPO	B-6014	Division 13	BGOFF	2022	\$100,000			2022	\$4,831,000			\$4,931,000	DESIGN-BUILD; COMBINED LETTING WITH B- 5011, B-6013, & B-6016. UNDER CONSTRUCTION.
BURKE	SR 1913 (SUGAR LOAF ROAD)	NCDOT	REPLACE BRIDGE 110237 OVER ROCK CREEK.	0.25	5 Highway	Bridges	13	Greater Hickory MPO	B-6015	Division 13	BGOFF	2021	\$100,000			2021	\$1,369,000			\$1,469,000	RIGHT-OF-WAY AND CONSTRUCTION TO BE COMBINED WITH B-6018. UNDER CONSTRUCTION.
BUNCOMBE	SR 2027 (MARTINS CREEK ROAD)	NCDOT	REPLACE BRIDGE 100142 OVER MARTIN CREEK.	0.25	5 Highway	Bridges	13	Land-of-Sky RPO	B-6016	Division 13	BGOFF	2022	\$50,000			2022	\$700,000			\$750,000	UNDER CONSTRUCTION. DESIGN-BUILD; COMBINED LETTING WITH B-6011, B-6013, & B-6014
MADISON	SR 1151 (BALTIMORE BRANCH ROAD)	NCDOT	REPLACE BRIDGE 560222 OVER BACK BRANCH.	0.25	Highway	Bridges	13	Land-of-Sky RPO	B-6017	Division 13											UNDER CONSTRUCTION
BUNCOMBE	SR 1296 (BROOKS BRANCH ROAD)	NCDOT	REPLACE BRIDGE 100536 OVER NEWFOUND CREEK.	0.25	5 Highway	Bridges	13	French Broad River MPO	B-6018	Division 13	BGOFF	2021	\$55,000			2021	\$872,000			\$927,000	RIGHT-OF-WAY IN PROGRESS. RIGHT-OF- WAY AND CONSTRUCTION TO BE COMBINED WITH B-6015. UNDER CONSTRUCTION.
MADISON	SR 1127 (ROBERTS BRANCH ROAD)	NCDOT	REPLACE BRIDGE 560311 OVER ROBERTS BRANCH.	0.25	Highway	Bridges	13	Land-of-Sky RPO	B-6019	Division 13											UNDER CONSTRUCTION
RUTHERFORD	SR 2125 (HARRIS HENRIETTA	NCDOT	REPLACE BRIDGE 800145 OVER FLOYDS CREEK.	0.25	Highway	Bridges	13	Foothills RPO	B-6047	Division 13	BGOFF	2024	\$210,000			2025	\$2,700,000			\$2,910,000	RIGHT-OF-WAY IN PROGRESS.
BURKE	ROAD) I-40	NCDOT	REPLACE BRIDGES 110114 AND 110120 OVER SILVER	0.25		Bridges	13	Greater Hickory MPO	BR-0130	Statewide	BFP					2030	\$11,800,000			\$11,800,000	
BURKE	SR 1001 (CONNELLY SPRINGS	NCDOT	CREEK. REPLACE BRIDGE 110010 OVER CATAWBA RIVER.	0.25		Bridges	13	Greater Hickory MPO	R-3430B	Mobility Highway Fund		2022	\$880,000	2022	\$370,000	2025	\$22,900,000				RIGHT-OF-WAY IN PROGRESS.
BURKE, CALDWELL	ROAD) US 321	NCDOT	INTERIM STRUCTURE IMPROVEMENTS ON US 321	0.5	Highway	Bridges	11, 13	Greater Hickory MPO	U-4700AA	Statewide	NHP	-222	Ç000,000	-722	45.5,000	2022	\$2,550,000		1		UNDER CONSTRUCTION.
BUNCOMBE	1-26	NCDOT	SOUTHBOUND BRIDGE OVER LAKE HICKORY. CONSTRUCT NEW INTERCHANGE NEAR AN ACCESS ROAL NEAR MILEMARKER 35, CONNECTING TO FREDERICK LAW OLMSTEAD WAY EAST.		L Highway	Economic Development	13	French Broad River MPO	HE-0001	Mobility Exempt	ADHSL, S					2024	\$32,500,000			\$32,500,000	THIS IS AN ECONOMIC DEVELOPMENT PROJECT FOR PRATT AND WHITNEY. STATE FUNDS ARE AN APPROPRIATION BY THE GENERAL ASSEMBLY.
BUNCOMBE	WALK OFF WAY	NCDOT	CONSTRUCT WALK OFF WAY EXTENSION FOR HAAKON INDUSTRIES IN ENKA COMMERCE PARK.	0.27	7 Highway	Economic Development	13	French Broad River MPO	U-6230	Division 13	т					2021	\$1,300,000			\$1,300,000	JENERAL ASSEMBLY. THIS IS AN ECONOMIC DEVELOPMENT PROJECT FOR HAAKON INDUSTRIES. AWARD AMOUNT = \$1,300,000 - COMPLETE.
McDOWELL	I-40	NCDOT	SR 1001 (SUGAR HILL ROAD)/MILE MARKER 81 TO NC 226/MILE MARKER 86. PAVEMENT REHABILITATION.	4.97	7 Highway	Interstate Maintenance	13	Foothills RPO	HI-0009	Statewide Mobility	NHPIM					2028	\$14,900,000			\$14,900,000	
McDOWELL	I-40	NCDOT	MILE MARKER 67 TO MILE MARKER 73 (OLD FORT MOUNTAIN). CONSTRUCT SAFETY AND DRAINAGE IMPROVEMENTS, REHABILITATE PAVEMENT, AND RECONSTRUCT MEDIAN BARRIER.	5.95	5 Highway	Interstate Maintenance	13	Foothills RPO	HI-0010	Statewide Mobility	PROTCT					2023	\$17,600,000			\$17,600,000	UNDER CONSTRUCTION.
BUNCOMBE	I-40	NCDOT	EAST OF SR 1224 (MONTE VISTA ROAD) TO PAVEMENT JOINT WEST OF SR 3412 (SAND HILL ROAD). RECONSTRUCT PAVEMENT.	1.39) Highway	Interstate Maintenance	13	French Broad River MPO	I-2513AA	Statewide Mobility	HP, NHFP, NHPIM	2023	\$2,000,000	2023	\$100,000	2024	\$64,100,000				TO BE LET WITH I-2513AB. \$4M IN HP FUNDS REPRESENT FEDERAL EARMARK, DEMO ID NC197 FROM FY 2023 APPROPRIATIONS ACT. RIGHT-OF-WAY IN PROGRESS.
MADISON	I-26	NCDOT	TENNESSEE STATE LINE TO MILE MARKER 9. PAVEMENT AND BRIDGE REHABILITATION.	9	Highway	Interstate Maintenance	13	Land-of-Sky RPO	I-5831												
MADISON	I-26	NCDOT	TENNESSEE STATE LINE TO MILE MARKER 9. REPLACE CURB AND DRAINAGE BOXES, AND REHABILITATE BRIDGES.	9.04	1 Highway	Interstate Maintenance	13	Land-of-Sky RPO	I-5831A	Statewide Mobility	BGLT5					2022	\$8,728,000			\$8,728,000	UNDER CONSTRUCTION.
MADISON	I-26	NCDOT	TENNESSEE STATE LINE TO MILE MARKER 9. REHABILITATE PAVEMENT.	9.04	1 Highway	Interstate Maintenance	13	Land-of-Sky RPO	I-5831B	Statewide Mobility	BGLT5					2025	\$9,000,000			\$9,000,000	
												_									

			BASIC PROJECT INFORMATION	N										FISC	AL YEAR PROJECT PHA	ASE SCHEDULED TO	START				
											FUNDING SOURCE		TOTAL REMAINING				TOTAL REMAINING				
COUNTY(S)	ROUTE/CITY	RESPONSIBLE AGENCY	DESCRIPTION	LENGTH (MILES)	MODE	FUNDING PROGRAM	DIVISION(S)	MPOs/RPOs	PROJECT ID	STI CATEGORY FUNDED		RIGHT-OF-WAY PROJECTED SCHEDULE	FUNDS NEEDED FOR RIGHT-OF-WAY	UTILITIES PROJECTED SCHEDULE	TOTAL REMAINING FUNDS NEEDED FOR UTILITIES	CONSTRUCTION PROJECTED SCHEDULE	FUNDS NEEDED FOR CONSTRUCTION	PROJECTED SCHEDULE FOR OTHER ACTIVITIES	TOTAL REMAINING FUNDS FOR OTHER ACTIVITIES	TOTAL REMAINING FUNDS NEEDED	COMMENT
BUNCOMBE	1-40	NCDOT	MILE MARKER 37 TO MILE MARKER 44. REHABILIATE PAVEMENT AND BRIDGES.	6.5	Highway	Interstate Maintenance	13	French Broad River MPO	I-5888	Statewide Mobility											
BUNCOMBE	I-40	NCDOT	MILE MARKER 37 TO MILE MARKER 44. REHABILITATE PAVEMENT AND BRIDGES.	6.73	Highway	Interstate Maintenance	13	French Broad River MPO	I-5888A	Statewide Mobility											COMPLETE
BUNCOMBE	I-40	NCDOT	MILE MARKER 37 TO MILE MARKER 44. REHABILITATE BRIDGES.	7.17	Highway	Interstate Maintenance	13	French Broad River MPO	I-5888B	Statewide Mobility	NHPIM					2027	\$4,110,000			\$4,110,000	
BUNCOMBE	I-40	NCDOT	MILE MARKER 44 TO MILE MARKER 50. REHABILTATE PAVEMENT AND PRESERVE BRIDGES.	4	Highway	Interstate Maintenance	13	French Broad River MPO	I-5889												
BUNCOMBE	I-40	NCDOT	MILE MARKER 46 TO MILE MARKER 50. PRESERVE BRIDGES.	4.65	Highway	Interstate Maintenance	13	French Broad River MPO	I-5889A	Statewide Mobility											COMPLETED
BUNCOMBE	I-40	NCDOT	MILE MARKER 44 TO MILE MARKER 50. REHABILITATE PAVEMENT AND PRESERVE BRIDGES 100352, 100356, 100344, 100347, 100339, AND 100334.	4.62	Highway	Interstate Maintenance	13	French Broad River MPO	I-5889B	Statewide Mobility	NHPIM, T					2023	\$36,186,000			\$36,186,000	UNDER CONSTRUCTION.
BUNCOMBE	I-40	NCDOT	MILEMARKER 55 TO MILEMARKER 67.5. PAVEMENT REHABILITATION.	11.99	Highway	Interstate Maintenance	13	French Broad River MPO	I-5890	Statewide Mobility	NHPIM					2019	\$23,160,000			\$23,160,000	COMPLETE - GARVEE BOND FUNDING: \$18M FOR CONSTRUCTION, PAYBACK FY 2019-2033.
BURKE	I-40	NCDOT	MILE MARKER 93 TO MILE MARKER 119. REHABILITATE PAVEMENT AND BRIDGES.	23.92	Highway	Interstate Maintenance	13	Greater Hickory MPO	I-5891												
BURKE	I-40	NCDOT	MILE MARKER 93 TO MILE MARKER 119. REHABILITATE PAVEMENT.	25./3	Highway	Interstate Maintenance	13	Greater Hickory MPO	I-5891A	Statewide Mobility											COMPLETE
BURKE	I-40	NCDOT	MILE MARKER 93 TO MILE MARKER 119. REHABILITATE BRIDGES.	26.03	Highway	Interstate Maintenance	13	Greater Hickory MPO	I-5891B	Statewide Mobility	NHPIM					2029	\$4,000,000			\$4,000,000	
McDOWELL	I-40	NCDOT	MILE MARKER 73 TO MILE MARKER 81. PAVEMENT REHABILITATION.	12.99	Highway	Interstate Maintenance	13	Foothills RPO	I-5900	Statewide Mobility	NHFP, NHPIM					2027	\$25,098,000			\$25,098,000	
BUNCOMBE	I-240	NCDOT	MILEMARKER 4 TO MILEMARKER 9. PAVEMENT REHABILITATION.	4.69	Highway	Interstate Maintenance	13	French Broad River MPO	I-5901	Statewide Mobility	NHPIM					2027	\$20,907,000			\$20,907,000	
BUNCOMBE	I-40	NCDOT	MILEMARKER 50 TO MILEMARKER 55. PAVEMENT REHABILITATION.	4.96	Highway	Interstate Maintenance	13	French Broad River MPO	I-6063	Statewide Mobility	NHPIM, S(M)					2020	\$30,222,000			\$30,222,000	UNDER CONSTRUCTION - GARVEE BOND FUNDING - \$5M FOR CONSTRUCTION, PAYBACK FY 2020-2034 \$2.9M STBG-ANY AREA PROVIDED AS PART
BUNCOMBE	US 19/23 BUSINESS (HAYWOOD ROAD)	NCDOT	UPGRADE ROADWAY (INCLUDING RESURFACING AND PEDESTRIAN IMPROVEMENTS) FROM US 19/23/74 (PATTON AVENUE) TO RIDGELAWN ROAD.	1.88	Highway	Locally Selected	13	French Broad River MPO	HL-0003	Region G	BGANY, BGDA, S(M)					2024	\$7,523,000	2022	\$320,000	\$7,843,000	OF FUND SWAP, "S(M)" FUNDS REPRESENT NCDOT DIVISION 13 HMIP FUNDS; STBG-DA FUNDS ARE EXEMPT SINCE THEY ARE BEING USED ON AN ELIGIBLE REGIONAL IMPACT PROJECT.
випсомве	I-240	NCDOT	US 70 (CHARLOTTE STREET) INTERSECTIONS. CONSTRUC PEDESTRIAN IMPROVEMENTS AND A RIGHT TURN LANE ON THE I-240 EASTBOUND OFF-RAMP.		Highway	Locally Selected	13	French Broad River MPO	HL-0012	Exempt	BGDA, S(M)					2023	\$1,680,000			\$1,680,000	UNDER CONSTRUCTION. "S(M)" FUNDS REPRESENT SPOT MOBILITY AND HIGH IMPACT/LOW COST FUNDS; STBG-DA FUNDS ARE EXEMPT SINCE THEY ARE BEING USED ON AN ELIGIBLE STATEWIDE MOBILITY PROJECT. PE AND ROW FUNDED UNDER SM-5713E (HIGHWAY FUNDS).
BUNCOMBE	9TH STREET	NCDOT	REPLACE BRIDGE 100522 OVER TOMAHAWK BRANCH IN BLACK MOUNTAIN.	ı	Highway	Locally Selected	13	French Broad River MPO	HL-0013	Division 13	BGANY, BGDA, L	2024	\$120,000			2026	\$680,000	2022	\$315,000	\$1,115,000	544K STBG-ANYAREA PROVIDED AS PART OF FUND SWAP
BUNCOMBE	SR 3214 (BILTMORE AVENUE)	ASHEVILLE	WHITE FAWN DRIVE INTERSECTION. INSTALL A TRAFFIC SIGNAL AND CONSTRUCT PEDESTRIAN IMPROVEMENTS.		Highway	Locally Selected	13	French Broad River MPO	HL-0014	Division 13	BGANY, BGDA, L	2025	\$25,000			2026	\$340,000	2022	\$75,000	\$440,000	320K STBG-ANYAREA PROVIDED AS PART OF FUND SWAP
RUTHERFORD	US-221A (CHARLOTTE ROAD / MAIN STREET)	NCDOT	CONSTRUCT COMPLETE STREET TO INCLUDE INTERSECTION IMPROVEMENTS, MULTI-USE PATH, SIDEWALKS, AND IMPROVED TRANSIT FACILITIES.	6.08	Highway	Locally Selected	13	Foothills RPO	HL-0065	Division 13	5311, DP, HSIP, L, S(M)	2024	\$1,050,000	2024	\$2,110,000	2025	\$20,110,000	2023	\$1,140,000	\$24,410,000	"DP" = RAISE GRANT; S(M) CONSISTS OF \$100K NCDDT SAFETY, \$1M HIGH IMPACT LOW COST, \$750K HMIP, \$500K NCDOT TRANSIT, & \$10K NCDOT COMBINED CAPITAL GRANT
BUNCOMBE, HENDERSON, HAYWOOD, MADISON	VARIOUS	NCDOT	UNALLOCATED CARBON REDUCTION PROGRAM FUNDS IN THE FRENCH BROAD RIVER METROPOLITAN PLANNING ORGANIZATION.		Highway	Locally Selected	13, 14	French Broad River MPO	HL-0090	Exempt	CRPDA, L					2023	\$0				
CALDWELL	VARIOUS	NCDOT	UNALLOCATED CARBON REDUCTION PROGRAM FUNDS IN THE GREATER HICKORY PLANNING ORGANIZATION.		Highway	Locally Selected	11, 12, 13	Greater Hickory MPO	HL-0100	Exempt	CRPDA, L					2023	\$0				
BUNCOMBE, HENDERSON, HAYWOOD CATAWBA, BURKE,	VARIOUS	NCDOT	STBG-DA IN THE FRENCH BROAD RIVER METROPOLITAN PLANNING ORGANIZATION.		Highway	Locally Selected	13, 14	French Broad River MPO	U-5100	Division 13, 14	BGDA, L					2020	\$49,183,000			\$49,183,000	
CALDWELL, ALEXANDER BUNCOMBE,	VARIOUS	NCDOT	STBG-DA IN THE GREATER HICKORY METROPOLITAN PLANNING ORGANIZATION (MPO) AREA.		Highway	Locally Selected	11, 12, 13	Greater Hickory MPO	U-5615	Division 11, 12, 13	BGDA, L					2020	\$40,039,000			\$40,039,000	
HENDERSON, HAYWOOD, MADISON	VARIOUS	NCDOT	FRENCH BROAD RIVER METROPOLITAN PLANNING ORGANIZATION PLANNING (PL) SUPPLEMENT.		Highway	Locally Selected	13, 14	French Broad River MPO	U-5616	Division 13, 14	BGDA, L							2020	\$4,525,000	\$4,525,000	
CATAWBA, ALEXANDER, BURKE, CALDWELL	VARIOUS	NCDOT	GREATER HICKORY METROPOLITAN PLANNING ORGANIZATION (MPO) PLANNING (PL) SUPPLEMENT.		Highway	Locally Selected	11, 12, 13	Greater Hickory MPO	U-5924	Division 11, 12, 13	BGDA, L							2020	\$1,750,000	\$1,750,000	
RUTHERFORD	US 64/ US 74A		NORTH WASHINGTON STREET INTERSECTION. CONSTRUCT ROUNDABOUT.	0.5	Highway	NCDOT Selected (Other Selection Process)	13	Foothills RPO	HN-0019	Region G	CRP550, T(M)	2025	\$1,525,000	2025	\$325,000	2026	\$1,230,000	2024	\$250,000	\$3,330,000	
COLUMBUS, ROBESON, CLEVELAND, ANSON, GASTON, POLK, SCOTLAND, HENDERSON, RICHMOND, RUTHERFORD, MECKLENBURG, BRUNSWICK, BUNCOMBE, UNION	US 74	NCDOT	I-40 IN ASHEVILLE TO I-140 IN WILMINGTON. IMPLEMENT BROADBAND, ITS, AND RESILIENCY IMPROVEMENTS.	279.24	Highway	Other	3, 6, 8, 10, 12, 13, 14	Lumber River RPO, Cape Fear RPO, Gaston-Cleveland-Lincoln MPO, Foothills RPO, French Broad River MPO, Rocky River RPO, Charlotte Regional TPO, Wilmington Urban Area MPO	HO-0002												DP REPRESENTS FEDERAL INFRA GRANT FUNDS.

			BASIC PROJECT INFORMATION	ı										FISC	AL YEAR PROJECT PHA	ASE SCHEDULED TO:	START				
COUNTY(S)	ROUTE/CITY	RESPONSIBLE AGENCY	DESCRIPTION	LENGTH (MILES)	MODE	FUNDING PROGRAM	DIVISION(S)	MPOs/RPOs	PROJECT ID	STI CATEGORY FUNDED	FUNDING SOURCE (SEE FUNDING SOURCES TAB FOR MORE INFO)	RIGHT-OF-WAY PROJECTED SCHEDULE	TOTAL REMAINING FUNDS NEEDED FOR RIGHT-OF-WAY	UTILITIES PROJECTED SCHEDULE	TOTAL REMAINING FUNDS NEEDED FOR UTILITIES	CONSTRUCTION PROJECTED SCHEDULE	TOTAL REMAINING FUNDS NEEDED FOR CONSTRUCTION	PROJECTED SCHEDULE FOR OTHER ACTIVITIES	TOTAL REMAINING FUNDS FOR OTHER ACTIVITIES	TOTAL REMAINING FUNDS NEEDED	COMMENT
CLEVELAND, POLK, GASTON, HENDERSON, RUTHERFORD, MECKLENBURG, BUNCOMBE	US 74	NCDOT	I-40 IN ASHEVILLE TO I-77 AT I-485 (SOUTH) IN CHARLOTTE. INSTALL BROADBAND.	123.09	Highway	Other	10, 12, 13, 14	Gaston-Cleveland-Lincoln MPO, Foothills RPO, French Broad River MPO, Charlotte Regional TPO	HO-0002A	Statewide Mobility	HSIP					2021	\$18,435,000			\$18,435,000	UNDER CONSTRUCTION. LETTING TO BE COMBINED WITH R-5777D, I-5986C, HO- 0002B, AND HO-0002C.
BUNCOMBE, ALLEGHANY, JACKSON, WATAUGA, ASHE, SWAIN, HAYWOOD, AVERY, McDOWELL, TRANSYLVANIA, YANCEY, MITCHELL, HENDERSON, WILKES, BURKE, CALDWELL	BLUE RIDGE PARKWAY ASSOCIATION	BLUE RIDGE PARKWAY ASSOCIATION	UPDATE THE BLUE RIDGE PARKWAY ASSOCIATION TRAVEL PLANNER AND MAP BROCHURE. REDESIGN BLU RIDGE PARKWAY WEBSITE AND MOBILE APPLICATION. IMPLEMENT MARKETING PLAN FOR BLUE RIDGE PARKWAY ASSOCIATION.	E	Highway	Other	11, 13, 14	High Country RPO, French Broad River MPO, Southwestern RPO, Land-of-Sky RPO, Foothills RPO, Greater Hickory MPO	HO-0012	Exempt	DP, L					2024	\$575,000				NATIONAL SCENIC BYWAYS GRANT AWARD: \$460,000. DP FUNDS REPRESENT NATIONAL SCENIC BYWAYS GRANT FUNDING. LOCAL MATCH PROVIDED BY BLUE RIDGE PARKWAYS ASSOCIATION.
BUNCOMBE	I-40	NCDOT	MILE MARKER 45 TO MILE MARKER 50. PAVEMENT REHABILITATION.	5	Highway	Pre-STI (Historic)	13	French Broad River MPO	I-5108	Pre-STI (Transition)	NHP					2009	\$512,000			\$512,000	COMPLETE - GARVEE BOND FUNDING \$4.67 MILLION; CONSTRUCTION - PAYBACK FY 2009-2020
BUNCOMBE	I-40	NCDOT	HAYWOOD COUNTY LINE TO MILE MARKER 43 IN BUNCOMBE COUNTY. PAVEMENT REHABILITATION.	7	Highway	Pre-STI (Historic)	13	French Broad River MPO	I-5109	Pre-STI (Transition)	NHP					2009	\$669,000			\$669,000	2009-2020 COMPLETE - GARVEE BOND FUNDING \$6.1 MILLION; CONSTRUCTION - PAYBACK FY 2009-2020
McDOWELL	US 221 - NC 226	NCDOT	SR 1434 NORTH OF MARION TO US 221-NC 226		Highway	Pre-STI (Historic)	13	Foothills RPO	R-0204A												COMPLETE
McDOWELL	US 221 (MARION BYPASS)	NCDOT	BUSINESS US 221-NC 226 BUSINESS TO SOUTH OF SOUTHERN RAII WAY.		Highway	Pre-STI (Historic)	13	Foothills RPO	R-0204B												COMPLETE
McDOWELL	US 221 (MARION BYPASS)	NCDOT	SOUTH OF SOUTHERN RAILWAY TO US 221-NC 226 INTERSECTION SOUTH OF MARION	0.5	Highway	Pre-STI (Historic)	13	Foothills RPO	R-0204C												COMPLETE
RUTHERFORD	US 221	NCDOT	SOUTH CAROLINA STATE LINE TO SOUTH OF FLOYD'S CREEK	3.3	Highway	Pre-STI (Historic)	13	Foothills RPO	R-2233AA	Division 13											COMPLETE
RUTHERFORD	US 221	NCDOT	SOUTH OF FLOYD'S CREEK TO NORTH OF US 74 BYPASS	6.2	Highway	Pre-STI (Historic)	13	Foothills RPO	R-2233AB												COMPLETE
BUNCOMBE	US 25A (SWEETEN CREEK ROAD)	NCDOT	SR 3081 (ROCK HILL ROAD) TO SR 3079 (ROBERTS ROAD)	1.473	Highway	Pre-STI (Historic)	13	French Broad River MPO	U-2801B												COMPLETE
BUNCOMBE	NC 63 (LEICESTER HIGHWAY)	NCDOT	SR 1615 (GILBERT ROAD) TO WEST OF SR 1004 (NEWFOUND ROAD) IN ASHEVILLE. WIDEN TO MULTI- LANES. SOME RELOCATION.	4.32	Highway	Pre-STI (Historic)	13	French Broad River MPO	U-3301	Pre-STI (Transition)											UNDER CONSTRUCTION - DESIGN BUILD PROJECT
BUNCOMBE	NC 191 (BREVARD ROAD - OLD HAYWOOD ROAD)	NCDOT	NORTH OF BLUE RIDGE PARKWAY TO NC 112 (SARDIS ROAD)		Highway	Pre-STI (Historic)	13	French Broad River MPO	U-3403C												COMPLETE
BUNCOMBE	US 25 (HENDERSONVILLE ROAD)	NCDOT	SIGNAL IMPROVEMENTS		Highway	Pre-STI (Historic)	13	French Broad River MPO	U-4715AA												COMPLETE
BUNCOMBE	PATTON AVENUE AND COLLEGE STREET.	NCDOT	SIGNAL IMPROVEMENTS		Highway	Pre-STI (Historic)	13	French Broad River MPO	U-4715AB												COMPLETE
BUNCOMBE, BURKE, MADISON, McDOWELL, MITCHELL, RUTHERFORD, YANCEY	VARIOUS	NCDOT	SAFETY IMPROVEMENTS AT VARIOUS LOCATIONS IN DIVISION 13.		Highway	Safety	13	High Country RPO, Foothills RPO, French Broad River MPO, Greater Hickory MPO, Land-of-Sky RPO	HS-2013												
BURKE	US 321	NCDOT	BRIDGES #366 AND #367 AT THE CATAWBA COUNTY LINE. INSTALL GUARDRAIL.	0.19	Highway	Safety	13	Greater Hickory MPO	HS-2013A	Statewide Mobility	HSIP					2021	\$92,000			\$92,000	COMPLETE
MITCHELL	NC 226	NCDOT	US 19E TO SR 1250 (SNOW CREEK ROAD). UPGRADE GUARDRAIL.	6.04	Highway	Safety	13	High Country RPO	HS-2013B	Region G	HSIP					2021	\$290,000			\$290,000	COMPLETE
BURKE	NC 181	NCDOT	US 64 TO SR 1405 (BROWN MOUNTAIN BEACH ROAD). UPGRADE GUARDRAIL.	11.35	Highway	Safety	13	Greater Hickory MPO	HS-2013C	Region G	HSIP					2021	\$195,000			\$195,000	COMPLETE
MITCHELL	NC 226	NCDOT	SR 1250 (SNOW CREEK ROAD) TO NC 261. UPGRADE GUARDRAIL.	3.36	Highway	Safety	13	High Country RPO	HS-2013D	Region G	HSIP					2021	\$272,000			\$272,000	COMPLETE
BURKE	US 64/NC 18	NCDOT	NC 181 TO CALDWELL COUNTY LINE. UPGRADE GUARDRAIL.	7.49	Highway	Safety	13	Greater Hickory MPO	HS-2013E	Region G	HSIP					2021	\$385,000			\$385,000	COMPLETE
BURKE, MITCHELL, RUTHERFORD	US 321, US 70, US 19E, US 221A	NCDOT	UPGRADE GUARDRAIL.		Highway	Safety	13	Greater Hickory MPO, Foothills RPO, High Country RPO	HS-2013F	Statewide Mobility	HSIP					2021	\$348,000			\$348,000	COMPLETE
RUTHERFORD	SR 1510 (HUDLOW ROAD)	NCDOT	US 221A TO NC 64. UPGRADE GUARDRAIL.	5.39		Safety	13	Foothills RPO	HS-2013G	Division 13 Statewide	HSIP					2023	\$497,000				UNDER CONSTRUCTION.
McDOWELL	US 221	NCDOT	NC 226/ US 221 BUS TO US 70. IMPROVE PAVEMENT. SR 1340 TO SR 1636 NEAR MARS HILL. INSTALL	2.49	Highway	Safety	13	Foothills RPO	HS-2013H	Mobility	HSIP					2023	\$530,000				UNDER CONSTRUCTION.
MADISON YANCEY	SR 1318 (BIG LAUREL ROAD) US 19W	NCDOT NCDOT	GUARDRAIL. SR 1454 TO SR 1382 NEAR BURNSVILLE. INSTALL GUARD	8.59 R 5.07	Highway	Safety Safety	13	Land-of-Sky RPO High Country RPO	HS-2013I HS-2013J	Division 13 Region G	HSIP					2024	\$510,000 1035000			\$510,000 1035000	
BUNCOMBE	SR 1003 (REEMS CREEK ROAD)	NCDOT	SR 2106 TO SR 2114 NEAR WEAVERVILLE. INSTALL GUARDRAIL.	3.61		Safety	13	French Broad River MPO	HS-2013K	Division 13	HSIP					2024	\$440,000			\$440,000	
MITCHELL	NC 226	NCDOT	US 19 TO SR 1164/ SR 1250 (SNOW CREEK ROAD) NEAR SPRUCE PINE. INSTALL GUARDRAIL.	9.4	Highway	Safety	13	High Country RPO	HS-2013L	Region G	HSIP					2023	\$925,000			\$925,000	
McDOWELL	SR 1135 (OLD FORT/ SUGARHILL ROAD)	NCDOT	SR 1103 TO SR 1001 NEAR OLD FORT. INSTALL GUARDRAIL.	8.95	Highway	Safety	13	Foothills RPO	HS-2013M	Division 13	HSIP					2023	\$890,000			\$890,000	
RUTHERFORD	SR 1006 (BOSTIC-SUNSHINE HIGHWAY)	NCDOT	SR 1007 TO NC 226 NEAR BOSTIC. INSTALL GUARDRAIL.	9.78	Highway	Safety	13	Foothills RPO	HS-2013N	Division 13	HSIP					2024	\$951,000			\$951,000	
BUNCOMBE	SR 3075 (ONTEORA BOULEVARD)	NCDOT	BRIDGE #100460 OVER I-40. CONSTRUCT SIDEWALK AND UPGRADE BRIDGE RAIL.	0.5	Highway	Safety	13	French Broad River MPO	HS-2013O	Division 13	HSIP					2025	\$395,000			\$395,000	
BUNCOMBE	NC 63	NCDOT	SR 1220 (SOUTH TURKEY CREEK ROAD) NEAR LEICESTER. CONSTRUCT TURN LANE.	0.5	Highway	Safety	13	French Broad River MPO	HS-2013P	Region G	HSIP	2024	\$5,000			2025	\$715,000			\$720,000	
McDOWELL, RUTHERFORD, YANCEY, BURKE, MADISON, BUNCOMBE	VARIOUS	NCDOT	INSTALL LONG LIFE PAVEMENT MARKINGS ON VARIOUS PRIMARY AND SECONDARY TWO LANE ROADWAYS.		Highway	Safety	13	Foothills RPO, French Broad River MPO, High Country RPO, Greater Hickory MPO, Land-of-Sky RPO	HS-2013Q	Region G	HSIP					2024	\$1,450,000			\$1,450,000	

			BASIC PROJECT INFORMATION	1										FISC	AL YEAR PROJECT PHA	SE SCHEDULED TO	START				
COUNTY(S)	ROUTE/CITY	RESPONSIBLE AGENCY	DESCRIPTION	LENGTH (MILES)	MODE	FUNDING PROGRAM	DIVISION(S)	MPOs/RPOs	PROJECT ID	STI CATEGORY FUNDED	FUNDING SOURCE (SEE FUNDING SOURCES TAB FOR MORE INFO)	RIGHT-OF-WAY PROJECTED SCHEDULE	TOTAL REMAINING FUNDS NEEDED FOR RIGHT-OF-WAY	UTILITIES PROJECTED SCHEDULE	TOTAL REMAINING FUNDS NEEDED FOR UTILITIES	CONSTRUCTION PROJECTED SCHEDULE	TOTAL REMAINING FUNDS NEEDED FOR CONSTRUCTION	PROJECTED SCHEDULE FOR OTHER ACTIVITIES	TOTAL REMAINING FUNDS FOR OTHER ACTIVITIES	TOTAL REMAINING FUNDS NEEDED	COMMENT
BURKE, MADISON, RUTHERFORD, McDOWELL	VARIOUS	NCDOT	INSTALL LONG LIFE PAVEMENT MARKINGS ON VARIOUS PRIMARY AND SECONDARY TWO LANE ROADWAYS.		Highway	Safety	13	Foothills RPO, Greater Hickory MPO, Land-of-Sky RPO, French Broad River MPO	HS-2013R	Region G	HSIP					2024	\$2,965,000			\$2,965,000	
BUNCOMBE, MADISON, McDOWELL, MITCHELL, YANCEY	VARIOUS	NCDOT	INSTALL LONG LIFE PAVEMENT MARKINGS ON VARIOUS PRIMARY AND SECONDARY TWO LANE AND FOUR LANE ROADWAYS.		Highway	Safety	13	French Broad River MPO, High Country RPO, Land-of-Sky RPO, Foothills RPO	HS-2013S	Region G	HSIP					2024	\$1,887,000			\$1,887,000	
BUNCOMBE, BURKE, MADISON, McDOWELL, MITCHELL, RUTHERFORD, YANCEY	VARIOUS	NCDOT	SAFETY IMPROVEMENTS AT VARIOUS LOCATIONS IN DIVISION 13.		Highway	Safety	13	High Country RPO, Foothills RPO, French Broad River MPO, Greater Hickory MPO, Land-of-Sky RPO	HS-2413											AT AT	ROGRAMMED FOR PRELIMINARY IGINEERING ONLY. INDIVIDUAL PROJECTS ND FUNDING TO BE REQUESTED IN THE ITURE AS NEEDED.
RUTHERFORD, BURKE	US 64 / NC 18; US 64 / US 74	NCDOT	MORGANTON NORTHEAST MUNICIPAL LIMIT TO BURKE COUNTY LINE; SR 1008 (BILLS CREEK ROAD) TO RUTHERFORDTON WESTERN MUNICIPAL LIMIT. INSTALL LONG LIFE PAVEMENT MARKINGS.	17.46	Highway	Safety	13	Foothills RPO, Greater Hickory MPO	HS-2413A	Region G	HSIP					2025	\$675,000			\$675,000	
BURKE, MCDOWELL	US 64	NCDOT	RUTHERFORDTON NORTHEAST MUNICIPAL LIMIT TO MORGANTON SOUTHWEST MUNICIPAL LIMIT. INSTALL LONG LIFE PAVEMENT MARKINGS.	28.03	Highway	Safety	13	Foothills RPO, Greater Hickory MPO	HS-2413B	Region G	HSIP					2025	\$775,000			\$775,000	
BUNCOMBE, BURKE, MADISON, McDOWELL, MITCHELL, RUTHERFORD, YANCEY	VARIOUS	NCDOT	DIVISION 13 RUMBLE STRIPS, GUARDRAIL, SAFETY AND LIGHTING IMPROVEMENTS AT SELECTED LOCATIONS.		Highway	Safety	13	High Country RPO, Foothills RPO, French Broad River MPO, Greater Hickory MPO, Land-of-Sky RPO	W-5213												VISION PURCHASE ORDER CONTRACT POC) - IN PROGRESS
BUNCOMBE	VARIOUS	NCDOT	DIVISION 13 RUMBLE STRIPS, GUARDRAIL, SAFETY AND LIGHTING IMPROVEMENTS AT SELECTED LOCATIONS IN THE DIVISION CATEGORY.		Highway	Safety	13	French Broad River MPO	W-5213DIV	Division 13	HSIP	2020	\$50,000			2020	\$700,000			\$750,000 IN	PROGRESS.
	SR 2002 (RICEVILLE ROAD)	NCDOT	US 70 TO SR 2419 (BULL CREEK ROAD) NEAR HAW CREEK.	3.64	Highway	Safety	13	French Broad River MPO	W-5213G	Division 13	HSIP					2024	\$909,000			\$909,000 UI	NDER CONSTRUCTION.
MITCHELL, RUTHERFORD, YANCEY	VARIOUS	NCDOT	SAFETY IMPROVEMENTS AT VARIOUS LOCATIONS IN DIVISION 13.		Highway	Safety	13	High Country RPO, Foothills RPO, French Broad River MPO, Greater Hickory MPO, Land-of-Sky RPO	W-5713											cc	OMPLETE
BUNCOMBE, BURKE, MADISON, McDOWELL, MITCHELL, RUTHERFORD, YANCEY	VARIOUS	NCDOT	SAFETY IMPROVEMENTS AT VARIOUS LOCATIONS.		Highway	Safety	13	High Country RPO, Foothills RPO, French Broad River MPO, Greater Hickory MPO, Land-of-Sky RPO	W-5713DIV	Division 13	HSIP	2020	\$120,000			2020	\$720,000			\$840,000 IN	PROGRESS.
BUNCOMBE, BURKE, MADISON, McDOWELL, MITCHELL, RUTHERFORD, YANCEY	VARIOUS	NCDOT	SAFETY IMPROVEMENTS AT VARIOUS LOCATIONS.		Highway	Safety	13	High Country RPO, Foothills RPO, French Broad River MPO, Greater Hickory MPO, Land-of-Sky RPO	W-5713REG	Region G	HSIP	2020	\$120,000			2020	\$720,000			\$840,000 IN	PROGRESS.
BUNCOMBE, BURKE, MADISON, McDOWELL, MITCHELL, RUTHERFORD, YANCEY	VARIOUS	NCDOT	SAFETY IMPROVEMENTS AT VARIOUS LOCATIONS.		Highway	Safety	13	High Country RPO, Foothills RPO, French Broad River MPO, Greater Hickory MPO, Land-of-Sky RPO	W-5713SW	Statewide Mobility	HSIP	2020	\$160,000			2020	\$960,000			\$1,120,000 IN	PROGRESS.
BUNCOMBE, BURKE, MADISON, McDOWELL, MITCHELL, RUTHERFORD, YANCEY	VARIOUS	NCDOT	SAFETY IMPROVEMENTS AT VARIOUS LOCATIONS IN DIVISION 13.		Highway	Safety	13	High Country RPO, Foothills RPO, French Broad River MPO, Greater Hickory MPO, Land-of-Sky RPO	W-5813												
BUNCOMBE	US 25	NCDOT	US 25 (MCDOWELL STREET) AT DOCTOR'S DRIVE/ASHEVILLE HIGH SCHOOL ENTRANCE. INSTALL PEDESTRIAN SIGNALS, HIGH VISIBILITY CROSSWALKS, AND CURB RAMPS.	0.5	Highway	Safety	13	French Broad River MPO	W-5813A	Region G	HSIP					2022	\$64,000			\$64,000 UI	NDER CONSTRUCTION.
RUTHERFORD, BURKE, MITCHELL, YANCEY	VARIOUS	NCDOT	VARIOUS SR LOCATIONS. INSTALL LONG LIFE PAVEMENT MARKINGS.		Highway	Safety	13	Foothills RPO, Greater Hickory MPO, High Country RPO	W-5813B	Division 13	HSIP					2022	\$1,600,000			\$1,600,000 UI	NDER CONSTRUCTION.
BUNCOMBE	SR 1332	NCDOT	SR 1332 (NORTH LOUISIANA AVENUE) AT SR 1338 (EMMA ROAD). INSTALL PEDESTRIAN SIGNAL PHASING, HIGH VISIBILITY CROSSWALKS, SIDEWALK AND CURB RAMPS.	0.5	Highway	Safety	13	French Broad River MPO	W-5813C	Division 13	HSIP	2022	\$2,000			2023	\$155,000			\$157,000 UI	NDER CONSTRUCTION.
BUNCOMBE	US 25; US 25 ALT (LODGE STREET)	NCDOT	ALL SOULS CRESCENT INTERSECTION; NC 81 (HENDERSONVILLE ROAD) INTERSECTION. INSTALL CURB RAMPS, SIDEWALK, AND SIGNAL UPGRADES.	3	Highway	Safety	13	French Broad River MPO	W-5813D	Region G	HSIP					2024	\$96,000			\$96,000	
BUNCOMBE	US 19-23-74 ALT	NCDOT	US 19-23-74 ALT (PATTON AVENUE) AT US 19-23 BUS (HAYWOOD ROAD)/SR 1319 (IOHNSTON ROAD). INSTALI PEDESTRIAN SIGNAL PHASING, HIGH VISIBILITY CROSSWALKS AND CURB RAMPS.	L 0.5	Highway	Safety	13	French Broad River MPO	W-5813E	Region G	HSIP					2023	\$145,000			\$145,000 UI	NDER CONSTRUCTION.
BUNCOMBE	US 19-23-74 ALT	NCDOT	US 19-23-74 ALT (SMOKEY PARK HIGHWAY) AT OLD HAYWOOD ROAD. INSTALL PEDESTRIAN SIGNAL PHASING, HIGH VISIBILITY CROSSWALKS, AND CURB RAMPS.	0.5	Highway	Safety	13	French Broad River MPO	W-5813F	Region G	HSIP					2023	\$105,000			\$105,000 UI	NDER CONSTRUCTION.
BUNCOMBE	US 70; US 74 ALT	NCDOT	(1) US 70 (TUNNEL ROAD) AT OLD CHUNNS COVE ROAD, (2) US 74 ALT (S. TUNNEL ROAD) AT MAIN MALL ENTRANCE (EAST LEG), (3) US 74 ALT (S. TUNNEL ROAD) AT LOWER MALL ENTRANCE. INSTALL CURB RAMPS, SIDEWALK, AND SIGNAL UPGRADES.		Highway	Safety	13	French Broad River MPO	W-5813G	Region G	HSIP					2022	\$336,000			\$336,000 UI	NDER CONSTRUCTION.
YANCEY	NC 197	NCDOT	NC 197 FROM SR 1338 TO THE MITCHELL COUNTY LINE,	N 3.74	Highway	Safety	13	High Country RPO	W-5813H	Region G	HSIP					2022	474000			474000 CC	OMPLETE

	T	1	BASIC PROJECT INFORMATION	N	ı		1	T			•			FISCA	AL YEAR PROJECT PHA	ASE SCHEDULED TO	START		1		
COUNTY(S)	ROUTE/CITY	RESPONSIBLE AGENCY	DESCRIPTION	LENGTH (MILES)	MODE	FUNDING PROGRAM	DIVISION(S)	MPOs/RPOs	PROJECT ID	STI CATEGORY FUNDED	FUNDING SOURCE (SEE FUNDING SOURCES TAB FOR MORE INFO)	RIGHT-OF-WAY PROJECTED SCHEDULE	TOTAL REMAINING FUNDS NEEDED FOR RIGHT-OF-WAY	UTILITIES PROJECTED SCHEDULE	TOTAL REMAINING FUNDS NEEDED FOR UTILITIES	CONSTRUCTION PROJECTED SCHEDULE	TOTAL REMAINING FUNDS NEEDED FOR CONSTRUCTION	PROJECTED SCHEDULE FOR OTHER ACTIVITIES	TOTAL REMAINING FUNDS FOR OTHER ACTIVITIES	TOTAL REMAINING FUNDS NEEDED	COMMENT
BUNCOMBE	SR 2806	NCDOT	SR 2806 (GARREN CREEK ROAD) FROM SR 2815 TO SR 2786, NEAR FAIRVIEW. INSTALL SHOULDER GUARDRAIL.	6.53	Highway	Safety	13	Land-of-Sky RPO	W-5813I	Division 13	HSIP					2022	\$460,000			\$460,000	COMPLETE
McDOWELL, RUTHERFORD	US 221	NCDOT	(1) US 221 IN RUTHERFORD COUNTY FROM US 64 TO THE MCDOWELL COUNTY LINE. (2) US 221 IN MCDOWELL COUNTY ROM THE RUTHERFOD COUNTY LINE TO 1-40. INSTALL SINUSIODAL CENTERLINE RUMBLESTRIPES WITH LONG-LIFE PAVEMENT MARKINGS.	18.99	Highway	Safety	13	Foothills RPO	W-5813J	Statewide Mobility	HSIP					2022	\$501,000			\$501,000	UNDER CONSTRUCTION.
BUNCOMBE	I-26/I-240	NCDOT	I-26 CONNECTOR, I-40 TO US 19/US 23. CONSTRUCT MULTI-LANE FREEWAY, PART ON NEW LOCATION.	4.7	Highway	STI (Prioritization)	13	French Broad River MPO	I-2513												
винсомве	I-26, I-40	NCDOT	I-26/I-40 AND I-40/US 19/23 (SMOKEY PARK HIGHWAY) INTERCHANGES. CONSTRUCT THE FOLLOWING IMPROVEMENTS: WIDEN I-40 EASTBOUND TO I-26 EASTBOUND RAMP, WIDEN I-26 WESTBOUND BETWEEN I-40 RAMPS, CONSTRUCT NEW I-40 WESTBOUND TO US 19/23 (SMOKEY PARK HIGHWAY) NORTHBOUND RAMP.	1	Highway	STI (Prioritization)	13	French Broad River MPO	I-2513AB	Region G	HP, NHP	2023	\$3,400,000	2023	\$100,000	2024	\$30,500,000			\$34,000,000	TO BE LET WITH I-2513AA. \$6.25 IN HP FUNDS REPRESENT FEDERAL EARMARK, DEMO ID NC197 FROM FY 2023 APPROPRIATIONS ACT. RIGHT-OF-WAY IN PROGRESS.
BUNCOMBE	I-26/I-240	NCDOT	NORTH OF I-40 TO SR 3548 (HAYWOOD ROAD). WIDEN TO SIX LANE FREEWAY.	1.85	Highway	STI (Prioritization)	13	French Broad River MPO	I-2513AC	Region G	Т	2023	\$38,320,000	2023	\$3,750,000	2025	\$236,870,000			\$278,940,000	RIGHT-OF-WAY IN PROGRESS. BUILD NC BOND FUNDING: \$6.85M FOR RIGHT-OF- WAY, PAYBACK FY 2023-2036 (FY 2022 / YR 4 SALE); \$45.3M FOR CONSTRUCTION, PAYBACK 2024-2038 (FY 2024 / YR 6 SALE); \$22.5M FOR CONSTRUCTION, PAYBACK 2026-2040 (FY 2026 / YR 8 SALE).
BUNCOMBE	I-40, I-26	NCDOT	SR 3548 (HAYWOOD ROAD) TO US 19/23 AT SR 1781 (BROADWAY STREET)	2.75	Highway	STI (Prioritization)	13	French Broad River MPO	I-2513B	Statewide Mobility	NHP	2024	\$168,343,000	2024	\$24,100,000	2024	\$890,300,000			\$1,082,743,000	GARVEE BOND FUNDING: \$75M FOR RIGHT- OF-WAY, PAYBACK FY 2025-2039; \$75M FOR CONSTRUCTION, PAYBACK FY 2025-2039; \$150M FOR CONSTRUCTION, PAYBACK FY 2027-2041. TO BE LET WITH I-2513D.
BUNCOMBE	I-26/I-240	NCDOT	I-26/I-40/I-240 FINAL INTERCHANGE IMPROVEMENTS	1	Highway	STI (Prioritization)	13	French Broad River MPO	I-2513C	Statewide Mobility	NHP	FUNDED FOR PRELIMINARY ENGINEERING ONLY	\$4,075,000 Y	FUNDED FOR PRELIMINARY ENGINEERING ONLY	\$17,400,000	FUNDED FOR PRELIMINARY ENGINEERING ONLY	\$185,000,000			\$206,475,000	
BUNCOMBE	SR 1477 (RIVERSIDE DRIVE)	NCDOT	SR 1517 (HILL STREET) TO SR 1781 (BROADWAY STREET)	1.44	Highway	STI (Prioritization)	13	French Broad River MPO	I-2513D	Division 13	BGANY	2024	\$24,900,000	2024	\$3,300,000	2024	\$21,600,000			\$49,800,000	TO BE LET WITH I-2513B.
HENDERSON, BUNCOMBE	I-26	NCDOT	US 25 TO NC 280. WIDEN TO ADD ADDITIONAL LANES.	13.6	Highway	STI (Prioritization)	13, 14	French Broad River MPO	1-4400												
HENDERSON, BUNCOMBE	I-26	NCDOT	US 25 BUSINESS TO NC 280	3.29	Highway	STI (Prioritization)	13, 14	French Broad River MPO	I-4400C	Region G	NHP					2019	\$61,776,000			\$61,776,000	UNDER CONSTRUCTION. GARVEE BOND FUNDING: \$30M FOR CONSTRUCTION, PAYBACK FY 2019-2033; \$20M FOR CONSTRUCTION, PAYBACK FY 2021-2035
BUNCOMBE	SR 2500 (BLUE RIDGE ROAD)	NCDOT	CONVERT I-40/SR 2500 (BLUE RIDGE ROAD) GRADE SEPARATION TO INTERCHANGE. WIDEN SR 2500 (BLUE RIDGE ROAD) TO THREE LANES FROM US 70 TO SOUTH OF I-40 NO UPGRADE ROADWAY SOUTH OF I-40 TO SR 2713 (SOUTH BLUE RIDGE ROAD).	1	Highway	STI (Prioritization)	13	French Broad River MPO	I-4409	Division 13	NHP	2024	\$6,300,000	2024	\$900,000	2025	\$24,701,000			\$31,901,000	
BUNCOMBE, HENDERSON	I-26	NCDOT	NC 280 (EXIT 40) TO 1-40 AT ASHEVILLE. ADD ADDITIONAL LANES.	9.32	Highway	STI (Prioritization)	13, 14	French Broad River MPO	I-4700	Statewide Mobility	NHP					2019	\$62,468,000			\$62,468,000	UNDER CONSTRUCTION. SEGMENTS A AND B DELETED; GARVEE BOND FUNDING - \$52M FOR CONSTRUCTION, PAYBACK FY 2019- 2033
BUNCOMBE	I-40	NCDOT	I-40/SR 1228 (LIBERTY ROAD). CONVERT GRADE SEPARATION TO AN INTERCHANGE AND CONSTRUCT TWO LANE ROADWAY NORTH OF I-40 TO SE 1224 (MONTE VISTA ROAD) AND FOUR LANE ROADWAY SOUTH OF I-40 TO US 19/US 23/NC 151 WITH PARTS ON NEW LOCATION.	1.52	Highway	STI (Prioritization)	13	French Broad River MPO	I-4759	Statewide Mobility	BGANY, BGDA	2019	\$15,582,000	2019	\$700,000	2027	\$35,200,000				RIGHT-OF-WAY IN PROGRESS. GARVEE BOND FUNDING - \$1.3M FOR RIGHT-OF- WAY, PAYBACK FY 2019-2033
BURKE	1-40	NCDOT	SR 1734 (CAROLINA STREET SE)/SR 1826 - EXIT 111. REVISE INTERCHANGE.	1	Highway	STI (Prioritization)	13	Greater Hickory MPO	1-5008	Region G	NHP	FUNDED FOR PRELIMINARY ENGINEERING ONLY	\$4,200,000 Y	FUNDED FOR PRELIMINARY ENGINEERING ONLY	\$1,600,000	FUNDED FOR PRELIMINARY ENGINEERING ONLY	\$29,600,000			\$35,400,000	PROJECT TO BE LET WITH I-5875.
BURKE	1-40	NCDOT	US 64 (BURKEMONT ROAD). IMPROVE INTERCHANGE.	1	Highway	STI (Prioritization)	13	Greater Hickory MPO	I-5009	Region G	NHP	FUNDED FOR PRELIMINARY ENGINEERING ONLY	\$16,400,000 Y	FUNDED FOR PRELIMINARY ENGINEERING ONLY	\$6,100,000 Y	FUNDED FOR PRELIMINARY ENGINEERING ONLY	\$26,200,000			\$48,700,000	
BUNCOMBE	I-26	NCDOT	NC 191 (BREVARD ROAD). UPGRADE INTERCHANGE.	1	Highway	STI (Prioritization)	13	French Broad River MPO	I-5504	Statewide Mobility											UNDER CONSTRUCTION AS DESIGN-BUILD PROJECT
BURKE	I-40	NCDOT	SR 1142 (JAMESTOWN ROAD) - EXIT 100. UPGRADE INTERCHANGE.	1	Highway	STI (Prioritization)	13	Greater Hickory MPO	I-5874	Region G	NHP	FUNDED FOR PRELIMINARY ENGINEERING ONLY	\$1,600,000 Y	FUNDED FOR PRELIMINARY ENGINEERING ONLY	\$300,000 Y	FUNDED FOR PRELIMINARY ENGINEERING ONLY	\$17,500,000			\$19,400,000	
BURKE	1-40	NCDOT	SR 1712 (DREXEL ROAD). UPGRADE INTERCHANGE.	1	Highway	STI (Prioritization)	13	Greater Hickory MPO	I-5875	Region G	NHP	FUNDED FOR PRELIMINARY ENGINEERING ONLY	\$1,500,000 Y	FUNDED FOR PRELIMINARY ENGINEERING ONLY	\$600,000 Y	FUNDED FOR PRELIMINARY ENGINEERING ONLY	\$20,700,000			\$22,800,000	PROJECT TO BE LET WITH I-5008
BUNCOMBE	I-40	NCDOT	US 25A (SWEETEN CREEK ROAD). CONSTRUCT INTERCHANGE IMPROVEMENTS.	1	Highway	STI (Prioritization)	13	French Broad River MPO	I-5886	Division 13											COMPLETE
BURKE	I-40	NCDOT	SR 1761 (OLD HIGHWAY NC 10) - EXIT 116. UPGRADE INTERCHANGE AND REMOVE TWO-WAY TRAFFIC.	1	Highway	STI (Prioritization)	13	Greater Hickory MPO	I-5971	Statewide Mobility	NHP	FUNDED FOR PRELIMINARY ENGINEERING ONL)	\$1,300,000 Y	FUNDED FOR PRELIMINARY ENGINEERING ONLY	\$200,000 Y	FUNDED FOR PRELIMINARY ENGINEERING ONLY	\$21,499,000			\$22,999,000	
BURKE	1-40	NCDOT	SR 1744 (MINERAL SPRINGS MOUNTAIN ROAD)/SR 1744 (ELDRED STREET SE) - EXIT 112. CONSTRUCT INTERCHANGE IMPROVEMENTS. EXIT 118. SR 1761 (OLD NC 10). CONTRUCT	1 1	Highway	STI (Prioritization)	13	Greater Hickory MPO	I-5975	Not Funded	NHP	NOT FUNDED	\$2,660,000	NOT FUNDED	\$100,000	NOT FUNDED	\$5,200,000	NOT FUNDED		\$7,960,000	
BURKE	I-40	NCDOT	EXIT 118 - SR 1761 (OLD NC 10). CONTRUCT INTERCHANGE IMPROVEMENTS.	1	Highway	STI (Prioritization)	13	Greater Hickory MPO	I-5990	Division 13	NHP	2025	\$2,500,000	2025	\$1,100,000	2026	\$9,600,000			\$13,200,000	RIGHT-OF-WAY IN PROGRESS.

			BASIC PROJECT INFORMATION	N										FISC	AL YEAR PROJECT PHA	SE SCHEDULED TO	START				
COUNTY(S)	ROUTE/CITY	RESPONSIBLE AGENCY	DESCRIPTION	LENGTH (MILES)	MODE	FUNDING PROGRAM	DIVISION(S)	MPOs/RPOs	PROJECT ID	STI CATEGORY FUNDED	FUNDING SOURCE (SEE FUNDING SOURCES TAB FOR MORE INFO)	RIGHT-OF-WAY PROJECTED SCHEDULE	TOTAL REMAINING FUNDS NEEDED FOR RIGHT-OF-WAY	UTILITIES PROJECTED SCHEDULE	TOTAL REMAINING FUNDS NEEDED FOR UTILITIES	CONSTRUCTION PROJECTED SCHEDULE	TOTAL REMAINING FUNDS NEEDED FOR CONSTRUCTION	PROJECTED SCHEDULE FOR OTHER ACTIVITIES	TOTAL REMAINING FUNDS FOR OTHER ACTIVITIES	TOTAL REMAINING FUNDS NEEDED	соммент
BUNCOMBE	I-40	NCDOT	I-240 / US 74 ALTERNATE INTERCHANGE. IMPROVE INTERCHANGE.	1	Highway	STI (Prioritization)	13	French Broad River MPO	I-6018	Not Funded	NHP	NOT FUNDED	\$4,000,000	NOT FUNDED	\$700,000	NOT FUNDED	\$117,200,000	NOT FUNDED		\$121,900,000	
BUNCOMBE	I-40	NCDOT	SR 2838 (PORTERS COVE ROAD) INTERCHANGE. IMPROVE INTERCHANGE.	1	Highway	STI (Prioritization)	13	French Broad River MPO	I-6021	Not Funded	NHP	NOT FUNDED		NOT FUNDED	\$200,000	NOT FUNDED	\$1,700,000	NOT FUNDED		\$1,900,000	
BUNCOMBE, HAYWOOD	I-40	NCDOT	US 74 (SMOKY MOUNTAIN EXPRESSWAY) TO SR 1224 (MONTE VISTA ROAD). ADD ADDITIONAL LANES.	16.5	6 Highway	STI (Prioritization)	13, 14	French Broad River MPO	I-6054												
HAYWOOD, BUNCOMBE	I-40	NCDOT	NC 215 (CHAMPION DRIVE) TO SR 1200 (WIGGINS ROAD). ADD ADDITIONAL LANES.		Highway	STI (Prioritization)	13, 14	French Broad River MPO	I-6054B	Not Funded	NHP	NOT FUNDED	\$5,300,000	NOT FUNDED	\$700,000	NOT FUNDED	\$163,500,000	NOT FUNDED		\$169,500,000	
BUNCOMBE	I-40	NCDOT	SR 1200 (WIGGINS ROAD) TO SR 1224 (MONTE VISTA ROAD). ADD ADDITIONAL LANES.	6.33	Highway	STI (Prioritization)	13	French Broad River MPO	I-6054C	Not Funded	NHP	NOT FUNDED	\$13,900,000	NOT FUNDED	\$4,700,000	NOT FUNDED	\$200,199,000	NOT FUNDED		\$218,799,000	
BURKE	I-40	NCDOT	SR 1147 (CAUSBY ROAD). REDESIGN INTERCHANGE AND REMOVE TWO-WAY ON RAMP.	1	Highway	STI (Prioritization)	13	Greater Hickory MPO	I-6058	Not Funded	NHP	NOT FUNDED	\$300,000	NOT FUNDED	\$1,100,000	NOT FUNDED	\$4,300,000	NOT FUNDED		\$5,700,000	
McDOWELL	US 221 - NC 226	NCDOT	SR 1434 TO SR 1153. WIDEN TO MULTI-LANES, WITH A BYPASS OF MARION.	12.4	Highway	STI (Prioritization)	13	Foothills RPO	R-0204												
McDOWELL	US 221	NCDOT	US 221-NC 226 INTERSECTION SOUTH OF MARION TO NORTH OF I-40	0.5	,	STI (Prioritization)	13	Foothills RPO	R-0204D	Not Funded	Т	NOT FUNDED	\$3,000,000	NOT FUNDED	\$500,000	NOT FUNDED	\$32,500,000	NOT FUNDED		\$36,000,000	
McDOWELL RUTHERFORD	US 221	NCDOT	NORTH OF I-40 TO SR 1153 (GOOSE CREEK ROAD) SOUTH CAROLINA STATE LINE TO NORTH OF SR 1366 (ROPER LOOP ROAD). WIDEN TO MULTI-LANES WITH BYPASS OF RUTHERFORDTON ON NEW LOCATION.	18.2	Highway Highway	STI (Prioritization) STI (Prioritization)	13	Foothills RPO Foothills RPO	R-0204E R-2233	Division 13	Т	2025	\$7,999,000	2025	\$1,200,000	2028	\$38,698,000			\$47,897,000	
RUTHERFORD	US 221	NCDOT	NORTH OF US 74 BYPASS TO SOUTH OF US 74 BUSINESS	4.52	! Highway	STI (Prioritization)	13	Foothills RPO	R-2233BA	Division 13	Т	2024	\$14,799,000	2024	\$3,200,000	2027	\$108,374,000			\$126,373,000	BUILD NC BONDS: \$21.5M FOR CONSTRUCTION, PAYBACK FY 2028-2042 (YR 10 / 2028 SALE).
RUTHERFORD	US 221	NCDOT	SOUTH OF US 74 BUSINESS TO NORTH OF SR 1366 (ROPER LOOP ROAD)	3.51	. Highway	STI (Prioritization)	13	Foothills RPO	R-2233BB	Division 13	Т	2021	\$20,000,000			2022	\$132,797,000			\$152,797,000	UNDER CONSTRUCTION. ADDITIONAL FUNDING FOR RIGHT-OF-WAY TO COVER ANTICIPATED EXPENDITURES. BUILD NC BOND FUNDING: \$25M FOR CONSTRUCTION, PAYBACK FY 2022-2036 (FY 2022 / YR 4 SALE)
AVERY, MITCHELL	US 19E, NC 194	NCDOT	MULTI-LANE SECTION EAST OF SPRUCE PINE TO US 221. WIDEN TO MULTI-LANES.	9.4	Highway	STI (Prioritization)	11, 13	High Country RPO	R-2520												
AVERY, MITCHELL	US 19E	NCDOT	MULTI-LANES EAST OF SPRUCE PINE TO SR 1106. WIDER TO MULTI-LANES.	N 4.27	' Highway	STI (Prioritization)	11, 13	High Country RPO	R-2520A	Division 11, 13	Т	FUNDED FOR PRELIMINARY ENGINEERING ONL	\$14,700,000 Y	FUNDED FOR PRELIMINARY ENGINEERING ONLY	\$4,000,000	FUNDED FOR PRELIMINARY ENGINEERING ONLY	\$50,801,000			\$69,501,000	
RUTHERFORD	US 221	NCDOT	NORTH OF SR 1366 (ROPER LOOP ROAD) IN RUTHERFORD COUNTY TO SR 1153 (GOOSE CREEK ROAD) IN MCDOWELL COUNTY. WIDEN TO MULTI- LANES.	5.21	Highway	STI (Prioritization)	13	Foothills RPO	R-2597												
RUTHERFORD	US 221	NCDOT	NORTH OF SR 1366 (ROPER LOOP ROAD) TO SR 1325 (NANNEY TOWN ROAD). WIDEN TO MULTI-LANES.	5.21	Highway	STI (Prioritization)	13	Foothills RPO	R-2597A	Not Funded	NHP	NOT FUNDED	\$12,600,000	NOT FUNDED	\$3,400,000	NOT FUNDED	\$69,201,000	NOT FUNDED		\$85,201,000	
RUTHERFORD, McDOWELL	US 221	NCDOT	SR 1325 (NANNEY TOWN ROAD) TO SR 1781 (POLLY SPROUT ROAD) NORTHERN INTERSECTION.	0.5	Highway	STI (Prioritization)	13	Foothills RPO	R-2597B	Not Funded	NHP	NOT FUNDED	\$7,700,000	NOT FUNDED	\$1,800,000	NOT FUNDED	\$42,400,000	NOT FUNDED		\$51,900,000	
McDOWELL	US 221	NCDOT	SR 1781 (POLLY SPROUT ROAD) NORTHERN INTERSECTION TO SR 1153 (GOOSE CREEK ROAD).	0.5	Highway	STI (Prioritization)	13	Foothills RPO	R-2597C	Not Funded	NHP	NOT FUNDED	\$9,800,000	NOT FUNDED	\$5,800,000	NOT FUNDED	\$117,500,000	NOT FUNDED		\$133,100,000	
CALDWELL, BURKE	SR 1001 (MALCOLM BLVD/ CONNELLY SPRINGS ROAD)	NCDOT	US 70 TO SR 1933 (SOUTH-WEST BOULEVARD) IN LENOIR. MODERNIZE ROADWAY TO INCLUDE BICYCLE AND PEDESTRIAN ACCOMMODATIONS.	10) Highway	STI (Prioritization)	11, 13	Greater Hickory MPO	R-3430												
BURKE	SR 1001 (MALCOLM BOULEVARD)	NCDOT	US 70 TO CATAWBA RIVER.		Highway	STI (Prioritization)	13	Greater Hickory MPO	R-3430A	Not Funded	Т	NOT FUNDED	\$10,000,000	NOT FUNDED	\$1,600,000	NOT FUNDED	\$20,000,000	NOT FUNDED		\$31,600,000	
MADISON	SR 1631 (CROSSROADS PARKWAY)	NCDOT	EXTEND SR 1631 (CROSSROADS PARKWAY) TO SR 1632.	0.31	. Highway	STI (Prioritization)	13	French Broad River MPO	R-5779	Division 13	ADHSL, O, T					2021	\$4,071,000			\$4,071,000	COMPLETE. UNDER CONSTRUCTION. ARC PROJECT NO. 18339; AWARD AMOUNT = \$2,379,515 - OTHER FUNDS ARE \$700,000 IN SMALL CONSTRUCTION AND \$250,000 IN CONTINGENCY (WBS 48170)
MITCHELL	NC 226	NCDOT	BLUE RIDGE PARKWAY TO SR 1274 (SUMMIT AVENUE). WIDEN TO 3-LANES.	4.31	Highway	STI (Prioritization)	13	High Country RPO	R-5804	Not Funded	Т	NOT FUNDED	\$15,900,000	NOT FUNDED	\$3,200,000	NOT FUNDED	\$33,298,000	NOT FUNDED		\$52,398,000	
MADISON	US 25	NCDOT	US 25/70 BUSINESS (NORTH MAIN STREET) TO SR 1143 (BRUSH CREEK ROAD). WIDEN TO MULTI-LANES.	2.53	Highway	STI (Prioritization)	13	Land-of-Sky RPO	R-5837	Not Funded	Т	NOT FUNDED	\$5,100,000	NOT FUNDED	\$9,700,000	NOT FUNDED	\$18,500,000	NOT FUNDED		\$33,300,000	
RUTHERFORD	US 221	NCDOT	SR 2201 (THUNDER ROAD) / SR 1005 (COXE ROAD) INTERSECTION. IMPROVE INTERSECTION.	0.5	Highway	STI (Prioritization)	13	Foothills RPO	R-5880	Not Funded	NHP	NOT FUNDED	\$500,000	NOT FUNDED	\$400,000	NOT FUNDED	\$2,500,000	NOT FUNDED		\$3,400,000	
RUTHERFORD	NC 108 (CHARLOTTE STREET)	NCDOT	NC 108 (MAPLE STREET), SOUTH WASHINGTON STREET, MONFREDO STREET INTERSECTION IN RUTHERFORDTON IMPROVE INTERSECTION.	N. 0.5	i Highway	STI (Prioritization)	13	Foothills RPO	R-5916	Not Funded	BG5T50	NOT FUNDED	\$5,200,000	NOT FUNDED	\$300,000	NOT FUNDED	\$1,600,000	NOT FUNDED		\$7,100,000	
RUTHERFORD	US 64 (EAST MOUNTAIN STREET)	NCDOT	NORTH WASHINGTON STREET INTERSECTION IN RUTHERFORDTON. IMPROVE INTERSECTION.	0.5	Highway	STI (Prioritization)	13	Foothills RPO	R-5917	Not Funded	BG5T50	NOT FUNDED	\$1,600,000	NOT FUNDED	\$300,000	NOT FUNDED	\$900,000	NOT FUNDED		\$2,800,000	
RUTHERFORD	US 221A (EAST MAIN STREET)	NCDOT	KENTUCKY STREET/OAKLAND ROAD INTERSECTION IN RUTHERFORDTON. IMPROVE INTERSECTION	0.5	Highway	STI (Prioritization)	13	Foothills RPO	R-5918	Not Funded	BG5T50	NOT FUNDED	\$3,100,000	NOT FUNDED	\$400,000	NOT FUNDED	\$3,100,000	NOT FUNDED		\$6,600,000	
McDOWELL	NC 226	NCDOT	US 221 TO NC 226A. WIDEN ROADWAY TO THREE LANES.	1.22	Highway	STI (Prioritization)	13	Foothills RPO	R-5923	Not Funded	BGLT5	NOT FUNDED	\$100,000	NOT FUNDED	\$600,000	NOT FUNDED	\$4,300,000	NOT FUNDED		\$5,000,000	
MADISON	US 25/70	NCDOT	EAST OF SR 1392 (SKYWAY DRIVE) TO US 25/70 BUSINES (NORTH MAIN STREET). MODERNIZE ROADWAY.	1.3	B Highway	STI (Prioritization)	13	Land-of-Sky RPO	R-5924	Not Funded	BGLT5	NOT FUNDED	\$1,800,000	NOT FUNDED	\$3,000,000	NOT FUNDED	\$32,101,000	NOT FUNDED		\$36,901,000	
BUNCOMBE	US 25A (SWEETEN CREEK ROAD)	NCDOT	US 25 (HENDERSONVILLE ROAD) TO ROBERTS ROAD IN ASHEVILLE. WIDEN TO MULTI-LANES.	7.3	Highway	STI (Prioritization)	13	French Broad River MPO	U-2801												
BUNCOMBE	US 25A (SWEETEN CREEK ROAD)	NCDOT	US 25 (HENDERSONVILLE ROAD) TO SR 3116 (MILLS GAP ROAD)	2.77	' Highway	STI (Prioritization)	13	French Broad River MPO	U-2801AA	Region G	BGANY	FUNDED FOR PRELIMINARY ENGINEERING ONL	\$92,500,000 Y	FUNDED FOR PRELIMINARY ENGINEERING ONLY	\$10,200,000	FUNDED FOR PRELIMINARY ENGINEERING ONLY	\$39,400,000			\$142,100,000	
BUNCOMBE	US 25A (SWEETEN CREEK ROAD)	NCDOT	SR 3116 (MILLS GAP ROAD) TO SR 3081 (ROCK HILL ROAD)	2.68	B Highway	STI (Prioritization)	13	French Broad River MPO	U-2801AB	Region G	BGANY	2028	\$56,599,000	2028	\$7,100,000	2031	\$53,499,000			\$117,198,000	
BUNCOMBE, HENDERSON	NC 191 (BREVARD ROAD)	NCDOT	NC 280 TO NC 112 (SARDIS ROAD). WIDEN TO MULTI- LANES.	9.1	Highway	STI (Prioritization)	13, 14	French Broad River MPO	U-3403												
BUNCOMBE, HENDERSON	NC 191 (BREVARD ROAD - OLD HAYWOOD ROAD)	NCDOT	NC 280 (BOYLSTON HIGHWAY) TO SR 3498 (LEDBETTER ROAD).		Highway	STI (Prioritization)	13, 14	French Broad River MPO	U-3403A	Not Funded	Т	NOT FUNDED	\$9,000,000	NOT FUNDED		NOT FUNDED	\$17,700,000	NOT FUNDED		\$26,700,000	

			BASIC PROJECT INFORMATION											FISCA	AL YEAR PROJECT PHA	SE SCHEDULED TO S	TART				
COUNTY(S)	ROUTE/CITY	RESPONSIBLE AGENCY	DESCRIPTION	LENGTH (MILES)	MODE	FUNDING PROGRAM	DIVISION(S)	MPOs/RPOs	PROJECT ID	STI CATEGORY FUNDED	FUNDING SOURCE (SEE FUNDING SOURCES TAB FOR MORE INFO)	RIGHT-OF-WAY PROJECTED SCHEDULE	TOTAL REMAINING FUNDS NEEDED FOR RIGHT-OF-WAY	UTILITIES PROJECTED SCHEDULE	TOTAL REMAINING FUNDS NEEDED FOR UTILITIES	CONSTRUCTION PROJECTED SCHEDULE	TOTAL REMAINING FUNDS NEEDED FOR CONSTRUCTION	PROJECTED SCHEDULE FOR OTHER ACTIVITIES	TOTAL REMAINING FUNDS FOR OTHER ACTIVITIES	TOTAL REMAINING FUNDS NEEDED	COMMENT
BUNCOMBE	NC 191 (BREVARD ROAD - OLD HAYWOOD ROAD)	NCDOT	SR 3498 (LEDBETTER ROAD) TO NORTH OF BLUE RIDGE PARKWAY.	3.63	Highway	STI (Prioritization)	13	French Broad River MPO	U-3403B	Not Funded	Т	NOT FUNDED	\$23,800,000	NOT FUNDED	\$3,900,000	NOT FUNDED	\$48,873,000	NOT FUNDED		\$76,573,000	
CALDWELL, CATAWBA, BURKE	US 321	NCDOT	NORTH OF US 70 IN HICKORY TO SR 1933 (SOUTHWEST BOULEVARD). WIDEN TO SIX LANES.	13.3	Highway	STI (Prioritization)	11, 12, 13	Greater Hickory MPO	U-4700												INCLUDES B-4450.
CATAWBA, CALDWELL, BURKE	US 321	NCDOT	NORTH OF US 70 IN HICKORY TO US 321A	3.35	Highway	STI (Prioritization)	11, 12, 13	Greater Hickory MPO	U-4700A	Statewide Mobility	L, NHP, S(M)	2021	\$88,015,000			2026	\$276,229,000			\$364,244,000	RIGHT-OF-WAY IN PROGRESS. GARVEE BOND FUNDING: \$45M FOR RIGHT-OF- WAY, PAYBACK FY 2021-2035
BUNCOMBE	CITYWIDE	NCDOT	ASHEVILLE SIGNAL SYSTEM.		Highway	STI (Prioritization)	13	French Broad River MPO	U-4715												A PORTION OF THE SIGNALS ARE NOT ELIGIBLE FOR FEDERAL FUNDING DUE THE ROAD'S FUNCTIONAL CLASSIFICATION. THE RESULTING FUNDING SPLIT IS 74% FEDERAL AND 26% STATE
BUNCOMBE	CITYWIDE	NCDOT	SIGNAL IMPROVEMENTS I-240 TO NC 81/SR 3214 (BILTMORE AVENUE). UPGRADI	E	Highway	STI (Prioritization)	13	French Broad River MPO	U-4715B	Division 13											UNDER CONSTRUCTION
BUNCOMBE	SR 3556 (AMBOYROAD/ MEADOW ROAD)	NCDOT	ROADWAY WITH NEW BRIDGE OVER THE FRENCH BROAD RIVER.	2.87	Highway	STI (Prioritization)	13	French Broad River MPO	U-4739	Division 13	BGANY	2027	\$18,500,000	2027	\$7,400,000	2030	\$38,900,000			\$64,800,000	
BUNCOMBE	ASHEVILLE EAST OF THE RIVERWAY MULTI-MODAL NETWORK	NCDOT	CONSTRUCT INTERCONNECTED NETWORK OF PEDESTRIAN, BICYCLE, ROADWAY, AND STREETSCAPE IMPROVEMENTS. PROISET INCLUDES: CLINGMAN FOREST AND TOWN BRANCH GREENWAYS, FRENCH BROAD RIVER WEST GREENWAY, WILMA DIKEMAN RIVERWAY AND FIVE POINTS ROUNDABOUT, LIVINGSTON S		Highway	STI (Prioritization)	13	French Broad River MPO	U-5019												SEGMENT A - \$3.42M IN BGANY USED AS PART OF FUND SWAP, \$8K USED FOR PRELIMINARY ENGINEERING
BUNCOMBE	RIVERWAY MULTI-MODAL NETWORK	NCDOT	CONSTRUCT NASTY BRANCH GREENWAY.	0.71	Highway	STI (Prioritization)	13	French Broad River MPO	U-5019A	Division 13	BGANY, L					2025	\$4,267,000			\$4,267,000	
BUNCOMBE	RIVERWAY MULTI-MODAL NETWORK	NCDOT	FRENCH BROAD RIVER WEST GREENWAY, FRENCH BROAD RIVER PARK TO HAYWOOD ROAD.	0.9	Highway	STI (Prioritization)	13	French Broad River MPO	U-5019B	Division 13											UNDER CONSTRUCTION
BUNCOMBE	RIVERWAY MULTI-MODAL NETWORK	NCDOT	WILMA DYKEMAN RIVERWAY - RADTIP AND FIVE POINTS ROUNDABOUT.	5	Highway	STI (Prioritization)	13	French Broad River MPO	U-5019C	Division 13											UNDER CONSTRUCTION
BUNCOMBE	RIVERWAY MULTI-MODAL NETWORK	NCDOT	LIVINGSTON STREET COMPLETE STREETS IMPROVEMENTS.	0.64	Highway	STI (Prioritization)	13	French Broad River MPO	U-5019D	Division 13	L					2026	\$1,500,000			\$1,500,000	
BUNCOMBE	RIVERWAY MULTI-MODAL NETWORK	NCDOT	CRAVEN STREET BRIDGE IMPROVEMENTS OVER THE FRENCH BROAD RIVER.	0.11	Highway	STI (Prioritization)	13	French Broad River MPO	U-5019E	Division 13	BGANY, L					2027	\$5,300,000			\$5,300,000	
McDOWELL	SR 1001 (SUGAR HILL ROAD)	NCDOT	I-40 WESTBOUND RAMPS TO 0.3 MILE WEST OF I-40 EASTBOUND RAMPS. WIDEN ROADWAY.	0.36	Highway	STI (Prioritization)	13	Foothills RPO	U-5818	Division 13	Т	2020	\$90,000			2020	\$13,230,000	2020	\$1,710,000	\$15,030,000	UNDER CONSTRUCTION. BUILD NC BOND: \$1.206M FOR PE, \$64,473 FOR ROW, \$4.28 M FOR CON - PAYBACK 2020-2034 (FY 2019 VR1 SALE); \$120,139 FOR PE, PAYBACK 2021- 2035 (YR 2&3 SALE); \$6.005M FOR CON, PAYBACK 2021-2035 (YR 2&3 SALE).
BUNCOMBE	NC 81 (SWANNANOA RIVER ROAD)	NCDOT	SR 3214 (BILTMORE AVENUE) TO US 74A (SOUTH TUNNEL ROAD). WIDEN EXISTING ROADWAY.	1.62	Highway	STI (Prioritization)	13	French Broad River MPO	U-5832	Division 13	BGANY	2028	\$24,400,000	2028	\$1,700,000	2030	\$21,901,000			\$48,001,000	
RUTHERFORD	SR 2241 (OAK STREET)	NCDOT	SR 2159 (PINE RIDGE ROAD) TO US 74. WIDEN EXISTING ROADWAY.	0.64	Highway	STI (Prioritization)	13	Foothills RPO	U-5833	Division 13	Т	2020	\$435,000			2020	\$7,530,000	2020	\$1,050,000	\$9,015,000	UNDER CON. BUILD NC BOND FUNDING: 5749,752 FOR PE, \$338,782 FOR ROW, \$2.176 M FOR CON - PAYBACK FY 2020-2034 (FY 2019 / YR1 SALE); \$52,371 FOR PE, PAYBACK 2021-2035 (YR 2&3 SALE); \$3.666 M FOR CON, PAYBACK 2021-2035 (YR 2&3 SALE).
BUNCOMBE	SR 3116 (MILLS GAP ROAD)	NCDOT	US 25 (HENDERSONVILLE ROAD) TO SR 3157 (WESTON ROAD). UPGRADE EXISTING ROADWAY.	1.91	Highway	STI (Prioritization)	13	French Broad River MPO	U-5834	Division 13	BGANY, T	2019	\$12,333,000			2025	\$13,200,000			\$25,533,000	RIGHT-OF-WAY IN PROGRESS. BUILD NC BOND FUNDING: \$6M FOR CONSTRUCTION, PAYBACK FY 2024-2038 (FY 2024 / YR 6 SALE).
McDOWELL	US 221 BUSINESS	NCDOT	US 221/NC 226 TO GEORGIA AVENUE. WIDEN EXISTING ROADWAY.	1.48	Highway	STI (Prioritization)	13	Foothills RPO	U-5835	Division 13	BGANY	2024	\$6,600,000	2024	\$2,000,000	2025	\$14,800,000			\$23,400,000	RIGHT-OF-WAY IN PROGRESS.
BURKE	NC 181	NCDOT	SR 1414 (ST MARY'S CHURCH ROAD) TO MORGANTON ETJ. WIDEN EXISTING ROADWAY.	0.92	Highway	STI (Prioritization)	13	Greater Hickory MPO	U-5836	Region G	Т	2027	\$3,000,000			2029	\$7,799,000			\$10,799,000	
BUNCOMBE	SR 2002 (RICEVILLE ROAD)	NCDOT	US 70 (TUNNEL ROAD) TO SR 2285 (CLEAR VISTA LANE). UPGRADE ROADWAY.	1.05	Highway	STI (Prioritization)	13	French Broad River MPO	U-5837	Division 13	Т	FUNDED FOR PRELIMINARY ENGINEERING ONLY	\$9,600,000 '	FUNDED FOR PRELIMINARY ENGINEERING ONLY	\$7,000,000	FUNDED FOR PRELIMINARY ENGINEERING ONLY	\$9,100,000			\$25,700,000	
BUNCOMBE	ASHEVILLE	NCDOT	US 19 (PATTON AVENUE) AND NC 63 (NEW LEICESTER HIGHWAY). CONSTRUCTION INTERSECTION IMPROVEMENTS.	0.5	Highway	STI (Prioritization)	13	French Broad River MPO	U-5971												
BUNCOMBE	ASHEVILLE	NCDOT	US 19 (PATTON AVENUE) AND NC 63 (NEW LEICESTER HIGHWAY). CONSTRUCT INITIAL INTERSECTION IMPROVEMENTS.	0.5	Highway	STI (Prioritization)	13	French Broad River MPO	U-5971A	Region G											SUPPLEMENT WITH SPOT MOBILITY FUNDS. UNDER CONSTRUCTION
BUNCOMBE	ASHEVILLE	NCDOT	US 19 (PATTON AVENUE) AND NC 63 (NEW LEICESTER HIGHWAY). CONSTRUCT DRAINAGE IMPROVEMENTS.		Highway	STI (Prioritization)	13	French Broad River MPO	U-5971AA	Region G	Т	2021	\$100,000			2022	\$550,000			\$650,000	WORK TO BE PERFORMED BY STATE FORCES. UNDER CONSTRUCTION.
BUNCOMBE	ASHEVILLE	NCDOT	US 19 (PATTON AVENUE) AND NC 63 (NEW LEICESTER HIGHWAY). CONSTRUCT FINAL INTERSECTION IMPROVEMENTS.	0.5	Highway	STI (Prioritization)	13	French Broad River MPO	U-5971B	Not Funded	Т	NOT FUNDED	\$35,590,000	NOT FUNDED	\$300,000	NOT FUNDED	\$6,500,000	NOT FUNDED		\$42,390,000	
BUNCOMBE	ASHEVILLE	NCDOT	NC 63 (NEW LEICESTER HIGHWAY), US 19/23 (PATTON AVENUE) TO NEWFOUND ROAD. CONSTRUCT ACCESS MANAGEMENT IMPROVEMENTS.	4.44	Highway	STI (Prioritization)	13	French Broad River MPO	U-5972	Not Funded	Т	NOT FUNDED	\$66,000,000	NOT FUNDED	\$6,700,000	NOT FUNDED	\$31,899,000	NOT FUNDED		\$104,599,000	
BUNCOMBE	WEAVERVILLE	NCDOT	US 19 BUSINESS (WEAVERVILLE HIGHWAY) AND SR 1740 (NEW STOCK ROAD). CONSTRUCT INTERSECTION IMPROVEMENTS.	0.5	Highway	STI (Prioritization)	13	French Broad River MPO	U-5973	Not Funded	Т	NOT FUNDED	40.5	NOT FUNDED	A. ====	NOT FUNDED	\$200,000			\$200,000	
BURKE	NC 181	NCDOT	SR 1440 TO SR 1419. WIDEN TO 3-LANES.		Highway	STI (Prioritization)	13	Greater Hickory MPO	U-5978	Not Funded	T	NOT FUNDED FUNDED FOR	\$8,500,000	NOT FUNDED FUNDED FOR	\$1,700,000	NOT FUNDED FUNDED FOR	\$14,000,000	NOT FUNDED		\$24,200,000	
BUNCOMBE	NC 81 (SWANNANOA RIVER ROAD)	NCDOT	US 70 (TUNNEL ROAD) TO US 74 (SOUTH TUNNEL ROAD) UPGRADE ROADWAY.	2.33	Highway	STI (Prioritization)	13	French Broad River MPO	U-6046	Division 13	Т	PRELIMINARY ENGINEERING ONLY	\$16,300,000 '	PRELIMINARY ENGINEERING ONLY	\$2,100,000	PRELIMINARY ENGINEERING ONLY	\$24,701,000			\$43,101,000	COORDINATE WITH U-5832.
BUNCOMBE	NC 112 (SARDIS ROAD/ SANDHILL ROAD)	NCDOT	NC 191 (BREVARD ROAD) TO US 19/23 (SMOKEY PARK HIGHWAY). WIDEN ROADWAY TO MULTI-LANES.	3.59	Highway	STI (Prioritization)	13	French Broad River MPO	U-6047	Division 13	BGANY	2028	\$60,799,000	2028	\$6,800,000	2031	\$68,999,000			\$136,598,000	

			BASIC PROJECT INFORMATION	N										FISCA	AL YEAR PROJECT PHA	SE SCHEDULED TO	START				
COUNTY(S)	ROUTE/CITY	RESPONSIBLE AGENCY	DESCRIPTION	LENGTH (MILES)	MODE	FUNDING PROGRAM	DIVISION(S)	MPOs/RPOs	PROJECT ID	STI CATEGORY FUNDED	FUNDING SOURCE (SEE FUNDING SOURCES TAB FOR MORE INFO)	RIGHT-OF-WAY PROJECTED SCHEDULE	TOTAL REMAINING FUNDS NEEDED FOR RIGHT-OF-WAY	UTILITIES PROJECTED SCHEDULE	TOTAL REMAINING FUNDS NEEDED FOR UTILITIES	CONSTRUCTION PROJECTED SCHEDULE	TOTAL REMAINING FUNDS NEEDED FOR CONSTRUCTION	PROJECTED SCHEDULE FOR OTHER ACTIVITIES	TOTAL REMAINING . FUNDS FOR OTHER ACTIVITIES	FOTAL REMAINING FUNDS NEEDED	COMMENT
HAYWOOD, BUNCOMBE	US 19, US 23	NCDOT	SR 1836 (CHESTNUT MOUNTAIN ROAD) TO SR 1200 (WIGGINS ROAD). UPGRADE ROADWAY.	3.85	Highway	STI (Prioritization)	13, 14	French Broad River MPO	U-6048	Division 13, 14	Т	2028	\$300,000	2028	\$700,000	2030	\$28,201,000			\$29,201,000	
BURKE	US 64 (BURKEMONT AVENUE)	NCDOT	US 70 (W. FLEMING DRIVE) INTERSECTION. IMPROVE INTERSECTION.	0.5	Highway	STI (Prioritization)	13	Greater Hickory MPO	U-6123	Not Funded	NHP	NOT FUNDED	\$200,000	NOT FUNDED	\$300,000	NOT FUNDED	\$2,000,000	NOT FUNDED		\$2,500,000	
BUNCOMBE	SR 1332 (NORTH LOUISIANA AVENUE)	NCDOT	US 19/23 (PATTON AVENUE) TO SR 1338 (EMMA ROAD) MODERNIZE ROADWAY.	0.66	Highway	STI (Prioritization)	13	French Broad River MPO	U-6162	Division 13	BGANY	FUNDED FOR PRELIMINARY ENGINEERING ONL	\$13,200,000 Y	FUNDED FOR PRELIMINARY ENGINEERING ONLY	\$800,000	FUNDED FOR PRELIMINARY ENGINEERING ONL	\$6,000,000 _Y			\$20,000,000	
BUNCOMBE	SR 3116 (MILLS GAP ROAD)	NCDOT	SR 3136 (CANE CREEK ROAD) INTERSECTION. CONSTRUCT ROUNDABOUT.	0.5	Highway	STI (Prioritization)	13	French Broad River MPO	U-6163	Division 13	BGANY, HF	2024	\$100,000	2024	\$300,000	2025	\$2,400,000			\$2,800,000	STATE FUNDS ARE HIGH IMPACT/LOW COST FUNDS
BURKE	NC 126	NCDOT	SR 1250 (WATERMILL ROAD) TO SR 1254 (FISH HATCHERY ROAD). MODERNIZE ROADWAY.	6.6	Highway	STI (Prioritization)	13	Greater Hickory MPO	U-6164	Not Funded	BGLT5	NOT FUNDED	\$4,000,000	NOT FUNDED	\$6,500,000	NOT FUNDED	\$36,300,000	NOT FUNDED		\$46,800,000	
BUNCOMBE, MADISON BUNCOMBE	US 25/70 MONTREAT (TEXAS ROAD)	NCDOT NCDOT	NORTH OF SR 1584 (TILLERY BRANCH ROAD) TO SR 172: (MONTICELLO ROAD). UPGRADE ROADWAY TO REDUCED CONFLICT INTERSECTION. REPLACE BRIDGE 100528 OVER FLAT CREEK.	7 8.37 0.25		STI (Prioritization) Transition	13	French Broad River MPO, Land-of- Sky RPO French Broad River MPO	U-6173 B-5196	Not Funded Division 13	BGANY	NOT FUNDED	\$300,000	NOT FUNDED	\$600,000	NOT FUNDED	\$33,249,000	NOT FUNDED		\$34,149,000	MUNICIPAL BRIDGE
ALEXANDER, BURKE, CALDWELL, CATAWBA	WESTERN PIEDMONT REGIONAL TRANSPORTATION	WESTERN PIEDMON REGIONAL TRANSPORTATION		0.23	Public Transportation (Transit)	Capital (Non-STI)		Greater Hickory MPO	TA-4927	Public Transit	5307, L, S							2020	\$360,000	\$360,000	FUNDS AUTHORIZED IN PROGRESS
ALEXANDER, BURKE, CALDWELL, CATAWBA	WESTERN PIEDMONT REGIONAL TRANSPORTATION	WESTERN PIEDMON REGIONAL TRANSPORTATION	EXPANSION BUS		Public Transportation (Transit)	Capital (Non-STI)	11, 12, 13	Greater Hickory MPO	TA-4928	Public Transit	5307, L, S							2024	\$840,000	\$840,000	
ALEXANDER, BURKE, CALDWELL, CATAWBA	WESTERN PIEDMONT REGIONAL TRANSIT AUTHORITY	WESTERN PIEDMON REGIONAL TRANSIT AUTHORITY	IT F REPLACEMENT VAN		Public Transportation (Transit)	Capital (Non-STI)	11, 12, 13	Greater Hickory MPO	TA-4929	Public Transit	5307, L, S							2020	\$1,893,000	\$1,893,000	MODIFY FUNDING IN FY 20, FY 21, FY 22, AND FY 23
ALEXANDER, BURKE, CALDWELL, CATAWBA	REGIONAL TRANSPORTATION WESTERN PIEDMONT	REGIONAL TRANSPORTATION WESTERN PIEDMON			Public Transportation (Transit)	Capital (Non-STI)	11, 12, 13	Greater Hickory MPO	TA-6501	Public Transit	5311, L, S							2020	\$184,000	\$184,000	FUNDS AUTHORIZED IN PROGRESS
ALEXANDER, BURKE, CALDWELL, CATAWBA	OF CLEVELAND COUNTY TRANSPORTATION ADMIN.	OF CLEVELAND COUNTY TRANSPORTATION ADMIN.	REPLACEMENT - LIGHT TRANSIT VEHICLE		Public Transportation (Transit)	Capital (Non-STI)	11, 12, 13	Greater Hickory MPO	TA-6507	Public Transit	5311, L, S							2020	\$920,000	\$920,000	FUNDS AUTHORIZED IN PROGRESS
BUNCOMBE	CITY OF ASHEVILLE	CITY OF ASHEVILLE	ART BUSES AND OTHER ROUTINE CAPITAL ITEMS		Public Transportation (Transit)	Capital (Non-STI)	13	French Broad River MPO	TA-6626	Public Transit	5339, L							2020	\$1,439,000	\$1,439,000	
BUNCOMBE	BUNCOMBE MOUNTAIN MOBILITY -	, BUNCOMBE MOUNTAIN MOBILITY -	REPLACEMENT VANS		Public Transportation (Transit)	Capital (Non-STI)	13	French Broad River MPO	TA-6701	Public Transit	5307, L							2020	\$544,000	\$544,000	
BUNCOMBE	CITY OF ASHEVILLE	CITY OF ASHEVILLE	ASHEVILLE RIDES TRANSIT LO-NO TRANSIT VEHICLE PURCHASE		Public Transportation (Transit)	Capital (Non-STI)	13	French Broad River MPO	TA-6703	Public Transit	5339, L							2020	\$3,365,000	\$3,365,000	
ALEXANDER, BURKE, CALDWELL, CATAWBA	TRANSIT AUTHORITY		VEHICLES, BUS STOPS		Public Transportation (Transit)	Capital (Non-STI)	11, 12, 13	Greater Hickory MPO	TC-0028	Public Transit	5309, L							2024	\$240,000	\$240,000	
WILSON, LEE, ROWAN, BRUNSWICK, NEW HANOVER, PENDER, JOHNSTON, ALAMANCE, ROCKINGHAM, MCDOWELL, MONTGOMERY, EDGECOMBE, FRANKLIN, GRANKLIN, RANDOLPH, VANCE, WARREN	INTEGRATED MOBILITY DIVISION		THE PROJECT WILL EXPAND ON-DEMAND TRANSIT SERVICES FOR UP TO 11 RURAL COMMUNITIES ACROSS NORTH CAROLINA. THIS PROJECT WILL EMPLOY TWO PRIMARY ON-DEMAND SERVICE MODELS: SOFTWARE A SERVICE (SASA) AND TURNEY, ALSO REFERRED TO ASTRANSPORTATION AS A SERVICE (TAAS).	AS	Public Transportation (Transit)	Capital (Non-STI)	3, 4, 5, 7, 8, 9, 13	Wilmington Urban Area MPO, Upper Coastal Plain RPO, , Piedmont Triad RPO, Greensboro Urban Area MPO, Winston-Salem Urban Area MPO, Kerr-Tar RPO, Foothills RPO	TC-0031	Public Transit	l, rtap, s							2024	\$25,000	\$25,000	
ALEXANDER, BURKE, CALDWELL, CATAWBA	WESTERN PIEDMONT REGIONAL TRANSPORTATION	WESTERN PIEDMON REGIONAL TRANSPORTATION	PLANNING ASSISTANCE		Public Transportation (Transit)	Capital (Non-STI)	11, 12, 13	Greater Hickory MPO	TP-4733A	Public Transit	5307							2020	\$210,000		FUNDS AUTHORIZED IN PROGRESS
ALEXANDER, BURKE, CALDWELL, CATAWBA	WESTERN PIEDMONT REGIONAL TRANSIT AUTHORITY	WESTERN PIEDMON REGIONAL TRANSIT AUTHORITY	IT F PLANNING ASSISTANCE		Public Transportation (Transit)	Capital (Non-STI)	11, 12, 13	Greater Hickory MPO	TP-4733B	Public Transit	5307, L, S							2020	\$327,000		MODIFY FUNDING IN FY 20, FY 21, FY 22, AND FY 23 MODIFY FUNDING IN FY 20, FY 21, FY 22, AND FY 23
ALEXANDER, BURKE, CALDWELL, CATAWBA	WESTERN PIEDMONT COUNCIL OF GOVERNMENTS	WESTERN PIEDMON COUNCIL OF GOVERNMENTS	IT PLANNING ASSISTANCE - 5303		Public Transportation (Transit)	Capital (Non-STI)	11, 12, 13	Greater Hickory MPO	TP-5106	Public Transit	5303, L, S							2023	\$214,000		MODIFY FUNDING IN FY 21, FY 22, AND FY 23, CONSISTENT WITH FTA ALLOCATION FOR MPO REGION AND ADOPTED UPWP
BUNCOMBE	CITY OF ASHEVILLE	CITY OF ASHEVILLE	PLANNING ASSISTANCE		Public Transportation (Transit)	Capital (Non-STI)	13	French Broad River MPO	TP-5113	Public Transit	5303, L, S							2020	\$180,000	\$180,000	FUNDS AUTHORIZED IN PROGRESS
BUNCOMBE	ASHEVILLE REDEFINES TRANSIT	ASHEVILLE REDEFINES TRANSIT	T 5310 TRADITIONAL PROJECTS		Public Transportation (Transit)	Capital (Non-STI)	13	French Broad River MPO	TQ-6186	Public Transit	5310, L							2020	\$693,000	\$693,000	
BUNCOMBE	CITY OF ASHEVILLE	CITY OF ASHEVILLE	ASHEVILLE RIDES TRANSIT. 5310 ADMINISTRATIVE OVERSIGHT.		Public Transportation (Transit)	Capital (Non-STI)	13	French Broad River MPO	TQ-7010	Public Transit	5310							2021	\$67,000	\$67,000	
BUNCOMBE	CITY OF ASHEVILLE	CITY OF ASHEVILLE	SAFETY & SECURITY - MIN. 1% SET ASIDE		Public Transportation (Transit)	Capital (Non-STI)	13	French Broad River MPO	TS-5102	Public Transit	5307, L							2021	\$36,000	\$36,000	FUNDS AUTHORIZED IN PROGRESS

			BASIC PROJECT INFORMATION	N _										FISC	AL YEAR PROJECT PHA	ASE SCHEDULED TO	START				
COUNTY(S)	ROUTE/CITY	RESPONSIBLE AGENCY	DESCRIPTION	LENGTH (MILES)	MODE	FUNDING PROGRAM	DIVISION(S)	MPOs/RPOs	PROJECT ID	STI CATEGORY FUNDED	FUNDING SOURCE (SEE FUNDING SOURCES TAB FOR MORE INFO)	RIGHT-OF-WAY PROJECTED SCHEDULE	TOTAL REMAINING FUNDS NEEDED FOR RIGHT-OF-WAY	UTILITIES PROJECTED SCHEDULE	TOTAL REMAINING FUNDS NEEDED FOR UTILITIES	CONSTRUCTION PROJECTED SCHEDULE	TOTAL REMAINING FUNDS NEEDED FOR CONSTRUCTION	PROJECTED SCHEDULE FOR OTHER ACTIVITIES	TOTAL REMAINING FUNDS FOR OTHER ACTIVITIES	TOTAL REMAINING FUNDS NEEDED	COMMENT
ALEXANDER, BURKE, CALDWELL, CATAWBA	WESTERN PIEDMONT REGIONAL TRANSPORTATION	WESTERN PIEDMONT REGIONAL TRANSPORTATION	SAFETY & SECURITY		Public Transportation (Transit)	Capital (Non-STI)	11, 12, 13	Greater Hickory MPO	TS-5128	Public Transit	5307, L							2020	\$24,000	\$24,000	FUNDS AUTHORIZED IN PROGRESS
BUNCOMBE, HAYWOOD	CITY OF ASHEVILLE	CITY OF ASHEVILLE	CITY OF ASHEVILLE ADMINISTRATIVE OVERSIGHT OF JARC PROJECTS IN THE ASHEVILLE UAZ		Public Transportation (Transit)	Locally Selected	13, 14	French Broad River MPO	TM-5163	Public Transit	L							2020	\$85,000	\$85,000	
BUNCOMBE	CITY OF ASHEVILLE	CITY OF ASHEVILLE	TRANSIT OPERATIONS		Public Transportation (Transit)	Miscellaneous/Other	13	French Broad River MPO	TO-4075	Public Transit	5307, L, SMAP							2020	\$1,965,000	\$1,965,000	FUNDS AUTHORIZED IN PROGRESS
ALEXANDER, BURKE, CALDWELL, CATAWBA	WESTERN PIEDMONT REGIONAL TRANSPORTATION	WESTERN PIEDMONT REGIONAL TRANSPORTATION	OPERATING ASSISTANCE		Public Transportation (Transit)	Miscellaneous/Other	11, 12, 13	Greater Hickory MPO	TO-4733	Public Transit	5307, L, SMAP							2020	\$4,954,000	\$4,954,000	FUNDS AUTHORIZED IN PROGRESS
ALEXANDER, BURKE, CALDWELL, CATAWBA	WESTERN PIEDMONT REGIONAL TRANSPORTATION	WESTERN PIEDMONT REGIONAL TRANSPORTATION	OPERATING ASSISTANCE		Public Transportation (Transit)	Miscellaneous/Other	11, 12, 13	Greater Hickory MPO	TO-6109	Public Transit	5311, L							2020	\$784,000	\$784,000	FUNDS AUTHORIZED IN PROGRESS
BUNCOMBE	MOUNTAIN MOBILITY - BUNCOMBE	MOUNTAIN MOBILITY - BUNCOMBE	BUNCOMBE COUNTY TRANSIT OPERATING ASSISTANCE.		Public Transportation (Transit)	Miscellaneous/Other	13	French Broad River MPO	TO-6154	Public Transit	5307, L							2020	\$2,251,000	\$2,251,000	
ALEXANDER, BURKE, CALDWELL, CATAWBA	REGIONAL TRANSPORTATION WESTERN PIEDMONT	REGIONAL TRANSPORTATION WESTERN PIEDMONT	PREVENTIVE MAINTENANCE		Public Transportation (Transit)	Operations and Maintenance	11, 12, 13	Greater Hickory MPO	TG-4774A	Public Transit	5307, L							2023	\$740,000	\$740,000	FUNDS AUTHORIZED IN PROGRESS
ALEXANDER, BURKE, CALDWELL, CATAWBA	REGIONAL TRANSPORTATION WESTERN PIEDMONT	REGIONAL TRANSPORTATION WESTERN PIEDMONT	OPERATING ASSISTANCE - ADA PARATRANSIT SERVICE		Public Transportation (Transit)	Operations and Maintenance	11, 12, 13	Greater Hickory MPO	TG-4774B	Public Transit	5307, L							2024	\$936,000	\$936,000	FUNDS AUTHORIZED IN PROGRESS
ALEXANDER, BURKE, CALDWELL, CATAWBA	WESTERN PIEDMONT REGIONAL TRANSPORTATION	WESTERN PIEDMONT REGIONAL TRANSPORTATION	ADMINISTRATION		Public Transportation (Transit)	Operations and Maintenance	11, 12, 13	Greater Hickory MPO	TK-5181	Public Transit	5311, L, S							2020	\$1,420,000	\$1,420,000	FUNDS AUTHORIZED IN PROGRESS
MADISON	MADISON COUNTY TRANSPORTATION	MADISON COUNTY TRANSPORTATION	ADMINISTRATION		Public Transportation (Transit)	Operations and Maintenance	13	Land-of-Sky RPO	TK-6143	Public Transit	5311, L, S							2020	\$548,000	\$548,000	FUNDS AUTHORIZED IN PROGRESS
MITCHELL	MITCHELL COUNTY TRANSPORTATION	MITCHELL COUNTY TRANSPORTATION	ADMINISTRATION		Public Transportation (Transit)	Operations and Maintenance	13	High Country RPO	TK-6146	Public Transit	5311, L, S							2020	\$728,000	\$728,000	FUNDS AUTHORIZED IN PROGRESS
BUNCOMBE	MOUNTAIN MOBILITY - BUNCOMBE	MOUNTAIN MOBILITY - BUNCOMBE	ADMINISTRATION		Public Transportation (Transit)	Operations and Maintenance	13	Land-of-Sky RPO	TK-6148	Public Transit	5309, 5311, L, S							2020	\$1,816,000	\$1,816,000	FUNDS AUTHORIZED IN PROGRESS
RUTHERFORD	RUTHERFORD COUNTY	RUTHERFORD COUNTY	ADMINISTRATION		Public Transportation (Transit)	Operations and Maintenance	13	Foothills RPO	TK-6161	Public Transit	5311, L, S							2020	\$788,000	\$788,000	FUNDS AUTHORIZED IN PROGRESS
YANCEY	YANCEY COUNTY TRANSPORTATION	YANCEY COUNTY TRAI	ADMINISTRATION		Public Transport Public	Operations and Maintena	13	High Country RPO	TK-6175	Public Transit	5311, L, S							2020	580000	580000	FUNDS AUTHORIZED IN PROGRESS
винсомве	CITY OF ASHEVILLE	CITY OF ASHEVILLE	JARC OPERATIONS		Transportation (Transit)	Operations and Maintenance	13	French Broad River MPO	TM-5138	Public Transit	3037, L							2021	\$734,000	\$734,000	
ALEXANDER, BURKE, CALDWELL, CATAWBA	WESTERN PIEDMONT REGIONAL TRANSPORTATION	WESTERN PIEDMONT REGIONAL TRANSPORTATION	OPERATING ASSISTANCE - NON-URBAN		Public Transportation (Transit)	Operations and Maintenance	11, 12, 13	Greater Hickory MPO	TM-6108	Public Transit	5316, L							2020	\$736,000	\$736,000	FUNDS AUTHORIZED IN PROGRESS
	WESTERN PIEDMONT REGIONAL TRANSPORTATION	WESTERN PIEDMONT REGIONAL TRANSPORTATION	OPERATING ASSISTANCE - SMALL-URBAN		Public Transportation (Transit)	Operations and Maintenance	11, 12, 13	Greater Hickory MPO	TN-6109	Public Transit	5317, L							2020	\$120,000	\$120,000	FUNDS AUTHORIZED IN PROGRESS
BUNCOMBE	CITY OF ASHEVILLE	CITY OF ASHEVILLE	5310 OTHER PROJECTS		Public Transportation (Transit)	Operations and Maintenance	13	French Broad River MPO	TQ-6187	Public Transit	5310, L							2020	\$688,000	\$688,000	
ALEXANDER, BURKE, CALDWELL, CATAWBA	WESTERN PIEDMONT REGIONAL TRANSPORTATION	WESTERN PIEDMONT REGIONAL TRANSPORTATION	PREVENTIVE MAINTENANCE - PARATRANSIT		Public Transportation (Transit)	Operations and Maintenance	11, 12, 13	Greater Hickory MPO	TQ-6503	Public Transit	5310, L, S							2020	\$38,000	\$38,000	FUNDS AUTHORIZED IN PROGRESS
CALDWELL	WESTERN PIEDMONT REGIONAL TRANSIT AUTHORITY		OPERATING ASSISTANCE - ELDERLY AND DISABLED PERSONS		Public Transportation (Transit)	Operations and Maintenance	11, 12, 13	Greater Hickory MPO	TQ-6507	Public Transit	5310, L							2023	\$948,000	\$948,000	MODIFY FUNDING IN FY 20, FY 21, FY 22, FY 23
BUNCOMBE	CITY OF ASHEVILLE	CITY OF ASHEVILLE	PLANNING FOR MOUNTAIN MOBILITY		Public Transportation (Transit)	Planning	13	French Broad River MPO	TP-5153	Public Transit	5307, L							2020	\$604,000	\$604,000	
BUNCOMBE	CITY OF ASHEVILLE		BUSES AND BUS FACILITIES - BUS STOP IMPROVEMENT PROGRAM		Public Transportation (Transit)	Routine Capital and Preventive Maintenance	13	French Broad River MPO	TG-0011	Public Transit	5339, L							2021	\$1,250,000	\$1,250,000	
ALEXANDER, BURKE, CALDWELL, CATAWBA	REGIONAL TRANSPORTATION WESTERN PIEDMONT		ROUTINE CAPITAL - BUS STOP SHELTERS, BENCHES, SHOI EQUIPMENT, SPARE PARTS, ENGINES, FAREBOX, SERVICE VEHICLES, ETC		Public Transportation (Transit)	Routine Capital and Preventive Maintenance	11, 12, 13	Greater Hickory MPO	TG-4774	Public Transit	5307, L							2023	\$530,000	\$530,000	FUNDS AUTHORIZED IN PROGRESS
ALEXANDER, BURKE, CALDWELL, CATAWBA	REGIONAL TRANSPORTATION WESTERN PIEDMONT	REGIONAL TRANSPORTATION WESTERN PIEDMONT	ROUTINE CAPITAL - SERVICE VEHICLE		Public Transportation (Transit)	Routine Capital and Preventive Maintenance	11, 12, 13	Greater Hickory MPO	TG-6142A	Public Transit	5311, L							2021	\$39,000	\$39,000	FUNDS AUTHORIZED IN PROGRESS
ALEXANDER, BURKE, CALDWELL, CATAWBA	WESTERN PIEDMONT REGIONAL TRANSPORTATION		ROUTINE CAPITAL - BUS STOP SHELTERS, BENCHES, SHOI EQUIPMENT, SPARE PARTS, ENGINES, FAREBOX, SERVICE VEHICLES, ETC		Public Transportation (Transit)	Routine Capital and Preventive Maintenance	11, 12, 13	Greater Hickory MPO	TG-6159	Public Transit	5311, L, S							2020	\$80,000	\$80,000	FUNDS AUTHORIZED IN PROGRESS
BUNCOMBE	CITY OF ASHEVILLE	CITY OF ASHEVILLE	TRANSIT PREVENTATIVE MAINTENANCE		Public Transportation (Transit)	Routine Capital and Preventive Maintenance	13	French Broad River MPO	TG-6183B	Public Transit	5307, L							2020	\$1,000,000	\$1,000,000	FUNDS AUTHORIZED IN PROGRESS

	1		BASIC PROJECT INFORMATION											FISC	AL YEAR PROJECT PHA	ASE SCHEDULED TO S	TART				
COUNTY(S)	ROUTE/CITY	RESPONSIBLE AGENCY	DESCRIPTION	LENGTH (MILES)	MODE	FUNDING PROGRAM	DIVISION(S)	MPOs/RPOs	PROJECT ID	STI CATEGORY FUNDED	FUNDING SOURCE (SEE FUNDING SOURCES TAB FOR MORE INFO)	RIGHT-OF-WAY PROJECTED SCHEDULE	TOTAL REMAINING FUNDS NEEDED FOR RIGHT-OF-WAY	UTILITIES PROJECTED SCHEDULE	TOTAL REMAINING FUNDS NEEDED FOR UTILITIES	CONSTRUCTION PROJECTED SCHEDULE	TOTAL REMAINING FUNDS NEEDED FOR CONSTRUCTION	PROJECTED SCHEDULE FOR OTHER ACTIVITIES	TOTAL REMAINING FUNDS FOR OTHER ACTIVITIES		COMMENT
BUNCOMBE	MOUNTAIN MOBILITY - BUNCOMBE	MOUNTAIN MOBILITY - BUNCOMBE	MOUNTAIN MOBILITY BUNCOMBE - BUNCOMBE COUNTY TRANSIT ROUTINE CAPITAL COST OF CONTRACTING.	Tran: (1	Public sportation Fransit)	Routine Capital and Preventive Maintenance	13	French Broad River MPO	TG-6786	Public Transit	5307, L							2021	\$1,927,000	, ,, ,, ,, ,,	
	AUTHORITY YANCEY COUNTY TRAN	AUTHORITY YANCEY	CONSTRUCT OFFICE / TRAINING / MAINTENANCE FACILIT	TY Public	c Transport S	TI (Prioritization)	13	High Country RPO	TA-6723	Division 13	L, T					2023	2345000	2023	155000	2500000	LOCAL FUNDING PROVIDED BY YANCEY COUN
BUNCOMBE, BURKE, MADISON, McDOWELL, MITCHELL, RUTHERFORD, YANCEY	VARIOUS	NCDOT	TRAFFIC SEPARATION STUDY IMPLEMENTATION AND CLOSURES IN DIVISION 13.		Rail	Rail-Highway Grade Crossing Closure	13	High Country RPO, Foothills RPO, French Broad River MPO, Greater Hickory MPO, Land-of-Sky RPO	RC-2013	Division 13											PROGRAMMED FOR PRELIMINARY ENGINEERING ONLY. INDIVIDUAL PROJECTS AND FUNDING TO BE REQUESTED IN THE FUTURE AS NEEDED.
BUNCOMBE, BURKE, MADISON, McDOWELL, MITCHELL, RUTHERFORD, YANCEY	VARIOUS	NCDOT	HIGHWAY-RAIL GRADE CROSSING SAFETY IMPROVEMENTS IN DIVISION 13.		Rail	Rail-Highway Grade Crossing Improvement	13	High Country RPO, Foothills RPO, French Broad River MPO, Greater Hickory MPO, Land-of-Sky RPO	RX-2013	Division 13											PROGRAMMED FOR PRELIMINARY ENGINEERING ONLY. INDIVIDUAL PROJECTS AND FUNDING TO BE REQUESTED IN THE FUTURE AS NEEDED.
BUNCOMBE	SR 1319 (JOHNSTON BOULEVARD)	NCDOT	BLU CROSSING 720399N IN ASHEVILLE. CONSTRUCT SAFETY IMPROVEMENTS.		Rail	Rail-Highway Grade Crossing Improvement	13	French Broad River MPO	RX-2013A	Division 13	RR					2024	\$294,000			\$294,000	
BUNCOMBE	NC 9 (BROADWAY STREET)	NCDOT	NSR CROSSING 726262P IN BLACK MOUNTAIN. CONSTRUCT SAFETY IMPROVEMENTS.		Rail	Rail-Highway Grade Crossing Improvement	13	French Broad River MPO	RX-2013B	Division 13	RR					2025	\$492,000			\$492,000	
BURKE	HOGAN STREET	NCDOT	NSR CROSSING 729506G IN MORGANTON. CONSTRUCT SAFETY IMPROVEMENTS.		Rail	Rail-Highway Grade Crossing Improvement	13	Greater Hickory MPO	RX-2013C	Division 13	RR					2026	\$451,000			\$451,000	
BUNCOMBE, BURKE, MADISON, McDOWELL, MITCHELL, RUTHERFORD, YANCEY	VARIOUS	NCDOT	HIGHWAY-RAIL GRADE CROSSING SAFETY IMPROVEMENTS IN DIVISION 13.		Rail	Rail-Highway Grade Crossing Improvement	13	High Country RPO, Foothills RPO, French Broad River MPO, Greater Hickory MPO, Land-of-Sky RPO	RX-2413												PROGRAMMED FOR PRELIMINARY ENGINEERING ONLY. INDIVIDUAL PROJECTS AND FUNDING TO BE REQUESTED IN THE FUTURE AS NEEDED.





Division 14

Cherokee

Clay

Graham

Haywood

Henderson

Jackson

Macon

Polk

Swain

Transylvania



			BASIC PROJECT INFORMATION	I									FISC	CAL YEAR PROJECT PHA	ASE SCHEDULED TO S	TART				
COUNTY(S)	ROUTE/CITY	RESPONSIBLE AGENCY	DESCRIPTION	LENGTH MODE	FUNDING PROGRAM	DIVISION(S)	MPOs/RPOs	PROJECT ID	STI CATEGORY FUNDED	FUNDING SOURCE (SEE FUNDING SOURCES TAB FOR MORE INFO)	RIGHT-OF-WAY PROJECTED SCHEDULE	TOTAL REMAINING FUNDS NEEDED FOR RIGHT-OF-WAY	UTILITIES PROJECTED SCHEDULE	TOTAL REMAINING FUNDS NEEDED FOR UTILITIES	CONSTRUCTION PROJECTED SCHEDULE	TOTAL REMAINING FUNDS NEEDED FOR CONSTRUCTION	PROJECTED SCHEDULE FOR OTHER ACTIVITIES	TOTAL REMAINING FUNDS FOR OTHER ACTIVITIES	TOTAL REMAINING FUNDS NEEDED	COMMENT
MACON	MACON COUNTY AIRPORT	MACON COUNTY AIRPORT	EXTEND RUNWAY.	Aviation	STI (Prioritization)	14	Southwestern RPO	AV-5850	Division 14	Т	FUNDED FOR PRELIMINARY ENGINEERING ONLY	\$166,000			FUNDED FOR PRELIMINARY ENGINEERING ONLY	\$4,834,000			\$5,000,000	
JACKSON	SR 1737 (CANEY FORK ROAD), SR 1432 (SKYLAND DRIVE)	NCDOT	CONSTRUCT BICYCLE PULLOUTS AT STRATEGIC LOCATIONS.	Bike & Ped	Federal Lands Access Program	14	Southwestern RPO	BF-0001	Exempt	FLAP, S(M)					2022	\$190,000	2022	\$10,000	\$200,000	FLAP PROJECT ID: NC 49. AWARD AMOUNT = \$200,000. STATE MATCH ARE HIGHWAY FUNDS. UNDER CONSTRUCTION.
TRANSYLVANIA	ECUSTA TRAIL	NCDOT	TRANSYLVANIA COUNTY LINE TO LAMB CREEK. CONSTRUCT GREENWAY.	8 Bike & Ped	Federal Lands Access Program	14	Land-of-Sky RPO	BF-0002	Exempt	FLAP							2023	\$1,000,000	\$1,000,000	FLAP PROJECT NC 61. PE AWARDED \$1.0M.
HENDERSON	ECUSTA RAIL-TRAIL	NCDOT	KANUGA ROAD TO US 64/BATTLE CREEK. CONSTRUCT MULTI-USE PATH.	5.79 Bike & Ped	Locally Selected	14	French Broad River MPO	BL-0007	Division 14	BGDA, CRPDA, DP, L, TADA					2023	\$15,025,000	2022	\$683,000	\$15,708,000	"DP" REPRESENTS NSFLTP GRANT FUNDS.
HENDERSON	CLEAR CREEK GREENWAY/ HENDERSONVILLE	HENDERSONVILLE	CONSTRUCT MULTI-USE PATH FROM BERKELEY MILLS PARK TO LAKEWOOD ROAD.	1.39 Bike & Ped	Locally Selected	14	French Broad River MPO	BL-0008	Division 14	BGANY, BGDA, L					2024	\$3,314,000	2022	\$1,403,000	\$4,717,000	\$78K IN BGANY USED AS PART OF FUND SWAP
HENDERSON	ECUSTA TRAIL	HENDERSON COUNTY	US 64 TO TRANSYLVANIA COUNTY LINE. CONSTRUCT GREENWAY.	Bike & Ped	Locally Selected	14	French Broad River MPO	BL-0078	Division 14	BGDA, L					2027	\$11,283,000	2024	\$1,800,000	\$13,083,000	
HAYWOOD	HAZELWOOD AVENUE (PLOTT CREEK ROAD)	NCDOT	HAZELWOOD AVENUE (PLOTT CREEK ROAD), RICHLAND CREEK BRIDGE TO WILL HYATT ROAD. CONSTRUCT PEDESTRIAN IMPROVEMENTS.	0.56 Bike & Ped	Locally Selected	14	French Broad River MPO	EB-5859	Division 14											UNDER CONSTRUCTION
HAYWOOD	US 19 (SOCO ROAD)	NCDOT	US 276 TO FIE TOP ROAD. CONSTRUCT BICYCLE AND PEDESTRIAN IMPROVEMENTS.	Bike & Ped	Locally Selected	14	French Broad River MPO	EB-5926	Division 14	BGANY, L					2022	\$1,900,000				UNDER CONSTRUCTION. \$1.44M IN BGANY USED AS PART OF FUND SWAP; \$80K ADDED AS ADMINISTRATIVE MODIFICATION.
HAYWOOD	TOWN OF CANTON	CANTON	CHAMPION DRIVE, NORTH CANTON ROAD TO THICKETY ROAD. CONSTRUCT MULTI-USE PATH.	0.68 Bike & Ped	Locally Selected	14	French Broad River MPO	EB-5945	Division 14	BGDA, L	2023	\$384,000							\$384,000	RIGHT-OF-WAY IN PROGRESS.
HENDERSON	TOWN OF MILLS RIVER	MILLS RIVER	NC 280, FRENCH BROAD RIVER TO HAYWOOD ROAD (NC 191). CONSTRUCT MULTI-USE PATH.	3.09 Bike & Ped	Locally Selected	14	French Broad River MPO	EB-5946	Division 14	L, TADA							2026	\$375,000	\$375,000	
HENDERSON, TRANSYLVANIA	ECUSTA TRAIL	NCDOT	BREVARD BIKE PATH IN BREVARD TO KANUGA ROAD IN HENDERSONVILLE. CONSTRUCT MULTIUSE PATH.	19.57 Bike & Ped	Locally Selected	14	French Broad River MPO, Land-of- Sky RPO	EB-6037B	Division 14	L, TAANY	2021	\$8,000,000							\$8,000,000	PROJECT CURRENTLY FUNDED FOR RIGHT-OF- WAY ONLY. RIGHT-OF-WAY COMPLETE.
BUNCOMBE, HENDERSON, HAYWOOD, MADISON	VARIOUS	NCDOT	FRENCH BROAD RIVER MPO TRANSPORTATION ALTERNATIVES (TA) PROGRAM.	Bike & Ped	Locally Selected	13, 14	French Broad River MPO	U-5535	Division 13, 14	L, TADA					2020	\$1,054,000			\$1,054,000	
JACKSON	MONTEITH GREENWAY		CONSTRUCT PEDESTRIAN BRIDGE OVER GREAT SMOKY MOUNTAIN RAILROAD.	Bike & Ped	NCDOT Selected (Other Selection Process)	14	Southwestern RPO	BN-0003	Exempt	CRP550, L					2025	\$500,000	2024	\$200,000	\$700,000	
TRANSYLVANIA	ESTATOE TRAIL		CASHIERS VALLEY ROAD TO US HIGHWAY 64 IN BREVARD. CONSTRUCT MULTI-USE PATH.	. 0.69 Bike & Ped	NCDOT Selected (Other Selection Process)	14	Land-of-Sky RPO	BN-0011	Exempt	CRP550, L(M)					2025	\$660,000			\$660,000	
CHEROKEE, CLAY, GRAHAM, HAYWOOD, HENDERSON, JACKSON, MACON, POLK, SWAIN, TRANSYLVANIA	VARIOUS	NCDOT	DIVISION 14 PROGRAM TO UPGRADE INTERSECTIONS TO COMPLY WITH THE AMERICANS WITH DISABILITIES ACT (ADA) USING TRANSPORTATION ALTERNATIVES (TA) FUNDS.	Bike & Ped	Other	14	Southwestern RPO, French Broad River MPO, Foothills RPO, Land-of- Sky RPO	BO-2414	Division 14	TA, TALTS	2024	\$250,000	2024	\$250,000	2024	\$5,000,000	2024	\$500,000	\$6,000,000	
CHEROKEE, CLAY, GRAHAM, HAYWOOD, HENDERSON, JACKSON, MACON, POLK, SWAIN, TRANSYLVANIA	VARIOUS	NCDOT	DIVISION 14 PROGRAM TO UPGRADE INTERSECTIONS TO COMPLY WITH THE AMERICANS WITH DISABILITIES ACT (ADA) USING TRANSPORTATION ALTERNATIVES (TA) FUNDS.	Bike & Ped	Other	14	Southwestern RPO, French Broad River MPO, Foothills RPO, Land-of- Sky RPO	R-5794	Division 14	S, TA					2020	\$3,600,000			\$3,600,000	UNDER CONSTRUCTION. "S" FUNDS ARE STATE HIGHWAY FUNDS
MACON	SR 1729 (DEPOT STREET)	NCDOT	US 441 BUSINESS (EAST MAIN STREET) TO SR 1667 (WAYAH STREET). CONSTRUCT MISSING SECTIONS OF SIDEWALK ALONG WEST SIDE AND CONSTRUCT NEW SIDEWALK ALONG EAST SIDE.	0.63 Bike & Ped	STI (Prioritization)	14	Southwestern RPO	EB-5756	Division 14	L, TAANY					2023	\$294,000	2022	\$18,000	\$312,000	UNDER CONSTRUCTION.
TRANSYLVANIA	BREVARD	NCDOT	CONSTRUCT BICYCLE AND PEDESTRIAN BRIDGE FROM CITY OF BREVARD EXISTING SHARED USE PATH ACROSS DAVIDSON RIVER.	0.04 Bike & Ped	STI (Prioritization)	14	Land-of-Sky RPO	EB-5858	Division 14	L, TA5200	2022	\$20,000	2022	\$140,000	2022	\$1,200,000	2022	\$820,000	\$2,180,000	UNDER CONSTRUCTION.
HENDERSON	BLYTHE STREET	NCDOT	BLYTHE STREET, US 64 (BREVARD ROAD) TO NC 191 (HAYWOOD ROAD). CONSTRUCT SIDEWALKS.	0.78 Bike & Ped	STI (Prioritization)	14	French Broad River MPO	EB-5860	Division 14	L, TAANY	2025	\$45,000	2025	\$35,000	2026	\$1,153,000	2024	\$267,000	\$1,500,000	
JACKSON	SR 1432 (SKYLAND DRIVE)	NCDOT	SR 1429 (CHIPPER CURVE ROAD) TO US 23 BUSINESS. CONSTRUCT SIDEWALK.	0.72 Bike & Ped	STI (Prioritization)	14	Southwestern RPO	EB-5923	Division 14	L, TALT5					2023	\$960,000			\$960,000	UNDER CONSTRUCTION.
HENDERSON	GROVE STREET	NCDOT	BARNWELL STREET TO US 176 (SPARTANBURG HIGHWAY). CONSTRUCT SIDEWALK.	0.72 Bike & Ped	STI (Prioritization)	14	French Broad River MPO	EB-5963	Division 14	L, TAANY	2025	\$800,000	2025	\$95,000	2026	\$900,000	2024	\$157,000	\$1,952,000	
MACON	EAST MAIN ST/US 441 BUS	NCDOT	NC 28 (HIGHLANDS ROAD). CONSTRUCT SIDEWALK LOOP.	0.83 Bike & Ped	STI (Prioritization)	14	Southwestern RPO	EB-5964	Division 14	L, TA5T50	2025	\$20,000			2025	\$650,000	2024	\$20,000	\$690,000	
GRAHAM, SWAIN, CHEROKEE	US 19, US 74, US 129, NC 28, NC 143	NCDOT	CORRIDOR "K", ANDREWS TO NC 28 EAST OF ALMOND. UPGRADE ROADWAY TO INCLUDE EXISTING FACILITIES AND NEW LOCATION.	27.1 Highway	Appalachian Development Highway System	14	Southwestern RPO	A-0009												
GRAHAM, CHEROKEE	US 19, US 74, US 129	NCDOT	US 19 BUSINESS IN ANDREWS TO US 129 SOUTH OF SR 1275 (FIVE POINT ROAD) IN ROBBINSVILLE, UPGRADE ROADWAY.	7.71 Highway	Appalachian Development Highway System	14	Southwestern RPO	A-0009A	Not Funded	NHP	NOT FUNDED	\$14,300,000	NOT FUNDED	\$925,000	NOT FUNDED	\$366,000,000	NOT FUNDED		\$381,225,000	
GRAHAM	US 129, NC 143	NCDOT	SOUTH OF SR 1275 (FIVE POINT ROAD) TO NC 143; US 129 TO SR 1223 (BEECH CREEK ROAD), UPGRADE ROADWAY.	4.14 Highway	Appalachian Development Highway System	14	Southwestern RPO	A-0009CA	Exempt	ADHS	2021	\$1,900,000	2021	\$2,030,000	2022	\$54,624,000			\$58,554,000	UNDER CONSTRUCTION.
GRAHAM	NC 143	NCDOT	SR 1223 (BEECH CREEK ROAD) TO NORTH OF APPALACHIAN TRAIL, UPGRADE ROADWAY.	3.91 Highway	Appalachian Development Highway System	14	Southwestern RPO	A-0009CB	Exempt	ADHS	2021	\$3,300,000	2021	\$1,300,000	2022	\$133,871,000			\$138,471,000	UNDER CONSTRUCTION.
GRAHAM	NC 143, NC 28	NCDOT	NC 143 FROM NORTH OF APPALACHIAN TRAIL TO NC 28; NC 28 FROM NC 143 TO WEST OF SR 1228 (STECOAH ROAD). UPGRADE ROADWAY.	2.4 Highway	Appalachian Development Highway System	14	Southwestern RPO	A-0009CC	Exempt	ADHS	2021	\$2,300,000	2021	\$550,000	2023	\$77,500,000			\$80,350,000	UNDER CONSTRUCTION.
GRAHAM	NC 28	NCDOT	WEST OF SR 1228 (STECOAH ROAD) TO EAST OF SR 1235 (GUNTERS GAP ROAD). UPGRADE ROADWAY.	1.42 Highway	Appalachian Development Highway System	14	Southwestern RPO	A-0009CD	Not Funded	ADHS	NOT FUNDED		NOT FUNDED		NOT FUNDED	\$35,100,000	NOT FUNDED		\$35,100,000	

			BASIC PROJECT INFORMATION											FISC	AL YEAR PROJECT PHA	ASE SCHEDULED TO S	START				
COUNTY(S)	ROUTE/CITY	RESPONSIBLE AGENCY	DESCRIPTION	LENGTH (MILES)	MODE	FUNDING PROGRAM	DIVISION(S)	MPOs/RPOs	PROJECT ID	STI CATEGORY FUNDED	FUNDING SOURCE (SEE FUNDING SOURCES TAB FOR MORE INFO)	RIGHT-OF-WAY PROJECTED SCHEDULE	TOTAL REMAINING FUNDS NEEDED FOR RIGHT-OF-WAY	UTILITIES PROJECTED SCHEDULE	TOTAL REMAINING FUNDS NEEDED FOR UTILITIES	CONSTRUCTION PROJECTED SCHEDULE	TOTAL REMAINING FUNDS NEEDED FOR CONSTRUCTION	PROJECTED SCHEDULE FOR OTHER ACTIVITIES	TOTAL REMAINING FUNDS FOR OTHER ACTIVITIES	TOTAL REMAINING FUNDS NEEDED	COMMENT
SWAIN	NC 28	NCDOT	SR 1121 (WATTIA ROAD) AT ALMONDS TO EXISTING US 19/NC 28	1.517	Highway	Appalachian Development Highway System	14	Southwestern RPO	A-0009DA												COMPLETE
SWAIN, GRAHAM	NC 28	NCDOT	EAST OF CALFPEN GAP IN GRAHAM COUNTY TO SR 1121 (WATTIA ROAD) AT ALMONDS IN SWAIN COUNTY	2.381	Highway	Appalachian Development Highway System	14	Southwestern RPO	A-0009DB												COMPLETE
GRAHAM	NC 28	NCDOT	WEST OF SR 1231 (TOBACCO BRANCH ROAD) TO CALFPEN GAP	2.337	Highway	Appalachian Development Highway System	14	Southwestern RPO	A-0009DC												COMPLETE
GRAHAM	NC 28	NCDOT	NC 28 AT STECOAH TO WEST OF SR 1231 (TOBACCO BRANCH ROAD)	2.859	Highway	Appalachian Development Highway System	14	Southwestern RPO	A-0009DD												COMPLETE
CLAY	US 64/NC 69	NCDOT	NC 69, GEORGIA STATE LINE TO US 64. WIDEN TO FOUR LANES DIVIDED. US 64, NC 69 TO EAST OF NC 175. WIDEN TO MULTI-LANES.	7.3	Highway	Appalachian Development Highway System	14	Southwestern RPO	A-0011												APD FUNDS ARE 100% FEDERAL
CLAY	NC 69	NCDOT	GEORGIA STATE LINE TO US 64 (HAYESVILLE BYPASS). UPGRADE EXISTING TWO-LANES	3.51	Highway	Appalachian Development Highway System	14	Southwestern RPO	A-0011A												COMPLETE
CLAY	US 64	NCDOT	NC 69 IN HAYESVILLE TO EAST OF THE HIWASSEE RIVER	0.946	Highway	Appalachian Development Highway System	14	Southwestern RPO	A-0011BA												COMPLETE
CLAY	US 64	NCDOT	EAST OF THE HIWASSEE RIVER TO EAST OF NC 175	3.8	Highway	Appalachian Development Highway System	14	Southwestern RPO	A-0011BB												COMPLETE
CLAY	NC 69	NCDOT	GEORGIA STATE LINE TO US 64 (HAYESVILLE BYPASS). WIDEN TO FOUR-LANES	3.51	Highway	Appalachian Development Highway System	14	Southwestern RPO	A-0011C	Exempt	ADHS					2020	\$52,600,000			\$52,600,000	UNDER CONSTRUCTION
CLAY	US 64	NCDOT	EAST OF THE HIWASSEE RIVER TO EAST OF NC 175. WIDEN TO FOUR-LANES.		Highway	Appalachian Development Highway System	14	Southwestern RPO	A-0011D	Not Funded	ADHS	NOT FUNDED	\$20,845,000	NOT FUNDED	\$378,000	NOT FUNDED	\$52,800,000	NOT FUNDED		\$74,023,000	
TRANSYLVANIA	MOUNTAIN INDUSTRIAL DRIVE EXTENSION	NCDOT	CONSTRUCT ROAD EXTENSION IN JENNINGS INDUSTRIAL PARK.	0.41	Highway	Appalachian Development Highway System	14	Land-of-Sky RPO	HA-0002	Exempt	ADHSL	2022	\$10,000			2024	\$686,000	2021	\$200,000	\$896,000	RIGHT-OF-WAY IN PROGRESS. ARC PROJECT NO. 20191, AWARD AMOUNT = \$895,610
HENDERSON	SR 1970 (COMMERCIAL BLVD)	NCDOT	CONSTRUCT ROADWAY EXTENSION TO INDUSTRIAL PARK.	0.38	Highway	Appalachian Development Highway System	14	French Broad River MPO	HA-0003	Exempt	ADHSL	2021	\$70,000			2021	\$1,830,000			\$1,900,000	UNDER CONSTRUCTION. ARC PROJECT NO. 20227, AWARD AMOUNT = \$1,900,000
MACON	US 441	NCDOT	SR 1515 (HYATT ROAD) INTERSECTION. CONSTRUCT INTERSECTION IMPROVEMENTS AND RIGHT-IN/RIGHT- OUT AT INGLES DEVELOPMENT SITE.	0.5	Highway	Appalachian Development Highway System	14	Southwestern RPO	HA-0004	Exempt	ADHSL					2022	\$1,900,000			\$1,900,000	ARC PROJECT NO. 20226, AWARD AMOUNT = \$1,500,000. UNDER CONSTRUCTION.
HENDERSON	SR 1690 (BROADPOINTE DRIVE)	NCDOT	IMPROVE EXISTING SR 1690 (BROADPOINTE DRIVE) TO 24 FEET PAVED ROADWAY AND REPLACE BRIDGE 440107.	0.78	Highway	Appalachian Development Highway System	14	French Broad River MPO	R-5771	Exempt										 <u> </u>	ARC PROJECT NO. 18340 - UNDER CONSTRUCTION
HAYWOOD	US 23/US 74	NCDOT	REPLACE BRIDGE 430155, AND BRIDGE 430158 OVER RICHLAND CREEK.	0.25	Highway	Bridges	14	French Broad River MPO	B-3186	Statewide Mobility	BG5T50	2021	\$800,000			2024	\$22,200,000			\$23,000,000	RIGHT-OF-WAY IN PROGRESS. TO BE LET WITH B-5898.
	SR 1326 SR 1532 (ISLAND COVE ROAD)	NCDOT NCDOT	REPLACE BRIDGE 159 OVER HANGING DOG CREEK. REPLACE BRIDGE 870196 OVER CRAB CREEK.	0.25 0.25	Highway Highway	Bridges Bridges	14 14	Southwestern RPO Land-of-Sky RPO	B-4069 B-5403	Division 14 Division 14	BGOFF	2024	\$295,000			2027	\$1,800,000			\$2,095,000	COMPLETE
HAYWOOD	I-40	NCDOT	REPLACE BRIDGE 430236 OVER SR 1513.	0.25	Highway	Bridges	14	French Broad River MPO	B-5541	Highway Fund											PROGRAMMED FOR PRELIMINARY
HAYWOOD	US 23/ US 74	NCDOT	REPLACE BRIDGE 430168 OVER US 19 AND US 23.	0.25			14	French Broad River MPO	B-5898	Statewide	BG5T50	2021	\$150,000			2024	\$13,700,000			\$13,850,000	ENGINEERING ONLY UNDER CONSTRUCTION. TO BE LET WITH B-
	1		REPLACE BRIDGE 430166 OVER US 19 AND US 25. REPLACE BRIDGE 430246 OVER WEST FORK PIGEON	-	Highway	Bridges	14	FIERICII BIOGU KIVEL IVIPO		Mobility											3186.
HAYWOOD	SR 1216 (STEEL BRIDGE ROAD)	NCDOT	CREEK.	0.25	Highway	Bridges	14	French Broad River MPO	B-5920	Division 14	BGOFF	2025	\$30,000			2026	\$1,800,000			\$1,830,000	
	SR 1120 (CEDAR CREEK ROAD) SR 1548 (OLD HIGHWAY 64)	NCDOT NCDOT	REPLACE BRIDGE 490008 CEDAR CREEK. REPLACE BRIDGE 020223 OVER HIWASSEE RIVER.	0.25	Highway Highway	Bridges Bridges	14 14	Southwestern RPO Southwestern RPO	B-5921 B-5925	Division 14 Division 14	BGOFF BFP	2024 2024	\$410,000 \$260,000			2025 2025	\$400,000 \$2,600,000			\$810,000 \$2,860,000	
MACON	SR 1114 (SHOPE ROAD)	NCDOT	REPLACE BRIDGE 550244 OVER NORTH FORK COWEETA	0.25	Highway	Bridges	14	Southwestern RPO	B-6025	Division 14	BGOFF					2024	\$1,700,000			\$1,700,000	UNDER CONSTRUCTION.
	SR 1500 (WATAUGA ROAD) SR 1528 (LITTLE ELLIJAY ROAD)	NCDOT	REPLACE BRIDGE 550214 OVER WATAUGA CREEK. REPLACE BRIDGE 550150 OVER ELLIJAY CREEK.		Highway	Bridges	14	Southwestern RPO	B-6026	Division 14	BGOFF	2024	\$50,000			2028	\$500,000			\$550,000	UNDER CONSTRUCTION.
	SR 1001 (ELLIJAY ROAD)	NCDOT NCDOT	REPLACE BRIDGE 550150 OVER ELLIJAY CREEK. REPLACE BRIDGE 550009 OVER NORTH PRONG ELLIJAY	0.25	Highway	Bridges Bridges	14	Southwestern RPO Southwestern RPO	B-6028 B-6029	Division 14 Division 14	BGOFF BGOFF					2022	\$2,600,000 \$700,000			, , ,	UNDER CONSTRUCTION.
			CREEK.	-																	
MACON	SR 1351 (MATLOCK CREEK ROAD)	NCDOT	REPLACE BRIDGE 550220 OVER MATLOCK CREEK.	0.25	Highway	Bridges	14	Southwestern RPO	B-6030	Division 14	BGOFF					2029	\$625,000			\$625,000	RIGHT-OF-WAY IN PROGRESS
JACKSON	SR 1300 (PUMPKINTOWN ROAD)	NCDOT	REPLACE BRIDGE 490069 OVER SAVANNAH CREEK.	0.25	Highway	Bridges	14	Southwestern RPO	B-6031	Division 14	BGOFF	2024	\$80,000			2025	\$800,000			\$880,000	
JACKSON	SR 1397 (THOMAS VALLEY ROAD)	NCDOT	REPLACE BRIDGE 490144 OVER NATIONS CREEK.	0.25	Highway	Bridges	14	Southwestern RPO	B-6032	Division 14	BGOFF	2021	\$50,000			2022	\$983,000			\$1,033,000	UNDER CONSTRUCTION. 802019BGOFFR0
JACKSON	SR 1445 (LEE BUMGARNER ROAD)	NCDOT	REPLACE BRIDGE 490129 OVER SCOTT CREEK.	0.25	Highway	Bridges	14	Southwestern RPO	B-6033	Division 14	BGOFF					2029	\$1,200,000			\$1,200,000	RIGHT-OF-WAY IN PROGRESS
JACKSON	SR 1300 (PUMPKINTOWN ROAD)	NCDOT	REPLACE BRIDGE 490065 OVER SAVANNAH CREEK.	0.25	Highway	Bridges	14	Southwestern RPO	B-6034	Division 14	BGOFF	2024	\$70,000			2027	\$2,700,000			\$2,770,000	
	SR 1738 (HOOPER CEMETERY																				UNIDED CONCEDUCATION
JACKSON JACKSON	ROAD) SR 1737 (CANEY FORK ROAD)	NCDOT	REPLACE BRIDGE 490203 OVER CANEY FORK.		Highway	Bridges	14 14	Southwestern RPO	B-6035 B-6036	Division 14 Division 14	BGOFF BGOFF	2021	\$70,000 \$410,000			2022	\$1,495,000 \$1,500,000		-	\$1,565,000 \$1,910,000	UNDER CONSTRUCTION.
HAYWOOD	I-40	NCDOT	REPLACE BRIDGE 490081 OVER JOHNS CREEK. REPLACE BRIDGES (430057, 430159, 430171, 430124,	0.25	Highway	Bridges Bridges	14	Southwestern RPO Land-of-Sky RPO	B-6036 B-6054	Statewide	BUUFF	2025	\$410,000			2027	φ1,300,000			\$1,310,000	
	UT TU		AND 430142) ON I-40 IN HAYWOOD COUNTY. REPLACE BRIDGE 430057 OVER US FOREST SERVICE		Highway				+	Mobility Statewide									1	<u> </u>	
HAYWOOD	I-40	NCDOT	ROAD/COLD SPRINGS CREEK AT HARMON'S DEN.	0.25	Highway	Bridges	14	Land-of-Sky RPO	B-6054A	Mobility	T					2022	\$22,448,000	2020	\$500,000	\$22,948,000	UNDER CONSTRUCTION.
HAYWOOD	I-40	NCDOT	REPLACE BRIDGE 430159 OVER SR 1338 (WHITE OAK ROAD).	0.25	Highway	Bridges	14	Land-of-Sky RPO	B-6054B	Statewide Mobility	T			2022	\$5,000	2023	\$25,000,000	2020	\$500,000	\$25,505,000	UNDER CONSTRUCTION.
HAYWOOD	I-40	NCDOT	REPLACE BRIDGE 430171 OVER SR 1338 (WHITE OAK	0.25	Highway	Bridges	14	Land-of-Sky RPO	B-6054C	Statewide	T	2022	\$47,000	2022	\$5,000	2022	\$79,725,000	2020	\$2,500,000	\$82,277,000	UNDER CONSTRUCTION.
HAYWOOD	1-40	NCDOT	ROAD) AND JONATHAN CREEK. REPLACE BRIDGE 430124 OVER SR 1338 (WHITE OAK						B-6054D	Mobility Statewide	т	2024		2024	\$5,000		\$20,800,000	2021	\$500,000	\$21,310,000	
HATWOOD	1 TU	NCDUI	ROAD) AND FINES CREEK.		Highway	Bridges	14	Land-of-Sky RPO		Mobility Statewide			\$5,000			2024					
	1										T			2022		2024		2021			
HAYWOOD	I-40	NCDOT	REPLACE BRIDGE 430142 OVER PIGEON RIVER. REPLACE BRIDGES 430248 AND 430249 OVER SR 1613	0.25	Highway	Bridges	14	Land-of-Sky RPO	B-6054E	Mobility Statewide	'	2023	\$50,000	2023	\$5,000	2024	\$34,400,000	2021	\$2,000,000	\$36,455,000	RIGHT-OF-WAY IN PROGRESS.

			BASIC PROJECT INFORMATION											FIS	CAL YEAR PROJECT PHA	ASE SCHEDULED TO	START				
COUNTY(S)	ROUTE/CITY	RESPONSIBLE AGENCY	DESCRIPTION	LENGTH (MILES)	MODE	FUNDING PROGRAM	DIVISION(S)	MPOs/RPOs	PROJECT ID	STI CATEGORY FUNDED	FUNDING SOURCE (SEE FUNDING SOURCES TAB FOR MORE INFO)	RIGHT-OF-WAY PROJECTED SCHEDULE	TOTAL REMAINING FUNDS NEEDED FOR RIGHT-OF-WAY	UTILITIES PROJECTED SCHEDULE	TOTAL REMAINING FUNDS NEEDED FOR UTILITIES	CONSTRUCTION PROJECTED SCHEDULE	TOTAL REMAINING FUNDS NEEDED FOR CONSTRUCTION	PROJECTED SCHEDULE FOR OTHER ACTIVITIES	TOTAL REMAINING FUNDS FOR OTHER ACTIVITIES	TOTAL REMAINING FUNDS NEEDED	COMMENT
HAYWOOD	I-40	NCDOT	REPLACE BRIDGE 430239 OVER SR 1550 (INCINERATOR	0.25	Highway	Bridges	14	French Broad River MPO	HB-0003	Statewide Mobility	BFP	2023	\$1,000,000			2024	\$17,100,000			\$18,100,000)
HAYWOOD	I-40	NCDOT	REPLACE BRIDGE 430243 OVER NC 215 (CHAMPION	0.25	Highway	Bridges	14	French Broad River MPO	HB-0004	Statewide Mobility	BFP	2023	\$1,000,000			2023	\$7,300,000			\$8,300,000)
HAYWOOD	1-40	NCDOT	REPLACE BRIDGES 430205 AND 430208 OVER SR 1364	0.25	Highway	Bridges	14	Land-of-Sky RPO	HB-0005	Statewide	BFP	2025	\$2,000,000			2030	\$9,400,000)		\$11,400,000	
HAYWOOD	US 74	NCDOT	(COLEMAN MOUNTAIN ROAD). REPLACE BRIDGE 430126 OVER I-40.	0.25	Highway	Bridges	14	French Broad River MPO	HB-0006	Mobility Statewide	BFP	2025	\$1,000,000			2033	\$9,000,000)		\$10,000,000	
HAYWOOD	US 19/23/74	NCDOT	REPLACE BRIDGE 430133 OVER	0.25	Highway	Bridges	14	French Broad River MPO	HB-0015	Mobility Highway Fund			,,,,,,,,,,				, , , , , , ,			.,.,,	PROGRAMMED FOR PRELIMINARY
10000	SR 1876 (SONOMA ROAD)/ MAX	110501	JONES COVE ROAD (SR 1527). REPLACE BRIDGE 430169 OVER WEST FORK PIGEON	0.23		Singes		Trendit Broad tilver till o	115 0015	Tingitima y Tuniu											ENGINEERING ONLY
HAYWOOD	THOMPSON ROAD	NCDOT	RIVER. REPLACE BRIDGE 430170 OVER EAST FORK PIGEON RIVER	0.25	Highway	Bridges	14	French Broad River MPO	HB-0023	Division 14	BGOFF	2024	\$320,000	2024	\$300,000	2025	\$3,200,000)		\$3,820,000	RIGHT-OF-WAY IN PROGRESS.
	SR 1004 (POORS FORD ROAD)	NCDOT	REPLACE BRIDGE 740087 OVER BROAD RIVER.	0.25	Highway	Bridges	14	Foothills RPO	HB-0025	Division 14	BGOFF	2025	\$260,000	2025	\$260,000	2028	\$5,200,000)		\$5,720,000	
TRANSYLVANIA	SR 1533 (EVERETT ROAD)	NCDOT	REPLACE BRIDGE 870030 OVER FRENCH BROAD RIVER.	0.25	Highway	Bridges	14	Land-of-Sky RPO	HB-0026	Division 14	BGOFF	2025	\$200,000	2025	\$200,000	2028	\$4,000,000)		\$4,400,000)
HAYWOOD	SR 1355 (PANTHER CREEK ROAD)	NCDOT	REPLACE BRIDGE 430206 OVER FINES CREEK.	0.25	Highway	Bridges	14	Land-of-Sky RPO	HB-0027	Division 14	BGOFF	2025	\$50,000	2025	\$50,000	2028	\$1,000,000)		\$1,100,000	
	SR 1679 (PEEKS CREEK ROAD) SR 1679 (GOLD MINE ROAD)	NCDOT NCDOT	REPLACE BRIDGE 550055 OVER CULLASAJA RIVER. REPLACE BRIDGE 550056 OVER CULLASAJA RIVER.	0.25 0.25	Highway Highway	Bridges Bridges	14 14	Southwestern RPO Southwestern RPO	HB-0030 HB-0037	Division 14 Division 14	BGOFF BGOFF	2025 2026	\$100,000 \$50,000	2025 2026	\$100,000 \$50,000	2026 2027	\$2,000,000 \$1,000,000)		\$2,200,000 \$1,100,000	
CLAY	SR 1140 (MYERS CHAPEL ROAD)	NCDOT	REPLACE BRIDGE 022063 OVER BLAIR CREEK AND BRIDGE 022088 OVER HYATT MILL CREEK.	0.5	Highway	Bridges	14	Southwestern RPO	HF-0005	Exempt	FLAP, S(M), T	2024	\$310,000	2024	\$286,000	2025	\$3,900,000	2021	\$525,000	\$5,021,000	FLAP PROJECT ID: NC 53; AWARD AMOUNT = \$1,200,000. STATE FUNDS ARE HIGHWAY FUNDS. DIVISION 14 IS RESPONSIBLE FOR ANY RIGHT-OF-WAY AND UTILITY RELOCATION COSTS.
TRANSYLVANIA	(FISH HATCHERY ROAD) SR 1408	NCDOT	1.5 MILES WEST OF US 276 TO END OF PAVEMENT. INSTALL GUARDRAIL AT VARIOUS LOCATIONS.	1.65	Highway	Federal Lands Access Program	14	Land-of-Sky RPO	HF-0002	Exempt	FLAP, S(M)					2023	\$230,000	2022	\$10,000	\$240,000	UNDER CONSTRUCTION. FLAP PROJECT ID: NC 44. AWARD AMOUNT = \$240,000. STATE MATCH ARE HIGHWAY FUNDS.
TRANSYLVANIA	US 276	NCDOT	US 64 TO AVERY CREEK TRAILHEAD. INSTALL GUARDRAIL AND CONSTRUCT SIDEWALK FROM SLIDING ROCK TO PROPOSED OFF-SITE PARKING. DRY FALLS RECREATION AREA. IMPROVE PARKING AREA,	0.5	Highway	Federal Lands Access Program	14	Land-of-Sky RPO	HF-0004	Exempt	FLAP, S(M)					2026	\$495,000	2022	\$30,000	\$525,000	FLAP PROJECT ID: NC 40; AWARD AMOUNT = \$420,000. STATE MATCH ARE HIGHWAY FUNDS.
MACON	US 64	NCDOT	CONSTRUCT PEDESTRIAN BRIDGE, AND CONSTRUCT OBSERVATION PLATFORM. NC 28 TO END OF MAINTENANCE. RESURFACE AND	0.2	Highway	Federal Lands Access Program Federal Lands Access	14	Southwestern RPO	HF-0006	Exempt	FLAP					2026	\$500,000		\$500,000		FLAP PROJECT NC 64. AWARDED \$1.0M.
GRAHAM, SWAIN	SR 1286/ SR 1383 (TSALI ROAD)	NCDOT	REPAIR CORRIDOR.	1.85	Highway	Program	14	Southwestern RPO	HF-0007	Exempt	FLAP					2025	\$1,050,000	2023	\$150,000	\$1,200,000	FLAP PROJECT NC 65. AWARDED \$1.2M.
TRANSYLVANIA	US 276	NCDOT	US 64 TO AVERY CREEK TRAIL HEAD. WIDEN TO 3-LANES WITH BICYCLE LANES. NC FLAP DOT 276(1).	2.2	Highway	Federal Lands Access Program	14	Land-of-Sky RPO	R-5865	Exempt	FLAP, S(M)							2023	\$3,150,000	\$3,150,000	STATE MATCHING FUNDS FROM DIVISION 14 MAINTENANCE FUNDING; FLAP PROJECT NC 35.
HAYWOOD	I-40	NCDOT	MILE MARKER 27 TO MILE MARKER 34. PAVEMENT REHABILITATION.	7	Highway	Interstate Maintenance	14	French Broad River MPO, Land-of- Sky RPO	I-5834												6-13-2022: \$2.566M IN NHPIM FUNDS SWITCHED WITH \$2.566M IN BGDA AS PART OF FUND SWAP.
HAYWOOD	1-40	NCDOT	MILE MARKER 27 TO MILE MARKER 30. PAVEMENT REHABILITATION.	3	Highway	Interstate Maintenance	14	French Broad River MPO, Land-of- Sky RPO	I-5834A	Statewide Mobility	BGDA, NHPIM					2021	\$7,299,000)		\$7,299,000	UNDER CONSTRUCTION.
HAYWOOD	I-40	NCDOT	MILE MARKER 30 TO MILE MARKER 34. PAVEMENT REHABILITATION.	4	Highway	Interstate Maintenance	14	French Broad River MPO	I-5834B	Statewide Mobility	NHPIM, PROTCT					2022	\$13,958,000)		\$13,958,000	UNDER CONSTRUCTION.
HAYWOOD	I-40	NCDOT	MILE MARKER 15 TO MILE MARKER 20.5. PAVEMENT REHABILITATION.	5.5	Highway	Interstate Maintenance	14	Land-of-Sky RPO	I-5924	Statewide Mobility	NHPIM					2028	\$10,899,000)		\$10,899,000	
HENDERSON	I-26	NCDOT	MILE MARKER 50 TO POLK COUNTY LINE. PAVEMENT REHABILITATION.	7.96	Highway	Interstate Maintenance	14	French Broad River MPO	I-5925	Statewide Mobility	NHPIM					2027	\$15,200,000)		\$15,200,000	
POLK	I-26	NCDOT	HENDERSON COUNTY LINE TO MILE MARKER 65. PAVEMENT REHABILITATION.	7.05	Highway	Interstate Maintenance	14	Foothills RPO	I-5926	Statewide Mobility	NHPIM					2027	\$13,998,000)		\$13,998,000	
POLK	I-26	NCDOT	MILE MARKER 65 TO SOUTH CAROLINA STATE LINE.	6.06	Highway	Interstate Maintenance	14	Foothills RPO	I-5927	Statewide	BGLT5					2023	\$19,600,000)		\$19,600,000	UNDER CONSTRUCTION.
HAYWOOD	1-40	NCDOT	PAVEMENT REHABILITATION. MILE MARKER 34 TO BUNCOMBE COUNTY LINE.	2.74	Highway	Interstate Maintenance	14	French Broad River MPO	I-5928	Mobility Statewide	NHPIM					2030	\$8,750,000)		\$8,750,000	
BUNCOMBE, HENDERSON, HAYWOOD, MADISON	VARIOUS	NCDOT	PAVEMENT REHABILITATION. UNALLOCATED CARBON REDUCTION PROGRAM FUNDS IN THE FRENCH BROAD RIVER METROPOLITAN PLANNING ORGANIZATION.	ч	Highway	Locally Selected	13, 14	French Broad River MPO	HL-0090	Mobility Exempt	CRPDA, L					2023	\$0)			
BUNCOMBE, HENDERSON, HAYWOOD	VARIOUS	NCDOT	STBG-DA IN THE FRENCH BROAD RIVER METROPOLITAN PLANNING ORGANIZATION.		Highway	Locally Selected	13, 14	French Broad River MPO	U-5100	Division 13, 14	BGDA, L					2020	\$49,183,000)		\$49,183,000	
BUNCOMBE, HENDERSON, HAYWOOD, MADISON	VARIOUS	NCDOT	FRENCH BROAD RIVER METROPOLITAN PLANNING ORGANIZATION PLANNING (PL) SUPPLEMENT.		Highway	Locally Selected	13, 14	French Broad River MPO	U-5616	Division 13, 14	BGDA, L							2020	\$4,525,000	\$4,525,000	
HAYWOOD	CANTON	NCDOT	NC 110 (PISGAH DRIVE) AT LOCUST STREET. IMPROVE INTERSECTION.	0.5	Highway	Locally Selected	14	French Broad River MPO	U-6055	Exempt											UNDER CONSTRUCTION. STBGDA FUNDS ARE EXEMPT BECAUSE THEY ARE BEING USED ON REGIONAL CATEGORY PROJECT - STATE IS PAYING MATCH BECAUSE PROJECT CAME IN RANK ORDER OFF P3.0 PRIORITIZATION LIST
HAYWOOD	WAYNESVILLE (DEPOT STREET)	WAYNESVILLE	REPLACE BRIDGE 430262 OVER RICHLAND CREEK.	0.25	Highway	Municipal Bridge	14	French Broad River MPO	B-5013	Division 14											PROGRAMMED FOR PLANNING AND ENVIRONMENTAL STUDY ONLY BY THE TOWN OF WAYNESVILLE - MUNICIPAL BRIDGE
TRANSYLVANIA	BREVARD	BREVARD	REPLACE BRIDGE 870102 ON RAILROAD AVENUE OVER KINGS CREEK.	0.25	Highway	Municipal Bridge	14	Land-of-Sky RPO	B-5550	Division 14	BFPOFF					2023	\$1,586,000)		\$1,586,000	UNDER CONSTRUCTION. PLANNING/DESIGN BY CITY OF BREVARD
HENDERSON	TRACY GROVE ROAD	NCDOT	REPLACE BRIDGE 440350 OVER DEVILS FORK CREEK.	0.25	Highway	Municipal Bridge	14	French Broad River MPO	B-5929	Division 14	BFPOFF					2025	\$2,100,000			\$2,100,000	RIGHT-OF-WAY IN PROGRESS. PLANNING/DESIGN BY CITY OF HENDERSONVILLE - MUNICIPAL BRIDGE
HAYWOOD, SWAIN	VARIOUS	NCDOT	PROJECTS TO IMPROVE CONGESTION AND AIR QUALITY IN THE LAND OF SKY RPO AND SOUTHWESTERN RPO.		Highway	Other	14	Land-of-Sky RPO, Southwestern RPO	C-5612	Exempt	CMAQ, L	2020	\$4,000			2020	\$19,000	2020	\$12,000	\$35,000	,

			BASIC PROJECT INFORMATION											FISC	CAL YEAR PROJECT PH	ASE SCHEDULED TO	START				
COUNTY(S)	ROUTE/CITY	RESPONSIBLE AGENCY	DESCRIPTION	LENGTH (MILES)	MODE	FUNDING PROGRAM	DIVISION(S)	MPOs/RPOs	PROJECT ID	STI CATEGORY FUNDED	FUNDING SOURCE (SEE FUNDING SOURCES TAB FOR MORE INFO)	RIGHT-OF-WAY PROJECTED SCHEDULE	TOTAL REMAINING FUNDS NEEDED FOR RIGHT-OF-WAY	UTILITIES PROJECTED SCHEDULE	TOTAL REMAINING FUNDS NEEDED FOR UTILITIES	CONSTRUCTION PROJECTED SCHEDULE	TOTAL REMAINING FUNDS NEEDED FOR CONSTRUCTION	PROJECTED SCHEDULE FOR OTHER ACTIVITIES	TOTAL REMAINING FUNDS FOR OTHER ACTIVITIES	TOTAL REMAINING FUNDS NEEDED	COMMENT
COLUMBUS, ROBESON, CLEVELAND, ANSON, GASTON, POLK, SCOTLAND, HENDERSON, RICHMOND, RUTHERFORD, MECKLENBURG, BRUNSWICK, BUNCOMBE, UNION	US 74	NCDOT	I-40 IN ASHEVILLE TO I-140 IN WILMINGTON. IMPLEMEN' BROADBAND, ITS, AND RESILIENCY IMPROVEMENTS.	T 279.24	Highway	Other		Lumber River RPO, Cape Fear RPO, Gaston-Cleveland-Lincoln MPO, Foothills RPO, French Broad River MPO, Rocky River RPO, Charlotte Regional TPO, Wilmington Urban Area MPO	HO-0002												DP REPRESENTS FEDERAL INFRA GRANT FUNDS.
CLEVELAND, POLK, GASTON, HENDERSON, RUTHERFORD, MECKLENBURG, BUNCOMBE	US 74	NCDOT	I-40 IN ASHEVILLE TO I-77 AT I-485 (SOUTH) IN CHARLOTTE. INSTALL BROADBAND.	123.09	Highway	Other	10, 12, 13, 14	Gaston-Cleveland-Lincoln MPO, Foothills RPO, French Broad River MPO, Charlotte Regional TPO	HO-0002A	Statewide Mobility	HSIP					2021	\$18,435,000			\$18,435,000	UNDER CONSTRUCTION. LETTING TO BE COMBINED WITH R-5777D, 1-5986C, HO-0002B, AND HO-0002C.
HAYWOOD	GREAT SMOKY MOUNTAINS NATIONAL PARK	NCDOT	REGIONAL OUTREACH AND EDUCATIONAL PROGRAM.		Highway	Other	14	Land-of-Sky RPO	HO-0003	Exempt	CMAQ, L							2022	\$250,000	\$250,000	
SWAIN	GREAT SMOKY MOUNTAINS NATIONAL PARK	NCDOT	SUSTAINABLE TRANSPORTATION PRACTICES TO REDUCE AIR POLLUTION.		Highway	Other	14	Southwestern RPO	HO-0004	Exempt	CMAQ, L							2022	\$250,000	\$250,000	
MECKLENBURG, WAKE, GUILFORD, FORSYTH, DURHAM, CABARRUS, GASTON, JOHNSTON, UNION, CATAWBA, DAVIDSON, IREDELL, ORANGE, ROWAN, NASH, DAVIE, EDGECOMBE, GRANVILLE, HAYWOOD	VARIOUS	NCDOT	NCDOT TRAFFIC SYSTEMS OPERATIONS. INSTALL STATEWIDE ITS DEVICE OPERATIONS.		Highway	Other	4, 5, 7, 9, 10, 12, 14	Charlotte Regional TPO, Capital Area MPO, Durham-Chapel Hill-Carrboro MPO, Winston-Salem Urban Area MPO, Greensboro Urban Area MPO, Gabarrus-Rowan MPO, High Point Urban Area MPO, Gaston-Cleveland-Lincoln MPO, Greater Hickory MPO, Rocky Mount Urban Area MP	HO-0005	Exempt	CMAQ, S(M)					2022	\$21,605,000			\$21,605,000	under construction.
MECKLENBURG, WAKE, GUILFORD, FORSYTH, DURHAM, CABARRUS, GASTON, JOHNSTON, UNION, CATAWBA, DAVIDSON, IREDELL, ORANGE, ROWAN, LINCOLN, NASH, CHATHAM, DAVIE, EDGECOMBE, FRANKLIN, GRANVILLE, HAYWOOD, PERSON, SWAIN	NORTH CAROLINA DEPARTMENT OF ENVIRONMENT AND NATUR	NCDOT	NORTH CAROLINA AIR AWARENESS OUTREACH PROGRAM TO PROVIDE EDUCATION AND PRODUCE DAILY AIR QUALITY FORECAST.	A	Highway	Other	4, 5, 7, 8, 9, 10 12, 14	Charlotte Regional TPO, Capital Area MPO, Durham-Chapel Hill-Carrboro MPO, Cabarrus-Rowan MPO, Winston-Salem Urban Area MPO, Gaston-Cleveland-Lincoln MPO, Greensboro Urban Area MPO, High Point Urban Area MPO, High Point Urban Area MPO, Greater Hickory MPO, Kerr-Tar RPO, Rocky Mount	но-0009	Exempt	CMAQ, L, S							2022	\$1,604,000	\$1,604,000	"S" FUNDING REFLECTS PARTICIPATION BY DAQ - IN PROGRESS
HAYWOOD, ROBESON	I-40 AND I-95	NCDOT	I-40 FROM TENNESSEE STATE LINE TO MM 20 AND I-95 FROM EXIT 13 TO SOUTH OF PROPOSED I-295. IMPLEMENT SYSTEM TO PROVIDE REAL TIME ALERTS IN VEHICLES WHEN DRIVERS ENCOUNTER A ROAD ANOMAL' REQUIRING THEM TO TAKE DRIVING ACTION.	40 Y	Highway	Other	6, 14	Land-of-Sky RPO, Lumber River RPO	HO-0011	Statewide Mobility	DP, O							2024	\$1,972,000	\$1,972,000	DP FUNDS REPRESENT FEDERAL SMART GRANT FUNDS. O FUNDS REPRESENT IN KIND MATCH.
BUNCOMBE, ALLEGHANY, JACKSON, WATAUGA, ASHE, SWAIN, HAYWOOD, AVERY, McDOWELL, TRANSYLVANIA, YANCEY, MITCHELL, HENDERSON, WILKES, BURKE, CALDWELL	BLUE RIDGE PARKWAY ASSOCIATION	BLUE RIDGE PARKWAY ASSOCIATION	UPDATE THE BLUE RIDGE PARKWAY ASSOCIATION TRAVE PLANNER AND MAP BROCHURE. REDESIGN BLUE RIDGE PARKWAY WEBSITE AND MOBILE APPLICATION. IMPLEMENT MARKETING PLAN FOR BLUE RIDGE PARKWAY ASSOCIATION.	L	Highway	Other	11, 13, 14	High Country RPO, French Broad River MPO, Southwestern RPO, Land-of-Sky RPO, Foothills RPO, Greater Hickory MPO	HO-0012	Exempt	DP, L					2024	\$575,000			\$575,000	NATIONAL SCENIC BYWAYS GRANT AWARD: \$460,000. DP FUNDS REPRESENT NATIONAL SCENIC BYWAYS GRANT FUNDING. LOCAL MATCH PROVIDED BY BLUE RIDGE PARKWAYS ASSOCIATION.
JACKSON, SWAIN	VARIOUS	NCDOT	INDIAN RESERVATION ROAD (IRR) PROGRAM. ROAD AND BRIDGE IMPROVEMENTS TO BE CONSTRUCTED BY EASTERN BAND OF CHEROKEE INDIANS.		Highway	Other	14	Southwestern RPO	R-5500	Exempt											PROGRAM IN PROGRESS
JACKSON	US 64	NCDOT	CASHIERS TO JACKSON-TRANSYLVANIA COUNTY LINE	6.6	Highway	Pre-STI (Historic)	14	Southwestern RPO	R-2409A												COMPLETE
JACKSON	US 64	NCDOT	1.1 MILES EAST OF CASHIERS TO 1.6 MILES EAST OF CASHIERS	0.473	Highway	Pre-STI (Historic)	14	Southwestern RPO	R-2409B												COMPLETE
GRAHAM	NC 143	NCDOT	NC 143 BUSINESS, SOUTH OF SR 1115 TO NORTH OF SR 1125		Highway	Pre-STI (Historic)	14	Southwestern RPO	R-2822A												COMPLETE

			BASIC PROJECT INFORMATION										_	FISC	AL YEAR PROJECT PH	ASE SCHEDULED TO	START				
COUNTY(S)	ROUTE/CITY	RESPONSIBLE AGENCY	DESCRIPTION	LENGTH (MILES)	MODE	FUNDING PROGRAM	DIVISION(S)	MPOs/RPOs	PROJECT ID	STI CATEGORY FUNDED	FUNDING SOURCE (SEE FUNDING SOURCES TAB FOR MORE INFO)	RIGHT-OF-WAY PROJECTED SCHEDULE	TOTAL REMAINING FUNDS NEEDED FOR RIGHT-OF-WAY	UTILITIES PROJECTED SCHEDULE	TOTAL REMAINING FUNDS NEEDED FOR UTILITIES	CONSTRUCTION PROJECTED SCHEDULE	TOTAL REMAINING FUNDS NEEDED FOR CONSTRUCTION	PROJECTED SCHEDULE FOR OTHER ACTIVITIES	TOTAL REMAINING FUNDS FOR OTHER ACTIVITIES	TOTAL REMAINING FUNDS NEEDED	COMMENT
CHEROKEE, CLAY, GRAHAM, HAYWOOD, HENDERSON, JACKSON, MACON, POLK, SWAIN, TRANSYLVANIA	VARIOUS	NCDOT	SAFETY IMPROVEMENTS AT VARIOUS LOCATIONS IN DIVISION 14.		Highway	Safety	14	Southwestern RPO, French Broad River MPO, Foothills RPO, Land-of- Sky RPO	HS-2014												
MACON	US 64/NC 28	NCDOT	INSTALL CENTERLINE RUMBLESTRIPS, LONG LIFE PAVEMENT MARKINGS, AND INTERMITTMENT PAVED SHOULDERS FROM SR 1560 TO SR 1533, NEAR FRANKLIN.	5.76	Highway	Safety	14	Southwestern RPO	HS-2014A	Region G	HSIP					2021	\$1,200,000			\$1,200,000	UNDER CONSTRUCTION.
CLAY	US 64	NCDOT	SR 1147 (OAK FOREST ROAD) NEAR HAYESVILLE. EXTEND TWO-WAY LEFT TURN LANE.	0.5	Highway	Safety	14	Southwestern RPO	HS-2014AA	Region G	HSIP					2024	\$51,000			\$51,000	
POLK	NC 108 (MILLS STREET)	NCDOT	SR 1534 (PEAK STREET). INSTALL PEDESTRIAN SIGNALS AND UPGRADE CURB RAMP.	0.5	Highway	Safety	14	Foothills RPO	HS-2014AB	Region G	HSIP					2024	\$82,000			\$82,000	
TRANSYLVANIA	US 276 (GREENVILLE HIGHWAY)	NCDOT	SR 1118 (GALLIMORE ROAD). INSTALL TRAFFIC SIGNAL WITH PEDESTRIAN SIGNALS.	0.5	Highway	Safety	14	Land-of-Sky RPO	HS-2014AC	Region G	HSIP					2024	\$200,000			\$200,000	
JACKSON	SR 1356 (SAVANNAH DRIVE)	NCDOT	US 23 BUS TO NICOL ARMS ROAD. CONSTRUCT SIDEWALK.	0.12	Highway	Safety	14	Southwestern RPO	HS-2014AD	Division 14	HSIP					2024	\$110,000			\$110,000	
JACKSON	SR 1157 (CULLOWHEE MOUNTAIN	NCDOT	INSTALL GUARDRAIL FROM MILEPOST 2.6 TO 6.6, NEAR CULLOWHEE.	4.02	Highway	Safety	14	Southwestern RPO	HS-2014B	Division 14	HSIP					2022	\$110,000			\$110,000	UNDER CONSTRUCTION.
HAYWOOD, HENDERSON, MACON, POLK, SWAIN	VARIOUS	NCDOT	INSTALL SNOWPLOWABLE MARKERS AND PAVEMENT MARKINGS FOR WRONG WAY RAMP ARROWS ON VARIOUS FREEWAY RAMPS.	0.5	Highway	Safety	14	Southwestern RPO, Foothills RPO, French Broad River MPO	HS-2014C	Statewide Mobility	HSIP					2023	\$50,000			\$50,000	UNDER CONSTRUCTION.
JACKSON	SR 1325 (CENTENNIAL DRIVE)	NCDOT	INSTALL RECTANGULAR RAPID FLASHING BEACONS (RRFB) AT THREE MIDBLOCK CROSSINGS NEAR SR 1169 (CENTRAL DRIVE).	0.5	Highway	Safety	14	Southwestern RPO	HS-2014D	Division 14	HSIP					2022	\$59,000			\$59,000	UNDER CONSTRUCTION.
HAYWOOD, JACKSON	N US 74	NCDOT	IMPROVE PAVEMENT FROM SR 1392 TO EAST OF SR 1388 AND FROM JACKSON COUNTY LINE TO BRIDGES 107 AND 110.		Highway	Safety	14	French Broad River MPO, Southwestern RPO	HS-2014E	Statewide Mobility	HSIP					2023	\$975,000			\$975,000	UNDER CONSTRUCTION.
CLAY	SR 1100 (OLD HIGHWAY 64 WEST)	NCDOT	SR 1135 (SETTAWIG ROAD) NEAR BRASSTOWN. WIDEN AND INSTALL GUARDRAIL.	0.5	Highway	Safety	14	Southwestern RPO	HS-2014F	Division 14	HSIP					2023	\$45,000			\$45,000	UNDER CONSTRUCTION.
GRAHAM	NC 143	NCDOT	LONG HUNGRY ROAD INTERSECTION. IMPROVE ALIGNMENT AND SUPERELEVATION.	0.5	Highway	Safety	14	Southwestern RPO	HS-2014G	Region G	HSIP	2024	\$2,000			2024	\$515,000			\$517,000	
JACKSON	VARIOUS	NCDOT	US 23 BUSINESS (HAYWOOD ROAD) AT CHURCH STREET AND SR 1557 (FRONT STREET) AT SR 1558 (DEPOT STREET). INSTALL RECTANGULAR RAPID FLASHING BEACON (RRFB) AND UPGRADE CURB RAMPS.	0.5	Highway	Safety	14	Southwestern RPO	HS-2014H	Region G	HSIP					2023	\$96,000			\$96,000	
HENDERSON	US 25 BUSINESS (ASHEVILLE HIGHWAY)	NCDOT	HENDERSONVILLE CITY LIMIT TO SR 1534. INSTALL RUMBLE STRIPS WITH LONG LIFE PAVEMENT MARKINGS.	4.3	Highway	Safety	14	French Broad River MPO	HS-2014I	Region G	HSIP					2024	\$209,000			\$209,000	
HAYWOOD, POLK	VARIOUS	NCDOT	INSTALL LONG LIFE PAVEMENT MARKINGS ALONG VARIOUS SECONDARY ROUTES.		Highway	Safety	14	French Broad River MPO, Foothills RPO, Land-of-Sky RPO	HS-2014J	Division 14	HSIP					2023	\$2,570,000			\$2,570,000	UNDER CONSTRUCTION.
HAYWOOD	US 19	NCDOT	HOLSTON VILLAGE ROAD AND SR 1197 (GOLF COURSE ROAD). UPGRADE INTERSECTIONS.	0.5	Highway	Safety	14	French Broad River MPO	HS-2014K	Region G	HSIP					2024	\$110,000			\$110,000	UNDER CONSTRUCTION.
HENDERSON	US 64	NCDOT	SR 1574 (FRUITLAND ROAD), SR 1006 (HOWARD GAP ROAD), SR 1519 (THOMPSON STREET)/ SR 1751 (FREEMAN STREET), SR 1749 (DRR'S CAMP ROAD)/ SR 1634 (CAROLINA AVENUE). UPGRADE INTERSECTIONS.	0.5	Highway	Safety	14	French Broad River MPO	HS-2014L	Region G	HSIP					2023	\$570,000			\$570,000	UNDER CONSTRUCTION.
TRANSYLVANIA	US 64 (ASHEVILLE HIGHWAY)	NCDOT	SR 1592 (HOSPITAL DRIVE)/ STRAUS PARKWAY. UPGRADE INTERSECTION.	0.5	Highway	Safety	14	Land-of-Sky RPO, French Broad River MPO	HS-2014M	Region G	HSIP					2024	\$225,000			\$225,000	
HENDERSON	US 64 (7TH AVENUE)	NCDOT	NORTH GROVE STREET/ 7TH AVENUE. UPGRADE INTERSECTION.		Highway	Safety	14	French Broad River MPO	HS-2014N	Region G	HSIP					2024	\$240,000			\$240,000	
HENDERSON	US 64	NCDOT	SR 1586 (SOUTH MILLS GAP ROAD)/ TUTTLE ROAD. INSTALL TRAFFIC SIGNAL.	0.5	Highway	Safety	14	French Broad River MPO	HS-2014O	Region G	HSIP	2023	\$20,000			2023	\$75,000			\$95,000	
MACON, CHEROKEE, JACKSON	VARIOUS	NCDOT	INSTALL LONG LIFE PAVEMENT MARKINGS ALONG VARIOUS PRIMARY AND SECONDARY ROUTES.		Highway	Safety	14	Southwestern RPO	HS-2014P	Region G	HSIP					2024	\$2,955,000			\$2,955,000	UNDER CONSTRUCTION.
HENDERSON	US 64, US 25 BUSINESS	NCDOT	UPGRADE SIGNAL SYSTEM AT 33 INTERSECTIONS ALONG US 64 AND US 25 BUSINESS.		Highway	Safety	14	French Broad River MPO	HS-2014Q	Region G	HSIP					2023	\$225,000			\$225,000	UNDER CONSTRUCTION.
HAYWOOD, HENDERSON, JACKSON, POLK, TRANSYLVANIA	VARIOUS	NCDOT	INSTALL LONG LIFE PAVEMENT MARKINGS ALONG VARIOUS PRIMARY AND SECONDARY ROUTES.		Highway	Safety	14	Foothills RPO, French Broad River MPO, Land-of-Sky RPO, Southwestern RPO	HS-2014R	Region G	HSIP					2023	\$1,225,000			\$1,225,000	under construction.
HAYWOOD	US 19	NCDOT	JACKSON COUNTY TO MAGGIE VALLEY. INSTALL LONG LIFE PAVEMENT MARKINGS.	3.5	Highway	Safety	14	French Broad River MPO	HS-2014S	Region G	HSIP					2024	\$158,000			\$158,000	
SWAIN	US 19	NCDOT	SR 1336 TO JACKSON COUNTY. INSTALL RUMBLE STRIPES AND LONG LIFE PAVEMENT MARKINGS.	5.15	Highway	Safety	14	Southwestern RPO	HS-2014T	Region G	HSIP					2024	\$219,000			\$219,000	
MACON	US 19	NCDOT	CHEROKEE COUNTY TO SWAIN COUNTY. INSTALL RUMBLE STRIPES AND LONG LIFE PAVEMENT MARKINGS.	2.61	Highway	Safety	14	Southwestern RPO	HS-2014U	Statewide Mobility	HSIP					2024	\$105,000		_	\$105,000	
CHEROKEE	SR 1564 (BRASSTOWN ROAD)	NCDOT	JOHN C. CAMPBELL FOLK SCHOOL. INSTALL FOUR RECTANGULAR RAPID FLASHING BEACONS AND CONSTRUCT CONCRETE LANDING PADS.	0.49	Highway	Safety	14	Southwestern RPO	HS-2014V	Division 14	HSIP					2024	\$110,000			\$110,000	
MACON	US 64 (MURPHY ROAD)	NCDOT	SR 1146 (PATTON ROAD); SR 1442 (OLD MURPHY ROAD) NEAR FRANKLIN. CONSTRUCT DIRECTIONAL LEFTOVER WITH U-TURN BULBOUTS.		Highway	Safety	14	Southwestern RPO	HS-2014W	Region G	HSIP					2024	\$775,000			\$775,000	
CHEROKEE	US 64/US 74	NCDOT	NC 60 NEAR MURPHY. CONSTRUCT DIRECTIONAL LEFTOVER WITH U-TURN BULBOUTS.	0.5	Highway	Safety	14	Southwestern RPO	HS-2014X	Statewide Mobility	HSIP					2024	\$525,000			\$525,000	
HAYWOOD	US 19 (DELLWOOD ROAD)	NCDOT	NORTH LAKESHORE DRIVE. INSTALL TRAFFIC SIGNAL WITH PEDESTRIAN ACCOMMODATIONS.	0.5	Highway	Safety	14	French Broad River MPO	HS-2014Y	Region G	HSIP					2024	\$210,000			\$210,000	
SWAIN	SR 1337 (WEST DEEP CREEK ROAD)	NCDOT	SR 1338. INSTALL PEDESTRIAN ACCOMMODATIONS.	0.5	Highway	Safety	14	Southwestern RPO	HS-2014Z	Division 14	HSIP					2024	\$71,000			\$71,000	


			BASIC PROJECT INFORMATION	ı										FISC	CAL YEAR PROJECT PH	ASE SCHEDULED TO	START				
COUNTY(S)	ROUTE/CITY	RESPONSIBLE AGENCY	DESCRIPTION	LENGTH (MILES)	MODE	FUNDING PROGRAM	DIVISION(S)	MPOs/RPOs	PROJECT ID	STI CATEGORY FUNDED	FUNDING SOURCE (SEE FUNDING SOURCES TAB FOR MORE INFO)	RIGHT-OF-WAY PROJECTED SCHEDULE	TOTAL REMAINING FUNDS NEEDED FOR RIGHT-OF-WAY	UTILITIES PROJECTED SCHEDULE	TOTAL REMAINING FUNDS NEEDED FOR UTILITIES	CONSTRUCTION PROJECTED SCHEDULE	TOTAL REMAINING FUNDS NEEDED FOR CONSTRUCTION	PROJECTED SCHEDULE FOR OTHER ACTIVITIES	TOTAL REMAINING FUNDS FOR OTHER ACTIVITIES	TOTAL REMAINING FUNDS NEEDED	COMMENT
CHEROKEE, CLAY, GRAHAM, HAYWOOD, HENDERSON, JACKSON, MACON, POLK, SWAIN, TRANSYLVANIA	VARIOUS	NCDOT	SAFETY IMPROVEMENTS AT VARIOUS LOCATIONS IN DIVISION 14.	ŀ	Highway	Safety	14	Southwestern RPO, French Broad River MPO, Foothills RPO, Land-of- Sky RPO	HS-2414												PROGRAMMED FOR PRELIMINARY ENGINEERING ONLY, INDIVIDUAL PROJECTS AND FUNDING TO BE REQUESTED IN THE FUTURE AS NEEDED.
SWAIN	US 19 / US 74	NCDOT	NANTAHALA OUTDOORS CENTER/ APPALACHIAN TRAIL NEAR SR 1103 NEAR WESSER. INSTALL PEDESTRIAN RECTANGULAR RAPID FLASHING BEACONS.	0.5 F	Highway	Safety	14	Southwestern RPO	HS-2414A	Statewide Mobility	HSIP					2024	\$48,000			\$48,000	
CHEROKEE	US 19 BUSINESS	NCDOT	SR 1424 (CONNAHETTA STREET) AND MAPLE STREET INTERSECTIONS. INSTALL PEDESTRIAN RECTANGULAR RAPID FLASHING BEACONS.	0.5 F	Highway	Safety	14	Southwestern RPO	HS-2414B	Region G	HSIP					2024	\$75,000			\$75,000	
CHEROKEE, CLAY, GRAHAM, HAYWOOD, HENDERSON, JACKSON, MACON, POLK, SWAIN, TRANSYLVANIA	VARIOUS	NCDOT	DIVISION 14 RUMBLE STRIPS, GUARDRAIL, SAFETY AND LIGHTING IMPROVEMENTS AT SELECTED LOCATIONS.	ŀ	Highway	Safety	14	Southwestern RPO, Land-of-Sky RPO, French Broad River MPO, Foothills RPO	W-5214												IN PROGRESS - DIVISION PURCHASE ORDER CONTRACT (DPOC)
CHEROKEE, CLAY, GRAHAM, HAYWOOD, HENDERSON, JACKSON, MACON, POLK, SWAIN, TRANSYLVANIA	VARIOUS	NCDOT	SAFETY IMPROVEMENTS AT VARIOUS LOCATIONS IN DIVISION 14.	ŀ	Highway	Safety	14	Southwestern RPO, French Broad River MPO, Foothills RPO, Land-of- Sky RPO	W-5714												IN PROGRESS
CHEROKEE, CLAY, GRAHAM, HAYWOOD, HENDERSON, JACKSON, MACON, POLK, SWAIN, TRANSYLVANIA	VARIOUS	NCDOT	SAFETY IMPROVEMENTS AT VARIOUS LOCATIONS.	ŀ	Highway	Safety	14	Southwestern RPO, French Broad River MPO, Foothills RPO, Land-of- Sky RPO	W-5714DIV	Division 14	HSIP	2020	\$120,000			2020	\$720,000			\$840,000	IN PROGRESS.
JACKSON	US 64	NCDOT	SR 1119 (SAPPHIRE POSTOFFICE ROAD) AT CHRYSLER CURVE NEAR SAPPHIRE. CONSTRUCT SAFETY IMPROVEMENTS.	0.68 H	Highway	Safety	14	Southwestern RPO	W-5714E	Region G	HSIP					2024	\$975,000			\$975,000	
CHEROKEE, CLAY, GRAHAM, HAYWOOD, HENDERSON, JACKSON, MACON, POLK, SWAIN, TRANSYLVANIA	VARIOUS	NCDOT	SAFETY IMPROVEMENTS AT VARIOUS LOCATIONS.	ŀ	Highway	Safety	14	Southwestern RPO, French Broad River MPO, Foothills RPO, Land-of- Sky RPO	W-5714REG	Region G	HSIP	2020	\$120,000			2020	\$720,000			\$840,000	IN PROGRESS.
CHEROKEE, CLAY, GRAHAM, HAYWOOD, HENDERSON, JACKSON, MACON, POLK, SWAIN, TRANSYLVANIA	VARIOUS	NCDOT	SAFETY IMPROVEMENTS AT VARIOUS LOCATIONS.	ŀ	Highway	Safety	14	Southwestern RPO, French Broad River MPO, Foothills RPO, Land-of- Sky RPO	W-5714SW	Statewide Mobility	HSIP	2020	\$160,000			2020	\$960,000			\$1,120,000	IN PROGRESS.
CHEROKEE, CLAY, GRAHAM, HAYWOOD, HENDERSON, JACKSON, MACON, POLK, SWAIN, TRANSYLVANIA	VARIOUS	NCDOT	SAFETY IMPROVEMENTS AT VARIOUS LOCATIONS IN DIVISION 14.	1	Highway	Safety	14	Southwestern RPO, French Broad River MPO, Foothills RPO, Land-of- Sky RPO	W-5814												
HAYWOOD	US 276	NCDOT	CONSTRUCT LEFT TURN LANE 0.3 MILES SOUTH OF SR 1326 (BOB BOYD ROAD).	0.5 H	Highway	Safety	14	Land-of-Sky RPO	W-5814A	Region G	HSIP					2022	\$380,000			\$380,000	UNDER CONSTRUCTION.
POLK	US 74 WB	NCDOT	I-26 TO THE RUTHERFORD COUNTY LINE. UPGRADE END TERMINALS TO CURRENT STANDARDS.	12.65 H	Highway	Safety	14	Foothills RPO	W-5814B	Statewide Mobility	HSIP					2021	\$199,000			\$199,000	COMPLETE
POLK	US 74 EB	NCDOT	I-26 TO THE RUTHERFORD COUNTY LINE. UPGRADE END TERMINALS TO CURRENT STANDARDS.	12.65 H	Highway	Safety	14	Foothills RPO	W-5814C	Statewide Mobility	HSIP					2021	\$179,000			\$179,000	COMPLETE
HENDERSON, BUNCOMBE	1-26	NCDOT	US 25 TO NC 280. WIDEN TO ADD ADDITIONAL LANES.	13.6 F	Highway	STI (Prioritization)	13, 14	French Broad River MPO	1-4400	Mobility											
HENDERSON	1-26	NCDOT	US 25 TO US 64		Highway	STI (Prioritization)	14	French Broad River MPO	I-4400A	Not Funded	NHP	NOT FUNDED	\$1,600,000	NOT FUNDED	\$500,000			NOT FUNDED		\$116,900,000	
HENDERSON HENDERSON	I-26	NCDOT NCDOT	US 64 INTERCHANGE IMPROVEMENTS US 64 TO US 25 BUSINESS		Highway	STI (Prioritization) STI (Prioritization)	14	French Broad River MPO French Broad River MPO	I-4400BA I-4400BB	Division 14 Statewide Mobility	NHP			2027	\$400,000	2029	\$29,100,000 \$52,752,000			\$29,500,000 \$52,752,000	UNDER CONSTRUCTION. GARVEE BOND FUNDING: \$43,911,307 FOR CONSTRUCTION, PAYBACK FY 2019-2033 UNDER CONSTRUCTION. GARVEE BOND
HENDERSON, BUNCOMBE	I-26	NCDOT	US 25 BUSINESS TO NC 280	3.29 F	Highway	STI (Prioritization)	13, 14	French Broad River MPO	I-4400C	Region G	NHP					2019	\$61,776,000			\$61,776,000	FUNDING: \$30M FOR CONSTRUCTION, PAYBACK FY 2019-2033; \$20M FOR CONSTRUCTION, PAYBACK FY 2021-2035
BUNCOMBE, HENDERSON	1-26	NCDOT	NC 280 (EXIT 40) TO I-40 AT ASHEVILLE. ADD ADDITIONAL LANES.	J.L 9.32 F	Highway	STI (Prioritization)	13, 14	French Broad River MPO	1-4700	Statewide Mobility	NHP					2019	\$62,468,000			\$62,468,000	UNDER CONSTRUCTION. SEGMENTS A AND B DELETED; GARVEE BOND FUNDING - \$52M FOR CONSTRUCTION, PAYBACK FY 2019-2033

			BASIC PROJECT INFORMATION	N										FIS	CAL YEAR PROJECT PH	ASE SCHEDULED TO	START				
COUNTY(S)	ROUTE/CITY	RESPONSIBLE AGENCY	DESCRIPTION	LENGTH (MILES)	MODE	FUNDING PROGRAM	DIVISION(S)	MPOs/RPOs	PROJECT ID	STI CATEGORY FUNDED	FUNDING SOURCE (SEE FUNDING SOURCES TAB FOR MORE INFO)	RIGHT-OF-WAY PROJECTED SCHEDULE	TOTAL REMAINING FUNDS NEEDED FOR RIGHT-OF-WAY	UTILITIES PROJECTED SCHEDULE	TOTAL REMAINING FUNDS NEEDED FOR UTILITIES	CONSTRUCTION PROJECTED SCHEDULE	TOTAL REMAINING FUNDS NEEDED FOR CONSTRUCTION	PROJECTED SCHEDULE FOR OTHER ACTIVITIES	TOTAL REMAINING FUNDS FOR OTHER ACTIVITIES	TOTAL REMAINING FUNDS NEEDED	COMMENT
POLK	I-26	NCDOT	US 74/NC 108 INTERCHANGE (EXIT 67). REVISE INTERCHANGE AND CONSTRUCT IMPROVEMENTS TO NC		Highway	STI (Prioritization)	14	Foothills RPO	I-4729												
POLK	1-26	NCDOT	REVISE THE I-26/US 74/NC 108 INTERCHANGE. CONSTRUCT RAMPS FROM I-26 WESTBOUND TO US 74 EASTBOUND, AND FROM US 74 WESTBOUND TO I-26 EASTBOUND.	1	Highway	STI (Prioritization)	14	Foothills RPO	I-4729A	Region G											COMPLETE
POLK	I-26	NCDOT	CONSTRUCT IMPROVEMENTS ON NC 108 AT EXIT 67.		Highway	STI (Prioritization)	14	Foothills RPO	I-4729B	Region G	Т	2019	\$10,200,000	2019	\$2,000,000	2029	\$22,599,000)		\$34,799,000	RIGHT-OF-WAY IN PROGRESS
BUNCOMBE, HAYWOOD	I-40	NCDOT	US 74 (SMOKY MOUNTAIN EXPRESSWAY) TO SR 1224 (MONTE VISTA ROAD). ADD ADDITIONAL LANES.	16.5	Highway	STI (Prioritization)	13, 14	French Broad River MPO	I-6054												
HAYWOOD	I-40	NCDOT	US 74 (SMOKY MOUNTAIN EXPRESSWAY) TO NC 215 (CHAMPION DRIVE). ADD ADDITIONAL LANES.		Highway	STI (Prioritization)	14	French Broad River MPO	I-6054A	Not Funded	NHP	NOT FUNDED	\$2,700,000	NOT FUNDED	\$500,000	NOT FUNDED	\$57,300,000	NOT FUNDED		\$60,500,000	
HAYWOOD, BUNCOMBE	I-40	NCDOT	NC 215 (CHAMPION DRIVE) TO SR 1200 (WIGGINS ROAD) ADD ADDITIONAL LANES.).	Highway	STI (Prioritization)	13, 14	French Broad River MPO	I-6054B	Not Funded	NHP	NOT FUNDED	\$5,300,000	NOT FUNDED	\$700,000	NOT FUNDED	\$163,500,000	NOT FUNDED		\$169,500,000	
TRANSYLVANIA, JACKSON	US 64	NCDOT	NC 107 AT CASHIERS TO US 178 AT ROSMAN. SAFETY IMPROVEMENTS AND CLIMBING LANES AT SELECTED LOCATIONS.		Highway	STI (Prioritization)	14	Land-of-Sky RPO, Southwestern RPO	R-2409												DIVISION PROJECT
TRANSYLVANIA	US 64	NCDOT	INDIAN CREEK TO FLAT CREEK VALLEY ROAD. WIDENING AND REALIGNMENT		Highway	STI (Prioritization)	14	Land-of-Sky RPO	R-2409D	Not Funded	BGLT5	NOT FUNDED	\$1,000,000	NOT FUNDED		NOT FUNDED	\$5,000,000	NOT FUNDED		\$6,000,000	
HENDERSON	NC 191	NCDOT	US 25 IN HENDERSONVILLE TO NC 280 SOUTH OF MILLS RIVER. WIDEN TO MULTI-LANES.	7.2	Highway	STI (Prioritization)	14	French Broad River MPO	R-2588												
HENDERSON	NC 191	NCDOT	US 25 TO SR 1381 (MOUNTAIN ROAD).		Highway	STI (Prioritization)	14	French Broad River MPO	R-2588A	Not Funded	BGANY	NOT FUNDED	\$15,200,000	NOT FUNDED	\$1,800,000	NOT FUNDED	\$18,800,000	NOT FUNDED		\$35,800,000	
HENDERSON	NC 191	NCDOT	SR 1381 (MOUNTAIN ROAD) TO NC 280 SOUTH OF MILLS RIVER.	4.41	Highway	STI (Prioritization)	14	French Broad River MPO	R-2588B	Division 14	NHP, T	2021	\$9,500,000	2022	\$15,500,000	2026	\$144,585,000	,		\$169,585,000	RIGHT-OF-WAY IN PROGRESS. INCLUDES REPLACEMENT OF BRIDGE 440121 OVER FRENCH BROAD RIVER OVERFLOW (FORMERLY B-5901). BUILD NC BONDS: \$17.7M FOR CONSTRUCTION, PAYBACK FY 2026-2040 (YR 10 / 2028 SALE).
GRAHAM	NC 143	NCDOT	NC 143, WEST BUFFALO CREEK TO NC 143 BUSINESS. UPGRADE CORRIDOR.		Highway	STI (Prioritization)	14	Southwestern RPO	R-2822												
GRAHAM	NC 143	NCDOT	WEST BUFFALO CREEK TO NC 143 BUSINESS. UPGRADE CORRIDOR.	4.94	Highway	STI (Prioritization)	14	Southwestern RPO	R-2822B	Region G	Т	2023	\$1,100,000	2023	\$1,500,000	2025	\$52,000,000)		\$54,600,000	RIGHT-OF-WAY IN PROGRESS.
SWAIN	US 19	NCDOT	SR 1152 (HUGHES BRANCH ROAD) IN BRYSON CITY TO SR 1195 (US 19A). MODERNIZE ROADWAY.	5.99	Highway	STI (Prioritization)	14	Southwestern RPO	R-4751	Not Funded	T	NOT FUNDED	\$25,000,000	NOT FUNDED	\$4,900,000	NOT FUNDED	\$75,000,000	NOT FUNDED		\$104,900,000	
JACKSON JACKSON	NC 107 NC 107 (US 23 BUSINESS)	NCDOT NCDOT	SR 1002 TO NC 281. UPGRADE EXISTING ROADWAY. NC 116 TO US 23 BUSINESS. US 23 BUSINESS, SR 1432 (SKYLAND DRIVE) TO WEST OF MUNICIPAL DRIVE. CONSTRUCT ACCESS MANAGEMENT IMPROVEMENTS.	1.85	Highway Highway	STI (Prioritization) STI (Prioritization)	14	Southwestern RPO Southwestern RPO	R-4753 R-5600	Division 14 Region G	BG5T50, T	2022	\$58,440,000	2022	\$7,200,000	2025	\$85,200,000)		\$150,840,000	UNDER CONSTRUCTION RIGHT-OF-WAY IN PROGRESS. BUILD NC BOND FUNDING: \$20M FOR RIGHT OF WAY, PAYBACK FY 2022-2036 (FY 2022 / YR 4 SALE).
TRANSYLVANIA	DAVIDSON RIVER VILLAGE CONNECTOR	NCDOT	US 64 TO US 276/US 64 IN PISGAH FOREST.	0.75	Highway	STI (Prioritization)	14	Land-of-Sky RPO	R-5605	Division 14	Т					2020	\$3,345,000			\$3,345,000	UNDER CONSTRUCTION. BUILD NC BOND FUNDING: \$2.592M FOR CON, PAYBACK FY 2020-2034 (FY 2019/ YR 1 SALE)
MACON	US 23/US 441	NCDOT	US 64 TO SR 1649 (PRENTISS BRIDGE ROAD). IMPLEMEN ACCESS MANAGEMENT STRATEGIES.	T 3.2	Highway	STI (Prioritization)	14	Southwestern RPO	R-5734												SEGMENT A INCLUDES THE REPLACEMENT OF BRIDGE 314 FORMERLY SCHEDULED TO BE REPLACED UNDER 17BP.14.R.154
MACON	US 23/US 441	NCDOT	US 64 TO SR 1652 (WIDE HORIZON DRIVE)/SR 1152 (BELDEN CIRCLE).	0.82	Highway	STI (Prioritization)	14	Southwestern RPO	R-5734A	Division 14	Т					2021	\$12,600,000	2021	\$2,310,000	\$14,910,000	COMPLETE; BUILD NC BOND FUNDING: \$1.788 M FOR PE, PAYBACK FY 2021-2035 (FY 2021 / YR 2&3 SALE); \$9.797 M FOR CONSTRUCTION, PAYBACK FY 2021-2035 (FY 2021 / YR 2&3 SALE)
MACON	US 23/US 441	NCDOT	SR 1652 (WIDE HORIZON DRIVE)/SR 1152 (BELDEN CIRCLE) TO SR 1649 (PRENTISS BRIDGE ROAD).	2.42	Highway	STI (Prioritization)	14	Southwestern RPO	R-5734B	Not Funded	T	NOT FUNDED	\$13,800,000	NOT FUNDED	\$3,200,000	NOT FUNDED	\$26,600,000	NOT FUNDED		\$43,600,000	
MACON	US 23/US 441	NCDOT	SR 1649 (PRENTISS BRIDGE ROAD) TO GEORGIA STATE LINE.	9	Highway	STI (Prioritization)	14	Southwestern RPO	R-5734C	Not Funded	T	NOT FUNDED	\$5,000,000	NOT FUNDED	\$600,000	NOT FUNDED	\$53,600,000	NOT FUNDED		\$59,200,000	
CHEROKEE	US 19/US 74/ US 64/US 129	NCDOT	END OF 4-LANE DIVIDED SECTION TO US 19 BUSINESS (HIWASSEE STREET). IMPROVE ROADWAY.	0.07	Highway	STI (Prioritization)	14	Southwestern RPO	R-5735	Division 14	Т	2020	\$4,815,000			2020	\$15,390,000	2020	\$2,700,000	\$22,905,000	UNDER CONSTRUCTION; BUILD NC BOND FUNDING: \$2.07 M FOR PE, \$3.74 M FOR ROW, \$4.50 M FOR CON - PAYBACK 2020-2034 (FY 2019 / YR 1 SALE); \$19,307 FOR PE-PAYBACK 2021-2035 (YR 2&3 SALE); \$7.452 M FOR CON, PAYBACK FY 2021-2035 (YR 2&3 SALE)
CHEROKEE	US 19/US 74/US 64/US 129	NCDOT	END OF 4-LANE DIVIDED SECTION TO US 19 BUSINESS (HIWASSEE STREET). IMPROVE ROADWAY.	0.73	Highway	STI (Prioritization)	14	Southwestern RPO	R-5735A	Division 14											CLEARING ONLY.
CLAY	NC 175	NCDOT	GEORGIA STATE LINE TO US 64. UPGRADE ROADWAY.	4.15	Highway	STI (Prioritization)	14	Southwestern RPO	R-5742	Division 14	Т	2020	\$540,000			2020	\$28,077,000	2020	\$2,505,000		COMPLETE - INCL PRJ W-5119. BUILD NC BOND: \$1.925M FOR PE, \$419,979 FOR ROW, \$8.008 M FOR CON - PAYBACK 2020-2034 (FY 2019/YR1 SALE); \$8,839 FOR PE, PAYBACK 2021-2035 (YR 2&3 SALE); \$13.270M FOR CON, PAYBACK 2021-2035 (YR 2&3 SALE).
CLAY	NC 175	NCDOT	GEORGIA STATE LINE TO US 64. UPGRADE ROADWAY.	4.15	Highway	STI (Prioritization)	14	Southwestern RPO	R-5742A	Division 14											CLEARING ONLY.
HENDERSON	SR 1127 (KANUGA ROAD)	NCDOT	US 25 BUSINESS (CHURCH STREET) TO SR 1123 (LITTLE RIVER ROAD). UPGRADE ROADWAY.	3.89	Highway	STI (Prioritization)	14	French Broad River MPO	R-5748	Division 14	т	FUNDED FOR PRELIMINARY ENGINEERING ONLY	\$12,500,000	FUNDED FOR PRELIMINARY ENGINEERING ONL	\$17,600,000	FUNDED FOR PRELIMINARY ENGINEERING ONLY	\$22,098,000			\$52,198,000	
TRANSYLVANIA	SR 1540 (WILSON ROAD)	NCDOT	SR 1504 (OLD US 64) TO US 276. UPGRADE ROADWAY.	3.67	Highway	STI (Prioritization)	14	Land-of-Sky RPO	R-5763	Division 14	Т	2022	\$17,400,000	2022	\$2,400,000	2025	\$46,600,000)		\$66,400,000	RIGHT-OF-WAY IN PROGRESS
TRANSYLVANIA	US 64	NCDOT	US 276, NC 280 INTERSECTION. CONSTRUCT INTERSECTION IMPROVEMENTS.	0.5	Highway	STI (Prioritization)	14	Land-of-Sky RPO	R-5799	Region G	Т	2022	\$5,890,000	2022	\$600,000	2024	\$16,000,000)		\$22,490,000	RIGHT-OF-WAY IN PROGRESS. BUILD NC BOND FUNDING: \$1M FOR RIGHT-OF-WAY, PAYBACK FY 2022-2036 (FY 2022 / YR 4 SALE)

			BASIC PROJECT INFORMATION	1										FISC	CAL YEAR PROJECT PH	ASE SCHEDULED TO S	TART				
COUNTY(S)	ROUTE/CITY	RESPONSIBLE AGENCY	DESCRIPTION	LENGTH (MILES)	MODE	FUNDING PROGRAM	DIVISION(S)	MPOs/RPOs	PROJECT ID	STI CATEGORY FUNDED	FUNDING SOURCE (SEE FUNDING SOURCES TAB FOR MORE INFO)	RIGHT-OF-WAY PROJECTED SCHEDULE	TOTAL REMAINING FUNDS NEEDED FOR RIGHT-OF-WAY	UTILITIES PROJECTED SCHEDULE	TOTAL REMAINING FUNDS NEEDED FOR UTILITIES	CONSTRUCTION PROJECTED SCHEDULE	TOTAL REMAINING FUNDS NEEDED FOR CONSTRUCTION	PROJECTED SCHEDULE FOR OTHER ACTIVITIES	TOTAL REMAINING FUNDS FOR OTHER ACTIVITIES	TOTAL REMAINING FUNDS NEEDED	COMMENT
TRANSYLVANIA	US 64/ US 276	NCDOT	FORTUNE COVE ROAD TO US 64 BUSINESS (NORTH CALDWELL STREET). CONSTRUCT MEDIAN AND ACCESS CONTROL MEASURES.	1.17	Highway	STI (Prioritization)	14	Land-of-Sky RPO	R-5800	Region G	BG5T50, T	2023	\$14,800,000	2023	\$4,400,000	2027	\$20,600,000			\$39,800,000	RIGHT-OF-WAY IN PROGRESS
GRAHAM, SWAIN	NC 28 (FONTANA ROAD)	NCDOT	US 129 TO NC 143. UPGRADE ROADWAY.	20.4	Highway	STI (Prioritization)	14	Southwestern RPO	R-5839												
SWAIN	NC 28	NCDOT	US 129 TO SWAIN/GRAHAM COUNTY LINE AT LITTLE TENNESSEE RIVER. UPGRADE ROADWAY.		Highway	STI (Prioritization)	14	Southwestern RPO	R-5839A	Not Funded	T	NOT FUNDED	\$1,520,000	NOT FUNDED	\$200,000	NOT FUNDED	\$312,700,000	NOT FUNDED		\$314,420,000	
GRAHAM	NC 28	NCDOT	SWAIN/GRAHAM COUNTY LINE AT LITTLE TENNESSEE RIVER TO WOODS ROAD AT FONTANA DAM VILLAGE. UPGRADE ROADWAY.	1.14	Highway	STI (Prioritization)	14	Southwestern RPO	R-5839BA	Division 14	T	2027	\$100,000	2027	\$200,000	2029	\$13,001,000			\$13,301,000	
GRAHAM	NC 28	NCDOT	WOODS ROAD AT FONTANA DAM VILLAGE TO EAST OF SI 1245 (FONTANA DAM ROAD). UPGRADE ROADWAY, INCLUDING REALIGNMENT OF NC 28/SR 1245 (FONTANA DAM ROAD) INTERSECTION.		Highway	STI (Prioritization)	14	Southwestern RPO	R-5839BB	Not Funded	Т	NOT FUNDED	\$46,332,000	NOT FUNDED	\$80,000	NOT FUNDED	\$37,000,000	NOT FUNDED		\$83,412,000	
GRAHAM	NC 28	NCDOT	EAST OF SR 1245 (FONTANA DAM ROAD) TO SR 1287 (CABLE COVE ROAD). UPGRADE ROADWAY.		Highway	STI (Prioritization)	14	Southwestern RPO	R-5839C	Not Funded	Т	NOT FUNDED	\$90,000	NOT FUNDED	\$20,000	NOT FUNDED	\$58,300,000	NOT FUNDED		\$58,410,000	
GRAHAM	NC 28	NCDOT	SR 1287 (CABLE COVE ROAD) TO SR 1242 (LOWER		Highway	STI (Prioritization)	14	Southwestern RPO	R-5839D	Not Funded	T	NOT FUNDED	\$730,000	NOT FUNDED	\$80,000	NOT FUNDED	\$57,500,000	NOT FUNDED		\$58,310,000	
GRAHAM	NC 28	NCDOT	TUSKEEGEE ROAD). UPGRADE ROADWAY. SR 1242 (LOWER TUSKEEGEE ROAD) TO NC 143.	1	Highway	STI (Prioritization)	14	Southwestern RPO	R-5839E	Not Funded	Т	NOT FUNDED	\$60,000	NOT FUNDED	\$100,000	NOT FUNDED	\$22,000,000	NOT FUNDED		\$22,160,000	
POLK	NC 9	NCDOT	UPGRADE ROADWAY. US 74 TO NC 108. ADD PAVED SHOULDERS.	3.07	Highway	STI (Prioritization)	14	Foothills RPO	R-5840	Division 14	т	2022	\$2,200,000	2024	\$1,300,000	2026	\$12,400,000	no rono es			RIGHT-OF-WAY IN PROGRESS.
JACKSON	NC 107	NCDOT	500 FEET SOUTH OF SR 1135 (SHOOK COVE ROAD) TO APPROXIMATELY 1 MILE NORTH OF SR 1157 (PINE CREEK ROAD). WIDEN PAVEMENT TO 24 FEET WITH 5 FEET PAVED SHOULDERS.		Highway	STI (Prioritization)	14	Southwestern RPO	R-5841	DIVISION 14	·	2022	\$2,200,000	2024	φ1,500,000	2020	Ψ12,400,000			ψ10,300,000	NOTION OF WATHY ROCKESS.
JACKSON	NC 107	NCDOT	500 FEET SOUTH OF SR 1135 (SHOOK COVE ROAD) TO 1000 FEET NORTH OF THE LAKE TUCKASEEGEE DAM.	2.25	Highway	STI (Prioritization)	14	Southwestern RPO	R-5841A	Not Funded	T	NOT FUNDED	\$2,599,000	NOT FUNDED	\$200,000	NOT FUNDED	\$17,899,000	NOT FUNDED		\$20,698,000	
JACKSON	NC 107	NCDOT	1000 FEET NORTH OF THE LAKE TUCKASEEGEE DAM TO APPROXIMATELY 1 MILE NORTH OF SR 1157 (PINE CREEK ROAD).		Highway	STI (Prioritization)	14	Southwestern RPO	R-5841B	Not Funded	Т	NOT FUNDED	\$6,400,000	NOT FUNDED	\$300,000	NOT FUNDED	\$102,800,000	NOT FUNDED		\$109,500,000	
SWAIN	SR 1321 (BRYSON WALK), SR 1336 (DEPOT STREET)	NCDOT	SR 1323 (SLOPE STREET) TO SR 1336 (DEEP CREEK ROAD). IMPROVE INTERSECTIONS.	0.73	Highway	STI (Prioritization)	14	Southwestern RPO	R-5843	Division 14	Т					2022	\$3,629,000			\$3,629,000	UNDER CONSTRUCTION.
CLAY, CHEROKEE	US 64	NCDOT	US 64 BUSINESS WEST OF HAYESVILLE TO EAST OF NC 141. WIDEN TO FOUR-LANES DIVIDED.	8.86	Highway	STI (Prioritization)	14	Southwestern RPO	R-5847	Not Funded	Т	NOT FUNDED	\$32,000,000	NOT FUNDED	\$6,000,000	NOT FUNDED	\$95,901,000	NOT FUNDED		\$133,901,000	WORK FOR B-5911 INCLUDED.
CHEROKEE	US 19/129	NCDOT	GEORGIA STATE LINE TO US 64. MODERNIZE ROADWAY TO INCLUDE ADDITIONAL PAVED SHOULDERS AND REALIGNMENT TO IMPROVE ROADWAY GEOMETRY.	3.8	Highway	STI (Prioritization)	14	Southwestern RPO	R-5861	Division 14	BGLT5, T	2022	\$11,400,000	2022	\$1,100,000	2024	\$64,199,000			\$76,699,000	RIGHT-OF-WAY IN PROGRESS.
CLAY	US 64 BUSINESS	NCDOT	US 64 TO SR 1307 (MAIN STREET). UPGRADE ROADWAY.	1.19	Highway	STI (Prioritization)	14	Southwestern RPO	R-5863	Division 14	Т	2022	\$4,200,000			2025	\$10,500,000			\$14,700,000	RIGHT-OF-WAY IN PROGRESS.
POLK	US 74	NCDOT	NC 108 INTERCHANGE. IMPROVE INTERCHANGE.	1	Highway	STI (Prioritization)	14	Foothills RPO	R-5873	Statewide Mobility	NHP			FUNDED FOR PRELIMINARY ENGINEERING ONL	\$200,000	FUNDED FOR PRELIMINARY ENGINEERING ONLY	\$3,200,000			\$3,400,000	
JACKSON	US 64	NCDOT	NC 107 INTERSECTION. IMPROVE INTERSECTION.	0.5	Highway	STI (Prioritization)	14	Southwestern RPO	R-5881	Region G	T	2028	\$14,900,000	2028	\$800,000	2030	\$6,701,000			\$22,401,000	
TRANSYLVANIA	US 64 (SOUTH BROAD STREET)	NCDOT	US 64 BUSINESS (SOUTH CALDWELL STREET), SR 1116 (NORTH COUNTRY CLUB ROAD) INTERSECTION. IMPROVE INTERSECTION ALIGNMENT.	0.5	Highway	STI (Prioritization)	14	Land-of-Sky RPO	R-5882	Not Funded	Т	NOT FUNDED	\$4,400,000	NOT FUNDED	\$1,200,000	NOT FUNDED	\$1,900,000	NOT FUNDED		\$7,500,000	
JACKSON	US 74 (GREAT SMOKEY MOUNTAINS EXPRESSWAY)	NCDOT	US 441 GATEWAY INTERCHANGE TO SR 1391 (WEST PINEY MOUNTAIN ROAD). MODERNIZE ROADWAY, INCLUDING REPLACEMENT OF BRIDGE 490043 OVER THE TUCKASEGEE RIVER.	2.81	Highway	STI (Prioritization)	14	Southwestern RPO	R-5907	Division 14	BGLT5	2028	\$3,500,000	2028	\$200,000	2030	\$19,900,000			\$23,600,000	
CHEROKEE	US 19/US 74/ US 129	NCDOT	US 64 TO SR 1689 (CASINO PARKWAY). MODERNIZE ROADWAY.	3.22	Highway	STI (Prioritization)	14	Southwestern RPO	R-5908	Division 14	BGLT5	FUNDED FOR PRELIMINARY ENGINEERING ONLY	\$2,000,000	FUNDED FOR PRELIMINARY ENGINEERING ONL		FUNDED FOR PRELIMINARY ENGINEERING ONLY	\$16,001,000			\$18,871,000	
TRANSYLVANIA	US 178	NCDOT	SR 1156 (MAIN STREET) IN ROSMAN TO SR 1133 (MIDDLEFORK ROAD) MODERNIZE ROADWAY.	1.95	Highway	STI (Prioritization)	14	Land-of-Sky RPO	R-5919	Division 14	BGLT5	FUNDED FOR PRELIMINARY ENGINEERING ONLY	\$710,000	FUNDED FOR PRELIMINARY ENGINEERING ONL	\$280,000	FUNDED FOR PRELIMINARY ENGINEERING ONLY	\$22,400,000			\$23,390,000	
CHEROKEE, MACON	US 74	NCDOT	SR 1393 (WAKEFIELD ROAD) TO SR 1310 (WAYAH ROAD). WIDEN TO MULTI-LANES.	8.89	Highway	STI (Prioritization)	14	Southwestern RPO	R-5920	Not Funded	BGLT5	NOT FUNDED	\$20,000,000	NOT FUNDED	\$1,000,000	NOT FUNDED	\$71,998,000	NOT FUNDED		\$92,998,000	
HAYWOOD	US 276 (JONATHAN CREEK)	NCDOT	US 19 TO I-40 UPGRADE. MODERNIZE ROADWAY.	5.87	Highway	STI (Prioritization)	14	Land-of-Sky RPO, French Broad River MPO	R-5921	Division 14	BGANY	2023	\$8,400,000	2023	\$3,200,000	2024	\$38,500,000			\$50,100,000	RIGHT-OF-WAY IN PROGRESS.
CLAY	US 64	NCDOT	NC 175 TO SR 1349 (OLD HWY 64 EAST). WIDEN TO MULTI-LANE.	5.49	Highway	STI (Prioritization)	14	Southwestern RPO	R-5922	Not Funded	BGLT5	NOT FUNDED	\$3,700,000	NOT FUNDED	\$2,700,000	NOT FUNDED	\$39,700,000	NOT FUNDED		\$46,100,000	
BUNCOMBE,	NC 191 (BREVARD ROAD)	NCDOT	NC 280 TO NC 112 (SARDIS ROAD). WIDEN TO MULTI-	9.1	Highway	STI (Prioritization)	13, 14	French Broad River MPO	U-3403												
HENDERSON BUNCOMBE,	NC 191 (BREVARD ROAD - OLD		LANES. NC 280 (BOYLSTON HIGHWAY) TO SR 3498 (LEDBETTER	+ +						Not E	Т	NOT EUNDED	¢0.000.000	NOT FUNDED		NOT FUNDED	¢47.700.000	NOT FUNDED		\$20.700.000	
HENDERSON	HAYWOOD ROAD) US 23 BUSINESS (SOUTH MAIN	NCDOT	ROAD). SR 1164 (HYATT CREEK ROAD) TO US 276 (PIGEON	+ +	Highway	STI (Prioritization)	13, 14	French Broad River MPO	U-3403A	Not Funded		NOT FUNDED	\$9,000,000			NOT FUNDED	\$17,700,000	NOT FUNDED		\$26,700,000	
HAYWOOD	STREET)	NCDOT	STREET). WIDEN TO MULTI-LANES.	2.09	Highway	STI (Prioritization)	14	French Broad River MPO	U-4712	Division 14	T	2027	\$27,100,000	2027	\$4,800,000	2030	\$25,501,000			\$57,401,000	
MACON	US 441 BUSINESS	NCDOT	US 23/US 64/US 441 TO PORTER STREET. INTERSECTION IMPROVEMENTS AT WOMAK STREET, MAPLE STREET, PORTER STREET, AND DEPOT STREET IN FRANKLIN.	1.4	Highway	STI (Prioritization)	14	Southwestern RPO	U-5604	Region G	Т					2020	\$7,080,000	2021	\$1,830,000	\$8,910,000	COMPLETE - BUILD NC BOND FUNDING: \$1.416M FOR PE, PAYBACK 2021-2035 (FY 2021 / YR 2&3 SALE); \$2.473M FOR CON, PAYBACK FY 2020-2034 (FY 2019 / YR1 SALE) \$3.019 M FOR CON, PAYBACK 2021-2035 (FY 2021 / YR 2&3 SALE).
HENDERSON	US 64	NCDOT	SR 1180 (BLYTHE STREET) TO SR 1173 (WHITE PINE DRIVE)/SR 1186 (DANIEL DRIVE). MODERNIZE ROADWAY WITH BIKE LANES AND PAVED SHOULDERS.	0.99	Highway	STI (Prioritization)	14	French Broad River MPO	U-5783	Region G	Т	2022	\$19,900,000	2022	\$3,900,000	2025	\$25,999,000			\$49,799,000	RIGHT-OF-WAY IN PROGRESS.

			BASIC PROJECT INFORMATION											FIS	CAL YEAR PROJECT PH	ASE SCHEDULED TO S	START				
COUNTY(S)	ROUTE/CITY	RESPONSIBLE AGENCY	DESCRIPTION	LENGTH (MILES)	MODE	FUNDING PROGRAM	DIVISION(S)	MPOs/RPOs	PROJECT ID	STI CATEGORY FUNDED	FUNDING SOURCE (SEE FUNDING SOURCES TAB FOR MORE INFO)	RIGHT-OF-WAY PROJECTED SCHEDULE	TOTAL REMAINING FUNDS NEEDED FOR RIGHT-OF-WAY	UTILITIES PROJECTED SCHEDULE	TOTAL REMAINING FUNDS NEEDED FOR UTILITIES	CONSTRUCTION PROJECTED SCHEDULE	TOTAL REMAINING FUNDS NEEDED FOR CONSTRUCTION	PROJECTED SCHEDULE FOR OTHER ACTIVITIES	TOTAL REMAINING FUNDS FOR OTHER ACTIVITIES	TOTAL REMAINING FUNDS NEEDED	соммент
HAYWOOD	US 276 (RUSS AVENUE)	NCDOT	US 23/74 TO US 23 BUSINESS (MAIN STREET). UPGRADE CORRIDOR.	1.06	Highway	STI (Prioritization)	14	French Broad River MPO	U-5839	Division 14	Т	2019	\$6,830,000	2020	\$750,000	2024	\$36,301,000	2020	\$3,330,000	\$47,211,000	RIGHT-OF-WAY IN PROGRESS. BUILD NC BOND FUNDING: \$2.585M FOR PRELIMINARY ENGINEERING, PAYBACK FY 2020-2034 (FY 2019 / YR 1 SALE); \$2.160M FOR ROW, PAYBACK FY 2020-2034 (FY 2019 / YR 1 SALE). TO BE LET WITH U-5888.
HENDERSON	SR 1547 (OLD AIRPORT ROAD)	NCDOT	US 25 TO MILLS GAP ROAD. WIDEN ROADWAY.	0.89	Highway	STI (Prioritization)	14	French Broad River MPO	U-5840	Division 14	Т	2020	\$855,000			2020	\$12,150,000	2020	\$1,575,000	\$14,580,000	COMPLETE. BUILD NC BOND FUNDING: \$1.221 M FOR PE, PAYBACK FY 2020-2034 (FY 2019 / YR1 SALE); \$667,196 FOR ROW, \$5.865 M FOR CON - PAYBACK FY 2020-2034 (FY 2019 / YR1 SALE); \$3.573 M FOR CON, PAYBACK 2021-2035 (FY 2021/ YR 2&3 SALE).
GRAHAM	NEW ROUTE	NCDOT	US 129 (RODNEY ORR BYPASS) TO ROBINSVILLE HIGH SCHOOL AND MIDDLE SCHOOL. CONSTRUCT NEW ROUTE INCLUDING BRIDGE OVER CHEOAH RIVER.	0.31	Highway	STI (Prioritization)	14	Southwestern RPO	U-5866	Division 14											UNDER CONSTRUCTION
HENDERSON	SR 1170 (WHITE STREET)	NCDOT	SR 1171 (WILLOW ROAD) TO US 176 (SPARTANBURG HIGHWAY). REALIGN AND EXTEND ROADWAY.	0.42	Highway	STI (Prioritization)	14	French Broad River MPO	U-5886	Division 14	Т	2023	\$18,700,000	2023	\$2,600,000	2027	\$15,101,000			\$36,401,000	RIGHT-OF-WAY IN PROGRESS. COORDINATE WITH U-6049.
HENDERSON	SR 1783 (HIGHLAND LAKE ROAD)	NCDOT	NC 225 TO US 176. UPGRADE ROADWAY.	1.07	Highway	STI (Prioritization)	14	French Broad River MPO	U-5887	Division 14	Т	2020	\$2,295,000			2021	\$7,676,000			\$9,971,000	UNDER CONSTRUCTION.
HAYWOOD	US 23 BUSINESS	NCDOT	INTERSECTION OF US 23 BUSINESS (NORTH MAIN STREET) AND WALNUT STREET. CONSTRUCT INTERSECTION IMPROVEMENTS.	0.5	Highway	STI (Prioritization)	14	French Broad River MPO	U-5888	Division 14	T					2022	\$7,022,000			\$7,022,000	UNDER CONSTRUCTION. TO BE LET WITH U- 5839.
HAYWOOD, BUNCOMBE	US 19, US 23	NCDOT	SR 1836 (CHESTNUT MOUNTAIN ROAD) TO SR 1200 (WIGGINS ROAD). UPGRADE ROADWAY.	3.85	Highway	STI (Prioritization)	13, 14	French Broad River MPO	U-6048	Division 13, 14	Т	2028	\$300,000	2028	\$700,000	2030	\$28,201,000			\$29,201,000	
HENDERSON	NC 225 (SOUTH MAIN STREET)	NCDOT	SOUTH MAIN STREET AT SOUTH KING STREET TO US 176. WIDEN BRIDGE 440143 TO 5-LANES.	0.24	Highway	STI (Prioritization)	14	French Broad River MPO	U-6049	Region G	Т	2023	\$3,400,000	2023	\$400,000	2026	\$4,000,000			\$7,800,000	RIGHT-OF-WAY IN PROGRESS. COORDINATE
HENDERSON	NC 280 (BOYLSTON HIGHWAY)	NCDOT	NC 191 (HAYWOOD ROAD) TO NC 191 (OLD HAYWOOD ROAD). CONSTRUCT ACCESS MANAGEMENT AND INTERSECTION IMPROVEMENTS.	1.09	Highway	STI (Prioritization)	14	French Broad River MPO	U-6124	Not Funded	NHP	NOT FUNDED	\$3,300,000	NOT FUNDED	\$1,800,000	NOT FUNDED	\$23,000,000	NOT FUNDED		\$28,100,000	Will 0-3600
HAYWOOD	US 276	NCDOT	SR 1134 (CRYMES COVE ROAD) AND RACCOON ROAD. INTERSECTION REALIGNMENT.	0.5	Highway	STI (Prioritization)	14	French Broad River MPO	U-6158	Division 14	Т	2028	\$500,000	2028	\$200,000	2030	\$3,101,000			\$3,801,000)
HAYWOOD	US 276 (RUSS AVENUE)	NCDOT	US 23-74 (GREAT SMOKEY MOUNTAIN EXPRESSWAY) TO US 19 (DELLWOOD ROAD). ACCESS MANAGEMENT.	1.32	Highway	STI (Prioritization)	14	French Broad River MPO	U-6159	Division 14	BG5T50	2028	\$14,500,000	2028	\$2,300,000	2030	\$13,401,000			\$30,201,000	,
HAYWOOD, JACKSON	US 23/US 74 (GREAT SMOKEY MOUNTAINS EXPRESSWAY)	NCDOT	SR 1777 (BALSAM VIEW DRIVE) TO SR 1158 (OLD BALSAM ROAD), MODERNIZE ROADWAY.	1.86	Highway	STI (Prioritization)	14	French Broad River MPO, Southwestern RPO	U-6172	Division 14											
JACKSON, HAYWOOD	US 23/US 74 (GREAT SMOKEY MOUNTAINS EXPRESSWAY)	NCDOT	BLUE RIDGE PARKWAY INTERCHANGE IMPROVEMENTS.	1	Highway	STI (Prioritization)	14	Southwestern RPO, French Broad River MPO	U-6172A	Division 14	BGLT5	FUNDED FOR PRELIMINARY ENGINEERING ONLY	\$110,000	FUNDED FOR PRELIMINARY ENGINEERING ONL	\$110,000 Y	FUNDED FOR PRELIMINARY ENGINEERING ONLY	\$1,700,000			\$1,920,000	
HAYWOOD, JACKSON	US 23/US 74 (GREAT SMOKEY MOUNTAINS EXPRESSWAY)	NCDOT	SR 1777 (BALSAM VIEW DRIVE) TO SR 1158 (OLD BALSAM ROAD). MODERNIZE ROADWAY.	1.86	Highway	STI (Prioritization)	14	French Broad River MPO, Southwestern RPO	U-6172B	Division 14	BGANY	FUNDED FOR PRELIMINARY ENGINEERING ONLY	\$80,000	FUNDED FOR PRELIMINARY ENGINEERING ONL	\$250,000 Y	FUNDED FOR PRELIMINARY ENGINEERING ONLY	\$2,800,000			\$3,130,000	
TRANSYLVANIA	US 64	NCDOT	WEST OF NC 281 N NEAR LAKE TOXAWAY TO INDIAN CREEK. WIDENING AND REALIGNMENT.	1.44	Highway	Transition	14	Land-of-Sky RPO	R-2409C	Pre-STI (Transition)											COMPLETE
HENDERSON	NC 225 SR 1164 (ERKWOOD DRIVE)	NCDOT	NC 225/SR 1164 (ERKWOOD DRIVE)/SR 1779(SHEPHERD STREET) IN HENDERSONVILLE. IMPROVE INTERSECTION.	0.5	Highway	Transition	14	French Broad River MPO	U-5105	Pre-STI (Transition)											DIVISION PROJECT - UNDER CONSTRUCTION
HENDERSON	APPLE COUNTRY TRANSIT	APPLE COUNTRY TRANSIT	REPLACEMENT TRANSIT VEHICLE ACQUISITION	Т	Public ransportation (Transit)	Capital (Non-STI)	14	French Broad River MPO	TA-5229	Public Transit	5307, L							2020	\$60,000	\$60,000	
HENDERSON	APPLE COUNTRY TRANSIT, W. CAROLINA COMMUNITY	APPLE COUNTRY TRANSIT, W. CAROLINA COMMUNITY	SAFETY & SECURITY - MIN. 1% SET ASIDE	Т	Public ransportation (Transit)	Capital (Non-STI)	14	French Broad River MPO	TS-5101	Public Transit	5307, L							2020	\$11,000	\$11,000	FUNDS AUTHORIZED IN PROGRESS
BUNCOMBE, HAYWOOD	CITY OF ASHEVILLE	CITY OF ASHEVILLE	CITY OF ASHEVILLE ADMINISTRATIVE OVERSIGHT OF JARC PROJECTS IN THE ASHEVILLE UAZ	Т	Public ransportation (Transit)	Locally Selected	13, 14	French Broad River MPO	TM-5163	Public Transit	L							2020	\$85,000	\$85,000	
HENDERSON	APPLE COUNTRY TRANSIT	APPLE COUNTRY TRANSIT	OPERATING ASSISTANCE	Т	Public ransportation (Transit)	Miscellaneous/Other	14	French Broad River MPO	TO-6106	Public Transit	5311, L							2020	\$224,000	\$224,000	FUNDS AUTHORIZED IN PROGRESS
HENDERSON	APPLE COUNTRY TRANSIT	APPLE COUNTRY TRANSIT	ROUTINE CAPITAL - COST OF CONTRACTING	Т	Public ransportation (Transit)	Operations and Maintenance	14	French Broad River MPO	TG-4951	Public Transit	5307, L, SMAP							2020	\$1,921,000	\$1,921,000	FUNDS AUTHORIZED IN PROGRESS
HENDERSON	APPLE COUNTRY TRANSIT	APPLE COUNTRY TRANSIT	ADMINISTRATION	Т	Public ransportation (Transit)	Operations and Maintenance	14	French Broad River MPO	TK-5176	Public Transit	5311, L, S							2020	\$540,000	\$540,000	FUNDS AUTHORIZED IN PROGRESS
CHEROKEE	CHEROKEE COUNTY	CHEROKEE COUNTY	ADMINISTRATION	Т	Public ransportation (Transit)	Operations and Maintenance	14	Southwestern RPO	TK-6118	Public Transit	5311, L, S							2020	\$712,000	\$712,000	FUNDS AUTHORIZED IN PROGRESS
CLAY	CLAY COUNTY	CLAY COUNTY	ADMINISTRATION	Т	Public ransportation (Transit)	Operations and Maintenance	14	Southwestern RPO	TK-6120	Public Transit	5311, L, S							2020	\$704,000	\$704,000	FUNDS AUTHORIZED IN PROGRESS
CHEROKEE, GRAHAM, JACKSON, SWAIN	EASTERN BAND OF CHEROKE INDIANS	EASTERN BAND OF CHEROKE INDIANS	ADMINISTRATION	Т	Public ransportation (Transit)	Operations and Maintenance	14	Southwestern RPO	TK-6127	Public Transit	5311, L, S							2020	\$464,000	\$464,000	FUNDS AUTHORIZED IN PROGRESS
JACKSON	JACKSON COUNTY	JACKSON COUNTY	ADMINISTRATION	Т	Public ransportation (Transit) Public	Operations and Maintenance	14	Southwestern RPO	TK-6137	Public Transit	5311, L, S							2020	\$752,000	\$752,000	FUNDS AUTHORIZED IN PROGRESS
MACON	MACON COUNTY	MACON COUNTY	ADMINISTRATION	Т	ransportation (Transit)	Operations and Maintenance	14	Southwestern RPO	TK-6142	Public Transit	5311, L, S							2020	\$764,000	\$764,000	FUNDS AUTHORIZED IN PROGRESS

			BASIC PROJECT INFORMATION	ı										FISC	CAL YEAR PROJECT PH	ASE SCHEDULED TO S	TART				
COUNTY(S)	ROUTE/CITY	RESPONSIBLE AGENCY	DESCRIPTION	LENGTH (MILES)	MODE	FUNDING PROGRAM	DIVISION(S)	MPOs/RPOs	PROJECT ID	STI CATEGORY FUNDED	FUNDING SOURCE (SEE FUNDING SOURCES TAB FOR MORE INFO)	RIGHT-OF-WAY PROJECTED SCHEDULE	TOTAL REMAINING FUNDS NEEDED FOR RIGHT-OF-WAY	UTILITIES PROJECTED SCHEDULE	TOTAL REMAINING FUNDS NEEDED FOR UTILITIES	CONSTRUCTION PROJECTED SCHEDULE	TOTAL REMAINING FUNDS NEEDED FOR CONSTRUCTION	PROJECTED SCHEDULE FOR OTHER ACTIVITIES	TOTAL REMAINING FUNDS FOR OTHER ACTIVITIES	TOTAL REMAINING FUNDS NEEDED	соммент
HAYWOOD	MOUNTAIN PROJECTS, INC.	MOUNTAIN PROJECTS, INC.	ADMINISTRATION		Public Transportation (Transit)	Operations and Maintenance	14	Land-of-Sky RPO	TK-6149	Public Transit	5311, L, S							2020	\$932,000	\$932,000	FUNDS AUTHORIZED IN PROGRESS
POLK	POLK COUNTY TRANSPORTATION	POLK COUNTY TRANSPORTATION	ADMINISTRATION		Public Transportation (Transit)	Operations and Maintenance	14	Foothills RPO	TK-6155	Public Transit	5311, L, S							2020	\$736,000	\$736,000	FUNDS AUTHORIZED IN PROGRESS
SWAIN	SWAIN COUNTY FOCAL POINT ON AGING, INC.	SWAIN COUNTY FOCAL POINT ON AGING, INC.	ADMINISTRATION		Public Transportation (Transit)	Operations and Maintenance	14	Southwestern RPO	TK-6165	Public Transit	5311, L, S							2020	\$508,000	\$508,000	FUNDS AUTHORIZED IN PROGRESS
TRANSYLVANIA	TRANSYLVANIA COUNTY	TRANSYLVANIA COUNTY	ADMINISTRATION		Public Transportation (Transit)	Operations and Maintenance	14	Land-of-Sky RPO	TK-6167	Public Transit	5311, L, S							2020	\$644,000	\$644,000	FUNDS AUTHORIZED IN PROGRESS
MACON	INTEGRATED MOBILITY DIVISION		MACON COUNTY AREAS OF PERSISTENT POVERTY (AOPP) Grant		Public Transportation (Transit)	Operations and Maintenance	14	Southwestern RPO	TM-0049	Public Transit	DP, L							2024	\$525,000	\$525,000	
HENDERSON	APPLE COUNTRY TRANSIT	APPLE COUNTRY TRANSIT	PROGRAM SUPPORT.		Public Transportation (Transit)	Planning	14	French Broad River MPO	TU-0010	Public Transit	5307, L							2022	\$600,000	\$600,000	
HENDERSON	CITY OF ASHEVILLE	CITY OF ASHEVILLE	ROUTINE CAPITAL - BUS STOP SHELTERS, BENCHES, SHOP EQUIPMENT, SPARE PARTS, ENGINES, FAREBOX, SERVICE NEW TECHNOLOGY FOR SYSTEM WITH CARES 2021 FUNDING.		Public Transportation (Transit)	Routine Capital and Preventive Maintenance	14	French Broad River MPO	TG-6143	Public Transit	5307, 5311, L							2021	\$202,000	\$202,000	FUNDS AUTHORIZED IN PROGRESS
HENDERSON	APPLE COUNTRY TRANSIT	APPLE COUNTRY TRANSIT	TRANSIT ROUTINE CAPITAL COST OF CONTRACTING		Public Transportation (Transit)	Routine Capital and Preventive Maintenance	14	French Broad River MPO	TG-6181	Public Transit	5307, L							2020	\$2,856,000	\$2,856,000	
HAYWOOD	CITY OF ASHEVILLE	CITY OF ASHEVILLE	MOUNTAIN PROJECTS (HAYWOOD COUNTY) DEVIATED FIXED ROUTE CAPITAL AND CARES FUNDS.		Public Transportation (Transit)	Routine Capital and Preventive Maintenance	14	French Broad River MPO	TG-6788	Public Transit	5307, L							2020	\$448,000	\$448,000	
CHEROKEE, CLAY, GRAHAM, HAYWOOD, HENDERSON, JACKSON, MACON, POLK, SWAIN, TRANSYLVANIA	VARIOUS	NCDOT	TRAFFIC SEPARATION STUDY IMPLEMENTATION AND CLOSURES IN DIVISION 14.		Rail	Rail-Highway Grade Crossing Closure	14	Southwestern RPO, French Broad River MPO, Foothills RPO, Land-of- Sky RPO	RC-2014	Division 14											PROGRAMMED FOR PRELIMINARY ENGINEERING ONLY. INDIVIDUAL PROJECTS AND FUNDING TO BE REQUESTED IN THE FUTURE AS NEEDED.
CHEROKEE, CLAY, GRAHAM, HAYWOOD, HENDERSON, JACKSON, MACON, POLK, SWAIN, TRANSYLVANIA	VARIOUS	NCDOT	HIGHWAY-RAIL GRADE CROSSING SAFETY IMPROVEMENTS IN DIVISION 14.		Rail	Rail-Highway Grade Crossing Improvement	14	Southwestern RPO, French Broad River MPO, Foothills RPO, Land-of- Sky RPO	RX-2014	Division 14											PROGRAMMED FOR PRELIMINARY ENGINEERING ONLY. INDIVIDUAL PROJECTS AND FUNDING TO BE REQUESTED IN THE FUTURE AS NEEDED.
HAYWOOD	NC 215 (BLACKWELL DRIVE)	NCDOT	BLU CROSSING 720349K IN CANTON. CONSTRUCT SAFETY IMPROVEMENTS.	(Rail	Rail-Highway Grade Crossing Improvement	14	French Broad River MPO	RX-2014A	Division 14	RR					2026	\$345,000			\$345,000	
CHEROKEE, CLAY, GRAHAM, HAYWOOD, HENDERSON, JACKSON, MACON, POLK, SWAIN, TRANSYLVANIA	VARIOUS	NCDOT	HIGHWAY-RAIL GRADE CROSSING SAFETY IMPROVEMENTS IN DIVISION 14.		Rail	Rail-Highway Grade Crossing Improvement	14	Southwestern RPO, French Broad River MPO, Foothills RPO, Land-of- Sky RPO	RX-2414												PROGRAMMED FOR PRELIMINARY ENGINEERING ONLY. INDIVIDUAL PROJECTS AND FUNDING TO BE REQUESTED IN THE FUTURE AS NEEDED.
SWAIN	SR 1176 (WHITTIER DEPOT ROAD)	NCDOT	GSM CROSSING 720218G IN WHITTIER. IMPROVE HIGHWAY-RAIL GRADE CROSSING SAFETY.	0.5	Rail	Rail-Highway Grade	14	Southwestern RPO	RX-2414F	Division 14	RR					2026	\$400,000			\$400,000	



		•	BASIC PROJECT INFORMATION											FISC	AL YEAR PROJECT PHA	ASE SCHEDULED TO ST	TART				
COUNTY(S)	ROUTE/CITY	RESPONSIBLE AGENCY	DESCRIPTION	LENGTH (MILES)	MODE	FUNDING PROGRAM	DIVISION(S)	MPOs/RPOs	PROJECT ID	STI CATEGORY FUNDED	FUNDING SOURCE (SEE FUNDING SOURCES TAB FOR MORE INFO)	RIGHT-OF-WAY PROJECTED SCHEDULE	TOTAL REMAINING FUNDS NEEDED FOR RIGHT-OF-WAY	UTILITIES PROJECTED SCHEDULE	TOTAL REMAINING FUNDS NEEDED FOR UTILITIES	CONSTRUCTION PROJECTED SCHEDULE	TOTAL REMAINING FUNDS NEEDED FOR CONSTRUCTION	PROJECTED SCHEDULE FOR OTHER ACTIVITIES	TOTAL REMAINING FUNDS FOR OTHER ACTIVITIES	TOTAL REMAINING FUNDS NEEDED	COMMENT
STATEWIDE	VARIOUS	NCDOT	ROADWAY IMPROVEMENTS FOR BICYCLE SAFETY ON STATE AND LOCAL DESIGNATED BIKE ROUTES.		Bike & Ped	Other	99	STATEWIDE PROJECT	EB-4411												IN PROGRESS
STATEWIDE	VARIOUS	NCDOT	SAFE ROUTES TO SCHOOL EDUCATION.		Bike & Ped	Other	99	STATEWIDE PROJECT	EB-6033	Division 99											IN PROGRESS
STATEWIDE	VARIOUS	NCDOT	RAILS TO TRAILS PROGRAM		Bike & Ped	Other	99	STATEWIDE PROJECT	EB-6037	Division 99											LOCAL FUNDS REPRESENT LOCAL MATCH FOR RIGHT-OF-WAY AND CONSTRUCTION OF TRAILS BY LOCAL GOVERNMENTS.
STATEWIDE	VARIOUS		NATIONAL RECREATIONAL TRAILS.		Bike & Ped	Other	99	STATEWIDE PROJECT	M-0510	Division 99	TA					2020	\$19,200,000			\$19,200,000	IN PROGRESS
STATEWIDE	VARIOUS	NCDOT	SAFE ROUTES TO SCHOOL PROGRAM. EDUCATIONAL, TRAINING AND OTHER NON- INFRASTRUCTURE NEEDS.		Bike & Ped	Other	99	STATEWIDE PROJECT	SR-5000	Division 99											IN PROGRESS
STATEWIDE	VARIOUS	NCDOT	SAFE ROUTES TO SCHOOL PROGRAM. PROJECTS TO IMPROVE SAFETY, REDUCE TRAFFIC, FUEL CONSUMPTION AND AIR POLLUTION IN VICINITY OF SCHOOLS.	ı	Bike & Ped	Other	99	STATEWIDE PROJECT	SR-5001	Division 99											IN PROGRESS - \$200,800 IN STPDA FUNDS ALLOCATED TO SR-5001C
STATEWIDE	VARIOUS	NCDOT	STATEWIDE PEDESTRIAN FACILITIES PROGRAM.		Bike & Ped	Pre-STI (Historic)	99	STATEWIDE PROJECT	EB-3314	Pre-STI (Transition)											UNDER CONSTRUCTION
STATEWIDE	VARIOUS	NCDOT	SIDEWALK PROGRAM IN ALL FOURTEEN HIGHWAY DIVISIONS.		Bike & Ped	Pre-STI (Historic)	99	STATEWIDE PROJECT	ER-2971	Pre-STI (Transition)											IN PROGRESS - \$182,000 IN STPDA FUNDS ALLOCATED TO ER-2971E
STATEWIDE	VARIOUS	NCDOT	BRIDGE REPLACEMENT PROGRAM - UNPROGRAMMED BALANCE		Highway	Bridges	99	STATEWIDE PROJECT	B-8888	Division 99	BGOFF					2022	\$0				
STATEWIDE	VARIOUS	NCDOT	BRIDGE REPLACEMENT PROGRAM - UNPROGRAMMED BALANCE		Highway	Bridges	99	STATEWIDE PROJECT	B-8888DIV	Division 99	BFP					2022	\$0				
STATEWIDE	VARIOUS	NCDOT	BRIDGE REPLACEMENT PROGRAM - UNPROGRAMMED BALANCE		Highway	Bridges	99	STATEWIDE PROJECT	B-8888REG	Region SW	BFP					2022	\$0				
STATEWIDE	VARIOUS	NCDOT	BRIDGE REPLACEMENT PROGRAM - UNPROGRAMMED BALANCE		Highway	Bridges	99	STATEWIDE PROJECT	B-8888SW	Statewide Mobility	BFP					2022	\$0				
STATEWIDE	VARIOUS	NCDOT	BRIDGE INSPECTION PROGRAM.		Highway	Bridges	99	STATEWIDE PROJECT	B-9999	iviobility											IN PROGRESS
STATEWIDE STATEWIDE	VARIOUS VARIOUS	NCDOT NCDOT	BRIDGE INSPECTION PROGRAM. BRIDGE INSPECTION PROGRAM.		Highway	Bridges	99 99	STATEWIDE PROJECT STATEWIDE PROJECT	B-9999DIV B-9999REG	Division 99	BG BG							2020 2020	\$7,200,000 \$7,200,000		
STATEWIDE	VARIOUS	NCDOT	BRIDGE INSPECTION PROGRAM. BRIDGE INSPECTION PROGRAM.		Highway Highway	Bridges Bridges	99	STATEWIDE PROJECT	B-9999REG B-9999SW	Region SW Statewide	BG BG							2020	\$9,600,000	\$9,600,000	
STATEWIDE	VARIOUS	NCDOT	ESTABLISH BRIDGE MANAGEMENT SYSTEM.		Highway	Bridges	99	STATEWIDE PROJECT	BK-5100	Mobility Division 99											IN PROGRESS
STATEWIDE	VARIOUS	NCDOT	DECK PRESERVATION AT 15 SELECTED LOCATIONS.		Highway	Bridges	99	STATEWIDE PROJECT	BK-5101	Division 99											UNDER CONSTRUCTION
STATEWIDE	VARIOUS	NCDOT	BRIDGE PAINTING AT 19 SELECTED LOCATIONS.		Highway	Bridges	99	STATEWIDE PROJECT	BK-5102	Division 99											IN PROGRESS
STATEWIDE STATEWIDE	VARIOUS VARIOUS	NCDOT NCDOT	BRIDGE PRESERVATION ISSUES AT SELECTED SITES. BRIDGE PRESERVATION ISSUES AT SELECTED SITES.		Highway	Bridges	99 99	STATEWIDE PROJECT STATEWIDE PROJECT	BP-5500 BP-5500DIV	Division 00											
STATEWIDE	VARIOUS	NCDOT	BRIDGE PRESERVATION ISSUES AT SELECTED SITES. BRIDGE PRESERVATION ISSUES AT SELECTED SITES.		Highway Highway	Bridges Bridges	99	STATEWIDE PROJECT	BP-5500DIV	Division 99 Region SW											
STATEWIDE	VARIOUS	NCDOT	BRIDGE PRESERVATION ISSUES AT SELECTED SITES.		Highway	Bridges	99	STATEWIDE PROJECT	BP-5500SW	Statewide Mobility											
STATEWIDE	VARIOUS	NCDOT	BRIDGE REPLACEMENT PROGRAM - UNPROGRAMMED BALANCE		Highway	Bridges	99	STATEWIDE PROJECT	HB-8888	Division 99	BGOFF					2024	\$353,413,000			\$353,413,000	
STATEWIDE	VARIOUS	NCDOT	BRIDGE REPLACEMENT PROGRAM - UNPROGRAMMED BALANCE		Highway	Bridges	99	STATEWIDE PROJECT	HB-8888DIV	Division 99	BFP					2024	\$155,544,000			\$155,544,000	
STATEWIDE	VARIOUS	NCDOT	BRIDGE REPLACEMENT PROGRAM - UNPROGRAMMED BALANCE		Highway	Bridges	99	STATEWIDE PROJECT	HB-8888REG	Region SW	BFP					2024	\$155,544,000			\$155,544,000	
STATEWIDE	VARIOUS	NCDOT	BRIDGE REPLACEMENT PROGRAM - UNPROGRAMMED BALANCE		Highway	Bridges	99	STATEWIDE PROJECT	HB-8888SW	Statewide Mobility	BFP					2024	\$207,391,000			\$207,391,000	1
STATEWIDE	VARIOUS	NCDOT	BRIDGE INSPECTION PROGRAM INSPECTIONS.		Highway	Bridges	99	STATEWIDE PROJECT	HB-9999A												
STATEWIDE	VARIOUS	NCDOT	BRIDGE INSPECTION PROGRAM INSPECTIONS.		Highway	Bridges	99	STATEWIDE PROJECT	HB-9999ADIV	Division 99	T							2021	\$117,000,000	\$117,000,000	
STATEWIDE	VARIOUS	NCDOT	BRIDGE INSPECTION PROGRAM INSPECTIONS.		Highway	Bridges	99	STATEWIDE PROJECT	HB-9999AREG	Region SW	Т							2021	\$117,000,000	\$117,000,000	
STATEWIDE	VARIOUS	NCDOT	BRIDGE INSPECTION PROGRAM INSPECTIONS.		Highway	Bridges	99	STATEWIDE PROJECT	HB-9999ASW	Statewide Mobility	Т							2021	\$156,000,000	\$156,000,000	
STATEWIDE	VARIOUS	NCDOT	BRIDGE INSPECTION PROGRAM STRUCTURE INVENTORY AND APPRAISAL.		Highway	Bridges	99	STATEWIDE PROJECT	HB-9999B												
STATEWIDE	VARIOUS	NCDOT	BRIDGE INSPECTION PROGRAM STRUCTURE INVENTORY AND APPRAISAL.		Highway	Bridges	99	STATEWIDE PROJECT	HB-9999BDIV	Division 99	Т							2021	\$9,000,000	\$9,000,000	
STATEWIDE	VARIOUS	NCDOT	BRIDGE INSPECTION PROGRAM ANALYSIS.	1	Highway	Bridges	99	STATEWIDE PROJECT	HB-9999C	Divi-1 00	<u> </u>		1		 			2024	644 700 000	044 700 000	<u> </u>
STATEWIDE STATEWIDE	VARIOUS VARIOUS	NCDOT NCDOT	BRIDGE INSPECTION PROGRAM ANALYSIS. BRIDGE INSPECTION PROGRAM ANALYSIS.	+	Highway Highway	Bridges Bridges	99 99	STATEWIDE PROJECT STATEWIDE PROJECT	HB-9999CDIV HB-9999CREG	Division 99 Region SW	T T							2021 2021	\$11,700,000 \$11,700,000		
STATEWIDE	VARIOUS	NCDOT	BRIDGE INSPECTION PROGRAM ANALYSIS.		Highway	Bridges	99	STATEWIDE PROJECT	HB-9999CSW	Statewide Mobility	Т							2021	\$15,600,000		
STATEWIDE	VARIOUS	<u> </u>	MUNICIPAL BRIDGE INSPECTION PROGRAM.		Highway	Bridges	99	STATEWIDE PROJECT	HM-9999	Exempt	BGOFF							2024	\$14,000,000	\$14,000,000	
STATEWIDE	VARIOUS	NCDOT	SCOUR EVALUATION PROGRAM OF EXISTING BRIDGES.		Highway	Bridges	99	STATEWIDE PROJECT	M-0379	Division 99											IN PROGRESS
STATEWIDE	VARIOUS	NCDOT	MUNICIPAL BRIDGE INSPECTION PROGRAM.		Highway	Bridges	99	STATEWIDE PROJECT	M-0414												
STATEWIDE	VARIOUS	NCDOT	STORM WATER RUNOFF. RESEARCH, DESIGN, CONSTRUCT, MAINTAIN AND MONITOR STORM WATER DRAINAGE FROM 50 BRIDGES OVER WATERWAYS. (HB 2346, SECTION 25.18)		Highway	Bridges	99	STATEWIDE PROJECT	M-0418	Division 99											under construction
STATEWIDE	VARIOUS	NCDOT	INTERSTATE MAINTENANCE PROGRAM - UNPROGRAMMED BALANCE		Highway	Interstate Maintenance	99	STATEWIDE PROJECT	НІ-9999	Statewide Mobility	NHPIM					2028	\$760,210,000			\$760,210,000	
STATEWIDE	VARIOUS	NCDOT	CONSTRUCTION OF ELECTRIC VEHICLE SUPPLY EQUIPMENT ALONG NORTH CAROLINA'S ALTERNATIVE CORRIDORS AND NEVI PLANNING.		Highway	National Electric Vehicle Infrastructure	99	STATEWIDE PROJECT	HV-0001	Division 99	NEVI							2023	\$1,221,000	\$1,221,000	
STATEWIDE	VARIOUS	NCDOT	NATIONAL ELECTRIC VEHICLE INFRASTRUCTURE PROGRAM (NEVI) - UNPROGRAMMED BALANCE.		Highway	National Electric Vehicle Infrastructure	99	STATEWIDE PROJECT	HV-9999	Division 99	NEVI					2023	\$271,079,000			\$271,079,000	
STATEWIDE	VARIOUS	NCDOT	PROGRAM (NEVI) - UNPROGRAMMED BALANCE. DEPARTMENT OF MOTOR VEHICLES (DMV), VEHICLE EMISSION COMPLIANCE SYSTEM. UPGRADE NORTH CAROLINA'S MOTOR VEHICLE EMISSIONS INSPECTION AND MAINTENANCE (I/M) PROGRAM.		Highway	Other	99	STATEWIDE PROJECT	C-3600	Exempt											IN PROGRESS BY DEPARTMENT OF MOTOR VEHICLES

			BASIC PROJECT INFORMATION	N									FIS	CAL YEAR PROJECT PH	ASE SCHEDULED TO S	START				
COUNTY(S)	ROUTE/CITY	RESPONSIBLE AGENCY	DESCRIPTION	LENGTH MODE (MILES)	FUNDING PROGRAM	DIVISION(S)	MPOs/RPOs	PROJECT ID	STI CATEGORY FUNDED	FUNDING SOURCE (SEE FUNDING SOURCES TAB FOR MORE INFO)	RIGHT-OF-WAY PROJECTED SCHEDULE	TOTAL REMAINING FUNDS NEEDED FOR RIGHT-OF-WAY	UTILITIES PROJECTED SCHEDULE	TOTAL REMAINING FUNDS NEEDED FOR UTILITIES	CONSTRUCTION PROJECTED SCHEDULE	TOTAL REMAINING FUNDS NEEDED FOR CONSTRUCTION	PROJECTED SCHEDULE FOR OTHER ACTIVITIES	TOTAL REMAINING FUNDS FOR OTHER ACTIVITIES	TOTAL REMAINING FUNDS NEEDED	COMMENT
STATEWIDE	NORTH CAROLINA STATE UNIVERSITY	NORTH CAROLINA STATE UNIVERSITY	NORTH CAROLINA STATE UNIVERSITY SOLAR CENTER CLEAN TRANSPORTATION PROGRAM. DEVELOP AND ADMINISTER A SEVEN YEAR CLEAN FUEL-ADVANCED TECHNOLOGY REBATE PROGRAM IN ALL CMAQ ELIGIBLE COUNTIES TO REDUCE EMISSIONS.	Highway	Other	99	STATEWIDE PROJECT	C-4902	Exempt											IN PROGRESS BY NORTH CAROLINA STATE UNIVERSITY
STATEWIDE	NORTH CAROLINA STATE UNIVERSITY	NORTH CAROLINA STATE UNIVERSITY	PHASE 2 OF IMPLEMENTATION	Highway	Other	99	STATEWIDE PROJECT	C-4902A	Exempt											
STATEWIDE	VARIOUS	NCDOT	STATEWIDE CMAQ PROJECTS TO IMPROVE AIR QUALITY WITHIN NONATTAINMENT AND MAINTENANCE AREAS.	Highway	Other	99	STATEWIDE PROJECT	C-5600	Exempt											
STATEWIDE	VARIOUS	NORTH CAROLINA CLEAN ENERGY TECHNOLOGY CENTER	NORTH CAROLINA CLEAN ENERGY TECHNOLOGY CENTER CONDUCT A CLEAN-FUEL ADVANCED TECHNOLOGY OUTREACH AND AWARENESS PROGRAM, INCLUDING EMISSIONS. REDUCING SUB-AWARDS, IN ALL CMAQELIGIBLE COUNTIES.	Highway	Other	99	STATEWIDE PROJECT	C-5702	Exempt											
STATEWIDE	VARIOUS	NORTH CAROLINA CLEAN ENERGY TECHNOLOGY CENTER	NORTH CAROLINA CLEAN ENERGY TECHNOLOGY CENTER CONDUCT A CLEAN-FUEL ADVANCED TECHNOLOGY OUTREACH AND AWARENESS PROGRAM IN ALL CMAQ-ELIGIBLE COUNTIES.	R. Highway	Other	99	STATEWIDE PROJECT	C-5702A	Exempt											IN PROGRESS
STATEWIDE	VARIOUS	NORTH CAROLINA CLEAN ENERGY TECHNOLOGY CENTER	NORTH CAROLINA CLEAN ENERGY TECHNOLOGY CENTER EMISSIONS-REDUCING SUB-AWARDS IN ALL CMAQ- ELIGIBLE COUNTIES.	R. Highway	Other	99	STATEWIDE PROJECT	C-5702B	Exempt											IN PROGRESS
STATEWIDE	VARIOUS	NORTH CAROLINA CLEAN ENERGY TECHNOLOGY CENTER	NORTH CAROLINA CLEAN ENERGY TECHNOLOGY CENTER EMISSIONS-REDUCING SUB-AWARDS IN ALL CMAQ-ELIGIBLE COUNTIES.	R. Highway	Other	99	STATEWIDE PROJECT	C-5702C	Exempt											
STATEWIDE	VARIOUS	NORTH CAROLINA CLEAN ENERGY TECHNOLOGY CENTER	NORTH CAROLINA CLEAN ENERGY TECHNOLOGY CENTER CONDUCT A CLEAN-FUEL ADVANCED TECHNOLOGY OUTREACH AND AWARENESS PROGRAM IN ALL CMAQELIGIBLE COUNTIES.	R. Highway	Other	99	STATEWIDE PROJECT	C-5702D	Exempt	CMAQ, L							2022	\$9,093,000	\$9,093,000	
STATEWIDE	VARIOUS	NORTH CAROLINA CLEAN ENERGY TECHNOLOGY CENTER	NORTH CAROLINA CLEAN ENERGY TECHNOLOGY CENTER EMISSIONS-REDUCING SUB-AWARDS IN ALL CMAQ- ELIGIBLE COUNTIES.	R. Highway	Other	99	STATEWIDE PROJECT	C-5702E	Exempt	CMAQ, L							2022	\$5,584,000	\$5,584,000	
STATEWIDE	VARIOUS	NCDOT	VEGETATION MANAGEMENT - CLEAR ZONE IMPROVEMENT AND LANDSCAPING STATEWIDE.	Highway	Other	99	STATEWIDE PROJECT	ER-5600	Division 99	STPE					2022	\$9,000,000			\$9,000,000	IN PROGRESS
STATEWIDE	STATEWIDE TRAFFIC OPERATIONS	NCDOT	IMPLEMENT STATEWIDE TRAFFIC OPERATIONS ACTIVITIES SUCH AS TRAFFIC MANAGEMENT CENTERS, TRAVELER INFORMATION, INTELLIGENT TRANSPORTATION SYSTEM (ITS), AND TRAFFIC INCIDENT AND EVENT MANAGEMENT.		Other	99	STATEWIDE PROJECT	HO-0010	Statewide Mobility											
STATEWIDE	STATEWIDE TRAFFIC OPERATIONS	NCDOT	IMPLEMENT STATEWIDE TRAFFIC OPERATIONS ACTIVITIE SUCH AS TRAFFIC MANAGEMENT CENTERS, TRAVELER INFORMATION, INTELLIGENT TRANSPORTATION SYSTEM (ITS), AND TRAFFIC INCIDENT AND EVENT MANAGEMEN ACROSS THE ENTIRE STATE.	IS Highway	Other	99	STATEWIDE PROJECT	HO-0010B	Exempt	CMAQ, S(M)							2024	\$93,220,000	\$93,220,000	
STATEWIDE	VARIOUS	NCDOT	PHOTOGRAMMETRY, PRELIMINARY ENGINEERING FOR MISCELLANEOUS PROJECTS	Highway	Other	99	STATEWIDE PROJECT	M-0219	Statewide Mobility											
STATEWIDE	VARIOUS	NCDOT	PHOTOGRAMMETRY, PRELIMINARY ENGINEERING FOR MISCELLANEOUS PROJECTS	Highway	Other	99	STATEWIDE PROJECT	M-0219DIV	Division 99	T							2020	\$1,200,000	\$1,200,000	
STATEWIDE	VARIOUS	NCDOT	PHOTOGRAMMETRY, PRELIMINARY ENGINEERING FOR MISCELLANEOUS PROJECTS	Highway	Other	99	STATEWIDE PROJECT	M-0219REG	Region SW	T							2020	\$1,200,000	\$1,200,000	
STATEWIDE	VARIOUS	NCDOT	PHOTOGRAMMETRY, PRELIMINARY ENGINEERING FOR MISCELLANEOUS PROJECTS	Highway	Other	99	STATEWIDE PROJECT	M-0219SW	Statewide Mobility	T							2020	\$1,600,000	\$1,600,000	
STATEWIDE	VARIOUS	NCDOT	TECHNICAL SERVICES, PRELIMINARY ENGINEERING FOR MISCELLANEOUS PROJECTS.	Highway	Other	99	STATEWIDE PROJECT	M-0360												IN PROGRESS
STATEWIDE	VARIOUS	NCDOT	TECHNICAL SERVICES, PRELIMINARY ENGINEERING FOR MISCELLANEOUS PROJECTS.	Highway	Other	99	STATEWIDE PROJECT	M-0360DIV	Division 99	T							2020	\$1,200,000	\$1,200,000	
STATEWIDE	VARIOUS	NCDOT	TECHNICAL SERVICES, PRELIMINARY ENGINEERING FOR MISCELLANEOUS PROJECTS.	Highway	Other	99	STATEWIDE PROJECT	M-0360REG	Region SW	Т							2020	\$1,200,000	\$1,200,000	
STATEWIDE	VARIOUS	NCDOT	TECHNICAL SERVICES, PRELIMINARY ENGINEERING FOR MISCELLANEOUS PROJECTS.	Highway	Other	99	STATEWIDE PROJECT	M-0360SW	Statewide Mobility	Ŧ							2020	\$1,600,000	\$1,600,000	
STATEWIDE	VARIOUS	NCDOT	STATEWIDE GEOTECHNICAL STUDIES AND INVESTIGATIONS PROJECT TO COVER NON-PROJECT SPECIFIC WORK. STATEWIDE GEOTECHNICAL STUDIES AND	Highway	Other	99	STATEWIDE PROJECT	M-0376	,											IN PROGRESS
STATEWIDE	VARIOUS	NCDOT	STATEWIDE GEOTECHNICAL STUDIES AND INVESTIGATIONS PROJECT TO COVER NON-PROJECT SPECIFIC WORK.	Highway	Other	99	STATEWIDE PROJECT	M-0376DIV	Division 99	Т							2020	\$4,320,000	\$4,320,000	
STATEWIDE	VARIOUS	NCDOT	STATEWIDE GEOTECHNICAL STUDIES AND INVESTIGATIONS PROJECT TO COVER NON-PROJECT SPECIFIC WORK. STATEWIDE GEOTECHNICAL STUDIES AND	Highway	Other	99	STATEWIDE PROJECT	M-0376REG	Region SW	Т							2020	\$4,320,000	\$4,320,000	
STATEWIDE	VARIOUS	NCDOT	INVESTIGATIONS PROJECT TO COVER NON-PROJECT SPECIFIC WORK.	Highway	Other	99	STATEWIDE PROJECT	M-0376SW	Statewide Mobility	Т							2020	\$5,670,000	\$5,670,000	
STATEWIDE	VARIOUS	NCDOT	STRUCTURE DESIGN, PRELIMINARY ENGINEERING FOR MISCELLANEOUS PROJECTS.	Highway	Other	99	STATEWIDE PROJECT	M-0391												IN PROGRESS
STATEWIDE	VARIOUS	NCDOT	STRUCTURE DESIGN, PRELIMINARY ENGINEERING FOR MISCELLANEOUS PROJECTS.	Highway	Other	99	STATEWIDE PROJECT	M-0391DIV	Division 99	T							2020	\$1,920,000	\$1,920,000	
STATEWIDE	VARIOUS	NCDOT	STRUCTURE DESIGN, PRELIMINARY ENGINEERING FOR MISCELLANEOUS PROJECTS.	Highway	Other	99	STATEWIDE PROJECT	M-0391REG	Region SW	Т							2020	\$1,920,000	\$1,920,000	
STATEWIDE	VARIOUS	NCDOT	STRUCTURE DESIGN, PRELIMINARY ENGINEERING FOR MISCELLANEOUS PROJECTS.	Highway	Other	99	STATEWIDE PROJECT	M-0391SW	Statewide Mobility	Т							2020	\$2,560,000	\$2,560,000	
STATEWIDE	VARIOUS	NCDOT	HYDRAULICS, PRELIMINARY ENGINEERING FOR MISCELLANEOUS PROJECTS.	Highway	Other	99	STATEWIDE PROJECT	M-0392												IN PROGRESS
STATEWIDE	VARIOUS	NCDOT	HYDRAULICS, PRELIMINARY ENGINEERING FOR MISCELLANEOUS PROJECTS.	Highway	Other	99	STATEWIDE PROJECT	M-0392DIV	Division 99	Т							2020	\$768,000	\$768,000	

May 2024 SW-2

			BASIC PROJECT INFORMATION											FISC	CAL YEAR PROJECT PH	ASE SCHEDULED TO S	TART				
COUNTY(S)	ROUTE/CITY	RESPONSIBLE AGENCY	DESCRIPTION	LENGTH (MILES)	MODE	FUNDING PROGRAM	DIVISION(S)	MPOs/RPOs	PROJECT ID	STI CATEGORY FUNDED	FUNDING SOURCE (SEE FUNDING SOURCES TAB FOR MORE INFO)	RIGHT-OF-WAY PROJECTED SCHEDULE	TOTAL REMAINING FUNDS NEEDED FOR RIGHT-OF-WAY	UTILITIES PROJECTED SCHEDULE	TOTAL REMAINING FUNDS NEEDED FOR UTILITIES	CONSTRUCTION PROJECTED SCHEDULE	TOTAL REMAINING FUNDS NEEDED FOR CONSTRUCTION	PROJECTED SCHEDULE FOR OTHER ACTIVITIES	TOTAL REMAINING FUNDS FOR OTHER ACTIVITIES	TOTAL REMAINING FUNDS NEEDED	COMMENT
STATEWIDE	VARIOUS	NCDOT	HYDRAULICS, PRELIMINARY ENGINEERING FOR MISCELLANEOUS PROJECTS.		Highway	Other	99	STATEWIDE PROJECT	M-0392REG	Region SW	Т							2020	\$768,000	\$768,000	
STATEWIDE	VARIOUS	NCDOT	HYDRAULICS, PRELIMINARY ENGINEERING FOR MISCELLANEOUS PROJECTS.		Highway	Other	99	STATEWIDE PROJECT	M-0392SW	Statewide Mobility	Т							2020	\$1,024,000	\$1,024,000	
STATEWIDE	VARIOUS	NCDOT	STATEWIDE LANDSCAPE PLANS FOR STIP CONSTRUCTION PROJECTS.		Highway	Other	99	STATEWIDE PROJECT	M-0451												
STATEWIDE	VARIOUS	NCDOT	STATEWIDE LANDSCAPE PLANS FOR STIP CONSTRUCTION PROJECTS.		Highway	Other	99	STATEWIDE PROJECT	M-0451DIV	Division 99	Т							2020	\$336,000	\$336,000	
STATEWIDE	VARIOUS	NCDOT	STATEWIDE LANDSCAPE PLANS FOR STIP CONSTRUCTION PROJECTS.		Highway	Other	99	STATEWIDE PROJECT	M-0451REG	Region SW	Т							2020	\$336,000	\$336,000	
STATEWIDE	VARIOUS	NCDOT	STATEWIDE LANDSCAPE PLANS FOR STIP CONSTRUCTION PROJECTS.		Highway	Other	99	STATEWIDE PROJECT	M-0451SW	Statewide Mobility	Т							2020	\$448,000	\$448,000	
STATEWIDE	VARIOUS	NCDOT	TOLLING/FINANCIAL FEASIBILITY STUDIES.		Highway	Other	99	STATEWIDE PROJECT	M-0452	Statewide Mobility	Т							2020	\$3,200,000	\$3,200,000	
STATEWIDE	VARIOUS	NCDOT	STATEWIDE PROJECT DEVELOPMENT AND ENVIRONMENTAL ANALYSIS, PRELIMINARY ENGINEERING FOR MISCELLANEOUS PROJECTS.	i .	Highway	Other	99	STATEWIDE PROJECT	M-0479												
STATEWIDE	VARIOUS	NCDOT	STATEWIDE PROJECT DEVELOPMENT AND ENVIRONMENTAL ANALYSIS, PRELIMINARY ENGINEERING FOR ATLAS SAP INTEGRATION PROJECT.	i	Highway	Other	99	STATEWIDE PROJECT	M-0479A												
STATEWIDE	VARIOUS	NCDOT	STATEWIDE PROJECT DEVELOPMENT AND ENVIRONMENTAL ANALYSIS, PRELIMINARY ENGINEERING FOR ATLAS SAP INTEGRATION PROJECT.	i	Highway	Other	99	STATEWIDE PROJECT	M-0479ADIV	Division 99	т							2020	\$7,200,000	\$7,200,000	
STATEWIDE	VARIOUS	NCDOT	STATEWIDE PROJECT DEVELOPMENT AND ENVIRONMENTAL ANALYSIS, PRELIMINARY ENGINEERING FOR ATLAS SAP INTEGRATION PROJECT.	i	Highway	Other	99	STATEWIDE PROJECT	M-0479AREG	Region SW	т							2020	\$7,200,000	\$7,200,000	
STATEWIDE	VARIOUS	NCDOT	STATEWIDE PROJECT DEVELOPMENT AND ENVIRONMENTAL ANALYSIS, PRELIMINARY ENGINEERING FOR ATLAS SAP INTEGRATION PROJECT.	i	Highway	Other	99	STATEWIDE PROJECT	M-0479ASW	Statewide Mobility	Т							2020	\$9,600,000	\$9,600,000	
STATEWIDE	VARIOUS	NCDOT	STATEWIDE PROJECT DEVELOPMENT AND ENVIRONMENTAL ANALYSIS, PRELIMINARY ENGINEERING FOR ATLAS ENVIRONMENTAL ANALYSIS UNIT GROUPS.	i i	Highway	Other	99	STATEWIDE PROJECT	M-0479B												
STATEWIDE	VARIOUS	NCDOT	STATEWIDE PROJECT DEVELOPMENT AND ENVIRONMENTAL ANALYSIS, PRELIMINARY ENGINEERING FOR ATLAS ENVIRONMENTAL ANALYSIS UNIT GROUPS.	i i	Highway	Other	99	STATEWIDE PROJECT	M-0479BDIV	Division 99	Т							2020	\$2,400,000	\$2,400,000	
STATEWIDE	VARIOUS	NCDOT	STATEWIDE PROJECT DEVELOPMENT AND ENVIRONMENTAL ANALYSIS, PRELIMINARY ENGINEERING FOR ATLAS ENVIRONMENTAL ANALYSIS UNIT GROUPS.	i i	Highway	Other	99	STATEWIDE PROJECT	M-0479BREG	Region SW	т							2020	\$2,400,000	\$2,400,000	
STATEWIDE	VARIOUS	NCDOT	STATEWIDE PROJECT DEVELOPMENT AND ENVIRONMENTAL ANALYSIS, PRELIMINARY ENGINEERING FOR ATLAS ENVIRONMENTAL ANALYSIS UNIT GROUPS.	i i	Highway	Other	99	STATEWIDE PROJECT	M-0479BSW	Statewide Mobility	Т							2020	\$3,200,000	\$3,200,000	
STATEWIDE	VARIOUS	NCDOT	STATEWIDE PROJECT DEVELOPMENT AND ENVIRONMENTAL ANALYSIS, PRELIMINARY ENGINEERING FOR MISCELLANEOUS PROJECTS.	i	Highway	Other	99	STATEWIDE PROJECT	M-0479DIV	Division 99	т							2020	\$24,000,000	\$24,000,000	
STATEWIDE	VARIOUS	NCDOT	STATEWIDE PROJECT DEVELOPMENT AND ENVIRONMENTAL ANALYSIS, PRELIMINARY ENGINEERING FOR MISCELLANEOUS PROJECTS.	i	Highway	Other	99	STATEWIDE PROJECT	M-0479REG	Region SW	Т							2020	\$24,000,000	\$24,000,000	
STATEWIDE	VARIOUS	NCDOT	STATEWIDE PROJECT DEVELOPMENT AND ENVIRONMENTAL ANALYSIS, PRELIMINARY ENGINEERING FOR MISCELLANEOUS PROJECTS. FEDERAL STATE TRANSPORTATION INNOVATION COUNCIL		Highway	Other		STATEWIDE PROJECT	M-0479SW	Statewide Mobility	т							2020	\$32,000,000		
STATEWIDE	VARIOUS	NCDOT	(STIC) INCENTIVE FUNDED PROJECTS		Highway	Other	99	STATEWIDE PROJECT	M-0482	Exempt	DP, S(M)							2023	\$500,000	\$500,000 DP	FUNDS REPRESENT FEDERAL STIC FUNDS.
STATEWIDE	various	NCDOT	TRANSPORTATION PROGRAM MANAGEMENT UNIT (TPMU) OVERSIGHT FOR LOCALLY-ADMINISTERED PROJECTS INCLUDING PREPARATION OF AGREEMENTS AND FUNDING AUTHORIZATION REQUESTS.		Highway	Other	99	STATEWIDE PROJECT	M-0505	Division 99	Т							2020	\$4,800,000	\$4,800,000	
STATEWIDE	VARIOUS	NCDOT	RIGHT-OF-WAY BRANCH, REVIEW OF LOCAL PUBLIC AGENCY (LPA) PROJECTS BY THE APPRAISAL SECTION.		Highway	Other	99	STATEWIDE PROJECT	M-0515	Division 99	Т	2020	\$4,000,000							\$4,000,000	
STATEWIDE	VARIOUS	NCDOT	TRANSPORTATION PLANNING BRANCH, TRAFFIC FORECASTING FOR MISCELLANEOUS PROJECTS.		Highway	Other	99	STATEWIDE PROJECT	M-0521											IN I	PROGRESS
STATEWIDE	VARIOUS	NCDOT	TRANSPORTATION PLANNING BRANCH, TRAFFIC FORECASTING FOR MISCELLANEOUS PROJECTS ON THE DIVISION TIER.		Highway	Other	99	STATEWIDE PROJECT	M-0521DIV	Division 99	Т							2020	\$100,000	\$100,000	
STATEWIDE	VARIOUS	NCDOT	TRANSPORTATION PLANNING BRANCH, TRAFFIC FORECASTING FOR MISCELLANEOUS PROJECTS ON THE REGIONAL TIER.		Highway	Other	99	STATEWIDE PROJECT	M-0521REG	Region SW	Т							2020	\$100,000	\$100,000	
STATEWIDE	VARIOUS	NCDOT	TRANSPORTATION PLANNING BRANCH, TRAFFIC FORECASTING FOR MISCELLANEOUS PROJECTS ON THE STATEWIDE TIER.		Highway	Other	99	STATEWIDE PROJECT	M-0521SW	Statewide Mobility	Т							2020	\$100,000	\$100,000	
STATEWIDE	VARIOUS	NCDOT	HYDRAULICS, PRELIMINARY ENGINEERING FOR THE HIGHWAY FLOODPLAIN PROGRAM (HFP) TO FACILITATE FEDERAL EMERGENCY MANAGEMENT AGENCY (FEMA) AND NATIONAL FLOOD INSURANCE PROGRAM (NFIP) COMPLIANCE AND FLOOD RESILIENCE.		Highway	Other	99	STATEWIDE PROJECT	M-0534											IN I	PROGRESS

			BASIC PROJECT INFORMATION	N									FISC	CAL YEAR PROJECT PHA	ASE SCHEDULED TO S	START				
COUNTY(S)	ROUTE/CITY	RESPONSIBLE AGENCY	DESCRIPTION	LENGTH MODE	FUNDING PROGRAM	DIVISION(S)	MPOs/RPOs	PROJECT ID	STI CATEGORY FUNDED	FUNDING SOURCE (SEE FUNDING SOURCES TAB FOR	RIGHT-OF-WAY PROJECTED SCHEDULE	TOTAL REMAINING FUNDS NEEDED FOR	UTILITIES PROJECTED SCHEDULE	TOTAL REMAINING FUNDS NEEDED FOR UTILITIES	CONSTRUCTION PROJECTED SCHEDULE	TOTAL REMAINING FUNDS NEEDED FOR	PROJECTED SCHEDULE FOR OTHER ACTIVITIES	TOTAL REMAINING FUNDS FOR OTHER ACTIVITIES	TOTAL REMAINING FUNDS NEEDED	COMMENT
										MORE INFO)		RIGHT-OF-WAY				CONSTRUCTION				
STATEWIDE	VARIOUS	NCDOT	PRELIMINARY ENGINEERING FOR THE HIGHWAY FLOODPLAIN PROGRAM (HFP) TO FACILITATE FEDERAL EMERGENCY MANAGEMENT AGENCY (FEMA) AND NATIONAL FLOOD INSURANCE PROGRAM (NFIP) COMPLIANCE AND FLOOD RESILIENCE.	Highway	Other	99	STATEWIDE PROJECT	M-0534DIV	Division 99	Т							2020	\$9,600,000	\$9,600,000	
STATEWIDE	various	NCDOT	PRELIMINARY ENGINEERING FOR THE HIGHWAY FLOODPLAIN PROGRAM (HFP) TO FACILITATE FEDERAL EMERGENCY MANAGEMENT AGENCY (FEMA) AND NATIONAL FLOOD INSURANCE PROGRAM (NFIP) COMPLIANCE AND FLOOD RESILIENCE.	Highway	Other	99	STATEWIDE PROJECT	M-0534REG	Region SW	Т							2020	\$9,600,000	\$9,600,000	
STATEWIDE	VARIOUS	NCDOT	PRELIMINARY ENGINEERING FOR THE HIGHWAY FLOODPLAIN PROGRAM (HFP) TO FACILITATE FEDERAL EMERGENCY MANAGEMENT AGENCY (FEMA) AND NATIONAL FLOOD INSURANCE PROGRAM (NFIP) COMPLIANCE AND FLOOD RESILIENCE.	Highway	Other	99	STATEWIDE PROJECT	M-0534SW	Statewide Mobility	Т							2020	\$12,800,000	\$12,800,000	
STATEWIDE	VARIOUS	NCDOT	ENVIRONMENTAL MITIGATION AND MINIMIZATION.	Highway	Other	99	STATEWIDE PROJECT	M-0539												
STATEWIDE	VARIOUS	NCDOT	ENVIRONMENTAL MITIGATION AND MINIMIZATION.	Highway	Other	99	STATEWIDE PROJECT	M-0539DIV	Division 99	Т							2020	\$43,200,000	\$43,200,000	
STATEWIDE	VARIOUS	NCDOT	ENVIRONMENTAL MITIGATION AND MINIMIZATION.	Highway	Other	99	STATEWIDE PROJECT	M-0539REG	Region SW	Т							2020	\$43,200,000	\$43,200,000	
STATEWIDE	VARIOUS	NCDOT	ENVIRONMENTAL MITIGATION AND MINIMIZATION.	Highway	Other	99	STATEWIDE PROJECT	M-0539SW	Statewide Mobility	Т							2020	\$57,600,000	\$57,600,000	
STATEWIDE	VARIOUS	NCDOT	ROADWAY DESIGN - OPEN ROADS DESIGNER (ORD)	Highway	Other	99	STATEWIDE PROJECT	M-0552A	Widdility											
STATEWIDE	VARIOUS	NCDOT	TRANING AND DEVELOPMENT. ROADWAY DESIGN - OPEN ROADS DESIGNER (ORD) TRANING AND DEVELOPMENT.	Highway	Other	99	STATEWIDE PROJECT	M-0552ADIV	Division 99	Т							2022	\$750,000	\$750,000	
STATEWIDE	VARIOUS	NCDOT	TRANING AND DEVELOPMENT. ROADWAY DESIGN - OPEN ROADS DESIGNER (ORD)	Highway	Other	99	STATEWIDE PROJECT	M-0552AREG	Region SW	Т							2022	\$750,000	\$750,000	
STATEWIDE	VARIOUS	NCDOT	TRANING AND DEVELOPMENT. ROADWAY DESIGN - OPEN ROADS DESIGNER (ORD)	Highway	Other	99	STATEWIDE PROJECT	M-0552ASW	Statewide	Т							2022	\$1,000,000	\$1,000,000	
STATEWIDE	VARIOUS	NCDOT	TRANING AND DEVELOPMENT. ROADWAY DESIGN - TRAINING AND DEVELOPMENT FOR		Other	99	STATEWIDE PROJECT	M-0552B	Mobility											
STATEWIDE	VARIOUS	NCDOT	MISCELLANEOUS PROJECTS. ROADWAY DESIGN - TRAINING AND DEVELOPMENT FOR		Other	99	STATEWIDE PROJECT	M-0552BDIV	Division 99	Т							2022	\$924,000	\$924,000	
STATEWIDE	VARIOUS	NCDOT	MISCELLANEOUS PROJECTS. ROADWAY DESIGN - TRAINING AND DEVELOPMENT FOR		Other	99	STATEWIDE PROJECT	M-0552BREG	Region SW	Т							2022	\$924,000	\$924,000	
STATEWIDE	VARIOUS	NCDOT	MISCELLANEOUS PROJECTS. ROADWAY DESIGN - TRAINING AND DEVELOPMENT FOR		Other	99	STATEWIDE PROJECT	M-0552BSW	Statewide	т							2022	\$1,232,000	\$1,232,000	
STATEWIDE	VARIOUS	NCDOT	MISCELLANEOUS PROJECTS. DIGITAL DELIVERY INITIATIVE.	Highway Highway	Other	99	STATEWIDE PROJECT	M-0552C	Mobility	1							2022	\$1,232,000	\$1,232,000	
STATEWIDE STATEWIDE	VARIOUS VARIOUS	NCDOT NCDOT	DIGITAL DELIVERY INITIATIVE. DIGITAL DELIVERY INITIATIVE.	Highway Highway	Other Other	99 99	STATEWIDE PROJECT STATEWIDE PROJECT	M-0552CDIV M-0552CREG	Division 99 Region SW	T T							2023 2023	\$150,000 \$150,000	\$150,000 \$150,000	
STATEWIDE	VARIOUS	NCDOT	DIGITAL DELIVERY INITIATIVE.	Highway	Other	99	STATEWIDE PROJECT	M-0552CSW	Statewide Mobility	Т							2023	\$200,000	\$200,000	
STATEWIDE	VARIOUS		TECHNICAL SERVICES. PRELIMINARY ENGINEERING FOR MISCELLANEOUS PROJECTS.	Highway	Other	99	STATEWIDE PROJECT	M-0553A	iviobility											·
STATEWIDE	VARIOUS	NCDOT	INTEGRATED PROJECT DELIVERY.	Highway	Other	99	STATEWIDE PROJECT	M-0553ADIV	Exempt	Т							2022	\$4,350,000		
STATEWIDE STATEWIDE	VARIOUS VARIOUS	NCDOT NCDOT	INTEGRATED PROJECT DELIVERY. INTEGRATED PROJECT DELIVERY.	Highway Highway	Other Other	99 99	STATEWIDE PROJECT STATEWIDE PROJECT	M-0553AREG M-0553ASW	Exempt Exempt	T T							2022 2022	\$4,350,000 \$5,800,000	\$4,350,000 \$5,800,000	
STATEWIDE	VARIOUS		TECHNICAL SERVICES. PRELIMINARY ENGINEERING FOR		Other	99	STATEWIDE PROJECT	M-0553B										70,000,000	70,000,000	
STATEWIDE	VARIOUS	NCDOT	MISCELLANEOUS PROJECTS. TRAINING AND SPECIAL PROJECTS.	Highway	Other	99	STATEWIDE PROJECT	M-0553BDIV	Exempt	T							2022	\$3,000,000	\$3,000,000	<u> </u>
STATEWIDE	VARIOUS	NCDOT	TRAINING AND SPECIAL PROJECTS.	Highway		99	STATEWIDE PROJECT	M-0553BREG	Exempt	T							2022	\$3,000,000	\$3,000,000	
STATEWIDE	VARIOUS	NCDOT	TRAINING AND SPECIAL PROJECTS. NCDOT MITIGATION ORDER TO DIVISION OF MITIGATION	Highway N	Other	99	STATEWIDE PROJECT	M-0553BSW	Exempt	T							2022	\$4,000,000	\$4,000,000	
STATEWIDE	VARIOUS	NCDOT	SERVICES (DMS).	Highway	Other	99	STATEWIDE PROJECT	M-0554												
STATEWIDE	VARIOUS	NCDOT	NCDOT MITIGATION ORDER TO DIVISION OF MITIGATION SERVICES (DMS).	Highway	Other	99	STATEWIDE PROJECT	M-0554DIV	Division 99	T							2022	\$105,000,000	\$105,000,000	
STATEWIDE	VARIOUS	NCDOT	NCDOT MITIGATION ORDER TO DIVISION OF MITIGATION SERVICES (DMS).	Highway	Other	99	STATEWIDE PROJECT	M-0554REG	Region SW	Т							2022	\$105,000,000	\$105,000,000	
STATEWIDE	VARIOUS	NCDOT	NCDOT MITIGATION ORDER TO DIVISION OF MITIGATION SERVICES (DMS).	N Highway	Other	99	STATEWIDE PROJECT	M-0554SW	Statewide Mobility	Т							2022	\$140,000,000	\$140,000,000	
STATEWIDE	VARIOUS	NCDOT	UTILITY ENCROACHMENT AND ADMINISTRATIVE ACTIVITIES.	Highway	Other	99	STATEWIDE PROJECT	M-0555												
STATEWIDE	VARIOUS	NCDOT	UTILITY ENCROACHMENT AND ADMINISTRATIVE ACTIVITIES.	Highway	Other	99	STATEWIDE PROJECT	M-0555DIV	Division 99	Т			2023	\$1,365,000					\$1,365,000	
STATEWIDE	VARIOUS	NCDOT	UTILITY ENCROACHMENT AND ADMINISTRATIVE ACTIVITIES.	Highway	Other	99	STATEWIDE PROJECT	M-0555REG	Region SW	Т			2023	\$1,365,000					\$1,365,000	
STATEWIDE	VARIOUS	NCDOT	UTILITY ENCROACHMENT AND ADMINISTRATIVE ACTIVITIES.	Highway	Other	99	STATEWIDE PROJECT	M-0555SW	Statewide Mobility	T			2023	\$1,820,000					\$1,820,000	
STATEWIDE	STATEWIDE	NCDOT	PROTECT FORMULA PLANNING FUNDING FOR RESILIENCE PROGRAM.	E Highway	Other	99	STATEWIDE PROJECT	M-0557												
STATEWIDE	STATEWIDE	NCDOT	HAZARD CHARACTERIZATION AND WARNING TOOLS.	Highway	Other	99	STATEWIDE PROJECT	M-0557A	Statewide Mobility	PROTCT							2023	\$3,360,000	\$3,360,000	
STATEWIDE	STATEWIDE	NCDOT	HAZARD CORRIDOR VULNERABILITY ASSESSMENTS.	Highway	Other	99	STATEWIDE PROJECT	M-0557B	Statewide Mobility	PROTCT							2023	\$1,400,000	\$1,400,000	
STATEWIDE	STATEWIDE	NCDOT	GEOTECHNICAL ASSET MANAGEMENT (GAM) DATABASE AND LANDSLIDE MITIGATION PLANNING	Highway	Other	99	STATEWIDE PROJECT	M-0557C	Statewide Mobility	PROTCT							2023	\$2,240,000	\$2,240,000	
STATEWIDE	STATEWIDE		PROTECT FORMULA PLANNING FUNDING FOR RESILIENCE PROGRAM.	E Highway	Other	99	STATEWIDE PROJECT	M-0563												
STATEWIDE	STATEWIDE	NCDOT	HAZARD CHARACTERIZATION AND WARNING TOOLS.	Highway	Other	99	STATEWIDE PROJECT	M-0563A	Statewide Mobility	PROTCT							2023	\$3,360,000	\$3,360,000	
STATEWIDE	STATEWIDE	NCDOT	HAZARD CORRIDOR VULNERABILITY ASSESSMENTS.	Highway	Other	99	STATEWIDE PROJECT	M-0563B	Statewide	PROTCT							2023	\$1,400,000	\$1,400,000	
-	1	1			1	1			Mobility		<u> </u>		<u> </u>	1	<u> </u>			,,,,,,,,,,	,	

			BASIC PROJECT INFORMATION	1									FISC	CAL YEAR PROJECT PH	ASE SCHEDULED TO S	TART				
COUNTY(S)	ROUTE/CITY	RESPONSIBLE AGENCY	DESCRIPTION	LENGTH MODE	FUNDING PROGRAM	DIVISION(S)	MPOs/RPOs	PROJECT ID	STI CATEGORY FUNDED	FUNDING SOURCE (SEE FUNDING SOURCES TAB FOR MORE INFO)	RIGHT-OF-WAY PROJECTED SCHEDULE	TOTAL REMAINING FUNDS NEEDED FOR RIGHT-OF-WAY	UTILITIES PROJECTED SCHEDULE	TOTAL REMAINING FUNDS NEEDED FOR UTILITIES	CONSTRUCTION PROJECTED SCHEDULE	TOTAL REMAINING FUNDS NEEDED FOR CONSTRUCTION	PROJECTED SCHEDULE FOR OTHER ACTIVITIES	TOTAL REMAINING FUNDS FOR OTHER ACTIVITIES	TOTAL REMAINING FUNDS NEEDED	COMMENT
STATEWIDE	STATEWIDE	NCDOT	GEOTECHNICAL ASSET MANAGEMENT (GAM) DATABASE AND LANDSLIDE MITIGATION PLANNING	Highway	Other	99	STATEWIDE PROJECT	M-0563C	Statewide Mobility	PROTCT							2023	\$2,240,000	\$2,240,000	
STATEWIDE	STATEWIDE	NCDOT	RESILIENCE PROGRAM REPORTING, MANAGEMENT AND SUPPORT	Highway	Other	99	STATEWIDE PROJECT	M-0563E	Statewide Mobility	PROTCT							2024	\$850,000	\$850,000	
STATEWIDE	STATEWIDE	NCDOT	ADVANCED RIGHT-OF-WAY ACQUISITION ACCOUNT. REVOLVING ACCOUNT TO FUND ADVANCED RIGHT-OF- WAY ACQUISITION. FUNDS TO BE REPAID FROM THE STIP PROJECT AT THE TIME THE PROJECT IS FUNDED.	P Highway	Other	99	STATEWIDE PROJECT	M-556	,											
STATEWIDE	VARIOUS	NCDOT	ASPHALT MATERIALS TESTING LABORATORIES CORRECTIVE ACTION PLAN FOR GROUNDWATER CLEAN- UP AT 54 SITES.	Highway	Other	99	STATEWIDE PROJECT	R-4073												IN PROGRESS
STATEWIDE	VARIOUS	NCDOT	NPDES PERMIT, RETROFIT FOURTEEN SITES PER YEAR TO PROTECT WATER QUALITY.	Highway	Other	99	STATEWIDE PROJECT	R-4436												IN PROGRESS
STATEWIDE	VARIOUS	NCDOT	NPDES PERMIT, RETROFIT FOURTEEN SITES PER YEAR TO PROTECT WATER QUALITY - DIVISION CATEGORY.	Highway	Other	99	STATEWIDE PROJECT	R-4436DIV	Division 99	BG					2020	\$900,000			\$900,000	IN PROGRESS
STATEWIDE	VARIOUS	NCDOT	NPDES PERMIT, RETROFIT FOURTEEN SITES PER YEAR TO PROTECT WATER QUALITY - REGIONAL CATEGORY.	Highway	Other	99	STATEWIDE PROJECT	R-4436REG	Region SW	BG					2020	\$900,000			\$900,000	IN PROGRESS
STATEWIDE	VARIOUS	NCDOT	NPDES PERMIT, RETROFIT FOURTEEN SITES PER YEAR TO PROTECT WATER QUALITY - STATEWIDE CATEGORY.	Highway	Other	99	STATEWIDE PROJECT	R-4436SW	Statewide Mobility	BG					2020	\$1,200,000			\$1,200,000	IN PROGRESS
STATEWIDE	VARIOUS	FHWA	FEDERAL LANDS TRANSPORTATION PROGRAM (FLTP) AND EMERGENCY RELIEF FOR FEDERALLY OWNED ROADS (ERFO). ROAD AND BRIDGE IMPROVEMENTS TO BE CONSTRUCTED ON TRANSPORTATION FACILITIES THAT ARE OWNED BY THE FEDERAL GOVERNMENT THAT PROVIDE ACCESS TO FEDERAL LANDS.	D Highway	Other	99	STATEWIDE PROJECT	R-5753	Exempt	ERFO, FLTP					2020	\$90,255,000			\$90,255,000	PROGRAM IN PROGRESS
STATEWIDE	VARIOUS	FHWA	FEDERAL TRIBAL TRANSPORTATION PROGRAM (FTTP). ROAD AND BRIDGE IMPROVEMENTS TO BE CONSTRUCTED ON TRANSPORTATION FACILITIES THAT ARE OWNED BY THE FEDERAL GOVERNMENT THAT PROVIDE ACCESS TO TRIBAL LANDS.	Highway	Other	99	STATEWIDE PROJECT	R-5966	Exempt	FTTP					2024	\$18,307,000			\$18,307,000	PROGRAM IN PROGRESS
STATEWIDE	VARIOUS	NCDOT	NPDES PERMIT, RETROFIT FOURTEEN SITES PER YEAR TO PROTECT WATER QUALITY.	Highway	Other	99	STATEWIDE PROJECT	R-5968												
STATEWIDE	VARIOUS	NCDOT	NPDES PERMIT, RETROFIT FOURTEEN SITES PER YEAR TO PROTECT WATER QUALITY - DIVISION CATEGORY.	Highway	Other	99	STATEWIDE PROJECT	R-5968DIV	Division 99	BGANY					2020	\$14,400,000			\$14,400,000	IN PROGRESS
STATEWIDE	VARIOUS	NCDOT	NPDES PERMIT, RETROFIT FOURTEEN SITES PER YEAR TO PROTECT WATER QUALITY - REGIONAL CATEGORY.	Highway	Other	99	STATEWIDE PROJECT	R-5968REG	Region SW	BGANY					2020	\$14,400,000			\$14,400,000	IN PROGRESS
STATEWIDE	VARIOUS	NCDOT	NPDES PERMIT, RETROFIT FOURTEEN SITES PER YEAR TO PROTECT WATER QUALITY - STATEWIDE CATEGORY.	Highway	Other	99	STATEWIDE PROJECT	R-5968SW	Statewide Mobility	BGANY					2020	\$19,200,000			\$19,200,000	IN PROGRESS
STATEWIDE	VARIOUS	NCDOT	ENVIRONMENTAL MITIGATION AND MINIMIZATION.	Highway	Other	99	STATEWIDE PROJECT	R-9999WM												IN PROGRESS
STATEWIDE	VARIOUS	NCDOT	ENVIRONMENTAL MITIGATION AND MINIMIZATION.	Highway	Other	99	STATEWIDE PROJECT	R-9999WMDIV	Division 99	NHP, T							2020	\$300,000	\$300,000	
STATEWIDE	VARIOUS	NCDOT	ENVIRONMENTAL MITIGATION AND MINIMIZATION.	Highway	Other	99	STATEWIDE PROJECT	R- 9999WMRFG	Region SW	NHP, T							2020	\$300,000	\$300,000	
STATEWIDE	VARIOUS	NCDOT	ENVIRONMENTAL MITIGATION AND MINIMIZATION.	Highway	Other	99	STATEWIDE PROJECT	R-9999WMSW	Statewide Mobility	NHP, T							2020	\$400,000	\$400,000	
STATEWIDE	VARIOUS	NCDOT	VULNERABLE ROAD USER PEDESTRIAN / BICYCLE	Highway	Safety	99	STATEWIDE PROJECT	HS-2015	Mobility											
STATEWIDE	VARIOUS	NCDOT	IMPROVEMENT PROGRAM. VULNERABLE ROAD USER PEDESTRIAN / BICYCLE	Highway	Safety	99	STATEWIDE PROJECT	HS-2015DIV	Division 99	VRU					2023	\$14,205,000			\$14,205,000	
STATEWIDE	VARIOUS	NCDOT	IMPROVEMENT PROGRAM. VULNERABLE ROAD USER PEDESTRIAN / BICYCLE	Highway	Safety	99	STATEWIDE PROJECT	HS-2015REG	Region SW	VRU					2023	\$14,205,000			\$14,205,000	
STATEWIDE	VARIOUS	NCDOT	IMPROVEMENT PROGRAM. VULNERABLE ROAD USER PEDESTRIAN / BICYCLE	Highway	Safety	99	STATEWIDE PROJECT	HS-2015SW	Statewide	VRU					2023	\$18,940,000			\$18,940,000	
STATEWIDE	VARIOUS	NCDOT	IMPROVEMENT PROGRAM. SIGNAL RETIMING AND SIGNAL OPERATIONS SOFTWARE		Safety	99	STATEWIDE PROJECT	HS-2420	Mobility	*****					2023	ψ10,340,000			ψ10,340,000	
			TO IMPROVE SAFETY. SIGNAL RETIMING AND SIGNAL OPERATIONS SOFTWARE	Highway					Division 00	т							2025	£40.750.000	Φ40 750 CC	
STATEWIDE	VARIOUS	NCDOT	TO IMPROVE SAFETY. SIGNAL RETIMING AND SIGNAL OPERATIONS SOFTWARE	Highway	Safety	99	STATEWIDE PROJECT	HS-2420DIV	Division 99								2025	\$12,750,000		
STATEWIDE	VARIOUS	NCDOT	TO IMPROVE SAFETY. SIGNAL RETIMING AND SIGNAL OPERATIONS SOFTWARE	Highway	Safety	99	STATEWIDE PROJECT	HS-2420REG	Region SW Statewide	Т							2024	\$15,300,000	\$15,300,000	
STATEWIDE	VARIOUS	NCDOT	TO IMPROVE SAFETY. SAFETY MANAGEMENT PROGRAM, PROJECT	Highway	Safety	99	STATEWIDE PROJECT	HS-2420SW	Mobility	Т							2024	\$20,400,000	\$20,400,000	
STATEWIDE	VARIOUS	NCDOT	IDENTIFICATION, ANALYSIS AND PRELIMINARY ENGINEERING.	Highway	Safety	99	STATEWIDE PROJECT	HS-2421												
STATEWIDE	VARIOUS	NCDOT	SAFETY MANAGEMENT PROGRAM, PROJECT IDENTIFICATION, ANALYSIS AND PRELIMINARY ENGINEERING.	Highway	Safety	99	STATEWIDE PROJECT	HS-2421DIV	Division 99	T							2024	\$24,000,000	\$24,000,000	
STATEWIDE	VARIOUS	NCDOT	SAFETY MANAGEMENT PROGRAM, PROJECT IDENTIFICATION, ANALYSIS AND PRELIMINARY ENGINEERING.	Highway	Safety	99	STATEWIDE PROJECT	HS-2421REG	Region SW	Т							2024	\$24,000,000	\$24,000,000	
STATEWIDE	VARIOUS	NCDOT	SAFETY MANAGEMENT PROGRAM, PROJECT IDENTIFICATION, ANALYSIS AND PRELIMINARY ENGINEERING.	Highway	Safety	99	STATEWIDE PROJECT	HS-2421SW	Statewide Mobility	Т							2024	\$32,000,000	\$32,000,000	
STATEWIDE STATEWIDE	VARIOUS VARIOUS	NCDOT NCDOT	HIGHWAY SYSTEM DATA COLLECTION. HIGHWAY SYSTEM DATA COLLECTION.	Highway Highway	Safety Safety	99 99	STATEWIDE PROJECT STATEWIDE PROJECT	HS-2422 HS-2422DIV	Division 99	Т							2024	\$15,000,000	\$15,000,000	
STATEWIDE	VARIOUS	NCDOT	HIGHWAY SYSTEM DATA COLLECTION.	Highway	Safety	99	STATEWIDE PROJECT	HS-2422REG	Region SW	Ť							2024	\$18,500,000		

COUNTY(S)	ROUTE/CITY	RESPONSIBLE AGENCY		ENGTH MODE	FUNDING PROGRAM	DIVISION(S)	MPOs/RPOs	PROJECT ID	STI CATEGORY FUNDED	FUNDING SOURCE (SEE FUNDING SOURCES TAB FOR MORE INFO)	RIGHT-OF-WAY PROJECTED SCHEDULE	TOTAL REMAINING FUNDS NEEDED FOR RIGHT-OF-WAY	UTILITIES PROJECTED SCHEDULE	TOTAL REMAINING FUNDS NEEDED FOR UTILITIES	CONSTRUCTION PROJECTED SCHEDULE	TOTAL REMAINING FUNDS NEEDED FOR CONSTRUCTION	PROJECTED SCHEDULE FOR OTHER ACTIVITIES		TOTAL REMAINING FUNDS NEEDED	COMMENT
TATEWIDE	VARIOUS	NCDOT	HIGHWAY SYSTEM DATA COLLECTION.	Highway	Safety	99	STATEWIDE PROJECT	HS-2422SW	Statewide Mobility	Т							2024	\$20,000,000	\$20,000,000	
TATEWIDE	VARIOUS	NCDOT	HIGHWAY SAFETY IMPROVEMENT PROGRAM - UNPROGRAMMED BALANCE	Highway	Safety	99	STATEWIDE PROJECT	HS-9999	incomey											
TATEWIDE	VARIOUS	NCDOT	HIGHWAY SAFETY IMPROVEMENT PROGRAM -	Highway	Safety	99	STATEWIDE PROJECT	HS-9999DIV	Division 99	HSIP					2024	\$224,403,000			\$224,403,000	
STATEWIDE	VARIOUS	NCDOT	UNPROGRAMMED BALANCE HIGHWAY SAFETY IMPROVEMENT PROGRAM -	Highway	Safety	99	STATEWIDE PROJECT	HS-9999REG	Region SW	HSIP					2024	\$224,453,000			\$224,453,000	
STATEWIDE	VARIOUS	NCDOT	UNPROGRAMMED BALANCE HIGHWAY SAFETY IMPROVEMENT PROGRAM -	Highway	Safety	99	STATEWIDE PROJECT	HS-9999SW	Statewide	HSIP					2024	\$299,269,000			\$299,269,000	
STATEWIDE	VARIOUS	Nebol	UNPROGRAMMED BALANCE SCHOOL TRAFFIC ANALYSIS FOR NEW, RELOCATED AND		Safety	99	STATEWIDE PROJECT	SM-6215	Mobility	11311					2024	Ψ233,203,000			Ψ233,203,000	
			EXPANDING SCHOOLS. SCHOOL TRAFFIC ANALYSIS FOR NEW, RELOCATED AND	Highway		1														
STATEWIDE	VARIOUS	NCDOT	EXPANDING SCHOOLS. SCHOOL TRAFFIC ANALYSIS FOR NEW, RELOCATED AND	Highway	Safety	99	STATEWIDE PROJECT	SM-6215DIV	Division 99	Т							2024	\$1,800,000	\$1,800,000	<u> </u>
STATEWIDE	VARIOUS	NCDOT	EXPANDING SCHOOLS. SCHOOL TRAFFIC ANALYSIS FOR NEW, RELOCATED AND	Highway	Safety	99	STATEWIDE PROJECT	SM-6215REG	Region SW Statewide	T							2024	\$1,800,000	\$1,800,000	
STATEWIDE	VARIOUS	NCDOT	EXPANDING SCHOOLS.	Highway	Safety	99	STATEWIDE PROJECT	SM-6215SW	Mobility	T							2024	\$2,400,000	\$2,400,000	<u> </u>
STATEWIDE	VARIOUS	NCDOT	HIGHWAY SYSTEM DATA COLLECTION. TRAFFIC ENGINEERING BRANCH TO PARTICIPATE IN A THREE YEAR DATA COLLECTION PROGRAM.	Highway	Safety	99	STATEWIDE PROJECT	W-5508												
STATEWIDE	VARIOUS	NCDOT	SAFETY MANAGEMENT PROGRAM, PROJECT IDENTIFICATION, ANALYSIS AND PRELIMINARY ENGINEERING.	Highway	Safety	99	STATEWIDE PROJECT	W-5517												
STATEWIDE	VARIOUS	NCDOT	SAFETY MANAGEMENT PROGRAM, PROJECT IDENTIFICATION, ANALYSIS AND PRELIMINARY ENGINEERING.	Highway	Safety	99	STATEWIDE PROJECT	W-5517DIV	Division 99											
STATEWIDE	VARIOUS	NCDOT	SAFETY MANAGEMENT PROGRAM, PROJECT IDENTIFICATION, ANALYSIS AND PRELIMINARY ENGINEERING.	Highway	Safety	99	STATEWIDE PROJECT	W-5517REG	Region SW											
STATEWIDE	VARIOUS	NCDOT	SAFETY MANAGEMENT PROGRAM, PROJECT IDENTIFICATION, ANALYSIS AND PRELIMINARY ENGINEERING.	Highway	Safety	99	STATEWIDE PROJECT	W-5517SW	Statewide Mobility											<u> </u>
STATEWIDE	VARIOUS	NCDOT	RUMBLE STRIPS, GUARDRAIL, SAFETY AND LIGHTING IMPROVEMENTS AT SELECTED LOCATIONS. RUMBLE STRIPS, GUARDRAIL, SAFETY AND LIGHTING	Highway	Safety	99	STATEWIDE PROJECT	W-5601												IN PROGRESS
STATEWIDE	VARIOUS	NCDOT	IMPROVEMENTS AT SELECTED LOCATIONS ON DIVISION CATEGORY. RUMBLE STRIPS, GUARDRAIL, SAFETY AND LIGHTING	Highway	Safety	99	STATEWIDE PROJECT	W-5601DIV	Division 99	HSIP	2021	\$68,000			2020	\$3,670,000			\$3,738,000	
STATEWIDE	VARIOUS	NCDOT	IMPROVEMENTS AT SELECTED LOCATIONS ON REGIONAL CATEGORY. RUMBLE STRIPS, GUARDRAIL, SAFETY AND LIGHTING	Highway	Safety	99	STATEWIDE PROJECT	W-5601REG	Region SW	HSIP	2021	\$68,000			2021	\$6,170,000			\$6,238,000	
STATEWIDE	VARIOUS VARIOUS	NCDOT NCDOT	IMPROVEMENTS AT SELECTED LOCATIONS ON STATWIDE CATEGORY. SIGNAL RETIMING TO IMPROVE SAFETY.	Highway	Safety Safety	99	STATEWIDE PROJECT	W-5601SW W-5700	Statewide Mobility	HSIP	2021	\$90,000			2021	\$3,360,000			\$3,450,000	IN PROGRESS
STATEWIDE	VARIOUS	NCDOT	SIGNAL RETIMING TO IMPROVE SAFETY.	Highway	Safety	99	STATEWIDE PROJECT	W-5700DIV	Division 99											IN TROUBESS
STATEWIDE STATEWIDE	VARIOUS VARIOUS	NCDOT NCDOT	SIGNAL RETIMING TO IMPROVE SAFETY. SIGNAL RETIMING TO IMPROVE SAFETY.	Highway	Safety Safety	99 99	STATEWIDE PROJECT STATEWIDE PROJECT	W-5700REG W-5700SW	Region SW Statewide											<u> </u>
TATEWIDE	VARIOUS	NCDOT	SIGNAL RETIMING AND SIGNAL OPERATIONS SOFTWARE		Safety	99	STATEWIDE PROJECT	W-5715	Mobility											
		+	TO IMPROVE SAFETY. SIGNAL RETIMING AND SIGNAL OPERATIONS SOFTWARE	Highway					B: : : 00	ucin							2020	80.400.000	*** 400 000	
STATEWIDE	VARIOUS	NCDOT	TO IMPROVE SAFETY. SIGNAL RETIMING AND SIGNAL OPERATIONS SOFTWARE	Highway	Safety	99	STATEWIDE PROJECT	W-5715DIV	Division 99	HSIP							2020	\$9,180,000	\$9,180,000	<u> </u>
STATEWIDE	VARIOUS	NCDOT	TO IMPROVE SAFETY.	Highway	Safety	99	STATEWIDE PROJECT	W-5715REG	Region SW	HSIP							2020	\$9,180,000	\$9,180,000	
STATEWIDE	VARIOUS	NCDOT	SIGNAL RETIMING AND SIGNAL OPERATIONS SOFTWARE TO IMPROVE SAFETY.	Highway	Safety	99	STATEWIDE PROJECT	W-5715SW	Statewide Mobility	HSIP							2020	\$12,240,000	\$12,240,000	<u> </u>
STATEWIDE	VARIOUS	NCDOT	SAFETY MANAGEMENT PROGRAM, PROJECT IDENTIFICATION, ANALYSIS AND PRELIMINARY ENGINEERING.	Highway	Safety	99	STATEWIDE PROJECT	W-5716												
STATEWIDE	VARIOUS	NCDOT	SAFETY MANAGEMENT PROGRAM, PROJECT IDENTIFICATION, ANALYSIS AND PRELIMINARY ENGINEERING.	Highway	Safety	99	STATEWIDE PROJECT	W-5716DIV	Division 99	HSIP							2020	\$11,250,000	\$11,250,000	
TATEWIDE	VARIOUS	NCDOT	SAFETY MANAGEMENT PROGRAM, PROJECT IDENTIFICATION, ANALYSIS AND PRELIMINARY ENGINEERING.	Highway	Safety	99	STATEWIDE PROJECT	W-5716REG	Region SW	HSIP							2020	\$11,250,000	\$11,250,000	
TATEWIDE	VARIOUS	NCDOT	SAFETY MANAGEMENT PROGRAM, PROJECT IDENTIFICATION, ANALYSIS AND PRELIMINARY ENGINEERING.	Highway	Safety	99	STATEWIDE PROJECT	W-5716SW	Statewide Mobility	HSIP							2020	\$15,000,000	\$15,000,000	
TATEWIDE STATEWIDE	VARIOUS VARIOUS	NCDOT NCDOT	HIGHWAY SYSTEM DATA COLLECTION. HIGHWAY SYSTEM DATA COLLECTION.	Highway Highway	Safety Safety	99 99	STATEWIDE PROJECT STATEWIDE PROJECT	W-5717 W-5717DIV	Division 99	HSIP							2020	\$10,200,000	\$10,200,000	
TATEWIDE	VARIOUS	NCDOT	HIGHWAY SYSTEM DATA COLLECTION.	Highway	Safety	99	STATEWIDE PROJECT	W-5717REG	Region SW	HSIP							2020	\$10,200,000	\$10,200,000	
TATEWIDE	VARIOUS	NCDOT	HIGHWAY SYSTEM DATA COLLECTION.	Highway	Safety	99	STATEWIDE PROJECT	W-5717SW	Statewide Mobility	HSIP							2020	\$13,600,000	\$13,600,000	
STATEWIDE	VARIOUS	NCDOT	HIGHWAY SAFETY IMPROVEMENT PROGRAM BALANCE.	Highway	Safety	99	STATEWIDE PROJECT	W-9999												
STATEWIDE	VARIOUS	NCDOT	HIGHWAY SAFETY IMPROVEMENT PROGRAM BALANCE.	Highway	Safety	99	STATEWIDE PROJECT	W-9999DIV	Division 99	HSIP					2020	\$45,163,000			\$45,163,000	
STATEWIDE	VARIOUS	NCDOT	HIGHWAY SAFETY IMPROVEMENT PROGRAM BALANCE.	Highway	Safety	99	STATEWIDE PROJECT	W-9999REG	Region SW	HSIP					2020	\$55,935,000			\$55,935,000	
STATEWIDE	VARIOUS	NCDOT	HIGHWAY SAFETY IMPROVEMENT PROGRAM BALANCE.	Highway	Safety	99	STATEWIDE PROJECT	W-9999SW	Statewide Mobility	HSIP					2020	\$74,580,000			\$74,580,000	
STATEWIDE	STATEWIDE	FTA	5311 CAPITAL PROJECTS FOR RURAL AREAS	Public Transportation (Transit)	Capital (Non-STI)	99	STATEWIDE PROJECT	TA-6665	Public Transit	5311, L, S							2021	\$16,554,000	\$16,554,000	MODIFYING THE FEDERAL FUNDS RECEIVED FROM FTA ADMINISTERED BY PTD BASED O SFY21 GRANTS
TATEWIDE	STATEWIDE	FTA	5339 BUS AND BUS FACILITIES	Public Transportation (Transit)	Capital (Non-STI)	99	STATEWIDE PROJECT	TA-6666	Public Transit	5339							2021	\$6,750,000	\$6,750,000	FUNDS AUTHORIZED IN PROGRESS

May 2024 S

			BASIC PROJECT INFORMATIO	N The state of the									FIS	CAL YEAR PROJECT PH	ASE SCHEDULED TO	START				
COUNTY(S)	ROUTE/CITY	RESPONSIBLE AGENCY	DESCRIPTION	LENGTH (MILES)	FUNDING PROGRAM	DIVISION(S)	MPOs/RPOs	PROJECT ID	STI CATEGORY FUNDED	FUNDING SOURCE (SEE FUNDING SOURCES TAB FOR MORE INFO)	RIGHT-OF-WAY PROJECTED SCHEDULE	TOTAL REMAINING FUNDS NEEDED FOR RIGHT-OF-WAY	UTILITIES PROJECTED SCHEDULE	TOTAL REMAINING FUNDS NEEDED FOR UTILITIES	CONSTRUCTION PROJECTED SCHEDULE	TOTAL REMAINING FUNDS NEEDED FOR CONSTRUCTION	PROJECTED SCHEDULE FOR OTHER ACTIVITIES	TOTAL REMAINING FUNDS FOR OTHER ACTIVITIES	TOTAL REMAINING FUNDS NEEDED	COMMENT
STATEWIDE	NCDOT	NCDOT	5311 ADTAP CAPITAL FUNDING FOR RURAL TRANSIT	Public Transportation (Transit)	Capital (Non-STI)	99	STATEWIDE PROJECT	TC-0003	Public Transit	5311, L, S							2023	\$1,371,000	\$1,371,000	
STATEWIDE	STATEWIDE		5339(b) DISCRETIONARY GRANT FOR FACILITY CONSTRUCTION	Public Transportation (Transit)	Capital (Non-STI)	99	STATEWIDE PROJECT	TC-0005	Public Transit	5339, L					2022	\$2,650,000			\$2,650,000	NEW PROJECT DEVELOPED FOR FEDERAL FUNDING AWARD.
STATEWIDE	STATEWIDE	FTA	5339(b) DISCRETIONARY GRANT FOR FOR FACILITY CONSTRUCTION	Public Transportation (Transit)	Capital (Non-STI)	99	STATEWIDE PROJECT	TC-0006	Public Transit	5339, L					2021	\$1,819,000			\$1,819,000	NEW PROJECT DEVELOPED FOR FEDERAL FUNDING AWARD.
STATEWIDE	STATEWIDE	FTA	5339(b) DISCRETIONARY GRANT FOR CONSTRUCTION PROJECT	Public Transportation (Transit)	Capital (Non-STI)	99	STATEWIDE PROJECT	TC-0007	Public Transit	5339, L							2021	\$3,976,000	\$3,976,000	NEW PROJECT DEVELOPED FOR FEDERAL FUNDING AWARD.
STATEWIDE	STATEWIDE	FTA	5339(b) DISCRETIONARY GRANT FOR FACILITY CONSTRUCTION	Public Transportation (Transit)	Capital (Non-STI)	99	STATEWIDE PROJECT	TC-0008	Public Transit	5339, L							2023	\$8,325,000	\$8,325,000	NEW PROJECT DEVELOPED FOR FEDERAL FUNDING AWARD.
STATEWIDE	STATEWIDE		5339(b) DISCRETIONARY GRANT FOR FOR FACILITY CONSTRUCTION	Public Transportation (Transit)	Capital (Non-STI)	99	STATEWIDE PROJECT	TC-0010	Public Transit	5339, L					2023	\$9,500,000			\$9,500,000	NEW PROJECT DEVELOPED FOR FEDERAL FUNDING AWARD.
STATEWIDE	NCDOT	NCDOT	5339(b) DISCRETIONARY GRANT FOR FACILITY CONSTRUCTION	Public Transportation (Transit)	Capital (Non-STI)	99	STATEWIDE PROJECT	TC-0011	Public Transit	5339, L					2023	\$719,000	2021	\$8,689,000	\$9,408,000	NEW PROJECT DEVELOPED FOR FEDERAL FUNDING AWARD.
STATEWIDE	STATEWIDE	I FIA	5339(b) DISCRETIONARY GRANT TO PURCHASE ELECTRIC BUSES AND CHARGING STATIONS.	Public Transportation (Transit)	Capital (Non-STI)	99	STATEWIDE PROJECT	TC-0012	Public Transit	5339, L							2024	\$3,125,000	\$3,125,000	NEW PROJECT DEVELOPED FOR FEDERAL FUNDING AWARD.
STATEWIDE	STATEWIDE		MOBILITY FROM ALL GRANT OPPORTUNITY FROM THE FTA.5310 DISCRETIONARY GRANT AWARDED BY FTA.	Public Transportation (Transit)	Capital (Non-STI)	99	STATEWIDE PROJECT	TC-0013	Public Transit	5310, S							2021	\$350,000	\$350,000	
STATEWIDE	NCDOT	NCDOT	5310 CAPITAL PROJECTS FOR RURAL AND URBAN AREAS	Public Transportation (Transit)	Capital (Non-STI)	99	STATEWIDE PROJECT	TC-0018	Public Transit	5310, L, S							2022	\$7,955,000	\$7,955,000	
STATEWIDE	NCDOT	NCDOT	5311 CAPITAL FUNDS FOR FTA GRANTS	Public Transportation (Transit)	Capital (Non-STI)	99	STATEWIDE PROJECT	TC-0019	Public Transit	5311, L, S							2022	\$17,147,000	\$17,147,000	
STATEWIDE	NCDOT		MODIFYING THE FEDERAL FUNDS RECEIVED FROM FTA ADMINISTERED BY PTD BASED ON FY 24 GRANTS	Public Transportation (Transit)	Capital (Non-STI)	99	STATEWIDE PROJECT	TC-0020	Public Transit	5309, L, S							2023	\$425,000	\$425,000	
STATEWIDE	NCDOT	NCDOT	5339 STATEWIDE RURAL	Public Transportation (Transit)	Capital (Non-STI)	99	STATEWIDE PROJECT	TC-0021	Public Transit	5339, BGDA, L, S							2022	\$9,178,000	\$9,178,000	
STATEWIDE	NCDOT	NCDOT	5311 ADTAP CAPITAL FUND FOR FTA GRANTS	Public Transportation (Transit)	Capital (Non-STI)	99	STATEWIDE PROJECT	TC-0022	Public Transit	ADTAP, L, S							2022	\$1,880,000	\$1,880,000	
STATEWIDE	NCDOT	NCDOT	FEDERAL AMERICAN RESCUE PLAN (ARP) FUNDS FOR CAPITAL	Public Transportation (Transit)	Capital (Non-STI)	99	STATEWIDE PROJECT	TC-0026	Public Transit	ARP							2023	\$500,000	\$500,000	
STATEWIDE	STATEWIDE	FTA	5311 ADTAP	Public Transportation (Transit)	Capital (Non-STI)	99	STATEWIDE PROJECT	TC-5004	Public Transit	ADTAP							2021	\$3,392,000		FUMODIFYING THE FEDERAL FUNDS RECEIVED FROM FTA ADMINISTERED BY PTE BASED ON SFY21 GRANTS
STATEWIDE	REGIONAL COORDINATED AREA TRANSPORTION	REGIONAL COORDINATED AREA TRANSPORTION	PLANNING ASSISTANCE - RESEARCH SUPPORT ACTIVITIE	Public S Transportation (Transit)	Capital (Non-STI)	99	STATEWIDE PROJECT	TP-4901	Public Transit	FSPR, S							2020	\$720,000	\$720,000	FUNDS AUTHORIZED IN PROGRESS
STATEWIDE	STATEWIDE	FTA	5310 CAPITAL PROJECTS FOR RURAL AREAS AND SMALL URBAN AREAS	Public Transportation (Transit)	Capital (Non-STI)	99	STATEWIDE PROJECT	TQ-9038	Public Transit	5310							2021	\$2,850,000		MODIFYING THE FEDERAL FUND S RECEIVED FROM FTA ADMINISTERED BY PTD BASED O SFY21 GRANTS
STATEWIDE	STATEWIDE	FTA	HUMAN TRAFFICKING AWARENESS AND PUBLIC SAFETY INITIATIVE DISCRETIONARY GRANT AWARDED BY FTA. GRANT WILL ALLOW FOR STATEWIDE TRAINING AND IMPLEMENTATION OF A TRAINING PROGRAM FOR TRANSIT EMPLOYEES ACROSS THE STATE ON HOW TO RECOGNIZE AND RESPOND TO THE SIGNS OF HUMAN TRAFFICKING. THE DEPARTMENT ALSO WILL DEVELOP HUMAN TRAFFICKING AWARENESS EDUCATIONAL MATERIALS TO BE POSTED ON TRANSIT VEHICLES AND STATIONS.	Public Transportation (Transit)	Miscellaneous/Other	99	STATEWIDE PROJECT	TO-0003	Public Transit	5307, 5312							2021	\$150,000		
STATEWIDE	STATEWIDE		SYSTEM SAFETY OVERSIGHT GRANT FOR NCDOT RAIL DIVISION.	Public Transportation (Transit)	Miscellaneous/Other	99	STATEWIDE PROJECT	TO-0004	Public Transit	s, sso							2021	\$3,280,000	\$3,280,000	ADD PROJECT TO TO-0004 TO STIP FOR FFY 2021. NEW PROJECT DEVELOPED FOR FEDERAL FUNDING AWARD FOR SYSTEM SAFETY OVERSIGHT FOR THE NCDOT RAIL DIVISION. PROJECT ADDED AT THE REQUEST 0F IMD
STATEWIDE	STATEWIDE	FTA	5311 OPERATING FUNDS FOR FTA GRANTS	Public Transportation (Transit)	Miscellaneous/Other	99	STATEWIDE PROJECT	TO-6135	Public Transit	5311							2021	\$947,000	\$947,000	MODIFYING THE FEDERAL FUNDS RECEIVED FROM FTA ADMINISTERED BY PTD BASED O SFY21 GRANTS
STATEWIDE	STATEWIDE	FTA	URBANIZED FORMULA PROGRAM FUNDS MANAGED BY NCDOT FOR ORANGE, ALAMANCE, DAVIDSON, GUILFORD, CABARRU IREDELL, HOKE, CUMBERLAND, HARNETT, UNION, MECKLENBURG TRANSPORTATION SYSTEMS - OPERATIN	Public S, Transportation (Transit)	Miscellaneous/Other	99	Burlington-Graham MPO, Charlo Regional TPO, Fayetteville Area MPO, High Point Urban Area MP Winston-Salem Urban Area MPC	PO, TO-6142	Public Transit	5307, L							2020	\$11,230,000		
STATEWIDE	STATEWIDE	FTA	5311 OPERATING AND 5311 OPERATING F	Public Transportation (Transit)	Miscellaneous/Other	99	STATEWIDE PROJECT	TO-6155	Public Transit	5311, L							2020	\$154,320,000	\$154,320,000	
STATEWIDE	STATEWIDE	FTA	5311(F) INTERCITY BUS FUNDS FOR FTA GANTS	Public Transportation (Transit)	Operations and Maintenance	99	STATEWIDE PROJECT	TI-6109	Public Transit	5311							2021	\$2,698,000	\$2,698,000	MODIFYING THE FEDERAL FUNDS RECEIVED FROM FTA ADMINISTERED BY PTD BASED O SFY21 GRANTS

			BASIC PROJECT INFORMATIO	ON		•				1			FIS	CAL YEAR PROJECT PH	ASE SCHEDULED TO S	TART	1			
COUNTY(S)	ROUTE/CITY	RESPONSIBLE AGENCY	DESCRIPTION	LENGTH MODE	FUNDING PROGRAM	DIVISION(S)	MPOs/RPOs	PROJECT ID	STI CATEGORY FUNDED	FUNDING SOURCE (SEE FUNDING SOURCES TAB FOR MORE INFO)	RIGHT-OF-WAY PROJECTED SCHEDULE	TOTAL REMAINING FUNDS NEEDED FOR RIGHT-OF-WAY	UTILITIES PROJECTED SCHEDULE	TOTAL REMAINING FUNDS NEEDED FOR UTILITIES	CONSTRUCTION PROJECTED SCHEDULE	TOTAL REMAINING FUNDS NEEDED FOR CONSTRUCTION	PROJECTED SCHEDULE FOR OTHER ACTIVITIES	TOTAL REMAINING FUNDS FOR OTHER ACTIVITIES	TOTAL REMAINING FUNDS NEEDED	COMMENT
STATEWIDE	STATEWIDE	FTA	5311 STATE ADMINISTRATION AND 5311 STATE ADMINISTRATION	Public Transportati (Transit)	Operations and Maintenance	99	STATEWIDE PROJECT	TK-4900Z	Public Transit	5311							2021	\$3,080,000	\$3,080,000	MODIFYING THE FEDERAL FUNDS RECEIVED FROM FTA ADMINISTERED BY PTD BASED ON SFY21 GRANTS
STATEWIDE	STATEWIDE	FTA	STATE ADMINISTRATION OF APPALACHIAN DEVELOPMENT TRANSPORTATION ASSISTANCE PROGRAM	Public Transportati (Transit)	Operations and Maintenance	99	STATEWIDE PROJECT	TK-4902	Public Transit	ADTAP							2021	\$235,000	\$235,000	MODIFYING THE FEDERAL FUNDS RECEIVED FROM FTA ADMINISTERED BY PTD BASED ON SFY21 GRANTS
STATEWIDE	STATEWIDE	FTA	5311 ADMINISTRATIVE	Public Transportati (Transit)	Operations and Maintenance	99	STATEWIDE PROJECT	TK-6181	Public Transit	5311							2021	\$15,025,000		MODIFYING THE FEDERAL FUNDS RECEIVED FROM FTA ADMINISTERED BY PTD BASED ON SFY21 GRANTS
STATEWIDE	NCDOT	NCDOT	INTEGRATED MOBILITY DIVISION STATE ADMINISTRATIC FUNDS TO SUPPORT THE IMD WITH PROVIDING SUBRECIPIENT MONITORING AND OVERSIGHT AND PROVIDE TECHNICAL ASSISTANCE IN THE DEVELOPMEN OF PROJECTS AND PLANS FOR SMALL URBAN AND RURA AREAS (5311 ADMIN/OPERATING/CAPITAL AND 5311(F)	Public Transportati (Transit)	Operations and Maintenance	99	STATEWIDE PROJECT	TM-0002	Public Transit	5311							2023	\$3,950,000	\$3,950,000	
STATEWIDE	NCDOT	NCDOT	INTEGRATED MOBILITY DIVISION STATE ADMINISTRATIC FUNDS TO SUPPORT THE IMD WITH PROVIDING SUBRECIPIENT MONITORING AND OVERSIGHT AND PROVIDE TECHNICAL ASSISTANCE IN THE DEVELOPMEN OF PROJECTS AND PLANS FOR SMALL URBAN AND RURAREAS(5311CAPITAL-ADTAP)	Public Transportati	Operations and Maintenance	99	STATEWIDE PROJECT	TM-0004	Public Transit	5311							2023	\$150,000	\$150,000	
STATEWIDE	STATEWIDE	FTA	5307 OPERATING FUNDS	Public Transportati (Transit)	Operations and Maintenance	99	STATEWIDE PROJECT	TM-0010	Public Transit	5307							2021	\$142,000	\$142,000	NEW PROJECT DEVELOPED FOR FEDERAL FUNDING AWARD.
STATEWIDE	STATEWIDE	FTA	5307 OPERATING FUNDS	Public Transportati (Transit)	Operations and Maintenance	99	STATEWIDE PROJECT	TM-0012	Public Transit	5307							2021	\$129,000	\$129,000	NEW PROJECT DEVELOPED FOR FEDERAL FUNDING AWARD.
STATEWIDE	STATEWIDE	FTA	5307 OPERATING FUNDS	Public Transportati (Transit)	Operations and Maintenance	99	STATEWIDE PROJECT	TM-0014	Public Transit	5307							2021	\$75,000	\$75,000	NEW PROJECT DEVELOPED FOR FEDERAL FUNDING AWARD.
STATEWIDE	STATEWIDE	FTA	5307 OPERATING FUNDS	Public Transportati (Transit)	Operations and Maintenance	99	STATEWIDE PROJECT	TM-0015	Public Transit	5307							2021	\$145,000	\$145,000	NEW PROJECT DEVELOPED FOR FEDERAL FUNDING AWARD.
STATEWIDE	STATEWIDE	FTA	5307 OPERATING FUNDS	Public Transportati (Transit) Public	Operations and Maintenance	99	STATEWIDE PROJECT	TM-0020	Public Transit	5307, L							2021	\$2,191,000	\$2,191,000	NEW PROJECT DEVELOPED FOR FEDERAL FUNDING AWARD.
STATEWIDE	STATEWIDE	FTA	5307 OPERATING FUNDS	Transportati (Transit)	Operations and Maintenance	99	STATEWIDE PROJECT	TM-0022	Public Transit	5307							2021	\$18,000	\$18,000	NEW PROJECT DEVELOPED FOR FEDERAL FUNDING AWARD.
STATEWIDE	NCDOT	NCDOT	IINTEGRATED MOBILITY DIVISION STATE ADMINISTRATIC FUNDS TO SUPPORT THE IMD WITH PROVIDING SUBRECIPIENT MONITORING AND OVERSIGHT AND PROVIDE TECHNICAL ASSISTANCE IN THE DEVELOPMEN OF PROJECTS AND PLANS FOR SMALL URBAN AND RURA AREAS(S310 ADMIN/OPERATING/CAPITAL PURCHASE SERVICE)	Public T Transportati	Operations and Maintenance	99	STATEWIDE PROJECT	TM-0023	Public Transit	5310							2023	\$1,022,000	\$1,022,000	
STATEWIDE	STATEWIDE	FTA	AIM GRANT OPPORTUNITY FROM THE FTA. DISCRETIONARY GRANT AWARDED BY FTA. THIS WILL ALLOW THE CITY TO EXPAND SERVICE AND HOURS.	Public Transportati (Transit)	Operations and Maintenance	99	STATEWIDE PROJECT	TM-0024	Public Transit	5312, L							2021	\$313,000	\$313,000	
STATEWIDE	NCDOT	NCDOT	5310 OPERATING PROJECTS	Public Transportati (Transit)	Operations and Maintenance	99	STATEWIDE PROJECT	TM-0025	Public Transit	5310, L							2022	\$4,212,000	\$4,212,000	
STATEWIDE	NCDOT	NCDOT	5311 ADMINISTRATIVE FUNDS FOR FTA GRANTS	Public Transportati (Transit)	Operations and Maintenance	99	STATEWIDE PROJECT	TM-0027	Public Transit	5311, L, S							2022	\$45,430,000	\$45,430,000	
STATEWIDE	NCDOT	NCDOT	5311 OPERATING FUNDS FOR FTA GRANTS	Public Transportati (Transit)	Operations and Maintenance	99	STATEWIDE PROJECT	TM-0028	Public Transit	5311, L, S							2022	\$4,348,000	\$4,348,000	
STATEWIDE	NCDOT	NCDOT	5311 STATE ADMINISTRATIVE FUNDS FOR FTA GRANTS	(Transit)		99	STATEWIDE PROJECT	TM-0029	Public Transit	5311							2022	\$3,361,000	\$3,361,000	
STATEWIDE	NCDOT	NCDOT	5311 ADTAP STATE ADMINISTRATIVE FUNDS	Public Transportati (Transit) Public	Maintenance	99	STATEWIDE PROJECT	TM-0030	Public Transit	ADTAP							2022	\$177,000	\$177,000	
STATEWIDE	NCDOT	NCDOT	RTAP STATEWIDE FUNDS FOR FTA GRANTS	Transportati (Transit) Public	Maintenance	99	STATEWIDE PROJECT	TM-0031	Public Transit	RTAP							2022	\$1,628,000	\$1,628,000	
STATEWIDE	NCDOT	NCDOT	5311(F) INTERCITY BUS FUNDS FOR FTA GRANTS	Transportati (Transit) Public	Maintenance	99	STATEWIDE PROJECT	TM-0032	Public Transit	5311, S							2022	\$29,441,000	\$29,441,000	
STATEWIDE	NCDOT	NCDOT	5311(F) INTERCITY BUS - STATE ADMIN	Transportati (Transit) Public	Maintenance	99	STATEWIDE PROJECT	TM-0033	Public Transit	5311							2022	\$494,000	\$494,000	
STATEWIDE	STATEWIDE	FTA	5310 STATE ADMINISTRATIVE FUNDS.	Transportati (Transit)	Operations and Maintenance	99	STATEWIDE PROJECT	TM-0036	Public Transit	5310							2022	\$567,000	\$567,000	

		T	BASIC PROJECT INFORMATION									FIS	CAL YEAR PROJECT PHA	SE SCHEDOLED TO ST	IANI	I			
COUNTY(S)	ROUTE/CITY	RESPONSIBLE AGENCY		LENGTH MODE (MILES)	FUNDING PROGRAM	DIVISION(S)	MPOs/RPOs	PROJECT ID	STI CATEGORY FUNDED	FUNDING SOURCE (SEE FUNDING SOURCES TAB FOR MORE INFO)	RIGHT-OF-WAY PROJECTED SCHEDULE TOTAL REMAINING FUNDS NEEDED FOR RIGHT-OF-WAY	UTILITIES PROJECTED SCHEDULE	TOTAL REMAINING FUNDS NEEDED FOR UTILITIES	CONSTRUCTION PROJECTED SCHEDULE	TOTAL REMAINING FUNDS NEEDED FOR CONSTRUCTION	PROJECTED SCHEDULE FOR OTHER ACTIVITIES	TOTAL REMAINING FUNDS FOR OTHER ACTIVITIES	TOTAL REMAINING FUNDS NEEDED	COMMENT
STATEWIDE	NCDOT	NCDOT	IMD STATE ADMINISTRATION - AMERICAN RESCUE PLAN AND CORONAVIRUS RESPONSE AND RELIEF SUPPLEMENTAL APPROPRIATION ACT FUNDS TO SUPPORT THE INTEGRATED MOBILITY DIVISION WITH PROVIDING SUBRECIPIENT MONITORING AND OVERSIGHT AND PROVIDE TECHNICAL ASSISTANCE IN THE DEVELOPMENT OF PROJECTS AND PLANS FOR SMALL URBAN AND RURAL AREAS. (ARP/CRRSAA 5301 OPERATING)	Public Transportation (Transit)	Operations and Maintenance	99	STATEWIDE PROJECT	TM-0038	Public Transit	FEDT, S						2023	\$1,501,000	\$1,501,000	
TATEWIDE	SUB REGIONAL	FTA	STATE ADMINISTRATION - JOB ACCESS NON-URBAN	Public Transportation (Transit)	Operations and Maintenance	99	STATEWIDE PROJECT	TM-5301	Public Transit	5316						2020	\$500,000	\$500,000	FUNDS AUTHORIZED IN PROGRESS
TATEWIDE	SUB REGIONAL	FTA	STATE ADMINISTRATION - NEW FREEDOM - 5317	Public Transportation (Transit)	Operations and Maintenance	99	STATEWIDE PROJECT	TN-5112	Public Transit	5317						2020	\$350,000	\$350,000	FUNDS AUTHORIZED IN PROGRESS
TATEWIDE	STATEWIDE	FTA	5317 NEW FREEDOM	Public Transportation (Transit)	Operations and Maintenance	99	STATEWIDE PROJECT	TN-6125	Public Transit	FEP, L						2020	\$4,272,000	\$4,272,000	
TATEWIDE	STATEWIDE	FTA	5310 OPERATING PROJECTS FOR RURAL AREAS	Public Transportation (Transit)	Operations and Maintenance	99	STATEWIDE PROJECT	TQ-6954	Public Transit	5310, L						2021	\$8,935,000	\$8,935,000	MODIFYING THE FEDERAL FUNDS RECEIVED FROM FTA ADMINISTERED BY PTD BASED OF SFY21 GRANTS
TATEWIDE	STATEWIDE	FTA	STATEWIDE RTAP	Public Transportation (Transit)	Operations and Maintenance	99	STATEWIDE PROJECT	TS-4900Z	Public Transit	RTAP						2021	\$480,000	\$480,000	MODIFYING THE FEDERAL FUNDS RECEIVED FROM FTA ADMINISTERED BY PTD BASED O SFY21 GRANTS
TATEWIDE	STATEWIDE	FTA	5329 STATE SAFETY AND OVERSIGHT	Public Transportation (Transit)	Operations and Maintenance	99	STATEWIDE PROJECT	TS-7001	Public Transit	FED, L, S						2020	\$4,676,000	\$4,676,000	
TATEWIDE	NCDOT	NCDOT	NCDOT-IMD SECTION 5304 PROGRAM FUNDS TO SUPPORT THE INTEGRATED MOBILITY DIVISION URBAN TRANSIT TECHNICAL ASSISTANCE ACTIVITIES.	Public Transportation (Transit)	Operations and Maintenance	99	STATEWIDE PROJECT	TU-0011	Public Transit	5303, L						2022	\$3,431,000	\$3,431,000	
STATEWIDE	SUB REGIONAL	FTA	5310 STATE ADMIN	Public Transportation (Transit)	Operations and Maintenance	99	STATEWIDE PROJECT	TV-4903	Public Transit	5310						2021	\$450,000	\$450,000	FUNDS AUTHORIZED IN PROGRESS
TATEWIDE	STATEWIDE	FTA	5304 PLANNING	Public Transportation (Transit)	Planning	99	STATEWIDE PROJECT	TP-5154	Public Transit	5303, L						2020	\$5,136,000	\$5,136,000	
TATEWIDE	NCDOT	NCDOT	H.O.P.E GRANT OPPORTUNITY FROM THE FTA. DISCRETIONARY GRANT AWARDED BY FTA. PLANNING AND DESIGN IN PREPARATION FOR ELECTRIC VEHICLE DEPLOYMENT.	Public Transportation (Transit)	Planning	99	STATEWIDE PROJECT	TU-0003	Public Transit	5303, 5312, S						2021	\$222,000	\$222,000	ADD PROJECT TU-0003 TO STIP FOR FFY 2021. NEW PROJECT DEVELOPED FOR FEDERAL FUNDING AWARD. PROJECT ADDI AT THE REQUEST OF IMD.
STATEWIDE	NCDOT	NCDOT	5303 METROPOLITAN TRANSPORTATION PLANNING FUNDS FOR FTA GRANTS	Public Transportation (Transit)	Planning	99	STATEWIDE PROJECT	TU-0005	Public Transit	5303, L, S						2022	\$10,809,000	\$10,809,000	
STATEWIDE	NCDOT	NCDOT	NCSU (ITRE) WILL PROVIDE TECHNICAL ASSISTANCE TO THE INTEGRATED MOBILITY DIVISION AND SUBRECIPIENTS.	Public Transportation (Transit)	Planning	99	STATEWIDE PROJECT	TU-0008	Public Transit	5311, S						2022	\$588,000	\$588,000	
TATEWIDE	NCDOT	NCDOT	NCSU (ITRE) WILL USE THE FUNDS TO PROVIDE TRAINING/PROFESSIONAL DEVELOPMENT RELATED TO DELIVERY OF ADA TRAINING TO TRANSIT PROFESSIONALS.	Public Transportation (Transit)	Planning	99	STATEWIDE PROJECT	TU-0009	Public Transit	RTAP						2022	\$765,000	\$765,000	
TATEWIDE	NCDOT	NCDOT	CAPE FEAR PUBLIC TRANSPORTATION AUTHORITY. PLANNING STUDY ON THE TRANSITION TO ZERO EMISSIONS LIGHT AND HEAVY DUTY PASSENGER VEHICLES. THE TRANSITION PLAN IS AREQUIREMENT BY FTA TO APPLY FOR GRANT FUNDS SUPPORTING ANY ZEV PROJECTS, INCLUDING VEHICLES AND ALL RELATED INFRASTRUCTURE.	Public Transportation (Transit)	n Planning	99	STATEWIDE PROJECT	TU-0012	Public Transit	5303, L						2023	\$100,000	\$100,000	
TATEWIDE	NCDOT	NCDOT	NCSU (ITRE) WILL PROVIDE TECHNICAL ASSISTANCE TO THE INTEGRATED MOBILITY DIVISION AND SUBRECIPIENTS.	Public Transportation (Transit)	Planning	99	STATEWIDE PROJECT	TU-0014	Public Transit	5311, L						2023	\$634,000	\$634,000	
TATEWIDE	NCDOT	NCDOT	NCSU (ITRE) WILL USE THE FUNDS TO PROVIDE TRAINING/PROFESSIONAL DEVELOPMENT RELATED TO THE DELIVERY OF ADA TRAINING TO TRANSIT PROFESSIONALS.	Public Transportation (Transit)	Planning	99	STATEWIDE PROJECT	TU-0015	Public Transit	RTAP						2023	\$73,000	\$73,000	
TATEWIDE	STATEWIDE	FTA	FY21 5307 SBUS CAPITAL	Public Transportation (Transit)	Routine Capital and Preventive Maintenance	99	STATEWIDE PROJECT	TG-0002	Public Transit	5307						2021	\$21,000		NEW PROJECT DEVELOPED FOR FEDERAL FUNDING AWARD.
TATEWIDE	STATEWIDE	FTA	FY21 5307 SBUS CAPITAL	Public Transportation (Transit)	Routine Capital and Preventive Maintenance	99	STATEWIDE PROJECT	TG-0004	Public Transit	5307						2021	\$168,000	\$168,000	NEW PROJECT DEVELOPED FOR FEDERAL FUNDING AWARD.
TATEWIDE	STATEWIDE	FTA	FY21 5307 SBUS CAPITAL	Public Transportation (Transit)	Routine Capital and Preventive Maintenance	99	STATEWIDE PROJECT	TG-0005	Public Transit	5307						2021	\$168,000	\$168,000	NEW PROJECT DEVELOPED FOR FEDERAL FUNDING AWARD.
TATEWIDE	STATEWIDE		FY21 5307 SBUS CAPITAL	Public Transportation (Transit)	Routine Capital and Preventive Maintenance	99	STATEWIDE PROJECT	TG-0006	Public Transit	5307, L						2021	\$381,000	\$381,000	NEW PROJECT DEVELOPED FOR FEDERAL FUNDING AWARD.
ATEWIDE	VARIOUS VARIOUS	NCDOT NCDOT	STATEWIDE RAIL PRELIMINARY ENGINEERING STATEWIDE RAIL PRELIMINARY ENGINEERING	Rail Rail	Other Other		STATEWIDE PROJECT STATEWIDE PROJECT	P-5602 P-5602DIV	Division 99	T		+	+ +			2020	\$4.800.000	\$4,800,000	IN PROGRESS
TATEWIDE	VARIOUS	NCDOT	STATEWIDE RAIL PRELIMINARY ENGINEERING STATEWIDE RAIL PRELIMINARY ENGINEERING	Rail	Other	99	STATEWIDE PROJECT	P-5602REG	Region SW	T						2020	\$4,800,000	\$4,800,000	
TATEWIDE	VARIOUS	NCDOT	STATEWIDE RAIL PRELIMINARY ENGINEERING	Rail	Other	99	STATEWIDE PROJECT	P-5602SW	Statewide Mobility	Т						2020	\$6,400,000	\$6,400,000	
TATEWIDE	VARIOUS	NCDOT	TRAFFIC SEPARATION STUDY IMPLEMENTATION AND CLOSURES PROGRAM ADMINISTRATION	Rail	Rail-Highway Grade Crossing Closure	99	STATEWIDE PROJECT	RC-2000	Statewide Mobility										PROGRAMMED FOR PLANNING ONLY.
TATEWIDE	VARIOUS	NCDOT	TRAFFIC SEPARATION STUDY IMPLEMENTATION AND CLOSURES - UNPROGRAMMED BALANCE	Rail	Rail-Highway Grade Crossing Closure	99	STATEWIDE PROJECT	Y-5500	Division 99	RR	2021 \$1,500,000)		2020	\$7,560,000			\$9,060,000	IN PROGRESS
	VARIOUS	NCDOT	HIGHWAY-RAIL GRADE CROSSING SAFETY	Rail	Rail-Highway Grade	99	STATEWIDE PROJECT	RX-2000	Statewide				1						PROGRAMMED FOR PLANNING ONLY.

			BASIC PROJECT INFORMATION	N										FISC	AL YEAR PROJECT PHA	ASE SCHEDULED TO	START				
COUNTY(S)	ROUTE/CITY	RESPONSIBLE AGENCY	DESCRIPTION	LENGTH (MILES)	MODE	FUNDING PROGRAM	DIVISION(S)	MPOs/RPOs	PROJECT ID	STI CATEGORY FUNDED	FUNDING SOURCE (SEE FUNDING SOURCES TAB FOR MORE INFO)	RIGHT-OF-WAY PROJECTED SCHEDULE	TOTAL REMAINING FUNDS NEEDED FOR RIGHT-OF-WAY	UTILITIES PROJECTED SCHEDULE	TOTAL REMAINING FUNDS NEEDED FOR UTILITIES	CONSTRUCTION PROJECTED SCHEDULE	TOTAL REMAINING FUNDS NEEDED FOR CONSTRUCTION	PROJECTED SCHEDULE FOR OTHER ACTIVITIES	TOTAL REMAINING FUNDS FOR OTHER ACTIVITIES	TOTAL REMAINING FUNDS NEEDED	COMMENT
STATEWIDE	VARIOUS	NCDOT	PASSENGER RAIL CROSSING SAFETY IMPROVEMENT INVENTORY PROGRAM		Rail	Rail-Highway Grade Crossing Improvement	99	STATEWIDE PROJECT	RX-2100	Division 99	RR							2021	\$2,500,000	\$2,500,000	PROGRAMMED FOR PLANNING AND ENVIRONMENTAL STUDIES ONLY
STATEWIDE	VARIOUS	NCDOT	RAILWAY-HIGHWAY CROSSINGS PROGRAM - UNPROGRAMMED BALANCE		Rail	Rail-Highway Grade Crossing Improvement	99	STATEWIDE PROJECT	RX-9999	Division 99	RR					2024	\$85,008,000)		\$85,008,000	
STATEWIDE	VARIOUS	NCDOT	HIGHWAY-RAIL GRADE CROSSING SAFETY IMPROVEMENTS.		Rail	Rail-Highway Grade Crossing Improvement	99	STATEWIDE PROJECT	Z-5400	Division 99											IN PROGRESS
STATEWIDE	VARIOUS	NCDOT	HIGHWAY-RAIL GRADE CROSSING SAFETY IMPROVEMENTS.		Rail	Rail-Highway Grade Crossing Improvement	99	STATEWIDE PROJECT	Z-5700	Division 99											IN PROGRESS
STATEWIDE	VARIOUS	NCDOT	HIGHWAY-RAIL GRADE CROSSING SAFETY IMPROVEMENTS.		Rail	Rail-Highway Grade Crossing Improvement	99	STATEWIDE PROJECT	Z-5800	Division 99	RR	2021	\$500,000			2020	\$3,280,000)		\$3,780,000	
STATEWIDE	VARIOUS	NCDOT	HIGHWAY-RAIL GRADE CROSSING SAFETY IMPROVEMENTS - UNPROGRAMMED BALANCE.		Rail	Rail-Highway Grade Crossing Improvement	99	STATEWIDE PROJECT	Z-9999	Division 99	RR	2023	\$500,000			2023	\$3,000,000)		\$3,500,000	

May 2024 SW-10